STATE OF NEW MEXICO DEPARTMENT OF ENERGY, MINERALS AND NATURAL RESOURCES OIL CONSERVATION DIVISION

APPLICATIONS OF CATENA RESOURCES OPERATING, LLC FOR COMPULSORY POOLING, EDDY COUNTY, NEW MEXICO

CASE NO. 22630

NOTICE OF SUPPLEMENTAL EXHIBITS

Catena Resources Operating, LLC provides notice that it is supplementing the evidentiary record in this case by submitting the attached notice affidavit and exhibits as Exhibits C and C-1 through C-4. Catena Resources Operating, LLC also attaches supplemental Exhibit A-2 and supplemental Exhibit A-3.

Respectfully submitted,

HINKLE SHANOR, LLP

/s/ Dana S. Hardy

Dana S. Hardy Jaclyn McLean

P.O. Box 2068

Santa Fe, NM 87504-2068

Phone: (505) 982-4554

Facsimile: (505) 982-8623

dhardy@hinklelawfirm.com

jmclean@hinklelawfirm.com

Counsel for Catena Resources Operating, LLC

STATE OF NEW MEXICO DEPARTMENT OF ENERGY, MINERALS AND NATURAL RESOURCES OIL CONSERVATION DIVISION

APPLICATIONS OF CATENA RESOURCES OPERATING, LLC FOR COMPULSORY POOLING, EDDY COUNTY, NEW MEXICO

CASE NO. 22630

AFFIDAVIT

STATE OF NEW MEXICO)
) ss.
COUNTY OF SANTA FE

- 1. I, Dana S. Hardy, am attorney in fact and authorized representative of Catena Resources Operating LLC, the Applicant herein, and being first duly sworn, upon oath, state as follows.
- 2. I am familiar with the Notice Letter attached as **Exhibit C-1** and caused the Notice Letter to be sent to the parties set out in the chart attached as **Exhibit C-2**.
- 3. The above-referenced Application was provided, along with the Notice Letters, to the recipients listed in Exhibit C-2.
- 4. Exhibit C-2 also provides the date each Notice Letter was sent and the date each return was received.
- 5. Copies of the certified mail green cards and white slips are attached as **Exhibit C-3** as supporting documentation for proof of mailing and the information provided on Exhibit C-2.
- 6. On March 11, 2022, I caused a notice to be published to all interested parties in the Carlsbad Current Argus. An Affidavit of Publication from the Legal Clerk of the Carlsbad Current Argus, along with a copy of the notice publication, is attached as **Exhibit C-4**.

Catena Resources Operating, LLC
Case No. 22630
Exhibit C

Dana S. Hardy

SUBSCRIBED AND SWORN before me this 7th day of April, 2022 by Dana S. Hardy.

Songe March Notary Public

My Commission Expires:

STATE OF NEW MEXICO NOTARY PUBLIC SONYA MARES COMMISSION # 1096678 EXPIRES SEPTEMBER 30, 2022



HINKLE SHANOR LLP

ATTORNEYS AT LAW
PO BOX 2068
SANTA FE, NEW MEXICO 87504
505-982-4554 (FAX) 505-982-8623

WRITER:

Dana S. Hardy, Partner dhardy@hinklelawfirm.com

March 9, 2022

<u>VIA CERTIFIED MAIL</u> RETURN RECEIPT REQUESTED

TO ALL INTERESTED PARTIES SUBJECT TO NOTICE

Re: Case No. 22630 - Application of Catena Resources Operating, LLC for Compulsory Pooling, Lea County, New Mexico.

To whom it may concern:

This letter is to advise you that the enclosed application was filed with the New Mexico Oil Conservation Division. The hearing will be conducted on **April 7**, **2022** beginning at 8:15 a.m.

During the COVID-19 Public Health Emergency, state buildings are closed to the public and hearings will be conducted remotely. To participate in the electronic hearing, see the instructions posted on the OCD Hearings website: https://www.emnrd.nm.gov/ocd/hearing-info/. You are not required to attend this hearing, but as an owner of an interest that may be affected by this application, you may appear and present testimony. Failure to appear at that time and become a party of record will preclude you from challenging the matter at a later date.

Pursuant to Division Rule 19.15.4.13.B, a party who intends to present evidence at the hearing shall file a pre-hearing statement and serve copies on other parties, or the attorneys of parties who are represented by counsel, at least four business days in advance of a scheduled hearing, but in no event later than 5:00 p.m. mountain time, on the Thursday preceding the scheduled hearing date. The statement must be filed at the Division's Santa Fe office or submitted through the OCD E-Permitting system (https://www.apps.emnrd.state.nm.us/ocd/ocdpermitting/) and should include: the names of the parties and their attorneys, a concise statement of the case, the names of all witnesses the party will call to testify at the hearing, the approximate time the party will need to present its case, and identification of any procedural matters that are to be resolved prior to the hearing.

Please do not hesitate to contact me if you have any questions about this matter.

Sincerely,

/s/ Dana S. Hardy

Dana S. Hardy

Enclosure

Catena Resources Operating, LLC Case No. 22630 Exhibit C-1

PO BOX 10 ROSWELL, NEW MEXICO 88202 575-622-6510 (FAX) 575-623-9332 PO BOX 1720 ARTESIA, NEW MEXICO 88210 575-622-6510 (FAX) 575-746-6316 PO BOX 2068 SANTA FE, NEW MEXICO 87504 505-982-4554 (FAX) 505-982-8623

STATE OF NEW MEXICO DEPARTMENT OF ENERGY, MINERALS AND NATURAL RESOURCES OIL CONSERVATION DIVISION

APPLICATION OF CATENA RESOURCES OPERATING, LLC FOR COMPULSORY POOLING, LEA COUNTY, NEW MEXICO

Case No. 22630

PARTY	NOTICE LETTER SENT	RETURN RECEIVED
Alpha Energy Partners, LLC	03/09/2022	03/21/2022
Attn: Land Department		
P.O. Box 10701		
Midland, TX 79702		
Mary Debra Brady, SSP	03/09/2022	03/12/2022
1804 Lake Crest Lane		
Plano, TX 75023		
Coert Holding 1, LLC	03/09/2022	03/18/2022
910 Louisiana St., Ste. 2400		
Houston, TX 77002		
Catherine Coll,	03/09/2022	03/23/2002
Trustee of the Testamentary		
83 La Barberia Trail		
Santa Fe, NM 87505		
Clarke C. Coll, SSP	03/09/2022	03/14/2022
P.O. Box 1818		
Roswell, NM 88202		
Eric J. Coll, SSP	03/09/2022	03/14/2022
P.O. Box 1818		
Roswell, NM 88202		
Diamond Lil Properties, LLC	03/09/2022	03/14/2022
P.O. Box 1818		
Roswell, NM 88202		
Great Western Drilling, Ltd.	03/09/2022	03/14/2022
Attn: Land Department		
P.O. Box 1659		
Midland, TX 79702		
Kristi Rose Minerals, LLC	03/09/2022	03/14/2022
152 B Arroyo Hondo Road		
Santa Fe, NM 87508		

Catena Resources Operating, LLC Case No. 22630 Exhibit C-2

McCombs Exploration, LLC	03/09/2022	03/18/2022
Attn: Land Department		
750 E. Mulberry Ave, Ste 403		
San Antonio, TX 78212		
The Avis K. Miller Trust	03/09/2022	03/18/2022
JPMORGAN Chase Bank		
P.O. Drawer #99084		
Fort Worth, TX 76199-0084		
Spirit Trail, LLC	03/09/2022	03/14/2022
P.O. Box 1818		
Roswell, NM 88202		
The Brady Family Trust	03/09/2022	Nothing Received
P.O. Box 8695		230
Springdale, AR 72766		
Mary Louise Galbreath	03/09/2022	Returned to Sender
37 Scarborough Rd.		
Manchester, CT 06040		



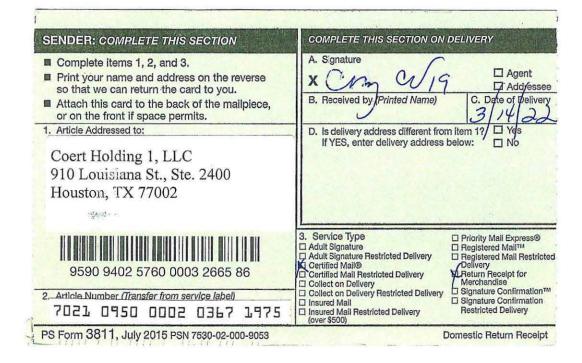
SENDER: COMPLETE THIS SECTION	COMPLETE THIS SECTION ON	DELIVERY
Complete items 1, 2, and 3. Print your name and address on the reverse so that we can return the card to you. Attach this card to the back of the mailpiece, or on the front if space permits. Article Addressed to: Alpha Energy Partners, LLC Attn: Land Department P.O. Box 10701 Midland, TX 79702	B. Received by (Printed Name) D. Is delivery address different from If YES, enter delivery address	
9590 9402 5760 0003 2666 16 2 Article Number (Transfer from service John) 7021 0950 0002 0367 1944	3. Service Type Adult Signature Adult Signature Collectified Mail® Certified Mail® Collect on Delivery Collect on Delivery Insured Mail Insured Mail Restricted Delivery (over \$500)	□ Priority Mall Express® □ Registered Mail™ □ Registered Mail Restricter Delivery □ Return Receipt for Merchandiss □ Signature Confirmation™ □ Signature Confirmation Restricted Delivery

Catena Resources Operating, LLC Case No. 22630 Exhibit C-3


	20.0.1. Ostal Service
	CERTIFIED MAIL® RECEIPT
Л	Domestic Mail Only
9202	EMAIN
	For delivery information, visit our website at www.usps.com
	OFFICIALUSEA
1367	Certified Mail Fee
꿆	
\Box	\$ Extra Services & Fees (check box, add fee as appropriate) AP 0 9 Company
	Return Receipt (hardcopy) \$ 711 U 9 2000
ги	Return Receipt (electronic) \$ Postwarie
	Certifled Mail Restricted Delivery \$ Here
2000	Adult Signature Required \$
	Adult Signature Restricted Delivery \$
0420	Postage \$ Total Postage and Fees
Ŋ	\$ 01-9998
Г	Total Postage and Fees
	\$
7027	Sent To
П	Mary Debra Brady, SSP Street and 1804 Lake Crest Lane
	Street and, 1804 Lake Crest Lane Plano, TX 75023
~	
	City, State,
	PS Form 3800, April 2015 PSN 7590-02-000-9047 See Reverse for Instructions
	1 3 Torin 6000, April 2010 Tori 1000 02 000 0000

SENDER: COMPLETE THIS SECTION	COMPLETE THIS SECTION ON I	DELIVERY
Complete items 1, 2, and 3. Print your name and address on the reverse so that we can return the card to you. Attach this card to the back of the mailpiece, or on the front if space permits. Article Addressed to: Mary Debra Brady, SSP 1804 Lake Crest Lane Plano, TX 75023	A. Signature X B. Received by (Printed Name) D. Is delivery address different from If YES, enter delivery address to	
9590 9402 6746 1074 2275 34 2. Article Number (Transfer from service label) 7021 0950 0002 0367 2026	3. Service Type Adult Signature Adult Signature Restricted Delivery. Certified Mail® Collect on Delivery Collect on Delivery Insured Mail Insured Mail Insured Mail Insured Mail Insured Mail	□ Priority Mail Express® □ Registered Mail™ □ Registered Mail Restricted Delivery □ Signature Confirmation™ □ Signature Confirmation Restricted Delivery
PS Form 3811, July 2020 PSN 7530-02-000-9053	777	omestic Return Receipt

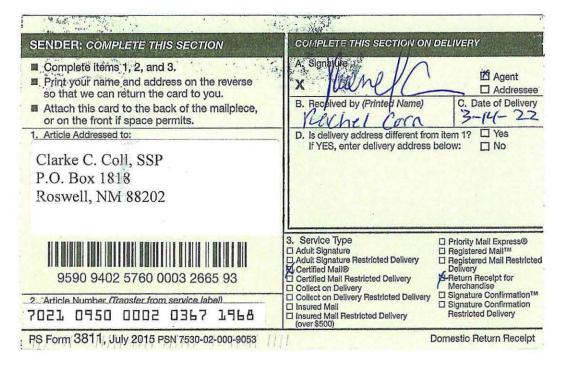








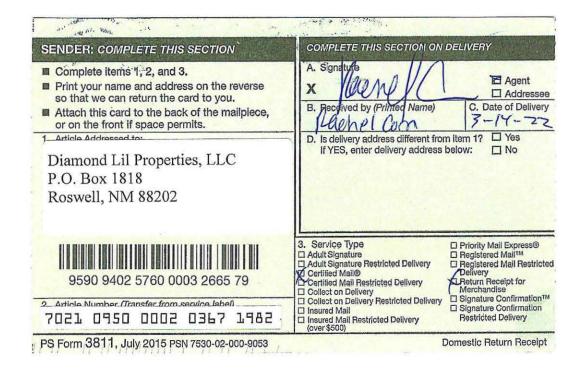








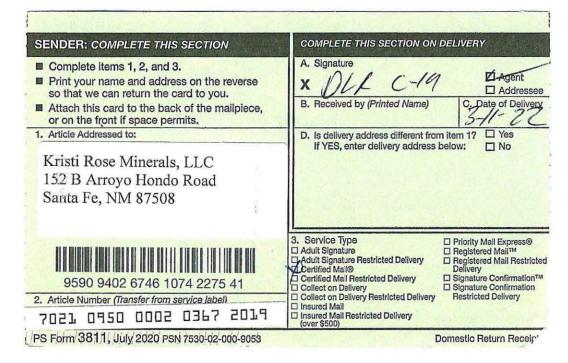






SENDER: COMPLETE THIS SECTION	COMPLETE THIS SECTION ON DELIVERY
Complete items 1, 2, and 3. Print your name and address on the reverse so that we can return the card to you. Attach this card to the back of the mailpiece, or on the front if space permits. Article Addressed to: Great Western Drilling, Ltd. Attn: Land Department P:O. Box 1659 Midland, TX 79702	A. Signature A. Signature A. Signature A. Signature Adgent Address B. Received by (Printed Name) C. Date of Delive C. Date of Delive C. Date of Delive Address If YES, enter delivery address below: No
9590 9402 6746 1074 2275 58 2. Article Number (Transfer from service label) 7021 0950 0002 0367 2002	3. Service Type □ Adult Signature □ Adult Signature Restricted Delivery ☑ Certified Mail Restricted Delivery □ Collect on Delivery □ Collect on Delivery □ Insured Mail □ Insured Mail Restricted Delivery (over \$500) □ Priority Mail Express® □ Registered Mail™ □ Registered Mail Restricted Delivery □ Signature Confirmation □ Signature Confirmation □ Restricted Delivery
PS Form 3811, July 2020 PSN 7530-02-000-9053	Domestic Return Receip







HINKLE SHANOR LLP ATTORNEYS AT LAW POST OFFICE BOX 2068 SANTA FE, NEW MEXICO 87504



0950 0002 0367 2033

Mary Louise Galbreath 37 Scarborough Rd. Manchester, CT 06040

NIXIE

661 FE 1

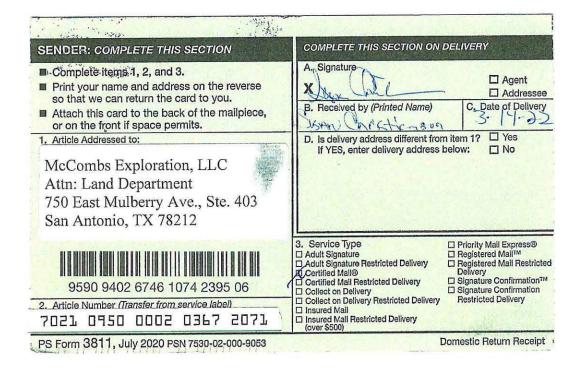
0003/22

RETURN TO SENDER DELIVERABLE AS ADD LUNABLE TO FORMAR AS ADDRESSED

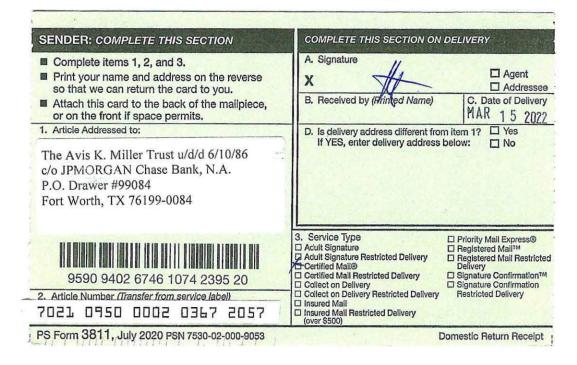
06040\$5436 E054 ^{8C:} 8758642395430

87504206868 *1855 80587 8:











SENDER: COMPLETE THIS SECTION	COMPLETE THIS SECTION ON DELIVERY		
Complete items 1, 2, and 3. Print your name and address on the reverse so that we can return the card to you. Attach this card to the back of the mailpiece, or on the front if space permits. Article Addressed to: Spirit Trail, LLC P.O. Box 1818 Roswell, NM 88202	B. Received by (Printed Name) Current Current D. Is delivery address different from its If YES, enter delivery address below		
9590 9402 6746 1074 2395 37	☐ Adult Signature ☐ Adult Signature Restricted Delivery ☐ Certified Mail® ☐ Certified Mail® ☐ Collect on Delivery ☐ Collect on Delivery	Priority Mall Express® Registered Mail™ Registered Mail Restricted Delivery Signature Confirmation™ Signature Confirmation	
7021 0950 0002 0367 2040	☐ Collect on Delivery Restricted Delivery ☐ Insured Mail ☐ Insured Mail Restricted Delivery (over \$500)	Restricted Delivery	
PS Form 3811, July 2020 PSN 7530-02-000-9053	Dom	estic Return Receipt	



Affidavit of Publication

STATE OF NEW MEXICO COUNTY OF LEA

I, Daniel Russell, Publisher of the Hobbs News-Sun, a newspaper published at Hobbs, New Mexico, solemnly swear that the clipping attached hereto was published in the regular and entire issue of said newspaper, and not a supplement thereof for a period of 1 issue(s).

> March 11, 2022 and ending with the issue dated March 11, 2022.

Publisher

Sworn and subscribed to before me this 11th day of March 2022.

e Black

Business Manager

My commission expires January 29, 2023 (Seal)

GUSSIE BLACK
Notary Public - State of New Mexico
Commission # 1087526
My Comm. Expires Jan 29, 2023

This newspaper is duly qualified to publish legal notices or advertisements within the meaning of Section 3, Chapter 167, Laws of 1937 and payment of fees for said

Catena Resources Operating, LLC

Case No. 22630
Released to Imaging: 4/8/2022 11:37:25 AM

LEGAL NOTICE March 11, 2022

This is to notify all interested parties, including Alpha Energy Partners, LLC; Catherine Coll; Clarke C. Coll; Goert Holding 1, LLC; Diamond Lil Properties, LLC; Eric J. Coll; Great Western Drilling, Ltd.; Kristi Rose Minerals, LLC; Mary Debra Brady; Mary Louise Galbreath; Spirit Trail, LLC; Avis K. Miller Trust; the Brady Family Trust; McCombs Exploration, LLC; and their successors and assigns, that the New Mexico Oil Conservation Division will conduct a hearing on an application submitted by Catena Resources Operating, LLC (Case No. 22630). During the GOVID-19 Public Health Emergency, state buildings are closed to the public and hearings will be conducted remotely. The hearing will be conducted on April 7, 2022, beginning at 8:15 a.m. To participate in the electronic hearing, see the instructions posted on the OCD Hearings website for that date: http://www.emnrd.state.nm.us /OCD/hearings.html. Applicant applies for an order pooling all uncommitted mineral interests in the Wolfcamp formation underlying a 640-acre, more or less, standard horizontal spacing unit ("Unit") comprised of the E/2 of Section 5, Township 19 South, Range 35 East and the E/2 of Section 32, Township 18 South, Range 35 East, Lea County, New Mexico. The Unit will be dedicated to the Foxtail E2 05 32 W1 State Com 1H well ("Well"), which will be horizontally drilled from a surface location in the NE/4 NE/4 (Unit A) of Section 8 to a bottom hole location in the NW/4 NE/4 (Unit B) of Section 32. The completed interval of the Well will be within 330'of the quarter-quarter section line separating the W/2 E/2 and E/2 E/2 of Sections 5 and 32 to allow for the creation of a standard 640-acre horizontal spacing unit. Also to be considered will be the cost of drilling and completing the well and the allocation of the cost, the designation of Applicant as the operator of the well, and a 200% charge for the risk involved in drilling and completing the well. The well is located approximately 20 miles West of Ho

02107475

00264533

GILBERT HINKLE, SHANOR LLP PO BOX 2068 SANTA FE, NM 87504 DISTRICT I
1625 N. French Dr., Hobbs, N.M. 88240
Phone: (575) 393-6161 Fax: (575) 393-0720
DISTRICT II
811 S. First St., Artesia, N.M. 88210
Phone: (575) 748-1283 Fax: (575) 748-9720
DISTRICT III
1000 Rio Brazos Rd., Aztec, N.M. 87410
Phone: (505) 334-6178 Fax: (505) 334-6170
DISTRICT IV
1220 S. St. Francis Dr., Santa Fe, N.M. 87605
Phone: (505) 476-3460 Fax: (505) 476-3482

State of New Mexico
Energy, Minerals & Natural Resources Department

OIL CONSERVATION DIVISION 1220 South St. Francis Dr. Santa Fe, N.M. 87505 Form C-102
Revised August 1, 2011
Submit one copy to appropriate
District Office

☐ AMENDED REPORT

WELL LOCATION AND ACREAGE DEDICATION PLAT

¹ API Number	*Pool Code 55640	*Pool Name Scharb; Wolfcamp
*Property Code	Property Name Foxtall E2 05 32 W1 St	ate Com 1H
⁷ OGRID No. 328449	Operator Name Catena Resources Oper	*Elevation 3848

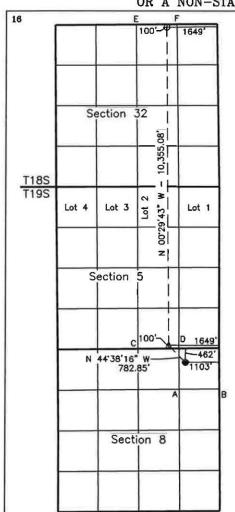
10 Surface Location

UL or lot no.	Section	Township	Range	Lot Idn	Feet from the	North/South line	Feet from the	East/West line	County
Α	8	19 S	35 E		462	North	1103	East	Lea

11 Rottom Hole Location If Different From Surface

UL or lot no.	Section	Township	Range	Lot Idn	Feet from the	North/South line	Feet from the	East/West line	County
В	32	18 \$	35 E		100	North	1649	East	Lea
Dedicated Acre	9		15 Joint or	Infill 16 Co	nsolidation Code	15 Order No.			
640									

NO ALLOWABLE WILL BE ASSIGNED TO THIS COMPLETION UNTIL ALL INTERESTS HAVE BEEN CONSOLIDATED OR A NON-STANDARD UNIT HAS BEEN APPROVED BY THE DIVISION



SCALE: 1"=3000'
Legend:

Surface Location
 Bottom Hole Location
 First Take Point (FTP)

SURFACE LOCATION NAD 83 NME Y=612594.00 N X=805561.93 E LAT.=32.6811259* N LONG.=103.4745680* W

100° FSL, 1649° FEL SEC. 5, T19S, R35E NAD 83 NME Y=613151.04 N X=805011.89 E LAT.=32.6826691° N LONG.=103.4763409° W

FIRST TAKE POINT

BOTTOM HOLE LOCATION NAD 83 NME Y=623505.74 N X=804922.37 E LAT.=32.7111298 N LONG.=103.4763599 W

CORNER COORDINATES TABLE NAD 83 NME

CORNER COORDINATES TABLE NAD 83 NME

A - LAT.=32.6787486' N, LONG.=103.4752660' W B - LAT.=32.6787520' N, LONG.=103.4709828' W C - LAT.=32.6823921' N, LONG.=103.4795518' W D - LAT.=32.6823949' N, LONG.=103.4752678' W E - LAT.=32.7114056' N, LONG.=103.4752678' W F - LAT.=32.7114044' N, LONG.=103.4752926' W 17 OPERATOR CERTIFICATION

I hereby certify that the information contained herein is true and complete to the best of my knowledge and believed, and that this organization either owns a working interest or unleased mineral interest in the land including the proposed bottom hole location or has a right to drill this well at this location pursuant to a contract with an owner of such a mineral or working interest, or to a valuntary pooling agreement or a compulsory pooling order heretofore entered by the division.

Signature Date

Cato Clark, VP Land

clark@catenares.com

E-meil Address

18 SURVEYOR CERTIFICATION

I hereby certify that the well location shown on this plat was plotted from field notes of actual surveys made by m or under my supervision, and that the same is true and correct to the best of my belief.

01/14/22

Date of Survey

Signature and Seal of Professional Surveyor:

PRELIMINARY

Certificate Number

EXHIBIT A-3

Foxtail E2 05 32 W1 State Com 1H Proposed Wolfcamp Spacing Unit Lea County, New Mexico E2 Sections 5-T19S-R35E & 32-T18S-R35E

				e <u></u>	
				Tra	
C-1 D-	(CDO)	05 60700/		CRO 7	TO SAY
Catena Re	esources Operating (CRO)	85.6078%		McC 2	
Dantianta	he Beeled			GWD	3./5%
	be Pooled	7.7977%	C 22		
	Exploration, LLC (McC)		Section 32		
	stern Drilling, Ltd. (GWD)	2.8100% 0.2607%		Tue	ct 2
	ise Galbreath (Open)	0.5214%		CRO	8.5
97.	Family Trust (Open)	0.5214%		CRO	100%
	ora Brady (Open)			Tract 3	1
	K. Miller Trust (Open) dings 1, LLC (Open)	1.5641% 0.8113%		CRO 76.67%	
	oll, II Trust (Open)	0.1056%		McC 13.33%	
IVIAX VV. C	on, ii Trust (Open)	0.1030%		GWD 10%	1
	Total	100.00%		GVVD 1070	
	<u>10tal</u>	100.0070			
				Tract 4	
Tracts				CRO 76.67%	Tract 5
Tract 1	NE/4	Section 32		McC 13.33%	CRO 100%
Tract 2	N/2 SE/4 & SE/4 SE/4	Section 32		GWD 10%	
Tract 3	SW/4 SE/4	Section 32			1
Tract 4	W/2 NE/4	Section 5	Section 5	,	
Tract 5	E/2 NE/4	Section 5			
Tract 6	SE/4	Section 5			1
				¥	
				Tra	a 8 a
				CRO 8	
				OPEN	15.1%
					<u></u>

Catena Resources Operating, LLC Case No. 22630 Supplemental Exhibit A3