STATE OF NEW MEXICO DEPARTMENT OF ENERGY, MINERALS AND NATURAL RESOURCES OIL CONSERVATION DIVISION

APPLICATION OF COLGATE OPERATING, LLC FOR COMPULSORY POOLING, EDDY COUNTY, NEW MEXICO.

CASE NO. 22670-22671

EXHIBIT INDEX

Compulsory Pooling Checklist for Case No. 22670

Compulsory Pooling Checklist for Case No. 22671

Exhibit A	Self-Affirmed Statement of Mark Hadjik
A-1	Application & Proposed Notice of Hearing
A-2	C102s for Wells
A-3	Plat of Tracts, Ownership Interests, Uncommitted Interests to be Pooled
A-4	Sample Well Proposal Letter and AFEs
A-5	Chronology of Contact
Exhibit B	Self-Affirmed Statement of David DaGian for Case No. 22670
B-1	Regional Locator Map
B-2	Cross-Section Locator Map
B-3	Wolfcamp – Structure Map
B-4	Structural Cross-Section
B-5	Stratigraphic Cross-Section
B-6	Gun Barrel Development Plan
Exhibit C	Self-Affirmed Statement of David DaGian for Case No. 22671
C-1	Regional Locator Map

C-2	Cross-Section Locator Map
C-3	Wolfcamp – Structure Map
C-4	Structural Cross-Section
C-5	Stratigraphic Cross-Section
C-6	Gun Barrel Development Plan
Exhibit D	Affidavit of Dana S. Hardy
D-1	Sample Notice Letter to All Interested Parties
D-2	Chart of Notice to All Interested Parties and Certified Mail Receipts
D-3	Sample Notice Letter to All Overriding Royalty Interest Owners
D-4	Chart of Notice to All Overriding Royalty Interest Owners and Certified Mail Receipts
D-5	Affidavits of Publication for March 18, 2022 and April 6, 2022

Received by OCD: 4/19/2022 4:58:00 PM

COMPULSORY POOLING APPLICATION CHECKLIST

ALL INFORMATION IN THE APPLICATION MUST BE SUPPORTED BY SIGNED AFFIDAVITS

ALL INFORMATION IN THE APPLICATION N	/JUST BE SUPPORTED BY SIGNED AFFIDAVITS
Case No.:	22670
Hearing Date:	4/21/2022
Applicant	Colgate Operating, LLC
Designated Operator & OGRID	371449
Applicant's Counsel	Hinkle Shanor LLP
Case Title	Application of Colgate Operating, LLC for Compulsory Pooling,
	Eddy County, New Mexico
Entries of Appearance/Intervenors	N/A
Well Family	Uluru
Formation/Pool	
Formation Name(s) or Vertical Extent	Wolfcamp
Primary Product (Oil or Gas)	Oil
Pooling this vertical extent	Wolfcamp
Pool Name and Pool Code	East WC Burton Flat East, Upper Wolfcamp (98315)
Well Location Setback Rules	Statewide
Spacing Unit Size	320-acre
Spacing Unit	
Type (Horizontal/Vertical)	Horizontal
Size (Acres)	320-acre
Building Blocks	quarter-quarter
Orientation	Laydown
Description: TRS/County	N/2S/2 of Sections 35 and 36, Township 19 South, Range 28 East,
bescription: 11.57 country	Eddy County, New Mexico
Standard Horizontal Well Spacing Unit (Y/N), If No,	Yes
describe	
Other Situations	
Depth Severance: Y/N. If yes, description	No
Proximity Tracts: If yes, description	No
Proximity Defining Well: if yes, description	N/A
Well(s)	
Name & API (if assigned), surface and bottom hole	Add wells as needed
location, footages, completion target, orientation,	Add Wells as ficeaca
completion status (standard or non-standard)	
Well #1	Uluru 35 Fed State Com 202H (API # pending)
	SHL: 703' FSL, 978' FWL (Unit M) of Section 35, T19S-R28E
	BHL: 2310' FSL & 10' FEL (Unit II) of Section 36, T19S-R28E
	Completion Target: Wolfcamp (Approximately 8929' TVD)
	Completion rarget. Worldamp (Approximately 8929 170) Completion status: Standard
Horizontal Well First and Last Take Points	Exhibit A-2
Completion Target (Formation, TVD and MD)	Exhibit A-2 Exhibit A-4
AFE Capex and Operating Costs	EXHIBIT A-4
Drilling Supervision/Month \$	8,000
Production Supervision/Month \$	
•	800 [Validit A
Justification for Supervision Costs Poguested Rick Charge	Exhibit A
Requested Risk Charge	200%
Notice of Hearing	Evhibit A 1
Proposed Notice of Hearing	Exhibit A-1
Proof of Mailed Notice of Hearing (20 days before	
hearing)	Exhibit D-2, D-4

reived by OCD: 4/19/2022 4:58:00 PM	Page 4 of 177
Proof of Published Notice of Hearing (10 days before	
hearing)	Exhibit D-5
Ownership Determination	
Land Ownership Schematic of Spacing Unit	Exhibit A-3
Tract List (including lease numbers & owners)	Exhibit A-3
Pooled Parties (including ownership type)	Exhibit A-3
Unlocatable Parties to be Pooled	Exhibit A-3
Ownership Depth Severance	N/A
Joinder	
Sample Copy of Proposal Letter	Exhibit A-4
List of Interest Owners (ie Exhibit A of JOA)	Exhibit A-3
Chronology of Contact with Non-Joined Working Interests	Exhibit A-5
Overhead Rates In Proposal Letter	Exhibit A-4
Cost Estimate to Drill and Complete	Exhibit A-4
Cost Estimate to Equip Well	Exhibit A-4
Cost Estimate for Production Facilities	Exhibit A-4
Geology	
Summary (including special considerations)	Exhibit B
Spacing Unit Schematic	Exhibit B-1
Gunbarrel/Lateral Trajectory Schematic	Exhibit B-6
Well Orientation (with rationale)	Exhibit B
Target Formation	Exhibit B
HSU Cross Section	Exhibit B-5
Depth Severance Discussion	N/A
Forms, Figures and Tables	
C-102	Exhibit A-2
Tracts	Exhibit A-3
Summary of Interests, Unit Recapitulation (Tracts)	Exhibit A-3
General Location Map (including basin)	Exhibit B-1
Well Bore Location Map	Exhibit B-1
Structure Contour Map - Subsea Depth	Exhibit B-3
Cross Section Location Map (including wells)	Exhibit B-2
Cross Section (including Landing Zone)	Exhibit B-5
Additional Information	
CERTIFICATION: I hereby certify that the information	
provided in this checklist is complete and accurate.	
Printed Name (Attorney or Party Representative):	Dana S. Hardy
Signed Name (Attorney or Party Representative):	/s/ Dana S. Hardy
Date:	4/19/2022

Received by OCD: 4/19/2022 4:58:00 PM

COMPULSORY POOLING APPLICATION CHECKLIST

ALL INFORMATION IN THE APPLICATION MUST BE SUPPORTED BY SIGNED AFFIDAVITS

ALL INFORMATION IN THE APPLICATION N	/IUST BE SUPPORTED BY SIGNED AFFIDAVITS
Case No.:	22671
Hearing Date:	4/21/2022
Applicant	Colgate Operating, LLC
Designated Operator & OGRID	371449
Applicant's Counsel	Hinkle Shanor LLP
Case Title	Application of Colgate Operating, LLC for Compulsory Pooling,
	Eddy County, New Mexico
Entries of Appearance/Intervenors	N/A
Well Family	Uluru
Formation/Pool	
Formation Name(s) or Vertical Extent	Wolfcamp
Primary Product (Oil or Gas)	Oil
Pooling this vertical extent	Wolfcamp
Pool Name and Pool Code	East WC Burton Flat East, Upper Wolfcamp (98315)
Well Location Setback Rules	Statewide
Spacing Unit Size	320-acre
Spacing Unit	
Type (Horizontal/Vertical)	Horizontal
Size (Acres)	320-acre
Building Blocks	quarter-quarter
Orientation	Laydown
Description: TRS/County	S/2S/2 of Sections 35 and 36, Township 19 South, Range 28 East,
Description: 11(3) county	Eddy County, New Mexico
Standard Horizontal Well Spacing Unit (Y/N), If No,	Yes
describe	
Other Situations	
Depth Severance: Y/N. If yes, description	No
Proximity Tracts: If yes, description	No
Proximity Tracts: If yes, description Proximity Defining Well: if yes, description	N/A
Well(s)	
Name & API (if assigned), surface and bottom hole	Add wells as needed
location, footages, completion target, orientation,	Add Wells as fielded
completion status (standard or non-standard)	
Well #1	Uluru 35 Fed State Com 203H (API # pending)
VVCII #1	SHL: 431' FSL, 560' FEL (Unit P) of Section 34, T19S-R28E
	BHL: 990' FSL & 10' FEL (Unit P) of Section 36, T19S-R28E
	Completion Target: Wolfcamp (Approximately 8914' TVD)
Harizantal Wall First and Last Taka Daints	Completion status: Standard
Horizontal Well First and Last Take Points Completion Target (Formation, TVD and MD)	Exhibit A-2
Completion Target (Formation, TVD and MD)	Exhibit A-4
AFE Capex and Operating Costs Drilling Supervision / Month S	9.000
Drilling Supervision/Month \$	8,000
Production Supervision/Month \$	800 Evhibit A
Justification for Supervision Costs	Exhibit A
Requested Risk Charge	200%
Notice of Hearing	Γνρίρ:+ Λ 1
Proposed Notice of Hearing	Exhibit A-1
Proof of Mailed Notice of Hearing (20 days before	
hearing)	Exhibits D-2, D-4

eived by OCD: 4/19/2022 4:58:00 PM	Page 6 of 177
Proof of Published Notice of Hearing (10 days before	
hearing)	Exhibit D-5
Ownership Determination	
Land Ownership Schematic of Spacing Unit	Exhibit A-3
Tract List (including lease numbers & owners)	Exhibit A-3
Pooled Parties (including ownership type)	Exhibit A-3
Unlocatable Parties to be Pooled	Exhibit A-3
Ownership Depth Severance	N/A
Joinder	
Sample Copy of Proposal Letter	Exhibit A-4
List of Interest Owners (ie Exhibit A of JOA)	Exhibit A-3
Chronology of Contact with Non-Joined Working Interests	Exhibit A-5
Overhead Rates In Proposal Letter	Exhibit A-4
Cost Estimate to Drill and Complete	Exhibit A-4
Cost Estimate to Equip Well	Exhibit A-4
Cost Estimate for Production Facilities	Exhibit A-4
Geology	
Summary (including special considerations)	Exhibit C
Spacing Unit Schematic	Exhibit C-1
Gunbarrel/Lateral Trajectory Schematic	Exhibit C-6
Well Orientation (with rationale)	Exhibit C
Target Formation	Exhibit C
HSU Cross Section	Exhibit C-5
Depth Severance Discussion	N/A
Forms, Figures and Tables	
C-102	Exhibit A-2
Tracts	Exhibit A-3
Summary of Interests, Unit Recapitulation (Tracts)	Exhibit A-3
General Location Map (including basin)	Exhibit C-1
Well Bore Location Map	Exhibit C-1
Structure Contour Map - Subsea Depth	Exhibit C-3
Cross Section Location Map (including wells)	Exhibit C-2
Cross Section (including Landing Zone)	Exhibit C-5
Additional Information	
CERTIFICATION: I hereby certify that the information	
provided in this checklist is complete and accurate.	
provided in this checklist is complete and accurate.	
Printed Name (Attorney or Party Representative):	Dana S. Hardy
Signed Name (Attorney or Party Representative):	/s/ Dana S. Hardy
Date:	4/19/2022
	•

STATE OF NEW MEXICO DEPARTMENT OF ENERGY, MINERALS AND NATURAL RESOURCES OIL CONSERVATION DIVISION

APPLICATIONS OF COLGATE OPERATING, LLC FOR COMPULSORY POOLING, EDDY COUNTY, NEW MEXICO.

CASE NOS. 22670-22671

SELF-AFFIRMED STATEMENT OF MARK HAJDIK

- 1. I am a landman at Colgate Operating, LLC ("Colgate") and am over 18 years of age. I have personal knowledge of the matters addressed herein and am competent to provide this Self-Affirmed Statement. I have previously testified before the New Mexico Oil Conservation Division ("Division") and my credentials as an expert in petroleum land matters were accepted and made a matter of record.
- 2. I am familiar with the land matters involved in the above-referenced cases. Copies of Colgate's applications and proposed hearing notices are attached as **Exhibit A-1**.
- 3. None of the parties proposed to be pooled in these cases indicated opposition to these matters proceeding by affidavit, therefore I do not expect any opposition at hearing.

4. In Case No. 22670:

- a. Colgate applies for an order pooling all uncommitted interests in the WC Burton Flat East, Upper Wolfcamp Pool (Code 98315) within the Wolfcamp formation underlying a 320-acre, more or less, standard horizontal spacing unit comprised of the N/2S/2 of Sections 35 and 36, Township 19 South, Range 28 East, Eddy County, New Mexico ("Unit").
- b. The Unit will be dedicated to the Uluru 35 Fed State Com 202H well which will be horizontally drilled from a surface hole location in the SW/4SW/4 (Unit M) of Section 35 to a bottom hole location in the NE/4SE/4 (Unit I) of Section 36.

Colgate Operating, LLC Case Nos. 22670-22671 Exhibit A

5. In Case No. 22671:

- a. Colgate applies for an order pooling all uncommitted interests in the WC Burton Flat East, Upper Wolfcamp Pool (Code 98315) within the Wolfcamp formation underlying a 320-acre, more or less, standard horizontal spacing unit comprised of the S/2S/2 of Sections 35 and 36, Township 19 South, Range 28 East, Eddy County, New Mexico ("Unit").
- b. The Unit will be dedicated to the Uluru 35 Fed State Com 203H well which will be horizontally drilled from a surface hole location in the SE/4SE/4 (Unit P) of Section 35 to a bottom hole location in the SE/4SE/4 (Unit P) of Section 36.
- 6. The completed intervals of the Wells will be orthodox.
- 7. **Exhibit A-2** contains the C-102s for the Wells.
- 8. **Exhibit A-3** contains plats identifying ownership by tract in the Units. This exhibit also includes any applicable lease numbers, unit recapitulations, and the interests Colgate seeks to pool highlighted in yellow. It also identifies any unlocatable parties.
- 9. **Exhibit A-4** contains a sample well proposal letter and AFEs sent to working interest owners for the Wells. The estimated costs reflected on the AFEs are fair and reasonable and comparable to the cost of other wells of similar depth and length drilled in the subject formation in the area.
- 10. Colgate has conducted a diligent search of all county public records including phone directories and computer databases.
- 11. In my opinion, Colgate made a good-faith effort to reach voluntary joinder of uncommitted interests in the Wells as indicated by the chronology of contact described in **Exhibit A-5**.

- 12. Colgate requests overhead and administrative rates of \$8,000 per month while the Wells are being drilled and \$800 per month while the Wells are producing. These rates are fair and are comparable to the rates charged by Colgate and other operators in the vicinity.
- 13. The attached exhibits were either prepared by me or under my supervision or were compiled from company business records.
- 14. In my opinion, the granting of Colgate's applications would serve the interests of conservation, the protection of correlative rights, and the prevention of waste.
- 15. I understand this Self-Affirmed Statement will be used as written testimony in the subject cases. I affirm that my testimony in paragraphs 1 through 14 above is true and correct and is made under penalty of perjury under the laws of the State of New Mexico. My testimony is made as of the date handwritten next to my signature below.

<u>/s/ Mark Hajdik</u> Mark Hajdik 4/19/21 Date

STATE OF NEW MEXICO DEPARTMENT OF ENERGY, MINERALS AND NATURAL RESOURCES OIL CONSERVATION DIVISION

APPLICATION OF COLGATE OPERATING, LLC COMPANY FOR COMPULSORY POOLING, EDDY COUNTY, NEW MEXICO.

CASE NO. 22670

AMENDED APPLICATION

Pursuant to NMSA § 70-2-17, Colgate Operating, LLC (OGRID No. 371449) ("Applicant") applies for an order pooling all uncommitted interests in the Wolfcamp formation underlying a 320-acre, more or less, standard horizontal spacing unit comprised of the N/2S/2 of Sections 35 and 36, Township 19 South, Range 28 East, Eddy County, New Mexico ("Unit"). In support of its application, Applicant states:

- 1. Applicant is a working interest owner in the Unit and has the right to drill wells thereon.
- 2. The Unit will be dedicated to the **Uluru 35 Fed State Com 202H** well which will be horizontally drilled from a surface hole location in the SW/4SW/4 (Unit M) of Section 35 to a bottom hole location in the NE/4SE/4 (Unit I) of Section 36.
 - 3. The completed interval of the Well will be orthodox.
- 4. Applicant has undertaken diligent, good-faith efforts to obtain voluntary agreements from all interest owners to participate in the drilling of the Well but has been unable to obtain voluntary agreements from all interest owners.
- 5. The pooling of uncommitted interests will avoid the drilling of unnecessary wells, prevent waste, and protect correlative rights.
- 6. In order to allow Applicant to obtain its just and fair share of the oil and gas underlying the subject lands, all uncommitted mineral interests in the Unit should be pooled and Applicant should be designated the operator of the Well and Unit.

Colgate Operating, LLC Case Nos. 22670-22671 Exhibit A-1 WHEREFORE, Applicant requests this application be set for hearing on April 7, 2022, and that after notice and hearing, the Division enter an order:

- A. Pooling all uncommitted interests in the Unit;
- B. Approving the Well in the Unit;
- C. Designating Applicant as operator of the Unit and the Well to be drilled thereon;
- D. Authorizing Applicant to recover its costs of drilling, equipping and completing the
 Well;
- E. Approving the actual operating charges and costs of supervision while drilling and after completion, together with a provision adjusting the rates pursuant to the COPAS accounting procedures; and
- F. Imposing a 200% penalty for the risk assumed by Applicant in drilling and completing the Well against any working interest owner who does not voluntarily participate in the drilling of the Well.

Respectfully submitted,

HINKLE SHANOR LLP

/s/ Dana S. Hardy

Dana S. Hardy

Michael Rodriguez

Jaclyn M. McLean

P.O. Box 2068

Santa Fe, NM 87504-2068

Phone: (505) 982-4554

dhardy@hinklelawfirm.com

mrodriguez@hinklelawfirm.com

jmclean@hinklelawfirm.com

Counsel for Colgate Operating, LLC

Application of Colgate Operating, LLC for Compulsory Pooling, Eddy County, New Mexico. Applicant applies for an order pooling all uncommitted interests in the Wolfcamp formation underlying a 320-acre, more or less, standard horizontal spacing unit comprised of the N/2S/2 of Sections 35 and 36, Township 19 South, Range 28 East, Eddy County, New Mexico ("Unit"). The Unit will be dedicated to the Uluru 35 Fed State Com 202H well which will be horizontally drilled from a surface hole location in the SW/4SW/4 (Unit M) of Section 35 to a bottom hole location in the NE/4SE/4 (Unit I) of Section 36. Also to be considered will be the cost of drilling and completing the Well and the allocation of the costs, the designation of Applicant as the operator of the Well, and a 200% charge for the risk involved in drilling and completing the Well. The Well is located approximately 12 miles northeast of Carlsbad, New Mexico.

STATE OF NEW MEXICO DEPARTMENT OF ENERGY, MINERALS AND NATURAL RESOURCES OIL CONSERVATION DIVISION

APPLICATION OF COLGATE OPERATING, LLC COMPANY FOR COMPULSORY POOLING, EDDY COUNTY, NEW MEXICO.

CASE NO. 22671

SECOND AMENDED APPLICATION

Pursuant to NMSA § 70-2-17, Colgate Operating, LLC (OGRID No. 371449) ("Applicant") applies for an order pooling all uncommitted interests in the Wolfcamp formation underlying a 320-acre, more or less, standard horizontal spacing unit comprised of the S/2S/2 of Sections 35 and 36, Township 19 South, Range 28 East, Eddy County, New Mexico ("Unit"). In support of its application, Applicant states:

- 1. Applicant is a working interest owner in the Unit and has the right to drill wells thereon.
- 2. The Unit will be dedicated to the **Uluru 35 Fed State Com 203H** well which will be horizontally drilled from a surface hole location in the SW/4SW/4 (Unit P) of Section 35 to a bottom hole location in the SE/4SE/4 (Unit P) of Section 36.
 - 3. The completed interval of the Well will be orthodox.
- 4. Applicant has undertaken diligent, good-faith efforts to obtain voluntary agreements from all interest owners to participate in the drilling of the Well but has been unable to obtain voluntary agreements from all interest owners.
- 5. The pooling of uncommitted interests will avoid the drilling of unnecessary wells, prevent waste, and protect correlative rights.
- 6. In order to allow Applicant to obtain its just and fair share of the oil and gas underlying the subject lands, all uncommitted mineral interests in the Unit should be pooled and Applicant should be designated the operator of the Well and Unit.

WHEREFORE, Applicant requests this application be set for hearing on April 7, 2022, and that after notice and hearing, the Division enter an order:

- A. Pooling all uncommitted interests in the Unit;
- В. Approving the Well in the Unit;
- C. Designating Applicant as operator of the Unit and the Well to be drilled thereon;
- D. Authorizing Applicant to recover its costs of drilling, equipping and completing the Well;
- E. Approving the actual operating charges and costs of supervision while drilling and after completion, together with a provision adjusting the rates pursuant to the COPAS accounting procedures; and
- F. Imposing a 200% penalty for the risk assumed by Applicant in drilling and completing the Well against any working interest owner who does not voluntarily participate in the drilling of the Well.

Respectfully submitted,

HINKLE SHANOR LLP

/s/ Dana S. Hardy

Dana S. Hardy

Michael Rodriguez

Jaclyn M. McLean

P.O. Box 2068

Santa Fe, NM 87504-2068

Phone: (505) 982-4554

dhardy@hinklelawfirm.com

mrodriguez@hinklelawfirm.com

jmclean@hinklelawfirm.com

Counsel for Colgate Operating, LLC

Application of Colgate Operating, LLC for Compulsory Pooling, Eddy County, New Mexico. Applicant applies for an order pooling all uncommitted interests in the Wolfcamp formation underlying a 320-acre, more or less, standard horizontal spacing unit comprised of the S/2S/2 of Sections 35 and 36, Township 19 South, Range 28 East, Eddy County, New Mexico ("Unit"). The Unit will be dedicated to the Uluru 35 Fed State Com 203H well which will be horizontally drilled from a surface hole location in the SE/4SE/4 (Unit P) of Section 35 to a bottom hole location in the SE/4SE/4 (Unit P) of Section 36. Also to be considered will be the cost of drilling and completing the Well and the allocation of the costs, the designation of Applicant as the operator of the Well, and a 200% charge for the risk involved in drilling and completing the Well. The Well is located approximately 12 miles northeast of Carlsbad, New Mexico.

<u>District I</u>
1625 N. French Dr., Hobbs, NM 88240
Phone: (575) 393-6161 Fax: (575) 393-0720
<u>District II</u>

811 S. First St., Artesia, NM 88210 Phone: (575) 748-1283 Fax: (575) 748-9720 <u>District III</u> 1000 Rio Brazos Road, Aztec, NM 87410 Phone: (505) 334-6178 Fax: (505) 334-6170

1220 S. St. Francis Dr., Santa Fe, NM 87505 Phone: (505) 476-3460 Fax: (505) 476-3462 State of New Mexico
Energy, Minerals & Natural Resources Department
OIL CONSERVATION DIVISION
1220 South St. Francis Dr.
Santa Fe, NM 87505

Form C-102 Revised August 1, 2011 Submit one copy to appropriate District Office

☐ AMENDED REPORT

WELL LOCATION AND ACREAGE DEDICATION PLAT

1 API Numbe	r	2 Pool Code 98315	East WC Burton Flat East, Upper Wolfcamp		
4 Property Code		5 Pı ULURU 3:	6 Well Number 202H		
7 OGRID No. 371449			perator Name TE ENERGY LLC	9 Elevation 3297'	


¹⁰ Surface Location

UL or lot no.	Section	Township	Range	Lot Idn	Feet from the	North/South line	Feet from the	East/West line	County
M	35	19-S	28-E		703'	SOUTH	978'	WEST	EDDY
¹¹ Bottom Hole Location If Different From Surface									
UL or lot no.	Section	Township	Range	Lot Idn	Feet from the	North/South line	Feet from the	East/West line	County
т т	36	19-5	28_E		2310'	SOUTH	10'	EAST	EDDY

 I
 36
 19-S
 28-E
 2310'
 SOUTH
 10'
 EAST

 12 Dedicated Acres 320
 13 Joint or Infill 320
 14 Consolidation Code 15 Order No.
 15 Order No.

No allowable will be assigned to this completion until all interests have been consolidated or a non-standard unit has been approved by the division



Colgate Operating, LLC

Released to Imaging: 4/20/2022 8:08:28 AM Exhibit A-2

<u>District I</u>
1625 N. French Dr., Hobbs, NM 88240
Phone: (575) 393-6161 Fax: (575) 393-0720
<u>District II</u>

811 S. First St., Artesia, NM 88210

Phone: (575) 748-1283 Fax: (575) 748-9720 <u>District III</u> 1000 Rio Brazos Road, Aztec, NM 87410 Phone: (505) 334-6178 Fax: (505) 334-6170

1220 S. St. Francis Dr., Santa Fe, NM 87505 Phone: (505) 476-3460 Fax: (505) 476-3462

State of New Mexico Energy, Minerals & Natural Resources Department OIL CONSERVATION DIVISION 1220 South St. Francis Dr. Santa Fe, NM 87505

Form C-102 Revised August 1, 2011 Submit one copy to appropriate District Office

☐ AMENDED REPORT

WELL LOCATION AND ACREAGE DEDICATION PLAT

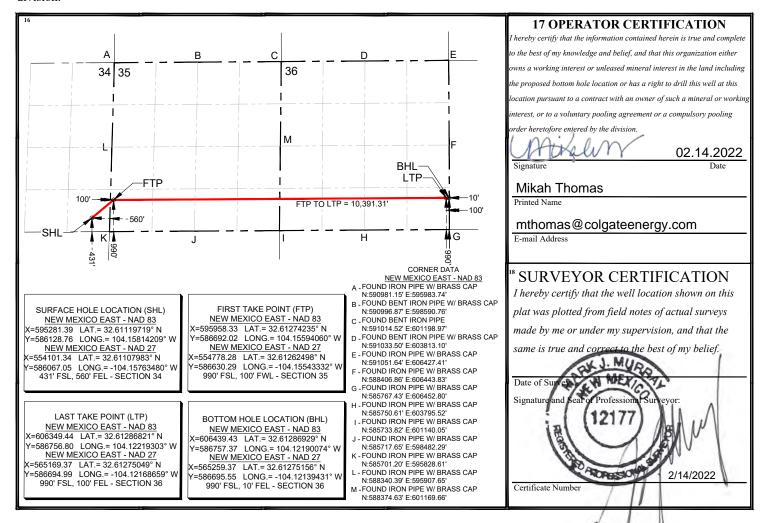
1 API Numbe	nber 2 Pool Code		3 Pool Name				
		98315	East WC Burton Flat East, U	pper Wolfcamp			
4 Property Code		5 Pı	6 Well Number				
		ULURU 35	203H				
7 OGRID No.		8 O ₁	perator Name	9 Elevation			
371449		COLGA	COLGATE ENERGY LLC				

¹⁰ Surface Location

	UL or lot no.	Section	Township	Range	Lot Idn	Feet from the	North/South line	Feet from the	East/West line	County
	P	34	19-S	28-E		431'	SOUTH	560'	EAST	EDDY
-	¹¹ Bottom Hole Location If Different From Surface									
UL or lot no. Section Township Range Lot Idn Feet from the North/South line Feet from the East/West line Cou								111 2 171 111 1		
	UL or lot no.	Section	Township						East/West line	County

12 Dedicated Acres | 13 Joint or Infill | 14 Consolidation Code | 15 Order No. | 320

No allowable will be assigned to this completion until all interests have been consolidated or a non-standard unit has been approved by the division.



Received by OCD: 4/19/2022 4:58:00 PM

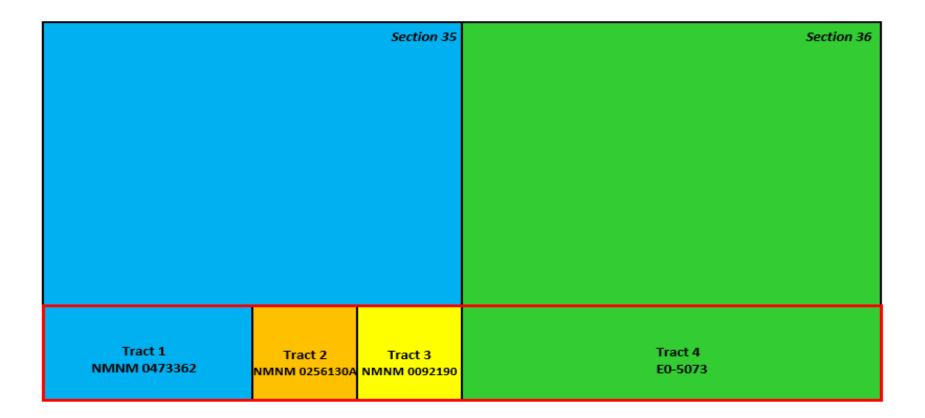
ULURU 35 FED STATE COM 203H (S/2S/2 Sec 35 & 36 Wolfcamp)							
WI OWNER	WI	Net Ac	Tract No	FORCE POOL INTEREST			
Colgate Production, LLC	82.1637%	262.924	1, 2, 3, 4	Operator			
Harvard Exploration Company	2.3438%	7.5	1	Yes			
Michael Harrison Moore, Trustee of the Michael Harrison Moore	1.6113%	5.15625	1	Yes			
Richard Lyons Moore, Trustee of the Richard Lyons Moore 2006 Trust under the Third Amendment and Restatement of the Moore Revocable Trust Agreement dated December 15, 1998	1.6113%	5.15625	1	Yes			
Lawrence O. Price (Unlocatable)	1.5472%	4.95117	1	Yes			
EnPlat III, LLC	1.5625%	5	1	Yes			
Charles Eugene Cooper and DeAnn Hutson, Co-Trustees of the C	1.1719%	3.75	1	Yes			
Cheron Oil & Gas Company, Inc.	0.9521%	3.04688	1	No			
Dorsar Investment Company	0.5859%	1.87501	1	Yes			
Abbejane Masterson Bates	0.5859%	1.875	1	No			
JCJ Investments, LLC	0.5859%	1.875	1	No			
Krista Alicen Stephenson, Trustee of the Krista Alicen Stephenson Trust	0.5859%	1.875	1	No			
Harry M. Frank, Jr. (Unlocatable)	0.5859%	1.875	1	Yes			
Mallory L. Miller, Jr.	0.4036%	1.29167	1	No			
Patricia Louis Miller	0.4036%	1.29167	1	Yes			
Paul Burke Miller	0.4036%	1.29167	1	Yes			
Virginia B. Dean	0.4492%	1.4375	1	Yes			
Virginia B. Dean, Clinton H. Dean, Jr., and Robert Russell Dean, Co-Trustees of the Clinton H. Dean Testamentary Trust	0.2246%	0.71875	1	Yes			
Clinton H. Dean, Jr.	0.2995%	0.95834	1	Yes			
Michael C. Dean	0.2995%	0.95834	1	Yes			
Robert R. Dean	0.2995%	0.95834	1	Yes			
John B. Meaders	0.2930%	0.9375	1	Yes			
Pregler Oil Company, LLC	0.2197%	0.70312	1	Yes			
Beaird Mineral Interest, LP	0.5859%	1.87499	1	No			

Colgate Operating, LLC Case Nos. 22670-22671 Exhibit A-3

Virginia B. Dean, Clinton H. Dean, Jr., and Robert Russell Dean,	0.2246%	0.71875	1	Yes
	100%	320		

Lessee of Record	WI	Net Ac	Tract No	FORCE POOL INTEREST
Estate of DW Underwood	None	None	1	Yes
Estate of JC Williamson	None	None	1	Yes
Oxy USA Inc.	None	None	2, 3	Yes
Mewbourne Oil Company	None	None	4	Yes

Uluru 35 Fed State Com Tract Details



ORRI Owners
Colgate Royalties, LP
Duane D. Anderson, as his separate property
Mark and Paula McClellan, husband and wife
Ross and Kandace McClellan, husband and wife
Frank J. Pisor, Jr., as his separate property
D. Lloyd Henderson
EnPlat III, LLC
Thomas B. Lemann and wife, Barbara Lemann
J.M. Dunbar and wife, Amanda Dunbar
Harvey S. Apple and wife, Carolyn Apple
George W. Strake, Jr., marital status unknown
SMAC Oil Limited Partnership
CMP Viva LP
Catherine F. Sweeney, separate property
BCRK, an Oklahoma Limited Partnership
ExxonMobil Corporation
Red Rock Royalty Limited Partnership
Virginia K. Edelson, Trustee
Laura K. Gibbs
Elsie F. Henderson, separate property
Maylon S. Baker, marital status unknown
Sharron Wolfenbarger Jones, separate property
John D. Keslar, separate property
David R. Conley, marital status unknown
R.N. Hillin, marital status unknown
Marsha Cope Huie, for the Estate of Ralph E. Williamson
Karl F. Koch, marital status unknown

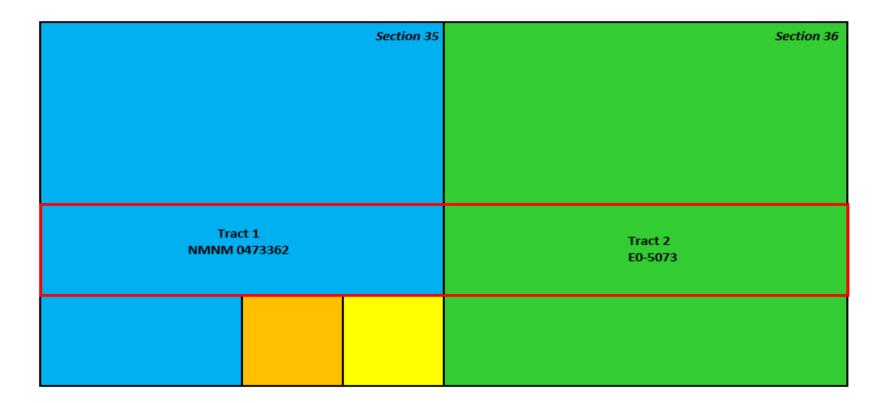
Received by OCD: 4/19/2022 4:58:00 PM

ULURU 35 FED STATE COM 202H (N/2S/2 Sec 35 & 36 Wolfcamp)						
WI OWNER	WI	Net Ac	Tract No	FORCE POOL INTEREST		
Colgate Production, LLC	82.0447%	262.543	1, 2	Operator		
Harvard Exploration Company	2.3438%	7.5	1	Yes		
Michael Harrison Moore, Trustee of the Michael Harr	1.6113%	5.15625	1	Yes		
Richard Lyons Moore, Trustee of the Richard Lyons Moore 2006 Trust under the Third Amendment and Restatement of the Moore Revocable Trust Agreement dated December 15, 1998	1.6113%	5.15625	1	Yes		
Lawrence O. Price (Unlocatable)	1.6663%	5.33203	1	Yes		
EnPlat III, LLC	1.5625%	5	1	Yes		
Charles Eugene Cooper and DeAnn Hutson, Co-Trus	1.1719%	3.75	1	Yes		
Cheron Oil & Gas Company, Inc.	0.9521%	3.04688	1	No		
Dorsar Investment Company	0.5859%	1.87501	1	Yes		
Abbejane Masterson Bates	0.5859%	1.875	1	No		
JCJ Investments, LLC	0.5859%	1.875	1	No		
Krista Alicen Stephenson, Trustee of the Krista Alicen Stephenson Trust	0.5859%	1.875	1	No		
Harry M. Frank, Jr.	0.5859%	1.875	1	Yes		
Mallory L. Miller, Jr.	0.4036%	1.29167	1	No		
Patricia Louis Miller	0.4036%	1.29167	1	Yes		
Paul Burke Miller	0.4036%	1.29167	1	Yes		
Virginia B. Dean	0.4492%	1.4375	1	Yes		
Virginia B. Dean, Clinton H. Dean, Jr., and Robert Russell Dean, Co-Trustees of the Clinton H. Dean Testamentary Trust	0.4492%	1.4375	1	Yes		
Clinton H. Dean, Jr.	0.2995%	0.95834	1	Yes		
Michael C. Dean	0.2995%	0.95834	1	Yes		
Robert R. Dean	0.2995%	0.95834	1	Yes		
John B. Meaders	0.2930%	0.9375	1	Yes		
Pregler Oil Company, LLC	0.2197%	0.70312	1	Yes		

Beaird Mineral Interest, LP	0.5859%	1.87499	1	No
	100%	320		

Lessee of Record	WI	Net Ac	Tract No	FORCE POOL INTEREST
Estate of DW Underwood	None	None	1	Yes
Estate of JC Williamson	None	None	1	Yes
Oxy USA Inc.	None	None	1	Yes
Mewbourne Oil Company	None	None	2	Yes

Uluru 35 Fed State Com Tract Details



ORRI Owners
Colgate Royalties, LP
Duane D. Anderson, as his separate property
Mark and Paula McClellan, husband and wife
Ross and Kandace McClellan, husband and wife
Frank J. Pisor, Jr., as his separate property
EnPlat III, LLC
George W. Strake, Jr., marital status unknown
SMAC Oil Limited Partnership
CMP Viva LP
Catherine F. Sweeney, separate property
BCRK, an Oklahoma Limited Partnership
ExxonMobil Corporation
Red Rock Royalty Limited Partnership
Virginia K. Edelson, Trustee
Laura K. Gibbs
Elsie F. Henderson, separate property
Maylon S. Baker, marital status unknown
Sharron Wolfenbarger Jones, separate property
John D. Keslar, separate property
David R. Conley, marital status unknown

R.N. Hillin, marital status unknown



February 4, 2022 Via Certified Mail

Dome Petroleum Corp. ATTN: Outside Operated JV PO Box 940970 Houston, TX 77094

RE: Uluru 35 Fed State Com – Well Proposals

Section 35: All, Section 36: All, T19S-R28E, Bone Spring and Wolfcamp Formation

Eddy County, New Mexico

To Whom It May Concern:

Colgate Operating, LLC, as operator for Colgate Production, LLC ("Colgate"), hereby proposes the drilling and completion of the following eleven (11) wells, the Uluru 35 Fed State Com 121H, 122H, 123H, 124H, 131H, 132H, 133H, 134H, 201H, 202H, & 203H at the following approximate locations within Township 19 South, Range 28 East:

1. Uluru 35 Fed State Com 121H

SHL: At a legal location in the NW/4NW/4 of Section 35

BHL: 10' FEL & 370' FNL of Section 35 FTP: 100' FWL & 370' FNL of Section 35 LTP: 100' FEL & 370' FNL of Section 35

TVD: 7,524'

TMD: Approximately 12,809'
Proration Unit: N2N2 of Section 35
Targeted Interval: 2nd Bone Spring
Total Cost: See attached AFE

2. Uluru 35 Fed State Com 122H

SHL: At a legal location in the NW/4NW/4 of Section 35

BHL: 10' FEL & 1,889' FNL of Section 35 FTP: 100' FWL & 1,889' FNL of Section 35 LTP: 100' FEL & 1,889' FNL of Section 35

TVD: 7,524'

TMD: Approximately 12,809' Proration Unit: S2N2 of Section 35 Targeted Interval: 2nd Bone Spring Total Cost: See attached AFE

> 300 N. Marienfeld St., Suite 1000, Midland, Texas 79701 P: (432) 695-4222 | F: (432) 695-4063 www.ColgateEnergy.com

Uluru 35 Fed State Com Well Proposal

3. Uluru 35 Fed State Com 123H

SHL: At a legal location in the SE/4 of Section 35

BHL: 10' FEL & 2,032' FSL of Section 35

FTP: 100' FWL & 2,032' FSL of Section 35

LTP: 100' FEL & 2,032' FSL of Section 35

TVD: 7,509'

TMD: Approximately 12,794'

Proration Unit: N2S2 of Section 35

Targeted Interval: 2nd Bone Spring

Total Cost: See attached AFE

4. Uluru 35 Fed State Com 124H

SHL: At a legal location in the SE/4 of Section 35

BHL: 10' FEL & 330' FSL of Section 36

FTP: 100' FWL & 330' FSL of Section 35

LTP: 100' FEL & 330' FSL of Section 36

TVD: 7,509'

TMD: Approximately 17,794'

Proration Unit: S2S2 of Sections 35 & 36

Targeted Interval: 2nd Bone Spring

Total Cost: See attached AFE

5. Uluru 35 Fed State Com 131H

SHL: At a legal location the E/2E/2 of Section 34

BHL: 10' FEL & 990' FNL of Section 36

FTP: 100' FWL & 990' FNL of Section 35

LTP: 100' FEL & 990' FNL of Section 36

TVD: 8,662'

TMD: Approximately 18,947'

Proration Unit: N2N2 of Sections 35 & 36

Targeted Interval: 3rd Bone Spring

Total Cost: See attached AFE

6. Uluru 35 Fed State Com 132H

SHL: At a legal location the E/2E/2 of Section 34

BHL: 10' FEL & 2.310' FNL of Section 36

FTP: 100' FWL & 2,310' FNL of Section 35

LTP: 100' FEL & 2,310' FNL of Section 36

TVD: 8,662'

TMD: Approximately 18,947'

Proration Unit: S2N2 of Sections 35 & 36

Targeted Interval: 3rd Bone Spring Total Cost: See attached AFE

7. Uluru 35 Fed State Com 133H

SHL: At a legal location the E/2E/2 of Section 34

BHL: 10' FEL & 1,650' FSL of Section 36

FTP: 100' FWL & 1,650' FSL of Section 35

LTP: 100' FEL & 1,650' FSL of Section 36

TVD: 8,647'

TMD: Approximately 18,932'

Proration Unit: N2S2 of Sections 35 & 36

Targeted Interval: 3rd Bone Spring

Uluru 35 Fed State Com Well Proposal

Total Cost: See attached AFE

8. Uluru 35 Fed State Com 134H

SHL: At a legal location in the SE/4SE/4 of Section 34

BHL: 10' FEL & 330' FSL of Section 36 FTP: 100' FWL & 330' FSL of Section 35 LTP: 100' FEL & 330' FSL of Section 36

TVD: 8,647'

TMD: Approximately 18,932'

Proration Unit: S2S2 of Sections 35 & 36

Targeted Interval: 3rd Bone Spring Total Cost: See attached AFE

9. Uluru 35 Fed State Com 201H

SHL: At a legal location in the NW/4NW/4 of Section 35

BHL: 10' FEL & 1,650' FNL of Section 36 FTP: 100' FWL & 1,650' FNL of Section 35 LTP: 100' FEL & 1,650' FNL of Section 36

TVD: 8,929'

TMD: Approximately 19,214' Targeted Interval: Wolfcamp XY Total Cost: See attached AFE

10. Uluru 35 Fed State Com 202H

SHL: At a legal location in the SE/4 of Section 35

BHL: 10' FEL & 2,310' FSL of Section 36 FTP: 100' FWL & 2,310' FSL of Section 35 LTP: 100' FEL & 2,310' FSL of Section 36

TVD: 8,929'

TMD: Approximately 19,214' Targeted Interval: Wolfcamp XY Total Cost: See attached AFE

11. Uluru 35 Fed State Com 203H

SHL: At a legal location in the SE/4SE/4 of Section 34

BHL: 10' FEL & 990' FSL of Section 36 FTP: 100' FWL & 990' FSL of Section 35 LTP: 100' FEL & 990' FSL of Section 36

TVD: 8,914'

TMD: Approximately 19,199' Targeted Interval: Wolfcamp XY Total Cost: See attached AFE

The locations, TVDs, and targets are approximate and subject to change dependent on surface or subsurface issues encountered. Colgate is proposing to drill these wells under the modified terms of the 1989 AAPL Operating Agreement and a form of said Operating Agreement is available upon request. The Operating Agreement has the following general provisions:

- -100%/300%/300% non-consent provisions
- \$8,000/\$800 drilling and producing rates
- Colgate Operating, LLC named as Operator

Uluru 35 Fed State Com Well Proposal

Please indicate your election to participate in the drilling and completion of the proposed wells in the space provided below. Please sign and return one copy of this letter, a signed copy of the previously proposed AFE, and your geologic well requirements.

In the interest of time, should we not reach an agreement within thirty (30) days of the date of your receipt of this letter, Colgate will apply to the New Mexico Oil Conservation Division for compulsory pooling of your interest into a spacing unit for the proposed well. If you do not wish to participate, Colgate would be interested in acquiring your interest in the subject lands which is subject to further negotiation.

Thank you for your time and consideration, if you have any questions at all, please don't hesitate to contact me at 432.357.3886 or by email at mhajdik@colgateenergy.com.

Respectfully,

Mattlejelich

Mark Hajdik

Senior Staff Landman

Enclosures

Uluru 35 Fed State Com Well Proposal

Well Elections: (Please indicate your responses in the spaces below)						
Well(s)	Elect to Participate Elect to NOT Participa					
Uluru 35 Fed State Com 121H						
Uluru 35 Fed State Com 122H						
Uluru 35 Fed State Com 123H						
Uluru 35 Fed State Com 124H						
Uluru 35 Fed State Com 131H						
Uluru 35 Fed State Com 132H						
Uluru 35 Fed State Com 133H						
Uluru 35 Fed State Com 134H						
Uluru 35 Fed State Com 201H						
Uluru 35 Fed State Com 202H						
Uluru 35 Fed State Com 203H						

Company Name (If Applicable):						
D						
By:						
Printed Name:						
Date:						

Colgate Energy 300 N. Marienfeld St., Ste. 1000 Midland, TX 79701 Phone (432) 695-4222 • Fax (432) 695-4063

ESTIMATE OF COSTS AND AUTHORIZATION FOR EXPENDITURE

DATE:	2/4/2022			AFE NO.:	0
WELL NAME:	Uluru 35 Fed State Com	202H		FIELD:	Winchester; BONE SPRING
LOCATION:	Sections 35 & 36, Block T	T19S-R28E			19214' MD / 8929' TVD
COUNTY/STATE:	Eddy County, New Mex	rico		LATERAL LENGTH:	10,000
Colgate WI:				DRILLING DAYS:	20.6
GEOLOGIC TARGET:	WCXY			COMPLETION DAYS:	18.6
REMARKS:	Drill a horizontal WC w	ell and complete. A	AFE includes drilling, con	npletions, flowback and l	Initial AL install cost
		DBHILDIG	COMPLETION	PRODUCTION	TOTAL
INTANGIBLE C	nete	DRILLING COSTS	COMPLETION COSTS	PRODUCTION COSTS	TOTAL COSTS
1 Land/Legal/Regulatory	\$	42,500	\$	\$	\$ 42,500
2 Location, Surveys & Damag	es	207,601	13,000	25,000	245,601
4 Freight / Transportation		34,270	30,250	12.700	64,520
5 Rental - Surface Equipment 6 Rental - Downhole Equipme		93,261 147,810	153,700 26,250	13,700	260,661
7 Rental - Living Quarters		35,691	43,450		79,141
10 Directional Drilling, Surve	ys	318,239			318,239
11 Drilling 12 Drill Bits		566,652			566,652
13 Fuel & Power		72,080 142,742	290,000		72,080
14 Cementing & Float Equip		149,460		-	149,460
15 Completion Unit, Swab, C				26,000	
16 Perforating, Wireline, Slick			282,875	9,000	291,875
17 High Pressure Pump Truck 18 Completion Unit, Swab, C.			46,000 75,950		46,000 75,950
20 Mud Circulation System		78,313	70,500		78,313
21 Mud Logging		15,847			15,847
22 Logging/Formation Evalu	ation	7,221	6,000		13,221
23 Mud & Chemicals 24 Water		260,890 31,270	305,488 469,400		566,378 500,670
25 Stimulation		- 31,270	543,543	-	543,543
26 Stimulation Flowback & D			102,125		102,125
28 Mud / Wastewater Disposa		138,945	44,000 102,075	0.000	182,945 203,231
30 Rig Supervision / Engineer 32 Drlg & Completion Overho		91,356 7,875	102,075	9,800	7,875
35 Labor		103,986	50,000	20,000	173,986
54 Proppant			635,625		635,625
95 Insurance		10,100	17.207	0.050	10,100
97 Contingency 99 Plugging & Abandonment			16,306	8,850	25,156
	TOTAL INTANGIBLES >	2,556,108	3,236,037	112,350	5,878,495
					_
TANGIBLE CO	OSTS	DRILLING COSTS	COMPLETION COSTS	PRODUCTION COSTS	TOTAL COSTS
60 Surface Casing	\$	21,818	\$	\$	\$ 21,818
61 Intermediate Casing		126,995			126,995
62 Drilling Liner 63 Production Casing		473,568		-	473,568
64 Production Liner					
65 Tubing				55,000	55,000
66 Wellhead		46,640		59,100	105,740
67 Packers, Liner Hangers 68 Tanks		10,600		4,500	15,100
69 Production Vessels				84,000	84,000
70 Flow Lines				24,800	24,800
71 Rod string		-			-
72 Artificial Lift Equipment 73 Compressor				88,000	88,000
74 Installation Costs				34,000	34,000
75 Surface Pumps		-		5,000	5,000
76 Downhole Pumps				12 500	12 500
77 Measurement & Meter Inst 78 Gas Conditioning/ Dehydi				12,500	12,500
79 Interconnecting Facility Pi				15,400	15,400
80 Gathering / Bulk Lines					-
81 Valves, Dumps, Controller				40,000	40,000
82 Tank / Facility Containmer 83 Flare Stack	ıt			-	· -
84 Electrical / Grounding				90,900	90,900
85 Communications / SCADA	•			15,000	15,000
86 Instrumentation / Safety	TOTAL TANGIBLES >	679,621	0	528,200	1,207,821
	TOTAL COSTS >	3,235,729	3,236,037	640,550	7,086,317
	1011111 000101	\$ 324	\$ 324	010,000	\$ 709
EPARED RV Colgato Enorg	TX.7*	\$ 324	\$ 324		\$ 709
EPARED BY Colgate Energ	y.				
Drilling Engineer:	SS/RM/PS				
Completions Engineer:					
Production Engineer:	Levi Harris				
lgate Energy APPROVAL:					
Co-CEO		(Co-CEO	VP - Op	erations
	WH		JW	- 1	CRM
VP - Land & Legal		VP - Geos			
· ·	BG		SO		
AN ODED ATTING DADTNEY	D ADDDOVAT				
ON OPERATING PARTNE	K APPKUVAL;				
Company Name:			Working Interest (%):		Tax ID:
Signed by:			Date:		
Signed by:			Date:		
Title:			Approval:	Yes	No (mark one)

Colgate Energy 300 N. Marienfeld St., Ste. 1000 Midland, TX 79701 Phone (432) 695-4222 • Fax (432) 695-4063

	ESTIMATE O	F COSTS AND AUTH	ORIZATION FOR EXPEND	DITURE	
DATE:	2/4/2022			AFE NO.:	0
WELL NAME:	Uluru 35 Fed State Com 2	03H		FIELD:	Winchester; BONE SPRING
LOCATION:	Sections 35 & 36, Block T1	9S-R28E		MD/TVD:	19199' MD / 8914' TVD
COUNTY/STATE:	Eddy County, New Mexic			LATERAL LENGTH:	10,000
	Eddy County, New Mexic	.0			
Colgate WI:	THICKY			DRILLING DAYS:	20.6
GEOLOGIC TARGET:	WCXY			COMPLETION DAYS:	18.6
	Drill a horizontal WC wel	l and complete. AFE	includes drilling, compl	letions, flowback and I	nitial AL install cost
REMARKS:					
		DRILLING	COMPLETION	PRODUCTION	TOTAL
INTANGIBLE C	COSTS	COSTS	COSTS	COSTS	COSTS
1 Land/Legal/Regulatory 2 Location, Surveys & Damag	····	42,500 207,601	13.000	25,000	\$ 42,500 245,601
4 Freight / Transportation	_	34,270	30,250	20,000	64,520
5 Rental - Surface Equipment	-	93,261	153,700	13,700	260,661
6 Rental - Downhole Equipme		147,810	26,250		174,060
7 Rental - Living Quarters	-	35,691	43,450		79,141
10 Directional Drilling, Surve	eys	318,239			318,239
11 Drilling	_	566,652			566,652
12 Drill Bits 13 Fuel & Power	-	72,080 142,742	290,000		72,080
14 Cementing & Float Equip	-	149,460	290,000		149,460
15 Completion Unit, Swab, C	TU -	113/100		26,000	
16 Perforating, Wireline, Slick		-	282,875	9,000	291,875
17 High Pressure Pump Truck			46,000		46,000
18 Completion Unit, Swab, C	TU	-	75,950		75,950
20 Mud Circulation System		78,313			78,313
21 Mud Logging		15,847			15,847
22 Logging / Formation Evalu	ation _	7,221 260,890	6,000 305,488		13,221
23 Mud & Chemicals 24 Water	-	31,270	469,400		566,378 500,670
25 Stimulation	-	31,270	543,543		543,543
26 Stimulation Flowback & D	Disp		102,125		102,125
28 Mud / Wastewater Disposa		138,945	44,000		182,945
30 Rig Supervision / Engineer	ring -	91,356	102,075	9,800	203,231
32 Drlg & Completion Overho	ead	7,875	-		7,875
35 Labor	_	103,986	50,000	20,000	173,986
54 Proppant	_	10.100	635,625		635,625
95 Insurance 97 Contingency	-	10,100	16,306	8,850	10,100 25,156
99 Plugging & Abandonment			10,300	0,030	23,130
33 1 lugging a ribundonnien	TOTAL INTANGIBLES >	2,556,108	3,236,037	112,350	5,878,495
	TOTAL INTANGIBLES >	2,330,108	3,230,037	112,330	3,878,493
		DRILLING	COMPLETION	PRODUCTION	TOTAL
TANGIBLE CO		COSTS	COSTS	COSTS	COSTS
60 Surface Casing	s_	21,818	\$	\$	\$ 21,818
61 Intermediate Casing	_	126,995			126,995
62 Drilling Liner	-	472 569			472 540
63 Production Casing 64 Production Liner	_	473,568			473,568
65 Tubing	-			55,000	55,000
66 Wellhead	-	46,640		59,100	105,740
67 Packers, Liner Hangers	-	10,600		4,500	15,100
68 Tanks	-	-			-
69 Production Vessels		-		84,000	84,000
70 Flow Lines	_			24,800	24,800
71 Rod string	_				-
72 Artificial Lift Equipment 73 Compressor	_	-		88,000	88,000
74 Installation Costs	_			34,000	34,000
75 Surface Pumps	-			5,000	5,000
76 Downhole Pumps	-	-			
77 Measurement & Meter Ins		-		12,500	12,500
78 Gas Conditioning / Dehyd					
79 Interconnecting Facility Pi	ping			15,400	15,400
80 Gathering / Bulk Lines	_			40,000	40.000
81 Valves, Dumps, Controller				40,000	40,000
82 Tank / Facility Containmer 83 Flare Stack	··· –				
84 Electrical / Grounding	-			90,900	90,900
85 Communications / SCADA	_			15,000	15,000
86 Instrumentation / Safety	-				
	TOTAL TANGIBLES >	679,621	0	528,200	1,207,821
	TOTAL COSTS >	3,235,729	3,236,037	640,550	7,086,317
		\$ 324	\$ 324		\$ 709
EPARED BY Colonto E		, 524	- 521		- 709
EPARED BY Colgate Energ	59.				
Drilling Engineer:	SS/RM/PS				
Completions Engineer:					
Production Engineer:					
. roadction Engineer.					
gata Engres A DDD OVA					
gate Energy APPROVAL:					
Co-CEO		Co-C	ΈO	VP - Ope	erations
CO CLO	WH	20-0	JW	Ор	CRM
VP - Land & Legal		VP - Geoscier	ncae		
VP - Land & Legal	BG	vi - Geoscier	SO		
	DG.		50		
ALODED ATTACC TO THE	D ADDDOVA4				
N OPERATING PARTNE	K APPKUVAL:				
Company Name:			Working Interest (%):		Tax ID:
Signed by:			Date:		
Title:			Approval:	Yes	No (mark one)

Uluru 35 Communication Timeline

February 2, 2022 – Initial proposals sent for the Uluru 35 Wells

February 2022 – The following actions were taken for bad delivery or unknown parties

- Throughout the month of February non deliverable proposals were resent to additional addresses
- Colgate utilized a number of resources to locate parties or new addresses
 - o Employed land brokers to research online and county records
 - Utilized idiCore which is an subscription based online investigative search tool to locate last known addresses and other information about parties
 - o Searched obituaries to identify possible heirs to send notice to
 - Searched Secretary of State website for details regarding entities that had bad delivery or were not locatable

February 2022 – Galkay elected to non consent the proposals. Responded to several inquires via email and telephone, but no further response from the WI owners once their initial questions were answered.

April 2022 – Several parties as noted to not force pool have signed JOAs and are prepared to participate. Ellie and Kenneth Garrett have agreed to sell, we are currently finalizing their purchase.

February 2022 to present – A number of parties have not responded to the proposals that were received and several parties were completely unlocatable.

Colgate Operating, LLC Case Nos. 22670-22671 Exhibit A-5

STATE OF NEW MEXICO DEPARTMENT OF ENERGY, MINERALS AND NATURAL RESOURCES OIL CONSERVATION DIVISION

APPLICATION OF COLGATE OPERATING, LLC FOR COMPULSORY POOLING, EDDY COUNTY, NEW MEXICO

CASE NO. 22670

SELF-AFFIRMED STATEMENT OF DAVID DAGIAN

- 1. I am a geologist at Colgate Operating, LLC ("Colgate") and am over 18 years of age. I have personal knowledge of the matters addressed herein and am competent to provide this Self-Affirmed Statement. I have previously testified before the New Mexico Oil Conservation Division ("Division"), and my credentials as an expert in petroleum geology matters were accepted and made a matter of record.
 - 2. I am familiar with the geological matters that pertain to the above-referenced case.
- 3. **Exhibit B-1** is a regional locator map that identifies the Uluru project area, in proximity to the Capitan Reef within the Delaware Basin, for the Wolfcamp horizontal spacing units that are the subject of these applications.
- 4. **Exhibit B-2** is a cross section location map for the proposed horizontal spacing unit ("Unit") within the Wolfcamp formation. The approximate wellbore path for the proposed **Uluru 35 Fed State Com 202H** well ("Well") targeting the Wolfcamp (WFMP) is represented by the dashed line. Existing producing wells in the Wolfcamp (WFMP) intervals and are represented by solid lines. This map identifies the cross-section running from A-A' with the cross-section well names and a black line in proximity to the proposed well.
- 5. **Exhibit B-3** is Wolfcamp (WFMP) Structure map on the top of the Wolfcamp formation in TVD subsea with a contour interval of 50 ft. The map identifies the


Colgate Operating, LLC Case Nos. 22670-22671 Exhibit B approximate wellbore path for the **Uluru 35 Fed State Com 202H** proposed Wolfcamp well with a purple dashed line. It also identifies the location of the cross-section running from A-A' in proximity to the proposed well. The data points are indicated by red triangles. The map demonstrates the formation is gently dipping to the east-southeast in this area. I do not observe any faulting, pinch-outs, or geologic impediments to developing the targeted intervals with horizontal wells.

- 6. **Exhibit B-4** identifies two wells penetrating the targeted interval I used to construct a structural cross-section from A to A'. The structural cross section from west to east shows the regional dip to the East-Southeast for the Wolfcamp. I used these well logs because they penetrate the targeted interval, are of good quality, and are representative of the geology in the area. The target zone for the proposed well is the Wolfcamp formation, which is consistent across the units. The approximate well-path for the proposed well is indicated by dashed line to be drilled from west to east across the units.
- 7. **Exhibit B-5** is a stratigraphic cross-section from A to A' using the representative wells identified on **Exhibit B-4**. It contains gamma ray, resistivity, and porosity logs. The cross section is oriented from west to east and is hung on the top of the Wolfcamp formation. The proposed landing zone for the Well is labeled on the exhibit. The approximate well-path for the proposed well is indicated by dashed line to be drilled from west to east across the units. This cross-section demonstrates the target interval is continuous across the Unit.
- 8. **Exhibit B-6** is a gun barrel diagram that shows the **Uluru 35 Fed State Com 202H** well in the Wolfcamp formation.

- 9. In my opinion, a laydown orientation for the Well is appropriate to properly develop the subject acreage because of consistent rock properties throughout the Unit and is the preferred fracture orientation in this portion of the trend.
- 10. Based on my geologic study of the area, the targeted interval underlying the Unit is suitable for development by horizontal wells and the tracts comprising the Unit will contribute more or less equally to the production of the Well.
- 11. In my opinion, the granting of Colgate's application will serve the interests of conservation, the protection of correlative rights, and the prevention of waste.
- 12. The exhibits attached hereto were either prepared by me or under my supervision or were compiled from company business records.
- 13. I understand this Self-Affirmed Statement will be used as written testimony in this case. I affirm my testimony in paragraphs 1 through 12 above is true and correct and is made under penalty of perjury under the laws of the State of New Mexico. My testimony is made as of the date identified next to my signature below.

David DaGian

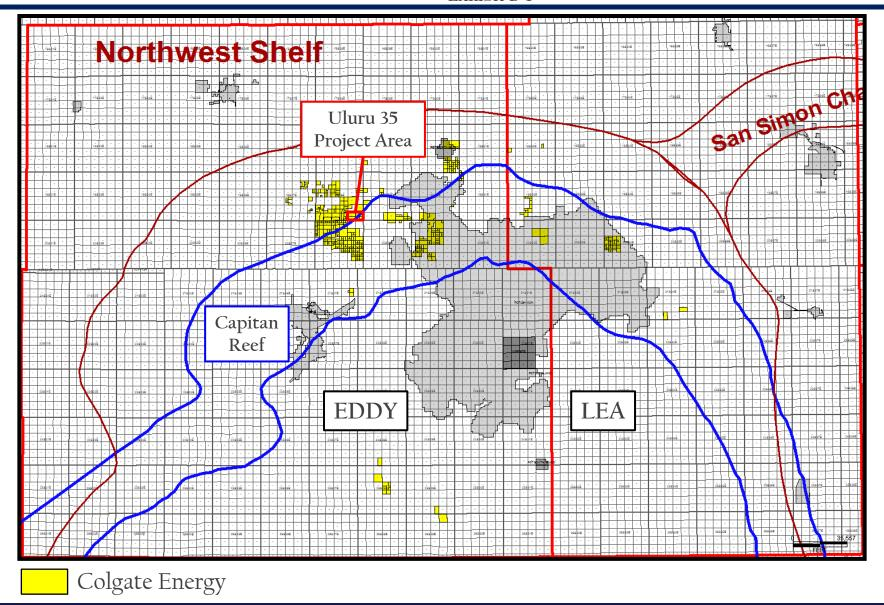
3/24/22 Date



Compulsory Pooling Hearing – Case No. 22670 Geology Exhibits Uluru 35 Fed State Com 202H 4/7/2022

Colgate Operating, LLC Case Nos. 22670-22671 Exhibit B-1

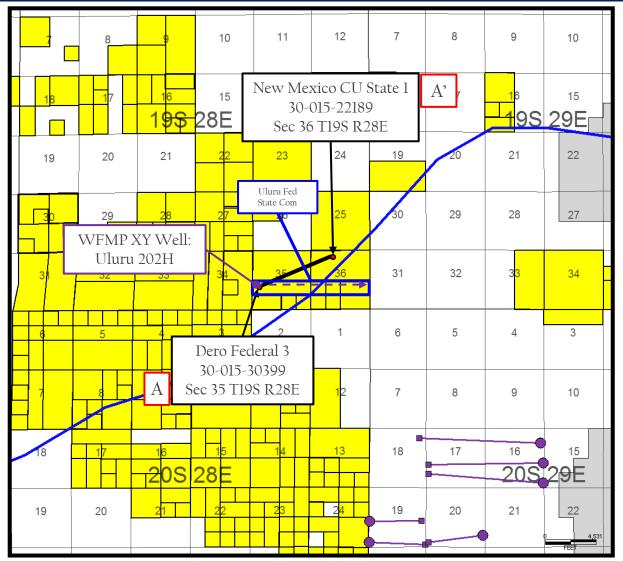




Cross Section Locator Map Uluru 35 Fed State Com 202H

Colgate Operating, LLC Case Nos. 22670-22671 Exhibit B-2





Proposed Wells



Producing Wells

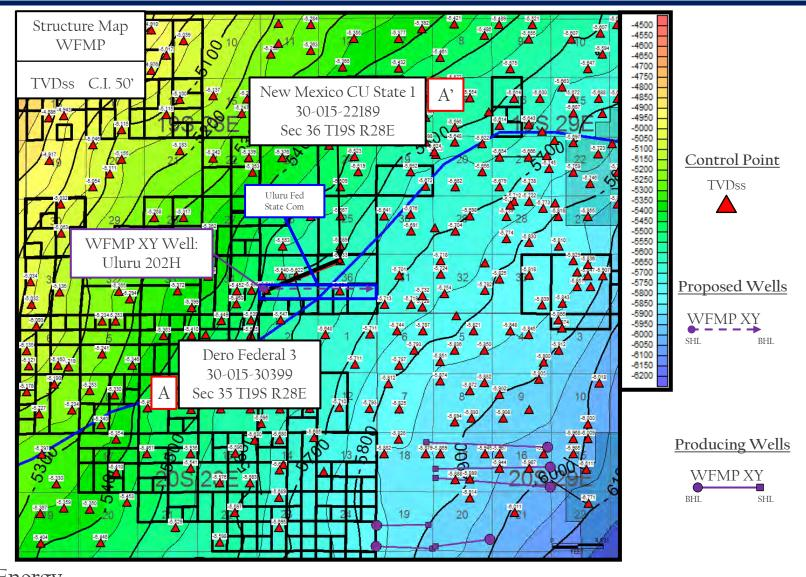


Colgate Energy

Worldwanp 4198th State Map Uluru 35 Fed State Com

Colgate Operating, LLC Case Nos. 22670-22671 Exhibit B-3



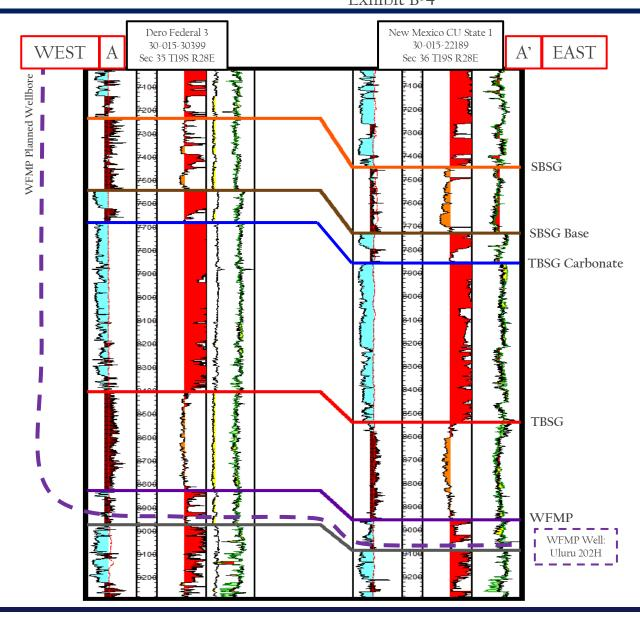


Colgate Energy

Sterirettural: Cross-Section A-A' Uluru 35 Fed State Com

Colgate Operating, LLC Case Nos. 22670-22671 Exhibit B-4

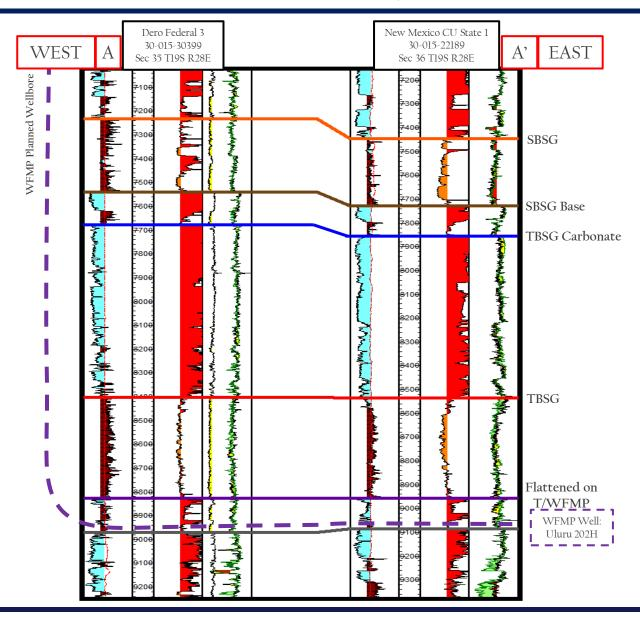




Strateignaphile/Cross=Station A-A' Uluru 35 Fed State Com

Colgate Operating, LLC Case Nos. 22670-22671 Exhibit B-5

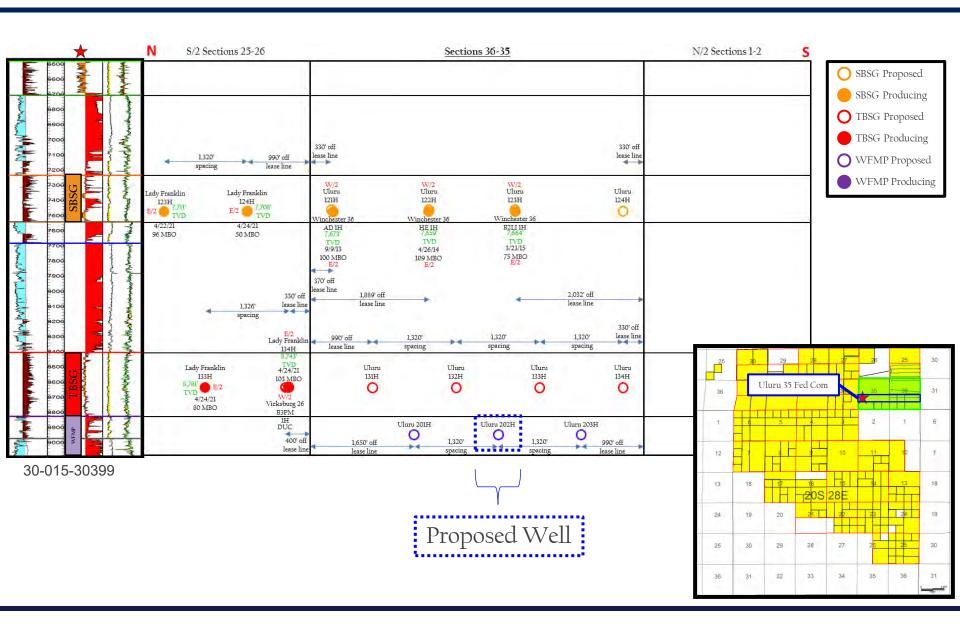




Cerri Bar PEP Developinient Plan (SBSG – TBSG – WFMP XY) Uluru 35 Fed State Com

Colgate Operating, LLC Case Nos. 22670-22671 Exhibit B-6





APPLICATION OF COLGATE OPERATING, LLC FOR COMPULSORY POOLING, EDDY COUNTY, NEW MEXICO

CASE NO. 22671

SELF-AFFIRMED STATEMENT OF DAVID DAGIAN

- 1. I am a geologist at Colgate Operating, LLC ("Colgate") and am over 18 years of age. I have personal knowledge of the matters addressed herein and am competent to provide this Self-Affirmed Statement. I have previously testified before the New Mexico Oil Conservation Division ("Division"), and my credentials as an expert in petroleum geology matters were accepted and made a matter of record.
 - 2. I am familiar with the geological matters that pertain to the above-referenced case.
- 3. **Exhibit C-1** is a regional locator map that identifies the Uluru project area, in proximity to the Capitan Reef within the Delaware Basin, for the Wolfcamp horizontal spacing units that are the subject of these applications.
- 4. **Exhibit C-2** is a cross section location map for the proposed horizontal spacing unit ("Unit") within the Wolfcamp formation. The approximate wellbore path for the proposed **Uluru 35 Fed State Com 203H** well ("Well") targeting the Wolfcamp (WFMP) is represented by the dashed line. Existing producing wells in the Wolfcamp (WFMP) intervals and are represented by solid lines. This map identifies the cross-section running from A-A' with the cross-section well names and a black line in proximity to the proposed well.
- 5. **Exhibit C-3** is Wolfcamp (WFMP) Structure map on the top of the Wolfcamp formation in TVD subsea with a contour interval of 50 ft. The map identifies the

approximate wellbore path for the **Uluru 35 Fed State Com 203H** proposed Wolfcamp well with a purple dashed line. It also identifies the location of the cross-section running from A-A' in proximity to the proposed well. The data points are indicated by red triangles. The map demonstrates the formation is gently dipping to the east-southeast in this area. I do not observe any faulting, pinch-outs, or geologic impediments to developing the targeted intervals with horizontal wells.

- 6. **Exhibit** C-4 identifies two wells penetrating the targeted interval I used to construct a structural cross-section from A to A'. The structural cross section from west to east shows the regional dip to the East-Southeast for the Wolfcamp. I used these well logs because they penetrate the targeted interval, are of good quality, and are representative of the geology in the area. The target zone for the proposed well is the Wolfcamp formation, which is consistent across the units. The approximate well-path for the proposed well is indicated by dashed line to be drilled from west to east across the units.
- 7. **Exhibit C-5** is a stratigraphic cross-section from A to A' using the representative wells identified on **Exhibit C-4**. It contains gamma ray, resistivity, and porosity logs. The cross section is oriented from west to east and is hung on the top of the Wolfcamp formation. The proposed landing zone for the Well is labeled on the exhibit. The approximate well-path for the proposed well is indicated by dashed line to be drilled from west to east across the units. This cross-section demonstrates the target interval is continuous across the Unit.
- 8. **Exhibit C-6** is a gun barrel diagram that shows the **Uluru 35 Fed State Com 203H** well in the Wolfcamp formation.

- 9. In my opinion, a laydown orientation for the Well is appropriate to properly develop the subject acreage because of consistent rock properties throughout the Unit and is the preferred fracture orientation in this portion of the trend.
- 10. Based on my geologic study of the area, the targeted interval underlying the Unit is suitable for development by horizontal wells and the tracts comprising the Unit will contribute more or less equally to the production of the Well.
- 11. In my opinion, the granting of Colgate's application will serve the interests of conservation, the protection of correlative rights, and the prevention of waste.
- 12. The exhibits attached hereto were either prepared by me or under my supervision or were compiled from company business records.
- 13. I understand this Self-Affirmed Statement will be used as written testimony in this case. I affirm my testimony in paragraphs 1 through 12 above is true and correct and is made under penalty of perjury under the laws of the State of New Mexico. My testimony is made as of the date identified next to my signature below.

David DaGian

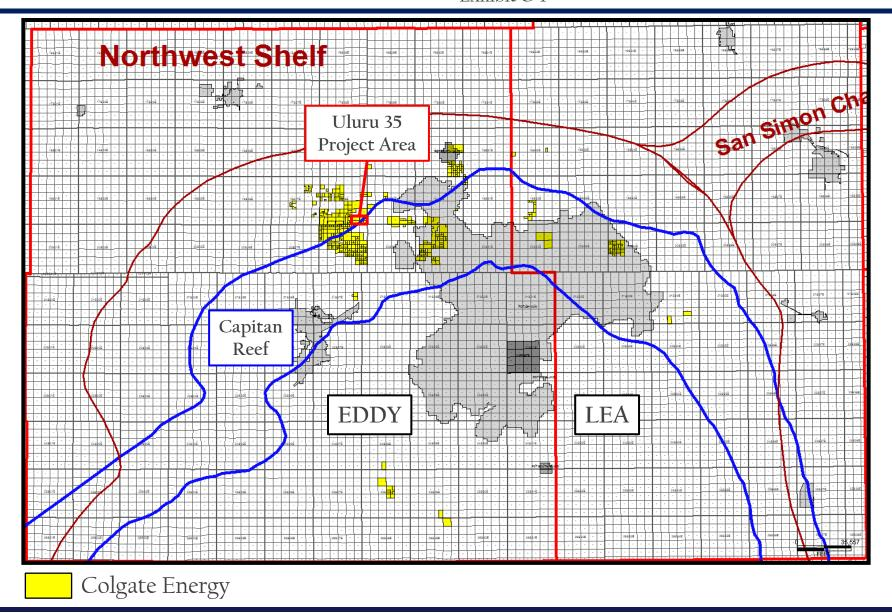
3/24/22 Date



Compulsory Pooling Hearing – Case No. 22671 Geology Exhibits Uluru 35 Fed State Com 203H 4/7/2022

Colgate Operating, LLC Case Nos. 22670-22671 Exhibit C-1

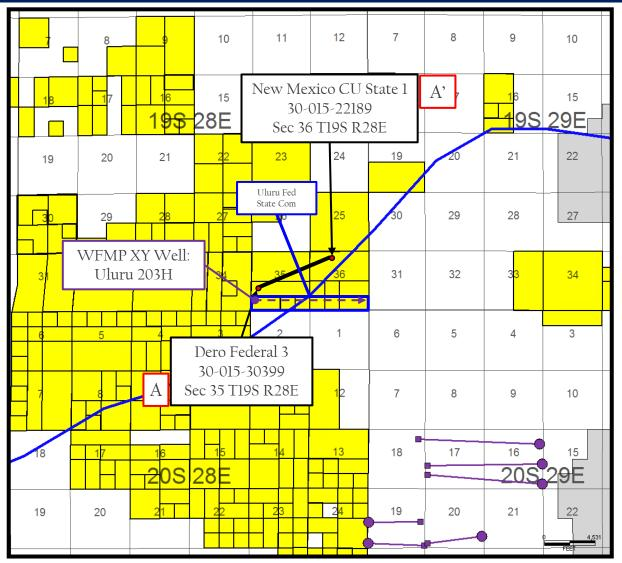




Croise Scetion Location Map Uluru 35 Fed State Com 203H

Colgate Operating, LLC Case Nos. 22670-22671 Exhibit C-2





Proposed Wells



<u>Producing Wells</u>

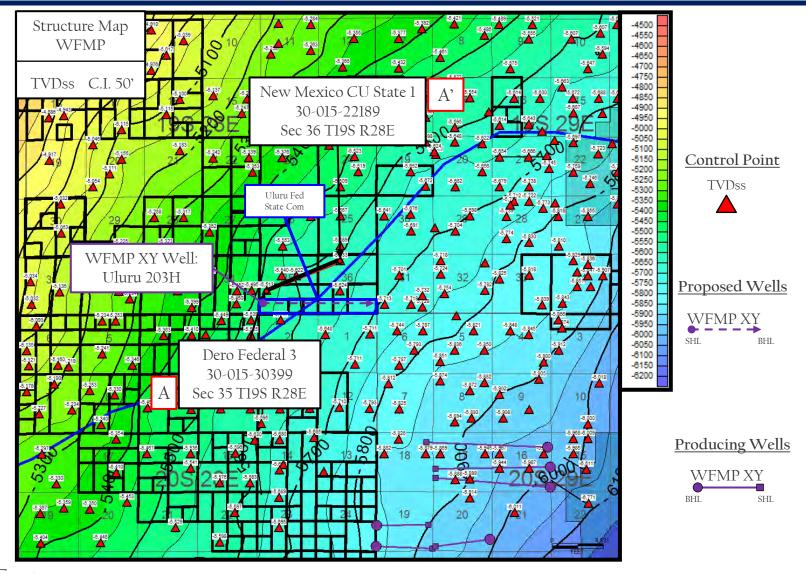


Colgate Energy

Worldbapp 4198th Stuff Map Uluru 35 Fed State Com

Colgate Operating, LLC Case Nos. 22670-22671 Exhibit C-3



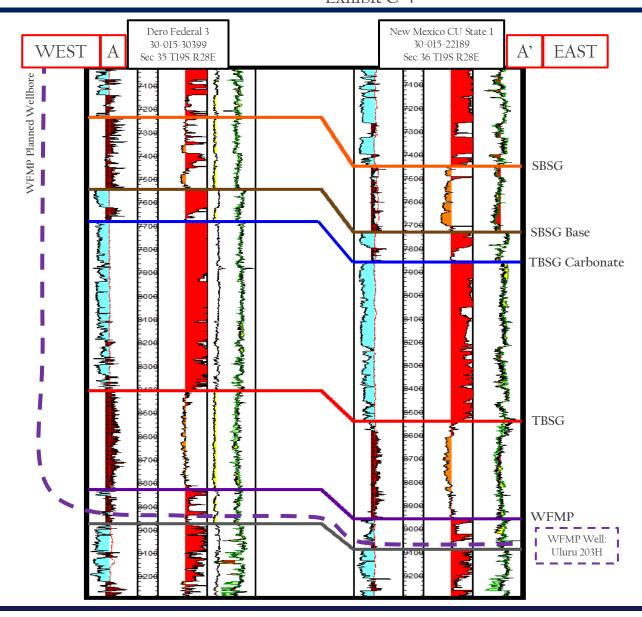


Colgate Energy

Sterirettural: CIrossi-Section A-A' Uluru 35 Fed State Com

Colgate Operating, LLC Case Nos. 22670-22671 Exhibit C-4

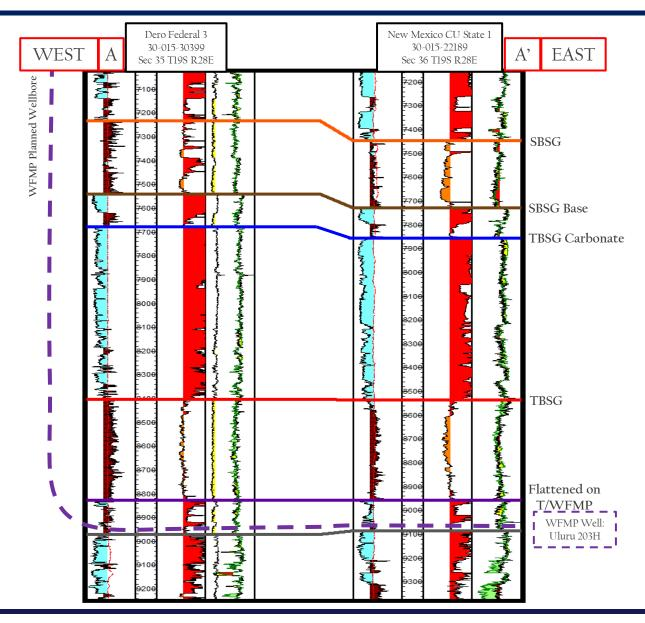




Strateignaphile/Ctoss@Stction A-A' Uluru 35 Fed State Com

Colgate Operating, LLC Case Nos. 22670-22671 Exhibit C-5

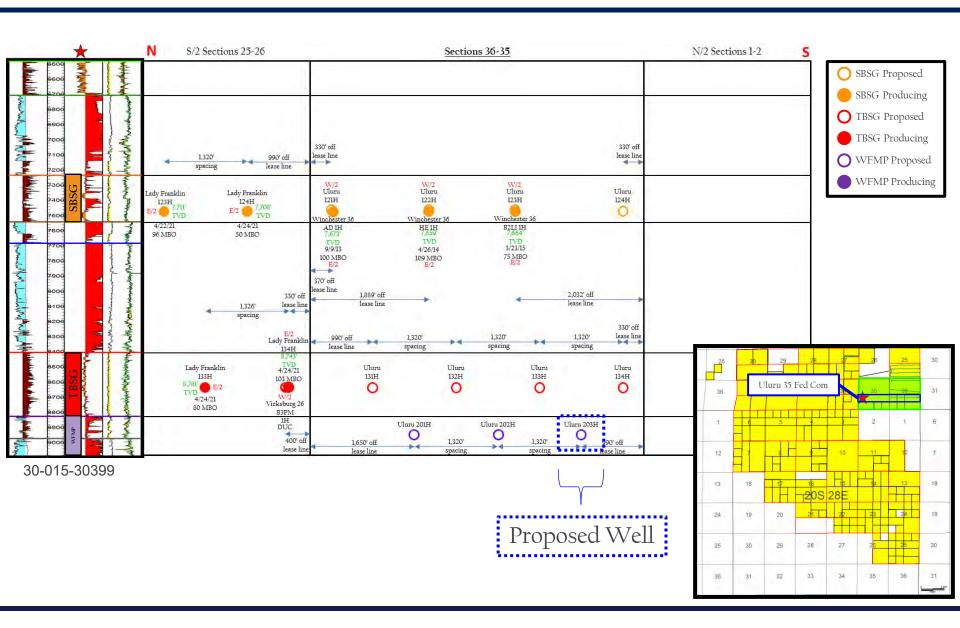




Cerri Bar PEP Developifient Plan (SBSG – TBSG – WFMP XY) Uluru 35 Fed State Com

Colgate Operating, LLC Case Nos. 22670-22671 Exhibit C-6





APPLICATIONS OF COLGATE OPERATING, LLC FOR COMPULSORY POOLING, EDDY COUNTY, NEW MEXICO.

CASE NOS. 22670-22671

AFFIDAVIT

STATE OF NEW MEXICO)
) ss.
COUNTY OF SANTA FE)

- 1. I, Dana S. Hardy, am attorney in fact and authorized representative of Colgate Operating LLC, the Applicant herein, and being first duly sworn, upon oath, state as follows.
- 2. I am familiar with the Notice Letter sent to all Interested Parties and attached as **Exhibit D-1**. I caused the Notice Letters to all Interested Parties to be sent to the parties set out in the chart attached as **Exhibit D-2**. Exhibit D-2 also includes copies of the certified mail green cards and white slips reflecting this mailing, as well as USPS Tracking Information for all instances were a certified mail return was not received back at my address.
- 3. I am familiar with the Notice Letter sent to all Overriding Royalty Interest Owners ("ORRIs"), which is attached as **Exhibit D-3**. I caused the Notice Letters to all ORRIs to be sent to the parties set out in the chart attached as **Exhibit D-4**. Exhibit D-4 also includes copies of the certified mail green cards and white slips reflecting this mailing, as well as USPS Tracking Information for all instances were a certified mail return was not received back at my address.
- 4. The above-referenced Applications were provided, along with the Notice Letters, to the recipients listed in Exhibits D-2 and D-4.
- 5. Exhibits D-2 and D-4 also provide the date each Notice Letter was sent and the date each return was received.

Colgate Operating, LLC Case No. 22670-22671 Exhibit D 6. On March 18, 2022, and April 6, 2022, I caused a notice to be published to all interested parties in the Carlsbad Current Argus. An Affidavit of Publication from the Legal Clerk of the Carlsbad Current Argus, along with a copy of the notice publication, is attached as **Exhibit D-5**.

Dana S. Hardy

SUBSCRIBED AND SWORN before me this 19th day of April, 2022 by Dana S. Hardy.

My Commission Expires:

11-4.24

STATE OF NEW MEXICO NOTARY PUBLIC MELISSA A. GALLEGOS COMMISSION # 1131908



ATTORNEYS AT LAW
PO BOX 2068
SANTA FE, NEW MEXICO 87504
505-982-4554 (FAX) 505-982-8623

WRITER:

Dana S. Hardy, Partner dhardy@hinklelawfirm.com

March 10, 2022

VIA CERTIFIED MAIL RETURN RECEIPT REQUESTED

TO ALL INTERESTED PARTIES SUBJECT TO NOTICE

Re: Case No. 22671 - Application of Colgate Operating, LLC for Compulsory Pooling, Eddy County, New Mexico.

To whom it may concern:

This letter is to advise you that the enclosed application was filed with the New Mexico Oil Conservation Division. The hearing will be conducted on **April 7, 2022** beginning at 8:15 a.m.

During the COVID-19 Public Health Emergency, state buildings are closed to the public and hearings will be conducted remotely. To participate in the electronic hearing, see the instructions posted on the OCD Hearings website: https://www.emnrd.nm.gov/ocd/hearing-info/. You are not required to attend this hearing, but as an owner of an interest that may be affected by this application, you may appear and present testimony. Failure to appear at that time and become a party of record will preclude you from challenging the matter at a later date.

Pursuant to Division Rule 19.15.4.13.B, a party who intends to present evidence at the hearing shall file a pre-hearing statement and serve copies on other parties, or the attorneys of parties who are represented by counsel, at least four business days in advance of a scheduled hearing, but in no event later than 5:00 p.m. mountain time, on the Thursday preceding the scheduled hearing date. The statement must be filed at the Division's Santa Fe office or submitted through the OCD E-Permitting system (https://www.apps.emnrd.state.nm.us/ocd/ocdpermitting/) and should include: the names of the parties and their attorneys, a concise statement of the case, the names of all witnesses the party will call to testify at the hearing, the approximate time the party will need to present its case, and identification of any procedural matters that are to be resolved prior to the hearing. Please do not hesitate to contact Mark Hajdik at 432-257-3886 or mhajdik@colgateenergy.com if you have any questions about this matter.

Sincerely,

/s/ Dana S. Hardy

Dana S. Hardy

Enclosure

Colgate Operating, LLC
Case Nos. 22670-22671
Exhibit D-1

PO BOX 10 ROSWELL, NEW MEXICO 88202 575-622-6510 (FAX) 575-623-9332

PO BOX 1720 ARTESIA, NEW MEXICO 88210 575-622-6510 (FAX) 575-746-6316 PO BOX 2068 SANTA FE, NEW MEXICO 87504 505-982-4554 (FAX) 505-982-8623



ATTORNEYS AT LAW
PO BOX 2068
SANTA FE, NEW MEXICO 87504
505-982-4554 (FAX) 505-982-8623

WRITER.

Dana S. Hardy, Partner dhardy@hinklelawfirm.com

April 1, 2022

<u>VIA CERTIFIED MAIL</u> RETURN RECEIPT REQUESTED

TO ALL INTERESTED PARTIES SUBJECT TO NOTICE

Re: Case No. 22671 - Application of Colgate Operating, LLC for Compulsory Pooling, Eddy County, New Mexico.

To whom it may concern:

This letter is to advise you that the enclosed application was filed with the New Mexico Oil Conservation Division. The hearing will be conducted on **April 21, 2022** beginning at 8:15 a.m.

During the COVID-19 Public Health Emergency, state buildings are closed to the public and hearings will be conducted remotely. To participate in the electronic hearing, see the instructions posted on the OCD Hearings website: https://www.emnrd.nm.gov/ocd/hearing-info/. You are not required to attend this hearing, but as an owner of an interest that may be affected by this application, you may appear and present testimony. Failure to appear at that time and become a party of record will preclude you from challenging the matter at a later date.

Pursuant to Division Rule 19.15.4.13.B, a party who intends to present evidence at the hearing shall file a pre-hearing statement and serve copies on other parties, or the attorneys of parties who are represented by counsel, at least four business days in advance of a scheduled hearing, but in no event later than 5:00 p.m. mountain time, on the Thursday preceding the scheduled hearing date. The statement must be filed at the Division's Santa Fe office or submitted through the OCD E-Permitting system (https://wwwapps.emnrd.state.nm.us/ocd/ocdpermitting/) and should include: the names of the parties and their attorneys, a concise statement of the case, the names of all witnesses the party will call to testify at the hearing, the approximate time the party will need to present its case, and identification of any procedural matters that are to be resolved prior to the hearing. Please do not hesitate to contact Mark Hajdik at 432-257-3886 or mhajdik@colgateenergy.com if you have any questions about this matter.

Sincerely,

/s/ Dana S. Hardy

Dana S. Hardy

Enclosure

PO BOX 10

ROSWELL, NEW MEXICO 88202

575-622-6510

(FAX) 575-623-9332

Released to Imaging: 4/20/2022 8:08:28 AM

PO BOX 1720 ARTESIA, NEW MEXICO 88210 575-622-6510 (FAX) 575-746-6316 PO BOX 2068 SANTA FE, NEW MEXICO 87504 505-982-4554 (FAX) 505-982-8623



ATTORNEYS AT LAW
PO BOX 2068
SANTA FE, NEW MEXICO 87504
505-982-4554 (FAX) 505-982-8623

WRITER:

Dana S. Hardy, Partner dhardy@hinklelawfirm.com

March 10, 2022

VIA CERTIFIED MAIL RETURN RECEIPT REQUESTED

TO ALL INTERESTED PARTIES SUBJECT TO NOTICE

Re: Case No. 22670 - Application of Colgate Operating, LLC for Compulsory Pooling, Eddy County, New Mexico.

To whom it may concern:

This letter is to advise you that the enclosed application was filed with the New Mexico Oil Conservation Division. The hearing will be conducted on **April 7, 2022** beginning at 8:15 a.m.

During the COVID-19 Public Health Emergency, state buildings are closed to the public and hearings will be conducted remotely. To participate in the electronic hearing, see the instructions posted on the OCD Hearings website: https://www.emnrd.nm.gov/ocd/hearing-info/. You are not required to attend this hearing, but as an owner of an interest that may be affected by this application, you may appear and present testimony. Failure to appear at that time and become a party of record will preclude you from challenging the matter at a later date.

Pursuant to Division Rule 19.15.4.13.B, a party who intends to present evidence at the hearing shall file a pre-hearing statement and serve copies on other parties, or the attorneys of parties who are represented by counsel, at least four business days in advance of a scheduled hearing, but in no event later than 5:00 p.m. mountain time, on the Thursday preceding the scheduled hearing date. The statement must be filed at the Division's Santa Fe office or submitted through the OCD E-Permitting system (https://www.apps.emnrd.state.nm.us/ocd/ocdpermitting/) and should include: the names of the parties and their attorneys, a concise statement of the case, the names of all witnesses the party will call to testify at the hearing, the approximate time the party will need to present its case, and identification of any procedural matters that are to be resolved prior to the hearing. Please do not hesitate to contact Mark Hajdik at 432-257-3886 or mhajdik@colgateenergy.com if you have any questions about this matter.

Sincerely,

/s/ Dana S. <u>Hardy</u>

Dana S. Hardy

Enclosure

PO BOX 10 ROSWELL, NEW MEXICO 88202 575-622-6510 (FAX) 575-623-9332 Released to Imaging: 4/20/2022 8:08:28 AM PO BOX 1720 ARTESIA, NEW MEXICO 88210 575-622-6510 (FAX) 575-746-6316 PO BOX 2068 SANTA FE, NEW MEXICO 87504 505-982-4554 (FAX) 505-982-8623



ATTORNEYS AT LAW
PO BOX 2068
SANTA FE, NEW MEXICO 87504
505-982-4554 (FAX) 505-982-8623

WRITER:

Dana S. Hardy, Partner dhardy@hinklelawfirm.com

April 1, 2022

<u>VIA CERTIFIED MAIL</u> RETURN RECEIPT REQUESTED

TO ALL INTERESTED PARTIES SUBJECT TO NOTICE

Re: Case No. 22670 - Application of Colgate Operating, LLC for Compulsory Pooling, Eddy County, New Mexico.

To whom it may concern:

This letter is to advise you that the enclosed application was filed with the New Mexico Oil Conservation Division. The hearing will be conducted on **April 21**, **2022** beginning at 8:15 a.m.

During the COVID-19 Public Health Emergency, state buildings are closed to the public and hearings will be conducted remotely. To participate in the electronic hearing, see the instructions posted on the OCD Hearings website: https://www.emnrd.nm.gov/ocd/hearing-info/. You are not required to attend this hearing, but as an owner of an interest that may be affected by this application, you may appear and present testimony. Failure to appear at that time and become a party of record will preclude you from challenging the matter at a later date.

Pursuant to Division Rule 19.15.4.13.B, a party who intends to present evidence at the hearing shall file a pre-hearing statement and serve copies on other parties, or the attorneys of parties who are represented by counsel, at least four business days in advance of a scheduled hearing, but in no event later than 5:00 p.m. mountain time, on the Thursday preceding the scheduled hearing date. The statement must be filed at the Division's Santa Fe office or submitted through the OCD E-Permitting system (https://wwwapps.emnrd.state.nm.us/ocd/ocdpermitting/) and should include: the names of the parties and their attorneys, a concise statement of the case, the names of all witnesses the party will call to testify at the hearing, the approximate time the party will need to present its case, and identification of any procedural matters that are to be resolved prior to the hearing. Please do not hesitate to contact Mark Hajdik at 432-257-3886 or mhajdik@colgateenergy.com if you have any questions about this matter.

Sincerely,

/s/ Dana S. Hardy

Dana S. Hardy

Enclosure

APPLICATION OF COLGATE OPERATING LLC FOR COMPULSORY POOLING, EDDY COUNTY, NEW MEXICO

Case No. 22669-22671; 22689-95

NOTICE LETTERS-WORKING INTERESTS

PARTY	NOTICE LETTER SENT	RETURN RECEIVED
Abbejane Masterson Bates	03/10/22	03/18/22
7433 Marquette Street		
Dallas, TX 75225		
Beaird Mineral Interests, LP	03/10/22	04/04/22-returned as
Attn: Vicki Osborn		refused-unable to
5121 McKinney Avenue		forward
Dallas, TX 75025		
J. Manly Bryan and wife Joanne L.	03/10/22	03/18/22
Bryan, for the life of the survivor,		
Remainder to JM Bryan Oil, LLC		
P.O. Box 33349		
Fort Worth, TX 76162		
Chevron Oil & Gas Company	03/10/22	03/18/22
P.O. Box 1722		
Tulsa, OK 74101		
Charles Eugene Cooper Trust	03/10/22	03/16/22
P.O. Box 117		
Canyon, TX 79015		
Lillie Costanzo Trust fbo Brian	03/10/22	No return received,
Balliet		USPS status: Delivered
325 Russet Run		to Agent for Final
Pittsboro, NC 27312		Delivery 3/14/22
Douglas C. Cranmer and Russell B.	03/10/22	No return received
Cranmer, Trustees of the Russell B.		
Cranmer Irrevocable Trust		
202 North Gateway Circle		
Wichita, KS 67230		
Douglas C. Cranmer	03/10/22	No return received
202 North Gateway Circle		
Wichita, KS 67230		
Russell B. Cranmer	03/10/22	03/18/22
707 N. Lake Crest Place		
Andover, KS 67002		
Trustees of the Alice G. Davis	03/10/22	03/16/22
Trust		
299 West 31st Street, Cottage 473		
Sea Island, GA 31561		

Colgate Operating, LLC Case No. 22670-22671 Exhibit D-2

APPLICATION OF COLGATE OPERATING LLC FOR COMPULSORY POOLING, EDDY COUNTY, NEW MEXICO

Case No. 22669-22671; 22689-95

J.W. Davis	03/10/22	03/16/22
299 West 31st Street, Cottage 473		
Sea Island, GA 31561		
Clinton H. Dean, Jr.	03/10/22	03/31/22-returned-unable
4212 O'Keefe		to forward
El Paso, TX 79902		
Clinton H. Dean, Jr.	03/14/22	03/18/22
6006 Balcones, #32		
El Paso, TX 79902		
Michael C. Dean	03/10/22	03/16/22
13306 Onion Creek Drive		
Manchaca, TX 78652		
Robert R. Dean	03/10/22	03/16/22
22747 Estacado		
San Antonio, TX 78216		
Virginia B. Dean	03/10/22	03/16/22
22747 Estacado		
San Antonio, TX 78216		
Virginia B. Dean Estate	03/14/22	03/18/22
6006 Balcones, #32		
El Paso, TX 79912		
Virginia B. Dean, Clinton H. Dean,	03/10/22	03/16/22
Jr. and Robert Russell Dean, Co-		
Trustees of the Clinton H. Dean		
Testamentary Trust		
22747 Estacado		
El Paso, TX 79912		
Virginia B. Dean, Clinton H. Dean,	03/14/22	03/18/22
Jr. and Robert Russell Dean, Co-		
Trustees of the Clinton H Dean		
Testamentary Trust		
6006 Balcones, #32		
El Paso, TX 79912		
Myrlene Mannschreck Dillon	03/10/22	04/07/22
1383 CR 141		
Coleman, TX 76834		
Dome Petroleum Corp.	03/10/22	No return received,
Attn: Outside Operated JV		USPS status: Delivered
P.O. Box 940970		PO Box 3/15/22
Houston, TX 77094		

APPLICATION OF COLGATE OPERATING LLC FOR COMPULSORY POOLING, EDDY COUNTY, NEW MEXICO

Case No. 22669-22671; 22689-95

Dorchester Exploration Inc.	03/10/22	03/31/22-returned as not
P.O. Box 4391		at location
Houston, TX 77210		
Dorsar Investment Company	03/10/22	03/16/22
4855 N. Mesa St., Unit 120		
El Paso, TX 79912		
Ensource, Inc.	03/10/22	03/16/22
1201 Louisiana, Suite 1000		
Houston, TX 77002		
Robert G. Ettelson	03/10/22	03/31/22-returned as
2650 Lakeview Avenue		undeliverable (passed
Chicago, IL 60614		away on 3/15/22)
Bill Ferguson	03/10/22	04/04/22-returned-unable
2700 Liberty Tower		to forward
Oklahoma City, OK 73102		
Galkay, a joint venture	03/10/22	No return received,
2 Graylyn Place		USPS status: Delivered
Winston-Salem, NC 27106		to agent for final delivery
		3/15/22
James Kenneth Garrett	03/10/22	03/21/22
1293 Buck Ridge Drive NE		
Rochester, MN 55906		
Joyce Eline Garrett	03/10/22	03/16/22
625 Dayton Ave.		
St. Paul, MN 55104		
Estate of E. Dwayne Hamilton	03/10/22	No return received
1497 CR 141		
Coleman, TX 76834		
Harvard Exploration Company	03/10/22	3/14/22 – returned with
200 E. 2 nd Street		no signature
Roswell, NM 88201		
William L. Hilliard	03/10/22	Delivered, left with
313 E. Loma Alta Dr.		individual 3/15/22
Altadena, CA 91001		
Kedco Management	03/10/22	03/31/22-returned-no
100 S. Main, #300 Hardage Center		such number
Wichita, KS 67202		

APPLICATION OF COLGATE OPERATING LLC FOR COMPULSORY POOLING, EDDY COUNTY, NEW MEXICO

Case No. 22669-22671; 22689-95

Maria I III.	03/10/22	03/18/22
Mary L. Kline 2638 Burton St. SE	03/10/22	03/18/22
Grand Rapids, MI 49546	02/10/22	02/21/22
Robert H. Krieble	03/10/22	03/21/22
P.O. Box 507		
Old Lyme, CT 06371		0.2 (2.1 (2.2
John B. Meaders	03/10/22	03/21/22
2908 Corby Drive		
Plano, TX 75025		
Gerald L. Michard	03/10/22	No return received
11015 East 63 rd Street South		
Derby, KS 67037		
Mallory L. Miller, Jr.	03/10/22	03/16/22
4617 117 th Street		
Lubbock, TX 79424		
Patricia Louis Miller	03/10/22	03/16/22
5413 Topper Drive		
North Richland Hills, TX 76180		
Paul Burke Miller	03/10/22	No return received
1201 E. Main St., #125		
Round Rock, TX 78664		
Michael Harrison Moore, Trustee	03/10/22	03/21/22
Michael Harrison Moore 2006		
Trust		
P.O. Box 51570		
Midland, TX 79710		
Richard Lyons Moore 2006 Trust	03/10/22	Picked up at Post Office
P.O. Box 94077		3/22/22
Southlake, TX 76092		
Pregler Oil Company, LLC	03/10/22	03/16/22
110 W. 7 th St., Ste. 720		
Tulsa, OK 74119-1117		
Reeves County Systems, Inc.	03/10/22	03/18/22
P.O. Box 152		
Odessa, TX 79760-0152		
John G. Rocovich, Jr.	03/10/22	03/18/22
P.O. Box 13606		33: -3:
Roanoke, VA 24034		
, : : • • •	1	1

APPLICATION OF COLGATE OPERATING LLC FOR COMPULSORY POOLING, EDDY COUNTY, NEW MEXICO

Case No. 22669-22671; 22689-95

John S. Ross, Jr.	03/10/22	03/16/22
110 N. Woodrow Lane, Suite 120		
Denton, TX 76205		
Sombrero Associates	03/10/22	No return received
1 Chase Manhattan Plaza		
New York, NY 10005		
Krista Alicen Stephenson Trust	03/10/22	03/18/22
1799 Oak Ridge St.		
Hideaway, TX 75771		
Paul Umbarger and Zofia	03/10/22	No return received
Umbarger		
10 Woodstock Ct.		
Hilton Head, SC 29928		
Ted J. Werts	03/10/22	No return received
426 Courtleigh St.		
Wichita, KS 67218		
Wes-Tex Drilling Company	03/10/22	03/21/22
400 Pine St., #700		
Abilene, TX 79601		

APPLICATION OF COLGATE OPERATING LLC FOR COMPULSORY POOLING, EDDY COUNTY, NEW MEXICO

Case No. 22669-22671; 22689-95

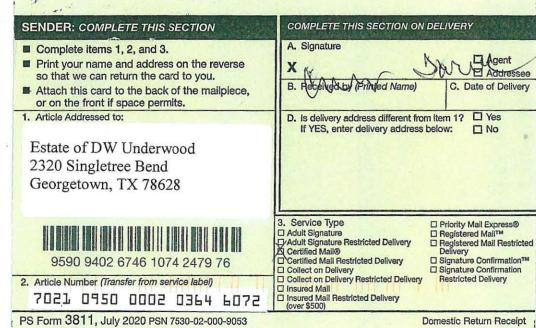
NOTICE LETTERS-RECORD TITLE OWNERS

PARTY	NOTICE LETTER SENT	RETURN RECEIVED
Mewbourne Oil Company	04/01/22	4/11/22
P.O. Box 7698		
Tyler, TX 79701		
OXY USA Inc.	04/01/22	04/08/22
5 Greenway Plaza, Suite 110		
Houston, TX 77046		
Estate of D.W. Underwood	04/01/22	04/11/22
2320 Singletree Bend		
Georgetown, TX 78628		
Estate of J.C. Williamson	04/01/22	4/18/22
P.O. Box 16		
Midland, TX 79701		

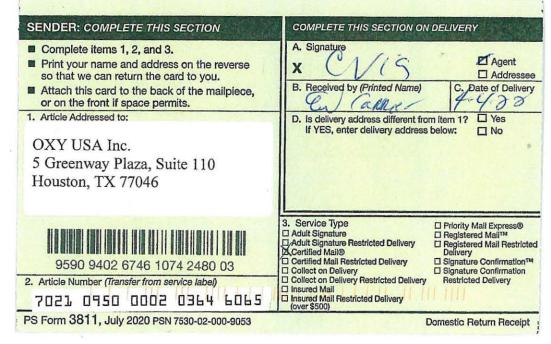


















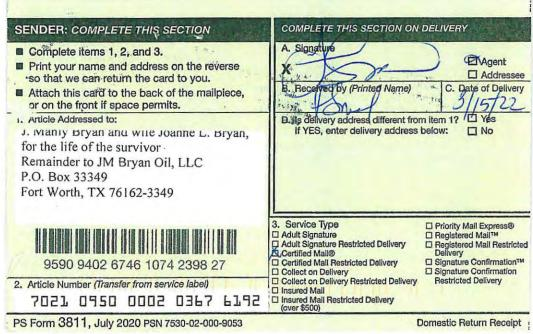




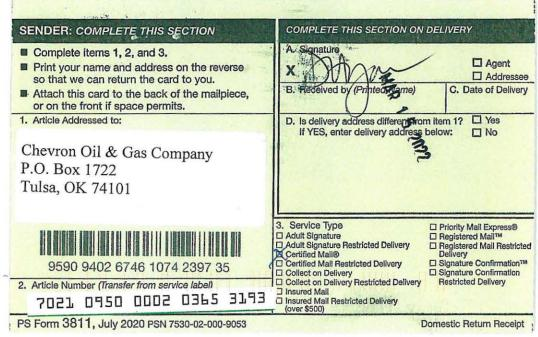









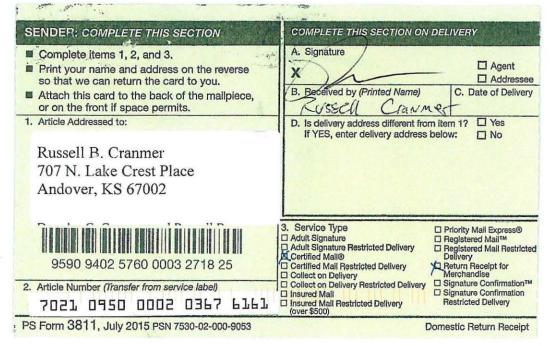




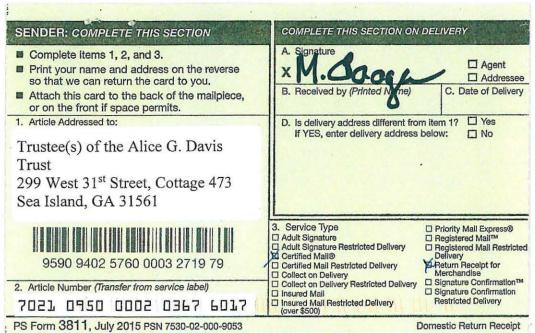




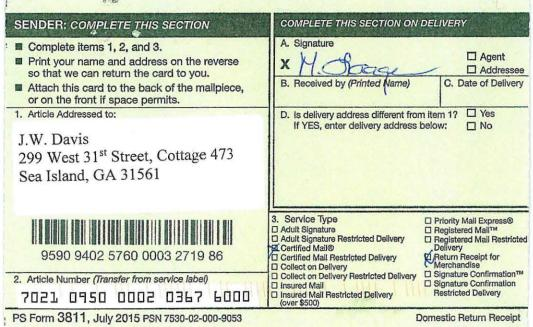




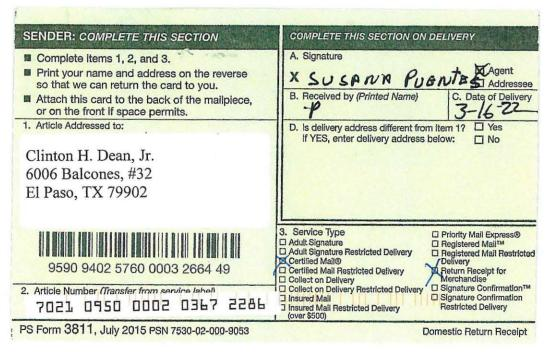




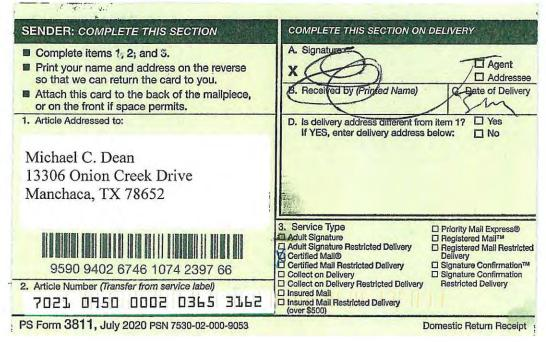




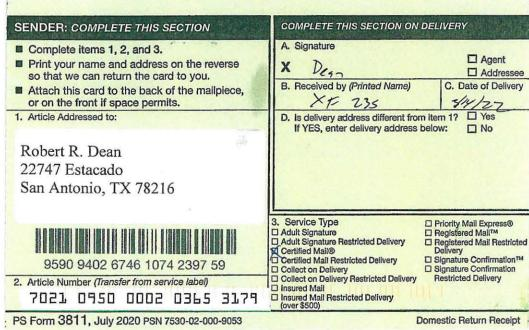




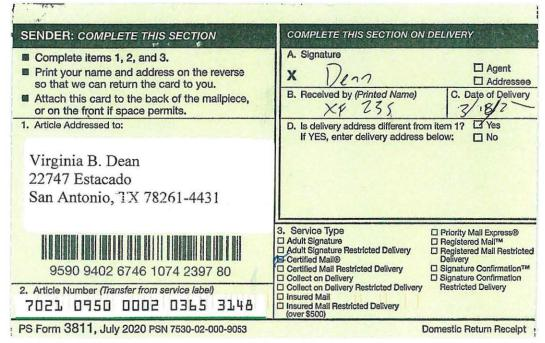




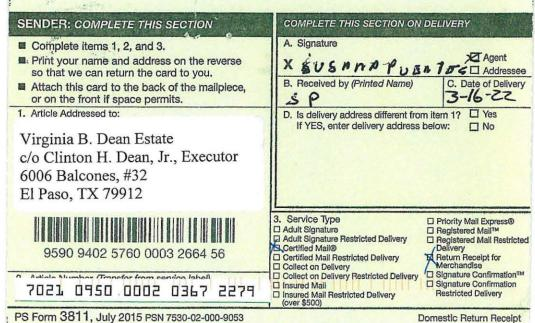




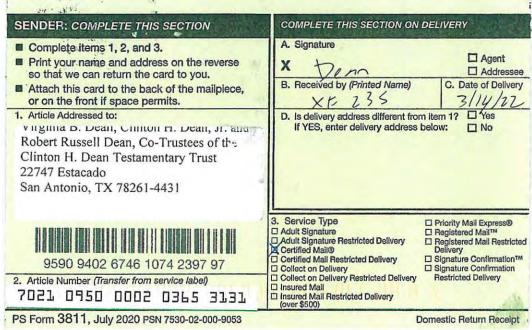




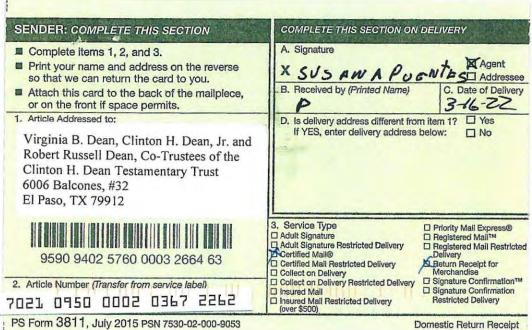




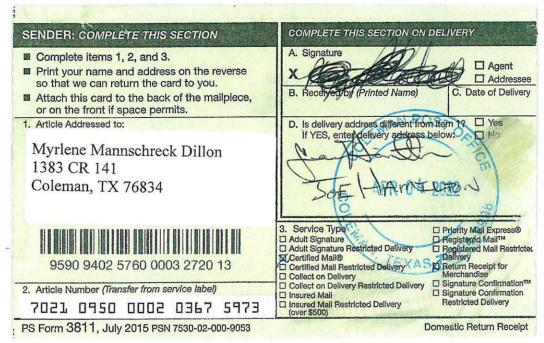




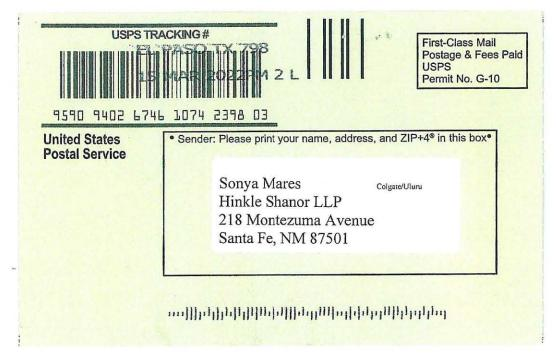




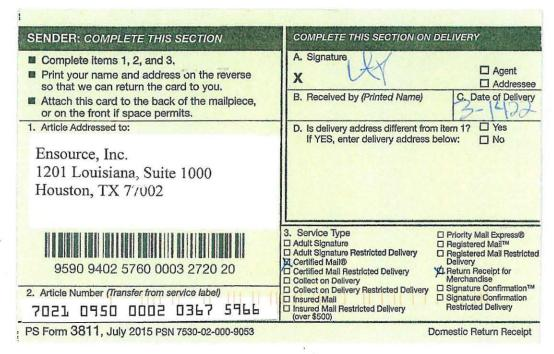




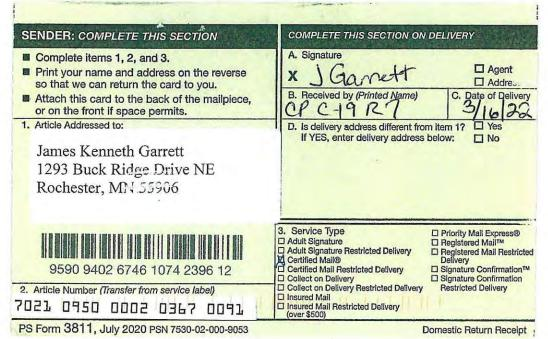




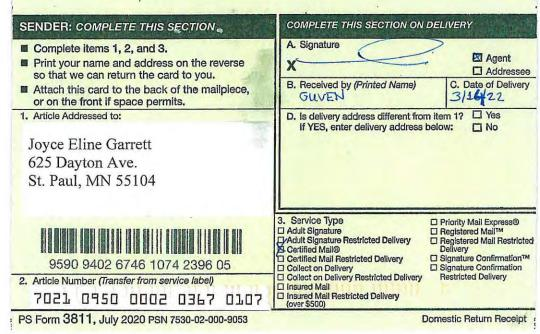




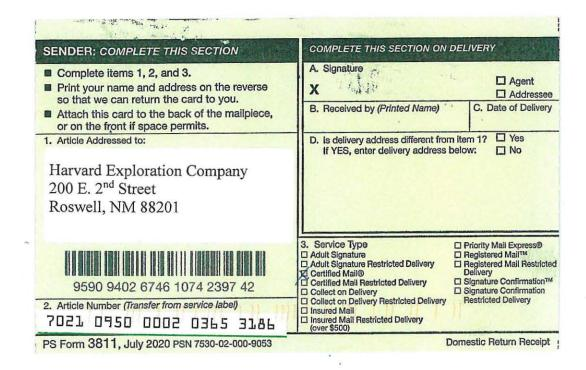








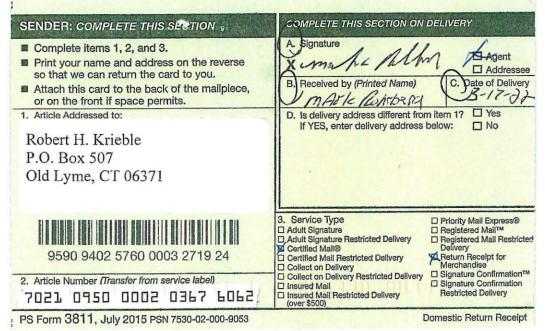




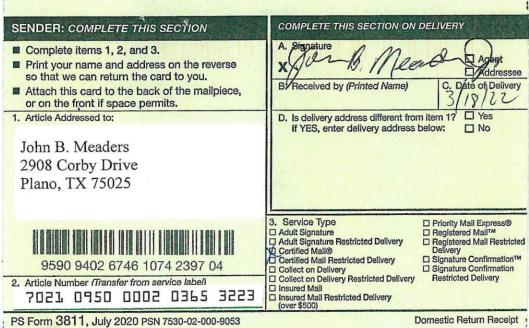






















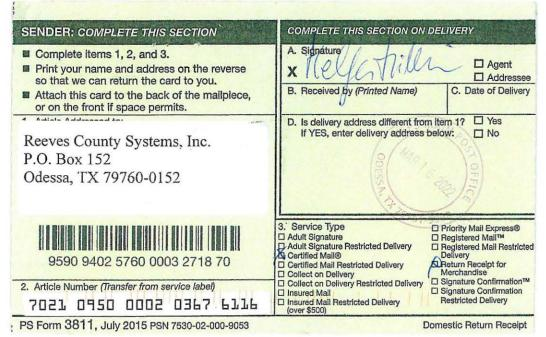




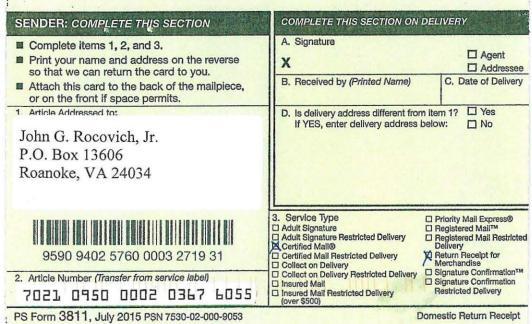




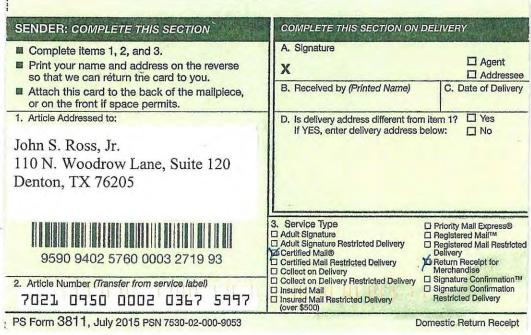








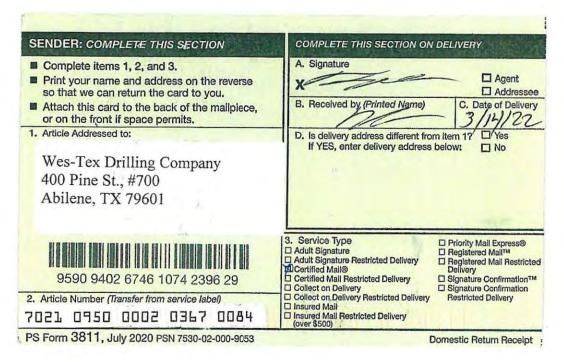
























Released to Imaging: 4/20/2022 8:08:28 AM













Released to Imaging: 4/20/2022 8:08:28 AM

Received by OCD: 4/19/2022 4:58:00 PM

100		
7 PN 37	or delivery information, visit our website a	USE
\$ EXT. 2000 0540 \$ 100 \$	a Services & Fees (check box, add fee as appropriate) Return Receipt (hardcopy) \$ Return Receipt (electronic) \$ Certified Mail Restricted Delivery \$ Adult Signature Required Adult Signature Restricted Delivery \$ and the state of the state	Postmark Here
Sen U Sire	f To Galkay, a joint venture	



HINKLE SHANOR LLP

ATTORNEYS AT LAW

SANTA FE, NEW MEXICO 87504 PO BOX 2068 · 218 MONTEZUMA

EE, MAS

extra Services & Fees (check box, of Return Receipt (hardcopy) Certified Mail Restricted Delivery

Certified Mail Fee

59E0

Return Receipt (electronic) Adult Signature Required

2000

Adult Signature Restricted Deliv

S Total Postage and Fees

0560

For delivery information, visit our website at www.usps.com

CERTIFIED MAIL® RECEIPT

Domestic Mail Only

3576

U.S. Postal Service"

8881

Beaird Mineral Interests, LP 5121 McKinney Ave. Attn: Vicki Osborn

Dallas, TX 75025

ra rr

NIXIE

See Reverse for Instructions

PS Form 3800, April 2015 PSN 7530-02-000-9047

Beaird Mineral Interests, LP Attn: Vicki Osborn 5121 McKinney Ave. Dallas, TX 75025

Street and Ap City, State, Z

Sent To

TOOL

731

RETURN TO SENDER UNABLE TO FORWARD

87504206868 BC:

14114 | 14114 | 1414 | 1414 | 1414 | 1414 | 1414 | 1414 | 1414 | 1414 | 1414 | 1414 | 1414 | 1414 | 1414 | 1414 | 1414 | 1414 | 1414 | 1414 | 1414 | 1414 | 1414 | 1414 | 1414 | 1414 | 1414 | 1414 | 1414 | 1414 | 1414 | 1414 | 1414 | 1414 | 1414 | 1414 | 1414 | 1414 | 1414 | 1414 | 1414 | 1414 | 1414 | 1414 | 1414 | 1414 | 1414 | 1414 | 1414 | 1414 | 1414 | 1414 | 1414 | 1414 | 1414 | 1414 | 1414 | 1414 | 1414 | 1414 | 1414 | 1414 | 1414 | 1414 | 1414 | 1414 | 1414 | 1414 | 1414 | 1414 | 1414 | 1414 | 1414 | 1414 | 1414 | 1414 | 1414 | 1414 | 1414 | 1414 | 1414 | 1414 | 1414 | 1414 | 1414 | 1414 | 1414 | 1414 | 1414 | 1414 | 1414 | 1414 | 1414 | 1414 | 1414 | 1414 | 1414 | 1414 | 1414 | 1414 | 1414 | 1414 | 1414 | 1414 | 1414 | 1414 | 1414 | 1414 | 1414 | 1414 | 1414 | 1414 | 1414 | 1414 | 1414 | 1414 | 1414 | 1414 | 1414 | 1414 | 1414 | 1414 | 1414 | 1414 | 1414 | 1414 | 1414 | 1414 | 1414 | 1414 | 1414 | 1414 | 1414 | 1414 | 1414 | 1414 | 1414 | 1414 | 1414 | 1414 | 1414 | 1414 | 1414 | 1414 | 1414 | 1414 | 1414 | 1414 | 1414 | 1414 | 1414 | 1414 | 1414 | 1414 | 1414 | 1414 | 1414 | 1414 | 1414 | 1414 | 1414 | 1414 | 1414 | 1414 | 1414 | 1414 | 1414 | 1414 | 1414 | 1414 | 1414 | 1414 | 1414 | 1414 | 1414 | 1414 | 1414 | 1414 | 1414 | 1414 | 1414 | 1414 | 1414 | 1414 | 1414 | 1414 | 1414 | 1414 | 1414 | 1414 | 1414 | 1414 | 1414 | 1414 | 1414 | 1414 | 1414 | 1414 | 1414 | 1414 | 1414 | 1414 | 1414 | 1414 | 1414 | 1414 | 1414 | 1414 | 1414 | 1414 | 1414 | 1414 | 1414 | 1414 | 1414 | 1414 | 1414 | 1414 | 1414 | 1414 | 1414 | 1414 | 1414 | 1414 | 1414 | 1414 | 1414 | 1414 | 1414 | 1414 | 1414 | 1414 | 1414 | 1414 | 1414 | 1414 | 1414 | 1414 | 1414 | 1414 | 1414 | 1414 | 1414 | 1414 | 1414 | 1414 | 1414 | 1414 | 1414 | 1414 | 1414 | 1414 | 1414 | 1414 | 1414 | 1414 | 1414 | 1414 | 1414 | 1414 | 1414 | 1414 | 1414 | 1414 | 1414 | 1414 | 1414 | 1414 | 1414 | 1414 | 1414 | 1414 | 1414 | 1414 | 1414 | 1414 | 1414 | 1414 | 1414 | 1414 | 1414 | 1414 | 1414 | 1414 | 1414 | 1414 | 1414 | 1414 | 1414 | 1414 | 1414 | 1414 |

0003/25/22 DE 1

Released to Imaging: 4/20/2022 8:08:28 AM

Received by OCD: 4/19/2022 4:58:00 PM

Page 105 of 177

FROM



HINKLE SHANOR LLP

SANTA FE, NEW MEXICO 87504 PO BOX 2068 · 218 MONTEZUMA

8409

2700 Liberty Tower Bill Ferguson

Oklahoma City, OK 73102

For delivery information, visit our website at www.usps.com[®] Domestic Mail Only

Certified Mail Fee

CERTIFIED MAIL® RECEIPT

U.S. Postal Service

S

Extra Services & Fees (cineck box, add fee as appropriate Pleturn Receipt (hardcopy)

| Return Receipt (hardcopy)
| Cortified Mail Restricted Delivery \$
| Adult Signature Required | \$ Adult Signature Restricted Delivery 74ED 2000

Postmark Here

fotal Postage and Fees

0560

Bill Ferguson 2700 Liberty Tower Oklahoma City, OK 73102 Street and Apt. City, State, ZIF TZOL

PS Form 3800, April 2015 PSN 7530-02-000-9047

FERGTOO 731 CC 1 N C0183/26/22 UNABLE TO FORWARD/FOR REVIEW

BC: 87504999955 DUZZ66N085153-00934


The second secon



Page 106 of 177

\$ 009

0000913767 MAR 1 MAILED FROM ZIP CODE



See Reverse for Instructions FE, NM & SE For delivery information, visit our website at www.usps.com* CERTIFIED MAIL® RECEIPT pS Form 3800, April 2015 PSN 7530-02-000-9047 Xtra Services & Fees (check box, add fee as a Peturn Receipt (hardcopy) U.S. Postal Service" Robert G. Ettelson 2650 Lakeview Avenue Chicago, IL 60614 Adult Signature Restricted Delivery \$ Domestic Mail Only Certified Mail Restricted Del Return Receipt (electronic) otal Postage and Fees Adult Signature Required City, State, 211777 fied Mail Fee Street and Sent To TOOL 0560 5000 L9ED 5819

NIXIE

0103/20

WENDER M

Page 107 of 177

ANK

CERTIFIED MAIL® RECEIPT U.S. Postal Service" Domestic Mail Only

e at www.usps.com*.	U	I, FE, MI	616	Postmark O	Here	(10 202)	3	,
ror delivery information, visit our website at www.usps.com	4 0 1 1	Certified Mail Fee	Extra Services & Fees (check box, add fee as fronterial) Return Receipt (hardcopy)	Return Receipt (electronic) S Certified Mail Restricted Delivery Certified Mail Restricted Delivery S Certified Delivery S	Adult Signature Required	Postage	\$	Total Postage and Fees

Street and Apt. N 4212 O'Keefe El Paso, TX 79902 City, State, ZIP+

See Reverse for Instructions PS Form 3800, April 2015 PSN 7530-02-000-9047

HINKLE SHANOR LLP PO BOX 2068 · 218 MONTEZUMA ATTORNEYS AT LAW

FROM

SANTA FE, NEW MEXICO 87504

Clinton H. Dean, Jr. El Paso, TX 79902 4212 O'Keefe

NIXIE

0103/20/22

RETURN TO SENDER ATTEMPTED - NOT KNOWN UNABLE TO FORWARD

30

USPS Tracking[®]

FAQs >

Track Another Package +

Tracking Number: 70210950000203676079

Remove X

This is a reminder to arrange for redelivery of your item before April 27, 2022 or your item will be returned on April 28, 2022. You may arrange redelivery by using the Schedule a Redelivery feature on this page or may pick up the item at the Post Office indicated on the notice.

USPS Tracking Plus[®] Available ✓

Reminder to Schedule Redelivery of your item before April 27, 2022

Schedule Redelivery ✓

Tracking History

Text & Email Updates	~
Schedule Redelivery	~

Reminder to Schedule Redelivery of your item before April 27, 2022

This is a reminder to arrange for redelivery of your item before April 27, 2022 or your item will be returned on April 28, 2022. You may arrange redelivery by using the Schedule a Redelivery feature on this page or may pick up the item at the Post Office indicated on the notice.

April 13, 2022, 7:36 am Available for Pickup SANTA FE, NM 87504

April 13, 2022, 7:28 am

Out for Delivery SANTA FE, NM 87501

April 13, 2022, 7:17 am

Arrived at Post Office SANTA FE, NM 87501

April 12, 2022

In Transit to Next Facility

April 9, 2022, 3:53 pm

Arrived at USPS Regional Facility PHOENIX AZ DISTRIBUTION CENTER ANNEX

March 28, 2022, 9:14 am

Forward Expired TUCSON, AZ 85718

March 27, 2022, 1:08 am

Departed USPS Regional Facility TUCSON AZ DISTRIBUTION CENTER

March 26, 2022, 5:06 pm

Arrived at USPS Regional Facility TUCSON AZ DISTRIBUTION CENTER

March 24, 2022, 8:54 pm

Departed USPS Facility ALBUQUERQUE, NM 87101

March 22, 2022, 4:44 pm

Arrived at USPS Facility ALBUQUERQUE, NM 87101

March 21, 2022, 7:49 pm

Departed USPS Regional Facility PHOENIX AZ DISTRIBUTION CENTER ANNEX

March 19, 2022, 9:13 pm

Arrived at USPS Regional Facility PHOENIX AZ DISTRIBUTION CENTER ANNEX

March 14, 2022, 9:41 am

Forward Expired TUCSON, AZ 85718

March 14, 2022, 6:58 am

Out for Delivery TUCSON, AZ 85718

March 14, 2022, 6:47 am

Arrived at Post Office TUCSON, AZ 85718

March 13, 2022, 4:48 am

Departed USPS Regional Facility TUCSON AZ DISTRIBUTION CENTER

March 12, 2022, 2:29 pm

Arrived at USPS Regional Origin Facility TUCSON AZ DISTRIBUTION CENTER

March 10, 2022, 9:50 pm

Departed USPS Facility ALBUQUERQUE, NM 87101

March 10, 2022, 8:57 pm

Arrived at USPS Origin Facility ALBUQUERQUE, NM 87101

March 10, 2022, 5:10 pm

Departed Post Office SANTA FE, NM 87501

March 10, 2022, 4:50 pm

USPS in possession of item

USPS Tracking Plus®	~
Product Information	~

See Less ∧

Tracking Number: 70210950000203670053

Remove X

Your item was picked up at the post office at 11:19 am on March 22, 2022 in SOUTHLAKE, TX 76092.

USPS Tracking Plus[®] Available ✓

⊘ Delivered, Individual Picked Up at Post Office

March 22, 2022 at 11:19 am SOUTHLAKE, TX 76092

Get Updates ✓

Text & Email Updates Tracking History

March 22, 2022, 11:19 am

Delivered, Individual Picked Up at Post Office SOUTHLAKE, TX 76092

Your item was picked up at the post office at 11:19 am on March 22, 2022 in SOUTHLAKE, TX 76092.

Reminder to Schedule Redelivery of your item

March 14, 2022, 11:50 am

Available for Pickup SOUTHLAKE, TX 76092

March 13, 2022, 5:00 am

Departed USPS Regional Facility FORT WORTH TX DISTRIBUTION CENTER

March 12, 2022, 9:10 am

Arrived at USPS Regional Facility FORT WORTH TX DISTRIBUTION CENTER

March 11, 2022

In Transit to Next Facility

March 10, 2022, 9:50 pm

Departed USPS Facility ALBUQUERQUE, NM 87101

March 10, 2022, 8:57 pm

Arrived at USPS Origin Facility ALBUQUERQUE, NM 87101

March 10, 2022, 5:10 pm

Departed Post Office SANTA FE, NM 87501

March 10, 2022, 4:50 pm

USPS in possession of item SANTA FE, NM 87501

USPS Tracking Plus®



Product Information



See Less <

Tracking Number: 70210950000203676024

Remove X

This is a reminder to arrange for redelivery of your item or your item will be returned to sender.

USPS Tracking Plus[®] Available ✓

Reminder to Schedule Redelivery of your item

Get Updates ✓

Text & Email Updates



Tracking History



Reminder to Schedule Redelivery of your item

This is a reminder to arrange for redelivery of your item or your item will be returned to sender.

March 14, 2022, 1:02 pm

Notice Left (No Authorized Recipient Available)

HILTON HEAD ISLAND, SC 29928

March 13, 2022, 4:31 pm

Departed USPS Regional Facility

CHARLESTON SC PROCESSING CENTER

March 13, 2022, 1:35 am Arrived at USPS Regional Facility CHARLESTON SC PROCESSING CENTER

March 12, 2022 In Transit to Next Facility March 10, 2022, 10:56 pm Departed USPS Origin Facility ALBUQUERQUE, NM 87101 March 10, 2022, 8:57 pm Arrived at USPS Origin Facility ALBUQUERQUE, NM 87101 March 10, 2022, 5:10 pm Departed Post Office SANTA FE, NM 87501 March 10, 2022, 4:50 pm USPS in possession of item SANTA FE, NM 87501 **USPS Tracking Plus® Product Information**

See Less ^

Tracking Number: 70210950000203670022

Remove X

USPS Tracking Plus[®] Available ✓

In Transit to Next Facility

April 13, 2022

Get Updates ✓

Text & Email Updates



Tracking History



April 13, 2022

In Transit to Next Facility

Your package is moving within the USPS network and is on track to be delivered to its final destination. It is currently in transit to the next facility.

Feedbac

April 9, 2022, 7:16 am

Departed USPS Regional Facility
OKLAHOMA CITY OK DISTRIBUTION CENTER

April 8, 2022, 10:23 am

Arrived at USPS Regional Facility
OKLAHOMA CITY OK DISTRIBUTION CENTER

March 30, 2022, 5:07 pm

Unclaimed/Being Returned to Sender ROUND ROCK, TX 78664

Reminder to Schedule Redelivery of your item

March 15, 2022, 10:27 am

Notice Left (No Authorized Recipient Available) ROUND ROCK, TX 78664 March 15, 2022, 2:17 am

Departed USPS Regional Facility

March 10, 2022, 4:50 pm USPS in possession of item SANTA FE, NM 87501	
March 10, 2022, 5:10 pm Departed Post Office SANTA FE, NM 87501	Teduback
March 10, 2022, 8:57 pm Arrived at USPS Origin Facility ALBUQUERQUE, NM 87101	
March 10, 2022, 9:50 pm Departed USPS Facility ALBUQUERQUE, NM 87101	
March 13, 2022, 10:33 am Arrived at USPS Regional Facility AUSTIN TX DISTRIBUTION CENTER	

See Less ∧

Tracking Number: 70210950000203676109

Remove X

because of an incomplete address.

USPS Tracking Plus[®] Available ✓

Insufficient Address

March 21, 2022 at 9:59 am NEW YORK, NY 10005

Get Updates ✓

See More ✓

Tracking Number: 70210950000203676123

Remove X

Your package is moving within the USPS network and is on track to be delivered to its final destination. It is currently in transit to the next facility.

Feedba

USPS Tracking Plus[®] Available ✓

In Transit to Next Facility

April 13, 2022

Get Updates ✓

Text & Email Updates

Tracking History

^

April 13, 2022

In Transit to Next Facility

Your package is moving within the USPS network and is on track to be delivered to its final destination. It is currently in transit to the next facility.

April 9, 2022, 3:00 am

Arrived at USPS Regional Facility
COLORADO SPRINGS CO DISTRIBUTION CENTER

April 6, 2022, 11:56 am

Unclaimed/Being Returned to Sender WICHITA, KS 67208

Reminder to Schedule Redelivery of your item

March 14, 2022, 6:25 pm

Available for Pickup WICHITA, KS 67208

March 14, 2022, 11:22 am

Notice Left (No Authorized Recipient Available) WICHITA, KS 67218

March 12, 2022, 8:05 pm

Departed USPS Regional Facility
WICHITA KS DISTRIBUTION CENTER

March 12, 2022, 9:59 am

Arrived at USPS Regional Facility WICHITA KS DISTRIBUTION CENTER

March 10, 2022, 9:50 pm

Departed USPS Facility
ALBUQUERQUE, NM 87101

March 10, 2022, 8:57 pm

Arrived at USPS Origin Facility ALBUQUERQUE, NM 87101

March 10, 2022, 5:10 pm

Departed Post Office SANTA FE, NM 87501 -eedbacl

Remove X

March 10, 2022, 4:50 pm USPS in possession of item SANTA FE, NM 87501

USPS Tracking Plus®	~
Product Information	~

See Less ^

Tracking Number: 70210950000203676178

Your package is moving within the USPS network and is on track to be delivered to its final destination. It is currently in transit to the next facility.

USPS Tracking Plus[®] Available ✓

In Transit to Next Facility

March 16, 2022

Get Updates ✓

Text & Email Updates Tracking History

March 16, 2022

In Transit to Next Facility

Your package is moving within the USPS network and is on track to be delivered to its final destination. It is currently in transit to the next facility.

March 12, 2022, 8:44 pm

Departed USPS Regional Facility

WICHITA KS DISTRIBUTION CENTER	
March 12, 2022, 9:59 am Arrived at USPS Regional Facility WICHITA KS DISTRIBUTION CENTER	
March 10, 2022, 9:50 pm Departed USPS Facility ALBUQUERQUE, NM 87101	
March 10, 2022, 9:04 pm Arrived at USPS Origin Facility ALBUQUERQUE, NM 87101	
March 10, 2022, 5:10 pm Departed Post Office SANTA FE, NM 87501	
March 10, 2022, 4:50 pm USPS in possession of item SANTA FE, NM 87501	7
USPS Tracking Plus®	~
Product Information	~

See Less ∧

Tracking Number: 70210950000203676093

Remove X

ALTADENA, CA 91001.

USPS Tracking Plus[®] Available ✓

OVER IT IS NOT THE PROPERTY OF THE PROPERTY O

March 15, 2022 at 12:39 pm ALTADENA, CA 91001

Get Updates ✓

Text & Email Updates



Tracking History



March 15, 2022, 12:39 pm

Delivered, Left with Individual

ALTADENA, CA 91001

Your item was delivered to an individual at the address at 12:39 pm on March 15, 2022 in ALTADENA, CA 91001.

Feedbac

March 15, 2022, 7:16 am

Out for Delivery

ALTADENA, CA 91001

March 15, 2022, 7:05 am

Arrived at Post Office

ALTADENA, CA 91001

March 14, 2022

In Transit to Next Facility

March 12, 2022, 2:19 pm

Arrived at USPS Regional Facility

VAN NUYS CA DISTRIBUTION CENTER

March 12, 2022, 6:32 am

Arrived at USPS Regional Facility

SANTA CLARITA CA DISTRIBUTION CENTER

March 10, 2022, 9:50 pm
Departed USPS Facility
ALBUQUERQUE, NM 87101

March 10, 2022, 8:57 pm
Arrived at USPS Facility
ALBUQUERQUE, NM 87101

USPS Tracking Plus®

Product Information

See Less ^

Remove X

Tracking Number: 70210950000203675935

Your item has been delivered and is available at a PO Box at 10:50 am on March 15, 2022 in HOUSTON, TX 77079.

USPS Tracking Plus[®] Available ✓



March 15, 2022 at 10:50 am HOUSTON, TX 77079

Get Updates ✓

Text & Email Updates

Tracking History



March 15, 2022, 10:50 am

Delivered, PO Box HOUSTON, TX 77079

Your item has been delivered and is available at a PO Box at 10:50 am on March 15, 2022 in HOUSTON,

TX 77079.

March 14, 2022, 2:01 am

Departed USPS Regional Facility
NORTH HOUSTON TX DISTRIBUTION CENTER

March 12, 2022, 4:21 pm

Arrived at USPS Regional Facility
NORTH HOUSTON TX DISTRIBUTION CENTER

March 11, 2022

In Transit to Next Facility

March 10, 2022, 9:50 pm

Departed USPS Facility
ALBUQUERQUE, NM 87101

March 10, 2022, 8:57 pm

Arrived at USPS Origin Facility ALBUQUERQUE, NM 87101

March 10, 2022, 5:10 pm

Departed Post Office SANTA FE, NM 87501

March 10, 2022, 4:50 pm

USPS in possession of item SANTA FE, NM 87501

USPS Tracking Plus®



Product Information



See Less ∧

Tracking Number: 70210950000203676147

Remove X

Your item has been delivered to an agent for final delivery in PITTSBORO, NC 27312 on March 14, 2022 at 12:12 pm.

USPS Tracking Plus[®] Available ✓

OVER IT IS NOT SENT OF SENT O

March 14, 2022 at 12:12 pm PITTSBORO, NC 27312

Feedbac

Get Updates ✓

Text & Email Updates



Tracking History



March 14, 2022, 12:12 pm

Delivered to Agent for Final Delivery

PITTSBORO, NC 27312

Your item has been delivered to an agent for final delivery in PITTSBORO, NC 27312 on March 14, 2022 at 12:12 pm.

March 14, 2022, 9:48 am

Out for Delivery

PITTSBORO, NC 27312

March 14, 2022, 9:37 am Arrived at Post Office PITTSBORO, NC 27312

March 13, 2022, 1:15 am

Departed USPS Regional Facility
GREENSBORO NC DISTRIBUTION CENTER

March 12, 2022, 8:26 am

Arrived at USPS Regional Facility
GREENSBORO NC DISTRIBUTION CENTER

March 11, 2022

In Transit to Next Facility

March 10, 2022, 9:50 pm

Departed USPS Facility ALBUQUERQUE, NM 87101

March 10, 2022, 8:57 pm

Arrived at USPS Origin Facility ALBUQUERQUE, NM 87101

March 10, 2022, 5:10 pm

Departed Post Office SANTA FE, NM 87501

March 10, 2022, 4:50 pm

USPS in possession of item SANTA FE, NM 87501

USPS Tracking Plus®

Product Information

18/24

Tracking Number: 70210950000203676154

Remove X

Your package is moving within the USPS network and is on track to be delivered to its final destination. It is currently in transit to the next facility.

USPS Tracking Plus[®] Available ✓

In Transit to Next Facility

March 16, 2022

Get Updates ✓

Text & Email Updates



Tracking History



March 16, 2022

In Transit to Next Facility

Your package is moving within the USPS network and is on track to be delivered to its final destination. It is currently in transit to the next facility.

March 12, 2022, 8:44 pm

Departed USPS Regional Facility

WICHITA KS DISTRIBUTION CENTER

March 12, 2022, 9:59 am

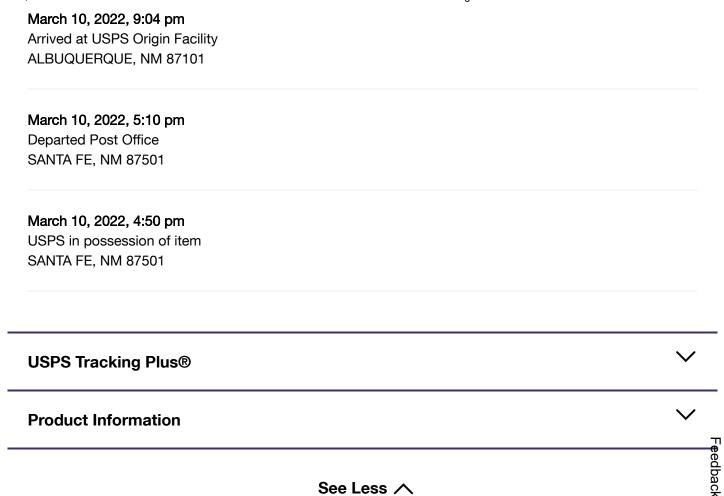
Arrived at USPS Regional Facility

WICHITA KS DISTRIBUTION CENTER

March 10, 2022, 9:50 pm

Departed USPS Facility

ALBUQUERQUE, NM 87101



Tracking Number: 70210950000203675980

Remove X

This is a reminder to arrange for redelivery of your item before April 27, 2022 or your item will be returned on April 28, 2022. You may arrange redelivery by using the Schedule a Redelivery feature on this page or may pick up the item at the Post Office indicated on the notice.

USPS Tracking Plus[®] Available ✓

Reminder to Schedule Redelivery of your item before April 27, 2022

Schedule Redelivery 🗸

Schedule Redelivery



Tracking History



Reminder to Schedule Redelivery of your item before April 27, 2022

This is a reminder to arrange for redelivery of your item before April 27, 2022 or your item will be returned on April 28, 2022. You may arrange redelivery by using the Schedule a Redelivery feature on this page or may pick up the item at the Post Office indicated on the notice.

April 13, 2022, 7:39 am

Notice Left (No Authorized Recipient Available) COLEMAN, TX 76834

April 13, 2022, 7:38 am

Arrived at Post Office COLEMAN, TX 76834

-eedbac

April 13, 2022, 12:09 am

Departed USPS Regional Destination Facility ABILENE TX DISTRIBUTION CENTER

April 11, 2022, 2:36 pm

Forwarded COLEMAN, TX

March 14, 2022

In Transit to Next Facility

March 14, 2022, 12:37 pm

Forwarded COLEMAN, TX

March 14, 2022, 7:53 am

Out for Delivery COLEMAN, TX 76834

March 14, 2022, 7:42 am Arrived at Post Office COLEMAN, TX 76834

March 13, 2022, 8:46 pm

Arrived at USPS Regional Facility
ABILENE TX DISTRIBUTION CENTER

March 12, 2022, 11:21 pm

Departed USPS Regional Facility
LUBBOCK TX DISTRIBUTION CENTER

March 12, 2022, 5:20 pm

Arrived at USPS Regional Facility LUBBOCK TX DISTRIBUTION CENTER

March 10, 2022, 9:50 pm

Departed USPS Facility ALBUQUERQUE, NM 87101

March 10, 2022, 8:57 pm

Arrived at USPS Origin Facility ALBUQUERQUE, NM 87101

March 10, 2022, 5:10 pm

Departed Post Office SANTA FE, NM 87501

March 10, 2022, 4:50 pm

USPS in possession of item SANTA FE, NM 87501

USPS Tracking Plus®

Product Information

edback

See Less ∧

Tracking Number: 70210950000203676031

Remove X

Your item has been delivered to an agent for final delivery in WINSTON SALEM, NC 27106 on March 15, 2022 at 1:56 pm.

USPS Tracking Plus[®] Available ✓

OVER IT IS NOT SENT OF SENT O

March 15, 2022 at 1:56 pm WINSTON SALEM, NC 27106

Get Updates ✓ Text & Email Updates

Tracking History

^

March 15, 2022, 1:56 pm

Delivered to Agent for Final Delivery WINSTON SALEM, NC 27106

Your item has been delivered to an agent for final delivery in WINSTON SALEM, NC 27106 on March 15, 2022 at 1:56 pm.

March 14, 2022, 8:41 pm

Departed USPS Regional Facility
GREENSBORO NC DISTRIBUTION CENTER

March 12, 2022, 8:26 am

Arrived at USPS Regional Facility
GREENSBORO NC DISTRIBUTION CENTER

March 11, 2022 In Transit to Next Facility March 10, 2022, 9:50 pm Departed USPS Facility ALBUQUERQUE, NM 87101 March 10, 2022, 8:57 pm Arrived at USPS Origin Facility ALBUQUERQUE, NM 87101 March 10, 2022, 5:10 pm Departed Post Office SANTA FE, NM 87501 March 10, 2022, 4:50 pm USPS in possession of item SANTA FE, NM 87501 **USPS Tracking Plus® Product Information**

See Less ∧

Can't find what you're looking for?

Go to our FAQs section to find answers to your tracking questions.

FAQs



HINKLE SHANOR LLP

ATTORNEYS AT LAW
PO BOX 2068
SANTA FE, NEW MEXICO 87504
505-982-4554 (FAX) 505-982-8623

WRITER:

Dana S. Hardy, Partner dhardy@hinklelawfirm.com

April 1, 2022

<u>VIA CERTIFIED MAIL</u> RETURN RECEIPT REQUESTED

TO OVERRIDING ROYALTY INTEREST OWNERS SUBJECT TO NOTICE

Re: Case Nos. 22693, 22695, 22694, 22692, 22691, 22690, 22689, 22671, 22670, 22669 - Applications of Colgate Operating, LLC for Compulsory Pooling and Overlapping Spacing Unit, Eddy County, New Mexico.

To whom it may concern:

This letter is to advise you that the enclosed applications were filed with the New Mexico Oil Conservation Division. The hearing will be conducted on **April 21, 2022** beginning at 8:15 a.m.

During the COVID-19 Public Health Emergency, state buildings are closed to the public and hearings will be conducted remotely. To participate in the electronic hearing, see the instructions posted on the OCD Hearings website: https://www.emnrd.nm.gov/ocd/hearing-info/. You are not required to attend this hearing, but as an owner of an interest that may be affected by this application, you may appear and present testimony. Failure to appear at that time and become a party of record will preclude you from challenging the matter at a later date.

Pursuant to Division Rule 19.15.4.13.B, a party who intends to present evidence at the hearing shall file a pre-hearing statement and serve copies on other parties, or the attorneys of parties who are represented by counsel, at least four business days in advance of a scheduled hearing, but in no event later than 5:00 p.m. mountain time, on the Thursday preceding the scheduled hearing date. The statement must be filed at the Division's Santa Fe office or submitted through the OCD E-Permitting system (https://www.apps.emnrd.state.nm.us/ocd/ocdpermitting/) and should include: the names of the parties and their attorneys, a concise statement of the case, the names of all witnesses the party will call to testify at the hearing, the approximate time the party will need to present its case, and identification of any procedural matters that are to be resolved prior to the hearing. Please contact Mark Hajdik at 432-257-3886 or mhajdik@colgateenergy.com if you have any questions about this matter.

Sincerely,

/s/ Dana S. Hardy

Dana S. Hardy

Enclosure

Colgate Operating, LLC Case Nos. 22670-22671 Exhibit D-3

PO BOX 2068 SANTA FE, NEW MEXICO 87504 505-982-4554 (FAX) 505-982-8623

PO BOX 10

STATE OF NEW MEXICO DEPARTMENT OF ENERGY, MINERALS AND NATURAL RESOURCES OIL CONSERVATION DIVISION

APPLICATION OF COLGATE OPERATING LLC FOR COMPULSORY POOLING, EDDY COUNTY, NEW MEXICO

Case No. 22669-22671; 22689-95

NOTICE LETTERS-ORRIS

PARTY	NOTICE LETTER SENT	RETURN RECEIVED
Harvey S. Apple and wife, Carolyn Apple 801 Mann Avenue Artesia, NM 88210	04/01/22	04/08/11
Baber Well Servicing Co. PO Box 1772 Hobbs, NM 88241	04/01/22	04/11/22
Estate of Maylon S. Baker 2405 W. Indiana Ave Midland, TX 79701	04/01/22	04/11/22
BCRK 2004 Wyckham Place Norman, OK 73072	04/01/22	04/11/22
CMP Viva LP 600 Travis St, Suite 7200 Houston, TX 77002	04/01/22	04/11/22
Estate of J.M. Dunbar & Amanda P. Dunbar Attn: Neil Dunbar 724 Ridgeside Dr Golden, CO 80401	04/01/22	04/11/22
Virginia K. Edelson 25 Seminole Circle West Hartford, CT 06117	04/01/22	No return received, USPS status: Addressee Unknown – Returned to Sender on 4/7/22
Sylvia K. Gibbs 1801 LaVaca Austin, TX 78701	04/01/22	

Colgate Operating, LLC Case No. 22670-22671 Exhibit D-4

STATE OF NEW MEXICO DEPARTMENT OF ENERGY, MINERALS AND NATURAL RESOURCES OIL CONSERVATION DIVISION

APPLICATION OF COLGATE OPERATING LLC FOR COMPULSORY POOLING, EDDY COUNTY, NEW MEXICO

Case No. 22669-22671; 22689-95

NOTICE LETTERS-ORRIS

D. Lloyd Henderson 332 San Saba St. Meadowlake, TX 78654	04/01/22	04/11/22
Sharron Wolfenbarger Jones 8207 NE Ward Rd Vancouver, WA 98682	04/01/22	
John D. Keslar Box 13 Oxford, NE 68967	04/01/22	No return received, USPS status: Delivered, Individual Picked Up at Post Office 4/18/22
Karl F. Koch 14140 Bruan Rd Golden, CO 80401	04/01/22	
Heirs of George A. Lauck and wife, Molly Lauck 151 Vernal Dr. Alamo, CA 94507	04/01/22	04/04/22
Estate of Gisella Olivero P.O. Box 3372 Pinnacle, CA 93650	04/01/22	
Estate of Gisella Olivero 6050 N. Marks, #137 Fresno, CA 93711	04/01/22	4/18/22
Frank J. Pisor, Jr. 11126 S Orange Ave Fresno, CA 93725	04/01/22	
SMAC Oil Limited Partnership PO Box 4190 Scottsdale, AZ 85253	04/01/22	4/18/22

STATE OF NEW MEXICO DEPARTMENT OF ENERGY, MINERALS AND NATURAL RESOURCES OIL CONSERVATION DIVISION

APPLICATION OF COLGATE OPERATING LLC FOR COMPULSORY POOLING, EDDY COUNTY, NEW MEXICO

Case No. 22669-22671; 22689-95

NOTICE LETTERS-ORRIS

Bill Smithton 3415 Lakside Lane	04/01/22	No return received, USPS status: Out for
Woodward, OK 73801		Delivery 4/13/22
George W. Strake, Jr. 712 Main St, Suite 3300 Houston, TX 77002	04/01/22	04/11/22
Catherine F. Sweeney P.O. Box 8248 Santa Fe, NM 87504	04/01/22	
Estate of Ralph E. Williamson c/o Elizabeth Anne Williamson P.O. Box 50498 Austin, TX 78763	04/01/22	04/11/22

2354	CERTIFIED MAIL® RECEIPT Domestic Mail Only
m	For delivery information, visit our website at www.usps.com®.
	OFFICIAL USE
F	Certified Mail Fee
0367	Certified Mail Fee \$ Extra Services & Fees (check box, add fee of propriate)
	Return Receipt (hardcopy) \$
0	☐ Return Receipt (electronic) \$ Postmark ☐ Certified Mail Restricted Delivery \$ Here
2000	Adult Signature Required S APR 0 1 2022
7021 0950	Postago
금	\$ Total Postage and Fees
	e e
7	Sent To Harrier S Apple and wife Carolyn Apple USPS
8	Street and At 801 Mann Avenue
7	Artesia, NM 88210 City, State, Z
	Control of the contro
	PS Form 3800, April 2015 PSN 7530-02-000-9047 See Reverse for Instructions

SENDER: COMPLETE THIS SECTION	COMPLETE THIS SECTION ON	DELIVERY
 Complete items 1, 2, and 3. Print your name and address on the reverse so that we can return the card to you. Attach this card to the back of the mailpiece, or on the front if space permits. Article Addressed to: 	A. Signature X B. Received/by (Printed Name) D. Is delivery address different from	C. Date of Delivery
Harvey S. Apple and wife, Carolyn Apple 801 Mann Avenue Artesia, NM 88210	If YES, enter delivery address	below: 🗆 No
9590 9402 5760 0003 2744 06	3. Service Type Adult Signature Adult Signature Restricted Delivery Certified Mail® Certified Mail Restricted Delivery Collect on Delivery	Priority Mall Express® Registered Mall™ Registered Mall Restricted Delivery Return Receipt for Merchandise
2. Article Number (Transfer from service label) 7021 0950 0002 0367 2354	☐ Collect on Delivery Restricted Delivery ☐ Insured Mail ☐ Insured Mail Restricted Delivery (over \$500)	☐ Signature Confirmation™ ☐ Signature Confirmation Restricted Delivery
PS Form 3811, July 2015 PSN 7530-02-000-9053		Domestic Return Receipt



SENDER: COMPLETE THIS SECTION	COMPLETE THIS SECTION ON D	DELIVERY
Complete items 1, 2, and 3. Print your name and address on the reverse so that we can return the card to you. Attach this card to the back of the mailpiece, or on the front if space permits.	A. Signature X B. Received by (Printed Name)	☐ Agent ☐ Addressee C. Date of Delivery
Estate of Maylon S. Baker 2405 W. Indiana Ave Midland, TX 79701	D. Is delivery address different from If YES, enter delivery address b	
9590 9402 5760 0003 2744 82 Article Number (Transfer from service label) 7021 0950 0002 0364 5983	□ Adult Signature □ Adult Signature Restricted Delivery □ Certified Mail® □ Certified Mail® □ Collect on Delivery □ Collect on Delivery Restricted Delivery	Priority Mall Express® Registered Mall™ Registered Mall Restricted Delivery Return Receipt for Merchandise Signature Confirmation™ Signature Confirmation Restricted Delivery








SENDER: COMPLETE THIS SECTION	COMPLETE THIS SECTION ON	DELIVERY
 Complete items 1, 2, and 3. Print your name and address on the reverse so that we can return the card to you. Attach this card to the back of the mailpiece, or on the front if space permits. Article Addressed to: D. Lloyd Henderson 	B, Received by (Printed Name) D. Is delivery address different from If YES, enter delivery address	Agent Addressee C. Date of Delivery The state of Delivery Agent Addressee C. Date of Delivery Agent Addressee Delivery Agent Addressee
332 San Saba St. Meadowlake, TX 78654		
332 San Saba St.	3. Service Type Adult Signature Adult Signature Restricted Delivery Certified Mail® Certified Mail Restricted Delivery Collect on Delivery Collect on Delivery Restricted Delivery Insured Mail	□ Priority Mail Express® □ Registered Mail™ □ Registered Mail Restricted Delivery □ Signature Confirmation™ □ Signature Confirmation Restricted Delivery

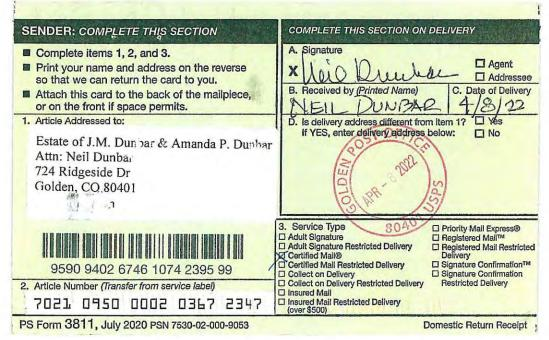


SENDER: COMPLETE THIS SECTION	COMPLETE THIS SECTION ON DELIVERY
 Complete items 1, 2, and 3. Print your name and address on the reverse so that we can return the card to you. Attach this card to the back of the mailpiece, or on the front if space permits. 	A. Signature X
Article Addressed to:	D. Is delivery address different from item 1? Yes
Estate of Ralph E. Williamson c/o Elizabeth Anne Williamson	If YES, enter delivery address below:
P.O. Box 50498 Austin, TX 78763	
	3. Service Type Adult Signature Adult Signature Restricted Delivery Certified Mail® Certified Mail® Certified Mail Restricted Delivery Collect on Delivery Merchandise
Austin, TX 78763	☐ Adult Signature ☐ Adult Signature Restricted Delivery ☐ Certified Mail® ☐ Registered Mail™ ☐ Registered Mail Restricte ☐ Delivery

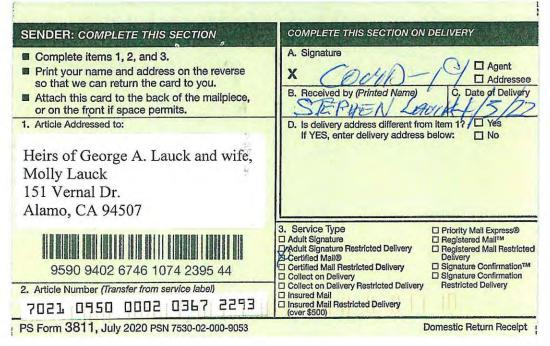




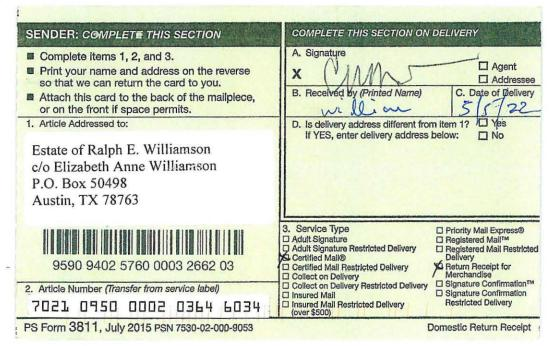









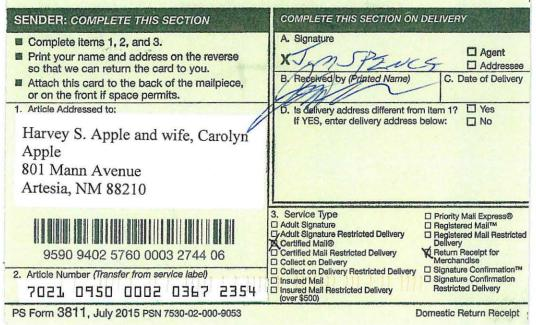




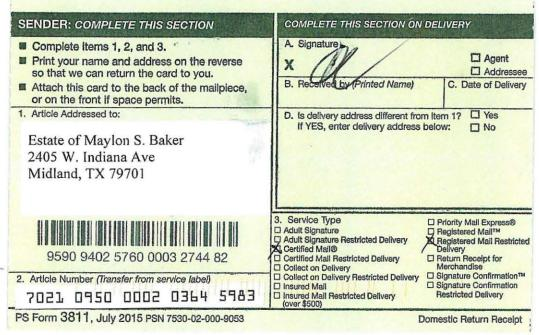




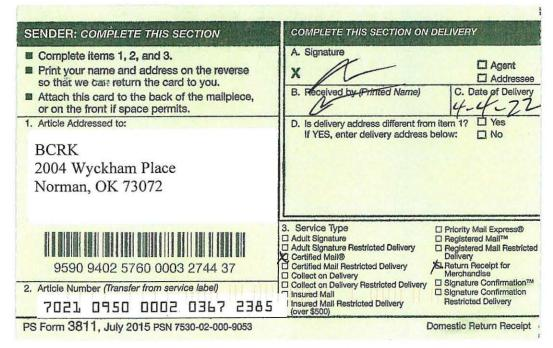









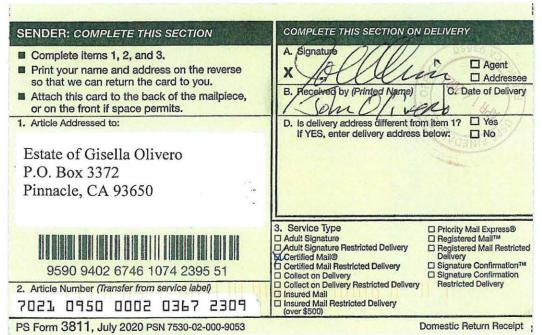



































USPS Tracking®

FAQs >

Track Another Package +

Tracking Number: 70210950000203646010

Remove X

Your item is out for delivery on April 15, 2022 at 6:12 am in GARLAND, TX 75041.

USPS Tracking Plus[®] Available ✓

Out for Delivery

April 15, 2022 at 6:12 am GARLAND, TX 75041

Leedbac

Get Updates ✓

Text & Email Updates



Tracking History



April 15, 2022, 6:12 am

Out for Delivery GARLAND, TX 75041

Your item is out for delivery on April 15, 2022 at 6:12 am in GARLAND, TX 75041.

April 15, 2022, 6:11 am

Departed USPS Facility

GARLAND, TX 75041

April 15, 2022, 6:11 am

Arrived at USPS Facility

April 15, 2022, 6:01 am

Arrived at Post Office GARLAND, TX 75041

April 15, 2022, 2:39 am

Departed USPS Regional Facility COPPELL TX DISTRIBUTION CENTER

April 13, 2022, 12:41 pm

Arrived at USPS Regional Facility COPPELL TX DISTRIBUTION CENTER

April 11, 2022

In Transit to Next Facility

April 7, 2022, 8:22 am

Departed USPS Regional Facility OKLAHOMA CITY OK DISTRIBUTION CENTER

April 4, 2022, 8:44 am

Addressee Unknown WOODWARD, OK 73801

April 3, 2022, 1:28 pm

Arrived at USPS Regional Facility OKLAHOMA CITY OK DISTRIBUTION CENTER

April 1, 2022, 9:39 pm

Departed USPS Facility ALBUQUERQUE, NM 87101

April 1, 2022, 8:49 pm

Arrived at USPS Facility ALBUQUERQUE, NM 87101

USPS.com® - USPS Tracking® Results **USPS Tracking Plus® Product Information** See Less ∧ Remove X Tracking Number: 70210950000203645952 Your package is moving within the USPS network and is on track to be delivered to its final destination. It is currently in transit to the next facility. USPS Tracking Plus[®] Available ✓ In Transit to Next Facility April 18, 2022 Get Updates ✓ **Text & Email Updates Tracking History** April 18, 2022 In Transit to Next Facility Your package is moving within the USPS network and is on track to be delivered to its final destination. It is currently in transit to the next facility. April 16, 2022, 8:57 pm Arrived at USPS Regional Facility

PHOENIX AZ DISTRIBUTION CENTER ANNEX

April 5, 2022, 11:02 am Vacant	
SANTA FE, NM 87501	
April 5, 2022, 7:29 am	
Available for Pickup	
SANTA FE, NM 87504	
April 5, 2022, 6:44 am	
Arrived at Post Office	
SANTA FE, NM 87501	
April 3, 2022, 2:03 am	
Departed USPS Facility	
ALBUQUERQUE, NM 87101	
April 1, 2022, 8:49 pm	
Arrived at USPS Facility	
ALBUQUERQUE, NM 87101	
USPS Tracking Plus®	~
Product Information	~

See Less ∧

Tracking Number: 70210950000203672316

Remove X

Your package is moving within the USPS network and is on track to be delivered to its final destination. It is currently in transit to the next facility.

USPS Tracking Plus[®] Available ✓

In Transit to Next Facility

April 7, 2022

Get Updates ✓

Text & Email Updates Tracking History April 7, 2022 In Transit to Next Facility Your package is moving within the USPS network and is on track to be delivered to its final destination. It is currently in transit to the next facility. April 3, 2022, 5:22 pm Departed USPS Regional Facility FRESNO CA DISTRIBUTION CENTER April 3, 2022, 9:03 am Arrived at USPS Regional Facility FRESNO CA DISTRIBUTION CENTER April 1, 2022, 9:39 pm Departed USPS Facility ALBUQUERQUE, NM 87101 April 1, 2022, 8:49 pm Arrived at USPS Facility ALBUQUERQUE, NM 87101 **USPS Tracking Plus® Product Information**

See Less ^

Tracking Number: 70210950000203672323

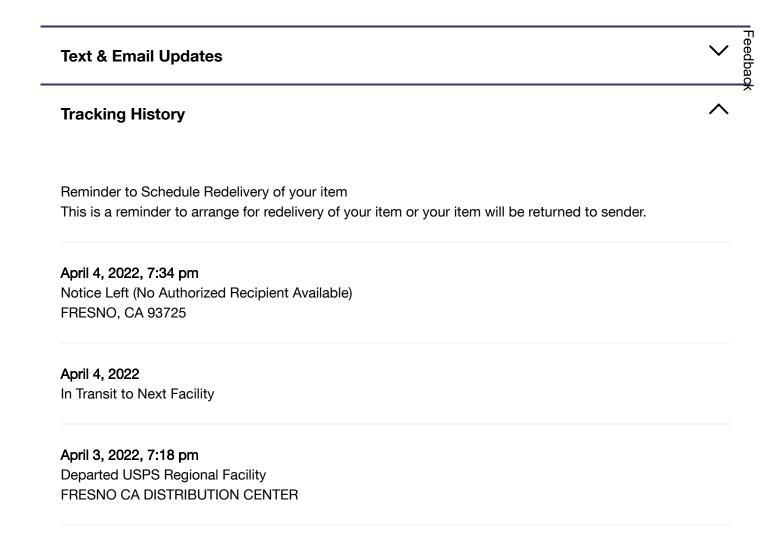
Remove X

This is a reminder to arrange for redelivery of your item or your item will be returned to sender.


USPS Tracking Plus[®] Available ✓

Reminder to Schedule Redelivery of your item

Get Updates ✓



April 3, 2022, 9:03 am Arrived at USPS Regional Facility FRESNO CA DISTRIBUTION CENTER April 1, 2022, 9:39 pm Departed USPS Facility ALBUQUERQUE, NM 87101 April 1, 2022, 8:49 pm Arrived at USPS Facility ALBUQUERQUE, NM 87101



Tracking Number: 70210950000203646003

Remove X

Your item was picked up at the post office at 2:09 pm on April 18, 2022 in OXFORD, NE 68967.

USPS Tracking Plus[®] Available ✓

Delivered, Individual Picked Up at Post Office

April 18, 2022 at 2:09 pm OXFORD, NE 68967

Get Updates ✓



Tracking History



April 18, 2022, 2:09 pm

Delivered, Individual Picked Up at Post Office OXFORD, NE 68967

Your item was picked up at the post office at 2:09 pm on April 18, 2022 in OXFORD, NE 68967.

Reminder to Schedule Redelivery of your item

April 4, 2022, 9:50 am

Available for Pickup OXFORD, NE 68967

April 4, 2022, 8:13 am

Arrived at Post Office OXFORD, NE 68967

April 3, 2022, 8:52 pm

Arrived at USPS Regional Facility LINCOLN NE DISTRIBUTION CENTER

April 3, 2022, 1:02 pm

Departed USPS Regional Facility OMAHA NE DISTRIBUTION CENTER

April 3, 2022, 10:24 am

Arrived at USPS Regional Facility OMAHA NE DISTRIBUTION CENTER

April 2, 2022

In Transit to Next Facility

April 1, 2022, 9:39 pm

Departed USPS Facility ALBUQUERQUE, NM 87101

April 1, 2022, 8:49 pm Arrived at USPS Facility ALBUQUERQUE, NM 87101

USPS Tracking Plus®	~
Product Information	~

See Less ^

Tracking Number: 70210950000203646041

Remove X

This is a reminder to arrange for redelivery of your item or your item will be returned to sender.

USPS Tracking Plus[®] Available ✓

Reminder to Schedule Redelivery of your item

Get Updates ✓

Text & Email Updates Tracking History Reminder to Schedule Redelivery of your item

April 5, 2022, 1:33 pm

Notice Left (No Authorized Recipient Available)

This is a reminder to arrange for redelivery of your item or your item will be returned to sender.

GOLDEN, CO 80401

April 4, 2022, 5:35 pm

Departed USPS Regional Facility

DENVER CO DISTRIBUTION CENTER

April 4, 2022, 1:45 am

Arrived at USPS Regional Facility **DENVER CO DISTRIBUTION CENTER**

April 3, 2022

In Transit to Next Facility

April 1, 2022, 9:39 pm

Departed USPS Facility ALBUQUERQUE, NM 87101

April 1, 2022, 8:49 pm

Arrived at USPS Facility ALBUQUERQUE, NM 87101

USPS Tracking Plus®

Product Information

See Less \wedge

Tracking Number: 70210950000203645976

Remove X

This is a reminder to arrange for redelivery of your item before April 27, 2022 or your item will be returned on April 28, 2022. You may arrange redelivery by using the Schedule a Redelivery feature on this page or may pick up the item at the Post Office indicated on the notice.

USPS Tracking Plus[®] Available ✓

Reminder to Schedule Redelivery of your item before April 27, 2022

Schedule Redelivery \checkmark

Text & Email Updates Schedule Redelivery Tracking History

Reminder to Schedule Redelivery of your item before April 27, 2022

This is a reminder to arrange for redelivery of your item before April 27, 2022 or your item will be returned on April 28, 2022. You may arrange redelivery by using the Schedule a Redelivery feature on this page or may pick up the item at the Post Office indicated on the notice.

Feedbac

April 13, 2022, 7:36 am

Available for Pickup SANTA FE, NM 87504

April 13, 2022, 7:28 am

Out for Delivery SANTA FE, NM 87501

April 13, 2022, 7:17 am

Arrived at Post Office SANTA FE, NM 87501

April 11, 2022

In Transit to Next Facility

April 7, 2022, 7:14 am

Departed USPS Regional Facility
OKLAHOMA CITY OK DISTRIBUTION CENTER

April 6, 2022, 2:57 pm

Arrived at USPS Regional Facility
OKLAHOMA CITY OK DISTRIBUTION CENTER

April 4, 2022, 9:06 am

Addressee Unknown AUSTIN, TX 78701

April 4, 2022, 9:06 am

Forwarded AUSTIN, TX

April 3, 2022, 8:59 pm

Departed USPS Regional Facility
AUSTIN TX DISTRIBUTION CENTER

April 3, 2022, 12:38 pm

Arrived at USPS Regional Facility
AUSTIN TX DISTRIBUTION CENTER

April 1, 2022, 9:39 pm

Departed USPS Facility ALBUQUERQUE, NM 87101

April 1, 2022, 8:49 pm

Arrived at USPS Facility
ALBUQUERQUE, NM 87101

USPS Tracking Plus®

Product Information

See Less ^

-eedbac

Tracking Number: 70210950000203645990

Remove X

This is a reminder to arrange for redelivery of your item before April 26, 2022 or your item will be returned on April 27, 2022. You may arrange redelivery by using the Schedule a Redelivery feature on this page or may pick up the item at the Post Office indicated on the notice.

USPS Tracking Plus[®] Available ✓

Reminder to Schedule Redelivery of your item before April 26, 2022

chedule Redelivery 🗸	
Text & Email Updates	~
Schedule Redelivery	~
Tracking History	^
Reminder to Schedule Redelivery of your item before April 26, 2022 This is a reminder to arrange for redelivery of your item before April 26, 2022 on April 27, 2022. You may arrange redelivery by using the Schedule a Redelimay pick up the item at the Post Office indicated on the notice.	•
April 12, 2022, 7:18 am Available for Pickup SANTA FE, NM 87504	
April 12, 2022, 6:59 am Arrived at Post Office SANTA FE, NM 87501	
April 11, 2022 In Transit to Next Facility	

April 7, 2022, 7:15 am

Departed USPS Regional Facility

SEATTLE WA DISTRIBUTION CENTER	
April 6, 2022, 3:07 pm Arrived at USPS Regional Facility SEATTLE WA DISTRIBUTION CENTER	
April 4, 2022, 10:23 pm Departed USPS Facility PORTLAND, OR 97215	
April 4, 2022, 1:14 am Arrived at USPS Facility PORTLAND, OR 97215	
April 1, 2022, 9:39 pm Departed USPS Facility ALBUQUERQUE, NM 87101	
April 1, 2022, 8:49 pm Arrived at USPS Facility ALBUQUERQUE, NM 87101	7

See Less ∧

Tracking Number: 70210950000203645969

USPS Tracking Plus®

Product Information

Remove X

because the addressee was not known at the delivery address noted on the package.

USPS Tracking Plus[®] Available ✓

Addressee Unknown

April 7, 2022 at 5:45 pm WEST HARTFORD, CT 06117

Get Updates ✓

Text & Email Updates



Tracking History



April 7, 2022, 5:45 pm

Addressee Unknown

WEST HARTFORD, CT 06117

Your item was returned to the sender on April 7, 2022 at 5:45 pm in WEST HARTFORD, CT 06117 because the addressee was not known at the delivery address noted on the package.

Feedback

April 7, 2022, 1:42 pm

Addressee Unknown

WEST HARTFORD, CT 06117

April 6, 2022

In Transit to Next Facility

April 5, 2022, 8:07 pm

Departed USPS Regional Facility
SPRINGFIELD MA NETWORK DISTRIBUTION CENTER

April 3, 2022, 10:27 am

Arrived at USPS Regional Facility
SPRINGFIELD MA NETWORK DISTRIBUTION CENTER

April 1, 2022, 9:39 pm

Departed USPS Facility

USPS Tracking Plus®	~
Product Information	~

See Less ∧

Can't find what you're looking for?

Go to our FAQs section to find answers to your tracking questions.

FAQs

Feedbac

Carlsbad Current Argus.

Affidavit of Publication Ad # 0005175388 This is not an invoice

HINKLE SHANOR LLP 218 MONTEZUMA

SANTA FE, NM 87501

I, a legal clerk of the Carlsbad Current Argus, a newspaper published daily at the City of Carlsbad, in said county of Eddy, state of New Mexico and of general paid circulation in said county; that the same is a duly qualified newspaper under the laws of the State wherein legal notices and advertisements may be published; that the printed notice attached hereto was published in the regular and entire edition of said newspaper and not in supplement thereof in editions dated as follows:

03/18/2022

egal Clerk

Subscribed and sworn before me this March 18, 2022:

State of W., County of Brown NOTARY PUBLIC

1-76

My commission expires

Ad # 0005175388 PO #: 22670-202H # of Affidavits1

This is not an invoice

KATHLEEN ALLEN Notary Public State of Wisconsin

> Colgate Operating, LLC Case Nos. 22670-22671 Exhibit D-5

This is to notify all interested parties, including Dome Petroleum Corp.; Dorchester Exploration, Inc.; Kedco Management Corporation; Ensource, Inc.; Myrlene Mannschreck Dillon; Estate of E. Dwayne Hamilton; John S. Ross, Jr.; J.W. Davis; Trustee(s) of the Alice G. Davis Trust under Declaration of Trust dated August 8, 1992; Paul Umbarger; Zo-fia Umbarger; Galkay; Bill Ferguson; John G. Rocovich, Jr.; Robert H. Krieble; Estate of John R. Kline; Olin Garrett; Gerald L. Michard; william L. Hilliard; Sombre-ro Associates; Reeves County Systems, Inc.; Ted J. Werts; Mary L. Kline; Lillie Costanzo Trust f/b/o Brian Balliet; Douglas C. Cranmer; Russell B. Cranmer; Douglas C. Cranmer and Russell B. Cranmer, Trustees of the Russell B. Cranmer Irrevocable Trust; Robert G. Ettelson; J. Manly Bryan; Joanne L. Bryan; JM Bryan Oil, LLC; Charles Eugene Cooper Trust; Dorsar Investment Company; Richard S. Coulter and Camilla Coulter, Trustees of the Coulter Family Trust; Virginia B. Dean, Clinton H. Dean, Jr. and Robert Russell Dean, Co-Trustees of the Clinton H. Dean Testamentary Trust; Virginia B. Sean; Clinton H. Dean, Jr.; Michael C. Dean; Robert R. Dean; Harry M. Frank, Jr.; Harvard Exploration Company; Chevron Oil & Gas Company, Inc.; Pregler Oil Company, LLC; Beaird Mineral Interests, LP; John B. Meaders; Mallory L. Miller, Jr.; Paul Burke Miller; Patricia Louis Miller; Michael Harrison Moore, Trustee of the Michael Harrison Moore 2006 Trust; Richard Lyons Moore 2006 Trust; Krista Alicen Stephenson Trust; Abbejane Masterson Bates; Lawrence O. Price; Wes-Tex Drilling Company; James Kenneth Garrett; Joyce Eline Garrett; and their successors and assigns, that the New Mexico Oil Conservation Division will conduct a hearing on an application submitted by Colgate Operating, LLC (Case No. 22670). During the COVID-19 Public Health Emergency, state buildings are closed to the public and hearings will be conducted remotely. The hearing will be conducted on April 7, 2022, beginning at 8:15 a.m. To participate in the electronic hearing, see the in-structions posted on the ●CD Hearings website for that date: http://www.emnr d.state.nm.us/OCD/hearings .html. Applicant applies for an order pooling all uncommitted interests in the Wolfcamp formation under-lying a 320-acre, more or less, standard horizontal spacing unit comprised of the N/25/2 of Sections 35 and 36, Township 19 South, Range 28 East, Eddy County, New Mexico ("Unit"). The Unit will be dedicated to the Uluru 35 Fed State Com 202H well which will be horface hole location in the SW/4SW/4 (Unit M) of Section 35 to a bottom hole location in the NE/4SE/4 (Unit I) of Section 36. Also to be considered will be the cost of drilling and completing the Well and the allocation of the costs, the designation of Applicant as the operator of the Well, and a 200% charge for the risk involved in drilling and completing the Well. The Well is located approximately 12 miles northeast of Carlsbad, New Mexico.

#5175388, Current Argus, March 18, 2022

Carlsbad Current Argus.

Affidavit of Publication Ad # 0005203098 This is not an invoice

HINKLE SHANOR LLP 218 MONTEZUMA

SANTA FE, NM 87501

I, a legal clerk of the Carlsbad Current Argus, a newspaper published daily at the City of Carlsbad, in said county of Eddy, state of New Mexico and of general paid circulation in said county; that the same is a duly qualified newspaper under the laws of the State wherein legal notices and advertisements may be published; that the printed notice attached hereto was published in the regular and entire edition of said newspaper and not in supplement thereof in editions dated as follows:

04/06/2022

Subscribed and sworn before me this April 6, 2022:

Legal Clerk

State of WI, County of Brown NOTARY PUBLIC

1-7-25

My commission expires

KATHLEEN ALLEN Notary Public State of Wisconsin

Ad # 0005203098 PO #: Case No. 22670 # of Affidavits 1

This is not an invoice

This is to notify all interested parties, including Dome Petroleum Corp.; Dorchester Exploration, Inc.; Kedco Management Corporation; Ensource, Inc.; Myrlene Mannschreck Dillon; Estate of E. Dwayne Hamilton; John S. Ross, Jr.; J.W. Davis; Trustee(s) of the Alice G. Davis Trust under Declaration of Trust dated August 8, 1992; Paul Umbarger; Zofia Umbarger; Galkay; Bill Ferguson; John G. Rocovich, Jr.; Robert H. Krieble; Estate of John R. Kline; Olin Garrett; Gerald L. Michard; William L. Hilliard; Sombrero Associates; Reeves County Systems, Inc.; Ted J. Werts; Mary L. Kline; Lilie Costanzo Trust f/b/o Brian Balliet; Douglas C. Cranmer; Russell B. Cranmer; Douglas C. Cranmer and Russell B. Cranmer, Trustees of the Russell B. Cranmer Irrevocable Trust; Robert G. Ettelson; J. Manly Bryan; Joanne L. Bryan; JM Bryan Oil, LLC; Charles Eugene Cooper Trust; Dorsar In-This is to notify all interested parties, including Dome Petro-JM Bryan Oil, LLC; Charles Eugene Cooper Trust; Dorsar Investment Company; Richard S. Coulter and Camilla Coulter, Trustees of the Coulter Family Trust; Virginia B. Dean, Clinton H. Dean, Jr. and Robert Russell Dean, Co-Trustees of the Clinton H. Dean Testamentary Trust; Virginia B. Dean; Clinton H. Dean, Jr.; Michael C. Dean; Robert R. Dean; Harry M. Frank, Jr.; Harvard Exploration Company; Chevron Oil & Gas Company, Inc.; Pregler Oil Company, LLC; Beaird Mineral Interests, LP; John B. Meaders; Mallory L. Miller, Jr.; Gas Company, Inc.; Pregler Oil Company, LLC; Beaird Mineral Interests, LP; John B. Meaders; Mallory L. Miller, Jr.; Paul Burke Miller; Patricia Louis Miller; Michael Harrison Moore, Trustee of the Michael Harrison Moore 2006 Trust; Richard Lyons Moore 2006 Trust; Krista Alicen Stephenson Trust; Abbejane Masterson Bates; Lawrence O. Price; Wes-Tex Drilling Company; James Kenneth Garrett; Joyce Eline Garrett; Heirs of George A. Lauck and Molly Lauck; Duane D. Anderson; Heirs of Gisella Olivero; Frank J. Pisor, Jr.; D. Lloyd Henderson; Thomas B. Lemann; Barbara Lemann; Heirs of J.M. Dunbar and Amanda P. Dunbar; Harvey S. Apple; Carolyn Apple; George W. Strake, Jr.; SMAC Oil Limited Partnership; BCRK; CMP Viva LP; Catherine F. Sweeney; Virginia K. Edelson; Sylvia K. Gibbs; Elsie F. Henderson; Heirs of Maylon S. Baker; Sharron Wolfenbarger Jones; John D. Keslar; Bill Smithton; Barber Well Servicing Co.; Heirs of Ralph E. Williamson; Karl F. Koch; Heirs of R.N. Hillin; David R. Conley; Mewbourne Oil Company; Heirs of J.C. Williamson; Heirs of D.W. Underwood; Oxy USA Inc.; and their successors and assigns, that the New Mexico Oil Conservation Division will conduct a hearing on an application submitted by Colgate Operating, LLC (Case No. 22670). During the COVID-19 Public Health Emergency, state buildings are closed to the public and hearings will be conducted remotely. The hearing will be conducted on April 21, 2022, beginning at 8:15 a.m. To participate in the electronic hearing, see the instructions posted on the OCD Hearings website for ning at 8.15 a.m. To participate in the electronic hearing, see the instructions posted on the OCD Hearings website for that date: http://www.emnrd.state.nm.us OCD/hearings.html. Applicant applies for an order pooling all uncommitted interests in the Wolfcamp formation underlying a 320-acre, more or less, standard horizontal spacing unit comprised of the N/2S/2 of Sections 35 and 36, Township 19 South, Range 28 East, Eddy County, New Mexico ("Unit"). The Unit will be dedicated to the Uluru 35 Fed State Com 202H well which will be horizontally drilled from a surface hole location in the SW/4SW/4 (Unit M) of Section 35 to a bottom hole location in the NE/4SE/4 (Unit I) of Section 36. Also to be considered will be the cost of drilling and completing the Well and the allocation of the costs, the designation of Applicant as the operator of the Well, and a 200% charge for the risk involved in drilling and completing the Well. The Well is located approximately 12 miles northeast of Carlsbad, New Mexico. #5203098, Current Argus, April 6, 2022

Carlsbad Current Argus.

Affidavit of Publication Ad # 0005175367 This is not an invoice

HINKLE SHANOR LLP 218 MONTEZUMA

SANTA FE, NM 87501

I, a legal clerk of the Carlsbad Current Argus, a newspaper published daily at the City of Carlsbad, in said county of Eddy, state of New Mexico and of general paid circulation in said county; that the same is a duly qualified newspaper under the laws of the State wherein legal notices and advertisements may be published; that the printed notice attached hereto was published in the regular and entire edition of said newspaper and not in supplement thereof in editions dated as follows:

03/18/2022

Legal Clerk

Subscribed and sworn before me this March 18, 2022:

State of WI, County of Brown NOTARY PUBLIC

My commission expires

Notary Public
State of Wisconsin

Ad # 0005175367 PO #: 22671-203H # of Affidavits 1

This is not an invoice

This is to notify all interest-ed parties, including Dome Petroleum Corp.; Dorchester Exploration, Inc.; Kedco Exploration, Inc., RedCo Management Corporation; Ensource, Inc.; Myrlene Mannschreck Dillon; Estate of E. Dwayne Hamilton; John S. Ross, Jr.; J.W. Davis; Trustee(s) of the Alice G. Davis Trust under Declaration of Trust dated August 8, 1992; Paul Umbarger: Zofia Umbarger, Galkay; Bill Ferguson; John G. Roccovich, Jr.; Robert H. Krieble; Estate of John R. Kline; Olin Garrett; Gerald L. Michard; William L. Hilliard; Sombrero Associates; Reeves County Systems, Inc.; Ted J. Werts; Mary L. Kline; Lillie Costanzo Trust f/b/o Brian Balliet; Douglas C. Cranmer; Russell B. Cranmer; Douglas C. Cranmer and Russell B. C. Cranmer and Russell B.
Cranmer, Trustees of the
Russell B. Cranmer Irrevocable Trust; Robert G. Ettelson;
J. Manly Bryan; Joanne L.
Bryan; JM Bryan Oil, LLC;
Charles Eugene Cooper
Trust; Dorsar Investment Company: Richard S. Coulter and Camilla Coulter, Trust-ees of the Coulter Family Trust; Virginia B. Dean, Clinton H. Dean, Jr. and Robert Russell Dean, Co-Trustees of the Clinton H. Dean Testamentary Trust; Virginia B. Dean; Clinton H. Dean, Jr.; Michael C. Dean; Robert R. Dean; Harry M. Frank, Jr.; Harvard Exploration Company; Chevron Oil & Gas Company, Inc.; Pregler Oil Company, LLC; Beaird Mineral Interests, LP; John B. Meaders; Mallory L. Miller, Jr.; Paul Burke Miller; Patricia Louis Miller; Michael Harrison Moore, Trustee of the Michael Harrison Moore Trustees of the Clinton H. the Michael Harrison Moore the Michael Harrison Moore 2006 Trust; Richard Lyons Moore 2006 Trust; Krista Alicen Stephenson Trust; Abbejane Masterson Bates; Lawrence O. Price; Wes-Tex Drilling Company; James Kenneth Garrett; Joyce Eline Garrett; and their successors and assigns. that the New Garrett; and their successors and assigns, that the New Mexico Oil Conservation Division will conduct a hearing on an application submitted by Colgate Operating, LLC (Case No. 22671), During the COVID-19 Public Health Emergency, state buildings are closed to the public and hearings will be conducted remotely. The hearing will be conducted on April 7, 2022, beginning at 8:15 a.m. To participate in the electronic hearing, see the in-structions posted on the OCD Hearings website for that date: http://www.emnr d.state.nm.us/OCD/hearings .html. Applicant applies for an order pooling all uncom-mitted interests in the Wolfcamp formation under-lying a 320-acre, more or less, standard horizontal spacing unit comprised of the S/2S/2 of Sections 35 and 36, Township 19 South, Range 28 East, Eddy County, New Mexico ("Unit"). The Unit will be dedicated to the Uluru 35 Fed State Com 203H well which will be horface hole location in the SE/ASE/4 (Unit P) of Section 35 to a bottom hole location in the SE/ASE/4 (Unit P) of Section 36. Also to be considered will be the cost of drilling and completing the Well and the allocation of the costs, the designation of Applicant as the operator of the Well, and a 200% charge for the risk involved in drilling and completing the Well. The Well is located approximately 12 miles northeast of Carlsbad, New Mexico.

#5175367, Current Argus, March 18, 2022

Carlsbad Current Argus.

Affidavit of Publication Ad # 0005203120 This is not an invoice

HINKLE SHANOR LLP 218 MONTEZUMA

SANTA FE, NM 87501

I, a legal clerk of the Carlsbad Current Argus, a newspaper published daily at the City of Carlsbad, in said county of Eddy, state of New Mexico and of general paid circulation in said county; that the same is a duly qualified newspaper under the laws of the State wherein legal notices and advertisements may be published; that the printed notice attached hereto was published in the regular and entire edition of said newspaper and not in supplement thereof in editions dated as follows:

04/06/2022

Legal Clerk

Subscribed and sworn before me this April 6, 2022:

State of WI, County of Brown NOTARY PUBLIC

My commission expires

KATHLEEN ALLEN Notary Public State of Wisconsin

Ad # 0005203120 PO #: Case No. 22671 # of Affidavits 1

This is not an invoice

This is to notify all interested parties, including Dome Petroleum Corp.; Dorchester Exploration, Inc.; Kedco Management Corporation; Ensource, Inc.; Myrlene Mannschreck Dillon; Estate of E. Dwayne Hamilton; John S. Ross, Jr.; J.W. Davis; Trustee(s) of the Alice G. Davis Trust under Declaration of Trust dated August 8, 1992; Paul Umbarger; Zofia Umbarger; Galkay; Bill Ferguson; John G. Rocovich, Jr.; Robert H. Krieble; Estate of John R. Kline; Olin Garrett; Gerald L. Michard; William L. Hilliard; Sombrero Associates; Reeves County Systems, Inc.; Ted J. Werts; Mary L. Kline; Lillie Costanzo Trust f/b/o Brian Balliet; Douglas C. Cranmer; Russell B. Cranmer; Douglas C. Cranmer and Russell B. Cranmer, Trustees of the Russell B. Cranmer Irrevocable Trust; Robert G. Ettelson; J. Manly Bryan; Joanne L. Bryan; JM Bryan Oil, LLC; Charles Eugene Cooper Trust; Dorsar Investment Company; Richard S. Coulter and Camilla Coulter, Trustees of the Coulter Family Trust; Virginia B. Dean; Clinton H. Dean, Jr. and Robert Russell Dean, Co-Trustees of the Clinton H. Dean, Jr. and Robert Russell Dean, Co-Trustees of the Clinton H. Dean, Jr.; Michael C. Dean; Robert R. Dean; Harry M. Frank, Jr.; Harvard Exploration Company; Chevron Oil & Gas Company, Inc.; Pregler Oil Company, LtC; Beaird Mineral Interests, LP; John B. Meaders; Mallory L. Miller, Jr.; Paul Burke Miller; Patricia Louis Miller; Michael Harrison Moore, Trustee of the Michael Harrison Moore 2006 Trust; Richard Lyons Moore 2006 Trust; Krista Alicen Stephenson Trust; Abbejane Masterson Bates; Lawrence O. Price; Wes-Tex Drilling Company; James Kenneth Garrett; Joyce Eline Garrett; Heirs of George A. Lauck and Molly Lauck; Duane D. Anderson; Heirs of Gisella Olivero; Frank J. Pisor, Jr.; D. This is to notify all interested parties, including Dome Petro-Trust; Abbejane Masterson Bates; Lawrence O. Price; Wes-Tex Drilling Company; James Kenneth Garrett; Joyce Eline Garrett; Heirs of George A. Lauck and Molly Lauck; Duane D. Anderson; Heirs of Gisella Olivero; Frank J. Pisor, Jr.; D. Lloyd Henderson; Thomas B. Lemann; Barbara Lemann; Heirs of J.M. Dunbar and Amanda P. Dunbar; Harvey S. Apple; Carolyn Apple; George W. Strake, Jr.; SMAC Oil Limited Partnership; BCRK; CMP Viva LP; Catherine F. Sweeney, Virginia K. Edelson; Sylvia K. Gibbs; Elsie F. Henderson; Heirs of Maylon S. Baker; Sharron Wolfenbarger Jones; John D. Keslar; Bill Smithton; Barber Well Servicing Co.; Heirs of Ralph E. Williamson; Karl F. Koch; Heirs of R.N. Hillin; David R. Conley; Mewbourne Oil Company; Heirs of J.C. Williamson; Heirs of D.W. Underwood; Oxy USA Inc.; and their successors and assigns, that the New Mexico Oil Conservation Division will conduct a hearing on an application submitted by Colgate Operating, LLC (Case No. 22671). During the COVID-19 Public Health Emergency, state buildings are closed to the public and hearings will be conducted remotely. The hearing will be conducted on April 21, 2022, beginning at 8:15 a.m. To participate in the electronic hearing, see the instructions posted on the OCD Hearings website for that date: http://www.emnrd.state.nm.us/OCD/hearings.html. Applicant applies for an order pooling all uncommitted interests in the Wolfcamp formation underlying a 320-acre, more or less, standard horizontal spacing unit comprised of the S/25/2 of Sections 35 and 36, Township 19 South, Range 28 East, Eddy County, New Mexico ("Unit"). The Unit will be dedicated to the Uluru 35 Fed State Com 203H well which will be horizontally drilled from a surface hole location in the SE/45E/4 (Unit P) of Section 35. Also to be considered will be the cost of drilling from a surface note location in the SE/4SE/4 (Unit P) of Section 35 to a bottom hole location in the SE/4SE/4 (Unit P) of Section 36. Also to be considered will be the cost of drilling and completing the Well and the allocation of the costs, the designation of Applicant as the operator of the Well, and a 200% charge for the risk involved in drilling and completing the Well. The Well is located approximately 12 miles porthage of Calebral Applicant as the contract of Calebral Applicant northeast of Carlsbad, New Mexico. #5203120, Current Argus, April 6, 2022