STATE OF NEW MEXICO DEPARTMENT OF ENERGY, MINERALS AND NATURAL RESOURCES OIL CONSERVATION DIVISION

APPLICATION OF COLGATE OPERATING, LLC FOR COMPULSORY POOLING, LEA COUNTY, NEW MEXICO.

CASE NO. 22789

EXHIBIT INDEX

Compulsory Pooling Checklist

| Exhibit A | Self-Affirmed Statement of Travis Macha |
|-----------|---|
| A-1 | Application & Proposed Notice of Hearing |
| A-2 | C102s for Wells |
| A-3 | Plat of Tracts, Ownership Interests, Uncommitted Interests to be Pooled |
| A-4 | Sample Well Proposal Letter and AFEs |
| A-5 | Chronology of Contact |
| Exhibit B | Self-Affirmed Statement of John Martin Anthony |
| B-1 | Resume |
| B-2 | Regional Locator Map |
| B-3 | Cross-Section Locator Map |
| B-4 | Wolfcamp – Structure Map |
| B-5 | Structural Cross-Section |
| B-6 | Stratigraphic Cross-Section |
| B-7 | Gun Barrel Development Plan |
| Exhibit C | Affidavit of Dana S. Hardy |
| C-1 | Sample Notice Letter to All Interested Parties |

- C-2 Chart of Notice to All Interested Parties and Certified Mail Receipts
- C-3 Affidavit of Publication for May 13, 2022

COMPULSORY POOLING APPLICATION CHECKLIST

| ALL INFORMATION IN THE APPLICATION MUST E | BE SUPPORTED BY SIGNED AFFIDAVITS |
|---|--|
| Case No.: | 22789 |
| Hearing Date: | 6/2/2022 |
| Applicant | Colgate Operating, LLC |
| Designated Operator & OGRID | 371449 |
| Applicant's Counsel | Hinkle Shanor LLP |
| Case Title | Application of Colgate Operating, LLC for Compulsory Pooling, Lea |
| | County, New Mexico |
| Entries of Appearance/Intervenors | XTO Energy, Inc., Fasken Oil & Ranch Ltd. |
| Well Family | Batman Fed Com |
| Formation/Pool | |
| Formation Name(s) or Vertical Extent | Wolfcamp Formation |
| Primary Product (Oil or Gas) | Oil |
| Pooling this vertical extent | Wolfcamp Formation |
| Pool Name and Pool Code | WC-025 G-08 S203429P; Wolfamp Pool (98247) |
| Well Location Setback Rules | Standard |
| Spacing Unit Size | 320 |
| Spacing Unit | |
| Type (Horizontal/Vertical) | Horizontal |
| Size (Acres) | 320 |
| Building Blocks | quarter-quarter |
| Orientation | North/South |
| Description: TRS/County | E/2 W/2 of Sections 18 and 19, Township 20 South, Range 34 East, Lea |
| | County, New Mexico |
| Standard Horizontal Well Spacing Unit (Y/N), If No, describe | Yes |
| Other Situations | |
| Depth Severance: Y/N. If yes, description | No |
| Proximity Tracts: If yes, description | No |
| Proximity Defining Well: if yes, description | N/A |
| Well(s) | |
| Name & API (if assigned), surface and bottom hole location, | Add wells as needed |
| footages, completion target, orientation, completion status | |
| (standard or non-standard) | |
| Well #1 | Batman Fed Com 202H (API # pending) |
| | SHL: 232' FNL & 1705' FWL, Unit C, Section 18, T20S-R34E |
| | BHL: 10' FSL & 2327' FWL, Unit N, Section 19, T20S-R34E |
| | Completion Target: Wolfcamp (Approx. 11,054' TVD) |
| | Well Orientation: North to South |
| | |
| Horizontal Well First and Last Take Points | Exhibit A-2 |
| Completion Target (Formation, TVD and MD) | Exhibit A-4 |
| AFE Capex and Operating Costs | |
| Drilling Supervision/Month \$ | \$8,000.00 |
| Production Supervision/Month \$ | \$800.00 |
| Justification for Supervision Costs | Exhibit A |
| Requested Risk Charge | 200% |
| Notice of Hearing | |
| Proposed Notice of Hearing | Exhibit A-1 |
| Proof of Mailed Notice of Hearing (20 days before hearing) | Exhibit C-2 |
| Proof of Published Notice of Hearing (10 days before hearing) | Exhibit C-3 |
| Ownership Determination | |
| Reladsod ne Ishing begre Mativ2023 placiag: 4 NiPM | Exhibit A-3 |

Dana S. Hardy

5/31/2022

/s/ Dana S. Hardy

provided in this checklist is complete and accurate.
Printed Name (Attorney or Party Representative):

Signed Name (Attorney or Party Representative):

Date:

STATE OF NEW MEXICO DEPARTMENT OF ENERGY, MINERALS AND NATURAL RESOURCES OIL CONSERVATION DIVISION

APPLICATION OF COLGATE OPERATING, LLC FOR COMPULSORY POOLING, LEA COUNTY, NEW MEXICO.

CASE NO. 22789

SELF-AFFIRMED STATEMENT OF TRAVIS MACHA

- 1. I am a landman at Colgate Operating, LLC ("Colgate") and am over 18 years of age. I have personal knowledge of the matters addressed herein and am competent to provide this Self-Affirmed Statement. I have previously testified before the New Mexico Oil Conservation Division ("Division") and my credentials as an expert in petroleum land matters were accepted and made a matter of record.
- 2. I am familiar with the land matters involved in the above-referenced case. Copies of Colgate's application and proposed hearing notice are attached as **Exhibit A-1**.
- 3. None of the parties proposed to be pooled in this case indicated opposition to this matter proceeding by affidavit, therefore I do not expect any opposition at hearing.
- 4. Colgate seeks an order pooling all uncommitted interests in the WC-025 G-08 S203429P; Wolfcamp Pool (Code 98247) within the Wolfcamp formation underlying a 320-acre, more or less, standard horiztonal spacing unit comprised of the E/2 W/2 of Sections 18 and 19, Township 20 South, Range 34 East, Lea County, New Mexico ("Unit").
- 5. The Unit will be dedicated to the **Batman Fed Com 202H** well ("Well") to be horizontally drilled from a surface hole location in the NE/4 NW/4 (Unit C) of Section 18 to a bottom hole location in the SE/4 SW/4 (Unit N) of Section 19.
 - 6. The completed interval of the Well will be orthodox.
 - 7. **Exhibit A-2** contains the C-102 for the Well.

- 8. **Exhibit A-3** contains a plat identifying ownership by tract in the Unit. This exhibit also includes any applicable lease numbers, a unit recapitulation, and the interests Colgate seeks to pool highlighted in yellow.
- 9. **Exhibit A-4** contains a sample well proposal letter and AFEs sent to working interest owners for the Well. The estimated costs reflected on the AFEs are fair and reasonable and comparable to the cost of other wells of similar depth and length drilled in the subject formation in the area.
- 10. Colgate has conducted a diligent search of all county public records including phone directories and computer databases.
- 11. All working interest owners Colgate seeks to pool are locatable, save and except Ruth Sutton, who owns 0.088524 net acres in all of Sections 18 and 19, Township 20 South, Range 34 East, Lea County, New Mexico.
- 12. In my opinion, Colgate made a good-faith effort to reach voluntary joinder of uncommitted interests in the Well as indicated by the chronology of contact described in **Exhibit A-5**.
- 13. Colgate requests overhead and administrative rates of \$8,000 per month while the Well is being drilled and \$800 per month while the Well is producing. These rates are fair and are comparable to the rates charged by Colgate and other operators in the vicinity.
- 14. Colgate accepts XTO Energy, Inc.'s ("XTO") and Marathon Oil Permian's ("MRO") proposal to include the following special provisions in the pooling order:
 - a) To be placed after standard paragraph 19:
 (--) "Commence Drilling" under this Order shall mean the actual drilling or re-entry of a well with a drilling rig capable of drilling to total depth.
 - b) To be placed after standard paragraph 23:

- (--) Colgate will not submit to XTO Energy Inc. ("XTO") or Marathon Oil Permian ("MRO") the Estimated Well Costs for any well authorized by this Order until no sooner than 30 days of spudding of the well, and XTO and MRO shall have 30-days after receipt of the Estimated Well Costs for a particular well to elect to participate in that well. (--) In the event XTO and/or MRO elects to participate under this Order in any well, XTO
- nor MRO will not be required to pay its share of Estimated Wells Costs and Colgate will instead submit joint interest billings to XTO and/or MRO as operations take place.
- 15. The attached exhibits were either prepared by me or under my supervision or were compiled from company business records.
- 16. In my opinion, the granting of Colgate's application would serve the interests of conservation, the protection of correlative rights, and the prevention of waste.
- 17. I understand this Self-Affirmed Statement will be used as written testimony in this case. I affirm that my testimony in paragraphs 1 through 16 above is true and correct and is made under penalty of perjury under the laws of the State of New Mexico. My testimony is made as of the date handwritten next to my signature below.

| 1 | |
|--------------|-----------|
| | 5/24/2022 |
| Travis Macha | Date |

STATE OF NEW MEXICO DEPARTMENT OF ENERGY, MINERALS AND NATURAL RESOURCES OIL CONSERVATION DIVISION

APPLICATION OF COLGATE OPERATING, LLC FOR COMPULSORY POOLING, LEA COUNTY, NEW MEXICO.

CASE NO. 22789

<u>APPLICATION</u>

Pursuant to NMSA § 70-2-17, Colgate Operating, LLC ("Applicant") (OGRID No. 371449) applies for an order pooling all uncommitted interests within the Wolfcamp formation underlying a 320-acre, more or less, standard horizontal spacing unit comprised of the E/2 W/2 of Sections 18 and 19, Township 20 South, Range 34 East, Lea County, New Mexico ("Unit"). In support of its application, Applicant states the following.

- 1. Applicant is a working interest owner in the Unit and has the right to drill wells thereon.
- 2. The Unit will be dedicated to the **Batman Fed Com 202H** well ("Well") to be horizontally drilled from a surface hole location in the NE/4 NW/4 (Unit C) of Section 18 to a bottom hole location in the SE/4 SW/4 (Unit N) of Section 19.
 - 3. The completed interval of the Well will be orthodox.
- 4. Applicant has undertaken diligent, good-faith efforts to obtain voluntary agreements from all interest owners to participate in the drilling of the Well but has been unable to obtain voluntary agreements from all interest owners.
- 5. The pooling of uncommitted interests will avoid the drilling of unnecessary wells, prevent waste, and protect correlative rights.
- 6. In order to allow Applicant to obtain its just and fair share of the oil and gas underlying the subject lands, all uncommitted mineral interests in the Unit should be pooled and Applicant should be designated the operator of the Well and Unit.

WHEREFORE, Applicant requests this application be set for hearing on June 2, 2022, and that after notice and hearing, the Division enter an order:

- A. Pooling all uncommitted interests in the Unit;
- B. Approving the Well in the Unit;
- C. Designating Applicant as operator of the Unit and the Well to be drilled thereon;
- D. Authorizing Applicant to recover its costs of drilling, equipping and completing the Well;
- E. Approving the actual operating charges and costs of supervision while drilling and after completion, together with a provision adjusting the rates pursuant to the COPAS accounting procedures; and
- F. Imposing a 200% penalty for the risk assumed by Applicant in drilling and completing the Wells against any working interest owner who does not voluntarily participate in the drilling of the Well.

Respectfully submitted,

HINKLE SHANOR LLP

/s/ Dana S. Hardy

Dana S. Hardy

Jaclyn McLean

P.O. Box 2068

Santa Fe, NM 87504-2068

Phone: (505) 982-4554

dhardy@hinklelawfirm.com

imclean@hinklelawfirm.com

Counsel for Colgate Operating, LLC

Application of Colgate Operating, LLC for Compulsory Pooling, Lea County, New Mexico. Applicant applies for an order pooling all uncommitted interests in the Wolfcamp formation underlying a 320-acre, more or less, standard horizontal spacing unit comprised of the E/2 W/2 of Sections 18 and 19, Township 20 South, Range 34 East, Lea County, New Mexico ("Unit"). The Unit will be dedicated to the Batman Fed Com 202H Well ("Well") to be horizontally drilled from a surface hole location in the NE/4 NW/4 (Unit C) of Section 18 to a bottom hole location in the SE/4 SW/4 (Unit N) of Section 19. Also to be considered will be the cost of drilling and completing the Well and the allocation of the costs, the designation of Applicant as the operator of the Well, and a 200% charge for the risk involved in drilling and completing the Well. The Well is located approximately 27.62 miles southwest of Hobbs, New Mexico.

<u>District I</u>
1625 N. French Dr., Hobbs, NM 88240
Phone: (575) 393-6161 Fax: (575) 393-0720
<u>District II</u>

811 S. First St., Artesia, NM 88210 Phone: (575) 748-1283 Fax: (575) 748-9720 <u>District III</u> 1000 Rio Brazos Road, Aztec, NM 87410 Phone: (505) 334-6178 Fax: (505) 334-6170

1220 S. St. Francis Dr., Santa Fe, NM 87505 Phone: (505) 476-3460 Fax: (505) 476-3462

State of New Mexico Energy, Minerals & Natural Resources Department OIL CONSERVATION DIVISION 1220 South St. Francis Dr. Santa Fe, NM 87505

Form C-102 Revised August 1, 2011 Submit one copy to appropriate District Office

☐ AMENDED REPORT


WELL LOCATION AND ACREAGE DEDICATION PLAT

| 1 API Numbe | r | 2 Pool Code 98247 | ³ Pool Name WC-025 G-08 S203429P; V | Wolfcamp Pool | | | |
|-----------------------|---|--|---|---------------|--|--|--|
| 4 Property Code | | 5 Property Name 6 Well Num BATMAN FED COM 202H | | | | | |
| 7 OGRID No. 371449 | | 8 O Colgate | 9 Elevation 3615.26' | | | | |

¹⁰ Surface Location

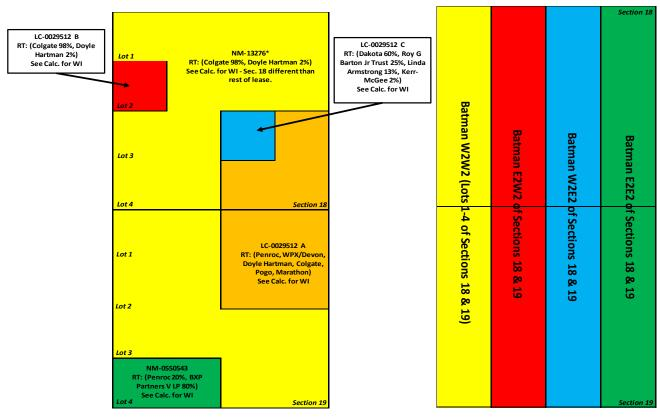
| UL or lot no. | Section | Township | Range | Lot Idn | Feet from the | North/South line | Feet from the | East/West line | County |
|-------------------|--------------|---------------|---------------|-----------|---------------|------------------|---------------|----------------|--------|
| С | 18 | 20-S | 34-E | | 232' | NORTH | 1705' | WEST | LEA |
| | | | 11 Во | ttom Ho | le Location I | f Different Fro | m Surface | | |
| UL or lot no. | Section | Township | Range | Lot Idn | Feet from the | North/South line | Feet from the | East/West line | County |
| N | 19 | 20-S | 34-E | | 10' | SOUTH | 2327' | WEST | LEA |
| 12 Dedicated Acre | s 13 Joint o | r Infill 14 (| Consolidation | Code 15 O | rder No. | | | | |
| 320 | | | | | | | | | |

No allowable will be assigned to this completion until all interests have been consolidated or a non-standard unit has been approved by the division.



Land Exhibit: E2W2 - Batman Federal Com (WOLFCAMP)

Section 18 & 19: E2W2, T20S-R34E, Lea Co., NM - Containing 320.00 Acres



| | | Docume | nts Sent | | |
|--------------------------|----------|----------|----------|--------------------------|---|
| Owner | Pooling? | Proposal | JOA | Certified Mail Number | Notes |
| Colgate Production, LLC | N/A | Υ | Υ | N/A | |
| XTO Holdings, LLC | Y | Y | Υ | 7021 2720 0001 4876 7554 | |
| Marathon Oil Permian | Y | Y | Υ | 7021 2720 0001 4876 7653 | |
| Devon Energy Prod. Co. | Y | Y | Y | 7021 2720 0001 4876 7691 | |
| Fasken Land & Minerals | N | Υ | Υ | 7021 2720 0001 4876 7639 | All documents executed |
| Mizel Resources, A Trust | Y | Y | Y | 7021 2720 0001 4876 7561 | Indicated participation - may remove from application |
| Yosemite Creek O&G | Y | Y | Y | 7021 2720 0001 4876 7608 | Indicated participation - may remove from application |
| Tierra Media Resources | Y | Y | Y | 7021 2720 0001 4876 7776 | In process of signing JOA - may remove from application |
| Pogo Resources | Y | Y | Y | 7021 2720 0001 4876 7684 | Title Issue |
| Southwest Royalties | Y | Y | Y | 7021 2720 0001 4876 7806 | Signed AFEs, Not JOA or Coms |
| Larry Nermyr | Y | Y | Y | 7021 2720 0001 4876 7646 | |
| Ruth Sutton | Y | Y | Y | 7021 2720 0001 4876 7578 | UNLOCATABLE |
| Grey Wolf Land | N | Υ | Υ | 7021 2720 0001 4876 7677 | All documents executed |
| Penroc Oil Corp | Y | N | N | 7021 2720 0000 2076 9928 | Record Title Only - Yet to Sign Com Agreement |
| BXP Partners V LP | Y | N | N | 7021 2720 0000 2076 9942 | Record Title Only - Yet to Sign Com Agreement |
| WPX Energy Permian LLC | Y | N | N | 7021 2720 0000 2076 9935 | Record Title Only - Yet to Sign Com Agreement |
| Dakota Resources | Y | N | N | 7021 2720 0000 2076 9881 | Record Title Only - Yet to Sign Com Agreement |
| Roy G Barton Jr Trust | Y | N | N | 7021 2720 0000 2076 9898 | Record Title Only - Yet to Sign Com Agreement |
| Linda Armstrong | Y | N | N | 7021 2720 0000 2076 9904 | Record Title Only - Yet to Sign Com Agreement |
| Kerr-Mcgee Oil & Gas | Y | N | N | 7021 2720 0000 2076 9911 | Record Title Only - Yet to Sign Com Agreement |

^{*}Please Note Oxy USA, Inc. has assigned all rights and interest unto Colgate Production, LLC. Record title transfers are processing with the BLM

| Offered JOA Basis - (1280.32 Gross Acres) - | Leasehold int | erest pursu | ant to Coun | ity Chain o | f Title | | | | | | | | | |
|---|--------------------|-------------|-------------|-------------|----------|--------|----------|------------------|--------------|--------|-----------|---------|--------|---------|
| Tract | Gross Acres | Colgate | Fasken | хто | Marathon | Mizel | Yosemite | Grey Wolf | Tierra Media | Pogo | Southwest | Nermyer | Sutton | Devon |
| Sec 18: SWNW, S2NE | 120 | 19.086% | 24.500% | 49.000% | 0.760% | 3.063% | 3.063% | 0.016% | 0.000% | 0.245% | 0.245% | 0.016% | 0.008% | 0.000% |
| Sec 18: Lot 1, N2NE, NENW | 160 | 19.086% | 24.500% | 49.000% | 0.760% | 3.063% | 3.063% | 0.016% | 0.000% | 0.245% | 0.245% | 0.016% | 0.008% | 0.000% |
| Sec 18: SESW, NESE | 80 | 0.711% | 0.000% | 88.000% | 10.760% | 0.000% | 0.000% | 0.016% | 0.490% | 0.000% | 0.000% | 0.016% | 0.008% | 0.000% |
| Sec 18: Lots 3-4, E2SW | 160.03 | 0.961% | 0.000% | 98.000% | 0.510% | 0.000% | 0.000% | 0.016% | 0.490% | 0.000% | 0.000% | 0.016% | 0.008% | 0.000% |
| Sec 18: NWSE | 40 | 0.711% | 0.000% | 98.000% | 0.760% | 0.000% | 0.000% | 0.016% | 0.000% | 0.245% | 0.245% | 0.016% | 0.008% | 0.000% |
| Sec 18: Lot 2 | 40.01 | 19.086% | 24.500% | 49.000% | 0.760% | 3.063% | 3.063% | 0.016% | 0.000% | 0.245% | 0.245% | 0.016% | 0.008% | 0.000% |
| Sec 18: SESE | 40 | 3.200% | 0.000% | 76.670% | 18.368% | 0.000% | 0.000% | 0.052% | 1.632% | 0.000% | 0.000% | 0.052% | 0.026% | 0.000% |
| Sec 19: Lot 3, NWSW, SENW | 120.08 | 98.711% | 0.000% | 0.000% | 0.760% | 0.000% | 0.000% | 0.016% | 0.490% | 0.000% | 0.000% | 0.008% | 0.008% | 0.000% |
| Sec 19: Lots 1, 2, NENW, N2SE, SESE, SWSE | 280.09 | 0.711% | 0.000% | 58.800% | 0.760% | 0.000% | 0.000% | 0.016% | 0.490% | 0.000% | 0.000% | 0.008% | 0.008% | 39.200% |
| Sec 19: NE | 160 | 90.000% | 0.000% | 10.000% | 0.000% | 0.000% | 0.000% | 0.000% | 0.000% | 0.000% | 0.000% | 0.000% | 0.000% | 0.000% |
| Sec 19: Lot 4, SESW | 80.11 | 0.000% | 0.000% | 0.000% | 100.000% | 0.000% | 0.000% | 0.000% | 0.000% | 0.000% | 0.000% | 0.000% | 0.000% | 0.000% |
| TOTAL | 1280.32 | | | | | | | | | | | | | |

| Tract Contractual Interest Pursuant to previous Farmout and Joint Operating Agreements | | | | | | | | | | | | | | |
|--|-------------|---------|---------|---------|----------|--------|----------|-----------|--------------|--------|-----------|---------|--------|---------|
| Tract | Gross Acres | Colgate | Fasken | XTO | Marathon | Mizel | Yosemite | Grey Wolf | Tierra Media | Pogo | Southwest | Nermyer | Sutton | Devon |
| Sec 18: All | 640.04 | 19.086% | 24.500% | 46.083% | 3.677% | 3.063% | 3.063% | 0.016% | 0.016% | 0.245% | 0.245% | 0.016% | 0.008% | 0.000% |
| Sec 19: Lot 3, NWSW, SENW | 120.08 | 98.711% | 0.000% | 0.000% | 0.760% | 0.000% | 0.000% | 0.016% | 0.490% | 0.000% | 0.000% | 0.008% | 0.008% | 0.000% |
| Sec 19: Lots 1, 2, NENW, N2SE, SESE, SWSE | 280.09 | 0.711% | 0.000% | 58.800% | 0.760% | 0.000% | 0.000% | 0.016% | 0.490% | 0.000% | 0.000% | 0.008% | 0.008% | 39.200% |
| Sec 19: NE | 160 | 90.000% | 0.000% | 10.000% | 0.000% | 0.000% | 0.000% | 0.000% | 0.000% | 0.000% | 0.000% | 0.000% | 0.000% | 0.000% |
| Sec 19: Lot 4, SESW | 80.11 | 0.000% | 0.000% | 0.000% | 100.000% | 0.000% | 0.000% | 0.000% | 0.000% | 0.000% | 0.000% | 0.000% | 0.000% | 0.000% |
| TOTAL | 1280.32 | | | | | | | | | | | | | |

| Batman E2W2 Unit Capitulation Summary (Taking into account all prior Agreements) | | | | | | | | | | | | | | |
|--|-------------|---------|---------|---------|----------|--------|----------|-----------|--------------|--------|-----------|---------|--------|--------|
| Tract | Gross Acres | Colgate | Fasken | XTO | Marathon | Mizel | Yosemite | Grey Wolf | Tierra Media | Pogo | Southwest | Nermyer | Sutton | Devon |
| Batman 1280.32 Acre JOA Offering | 1280.32 | 30.202% | 12.248% | 37.150% | 8.333% | 1.531% | 1.531% | 0.013% | 0.161% | 0.122% | 0.122% | 0.010% | 0.006% | 8.576% |
| Batman E2W2 AS-POOLED Unit | 320 | 34.310% | 12.250% | 30.392% | 14.624% | 1.531% | 1.531% | 0.014% | 0.192% | 0.123% | 0.123% | 0.011% | 0.007% | 4.900% |

| ORRI OWNER ORRI OWNER P.O. Box 80308 Crump Family Trust C/O Bank of America P.O. Box 80308 Dallas, TX 75252 Yes 4914 N. Midkiff Midland, TX 79705 P.O. Box 10872 P.O. Box 10872 P.O. Box 10872 P.O. Box 80308 Brank of America P.O. Box 80308 Bank of America Dallas, TX 75252 P.O. Box 80308 Dallas, TX 75252 Yes Not Pooling P.O. Box 80308 Dallas, TX 75252 Yes P.O. Box 80308 Dallas, TX 75252 P.O. Box 80308 Dallas, TX 75252 Yes Description of America Dallas, TX 75252 P.O. Box 80308 Dallas, TX 75252 Yes Description of America Dallas, TX 75252 P.O. Box 80308 Dallas, TX 75252 Yes Description of America Dallas, TX 75252 P.O. Box 80308 Dallas, TX 75253 P.O. Box 80308 Dallas, TX 75253 P.O. Box 80308 Dallas, TX 75253 P.O. Box 80308 Dallas, TX 75254 P.O. Box 80308 Dallas, TX 75254 P.O. Box 80308 Dallas, TX 75255 P.O. Box 80308 Dallas, TX 75256 Dallas, TX 75256 Dallas, TX 75256 Dallas, TX 75257 P.O. Box 80308 Dallas, TX 75257 P.O. Box 80308 Dallas, TX 75256 Dallas, TX 75259 P.O. Box 80308 Dallas, TX | Batman Federal Com - | Sections 18 & 19 ORRI Owi | ner Pooling List | |
|--|--|---------------------------------------|------------------|-------------|
| P.O. Box 80308 | | | | Notes |
| Crump Family Trust C/O Bank of America A914 N. Midkiff Dakota Resources, Inc. Midland, TX 79705 P.O. Box 10872 Midland, TX 79702 Yes Not Pooling Frances George, Anna Lesniak 2001 Trust C/O Bank of America Dallas, TX 75252 P.O. Box 80308 Bank of America Dallas, TX 75252 Yes IL. Crump Testamentary Trust, by Jessie Blevins Crump, et al, Trustees JESSICA ANN FURLONG 2001 TRUST P.O. Box 80308 JESSICA ANN FURLONG 2001 TRUST P.O. Box 80308 JESSIE BLEVINS CRUMP FAMILY TRUST fbo DAVID C. BLEVINS, IV C/O BANK OF AMERICA DAILS, TX 75252 Yes JESSIE BLEVINS CRUMP FAMILY TRUST Bo SUE BLEVINS C/O BANK OF AMERICA DAILS, TX 75252 Yes JESSIE BLEVINS CRUMP FAMILY TRUST P.O. Box 80308 C/O BANK OF AMERICA DAILS, TX 75252 Yes JESSIE BLEVINS CRUMP FAMILY TRUST P.O. Box 80308 C/O BANK OF AMERICA DAILS, TX 75253 Yes KIMBERLEY SUE FURLONG 2001 TRUST P.O. Box 80308 C/O BANK OF AMERICA DAILS, TX 75253 Yes KIMBERLEY SUE FURLONG 2001 TRUST P.O. Box 80308 C/O BANK OF AMERICA DAILS, TX 75255 Yes IRCHARD B. LYNN 2001 TRUST P.O. Box 80308 C/O BANK OF AMERICA DAILS, TX 75255 Yes IRCHARD B. LYNN 2009 TRUST P.O. Box 80308 C/O BANK OF AMERICA DAILS, TX 75257 Yes JESSIE BLENNS CRUMP FAMILY TRUST P.O. Box 80308 C/O BANK OF AMERICA DAILS, TX 75255 Yes MILLIAM M. LYNN 2001 TRUST P.O. Box 80308 C/O BANK OF AMERICA DAILS, TX 75257 Yes JESSIE BLENNS CRUMP FAMILY TRUST P.O. Box 80308 C/O BANK OF AMERICA DAILS, TX 75259 Yes MILLIAM M. LYNN 2000 TRUST P.O. Box 80308 C/O BANK OF AMERICA DAILS, TX 75259 Yes JESSIE BLEVINS CRUMP FAMILY TRUST P.O. Box 80308 DAILS, TX 75259 Yes JESSIE BLEVINS CRUMP FAMILY TRUST P.O. Box 80308 DAILS, TX 75259 Yes JESSIE BLEVINS CRUMP FAMILY TRUST P.O. Box 80308 DAILS, TX 75259 Yes JESSIE BLEVINS CRUMP FAMILY TRUST P.O. Box 80308 DAILS, TX 75259 Yes JESSIE BLEVINS CRUMP FAMILY TRUST P.O. Box 80308 DAILS, TX 75259 Yes JESSIE BLEVINS CRUMP FAMILY TRUST P.O. Box 80308 DAILS, TX 75259 Yes JESSIE BLEVINS CRUMP FAMILY TRUST DAILS TRUE | | | | 13000 |
| A914 N. Midkiff Dakota Resources, Inc. Midland, TX 79705 Yes P.O. Box 10872 Midland, TX 79702 Yes Not Pooling Frances George, Anna Lesniak 2001 Trust C/O Bank of America Jallas, TX 75252 J.L. Crump Testamentary Trust, by Jessie Blevins Crump, et al, Trustees JESSICA ANN FURLONG 2001 TRUST C/O BANK OF AMERICA Dallas, TX 75252 Yes JESSICA ANN FURLONG 2001 TRUST C/O BANK OF AMERICA Dallas, TX 75252 Yes JESSIE BLEVINS CRUMP FAMILY TRUST fbo DAVID C SIEVINS, IV C/O BANK OF AMERICA Dallas, TX 75252 Yes JESSIE BLEVINS CRUMP FAMILY TRUST The SUE BLEVINS CRUMP FAMILY TRUST Do SUE BLEVINS FAMILY TRUST P.O. Box 80308 C/O BANK OF AMERICA Dallas, TX 75252 Yes JESSICA ANN FOR AMERICA Dallas, TX 75253 Yes JESSICA ANN FOR AMERICA Dallas, TX 75254 Yes JESSICA ANN FOR AMERICA Dallas, TX 75254 Yes JESSICA ANN FOR AMERICA Dallas, TX 75255 Yes JESSICA ANN FOR AMERICA DALLAS TRUTCH TRUST P.O. Box 80308 Dallas, TX 75255 Yes JESSICA ANN FOR AMERICA DALLAS TRUTCH TRUST P.O. Box 80308 Dallas, TX 75259 Yes JESSICA ANN FOR AMERICA DALLAS TRUTCH TRUST P.O. Box 80308 Dallas, TX 75259 Yes JESSICA ANN FOR AMERICA DALLAS TRUTCH TRUST P.O. Box 80308 Dallas, TX 75259 Yes JESSICA ANN FOR AMERICA DALLAS TRUTCH TRUST P.O. Box 80308 Dallas, TX 75259 Yes JESSICA ANN FOR AMERICA DALLAS TRUTCH TRUST P.O. Box 80308 Dallas, TX 75259 Yes JESSICA ANN FOR AMERICA DALLAS TRUTCH TRUST P.O. Box 80308 Dallas, TX 75259 Yes JESSICA TRUTCH TRUST P.O. Box 80308 Dallas, TX 75259 Yes JESSICA TRUTCH TRUST P.O. Box 80308 Dallas, TX 75259 Yes JESSICA TRUTCH TRUTCH TRU | Crump Family Trust C/O Bank of America | | Yes | |
| Dakota Resources, Inc. | | · · · · · · · · · · · · · · · · · · · | | |
| P.O. Box 10872 Midland, TX 79702 Yes Not Pooling Frances George, Anna Lesniak 2001 Trust C/O Bank of America Dallas, TX 75252 JL. Crump Testamentary Trust, by Jessie Blevins Crump, et al, Trustees Dallas, TX 75252 JESSIC ANN FURLONG 2001 TRUST C/O BANK OF AMERICA Dallas, TX 75252 JESSIE BLEVINS CRUMP FAMILY TRUST fbo DAVID C. BLEVINS, IV C/O BANK OF AMERICA Dallas, TX 75252 JESSIE BLEVINS CRUMP FAMILY TRUST De SUE BLEVINS FAMILY TRUST De SUE | Dakota Resources Inc | | Ves | |
| Fedro & Associates Midland, TX 79702 P.O. Box 80308 Bank of America JL. Crump Testamentary Trust, by Jessie Blevins P.O. Box 80308 STUTING, et al., Trustees JESSICA ANN FURLONG 2001 TRUST C/O BANK OF AMERICA JESSIE BLEVINS CRUMP FAMILY TRUST fbo DAVID C. BLEVINS, IV C/O BANK OF AMERICA JESSIE BLEVINS CRUMP FAMILY TRUST Bob SUB BLEVINS C/O BANK OF AMERICA JESSIE BLEVINS CRUMP FAMILY TRUST Bob SUB BLEVINS P.O. Box 80308 C/O BANK OF AMERICA JESSIE BLEVINS CRUMP FAMILY TRUST Bob SUB BLEVINS P.O. Box 80308 C/O BANK OF AMERICA JESSIE BLEVINS CRUMP FAMILY TRUST Bob SUB BLEVINS P.O. Box 80308 C/O BANK OF AMERICA JESSIE BLEVINS CRUMP FAMILY TRUST Bob SUB BLEVINS P.O. Box 80308 C/O BANK OF AMERICA JUB SUB BLEVINS P.O. Box 80308 C/O BANK OF AMERICA JUB SUB SUB SUB SUB SUB SUB SUB SUB SUB S | Dukota Nesources, me. | · | 103 | |
| Frances George, Anna Lesniak 2001 Trust C/O Bank of America J.L. Crump Testamentary Trust, by Jessie Blevins Crump, et al, Trustees Dallas, TX 75252 JESSICA ANN FURLONG 2001 TRUST C/O BANK OF AMERICA Dallas, TX 75252 JESSICA ANN FURLONG 2001 TRUST C/O BANK OF AMERICA Dallas, TX 75252 JESSICA ANN FURLONG 2001 TRUST C/O BANK OF AMERICA Dallas, TX 75252 JESSIE BLEVINS CRUMP FAMILY TRUST fbo DAVID C. BLEVINS, IV P.O. Box 80308 C/O BANK OF AMERICA Dallas, TX 75252 JESSIE BLEVINS CRUMP FAMILY TRUST Flo SUE BLEVINS CRUMP FAMILY TRUST Flo SUE BLEVINS FAMILY TRUST P.O. Box 80308 C/O BANK OF AMERICA Dallas, TX 75252 JONES LOUIS BLEVINS FAMILY TRUST P.O. Box 80308 C/O BANK OF AMERICA Dallas, TX 75253 JONES LOUIS BLEVINS FAMILY TRUST P.O. Box 80308 C/O BANK OF AMERICA Dallas, TX 75254 JESSIE BLEVINS FAMILY TRUST P.O. Box 80308 C/O BANK OF AMERICA Dallas, TX 75254 JESSIE BLEVINS FAMILY TRUST P.O. Box 80308 Dallas, TX 75254 JESSIE BLEVINS FAMILY TRUST P.O. Box 80308 Dallas, TX 75255 JESSIE BLEVINS FAMILY TRUST P.O. Box 80308 Dallas, TX 75256 JESSIE BLEVINS FAMILY TRUST P.O. Box 80308 Dallas, TX 75257 JESSIE BLEVINS FAMILY TRUST P.O. Box 80308 Dallas, TX 75257 JESSIE BLEVINS FAMILY TRUST P.O. Box 80308 Dallas, TX 75257 JESSIE BLEVINS FAMILY TRUST P.O. Box 80308 Dallas, TX 75259 JESSIE BLEVINS FAMILY TRUST P.O. Box 80308 Dallas, TX 75259 JESSIE BLEVINS FAMILY TRUST P.O. Box 80308 Dallas, TX 75259 JESSIE BLEVINS FAMILY TRUST P.O. Box 80308 Dallas, TX 75259 JESSIE BLEVINS FAMILY TRUST P.O. Box 80308 Dallas, TX 75259 JESSIE BLEVINS FAMILY TRUST P.O. Box 80308 Dallas, TX 75259 JESSIE BLEVINS FAMILY TRUST P.O. Box 80308 Dallas, TX 75259 JESSIE BLEVINS FAMILY TRUST P.O. Box 80308 Dallas, TX 75259 JESSIE BLEVINS FAMILY TRUST P.O. Box 80308 Dallas, TX 75259 JESSIE BLEVINS FAMILY TRUST P.O. Box 80308 Dallas, TX 75259 JESSIE BLEVINS FAMILY TRUST P.O. Box 80308 Dallas, TX 75259 JESSIE BLEVINS FAMILY TRUST P.O. Box 80308 Dallas, TX 75259 JESSIE BLEVINS FAMILY TRUST P.O. Box 80308 Dallas, TX 75259 JESSIE BLEVINS P.O. Box 80308 Dallas, TX 7 | Fedro & Associates | | Voc | Not Pooling |
| Bank of America JL. Crump Testamentary Trust, by Jessie Blevins Crump, et al, Trustees Dallas, TX 75252 JESSICA ANN FURLONG 2001 TRUST C/O BANK OF AMERICA Dallas, TX 75252 JESSIE BLEVINS CRUMP FAMILY TRUST fbo DAVID C. BLEVINS, IV P.O. Box 80308 C/O BANK OF AMERICA Dallas, TX 75252 JESSIE BLEVINS CRUMP FAMILY TRUST fbo DAVID C. BLEVINS, IV P.O. Box 80308 C/O BANK OF AMERICA Dallas, TX 75252 JESSIE BLEVINS CRUMP FAMILY TRUST Fbo SUB BLEVINS P.O. Box 80308 C/O BANK OF AMERICA Dallas, TX 75252 JESSIE BLEVINS CRUMP FAMILY TRUST Fbo SUB BLEVINS FAMILY TRUST Fbo SUB BLEVINS P.O. Box 80308 C/O BANK OF AMERICA Dallas, TX 75253 Ves JONES LOUIS BLEVINS FAMILY TRUST P.O. Box 80308 C/O BANK OF AMERICA Dallas, TX 75253 Ves JONES LOUIS BLEVINS FAMILY TRUST P.O. Box 80308 C/O BANK OF AMERICA Dallas, TX 75255 Ves JONES LOUIS DALLAND SOUR TRUST P.O. Box 80308 C/O BANK OF AMERICA Dallas, TX 75255 Ves JONES LOUIS DALLAND SOUR TRUST P.O. Box 80308 C/O BANK OF AMERICA Dallas, TX 75255 Ves JONES LOUIS DALLAND SOUR TRUST P.O. Box 80308 C/O BANK OF AMERICA Dallas, TX 75256 Ves JONES LOUIS DALLAND SOUR TRUST P.O. Box 80308 C/O BANK OF AMERICA Dallas, TX 75257 Pes JONES LOUIS DALLAND SOUR TRUST P.O. Box 80308 C/O BANK OF AMERICA Dallas, TX 75259 Ves JONES LOUIS DALLAND SOUR TRUST P.O. Box 80308 C/O BANK OF AMERICA Dallas, TX 75259 Pes BARRETT, PEGGY P.O. Box 80308 P.O. | | | 163 | Not roomig |
| J.L. Crump Testamentary Trust, by Jessie Blevins Crump, et al, Trustees Dallas, TX 75252 Yes Dallas, TX 75252 Pes Dallas, TX 75253 Pes Dallas, TX 75254 Pes Dallas, TX 75254 Pes Dallas, TX 75255 Pes Dallas, TX 75257 Pes Dallas, TX 75257 Pes Dallas, TX 75259 Pes | | | Voc | |
| Crump, et al, Trustees Dallas, TX 75252 Ves JESSICA ANN FURLONG 2001 TRUST C/O BANK OF AMERICA Dallas, TX 75252 JESSIE BLEVINS CRUMP FAMILY TRUST fbo DAVID C. BLEVINS, IV C/O BANK OF AMERICA Dallas, TX 75252 Yes P.O. Box 80308 P.O. Box 80308 P.O. Box 80308 C/O BANK OF AMERICA Dallas, TX 75252 Yes JESSIE BLEVINS CRUMP FAMILY TRUST Bos SUBJECTIVES C/O BANK OF AMERICA Dallas, TX 75252 Yes JONES LOUIS BLEVINS FAMILY TRUST P.O. Box 80308 C/O BANK OF AMERICA Dallas, TX 75253 Yes WILLIAM M. LYNN 2001 TRUST C/O BANK OF AMERICA Dallas, TX 75255 Yes RICHARD B. LYNN 2009 TRUST C/O BANK OF AMERICA Dallas, TX 75255 Yes RICHARD B. LYNN 2009 TRUST C/O BANK OF AMERICA Dallas, TX 75255 Yes SANDRA MCFADDEN FURLONG 2001 TRUST P.O. Box 80308 C/O BANK OF AMERICA Dallas, TX 75256 Yes WILLIAM M. LYNN 2001 TRUST C/O BANK OF AMERICA Dallas, TX 75257 Yes WILLIAM M. LYNN 2009 TRUST C/O BANK OF AMERICA Dallas, TX 75259 Yes WILLIAM M. LYNN 2009 TRUST C/O BANK OF AMERICA Dallas, TX 75259 Yes WILLIAM M. LYNN 2009 TRUST C/O BANK OF AMERICA Dallas, TX 75259 Yes WILLIAM M. LYNN 2009 TRUST C/O BANK OF AMERICA Dallas, TX 75259 Yes BRARIET, PEGGY C/O BANK OF AMERICA Dallas, TX 75259 Yes BRARILLE INSTITUTE OF AMERICA, INC. P.O. Box 80308 C/O BANK OF AMERICA Dallas, TX 75259 Yes BRAILLE INSTITUTE OF AMERICA, INC. C/O BANK OF AMERICA Dallas, TX 75259 Yes BRAILLE INSTITUTE OF AMERICA, INC. P.O. Box 80308 C/O BANK OF AMERICA Dallas, TX 75259 Yes BRAILLE INSTITUTE OF AMERICA, INC. C/O BANK OF AMERICA Dallas, TX 75259 Yes Dallas, TX 75259 | | | res | |
| JESSICA ANN FURLONG 2001 TRUST C/O BANK OF AMERICA JESSIE BLEVINS CRUMP FAMILY TRUST fbo DAVID C, BLEVINS, IV C/O BANK OF AMERICA JESSIE BLEVINS CRUMP FAMILY TRUST CO BANK OF AMERICA JESSIE BLEVINS JESSIE BLEVINS DAILS, TX 75252 Yes JESSIE BLEVINS C/O BANK OF AMERICA JESSIE BLEVINS DAILS, TX 75252 Yes JESSIE BLEVINS P.O. Box 80308 C/O BANK OF AMERICA DAILS, TX 75252 Yes JESSIE BLEVINS DAILS, TX 75253 Yes JESSIE BLEVINS DAILS, TX 75253 Yes JESSIE BLEVINS DAILS, TX 75253 Yes JESSIE BLEVINS DAILS, TX 75254 Yes JESSIE BLEVINS DAILS, TX 75255 YES JESSIE BLEVINS DAILS, TX 75256 YES JESSIE BLEVINS DAILS, TX 75256 YES JESSIE BLEVINS DAILS, TX 75256 JESSIE BLEVINS DAILS, TX 75257 YES JESSIE BLEVINS DAILS, TX 75258 YES JESSIE BLEVINS DAILS, TX 75259 YES JESSI | | | Vac | |
| C/O BANK OF AMERICA Dallas, TX 75252 Yes DESSIE BLEVINS, IV P.O. Box 80308 C/O BANK OF AMERICA Dallas, TX 75252 Yes DANK OF AMERICA Dallas, TX 75252 Yes DANK OF AMERICA Dallas, TX 75252 Yes DANK OF AMERICA DANK O | | · · · · · · · · · · · · · · · · · · · | res | |
| IESSIE BLEVINS CRUMP FAMILY TRUST fbo DAVID C. BLEVINS, IV C/O BANK OF AMERICA Dallas, TX 75252 Yes P.O. Box 80308 C/O BANK OF AMERICA Dallas, TX 75252 Yes JESSIE BLEVINS CRUMP FAMILY TRUST fbo SUE BLEVINS C/O BANK OF AMERICA Dallas, TX 75252 Yes JONES LOUIS BLEVINS FAMILY TRUST P.O. Box 80308 C/O BANK OF AMERICA Dallas, TX 75253 Yes KIMBERLEY SUE FURLONG 2001 TRUST P.O. Box 80308 C/O BANK OF AMERICA Dallas, TX 75254 Yes RICHARD B. LYNN 2001 TRUST P.O. Box 80308 C/O BANK OF AMERICA Dallas, TX 75255 Yes RICHARD B. LYNN 2009 TRUST P.O. Box 80308 C/O BANK OF AMERICA Dallas, TX 75256 Yes SANDRA MCFADDEN FURLONG 2001 TRUST P.O. Box 80308 C/O BANK OF AMERICA Dallas, TX 75257 Yes WILLIAM M. LYNN 2001 TRUST P.O. Box 80308 C/O BANK OF AMERICA Dallas, TX 75257 Yes WILLIAM M. LYNN 2001 TRUST P.O. Box 80308 C/O BANK OF AMERICA Dallas, TX 75259 Yes WILLIAM M. LYNN 2009 TRUST P.O. Box 80308 C/O BANK OF AMERICA Dallas, TX 75259 Yes BARRETT, PEGGY P.O. Box 80308 C/O BANK OF AMERICA Dallas, TX 75259 Yes BRAILLE INSTITUTE OF AMERICA, INC. P.O. Box 80308 C/O BANK OF AMERICA DALLAS, TX 75259 Yes BRAILLE INSTITUTE OF AMERICA, INC. P.O. Box 80308 C/O BANK OF AMERICA DALLAS, TX 75259 Yes Unknown - Brokers attempting Estate of CLARKE, LOIS Track down of heirship Unlocatable CULBERTSON MANAGEMENT TRUST, PO BOX 2918 | | | V. | |
| C. BLEVINS, IV C/O BANK OF AMERICA Dallas, TX 75252 Yes JESSIE BLEVINS CRUMP FAMILY TRUST Flo SUE BLEVINS C/O BANK OF AMERICA Dallas, TX 75252 Yes JONES LOUIS BLEVINS P.O. Box 80308 C/O BANK OF AMERICA Dallas, TX 75253 JONES LOUIS BLEVINS FAMILY TRUST C/O BANK OF AMERICA Dallas, TX 75253 Yes KIMBERLEY SUE FURLONG 2001 TRUST C/O BANK OF AMERICA Dallas, TX 75254 RICHARD B. LYNN 2001 TRUST C/O BANK OF AMERICA Dallas, TX 75255 Yes RICHARD B. LYNN 2009 TRUST C/O BANK OF AMERICA Dallas, TX 75256 Yes RICHARD B. LYNN 2009 TRUST P.O. Box 80308 C/O BANK OF AMERICA Dallas, TX 75256 Yes SANDRA MCFADDEN FURLONG 2001 TRUST P.O. Box 80308 C/O BANK OF AMERICA Dallas, TX 75257 Yes WILLIAM M. LYNN 2001 TRUST P.O. Box 80308 C/O BANK OF AMERICA Dallas, TX 75258 Yes WILLIAM M. LYNN 2001 TRUST P.O. Box 80308 C/O BANK OF AMERICA Dallas, TX 75259 Yes BARRETT, PEGGY P.O. Box 80308 C/O BANK OF AMERICA Dallas, TX 75259 Yes BRAILLE INSTITUTE OF AMERICA, INC. P.O. Box 80308 C/O BANK OF AMERICA Dallas, TX 75259 Yes BRAILLE INSTITUTE OF AMERICA, INC. P.O. Box 80308 C/O BANK OF AMERICA Dallas, TX 75259 Yes BRAILLE INSTITUTE OF AMERICA, INC. P.O. Box 80308 C/O BANK OF AMERICA Dallas, TX 75259 Yes CULBERTSON MANAGEMENT TRUST, PO BOX 2918 | | | Yes | |
| C/O BANK OF AMERICA JESSIE BLEVINS CRUMP FAMILY TRUST flo SUE BLEVINS C/O BANK OF AMERICA JONES LOUIS BLEVINS FAMILY TRUST P.O. Box 80308 C/O BANK OF AMERICA JONES LOUIS BLEVINS FAMILY TRUST P.O. Box 80308 C/O BANK OF AMERICA Dallas, TX 75252 KIMBERLEY SUE FURLONG 2001 TRUST P.O. Box 80308 C/O BANK OF AMERICA Dallas, TX 75254 RICHARD B. LYNN 2001 TRUST P.O. Box 80308 C/O BANK OF AMERICA Dallas, TX 75255 Yes RICHARD B. LYNN 2009 TRUST P.O. Box 80308 C/O BANK OF AMERICA Dallas, TX 75256 Yes SANDRA MCFADDEN FURLONG 2001 TRUST P.O. Box 80308 C/O BANK OF AMERICA Dallas, TX 75257 Yes WILLIAM M. LYNN 2001 TRUST P.O. Box 80308 C/O BANK OF AMERICA Dallas, TX 75257 WILLIAM M. LYNN 2009 TRUST P.O. Box 80308 C/O BANK OF AMERICA Dallas, TX 75259 WILLIAM M. LYNN 2009 TRUST P.O. Box 80308 C/O BANK OF AMERICA Dallas, TX 75259 Yes BRAILLE INSTITUTE OF AMERICA, INC. P.O. Box 80308 C/O BANK OF AMERICA Dallas, TX 75259 Yes BRAILLE INSTITUTE OF AMERICA, INC. P.O. Box 80308 C/O BANK OF AMERICA Dallas, TX 75259 Yes DALLAS, TX 75250 Y | | | | |
| JESSIE BLEVINS CRUMP FAMILY TRUST fbo SUE BLEVINS C/O BANK OF AMERICA JONES LOUIS BLEVINS FAMILY TRUST C/O BANK OF AMERICA JONES LOUIS BLEVINS FAMILY TRUST C/O BANK OF AMERICA Dallas, TX 75252 Yes P.O. Box 80308 C/O BANK OF AMERICA Dallas, TX 75253 Yes KIMBERLEY SUE FURLONG 2001 TRUST P.O. Box 80308 C/O BANK OF AMERICA Dallas, TX 75254 Yes RICHARD B. LYNN 2001 TRUST P.O. Box 80308 C/O BANK OF AMERICA Dallas, TX 75255 Yes RICHARD B. LYNN 2009 TRUST P.O. Box 80308 C/O BANK OF AMERICA Dallas, TX 75256 Yes SANDRA MCFADDEN FURLONG 2001 TRUST P.O. Box 80308 C/O BANK OF AMERICA Dallas, TX 75257 Yes WILLIAM M. LYNN 2001 TRUST P.O. Box 80308 C/O BANK OF AMERICA Dallas, TX 75258 Yes WILLIAM M. LYNN 2009 TRUST P.O. Box 80308 C/O BANK OF AMERICA Dallas, TX 75259 Yes BARRETT, PEGGY P.O. Box 80308 C/O BANK OF AMERICA, TRUSTEE Dallas, TX 75259 Yes BRAILLE INSTITUTE OF AMERICA, INC. P.O. Box 80308 C/O BANK OF AMERICA Dallas, TX 75259 Yes BRAILLE INSTITUTE OF AMERICA, INC. P.O. Box 80308 Unknown - Brokers attempting Track down of heirship Unlocatable CULBERTSON MANAGEMENT TRUST, PO BOX 2918 | | | | |
| Figure 5. Blevins P.O. Box 80308 C/O BANK OF AMERICA Dallas, TX 75252 JONES LOUIS BLEVINS FAMILY TRUST C/O BANK OF AMERICA Dallas, TX 75253 P.O. Box 80308 C/O BANK OF AMERICA Dallas, TX 75253 Yes KIMBERLEY SUE FURLONG 2001 TRUST P.O. Box 80308 C/O BANK OF AMERICA Dallas, TX 75254 RICHARD B. LYNN 2001 TRUST P.O. Box 80308 C/O BANK OF AMERICA Dallas, TX 75255 Yes RICHARD B. LYNN 2009 TRUST P.O. Box 80308 C/O BANK OF AMERICA Dallas, TX 75256 Yes SANDRA MCFADDEN FURLONG 2001 TRUST P.O. Box 80308 C/O BANK OF AMERICA Dallas, TX 75257 Yes WILLIAM M. LYNN 2001 TRUST P.O. Box 80308 C/O BANK OF AMERICA Dallas, TX 75258 WILLIAM M. LYNN 2009 TRUST P.O. Box 80308 C/O BANK OF AMERICA Dallas, TX 75259 Yes WILLIAM M. LYNN 2009 TRUST P.O. Box 80308 C/O BANK OF AMERICA Dallas, TX 75259 Yes BARRETT, PEGGY P.O. Box 80308 C/O BANK OF AMERICA, TRUSTEE Dallas, TX 75259 P.O. Box 80308 C/O BANK OF AMERICA, TRUSTEE Dallas, TX 75259 Yes BRAILLE INSTITUTE OF AMERICA, INC. P.O. Box 80308 C/O BANK OF AMERICA Dallas, TX 75259 Yes Unknown - Brokers attempting Estate of CLARKE, LOIS CULBERTSON MANAGEMENT TRUST, PO BOX 2918 | • | Dallas, TX 75252 | Yes | |
| C/O BANK OF AMERICA Dallas, TX 75252 Yes JONES LOUIS BLEVINS FAMILY TRUST C/O BANK OF AMERICA Dallas, TX 75253 Yes KIMBERLEY SUE FURLONG 2001 TRUST C/O BANK OF AMERICA Dallas, TX 75254 P.O. Box 80308 C/O BANK OF AMERICA Dallas, TX 75254 Yes RICHARD B. LYNN 2001 TRUST P.O. Box 80308 C/O BANK OF AMERICA Dallas, TX 75255 Yes RICHARD B. LYNN 2009 TRUST P.O. Box 80308 C/O BANK OF AMERICA Dallas, TX 75256 Yes SANDRA MCFADDEN FURLONG 2001 TRUST P.O. Box 80308 C/O BANK OF AMERICA Dallas, TX 75257 Yes WILLIAM M. LYNN 2001 TRUST P.O. Box 80308 C/O BANK OF AMERICA Dallas, TX 75258 WILLIAM M. LYNN 2009 TRUST P.O. Box 80308 C/O BANK OF AMERICA Dallas, TX 75259 Yes MILLIAM M. LYNN 2009 TRUST P.O. Box 80308 C/O BANK OF AMERICA Dallas, TX 75259 Yes BARRETT, PEGGY P.O. Box 80308 C/O BANK OF AMERICA, TRUSTEE Dallas, TX 75259 Yes D | | | | |
| JONES LOUIS BLEVINS FAMILY TRUST C/O BANK OF AMERICA Dallas, TX 75253 Yes KIMBERLEY SUE FURLONG 2001 TRUST C/O BANK OF AMERICA Dallas, TX 75254 Yes RICHARD B. LYNN 2001 TRUST C/O BANK OF AMERICA Dallas, TX 75255 Yes RICHARD B. LYNN 2009 TRUST C/O BANK OF AMERICA Dallas, TX 75255 P.O. Box 80308 C/O BANK OF AMERICA Dallas, TX 75256 Yes SANDRA MCFADDEN FURLONG 2001 TRUST P.O. Box 80308 C/O BANK OF AMERICA Dallas, TX 75257 Yes WILLIAM M. LYNN 2001 TRUST P.O. Box 80308 C/O BANK OF AMERICA Dallas, TX 75258 Yes WILLIAM M. LYNN 2009 TRUST P.O. Box 80308 C/O BANK OF AMERICA Dallas, TX 75259 Yes WILLIAM M. LYNN 2009 TRUST P.O. Box 80308 C/O BANK OF AMERICA Dallas, TX 75259 Yes BARRETT, PEGGY P.O. Box 80308 C/O BANK OF AMERICA, TRUSTEE Dallas, TX 75259 Yes BRAILLE INSTITUTE OF AMERICA, INC. P.O. Box 80308 C/O BANK OF AMERICA Dallas, TX 75259 Yes Unknown - Brokers attempting track down of heirship Unlocatable CULBERTSON MANAGEMENT TRUST, PO BOX 2918 | | | | |
| C/O BANK OF AMERICA Dallas, TX 75253 Yes KIMBERLEY SUE FURLONG 2001 TRUST P.O. Box 80308 C/O BANK OF AMERICA RICHARD B. LYNN 2001 TRUST P.O. Box 80308 C/O BANK OF AMERICA Dallas, TX 75254 Yes RICHARD B. LYNN 2009 TRUST P.O. Box 80308 C/O BANK OF AMERICA Dallas, TX 75255 Yes RICHARD B. LYNN 2009 TRUST P.O. Box 80308 C/O BANK OF AMERICA Dallas, TX 75256 Yes P.O. Box 80308 C/O BANK OF AMERICA Dallas, TX 75257 Yes WILLIAM M. LYNN 2001 TRUST P.O. Box 80308 C/O BANK OF AMERICA Dallas, TX 75258 Yes WILLIAM M. LYNN 2009 TRUST P.O. Box 80308 C/O BANK OF AMERICA Dallas, TX 75259 Yes BARRETT, PEGGY C/O BANK OF AMERICA Dallas, TX 75259 Yes BRAILLE INSTITUTE OF AMERICA, INC. P.O. Box 80308 C/O BANK OF AMERICA Dallas, TX 75259 Yes Unknown - Brokers attempting Estate of CLARKE, LOIS CULBERTSON MANAGEMENT TRUST, PO BOX 2918 | • | | Yes | |
| KIMBERLEY SUE FURLONG 2001 TRUST C/O BANK OF AMERICA Dallas, TX 75254 Yes RICHARD B. LYNN 2001 TRUST P.O. Box 80308 C/O BANK OF AMERICA Dallas, TX 75255 Yes RICHARD B. LYNN 2009 TRUST P.O. Box 80308 C/O BANK OF AMERICA Dallas, TX 75255 Yes RICHARD B. LYNN 2009 TRUST P.O. Box 80308 C/O BANK OF AMERICA Dallas, TX 75256 Yes SANDRA MCFADDEN FURLONG 2001 TRUST P.O. Box 80308 C/O BANK OF AMERICA Dallas, TX 75257 Yes WILLIAM M. LYNN 2001 TRUST P.O. Box 80308 C/O BANK OF AMERICA Dallas, TX 75258 Yes WILLIAM M. LYNN 2009 TRUST P.O. Box 80308 C/O BANK OF AMERICA Dallas, TX 75259 Yes BARRETT, PEGGY P.O. Box 80308 C/O BANK OF AMERICA, TRUSTEE Dallas, TX 75259 P.O. Box 80308 C/O BANK OF AMERICA, TRUSTEE Dallas, TX 75259 Yes BRAILLE INSTITUTE OF AMERICA, INC. P.O. Box 80308 C/O BANK OF AMERICA Dallas, TX 75259 Yes Unknown - Brokers attempting track down of heirship Unlocatable CULBERTSON MANAGEMENT TRUST, PO BOX 2918 | JONES LOUIS BLEVINS FAMILY TRUST | P.O. Box 80308 | | |
| C/O BANK OF AMERICA RICHARD B. LYNN 2001 TRUST C/O BANK OF AMERICA RICHARD B. LYNN 2009 TRUST C/O BANK OF AMERICA RICHARD B. LYNN 2009 TRUST P.O. Box 80308 C/O BANK OF AMERICA Dallas, TX 75255 Yes RICHARD B. LYNN 2009 TRUST P.O. Box 80308 C/O BANK OF AMERICA Dallas, TX 75256 Yes SANDRA MCFADDEN FURLONG 2001 TRUST P.O. Box 80308 C/O BANK OF AMERICA Dallas, TX 75257 Yes WILLIAM M. LYNN 2001 TRUST P.O. Box 80308 C/O BANK OF AMERICA Dallas, TX 75258 Yes WILLIAM M. LYNN 2009 TRUST P.O. Box 80308 C/O BANK OF AMERICA Dallas, TX 75259 Yes BARRETT, PEGGY P.O. Box 80308 C/O BANK OF AMERICA, TRUSTEE Dallas, TX 75259 Yes BRAILLE INSTITUTE OF AMERICA, INC. P.O. Box 80308 C/O BANK OF AMERICA Dallas, TX 75259 Yes Unknown - Brokers attempting track down of heirship Unlocatable CULBERTSON MANAGEMENT TRUST, PO BOX 2918 | C/O BANK OF AMERICA | Dallas, TX 75253 | Yes | |
| RICHARD B. LYNN 2001 TRUST C/O BANK OF AMERICA RICHARD B. LYNN 2009 TRUST P.O. Box 80308 P.O. B | KIMBERLEY SUE FURLONG 2001 TRUST | P.O. Box 80308 | | |
| C/O BANK OF AMERICA RICHARD B. LYNN 2009 TRUST C/O BANK OF AMERICA SANDRA MCFADDEN FURLONG 2001 TRUST C/O BANK OF AMERICA Dallas, TX 75256 Yes P.O. Box 80308 C/O BANK OF AMERICA Dallas, TX 75257 Yes WILLIAM M. LYNN 2001 TRUST P.O. Box 80308 C/O BANK OF AMERICA Dallas, TX 75258 WILLIAM M. LYNN 2009 TRUST P.O. Box 80308 C/O BANK OF AMERICA Dallas, TX 75259 Yes WILLIAM M. LYNN 2009 TRUST P.O. Box 80308 C/O BANK OF AMERICA Dallas, TX 75259 Yes BARRETT, PEGGY P.O. Box 80308 C/O BANK OF AMERICA, TRUSTEE BRAILLE INSTITUTE OF AMERICA, INC. P.O. Box 80308 C/O BANK OF AMERICA Dallas, TX 75259 Yes Unknown - Brokers attempting Estate of CLARKE, LOIS CULBERTSON MANAGEMENT TRUST, PO BOX 2918 | C/O BANK OF AMERICA | Dallas, TX 75254 | Yes | |
| RICHARD B. LYNN 2009 TRUST C/O BANK OF AMERICA Dallas, TX 75256 Yes SANDRA MCFADDEN FURLONG 2001 TRUST P.O. Box 80308 C/O BANK OF AMERICA Dallas, TX 75257 Yes WILLIAM M. LYNN 2001 TRUST P.O. Box 80308 C/O BANK OF AMERICA Dallas, TX 75258 Yes WILLIAM M. LYNN 2009 TRUST P.O. Box 80308 C/O BANK OF AMERICA Dallas, TX 75259 Yes BARRETT, PEGGY P.O. Box 80308 C/O BANK OF AMERICA, TRUSTEE Dallas, TX 75259 P.O. Box 80308 C/O BANK OF AMERICA, TRUSTEE Dallas, TX 75259 Yes BRAILLE INSTITUTE OF AMERICA, INC. C/O BANK OF AMERICA Dallas, TX 75259 Yes Unknown - Brokers attempting Estate of CLARKE, LOIS CULBERTSON MANAGEMENT TRUST, PO BOX 2918 | RICHARD B. LYNN 2001 TRUST | P.O. Box 80308 | | |
| C/O BANK OF AMERICA SANDRA MCFADDEN FURLONG 2001 TRUST C/O BANK OF AMERICA Dallas, TX 75257 Yes WILLIAM M. LYNN 2001 TRUST C/O BANK OF AMERICA Dallas, TX 75258 WILLIAM M. LYNN 2009 TRUST C/O BANK OF AMERICA Dallas, TX 75258 WILLIAM M. LYNN 2009 TRUST P.O. Box 80308 C/O BANK OF AMERICA Dallas, TX 75259 Yes BARRETT, PEGGY C/O BANK OF AMERICA, TRUSTEE Dallas, TX 75259 P.O. Box 80308 C/O BANK OF AMERICA, TRUSTEE Dallas, TX 75259 Yes BRAILLE INSTITUTE OF AMERICA, INC. C/O BANK OF AMERICA Dallas, TX 75259 Yes Unknown - Brokers attempting Estate of CLARKE, LOIS CULBERTSON MANAGEMENT TRUST, PO BOX 2918 | C/O BANK OF AMERICA | Dallas, TX 75255 | Yes | |
| SANDRA MCFADDEN FURLONG 2001 TRUST C/O BANK OF AMERICA Dallas, TX 75257 Ves WILLIAM M. LYNN 2001 TRUST C/O BANK OF AMERICA Dallas, TX 75258 WILLIAM M. LYNN 2009 TRUST P.O. Box 80308 C/O BANK OF AMERICA Dallas, TX 75259 Ves BARRETT, PEGGY P.O. Box 80308 C/O BANK OF AMERICA, TRUSTEE Dallas, TX 75259 P.O. Box 80308 C/O BANK OF AMERICA, TRUSTEE Dallas, TX 75259 Ves BRAILLE INSTITUTE OF AMERICA, INC. P.O. Box 80308 C/O BANK OF AMERICA Dallas, TX 75259 Ves Unknown - Brokers attempting Estate of CLARKE, LOIS CULBERTSON MANAGEMENT TRUST, PO BOX 2918 | RICHARD B. LYNN 2009 TRUST | P.O. Box 80308 | | |
| TRUST C/O BANK OF AMERICA Dallas, TX 75257 Yes WILLIAM M. LYNN 2001 TRUST P.O. Box 80308 C/O BANK OF AMERICA Dallas, TX 75258 WILLIAM M. LYNN 2009 TRUST P.O. Box 80308 C/O BANK OF AMERICA Dallas, TX 75259 Yes BARRETT, PEGGY P.O. Box 80308 C/O BANK OF AMERICA, TRUSTEE Dallas, TX 75259 P.O. Box 80308 C/O BANK OF AMERICA, TRUSTEE Dallas, TX 75259 P.O. Box 80308 C/O BANK OF AMERICA, INC. P.O. Box 80308 C/O BANK OF AMERICA Dallas, TX 75259 Yes Unknown - Brokers attempting Estate of CLARKE, LOIS CULBERTSON MANAGEMENT TRUST, PO BOX 2918 | C/O BANK OF AMERICA | Dallas, TX 75256 | Yes | |
| TRUST C/O BANK OF AMERICA Dallas, TX 75257 Yes WILLIAM M. LYNN 2001 TRUST P.O. Box 80308 C/O BANK OF AMERICA Dallas, TX 75258 WILLIAM M. LYNN 2009 TRUST P.O. Box 80308 C/O BANK OF AMERICA Dallas, TX 75259 Yes BARRETT, PEGGY P.O. Box 80308 C/O BANK OF AMERICA, TRUSTEE Dallas, TX 75259 P.O. Box 80308 C/O BANK OF AMERICA, TRUSTEE Dallas, TX 75259 P.O. Box 80308 C/O BANK OF AMERICA, INC. P.O. Box 80308 C/O BANK OF AMERICA Dallas, TX 75259 Yes Unknown - Brokers attempting Estate of CLARKE, LOIS CULBERTSON MANAGEMENT TRUST, PO BOX 2918 | SANDRA MCFADDEN FURLONG 2001 | | | |
| WILLIAM M. LYNN 2001 TRUST C/O BANK OF AMERICA Dallas, TX 75258 WILLIAM M. LYNN 2009 TRUST P.O. Box 80308 C/O BANK OF AMERICA Dallas, TX 75259 Yes BARRETT, PEGGY P.O. Box 80308 C/O BANK OF AMERICA, TRUSTEE Dallas, TX 75259 P.O. Box 80308 C/O BANK OF AMERICA, TRUSTEE Dallas, TX 75259 Wes BRAILLE INSTITUTE OF AMERICA, INC. P.O. Box 80308 C/O BANK OF AMERICA Dallas, TX 75259 Yes Unknown - Brokers attempting Estate of CLARKE, LOIS CULBERTSON MANAGEMENT TRUST, PO BOX 2918 | | P.O. Box 80308 | | |
| WILLIAM M. LYNN 2001 TRUST C/O BANK OF AMERICA Dallas, TX 75258 WILLIAM M. LYNN 2009 TRUST P.O. Box 80308 C/O BANK OF AMERICA Dallas, TX 75259 Yes BARRETT, PEGGY P.O. Box 80308 C/O BANK OF AMERICA, TRUSTEE Dallas, TX 75259 P.O. Box 80308 C/O BANK OF AMERICA, TRUSTEE Dallas, TX 75259 Wes BRAILLE INSTITUTE OF AMERICA, INC. P.O. Box 80308 C/O BANK OF AMERICA Dallas, TX 75259 Yes Unknown - Brokers attempting Estate of CLARKE, LOIS CULBERTSON MANAGEMENT TRUST, PO BOX 2918 | C/O BANK OF AMERICA | | Yes | |
| C/O BANK OF AMERICA Dallas, TX 75258 WILLIAM M. LYNN 2009 TRUST C/O BANK OF AMERICA Dallas, TX 75259 P.O. Box 80308 C/O BANK OF AMERICA P.O. Box 80308 C/O BANK OF AMERICA, TRUSTEE Dallas, TX 75259 BRAILLE INSTITUTE OF AMERICA, INC. C/O BANK OF AMERICA Dallas, TX 75259 Yes Unknown - Brokers attempting track down of heirship CULBERTSON MANAGEMENT TRUST, PO BOX 2918 | | | | |
| WILLIAM M. LYNN 2009 TRUST C/O BANK OF AMERICA Dallas, TX 75259 P.O. Box 80308 C/O BANK OF AMERICA, TRUSTEE Dallas, TX 75259 PRAILLE INSTITUTE OF AMERICA, INC. C/O BANK OF AMERICA Dallas, TX 75259 P.O. Box 80308 Dallas, TX 75259 Yes Unknown - Brokers attempting track down of heirship Unlocatable CULBERTSON MANAGEMENT TRUST, PO BOX 2918 | | | Yes | |
| C/O BANK OF AMERICA Dallas, TX 75259 P.O. Box 80308 c/o BANK OF AMERICA, TRUSTEE Dallas, TX 75259 BRAILLE INSTITUTE OF AMERICA, INC. C/O BANK OF AMERICA Dallas, TX 75259 Yes Unknown - Brokers attempting track down of heirship CULBERTSON MANAGEMENT TRUST, PO BOX 2918 | | | | |
| BARRETT, PEGGY c/o BANK OF AMERICA, TRUSTEE Dallas, TX 75259 BRAILLE INSTITUTE OF AMERICA, INC. P.O. Box 80308 C/O BANK OF AMERICA Dallas, TX 75259 Yes Unknown - Brokers attempting track down of heirship Unlocatable CULBERTSON MANAGEMENT TRUST, PO BOX 2918 | | | Yes | |
| c/o BANK OF AMERICA, TRUSTEE BRAILLE INSTITUTE OF AMERICA, INC. C/O BANK OF AMERICA Dallas, TX 75259 P.O. Box 80308 Dallas, TX 75259 Yes Unknown - Brokers attempting track down of heirship CULBERTSON MANAGEMENT TRUST, PO BOX 2918 | | | 103 | |
| BRAILLE INSTITUTE OF AMERICA, INC. C/O BANK OF AMERICA Dallas, TX 75259 Ves Unknown - Brokers attempting track down of heirship Unlocatable CULBERTSON MANAGEMENT TRUST, P.O. Box 80308 Unknown - Brokers attempting track down of heirship Unlocatable | | | Voc | |
| C/O BANK OF AMERICA Dallas, TX 75259 Unknown - Brokers attempting track down of heirship CULBERTSON MANAGEMENT TRUST, Dallas, TX 75259 Unknown - Brokers attempting track down of heirship O BOX 2918 | · · · | · · · · · · · · · · · · · · · · · · · | 1 C3 | |
| Unknown - Brokers attempting track down of heirship Unlocatable CULBERTSON MANAGEMENT TRUST, PO BOX 2918 | | | Voc | |
| Estate of CLARKE, LOIS track down of heirship Unlocatable CULBERTSON MANAGEMENT TRUST, PO BOX 2918 | C/O BAINK OF AWIERICA | · · · · · · · · · · · · · · · · · · · | TES | |
| CULBERTSON MANAGEMENT TRUST, PO BOX 2918 | Estate of CLARKE LOIS | | Unlocatable | |
| | | | Officatable | |
| AUDIAND TV 70703 | | | V | |
| by SHIRLEY C. WALLACE, Trustee MIDLAND, TX 79702 Yes | by Shirley C. Wallace, Trustee | | Yes | |
| PO BOX 1837 | SECTION AND OWN WA | | | |
| DESERT RAINBOW, LLC ROSWELL, NM 88202 Yes | DESERT RAINBOW, LLC | · | Yes | |
| Unknown - Brokers attempting | | | | |
| Estate of HOLBROOK, GLADYS track down of heirship Unlocatable | Estate of HOLBROOK, GLADYS | • / | Unlocatable | |
| 6 DESTA DR STE 3100 | | | | |
| MARSHALL & WINSTON, INC. MIDLAND, TX 79705 Yes | MARSHALL & WINSTON, INC. | · · · · · · · · · · · · · · · · · · · | Yes | |
| SABINE ROYALTY TRUST, by SIMMONS PO BOX 962020 | SABINE ROYALTY TRUST, by SIMMONS | PO BOX 962020 | | |
| BANK FORT WORTH, TX 76162-2020 Yes | BANK | FORT WORTH, TX 76162-2020 | Yes | |

| SELMA E. ANDREWS PERPETUAL | | |
|---|-------------------------------|--------------------|
| CHARITABLE TRUST | P.O. Box 80308 | |
| c/o BANK OF AMERICA, Trustee | Dallas, TX 75259 | Yes |
| | Unknown - Brokers attempting | |
| STANLEY, E.R. | track down of heirship | Unlocatable |
| | Unknown - Brokers attempting | |
| Estate of WALKER, R.O. | track down of heirship | Unlocatable |
| | Unknown - Brokers attempting | |
| Estate of WALLACE, D.M. | track down of heirship | Unlocatable |
| WHEAT COMPANY TRUST, Gilbert C. Wheat Jr., | 1425 W Pioneer Dr., Suite 146 | |
| Susan W. Cony and Margery W. Hyuck | Irving, TX 75061 | Yes |
| | P.O. Box 1037 | |
| ESTATE OF BOYLE, R.E., Patricia Boyle Young | Okmulgee, OK 74447 | Yes |
| | 4912 N. Midkiff Rd. | |
| NOGAL RANCH, LTD. | Midland, TX 79705 | Yes |
| | Unknown - Brokers attempting | |
| Estate of ROBERTS, CHARLES A. & DIANE J. | track down of heirship | Unlocatable |
| | P.O. Box 3660 | |
| Lazy J Bar Cane LLC | Roswell, NM 88202 | Yes |
| | 1144 15th Street, Suite 2650 | |
| KMF Land LLC | Denver, CO 80202 | Yes |
| | P.O. Box 14779 | |
| Apollo Permian LLC | Oklahoma City, OK 73113 | Yes |



April 4, 2022 Via Certified Mail

RE: Batman Federal Com – Well Proposals

Section 18: All, Section 19: All, T20S-R34E, All Target Zones Lea County, New Mexico

To Whom It May Concern:

Colgate Operating, LLC, as operator for Colgate Production, LLC ("Colgate"), hereby proposes the drilling and completion of the following twenty-four (24) wells, the Batman Federal Com wells from two well pads at the following approximate locations within Township 20 South, Range 34 East:

*Please note any reference to the "W2W2 of Sections 18 & 19" refers to Lots 1-4 of Section 18 and Lots 1-4 of Section 19 as these are irregular sections. Furthermore, all locations provided below are standard units no closer than 330' to any section or quarter-quarter line.

1. Batman Federal Com 111H - West Pad

SHL: 682' FNL & 1,585' FWL of Section 18 (or at a legal location within Unit C)

BHL: 10' FNL & 330' FWL of Section 19 FTP: 100' FNL & 330' FWL of Section 18 LTP: 100' FSL & 330' FWL of Section 19

TVD: Approximately 9,454' TMD: Approximately 19,739'

Proration Unit: W2W2 of Sections 18 & 19, T20S-R34E

Targeted Interval: 1st Bone Spring Total Cost: See attached AFE

2. Batman Federal Com 112H – West Pad

SHL: 682' FNL & 1,705' FWL of Section 18 (or at a legal location within Unit C)

BHL: 10' FNL & 1,658' FWL of Section 19 FTP: 100' FNL & 1,664' FWL of Section 18 LTP: 100' FSL & 1,658' FWL of Section 19

TVD: Approximately 9,454' TMD: Approximately 19,739'

Proration Unit: E2W2 of Sections 18 & 19, T20S-R34E

Targeted Interval: 1st Bone Spring Total Cost: See attached AFE

> 300 N. Marienfeld St., Suite 1000, Midland, Texas 79701 P: (432) 695-4222 | F: (432) 695-4063 www.ColgateEnergy.com

3. Batman Federal Com 113H – East Pad

SHL: 656' FNL & 1,405' FEL of Section 18 (or at a legal location within Unit B)

BHL: 10' FNL & 2,310' FEL of Section 19 FTP: 100' FNL & 2,310' FEL of Section 18 LTP: 100' FSL & 2,310' FEL of Section 19

TVD: Approximately 9,454' TMD: Approximately 19,739'

Proration Unit: W2E2 of Sections 18 & 19, T20S-R34E

Targeted Interval: 1st Bone Spring Total Cost: See attached AFE

4. Batman Federal Com 114H – East Pad

SHL: 656' FNL & 1,285' FEL of Section 18 (or at a legal location within Unit A)

BHL: 10' FNL & 990' FEL of Section 19 FTP: 100' FNL & 990' FEL of Section 18 LTP: 100' FSL & 990' FEL of Section 19

TVD: Approximately 9,454' TMD: Approximately 19,739'

Proration Unit: E2E2 of Sections 18 & 19, T20S-R34E

Targeted Interval: 1st Bone Spring Total Cost: See attached AFE

5. Batman Federal Com 121H – West Pad

SHL: 682' FNL & 1,615' FWL of Section 18 (or at a legal location within Unit C)

BHL: 10' FNL & 330' FWL of Section 19 FTP: 100' FNL & 330' FWL of Section 18 LTP: 100' FSL & 330' FWL of Section 19

TVD: Approximately 10,349' TMD: Approximately 20,634'

Proration Unit: W2W2 of Sections 18 & 19, T20S-R34E

Targeted Interval: 2nd Bone Spring Total Cost: See attached AFE

6. Batman Federal Com 122H – West Pad

SHL: 682' FNL & 1,645' FWL of Section 18 (or at a legal location within Unit C)

BHL: 10' FNL & 998' FWL of Section 19 FTP: 100' FNL & 1,004' FWL of Section 18 LTP: 100' FSL & 998' FWL of Section 19

TVD: Approximately 9,964' TMD: Approximately 20,249'

Proration Unit: W2W2 of Sections 18 & 19, T20S-R34E

Targeted Interval: 2nd Bone Spring Total Cost: See attached AFE

Continued next page.

7. Batman Federal Com 123H - West Pad

SHL: 682' FNL & 1,675' FWL of Section 18 (or at a legal location within Unit C)

BHL: 10' FNL & 1,658' FWL of Section 19 FTP: 100' FNL & 1,664' FWL of Section 18 LTP: 100' FSL & 1,658' FWL of Section 19

TVD: Approximately 10,349' TMD: Approximately 20,634'

Proration Unit: E2W2 of Sections 18 & 19, T20S-R34E

Targeted Interval: 2nd Bone Spring Total Cost: See attached AFE

8. Batman Federal Com 124H – West Pad

SHL: 682' FNL & 1,735' FWL of Section 18 (or at a legal location within Unit C)

BHL: 10' FNL & 2,327' FWL of Section 19 FTP: 100' FNL & 2,337' FWL of Section 18 LTP: 100' FSL & 2,326' FWL of Section 19

TVD: Approximately 9,964' TMD: Approximately 20,249'

Proration Unit: E2W2 of Sections 18 & 19, T20S-R34E

Targeted Interval: 2nd Bone Spring Total Cost: See attached AFE

9. Batman Federal Com 125H – East Pad

SHL: 656' FNL & 1,375' FEL of Section 18 (or at a legal location within Unit B)

BHL: 10' FNL & 2,310' FEL of Section 19 FTP: 100' FNL & 2,310' FEL of Section 18 LTP: 100' FSL & 2,310' FEL of Section 19

TVD: Approximately 10,349' TMD: Approximately 20,634'

Proration Unit: W2E2 of Sections 18 & 19, T20S-R34E

Targeted Interval: 2nd Bone Spring Total Cost: See attached AFE

10. Batman Federal Com 126H – East Pad

SHL: 656' FNL & 1,345' FEL of Section 18 (or at a legal location within Unit B)

BHL: 10' FNL & 1,650' FEL of Section 19 FTP: 100' FNL & 1,650' FEL of Section 18 LTP: 100' FSL & 1,650' FEL of Section 19

TVD: Approximately 9,964' TMD: Approximately 20,249'

Proration Unit: W2E2 of Sections 18 & 19, T20S-R34E

Targeted Interval: 2nd Bone Spring Total Cost: See attached AFE

Continued next page.

11. Batman Federal Com 127H - East Pad

SHL: 656' FNL & 1,315' FEL of Section 18 (or at a legal location within Unit A)

BHL: 10' FNL & 990' FEL of Section 19 FTP: 100' FNL & 990' FEL of Section 18 LTP: 100' FSL & 990' FEL of Section 19

TVD: Approximately 10,349' TMD: Approximately 20,634'

Proration Unit: E2E2 of Sections 18 & 19, T20S-R34E

Targeted Interval: 2nd Bone Spring Total Cost: See attached AFE

12. Batman Federal Com 128H – East Pad

SHL: 656' FNL & 1,285' FEL of Section 18 (or at a legal location within Unit A)

BHL: 10' FNL & 330' FEL of Section 19 FTP: 100' FNL & 330' FEL of Section 18 LTP: 100' FSL & 330' FEL of Section 19

TVD: Approximately 9,964' TMD: Approximately 20,249'

Proration Unit: E2E2 of Sections 18 & 19, T20S-R34E

Targeted Interval: 2nd Bone Spring Total Cost: See attached AFE

13. Batman Federal Com 171H – West Pad

SHL: 232' FNL & 1,585' FWL of Section 18 (or at a legal location within Unit C)

BHL: 10' FNL & 998' FWL of Section 19 FTP: 100' FNL & 1,004' FWL of Section 18 LTP: 100' FSL & 998' FWL of Section 19

TVD: Approximately 10,614' TMD: Approximately 20,899'

Proration Unit: W2W2 of Sections 18 & 19, T20S-R34E

Targeted Interval: Harkey Formation Total Cost: See attached AFE

14. Batman Federal Com 172H – West Pad

SHL: 232' FNL & 1,735' FWL of Section 18 (or at a legal location within Unit C)

BHL: 10' FNL & 2,327' FWL of Section 19 FTP: 100' FNL & 2,337' FWL of Section 18 LTP: 100' FSL & 2,336' FWL of Section 19

TVD: Approximately 10,614' TMD: Approximately 20,899'

Proration Unit: E2W2 of Sections 18 & 19, T20S-R34E

Targeted Interval: Harkey Formation Total Cost: See attached AFE

Continued next page.

15. Batman Federal Com 173H - East Pad

SHL: 206' FNL & 1,405' FEL of Section 18 (or at a legal location within Unit B)

BHL: 10' FNL & 1,650' FEL of Section 19 FTP: 100' FNL & 1,650' FEL of Section 18 LTP: 100' FSL & 1,650' FEL of Section 19

TVD: Approximately 10,644' TMD: Approximately 20,929'

Proration Unit: W2E2 of Sections 18 & 19, T20S-R34E

Targeted Interval: Harkey Formation Total Cost: See attached AFE

16. Batman Federal Com 174H – East Pad

SHL: 206' FNL & 1,285' FEL of Section 18 (or at a legal location within Unit A)

BHL: 10' FNL & 330' FEL of Section 19 FTP: 100' FNL & 330' FEL of Section 18 LTP: 100' FSL & 330' FEL of Section 19

TVD: Approximately 10,644' TMD: Approximately 20,929'

Proration Unit: E2E2 of Sections 18 & 19, T20S-R34E

Targeted Interval: Harkey Formation Total Cost: See attached AFE

17. Batman Federal Com 131H - West Pad

SHL: 232' FNL & 1,615' FWL of Section 18 (or at a legal location within Unit C)

BHL: 10' FNL & 330' FWL of Section 19 FTP: 100' FNL & 330' FWL of Section 18 LTP: 100' FSL & 330' FWL of Section 19

TVD: Approximately 10,944' TMD: Approximately 21,229'

Proration Unit: W2W2 of Sections 18 & 19, T20S-R34E

Targeted Interval: 3rd Bone Spring Total Cost: See attached AFE

18. Batman Federal Com 132H – West Pad

SHL: 232' FNL & 1,675' FWL of Section 18 (or at a legal location within Unit C)

BHL: 10' FNL & 1,658' FWL of Section 19 FTP: 100' FNL & 1,664' FWL of Section 18 LTP: 100' FSL & 1,658' FWL of Section 19

TVD: Approximately 10,944' TMD: Approximately 21,229'

Proration Unit: E2W2 of Sections 18 & 19, T20S-R34E

Targeted Interval: 3rd Bone Spring Total Cost: See attached AFE

Continued next page.

19. Batman Federal Com 133H - East Pad

SHL: 206' FNL & 1,375' FEL of Section 18 (or at a legal location within Unit B)

BHL: 10' FNL & 2,310' FEL of Section 19 FTP: 100' FNL & 2,310' FEL of Section 18 LTP: 100' FSL & 2,310' FEL of Section 19

TVD: Approximately 10,944' TMD: Approximately 21,229'

Proration Unit: W2E2 of Sections 18 & 19, T20S-R34E

Targeted Interval: 3rd Bone Spring Total Cost: See attached AFE

20. Batman Federal Com 134H – East Pad

SHL: 206' FNL & 1,315' FEL of Section 18 (or at a legal location within Unit A)

BHL: 10' FNL & 990' FEL of Section 19 FTP: 100' FNL & 990' FEL of Section 18 LTP: 100' FSL & 990' FEL of Section 19

TVD: Approximately 10,944' TMD: Approximately 21,229'

Proration Unit: E2E2 of Sections 18 & 19, T20S-R34E

Targeted Interval: 3rd Bone Spring Total Cost: See attached AFE

21. Batman Federal Com 201H - West Pad

SHL: 232' FNL & 1,645' FWL of Section 18 (or at a legal location within Unit C)

BHL: 10' FNL & 998' FWL of Section 19 FTP: 100' FNL & 1,004' FWL of Section 18 LTP: 100' FSL & 998' FWL of Section 19

TVD: Approximately 11,054' TMD: Approximately 21,339'

Proration Unit: W2W2 of Sections 18 & 19, T20S-R34E

Targeted Interval: Wolfcamp XY Total Cost: See attached AFE

22. Batman Federal Com 202H – West Pad

SHL: 232' FNL & 1,705' FWL of Section 18 (or at a legal location within Unit C)

BHL: 10' FNL & 2,327' FWL of Section 19 FTP: 100' FNL & 2,337' FWL of Section 18 LTP: 100' FSL & 2,326' FWL of Section 19

TVD: Approximately 11,054' TMD: Approximately 21,339'

Proration Unit: E2W2 of Sections 18 & 19, T20S-R34E

Targeted Interval: Wolfcamp XY Total Cost: See attached AFE

Continued next page.

23. Batman Federal Com 203H – East Pad

SHL: 206' FNL & 1,345' FEL of Section 18 (or at a legal location within Unit B)

BHL: 10' FNL & 1,650' FEL of Section 19 FTP: 100' FNL & 1,650' FEL of Section 18 LTP: 100' FSL & 1,650' FEL of Section 19

TVD: Approximately 11,054' TMD: Approximately 21,339'

Proration Unit: W2E2 of Sections 18 & 19, T20S-R34E

Targeted Interval: Wolfcamp XY Total Cost: See attached AFE

24. Batman Federal Com 204H – East Pad

SHL: 206' FNL & 1,255' FEL of Section 18 (or at a legal location within Unit A)

BHL: 10' FNL & 330' FEL of Section 19 FTP: 100' FNL & 330' FEL of Section 18 LTP: 100' FSL & 330' FEL of Section 19

TVD: Approximately 11,054' TMD: Approximately 21,339'

Proration Unit: E2E2 of Sections 18 & 19, T20S-R34E

Targeted Interval: Wolfcamp XY Total Cost: See attached AFE

The locations, TVDs, and targets are approximate and subject to change dependent on surface or subsurface issues encountered. These locations do fall within an approved potash drill island, so any surface changes remain subject to BLM approval. Colgate is proposing to drill these wells under the modified terms of the 1989 AAPL Operating Agreement and a form of said Operating Agreement is enclosed. The Operating Agreement has the following general provisions:

- -100%/300%/300% non-consent provisions
- \$8,000/\$800 drilling and producing rates
- Colgate Operating, LLC named as Operator

Please indicate your election to participate in the drilling and completion of the proposed wells in the space provided below. Please sign and return one copy of this letter, a signed copy of the proposed AFE, and your geologic well requirements.

In the interest of time, should we not reach an agreement within thirty (30) days of the date of your receipt of this letter, Colgate will apply to the New Mexico Oil Conservation Division for compulsory pooling of your interest into a spacing unit for the proposed well. If you do not wish to participate, Colgate would be

interested in acquiring your interest in the subject lands which is subject to further mutually agreeable negotiation.

Continued next page.

Thank you for your time and consideration, if you have any questions at all, please don't hesitate to contact me at 432.400.1037 or by email at tmacha@colgateenergy.com.

Respectfully,

Travis Macha

Senior Landman

Enclosures

Elections on page to follow.

Batman Federal Com Elections:

| Well Elections: (Please indicate your responses in the spaces below) | | | | | | | | |
|--|----------------------|---------------------------------|--|--|--|--|--|--|
| Well(s) | Elect to Participate | Elect to <u>NOT</u> Participate | | | | | | |
| Batman Federal Com 111H | | | | | | | | |
| Batman Federal Com 112H | | | | | | | | |
| Batman Federal Com 113H | | | | | | | | |
| Batman Federal Com 114H | | | | | | | | |
| Batman Federal Com 121H | | | | | | | | |
| Batman Federal Com 122H | | | | | | | | |
| Batman Federal Com 123H | | | | | | | | |
| Batman Federal Com 124H | | | | | | | | |
| Batman Federal Com 125H | | | | | | | | |
| Batman Federal Com 126H | | | | | | | | |
| Batman Federal Com 127H | | | | | | | | |
| Batman Federal Com 128H | | | | | | | | |
| Batman Federal Com 171H | | | | | | | | |
| Batman Federal Com 172H | | | | | | | | |
| Batman Federal Com 173H | | | | | | | | |
| Batman Federal Com 174H | | | | | | | | |
| Batman Federal Com 131H | | | | | | | | |
| Batman Federal Com 132H | | | | | | | | |
| Batman Federal Com 133H | | | | | | | | |
| Batman Federal Com 134H | | | | | | | | |

| Batman Federal Com 201H | |
|-------------------------|--|
| Batman Federal Com 202H | |
| Batman Federal Com 203H | |
| Batman Federal Com 204H | |

| Company Name (If Applicable): | |
|--|--|
| | |
| R_{V} . | |
| By: Printed Name: | |
| Date: | |
| | |
| | |
| | |
| | |
| Participate / Rejection Declaration | |
| Please return this page to Colgate by the date specified either participate in or reject this insurance program. I Colgate, then, to the extent that Colgate has an obligation | f you reject the insurance coverage arranged by |
| under any applicable agreements or otherwise, Colgate will assume that you maintain appropriate levels of insurance upon request. If you fail to make an election | will be relieved of such obligation, and Colgate surance and will provide a current Certificate of |
| will be deemed a participant in the program as detailed participation as such. | |
| • • • • | coverage arranged by Colgate Operating, LLC, |
| and understand that I will be charged for such p | participation. |
| ☐ I hereby elect to reject the insurance coverage a | arranged by Colgate Operating, LLC. |
| Agreed this day of, 20 |)22 by: |
| Company Name (If Applicable): | |

By: _____

| Batman Federal Com Well Proposal | |
|----------------------------------|--|
| Printed Name: | |
| Date: | |



April 6, 2022 Via Certified Mail

RE: Batman Federal Com – Well Proposal Supplement

Section 18: All, Section 19: All, T20S-R34E, All Target Zones Lea County, New Mexico

To Whom It May Concern:

Colgate Operating, LLC, as operator for Colgate Production, LLC ("Colgate"), previously proposed the drilling and completion of twenty-four (24) wells, the Batman Federal Com wells in T20S-R34E on April 4, 2022. An error on all 24 well descriptions has since been discovered. The Bottom Hole Locations of all wells has been incorrectly described as "10' FNL...of Section 19". The purpose of this letter is to correct the description to "10' FSL...of Section 19" as also clarified in the "Last Take Point" and "Proration unit" descriptions of the previous proposal.

Please utilize this supplemental letter in addition to the original Batman proposals dated April 4, 2022.

Thank you for your time and consideration, if you have any questions at all, please don't hesitate to contact me at 432.400.1037 or by email at tmacha@colgateenergy.com.

Respectfully,

Travis Macha

Senior Landman

Colgate Energy

300 N. Marienfeld St., Ste. 1000 Midland, TX 79701 Phone (432) 695-4222 • Fax (432) 695-4063

ESTIMATE OF COSTS AND AUTHORIZATION FOR EXPENDITURE

| DATE | | 200101110110111 | ORIZATION FOR EXPEN | | 0 |
|--|--|---------------------|---------------------------|----------------------------|--------------------------------|
| DATE: | 4/12/2022 Batman Fodoral Com 2021 | | | AFE NO.: | 0 |
| WELL NAME: | Batman Federal Com 2021 Section 18, T20S-R34E | 1 | | _ | VC-025 G-08 S203435D; WOLFCAMP |
| LOCATION: | | | | | 21,339' MD / 11,054' TVD |
| COUNTY/STATE: | Lea County, New Mexico | | | LATERAL LENGTH: | 10,150 |
| Colgate WI: | | | | DRILLING DAYS: | 26.8 |
| GEOLOGIC TARGET: | WCXY | | | COMPLETION DAYS: | 18.6 |
| REMARKS: | Drill a horizontal WCXY w AL install cost | vell and complete w | ith 44 stages. AFE includ | les drilling, completions, | flowback and Initial |
| KEMAKKS. | 71E Histair Cost | | | | |
| | | DRILLING | COMPLETION | PRODUCTION | TOTAL |
| INTANGIBLE | COSTS | COSTS | COSTS | COSTS | COSTS |
| T Land / Legal / Regulatory | s _ | 42,500 | \$ 12,000 | \$ | \$ 42,500 |
| 2 Location, Surveys & Damas 4 Freight / Transportation | ges | 209,509 34,270 | 13,000 31,500 | 10,000 | 232,509 |
| 5 Rental - Surface Equipmen | t - | 116,083 | 155,000 | 13,700 | 284,783 |
| 6 Rental - Downhole Equipm | nent | 150,338 | 43,032 | | 193,370 |
| 7 Rental - Living Quarters | _ | 42,336 | 39,200 | | 81,536 |
| 10 Directional Drilling, Surv 11 Drilling | eys | 379,471 702,498 | | | 379,471 702,498 |
| 12 Drill Bits | _ | 72,080 | | | 72,080 |
| 13 Fuel & Power | _ | 183,526 | 521,706 | | 705,232 |
| 14 Cementing & Float Equip | | 175,060 | | 27 (111) | 175,060 |
| 15 Completion Unit, Swab, C 16 Perforating, Wireline, Slice | | | 282,875 | 26,000 9,000 | 26,000 291,875 |
| 17 High Pressure Pump Truc | | - | 46,000 | 3,000 | 46,000 |
| 18 Completion Unit, Swab, C | | - | 105,400 | | 105,400 |
| 20 Mud Circulation System | _ | 96,811 | | | 96,811 |
| 21 Mud Logging 22 Logging / Formation Evalu | uation | 19,241 8,792 | 6,000 | | 19,241 14,792 |
| 22 Logging / Formation Evalu 23 Mud & Chemicals | | 325,854 | 383,462 | | 709,316 |
| 24 Water | _ | 31,270 | 524,376 | | 555,646 |
| 25 Stimulation | | - | 656,514 | | 656,514 |
| 26 Stimulation Flowback & I | - | 120 0/15 | 87,500 | | 87,500 |
| 28 Mud / Wastewater Dispos 30 Rig Supervision / Enginee | | 138,945 119,084 | 44,000 96,000 | 9,800 | 182,945 224,884 |
| 32 Drlg & Completion Overh | | 10,125 | - | 3,000 | 10,125 |
| 35 Labor | _ | 110,346 | 50,000 | 20,000 | 180,346 |
| 54 Proppant | _ | 77.77 | 988,882 | | 988,882 |
| 95 Insurance 97 Contingency | _ | 11,396 | 19,695 | 8,850 | 11,396 28,545 |
| 99 Plugging & Abandonmen | - | | 17,070 | 0,000 | - |
| 00 0 | TOTAL INTANGIBLES > | 2,979,534 | 4,094,143 | 97,350 | 7,171,026 |
| | | DRILLING | COMPLETION | PRODUCTION | TOTAL |
| TANGIBLE C | COSTS | COSTS | COSTS | COSTS | COSTS |
| 60 Surface Casing | 5 | 87,952 | \$ | \$ | \$ 87,952 |
| 61 Intermediate Casing | _ | 247,724 | | | 247,724 |
| 62 Drilling Liner | | - | | | - |
| 63 Production Casing | _ | 533,696 | | | 533,696 |
| 64 Production Liner 65 Tubing | - | | | 55,000 | 55,000 |
| 66 Wellhead | _ | 46,640 | | 59,100 | 105,740 |
| 67 Packers, Liner Hangers | - | 10,600 | - | 4,500 | 15,100 |
| 68 Tanks | _ | - | | | - |
| 69 Production Vessels 70 Flow Lines | _ | | | | |
| 71 Rod string | _ | | | | |
| 72 Artificial Lift Equipment | _ | - | | 88,000 | 88,000 |
| 73 Compressor | <u>-</u> | - | | | - |
| 74 Installation Costs | _ | - | | | - |
| 75 Surface Pumps 76 Downhole Pumps | _ | | | 5,000 | 5,000 |
| 77 Measurement & Meter Ins | stallation | - | | 7,500 | 7,500 |
| 78 Gas Conditioning/Dehyo | | _ | | | - |
| 79 Interconnecting Facility P | iping | | | | - |
| 80 Gathering / Bulk Lines | - | | | | - |
| 81 Valves, Dumps, Controlle 82 Tank / Facility Containme | | | | | |
| 83 Flare Stack | - | | | | |
| 84 Electrical / Grounding | - | | | 90,900 | 90,900 |
| 85 Communications / SCAD | A | | | | |
| 86 Instrumentation / Safety | TOTAL TANGIBLES > | 926,612 | 0 | 310,000 | 1,236,612 |
| | | | | | |
| | TOTAL COSTS > | 3,906,145 | 4,094,143 | 407,350 | 8,407,638 |
| | | | | | |
| EPARED BY Colgate Energ | gy: | | | | |
| Drilling Engineer | r: SS/RM/PS | | | | |
| Completions Engineer | | | | | |
| Production Engineer | | | | | |
| 1 Todaction Engineer | | | | | |
| gate Energy APPROVAL: | | | | | |
| gate Energy III I to VIIE. | | | | | |
| Co-CEC | o | Co-C | CEO | VP - Oper | rations_ |
| | WH | | JW | | CRM |
| VP - Land & Lega | | VP - Geoscies | | | |
| | BG | | SO | | |
| | | | | | |
| | | | | | |
| N OPERATING PARTNE | ER APPROMAT. | | | | |
| IN OTERATING PARTINE | A AI I NOVAL. | | | | |
| Company Name | 2: | | Working Interest (%): | ТТ | ax ID: |
| 0: 11 | | | Б. | | |
| Signed by | <i></i> | | Date: | | |
| Title | 2: | | Approval: | Yes | No (mark one) |
| | | | 11. | | <u> </u> |

proportionate share of actual costs incurred, including, legal, curative, regulatory, brokerage and well costs under the terms of the applicable joint operating agreement, regulatory order or other agreement covering this well. Participants shall be covered by and billed proportionately for Operator's well control and general liability insurance unless participant provides Operator a certificate evidencing its own insurance in an amount acceptable to the Operator by the date of spud.



Batman - Chronology of Communication/Events

Note: Due to long communication timeline and process with potash development, this communication timeline includes events prior to initial well proposals. Please see April 4,2022 forward for proposal.

December 22, 2021 - February 15, 2022 - Colgate purchases and closes on three working interest owners (J Cleo Thompson, Davis Land & Minerals, and Desert Rainbow) in Sections 18 and 19. (Most interest owners contacted in this time frame in attempt to purchase interest)

December 22, 2021 – Colgate notifies BLM it is set to close acquisition of Oxy acreage within Sections 18 & 19 with the intent of immediately filing for a Potash Development Area. Discussions of proper notification, drill island on siting, etc. were had at this time as well.

January 7, 2022 – Contacted Surface owner (Kenneth Smith, Inc.) in the NW/4 of Section 18 to begin SUA negotiations

January 12, 2022 – Drilling and Division Order Title Opinion Ordered

January 14, 2022 – Second legal opinion of specific title issue ordered from separate law firm to ensure accuracy and implement into already ordered DDOTO.

January 18, 2022 – Batman Surface Pads/SHLs Staked

January 18, 2022 – Contacted Intrepid giving them a heads up and detailed plan of development for Batman as this DOES lie in Potash and Intrepid had the right to protest. (This is prior to sending official Development Area Notices).

January 18, 2022 – Initial reach out to XTO to attempt to begin trade/acquisition discussions to obtain XTO interest in Batman Unit.

January 19, 2022 – Colgate employees (Travis Macha, Landman & Patrick Godwin, VP of Land) fly to Houston from Midland with initial trade proposal to Marathon in attempt to obtain Marathon in interest in Batman.

January 21, 2022 – Colgate closes acquisition of Oxy interest in Sections 18 and 19.

January 22, 2022 – Further correspondence with Marathon on potential trade. (Additional correspondence on 1/24/22, 1/26/22, 1/27/22, 2/2/22, 2/9/22, 2/10/22, 2/14/22

January 24, 2022 – Colgate provides JC Data (mailing service) with Development Area Notifications for mailing to all affected owners (Surface owners, Working Interest Owners, Grazing Lease Owners, Record Title Owners) within Sections 18 and 19 as well as the offset notification area as required by the BLM detailing Batman plan of development.

> 300 N. Marienfeld St., Suite 1000, Midland, Texas 79701 P: (432) 695-4222 | F: (432) 695-4063 www.ColgateEnergy.com



January 25, 2022 – Further correspondence with Intrepid

February 1, 2022 – BLM on site and surface clearance. (Cleared drill island and tank battery location as well as road/flowline paths)

February 3, 2022 – JC Data mails all Colgate Batman Development Area Notifications to all affected interest owners.

February 10, 2022 – Colgate in person meeting in Houston with Intrepid VP, Travis Mcbain obtaining final so-ahead sign off from Intrepid on Batman Development Area (notification of no-contest)

February 10, 2022 - Colgate dinner with Marathon, lightly discussing Batman potential deal

February 14, 2022 – Colgate updated trade proposal sent to Marathon. Addition correspondence on 2/22/22, 3/11/22, 3/16/22, 3/21/22, 3/24/22, 3/27/22, 3/28/22, 4/14/22, 5/5/22 – further detailed below

February 14, 2022 – Colgate discussion with XTO on Batman DA and plan to develop. Provided Colgate information for potential deal. Additional correspondence on: 2/15/22, 2/16/22, 2/17/22, 2/18/22, 2/22/22, 2/25/22, 3/3/22, 3/7/22, 3/8/22, 3/10/22, 3/22/22, 3/23/22, 3/29/22, 4/13/22 – further detailed below

February 14, 2022 – Colgate discussion with Jack Fletcher's nephew

February 14, 2022 – Colgate update to the BLM on discussions with owners within Batman DA. Additional correspondence with BLM on 2/28/22, 3/14/22

February 14, 2022 – Colgate discussion with BXP on potential title issues with BXP interest or lack thereof in Sections 18 & 19. Further correspondence with BXP on 2/16/22, 2/18/22, 2/22/22, 3/4/22

February 15, 2022 – Cash offer to purchase XTO interest sent

February 16, 2022 - Additional correspondence and increased cash offer to XTO on interest in Batman

February 23, 2022 – Initial cash offer sent to Fasken Land & Minerals. Additional correspondence with Fasken on 2/23/22, 3/16/22, 3/24/22, 3/30/22

March 11, 2022 – Cash offer to Marathon on interest in Batman as trade discussions had not been progressing.

March 21, 2022 – Menu of trade offers sent to Marathon

March 23, 2022 – Virtual meeting between XTO and Colgate technical teams to discuss Batman development and increased cash offer to XTO

March 24, 2022 – Call with Marathon – they cut off trade discussions in Batman as their exploration team already had acreage in a trade with a third-party.

March 27, 2022 – New trade offer sent to Marathon. Did not go anywhere 300 N. Marienfeld St., Suite 1000, Midland, Texas 79701 P: (432) 695-4222 | F: (432) 695-4063 www.ColgateEnergy.com



March 30, 2022 – BLM notifies Colgate of Batman Approved Development Area

April 5, 2022 – Colgate Employees (Travis Macha, Landman / Patrick Godwin, VP of Land, and David DiGian, Geologist) fly to Houston to meet with Marathon & XTO to continue potential deal discussions around Batman.

April 4, 2022 – Colgate proposes all 24 Batman wells (proposal included the JOA form)

April 6, 2022 – Colgate sends out clarification of Bottom Hole Location

April 11, 2022 – Colgate communication with Merlyn Westbrook (beneficiary of the Estate of Ronnie Westbrook) explaining development and process. Westbrook needs to file probate in State of New Mexico. Further correspondence on 4/19/22 and 5/24/22

April 11, 2022 – Conversation with Mizel Resources & Yosemite Creek Oil & Gas (represented by Cventures, Inc.)

April 14, 2022 – Correspondence with Tierra Media Resources, LP on their interest in Batman

April 14, 2022 – Correspondence with Pogo Resources on their interest in Batman

April 18, 2022 – Correspondence with Southwest Royalties on their interest in Batman

April 18, 2022 – Correspondence with Cventures as representatives for Mizel Resources & Yosemite Creek Oil & Gas

April 19, 2022 – Correspondence with Grey Wolf on their interest in Batman

April 28, 2022 - Correspondence with Southwest Royalties on Batman Development

May 2, 2022 – Mailed all Overriding Royalty Interest Owners ratifications of the Batman units/communitization agreements

May 5, 2022 – Clarification from Marathon sent to Colgate on their intent to work a trade but won't involve their interest in Batman

May 6, 2022 – Further correspondence with Pogo Resources on their interest in Batman

May 6, 2022 – Colgate communication to XTO notifying them since trade discussions nor the cash offers have gained traction with XTO, our intent is to move forward without a deal, emphasizing their option to participate in the Batman development

May 9, 2022 – Further correspondence with Tierra Media on the process of Batman proposals

May 9, 2022 – Signatures received from Grey Wolf. More signatures received 5/16/22.

300 N. Marienfeld St., Suite 1000, Midland, Texas 79701 P: (432) 695-4222 | F: (432) 695-4063 www.ColgateEnergy.com



May 10, 2022 – In person meeting with Cventures as representatives for Mizel Resources & Yosemite Creek Oil & Gas on Batman Development

May 10, 2022 - Mailed all Working Interest and Record Title owners the Communitization Agreement forms

May 12, 2022 – Final conversation between XTO and Colgate as it relates to a potential deal - discussion of participation in Batman option moving forward. More light discussions on this topic on 5/13/22

May 13, 2022 – Further correspondence with Tierra media on their interest in Batman

May 16, 2022 – Correspondence with Marathon on Batman

May 17, 2022 – Correspondence with Fasken on JOA provision requests. More correspondence on this on 5/19/22, 5/23/22 and 5/24/22.

May 19, 2022 – Correspondence with XTO with Colgate's acceptance to allow for special provisions for XTO within potential pooling orders. (More participation friendly provisions). Further correspondence on these requests on 5/20/22 and 5/23/22. (All indicating Colgate's acceptance to XTO requests)

May 20, 2022 - Correspondence with Penroc on their Communitization Agreement signatures

May 24, 2022 – Correspondence with Fasken indicating Fasken has routed JOA for signature.

May 26, 2022 - Received Fasken Signatures for Coms/JOA

STATE OF NEW MEXICO DEPARTMENT OF ENERGY, MINERALS AND NATURAL RESOURCES OIL CONSERVATION DIVISION

APPLICATION OF COLGATE OPERATING, LLC FOR COMPULSORY POOLING, LEA COUNTY, NEW MEXICO.

CASE NO. 22789

SELF-AFFIRMED STATEMENT OF JOHN MARTIN ANTHONY

- 1. I am a geologist at Colgate Operating, LLC ("Colgate") and am over 18 years of age. I have personal knowledge of the matters addressed herein and am competent to provide this Self-Affirmed Statement. I have not previously testified before the New Mexico Oil Conservation Division ("Division").
- 2. I have a Master of Science in Geology and 7 years of experience in the petroleum industry. My experience has focused on asset development across the Delaware and Midland Basins. A copy of my resume is attached as **Exhibit B-1**.
 - 3. I am familiar with the geological matters that pertain to the above-referenced case.
- 4. **Exhibit B-2** is a regional locator map that identifies the Batman project area, in proximity to the Capitan Reef within the Delaware Basin, for the Wolfcamp horizontal spacing units that are the subject of these applications.
- 5. **Exhibit B-3** is a cross section location map for the proposed horizontal spacing unit ("Unit") within the Wolfcamp formation. The approximate wellbore path for the proposed Batman Fed Com 202H well ("Well") is represented by dashed lines. Existing producing wells in the targeted interval are represented by solid lines. This map identifies the cross-section running from A-A' with the cross-section well names and a black line in proximity to the proposed wells.

- 6. **Exhibit B-4** is a Wolfcamp Structure map on the base of the Wolfcamp formation in TVD subsea with a contour interval of 50 ft. The map identifies the approximate wellbore path for the Batman Fed Com 202H proposed Well with a purple dashed line. It also identifies the location of the cross-section running from A-A' in proximity to the proposed well. The data points are indicated by red triangles. The map demonstrates the formation is gently dipping to the south in this area. I do not observe any faulting, pinch-outs, or geologic impediments to developing the targeted intervals with horizontal wells.
- 7. **Exhibit B-5** identifies three wells penetrating the targeted interval I used to construct a structural cross-section from A to A'. I used these well logs because they penetrate the targeted interval, are of good quality, and are representative of the geology in the area. It contains gamma ray, resistivity, and porosity logs. The structural cross section from north to south shows the regional dip to the south for the Wolfcamp Well. The target zone for the proposed Well is the Wolfcamp formation, which is consistent across the units. The approximate well-path for the proposed well is indicated by dashed lines to be drilled from north to south across the units.
- 8. **Exhibit B-6** is a stratigraphic cross-section from A to A' using the representative wells identified on Exhibit B-5. The cross section is oriented from north to south and is hung on the top of the Wolfcamp formation. The proposed landing zone for the Well is labeled on the exhibit. The approximate well-path for the proposed well is indicated by dashed lines to be drilled from north to south across the units. This cross-section demonstrates the target interval is continuous across the Unit.
- 9. **Exhibit B-7** is a gun barrel diagram that shows the Batman Fed Com 202H well in the Wolfcamp formation.

- 10. In my opinion, a standup orientation for the Well is appropriate to properly develop the subject acreage because of consistent rock properties throughout the Unit and is the preferred fracture orientation in this portion of the trend.
- 11. Based on my geologic study of the area, the targeted interval underlying the Unit is suitable for development by horizontal wells and the tracts comprising the Unit will contribute more or less equally to the production of the Wells.
- 12. In my opinion, the granting of Colgate's application will serve the interests of conservation, the protection of correlative rights, and the prevention of waste.
- 13. The exhibits attached hereto were either prepared by me or under my supervision or were compiled from company business records.
- 14. I understand this Self-Affirmed Statement will be used as written testimony in this case. I affirm my testimony in paragraphs 1 through 13 above is true and correct and is made under penalty of perjury under the laws of the State of New Mexico. My testimony is made as of the date identified next to my signature below.

John Martin Anthony

<u>\$/2\$/</u>ZZ Date

John Martin Anthony

5707 Devlin Place Midland, Texas, 79707 318.402.5246 janthony@colgateenergy.com

Education

Louisiana State University, B.S. Geology

Baton Rouge, Louisiana Graduated May 2013

Texas Christian University, M.S. Geology

Fort Worth, Texas Graduated May 2015

Employment History

Colgate Energy - Senior Geologist

Midland, Texas March 2021 - Present

Currently working as Senior Geologist and assisting in Delaware Basin Asset Development and technical underwriting in A&D efforts.

 Primary geologist for Delaware Basin assets in Eastern Reeves, Winkler, and Eddy County. Roles include resource management and drill schedule management with engineering and land counterparts to develop acreage position effectively and efficiently.

Concho Resources/ConocoPhillips - Senior Geologist

Midland, Texas June 2015 – March 2021

Business Development

Worked as Senior Geologist on the Business Development Team providing technical support for the underwriting process for active trade and A&D opportunities.

- Led or Participated in the underwriting process of 10 successfully executed acreage trades with over 8,000 nma being traded-in/out and FMV of ~\$120MM.
- Consistently working portfolio optimization by leveraging in house and subscribed analytical tools to identify divestiture and acquisition candidates.
- Part of 6-man technical team that created in-house acreage assessment tool utilized to evaluate select operators remaining inventory, benchmark well performance vs peers, and identify operators with the best inventory relative to market valuation.

Midland Basin Asset Team

Worked as asset geologist on a highly active asset team that produces ~105M bo/d (gross).

- Planned and oversaw execution of 78 horizontal wells and 3 vertical wells in Upton, Midland, Martin, Andrews, and Glasscock County.
- Competitor analysis with RE counterpart analyzing lateral placement, lateral spacing, completion design, and production utilizing in-house and public data.
- Participated in resource/deal underwriting for several acreage acquisitions, swaps, and divestitures in Northern Midland Basin.
- Served as primary geologist for Mabee Ranch and Ratliff Ranch (~100k acres) in Martin, Andrews, and Ector County. Roles include resource management and drill schedule management with land, drilling, and facility counterparts to develop acreage position effectively and efficiently.

Special Projects

- Basin Operator Acreage Tiering Tool: Robust regional acreage assessment tool used to aide in BD decision making and deal underwriting in the Permian Basin. Built via an iterative process between BD technical team, the tool warehouses 101 unique type curve areas that were identified using subsurface data, verified with well performance indicators, and further refined with area specific capex/opex assumptions.
- Middle Spraberry De-Risking: Well data integration and competitor analysis used to create net
 pay and production maps to de-risk the Middle Spraberry formation across Upton and Midland
 County. Resulted in horizontal test with strong IP and conversion of over 110 contingent
 resource locations to probable and possible resource locations.
- *Mabee 13 Well Project*: Part of the team that planned, at the time, the largest multi-well spacing test in company history and first deployment of fiber in a Concho Horizontal well. Peak production of 11M bo/d.
- Mabee Ranch Modeling Group: Working with Subsurface & Technology Team to integrate 3-D seismic, well data, fiber data, pressure data, and production data with the goal of a full field Geocellular earth model and reservoir model. Utilized seismically trended facies model to plan and drill two 2.5 Mile Laterals which resulted in, at the time, a bit run record for Concho Resources and longest bit run in Andrews County history.
- North Midland Basin Earth Model: Integrating core, petrophysical, and seismic data, constructed a Petrel Earth Model covering North Midland Basin that encompasses formations within the Spraberry trend. Model is being used as a primary input into multivariate statistic workflows in an effort predict production and refine type curve boundaries.

Professional Software Skills & Relevant Training

- Proficient in Geographix, Petrel, Spotfire, OFM, Trinity, Q-Engineering, ArcGIS Unconventional Resource Assessment and Valuation
- Evaluation Methods for Shale Reservoirs
- Reservoir Characterization and Geostatistical Modeling in Field Development
- Carbonate Reservoir Architecture and Applied Carbonate Stratigraphy
- Modern Petrophysical Well Log Interpretation
- Introduction to Seismic Interpretation

- Fracture Architecture, Sedimentology, and Diagenesis of Organic-Rich Mudstones of Ancient Upwelling Zones with Application to Naturally Fracture Reservoirs (Field)
- Practical Subsurface Mapping

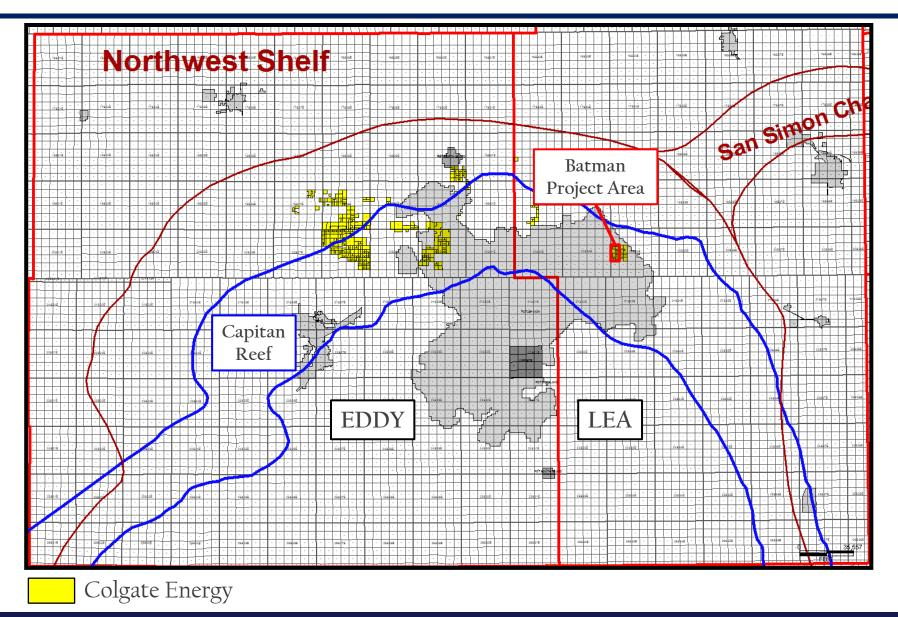
References

Available upon request

Colgate Operating, LLC Case No. 22789 Exhibit B-2

Exhibit B-2

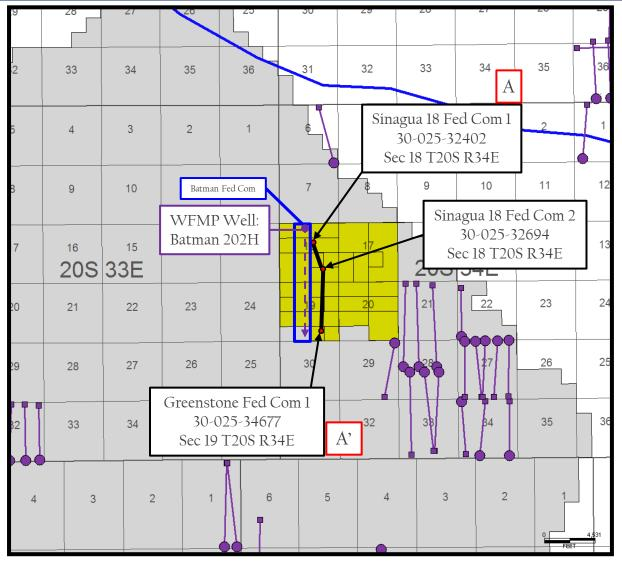




Colgate Operating, LLC Case No. 22789 Exhibit B-3

Exhibit B-3





Proposed Wells



Producing Wells

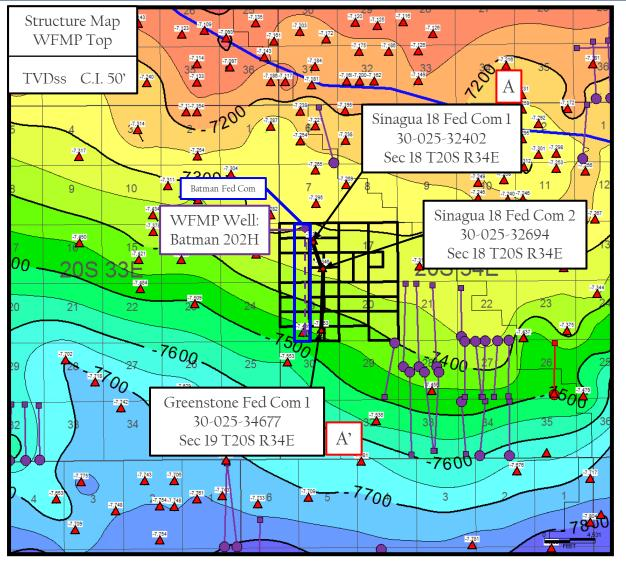


Colgate Energy

Colgate Operating, LLC Case No. 22789 Exhibit B-4

Exhibit B-4





Control Point
TVDss



Proposed Wells



Producing Wells



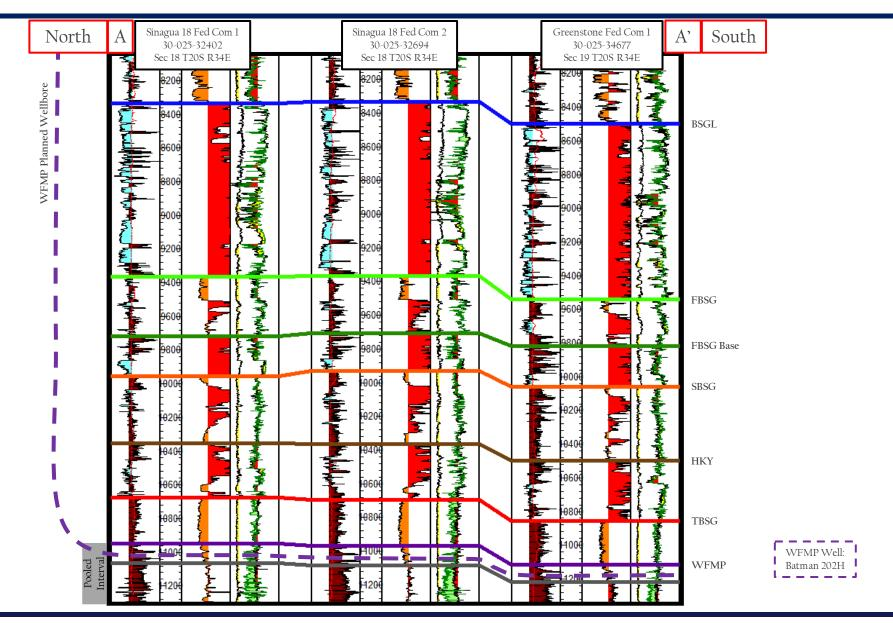
Colgate Energy

Structural: Crossusection A-A' Batman Fed Com 202H

Colgate Operating, LLC Case No. 22789 Exhibit B-5

Exhibit B-5



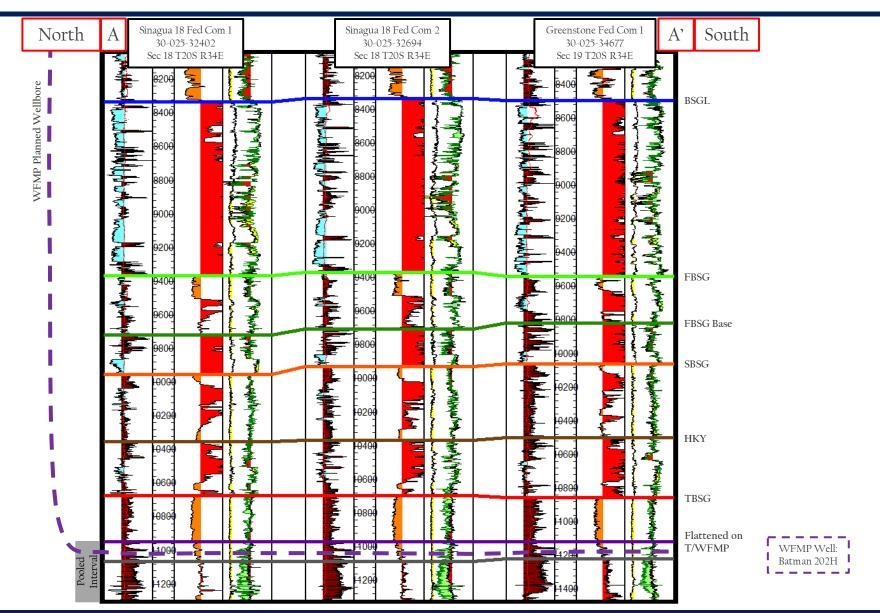


Strateigraphit/Ctuss:3Section A-A' Batman Fed Com 202H

Colgate Operating, LLC Case No. 22789 Exhibit B-6





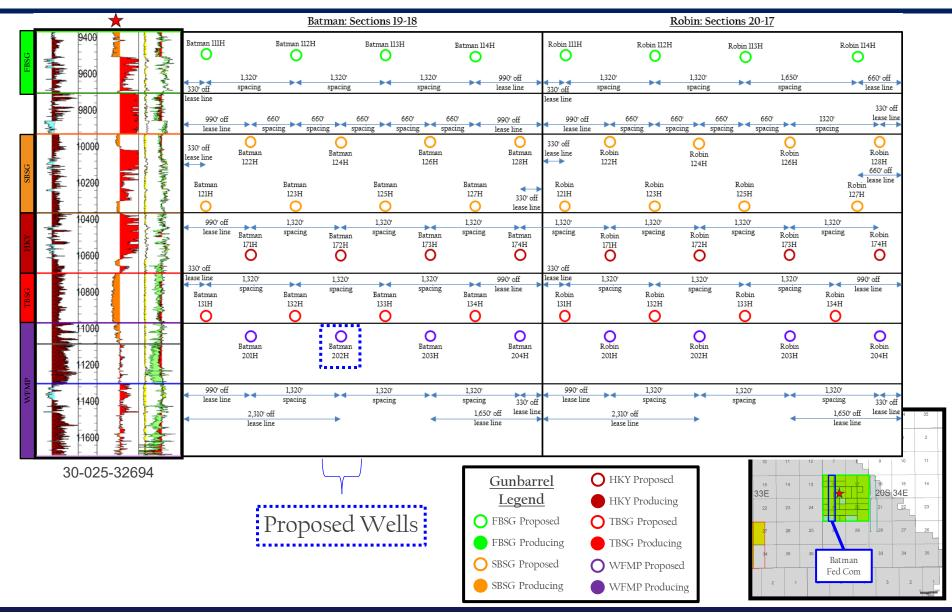


Gerri Barrer 1984 et opitient Plan Batman Fed Com 202H

Colgate Operating, LLC Case No. 22789 Exhibit B-7







APPLICATIONS OF COLGATE OPERATING, LLC FOR COMPULSORY POOLING, LEA COUNTY, NEW MEXICO.

CASE NO. 22789

SELF-AFFIRMED STATEMENT OF DANA S. HARDY

- I am attorney in fact and authorized representative of Colgate Operating LLC, the Applicant herein.
- 2. I am familiar with the Notice Letter attached as **Exhibit C-1** and caused the Notice Letter to be sent to the parties set out in the chart attached as **Exhibit C-2**.
- 3. The above-referenced Application was provided, along with the Notice Letters, to the recipients listed in Exhibit C-2.
- 4. Exhibit C-2 also provides the date each Notice Letter was sent and the date each return was received.
- 5. Copies of the certified mail green cards and white slips are also attached to Exhibit C-2 as supporting documentation for proof of mailing and the information provided on Exhibit C-2.
- 6. On May 13, 2022, I caused a notice to be published to all interested parties in the Hobbs News-Sun. An Affidavit of Publication from the Legal Clerk of the Hobbs New-Sun, along with a copy of the notice publication, is attached as **Exhibit C-3**.

> Colgate Operating, LLC Case No. 22789 Exhibit C



HINKLE SHANOR LLP

ATTORNEYS AT LAW
PO BOX 2068
SANTA FE, NEW MEXICO 87504
505-982-4554 (FAX) 505-982-8623

WRITER:

Dana S. Hardy, Partner dhardy@hinklelawfirm.com

May 4, 2022

<u>VIA CERTIFIED MAIL</u> RETURN RECEIPT REQUESTED

TO ALL PARTIES ENTITLED TO NOTICE

Re: Case Nos. 22788, 22789, 22790, 22791, 22792, 22793, 22794, 22795 - Applications of Colgate Operating, LLC for Compulsory Pooling, Lea County, New Mexico.

To whom it may concern:

This letter is to advise you that the enclosed application was filed with the New Mexico Oil Conservation Division. The hearing will be conducted on **June 2**, **2022** beginning at 8:15 a.m.

During the COVID-19 Public Health Emergency, state buildings are closed to the public and hearings will be conducted remotely. To participate in the electronic hearing, see the instructions posted on the OCD Hearings website: https://www.emnrd.nm.gov/ocd/hearing-info/. You are not required to attend this hearing, but as an owner of an interest that may be affected by this application, you may appear and present testimony. Failure to appear at that time and become a party of record will preclude you from challenging the matter at a later date.

Pursuant to Division Rule 19.15.4.13.B, a party who intends to present evidence at the hearing shall file a pre-hearing statement and serve copies on other parties, or the attorneys of parties who are represented by counsel, at least four business days in advance of a scheduled hearing, but in no event later than 5:00 p.m. mountain time, on the Thursday preceding the scheduled hearing date. The statement must be filed at the Division's Santa Fe office or submitted through the OCD E-Permitting system (https://www.apps.emnrd.state.nm.us/ocd/ocdpermitting/) and should include: the names of the parties and their attorneys, a concise statement of the case, the names of all witnesses the party will call to testify at the hearing, the approximate time the party will need to present its case, and identification of any procedural matters that are to be resolved prior to the hearing.

Please do not hesitate to contact Travis Macha at (432) 400-1037 if you have any questions about this matter.

Sincerely,

/s/ Dana S. Hardy

Dana S. Hardy

Colgate Operating, LLC Case No. 22789 Exhibit C-1

Enclosure

PO BOX 10
ROSWELL, NEW MEXICO 88202
575-622-6510
(FAX) 575-623-9332
Released to Imaging: 5/31/2022 12:25:49 PM

PO BOX 2068 SANTA FE, NEW MEXICO 87504 505-982-4554 (FAX) 505-982-8623 7601 JEFFERSON ST NE • SUITE 180 ALBUQUERQUE, NEW MEXICO 87109 505-858-8320 (FAX) 505-858-8321

APPLICATION OF COLGATE OPERATING, LLC FOR COMPULSORY POOLING, LEA COUNTY, NEW MEXICO

CASE NOS. 22788—22795

| PARTY | NOTICE LETTER SENT | RETURN RECEIVED |
|------------------------------------|--------------------|---------------------------|
| Selma E. Andrews Perpetual | 5/4/22 | 05/16/22 Return to sender |
| Charitable Trust C/O Bank of | | |
| America, Trustee | | |
| P.O. Box 80308 | | |
| Dallas, TX 75259 | | |
| Apollo Permian, LLC | 5/4/22 | 05/13/22 |
| P.O. Box 14779 | | |
| Oklahoma City, OK 73113 | | |
| Linda Armstrong | 5/4/22 | Per USPS Tracking – In- |
| P.O. Box 1112 | | Transit |
| Hobbs, NM 88241 | | |
| Linda Armstrong | 5/4/22 | Per USPS Tracking – In- |
| 1707 N. Canal St. | | Transit |
| Carlsbad, NM 88220 | | |
| Peggy Barrett C/O Bank of | 5/4/22 | 05/16/22 Return to sender |
| America, Trustee | | |
| P.O. Box 80308 | | |
| Dallas, TX 75259 | | |
| Jones Louis Blevins Family Trust | 5/4/22 | 05/16/22 Return to sender |
| C/O Bank of America | | |
| P.O. Box 80308 | | |
| Dallas TX, 75253 | | |
| Estate of Boyle, R.E., Patricia | 5/4/22 | 05/12/22 |
| Boyle Young | | |
| P.O. Box 1037 | | |
| Okmulgee, OK 74447 | | |
| Braille Institute of America, Inc. | 5/4/22 | 05/16/22 Return to sender |
| C/O Bank of America | | |
| P.O. Box 80308 | | |
| Dallas TX, 75259 | | |
| BXP Partners V, LP | 5/4/22 | Per USPS Tracking – |
| 11757 Katy Freeway, Suite 475 | | Delivered to Agent for |
| Houston, TX 77079 | | Final Delivery |
| Estate of Lois Clarke | | , |
| Unlocatable | | |
| 2 | | |
| Crump Family Trust C/O Bank of | 5/4/22 | Per USPS Tracking – In- |
| America | | Transit |
| P.O. Box 80308 | | |

Colgate Operating, LLC Case No. 22789 Exhibit C-2

APPLICATION OF COLGATE OPERATING, LLC FOR COMPULSORY POOLING, LEA COUNTY, NEW MEXICO

| 5/4/22 | Per USPS Tracking – In- Transit |
|--------|--|
| 5/4/22 | Per USPS Tracking – In- Transit |
| 5/4/22 | Per USPS Tracking – In- Transit |
| 5/4/22 | Per USPS Tracking – In- Transit |
| 5/4/22 | 05/11/22 |
| 5/4/22 | 05/11/22 |
| 5/4/22 | 05/20/22 |
| 5/4/22 | 05/12/22 |
| 5/4/22 | 05/11/22 |
| | 5/4/22 5/4/22 5/4/22 5/4/22 5/4/22 |

APPLICATION OF COLGATE OPERATING, LLC FOR COMPULSORY POOLING, LEA COUNTY, NEW MEXICO

| 5/4/22 | 05/11/22 |
|--------|--------------------------------------|
| | |
| | |
| 5/4/22 | Per USPS Tracking – |
| | Delivery Attempt Notice |
| | Left |
| 5/4/22 | Per USPS Tracking – In- |
| | Transit |
| | |
| | |
| 5/4/22 | 05/18/22 Return to sender |
| | |
| | |
| | |
| 5/4/22 | 05/16/22 Return to sender |
| | |
| | |
| | |
| 5/4/22 | Per USPS Tracking – In- |
| | Transit |
| | |
| | |
| 5/4/22 | 05/17/22 |
| | |
| | |
| 5/4/22 | 05/17/22 |
| | |
| | |
| | |
| | |
| | |
| 5/4/22 | 05/19/22 Return to sender. |
| | Unable to forward. |
| | |
| | |
| 5/4/22 | Per USPS Tracking – In- |
| | Transit |
| | |
| 5/4/22 | Per USPS Tracking – |
| | 1 |
| | 5/4/22 5/4/22 5/4/22 5/4/22 |

APPLICATION OF COLGATE OPERATING, LLC FOR COMPULSORY POOLING, LEA COUNTY, NEW MEXICO

| Denver, CO 80202 | | |
|---|--------|----------------------------|
| Lazy J Bar Cane LLC | 5/4/22 | 05/11/22 |
| P.O. Box 3660 | | |
| Roswell, NM 88202 | | |
| Richard B. Lynn 2001 Trust C/O | 5/4/22 | 05/16/22 Return to sender |
| Bank of America | | |
| P.O. Box 80308 | | |
| Dallas, TX 75255 | | |
| Richard B. Lynn 2009 Trust C/O | 5/4/22 | 05/18/22 Return to sender |
| Bank of America | | |
| P.O. Box 80308 | | |
| Dallas, TX 75256 | | |
| William M. Lynn 2001 Trust C/O | 5/4/22 | 05/16/22 Return to sender |
| Bank of America | | |
| P.O. Box 80308 | | |
| Dallas, TX 75258 | | |
| | | |
| William M. Lynn 2009 Trust C/O | 5/4/22 | 05/16/22 Return to sender |
| Bank of America | | |
| P.O. Box 80308 | | |
| Dallas, TX 75259 | | |
| | | |
| Marathon Oil Permian, LLC | 5/4/22 | 05/12/22 |
| 990 Town and Country Boulevard | | |
| Houston, TX 77024 | | |
| | | |
| Marshall & Winston, Inc. | 5/4/22 | 05/13/22 |
| 6 Desta Dr., Suite 3100 | | |
| Midland, TX 79705 | | |
| 16.15 | 7/1/00 | 07/10/20 |
| Mizel Resources, A Trust | 5/4/22 | 05/12/22 |
| 4350 South Monaco Street, 5 th | | |
| Floor | | |
| Denver, CO 80237 | | |
| Attn: Carrie De Lima | | |
| MJK Partners, Ltd | 5/4/22 | 05/24/22 Return to sender. |
| 100 North Marienfeld, Suite 906 | | |
| Midland, TX 79701 | | |
| | | |
| | | |

APPLICATION OF COLGATE OPERATING, LLC FOR COMPULSORY POOLING, LEA COUNTY, NEW MEXICO

| Larry Nermyr | 5/4/22 | Per USPS Tracking – In |
|---------------------------------|--------|---------------------------|
| 900 33 Avenue SW, Apartment 15 | | Transit |
| Minot, ND 58701 | | |
| Nogal Ranch, LTD. | 5/4/22 | 05/11/22 |
| 4912 N. Midkiff Rd. | | |
| Midland, TX 79705 | | |
| Oxy USA WTP, LP | 5/4/22 | 05/25/22 |
| 5 Greenway Plaza | | |
| Houston, TX 77046 | | |
| Penroc Oil Corp. | 5/4/22 | 05/11/22 |
| 1515 W Calle Sur St. | | |
| Hobbs, NM 88240 | | |
| Pogo Resources, LLC | 5/4/22 | 05/13/22 |
| 4809 Cole Ave., Suite 106 | | |
| Dallas, TX 75205 | | |
| Pogo Resources, LLC | 5/4/22 | 05/13/22 |
| 4809 Cole Ave., Suite 108 | | |
| Dallas, TX 75205 | | |
| | | |
| R G Barton Jr. Trust | 5/4/22 | 05/11/22 |
| 1919 North Turner St. | | |
| Hobbs, NM 88240 | | |
| | | |
| Estate of Charles A. & Diane J. | | |
| Roberts | | |
| Unlocatable | | |
| | | |
| Sabine Royalty Trust by Simmons | 5/4/22 | 05/18/22 Return to sender |
| Bank | | |
| P.O. Box 962020 | | |
| Fort Worth, TX 76162-2020 | | |
| | | |
| Southwest Royalties, Inc. | 5/4/22 | 05/12/22 |
| P.O. Box 53570 | | |
| Midland, TX 79710 | | |
| Stanley, E.R. | | |
| Unlocatable | | |
| | | |


APPLICATION OF COLGATE OPERATING, LLC FOR COMPULSORY POOLING, LEA COUNTY, NEW MEXICO

| Ruth Sutton | 5/4/22 | Per USPS Tracking – In- |
|---------------------------------|--------|---------------------------|
| 305 E. Avenue, Apt. B | | Transit |
| Copperas Cove, TX 76522 | | |
| Tierra Media Resources, LP | 5/4/22 | 5/10/2022 |
| P.O. Box 9758 | | |
| Midland, TX 79708 | | |
| Estate of Walker, R.O. | | |
| Unlocatable | | |
| Estate of Wallace, D.M. | | |
| Unlocatable | | |
| Estate of Ronnie H. Westbrook | 5/4/22 | 5/10/2022 |
| 4812, 120 th Street | | |
| Lubbock, TX 79424 | | |
| Wheat Company Trust, Gilbert C. | 5/4/22 | Per USPS Tracking – In- |
| Wheat Jr., Susan W. Cony and | | Transit |
| Margery W. Hyuck | | |
| 1425 W Pioneer Dr., Suite 146 | | |
| Irving, TX 75061 | | |
| WPX Permian LLC | 5/4/22 | 05/13/22 |
| 333 W Sheridan Ave. | | |
| Oklahoma City, OK 73102 | | |
| XTO Holdings, LLC | 5/4/22 | 05/17/22 |
| 22777 Springwoods Village | | |
| Pkwy. | | |
| Houston, TX 77389 | | |
| Attn: Permian Land Department | | |
| Yalch Operating, LLC | 5/4/22 | 05/24/22 Return to sender |
| P.O. Box 3171 | | |
| Midland, TX 79702 | | |
| Yosemite Creek Oil & Gas, LLC | 5/4/22 | 05/17/22 |
| 4350 South Monaco Street, 5th | | |
| Floor | | |
| Denver, CO 80237 | | |









FOR BETTER ADDRESS

RECEIVED


MAY 1 6 2022


Hinkle Shanor LLP Santa Fe NM 87504



7021 0950 0002 0366 1174







RECEIVED

MAY 16 2022

Himite Shanor LLF Santa Fe MM 87504

CERTIFIED MAIL®

RETURN TO SENDER NO SUCH NUMBER NO SUCH NUMBER

ZZ/01/5000 .


LET DE I

MIXIE



0366 7797





RECEIVED


MAY 16 2022

Hinkle Shanor LLP Santa Fe NM 87504









RECEIVED

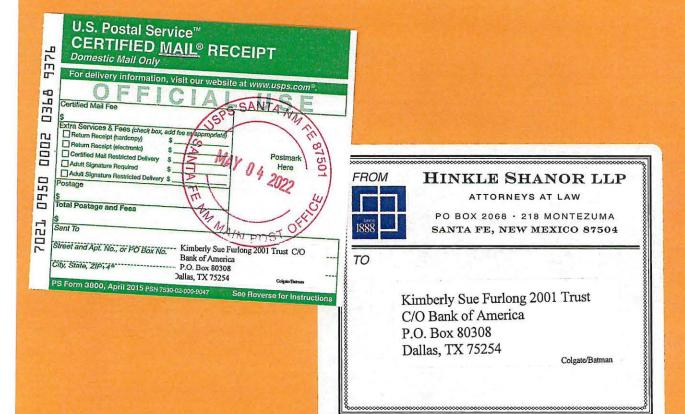
MAY 16 2022

Hinke Shar or LLF Santa Fe NW 67502



7021 0950 0002 0368 9376





RECEIVED

MAY 1 8 2022

Hinkle Shanor LLP Santa Fe NM 87504 NIXIE

731 DE 1

0005/11/22

RETURN TO SENDER
NOT DELIVERABLE AS ADDRESSED
UNABLE TO FORWARD

BC: 87504206868 2266N131183-01329

ելիլիկելիի արդիկիլիկիկելի ոլիկի վուլելիի,

5/19



05/12/2022

RECEIVED

N: 13 J22

Hinkle Thanny LLP Santa Fe Alv. 67504









WA

RECEIVED

MAY 1 9 2022

Hinkle Shanor LLP Santa Fe NM 87504 NIXIE 773 FE 1 .0005/12/22

RETURN TO SENDER
NOT DELIVERABLE AS ADDRESSED
UNABLE TO FORWARD





US POSTAGE MPITHEY SOME CALL THE PROPERTY SOM

| 00 | U.S. Postal Service [™] CERTIFIED MAIL® RECEIPT Domestic Mail Only | | |
|------|---|--|--|
| 080 | For delivery information, visit our website at www.usps.com®. | | |
| | OFFICE ASSESSED | | |
| 99E0 | Certified Mail Fee \$ Extra Services & Fees (check box, add fee as appropriate) | | |
| | 1 Return Receipt (hardcopy) S | | |
| 김 | Return Receipt (electronic) \$ Postmarks | | |
| 2000 | Certified Malt Restricted Delivery \$ Hard LU Adult Signature Required \$ C | | |
| | Adult Signature Restricted Delivery \$ | | |
| 20 | Certified Mall Restricted Delivery \$ Here Adult Signature Required \$ Adult Signature Restricted Delivery \$ Postage | | |
| 0420 | Total Postage and Fees | | |
| H | Sent To | | |
| 7027 | Street an Richard B. Lynn 2001 Trust C/O Bank of America | | |
| - 1 | City, Stati Dallas. TX 75255 ColeseFibrium | | |
| | PS Form 3800, April 2015 PSN 7530-02-000-9047 See Reverse for Instructions | | |



FOR
BETTER ADDRESS

RECEIVED

MAY 1 6 2022

Hinkle Shanor LLP Santa Fe NM 87504





7021 0950 0002 0366 0917





RECEIVED

MAY 1 8 2022


Hinkle Shanor LLP Santa Fe NM 87504 Inslice



7021 0950 0002 0366 0931







RECEIVED


MAY 16 2022

Hinkle Shanor LLP Santa Fe NM 87504









RECEIVED

MAY 16 2022

Hinkle Shanor LLP Santa Fe NM 87504 RETURN TO SENDER
FOR
BETTER ADDRESS

hillitikilitandibirillikilillini

J

35

П

000

0990

7021





7021 0950 0002 0366 0962





RECEIVED

MAY 2 4 2022

Hinkle Shanor LLP Santa Fe NM 87504

NIXIE

731 CC 1

0105/16/22

RETURN TO SENDER NOT DELIVERABLE AS ADDRESSED UNABLE TO FORWARD

BC: 87504206868

2266N136214-01965

الليليبيليس اللله المراسيان الساليا الالمام المستطمالك

իկվիկեկեսովիերիկիկուելիկութիկը։



2 PROTECTION OF THE PROPERTY O

RECEIVED

MAY 1 8 2022

Hinkle Shanor LLP Santa Fe NM 87504



Released to Imaging: 5/31/2022 12:25:49 PM





0950 0002 0366 1129





Midland, TX 79702

MAY 2 4 2022


Hinkle Shanor LLP Santa Fe NM 87504

PS Form 3800, April 2015 PSN 7530-02-000-9047















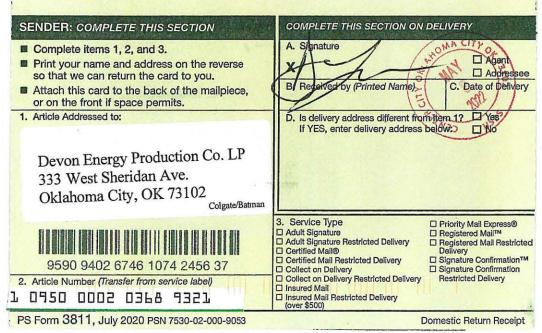














| SENDER: COMPLETE THIS SECTION | COMPLETE THIS SECTION ON DELIVERY |
|---|---|
| Complete items 1, 2, and 3. Print your name and address on the reverse so that we can return the card to you. Attach this card to the back of the mailpiece, or on the front if space permits. Article Addressed to: | A. Signature X |
| Fasken Land & Minerals Ltd. 6101 Holiday Hill Road Midland, TX 79707 | |
| 9590 9402 6746 1074 2453 16 2. Article Number (Transfer from service label) 021 0950 0002 0368 9338 | 3. Service Type □ Adult Signature □ Adult Signature Restricted Delivery □ Certified Mail Restricted Delivery □ Collect on Delivery □ Collect on Delivery Restricted Delivery □ Insured Mail □ Insured Mail □ Insured Mail □ Restricted Delivery (over \$500) |
| PS Form 3811, July 2020 PSN 7530-02-000-9053 | Domestic Return Receipt |

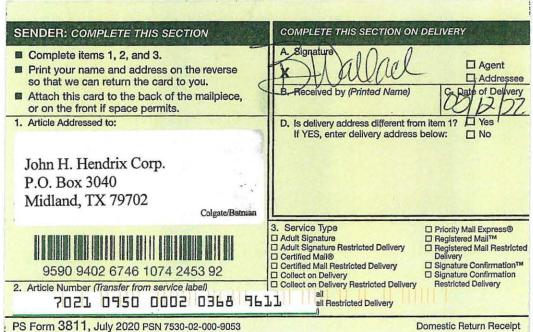
















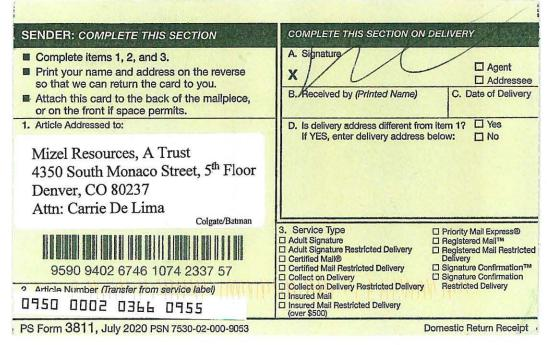













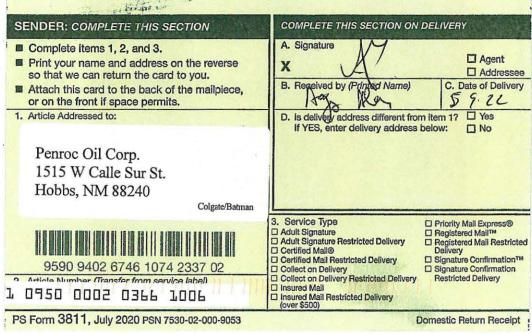




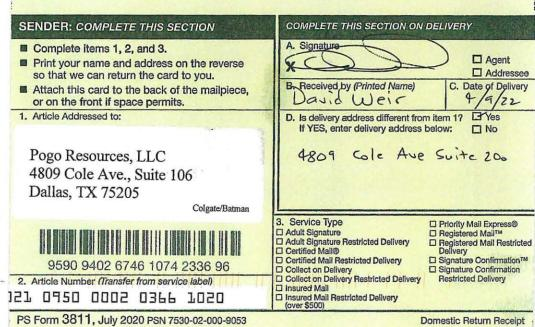




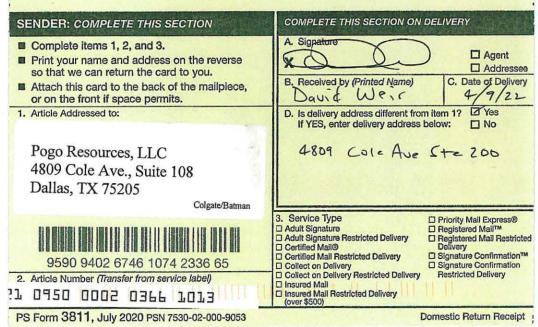





















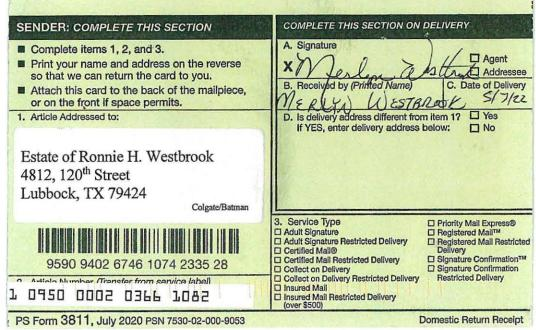




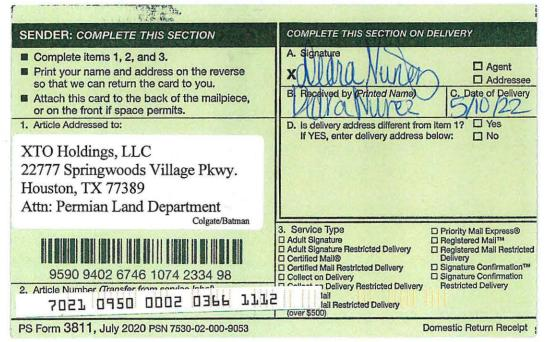

















PS Form 3800, April 2015 PSN 7530-02-000-9047















USPS Tracking®

FAQs >

Track Another Package +

Tracking Number: 70210950000203689635

Remove X

Your package is moving within the USPS network and is on track to be delivered to its final destination. It is currently in transit to the next facility.

USPS Tracking Plus[®] Available ✓

In Transit to Next Facility

May 30, 2022

EUDACK

Get Updates ✓

Text & Email Updates



Tracking History



May 30, 2022

In Transit to Next Facility

Your package is moving within the USPS network and is on track to be delivered to its final destination. It is currently in transit to the next facility.

May 26, 2022, 5:27 pm

Departed USPS Facility

ALBUQUERQUE, NM 87101

May 26, 2022, 1:06 pm

Arrived at USPS Facility

May 24, 2022, 1:39 pm

Departed USPS Regional Facility
OKLAHOMA CITY OK DISTRIBUTION CENTER

May 23, 2022, 3:03 pm

Arrived at USPS Regional Facility
OKLAHOMA CITY OK DISTRIBUTION CENTER

May 19, 2022, 2:13 am

Departed USPS Regional Facility
MIDLAND TX DISTRIBUTION CENTER

May 18, 2022, 7:51 pm

Arrived at USPS Regional Facility
MIDLAND TX DISTRIBUTION CENTER

May 18, 2022, 7:45 am

Departed USPS Regional Facility
OKLAHOMA CITY OK DISTRIBUTION CENTER

May 17, 2022, 12:40 pm

Arrived at USPS Regional Facility
OKLAHOMA CITY OK DISTRIBUTION CENTER

May 9, 2022, 10:11 am

Forward Expired MIDLAND, TX 79701

May 7, 2022, 9:28 am

Delivery Attempted - No Access to Delivery Location MIDLAND, TX 79701

May 7, 2022, 12:55 am

Departed USPS Regional Facility
MIDLAND TX DISTRIBUTION CENTER

eedback May 6, 2022, 10:54 pm

Arrived at USPS Regional Facility

MIDLAND TX DISTRIBUTION CENTER

May 4, 2022, 9:41 pm
Departed USPS Facility
ALBUQUERQUE, NM 87101

May 4, 2022, 9:02 pm
Arrived at USPS Facility
ALBUQUERQUE, NM 87101

USPS Tracking Plus®

Product Information

See Less ∧

Tracking Number: 70210950000203660979

Remove X

Your item arrived at our USPS facility in MINNEAPOLIS MN DISTRIBUTION CENTER on May 29, 2022 at 10:45 am. The item is currently in transit to the destination.

USPS Tracking Plus[®] Available ✓

Arrived at USPS Regional Facility

May 29, 2022 at 10:45 am MINNEAPOLIS MN DISTRIBUTION CENTER

Get Updates ✓

Text & Email Updates Tracking History May 29, 2022, 10:45 am Arrived at USPS Regional Facility MINNEAPOLIS MN DISTRIBUTION CENTER Your item arrived at our USPS facility in MINNEAPOLIS MN DISTRIBUTION CENTER on May 29, 2022 at 10:45 am. The item is currently in transit to the destination. May 27, 2022, 12:34 pm Unclaimed/Being Returned to Sender MINOT, ND 58701 May 10, 2022 In Transit to Next Facility May 6, 2022, 10:59 pm Arrived at USPS Regional Facility BISMARCK ND DISTRIBUTION CENTER May 4, 2022, 11:17 pm Departed USPS Facility ALBUQUERQUE, NM 87101 May 4, 2022, 9:03 pm Arrived at USPS Facility ALBUQUERQUE, NM 87101 **USPS Tracking Plus® Product Information**

See Less ∧

Tracking Number: 70210950000203661068

Remove X

Your package is moving within the USPS network and is on track to be delivered to its final destination. It is currently in transit to the next facility.

USPS Tracking Plus[®] Available ✓

In Transit to Next Facility

May 21, 2022

Get Updates ✓

Text & Email Updates



Tracking History



May 21, 2022

In Transit to Next Facility

Your package is moving within the USPS network and is on track to be delivered to its final destination. It is currently in transit to the next facility.

May 17, 2022, 12:20 pm

Departed USPS Regional Facility

OKLAHOMA CITY OK DISTRIBUTION CENTER

May 13, 2022, 9:43 am

Arrived at USPS Regional Facility OKLAHOMA CITY OK DISTRIBUTION CENTER

May 10, 2022, 8:44 am

Insufficient Address COPPERAS COVE, TX 76522

May 7, 2022, 10:02 pm

Departed USPS Regional Facility

AUSTIN TX DISTRIBUTION CENTER

May 7, 2022, 1:18 pm Arrived at USPS Regional Facility AUSTIN TX DISTRIBUTION CENTER May 5, 2022, 12:34 am Departed USPS Facility ALBUQUERQUE, NM 87101 May 4, 2022, 10:29 pm Arrived at USPS Facility ALBUQUERQUE, NM 87101 USPS Tracking Plus® Product Information

See Less ^

Tracking Number: 70210950000203661099

Remove X

Your package is moving within the USPS network and is on track to be delivered to its final destination. It is currently in transit to the next facility.

USPS Tracking Plus[®] Available ✓

In Transit to Next Facility

May 11, 2022

Get Updates ✓

Text & Email Updates Tracking History May 11, 2022 In Transit to Next Facility Your package is moving within the USPS network and is on track to be delivered to its final destination. It is currently in transit to the next facility. May 7, 2022, 5:08 am Departed USPS Regional Facility COPPELL TX DISTRIBUTION CENTER May 6, 2022, 12:54 pm Arrived at USPS Regional Facility COPPELL TX DISTRIBUTION CENTER May 4, 2022, 9:41 pm Departed USPS Facility ALBUQUERQUE, NM 87101 May 4, 2022, 9:02 pm Arrived at USPS Facility ALBUQUERQUE, NM 87101 **USPS Tracking Plus® Product Information**

See Less ∧

Tracking Number: 70210950000203689642

Remove X

Your item was delivered to a neighbor as requested at 12:26 pm on May 7, 2022 in DENVER, CO 80202.

USPS Tracking Plus[®] Available ✓

Oblivered, Neighbor as Requested

May 7, 2022 at 12:26 pm DENVER, CO 80202

Get Updates ✓

Text & Email Updates



Tracking History



May 7, 2022, 12:26 pm

Delivered, Neighbor as Requested

DENVER, CO 80202

Your item was delivered to a neighbor as requested at 12:26 pm on May 7, 2022 in DENVER, CO 80202.

May 7, 2022, 12:49 am

Departed USPS Regional Facility

DENVER CO DISTRIBUTION CENTER

May 6, 2022, 8:34 am

Arrived at USPS Regional Facility

DENVER CO DISTRIBUTION CENTER

May 5, 2022

In Transit to Next Facility

May 4, 2022, 9:41 pm

Departed USPS Facility

ALBUQUERQUE, NM 87101

Remove X

May 4, 2022, 9:03 pm Arrived at USPS Facility ALBUQUERQUE, NM 87101

| USPS Tracking Plus® | ~ |
|---------------------|---|
| Product Information | ~ |
| See Less ^ | |
| | |
| | |

Your package is moving within the USPS network and is on track to be delivered to its final destination. It is currently in transit to the next facility.

USPS Tracking Plus[®] Available ✓

Tracking Number: 70210950000203689390

In Transit to Next Facility

May 29, 2022

Get Updates ✓

| Text & Email Updates | ~ |
|----------------------|---|
| Tracking History | ^ |

May 29, 2022

In Transit to Next Facility

Your package is moving within the USPS network and is on track to be delivered to its final destination. It is currently in transit to the next facility.

May 28, 2022, 10:57 am

Arrived at USPS Regional Facility
OKLAHOMA CITY OK DISTRIBUTION CENTER

May 18, 2022, 8:17 pm

Departed USPS Regional Facility
DALLAS TX DISTRIBUTION CENTER

May 18, 2022, 11:11 am

Arrived at USPS Regional Facility
DALLAS TX DISTRIBUTION CENTER

May 17, 2022, 11:30 pm

Arrived at USPS Regional Facility
COPPELL TX DISTRIBUTION CENTER

May 7, 2022, 4:49 am

Departed USPS Regional Facility
DALLAS TX DISTRIBUTION CENTER

May 6, 2022, 12:50 pm

Arrived at USPS Regional Facility
DALLAS TX DISTRIBUTION CENTER

May 4, 2022, 9:41 pm

Departed USPS Facility
ALBUQUERQUE, NM 87101

May 4, 2022, 9:02 pm

Arrived at USPS Facility ALBUQUERQUE, NM 87101

USPS Tracking Plus®

Product Information

See Less ∧

Tracking Number: 70210950000203689369

Remove X

Your package is moving within the USPS network and is on track to be delivered to its final destination. It is currently in transit to the next facility.

USPS Tracking Plus[®] Available ✓

In Transit to Next Facility

May 29, 2022

Get Updates ✓

Text & Email Updates Tracking History

May 29, 2022

In Transit to Next Facility

Your package is moving within the USPS network and is on track to be delivered to its final destination. It is currently in transit to the next facility.

May 28, 2022, 10:57 am

Arrived at USPS Regional Facility
OKLAHOMA CITY OK DISTRIBUTION CENTER

May 18, 2022, 8:17 pm

Departed USPS Regional Facility
DALLAS TX DISTRIBUTION CENTER

May 18, 2022, 11:19 am

Arrived at USPS Regional Facility

DALLAS TX DISTRIBUTION CENTER

May 17, 2022, 11:18 pm Arrived at USPS Regional Facility COPPELL TX DISTRIBUTION CENTER May 7, 2022, 4:49 am Departed USPS Regional Facility DALLAS TX DISTRIBUTION CENTER May 7, 2022, 1:54 am Arrived at USPS Regional Facility DALLAS TX DISTRIBUTION CENTER May 4, 2022, 9:41 pm Departed USPS Facility ALBUQUERQUE, NM 87101 May 4, 2022, 9:02 pm Arrived at USPS Facility ALBUQUERQUE, NM 87101 **USPS Tracking Plus® Product Information**

See Less ∧

Tracking Number: 70210950000203689352

Remove X

This is a reminder to arrange for redelivery of your item or your item will be returned to sender.

USPS Tracking Plus[™] Available ✓

Reminder to Schedule Redelivery of your item

| Text & Email Updates | ~ |
|---|----------|
| Tracking History | ^ |
| Reminder to Schedule Redelivery of your item This is a reminder to arrange for redelivery of your item or your item will be returned to sender. | |
| May 9, 2022 In Transit to Next Facility | |
| May 9, 2022, 6:02 pm Notice Left (No Authorized Recipient Available) YORBA LINDA, CA 92886 | |
| May 4, 2022, 11:17 pm Departed USPS Facility ALBUQUERQUE, NM 87101 | |
| May 4, 2022, 9:02 pm Arrived at USPS Facility ALBUQUERQUE, NM 87101 | |
| USPS Tracking Plus® | ~ |
| Product Information | <u> </u> |

See Less ∧

Tracking Number: 70210950000203689284

Remove X

Your item arrived at our USPS facility in OKLAHOMA CITY OK DISTRIBUTION CENTER on May 29, 2022 at 4:28 pm. The item is currently in transit to the destination.

USPS Tracking Plus[®] Available ✓

Arrived at USPS Regional Facility

May 29, 2022 at 4:28 pm OKLAHOMA CITY OK DISTRIBUTION CENTER

Text & Email Updates Tracking History

May 29, 2022, 4:28 pm

Arrived at USPS Regional Facility

OKLAHOMA CITY OK DISTRIBUTION CENTER

Your item arrived at our USPS facility in OKLAHOMA CITY OK DISTRIBUTION CENTER on May 29, 2022 at 4:28 pm. The item is currently in transit to the destination.

May 24, 2022, 12:54 pm Unclaimed/Being Returned to Sender MIDLAND, TX 79701

Reminder to Schedule Redelivery of your item

May 7, 2022, 3:59 pm

Available for Pickup

MIDLAND, TX 79702

| May 7, 2022, 3:55 p | m |
|---------------------|---|
|---------------------|---|

Arrived at Post Office MIDLAND, TX 79701

May 7, 2022, 3:37 am

Departed USPS Regional Facility
MIDLAND TX DISTRIBUTION CENTER

May 6, 2022, 10:54 pm

Arrived at USPS Regional Facility
MIDLAND TX DISTRIBUTION CENTER

May 6, 2022

In Transit to Next Facility

May 4, 2022, 9:41 pm

Departed USPS Facility ALBUQUERQUE, NM 87101

May 4, 2022, 9:02 pm

Arrived at USPS Facility
ALBUQUERQUE, NM 87101

USPS Tracking Plus®

Product Information

See Less ∧

reedback

Remove X

Your package is moving within the USPS network and is on track to be delivered to its final destination. It is currently in transit to the next facility.

USPS Tracking Plus[®] Available ✓

In Transit to Next Facility

May 29, 2022

Get Updates ✓

Text & Email Updates

Tracking History



May 29, 2022

In Transit to Next Facility

Your package is moving within the USPS network and is on track to be delivered to its final destination. It is currently in transit to the next facility.

May 28, 2022, 10:57 am

Arrived at USPS Regional Facility
OKLAHOMA CITY OK DISTRIBUTION CENTER

May 18, 2022, 8:17 pm

Departed USPS Regional Facility
DALLAS TX DISTRIBUTION CENTER

May 18, 2022, 11:19 am

Arrived at USPS Regional Facility
DALLAS TX DISTRIBUTION CENTER

May 17, 2022, 11:18 pm

Arrived at USPS Regional Facility
COPPELL TX DISTRIBUTION CENTER

May 7, 2022, 4:49 am
Departed USPS Regional Facility
DALLAS TX DISTRIBUTION CENTER

May 6, 2022, 12:50 pm

Arrived at USPS Regional Facility
DALLAS TX DISTRIBUTION CENTER

May 4, 2022, 9:41 pm

Departed USPS Facility ALBUQUERQUE, NM 87101

May 4, 2022, 9:02 pm

Arrived at USPS Facility
ALBUQUERQUE, NM 87101

USPS Tracking Plus®

Product Information

See Less ^

Tracking Number: 70210950000203689260

Remove X

Your item departed our USPS facility in COPPELL TX DISTRIBUTION CENTER on May 30, 2022 at 2:28 pm. The item is currently in transit to the destination.

USPS Tracking Plus[®] Available ✓

Departed USPS Regional Facility

May 30, 2022 at 2:28 pm COPPELL TX DISTRIBUTION CENTER

Get Updates ✓

Text & Email Updates



Tracking History



May 30, 2022, 2:28 pm

Departed USPS Regional Facility

COPPELL TX DISTRIBUTION CENTER

Your item departed our USPS facility in COPPELL TX DISTRIBUTION CENTER on May 30, 2022 at 2:28 pm. The item is currently in transit to the destination.

May 30, 2022, 12:48 pm

Arrived at USPS Regional Facility
COPPELL TX DISTRIBUTION CENTER

May 29, 2022

In Transit to Next Facility

Feedbac

May 26, 2022, 7:43 pm

Departed USPS Regional Facility

DALLAS TX DISTRIBUTION CENTER

May 19, 2022, 1:39 pm

Arrived at USPS Regional Facility

DALLAS TX DISTRIBUTION CENTER

May 18, 2022, 9:31 pm

Arrived at USPS Regional Facility

COPPELL TX DISTRIBUTION CENTER

May 18, 2022, 11:19 am

Arrived at USPS Regional Facility

DALLAS TX DISTRIBUTION CENTER

May 17, 2022, 11:18 pm

Arrived at USPS Regional Facility

COPPELL TX DISTRIBUTION CENTER

| Product Information | ~ |
|---|--------------|
| USPS Tracking Plus® | <u> </u> |
| | |
| May 4, 2022, 9:02 pm Arrived at USPS Facility ALBUQUERQUE, NM 87101 | - |
| May 4, 2022, 9:41 pm Departed USPS Facility ALBUQUERQUE, NM 87101 | |
| May 6, 2022, 12:50 pm Arrived at USPS Regional Facility DALLAS TX DISTRIBUTION CENTER | |
| May 7, 2022, 4:49 am Departed USPS Regional Facility DALLAS TX DISTRIBUTION CENTER | |

See Less ∧

Tracking Number: 70210950000203689253

Remove X

Your package is moving within the USPS network and is on track to be delivered to its final destination. It is currently in transit to the next facility.

USPS Tracking Plus[®] Available ✓

In Transit to Next Facility

Get Updates ✓

Text & Email Updates



Tracking History



May 29, 2022

In Transit to Next Facility

Your package is moving within the USPS network and is on track to be delivered to its final destination. It is currently in transit to the next facility.

May 28, 2022, 10:57 am

Arrived at USPS Regional Facility
OKLAHOMA CITY OK DISTRIBUTION CENTER

May 21, 2022, 7:51 pm

Departed USPS Regional Facility
DALLAS TX DISTRIBUTION CENTER

May 21, 2022, 11:15 am

Arrived at USPS Regional Facility
DALLAS TX DISTRIBUTION CENTER

May 19, 2022, 10:31 pm

Departed USPS Regional Facility
LITTLE ROCK AR DISTRIBUTION CENTER

May 19, 2022, 5:33 pm

Arrived at USPS Regional Facility
LITTLE ROCK AR DISTRIBUTION CENTER

May 7, 2022, 4:49 am

Departed USPS Regional Facility
DALLAS TX DISTRIBUTION CENTER

Feedbac

May 6, 2022, 12:50 pm Arrived at USPS Regional Facility DALLAS TX DISTRIBUTION CENTER

May 4, 2022, 9:41 pm
Departed USPS Facility
ALBUQUERQUE, NM 87101

May 4, 2022, 9:03 pm Arrived at USPS Facility ALBUQUERQUE, NM 87101

USPS Tracking Plus®

Product Information

See Less ∧

Tracking Number: 70210950000203661228

Remove X

Your package is moving within the USPS network and is on track to be delivered to its final destination. It is currently in transit to the next facility.

USPS Tracking Plus[®] Available ✓

In Transit to Next Facility

May 29, 2022

Get Updates ✓

Tracking History



May 29, 2022

In Transit to Next Facility

Your package is moving within the USPS network and is on track to be delivered to its final destination. It is currently in transit to the next facility.

May 28, 2022, 10:57 am

Arrived at USPS Regional Facility
OKLAHOMA CITY OK DISTRIBUTION CENTER

May 18, 2022, 8:17 pm

Departed USPS Regional Facility
DALLAS TX DISTRIBUTION CENTER

May 18, 2022, 11:13 am

Arrived at USPS Regional Facility
DALLAS TX DISTRIBUTION CENTER

May 17, 2022, 11:32 pm

Arrived at USPS Regional Facility
COPPELL TX DISTRIBUTION CENTER

May 7, 2022, 4:49 am

Departed USPS Regional Facility
DALLAS TX DISTRIBUTION CENTER

May 6, 2022, 12:50 pm

Arrived at USPS Regional Facility
DALLAS TX DISTRIBUTION CENTER

May 4, 2022, 9:41 pm

Departed USPS Facility ALBUQUERQUE, NM 87101

May 4, 2022, 9:02 pm

Arrived at USPS Facility
ALBUQUERQUE, NM 87101

| USPS Tracking Plus® | ~ |
|---------------------|---|
| Product Information | ~ |
| | |

See Less ∧

Tracking Number: 70210950000203661211

Remove X

Your item has been delivered to an agent for final delivery in HOUSTON, TX 77079 on May 9, 2022 at 12:34 pm.

USPS Tracking Plus[®] Available ✓

Feedbac

OVER IT IS NOT SENT OF SENT O

May 9, 2022 at 12:34 pm HOUSTON, TX 77079

Get Updates ✓

Text & Email Updates Tracking History

May 9, 2022, 12:34 pm

Delivered to Agent for Final Delivery

HOUSTON, TX 77079

Your item has been delivered to an agent for final delivery in HOUSTON, TX 77079 on May 9, 2022 at 12:34 pm.

May 8, 2022

In Transit to Next Facility

May 6, 2022, 1:15 pm

Arrived at USPS Regional Facility
NORTH HOUSTON TX DISTRIBUTION CENTER

May 4, 2022, 9:41 pm

Departed USPS Facility ALBUQUERQUE, NM 87101

May 4, 2022, 9:02 pm

Arrived at USPS Facility ALBUQUERQUE, NM 87101

USPS Tracking Plus®

Y eedback

Product Information

See Less ∧

Tracking Number: 70210950000203661167

Remove X

Your item departed our USPS facility in OKLAHOMA CITY OK DISTRIBUTION CENTER on May 30, 2022 at 11:39 am. The item is currently in transit to the destination.

USPS Tracking Plus[®] Available ✓

Departed USPS Regional Facility

May 30, 2022 at 11:39 am
OKLAHOMA CITY OK DISTRIBUTION CENTER

Text & Email Updates



Tracking History



May 30, 2022, 11:39 am

Departed USPS Regional Facility

OKLAHOMA CITY OK DISTRIBUTION CENTER

Your item departed our USPS facility in OKLAHOMA CITY OK DISTRIBUTION CENTER on May 30, 2022 at 11:39 am. The item is currently in transit to the destination.

May 26, 2022, 1:01 pm

Arrived at USPS Regional Facility
OKLAHOMA CITY OK DISTRIBUTION CENTER

May 24, 2022, 1:23 pm

Unclaimed/Being Returned to Sender CARLSBAD, NM 88220

=eedbac

Reminder to Schedule Redelivery of your item

May 7, 2022, 3:22 pm

Notice Left (No Authorized Recipient Available) CARLSBAD, NM 88220

May 7, 2022, 6:28 am

Out for Delivery CARLSBAD, NM 88220

May 7, 2022, 6:17 am

Arrived at Post Office CARLSBAD, NM 88220

May 7, 2022, 12:26 am

Departed USPS Regional Facility LUBBOCK TX DISTRIBUTION CENTER

May 6, 2022, 5:08 pm Arrived at USPS Regional Facility LUBBOCK TX DISTRIBUTION CENTER May 5, 2022 In Transit to Next Facility May 4, 2022, 9:41 pm Departed USPS Facility ALBUQUERQUE, NM 87101 May 4, 2022, 9:02 pm Arrived at USPS Facility ALBUQUERQUE, NM 87101 USPS Tracking Plus®

See Less ∧

Tracking Number: 70210950000203661150

Remove X

Your package is moving within the USPS network and is on track to be delivered to its final destination. It is currently in transit to the next facility.

USPS Tracking Plus[®] Available ✓

In Transit to Next Facility

May 29, 2022

Text & Email Updates



Tracking History



May 29, 2022

In Transit to Next Facility

Your package is moving within the USPS network and is on track to be delivered to its final destination. It is currently in transit to the next facility.

May 28, 2022, 1:10 pm

Arrived at USPS Regional Facility
OKLAHOMA CITY OK DISTRIBUTION CENTER

May 26, 2022, 12:35 pm

Unclaimed/Being Returned to Sender HOBBS, NM 88240

Feedbac

Reminder to Schedule Redelivery of your item

May 7, 2022, 8:19 am

Available for Pickup HOBBS, NM 88240

May 7, 2022, 4:53 am

Arrived at Post Office HOBBS, NM 88240

May 7, 2022, 12:26 am

Departed USPS Regional Facility
LUBBOCK TX DISTRIBUTION CENTER

May 6, 2022, 5:07 pm

Arrived at USPS Regional Facility
LUBBOCK TX DISTRIBUTION CENTER

Product Information

May 4, 2022, 9:41 pm
Departed USPS Facility
ALBUQUERQUE, NM 87101

May 4, 2022, 9:03 pm
Arrived at USPS Facility
ALBUQUERQUE, NM 87101

USPS Tracking Plus®

See Less ∧

Can't find what you're looking for?

Go to our FAQs section to find answers to your tracking questions.

FAQs

Feedbac

Affidavit of Publication

STATE OF NEW MEXICO COUNTY OF LEA

I, Daniel Russell, Publisher of the Hobbs News-Sun, a newspaper published at Hobbs, New Mexico, solemnly swear that the clipping attached hereto was published in the regular and entire issue of said newspaper, and not a supplement thereof for a period of 1 issue(s).

> Beginning with the issue dated May 13, 2022 and ending with the issue dated May 13, 2022.

Publisher

Sworn and subscribed to before me this 13th day of May 2022.

Business Manager

My commission expires January 29, 2023 (Seal)

> GUSSIE BLACK Notary Public - State of New Mexico Commission # 1087526 My Comm. Expires Jan 29, 2023

This newspaper is duly qualified to publish legal notices or advertisements within the meaning of Section 3, Chapter 167, Laws of 1937 and payment of fees for said

Sepannia Sepannia

LEGAL NOTICE May 13, 2022

This is to notify all interested parties, including Oxy USA WTP LP; WPX Permian LLC; Penroc Oil Corp; Pogo Resources, LLC; R G Barton Jr. Trust; Kerr-McGee Oil & Gas Onshore LP; Dakota Resources, Inc.; Linda Armstrong; BXP Partners V, LP; Orump Family Trust C/O Bank of America; Fedro & Associates; Fracces George, Anna Lesniak 2001 Trust C/O Bank of America; J.L. Crump Testamentary Trust, by Jessie Blevins Crump, et al, Trustees; Jessica Ann Furlong 2001 Trust C/O Bank of America; Jessie Blevins Crump Family Trust fbo David C. Blevins, IV C/O Bank of America; Jessie Blevins Crump Family Trust fbo Sue Blevins C/O Bank of America; Jones Louis Blevins Family Trust fbo Sue Blevins C/O Bank of America; Jones Louis Blevins Family Trust c/O Bank of America; Kimberly Sue Furlong 2001 Trust c/O Bank of America; Kimberly Sue Furlong 2001 Trust c/O Bank of America; William M. Lynn 2009 Trust c/O Bank of America; William M. Lynn 2009 Trust c/O Bank of America; William M. Lynn 2009 Trust c/O Bank of America; William M. Lynn 2009 Trust c/O Bank of America; Trustee; Estate of Clarke, Lois; Culbertson Management Trust, by Shirley C. Wallace, Trustee; Desert Rainbow, LLC; Estate of Holbrook, Gladys; Marshall & Winston, Inc.; Sabine Royalty Trust, by Simmons Bank; Selma E. Andrews Perpetual Charitable Trust c/O Bank of America, Trustee; Stanley, E.R.; Estate of Walker, R.O.; Estate of Walker, R.O.; Estate of Walker, R.O.; Estate of Walker, R.O.; Estate of Roberts, Charles A. & Diane J.; Lazy J Bar Cane LLC; KMF Land LLC; Apollo Permian LLC; Tierra Media Resources, LP; Southwest Royalties, Inc.; Grey Wolf Land Services, LLC; Braille Institute of Almerica, Inc. C/O Bank of America; Estate of James Davidson; Devon Energy Production Co. LP; Fasken Land & Minerals Ltd.; Jack Fletcher; Frances George, Anna Lesniak 2001 Trust c/O Bank of America; John H. Hendrix Corp., Michael L. Klein; KMF Land, LLC; Marthon Oil Permian, LLC; Mizel Resources, Aftrust; MJK Partners, Ltd; Larry Nermyr; Ruth Sutton; Estate of Ronnie H. Westbrook; XTO Hold

02107475

00266790

GILBERT HINKLE, SHANOR LLP PO BOX 2068 SANTA FE, NM 87504

> Colgate Operating, LLC Case No. 22789 Exhibit C-3