## BEFORE THE OIL CONSERVATION DIVISION EXAMINER HEARING JULY 07, 2022

**CASE No. 22855** 

Brainard 11 #2H and #3H wells

EDDY COUNTY, NEW MEXICO



### STATE OF NEW MEXICO ENERGY, MINERALS AND NATURAL RESOURCES DEPARTMENT OIL CONSERVATION DIVISION

APPLICATION OF REDWOOD OPERATING LLC FOR COMPULSORY POOLING, EDDY COUNTY, NEW MEXICO.

**CASE NO. 22855** 

### **TABLE OF CONTENTS**

- Redwood Exhibit A: Compulsory Pooling Application Checklist
- Redwood Exhibit B: Applications of Redwood Operating LLC for Compulsory Pooling
- Redwood Exhibit C: Affidavit of Derik Smith, Landman
  - o Redwood Exhibit C-1: C-102s
  - o Redwood Exhibit C-2: Land Tract Map and List of Uncommitted Mineral Owners
  - o Redwood Exhibit C-3: Chronology of Contacts
- Redwood Exhibit D: Affidavit of Charles Sadler, Geologist
  - o Redwood Exhibit D-1: Locator Map
  - o Redwood Exhibit D-2: Acreage Position Map
  - Redwood Exhibit D-3: Project Area and Type Log/Subsea Structure Map
     Redwood Exhibit D-4: Cross-Section Map and Stratigraphic Cross-Section
- **Redwood Exhibit E:** Notice Affidavit
- **Redwood Exhibit F:** Affidavit of Publication for Each Case

### **COMPULSORY POOLING APPLICATION CHECKLIST**

### ALL INFORMATION IN THE APPLICATION MUST BE SUPPORTED BY SIGNED AFFIDAVITS Case: 22855 APPLICANT'S RESPONSE **Date** July 7, 2022 Applicant **Redwood Operating LLC** Designated Operator & OGRID (affiliation if applicable) OGRID No. 330211 Applicant's Counsel: **Holland & Hart LLP** Case Title: APPLICATION OF REDWOOD OPERATING LLC FOR COMPULSORY POOLING, EDDY COUNTY, NEW MEXICO. Entries of Appearance/Intervenors: Sabinal Energy Operating, LLC Well Family **Brainard** Formation/Pool Formation Name(s) or Vertical Extent: Yeso Formation Oil Primary Product (Oil or Gas): Pooling this vertical extent: N/A Red Lake; Glorieta-Yeso (Pool Code: 51120) Pool Name and Pool Code: Statewide oil rules Well Location Setback Rules: Spacing Unit Size: 160 acres **Spacing Unit** Type (Horizontal/Vertical) Horizontal Size (Acres) 160 **Building Blocks:** 40 acres Orientation: **East-West** Description: TRS/County N/2 N/2 of Section 11, Township 18 South, Range 26 East, NMPM, Eddy County, New Mexico. Standard Horizontal Well Spacing Unit (Y/N), If No, describe Yes **Other Situations** Depth Severance: Y/N. If yes, description No Proximity Tracts: If yes, description No Proximity Defining Well: if yes, description N/A Applicant's Ownership in Each Tract See Exhibit C-2 Well(s) Name & API (if assigned), surface and bottom hole location, footages, completion target, orientation, completion status BEFORE THE OIL CONSERVATION DIVISION (standard or non-standard) Santa Fe, New Mexico Exhibit No. A

Submitted by: Redwood Operating LLC
Hearing Date: July 7, 2022
Case No. 22855

Cost Estimate for Production Facilities

Released to Imaging: 7/6/2022 11:02:12 AM

Geology

Summary (including special considerations)	Exhibit D
Spacing Unit Schematic	Exhibit D-1, D-2
Gunbarrel/Lateral Trajectory Schematic	N/A
Well Orientation (with rationale)	Exhibit D
Target Formation	Exhibit D
HSU Cross Section	Exhibit D-4
Depth Severance Discussion	N/A
Forms, Figures and Tables	
C-102	Exhibit C-1
Tracts	Exhibit C-2
Summary of Interests, Unit Recapitulation (Tracts)	Exhibit C-2
General Location Map (including basin)	Exhibit D-1, D-2
Well Bore Location Map	Exhibit D-1, D-2
Structure Contour Map - Subsea Depth	Exhibit D-3, D-4
Cross Section Location Map (including wells)	Exhibit D-4
Cross Section (including Landing Zone)	Exhibit D-4
Additional Information	
Special Provisions/Stipulations	N/A
CERTIFICATION: I hereby certify that the information pr	rovided in this checklist is complete and accurate.
Printed Name (Attorney or Party Representative):	Paula M. Vance
Signed Name (Attorney or Party Representative):	Phoh I
Date:	5-Jul-22

Received by OCD: 7/6/2022 10:54:52PAM

Page 6 lof 45

STATE OF NEW MEXICO ENERGY, MINERALS AND NATURAL RESOURCES DEPARTMENT OIL CONSERVATION DIVISION

APPLICATION OF REDWOOD OPERATING LLC FOR COMPULSORY POOLING, EDDY COUNTY, NEW MEXICO.

CASE NO. <u>22855</u>

**APPLICATION** 

Redwood Operating LLC ("Redwood" or "Applicant") (OGRID No. 330211) through its undersigned attorneys, hereby files this application with the Oil Conservation Division pursuant to the provisions of NMSA 1978, § 70-2-17, for an order pooling all uncommitted interests in a 160-acre, more or less, horizontal well spacing unit in the Yeso formation comprised of the N/2 N/2 of Section 11, Township 18 South, Range 26 East, NMPM, Eddy County, New Mexico. In

support of its application, Applicant states:

1. Redwood is the duly authorized contract operator for Pecos Oil & Gas LLC, which

is a working interest owner in the proposed horizontal spacing unit and has the right to drill thereon.

Pecos Oil & Gas LLC has authorized Redwood to file this application for compulsory pooling on

its behalf.

2. Applicant seeks to dedicate the above-referenced horizontal spacing unit to the

following proposed initial wells: the **Brainard 11 #2H well** and the **Brainard 11 #3H well**, both

of which are to be horizontally drilled from a surface location in the NW/4 NW/4 (Unit D) of

Section 12, Township 18 South, Range 26 East, to bottom hole locations in the NW/4 NW/4 (Unit

D) of Section 11, Township 18 South, Range 26 East.

3. Applicant has sought and been unable to obtain voluntary agreement for the

1

development of these lands from all of the interest owners in the subject spacing unit.

BEFORE THE OIL CONSERVATION DIVISION
Santa Fe, New Mexico
Exhibit No. B

Submitted by: Redwood Operating LLC
Hearing Date: July 7, 2022

Case No. 22855

- 4. Approval of this horizontal well spacing unit and the pooling of interests will avoid the drilling of unnecessary wells, will prevent waste, and will protect correlative rights.
- 5. In order to permit Applicant to obtain its just and fair share of the oil and gas underlying the subject lands, all uncommitted interests in this horizontal spacing unit should be pooled, and Applicant should be designated the operator of the proposed horizontal spacing unit and the proposed initial well.

WHEREFORE, Redwood Operating LLC requests that this application be set for hearing before an Examiner of the Oil Conservation Division, on June 2, 2022, and, after notice and hearing as required by law, the Division enter an order:

- A. Approving the horizontal well spacing unit and pooling all uncommitted interests in the horizontal spacing unit and approving the initial well thereon;
- B. Designating Applicant as operator of this spacing unit and the horizontal wells to be drilled thereon;
- C. Authorizing Applicant to recover its costs of drilling, equipping, and completing the well;
- D. Approving the actual operating charges and costs of supervision while drilling and after completion, together with a provision adjusting the rates pursuant to the COPAS accounting procedures; and
- E. Imposing a 200% charge for the risk assumed by Applicant in drilling and completing the well against any working interest owner who does not voluntarily participate in the drilling of the wells.

Respectfully submitted,

**HOLLAND & HART LLP** 

By:

Michael H. Feldewert
Adam G. Rankin
Julia Broggi
Post Office Box 2208
Santa Fe, NM 87504
505-998-4421
505-983-6043 Facsimile
mfeldewert@hollandhart.com
agrankin@hollandhart.com
jbroggi@hollandhart.com

ATTORNEYS FOR REDWOOD OPERATING LLC

STATE OF NEW MEXICO ENERGY, MINERALS AND NATURAL RESOURCES DEPARTMENT **OIL CONSERVATION DIVISION** 

APPLICATION OF REDWOOD OPERATING LLC FOR COMPULSORY POOLING, EDDY COUNTY, NEW MEXICO.

**CASE NO. 22855** 

### AFFIDAVIT OF DERIK SMITH

Derik Smith, of lawful age and being first duly sworn, declares as follows:

1. My name is Derik Smith. I work for Redwood Operating LLC, ("Redwood") as a Landman. Redwood is the contract operator for Pecos Oil & Gas LLC, which is a working interest owner in the proposed horizontal spacing unit in this case. However, Pecos Oil & Gas LLC is not an operator of oil and gas wells or other oil and gas facilities in New Mexico. Therefore, Pecos Oil & Gas LLC has contracted with Redwood Operating LLC to propose wells, operate wells, operate Pecos Oil & Gas LLC's working interests, and generally act on behalf of Pecos Oil & Gas LLC to manage its leasehold interests in New Mexico.

- 2. I have previously testified before the New Mexico Oil Conservation Division as an expert witness in petroleum land matters. My credentials as a petroleum landman have been accepted by the Division and made a matter of record.
- 3. I am familiar with the application filed by Redwood in this case and the subject lands involved.
- 4. None of the mineral owners to be pooled have opposed this case proceeding by affidavit, so I do not expect any opposition at the hearing.
- 5. In Case No. 22855, Redwood seeks an order pooling all uncommitted mineral interests in a 160-acre, more or less, horizontal well spacing unit in the Yeso formation BEFORE THE OIL CONSERVATION DIVISION

Santa Fe, New Mexico Exhibit No. C **Submitted by: Redwood Operating LLC** 

Hearing Date: July 7, 2022 Case No. 22855

comprised of the N/2 N/2 of Section 11, Township 18 South, Range 26 East, NMPM, Eddy County, New Mexico.

- 6. Specifically, Redwood seeks to pool lessors whose lease instruments do not authorize pooling more than 40 acres for oil wells. The owners Redwood seeks to pool have already leased their mineral interests and, therefore, were not provided well proposal letters or AFEs. As royalty interests, their interests are not cost bearing; therefore, Redwood does not seek to apply a 200% risk charge against their interests. Redwood is seeking authority to compulsory pool their interests into a horizontal well spacing unit of approximately 160 acres in this case.
- 7. Redwood intends to dedicate this standard horizontal spacing unit to the proposed initial **Brainard 11 #2H well** and the **Brainard 11 #3H well**, both of which are to be horizontally drilled from surface locations in the NW/4 NW/4 (Unit D) of Section 12, Township 18 South, Range 26 East, to bottom hole locations in the NW/4 NW/4 (Unit D) of Section 11, Township 18 South, Range 26 East. The completed interval of the wells will comply with statewide setbacks for oil wells.
- 8. **Redwood Exhibit C-1** contains the C-102s for the proposed wells. The exhibit shows that these wells will be assigned to the Red Lake; Glorieta-Yeso (Pool code 51120).
- 9. **Redwood Exhibit C-2** identifies ownership interests by tract and on a unit basis within the proposed spacing unit and also includes a breakdown of ownership interests. Redwood seeks to pool the interest owners identified in the exhibit.
- 10. The uncommitted mineral interest owners have been contacted multiple times regarding the proposed wells but have yet to reach voluntary agreement. **Redwood Exhibit C-3** contains a summary chronology of the contacts with the interest owners that Redwood seeks to

pool. In my opinion, Redwood has made a good faith effort to obtain voluntary joinder of the uncommitted interest owners.

- 11. I have provided the law firm of Holland and Hart, LLP, with the names and addresses of the uncommitted interest owners that Redwood seeks to pool in **Case No. 22855**. In providing names and addresses, Redwood has examined the county records, conducted computer searches and engaged in other good faith efforts to locate the most recent addresses for all of the mineral owners that it seeks to pool.
- 12. **Redwood Exhibits C-1 through C-3** were prepared by me or compiled under my direction from Redwood's company business records.

FURTHER AFFIANT SAYETH NAUGHT.

DERIK SMITH

STATE OF NEW MEXICO )
COUNTY OF CHAVES )

SUBSCRIBED and SWORN to before me this / day of July 2022 by Derik Smith.

DAWNA M. ROCHELLE NOTARY PUBLIC STATE OF NEW MEXICO COMMISSION # 1098998 COMMISSION EXPIRES: 10-07-2023

NOTARY PUBLIC

My Commission Expires:

10-7-2023

District I
1625 N. French Dr., Hobbs, NM 88240
Phone: (575) 393-6161 Fax: (575) 393-0720
District II
811 S. First St., Artesia, NM 88210
Phone: (575) 748-1283 Fax: (575) 748-9720
District III
1000 Rio Brazos Road, Aztec, NM 87410
Phone: (505) 334-6178 Fax: (505) 334-6170
District IV
1220 S. St. Francis Dr., Santa Fe, NM 87505
Phone: (503) 476-3460 Fax: (505) 476-3462

# State of New Mexico Energy, Minerals & Natural Resources Department OIL CONSERVATION DIVISION 1220 South St. Francis Dr. Santa Fe, NM 87505

Form C-102
Revised August 1, 2011
Submit one copy to appropriate
District Office

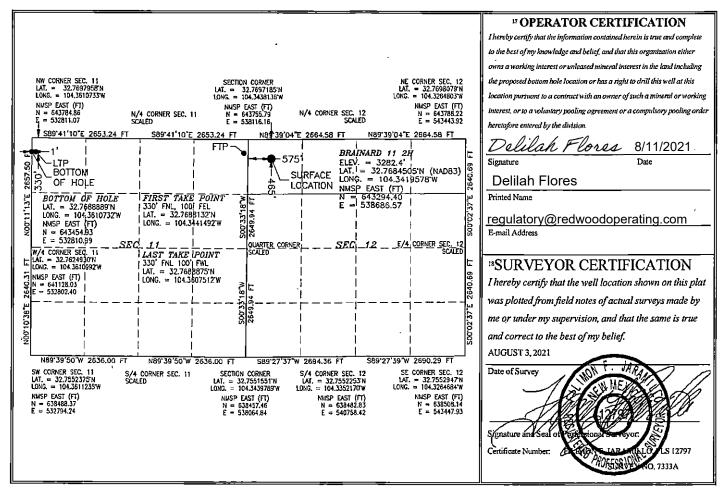
☐ AMENDED REPORT

WELL LOCATION AND ACREAGE DEDICATION PLAT

1	<sup>1</sup> API Number		<sup>2</sup> Pool Code		e	<sup>3</sup> Pool Name				
_			511	20	F	Red Lake; Gloriet	a-Yeso		•	
4 Property	Code		<sup>5</sup> Property Name				6	Well Number		
329360		_	BRAINARD 11 2H					2H		
<sup>7</sup> OGRID	No.	8 Operator Name 9 Elevation						<sup>9</sup> Elevation		
33021	.1			REI	OWOOD OP	D OPERATING, LLC 3282.4				
	<sup>10</sup> Surface Location									
UL or lot no.	Section	Township	Range	Lot Idn	Feet from the	North/South line	Feet from the	East/West line	County	
I 10	1 10	10.0	0 / T		1 4/-	.   2702222				

L	D	12	18 S	26 E		465	NORTH	575	WEST	EDDY
_	" Bottom Hole Location If Different From Surface									
	UL or lot no.	Section	Township	Range	Lot Idn	Feet from the	North/South line	Feet from the	East/West line	County
	D	11	18 S	26 E		330	NORTH	1	WEST	EDDY
12 Dedicated Acres 13 Joint or Infill 14 Consolidation Code			a Code			<sup>15</sup> Order No.				

No allowable will be assigned to this completion until all interests have been consolidated or a non-standard unit has been approved by the division.



BEFORE THE OIL CONSERVATION DIVISION

Santa Fe, New Mexico Exhibit No. C1

Submitted by: Redwood Operating LLC Hearing Date: July 7, 2022 Case No. 22855 <u>District I</u>
1625 N. French Dr., Hobbs, NM 88240
Phone: (575) 393-6161 Fax: (575) 393-0720
<u>District II</u>
811 S. First St., Artesia, NM 88210

Phone: (575) 748-1283 Fax: (575) 748-9720 <u>District III</u> 1000 Rio Brazos Road, Aztec, NM 87410 Phone: (505) 334-6178 Fax: (505) 334-6170 District IV

1220 S. St. Francis Dr., Santa Fe, NM 87505 Phone: (505) 476-3460 Fax: (505) 476-3462 State of New Mexico

Energy, Minerals & Natural Resources Department
OIL CONSERVATION DIVISION
1220 South St. Francis Dr.
Santa Fe, NM 87505

Form C-102
Revised August 1, 2011
Submit one copy to appropriate
District Office

☐ AMENDED REPORT

### WELL LOCATION AND ACREAGE DEDICATION PLAT


<sup>1</sup> API Number		<sup>2</sup> Pool Code <sup>3</sup> Pool Name				
51120 Red		Red Lake; Glorieta-Yeso				
<sup>4</sup> Property Code		<sup>5</sup> Property Name		<sup>6</sup> Well Number		
299527		BRAINARD 11		3Н		
<sup>7</sup> OGRID No.		8 Operator Name		<sup>9</sup> Elevation		
330211		REDWOOD OPERATING, LLC		REDWOOD OPERATING, LLC 3282.7		3282.7

<sup>10</sup> Surface Location

UL or lot no.	Section	Township	Range	Lot Idn	Feet from the	North/South line	Feet from the	East/West line	County
D	12	18 S	26 E		485	NORTH	575	WEST	EDDY
	<sup>11</sup> Bottom Hole Location If Different From Surface								
UL or lot no.	Section	Township	Range	Lot Idn	Feet from the	North/South line	Feet from the	East/West line	County
D	11	18 S	26 E		990	NORTH	1	WEST	EDDV

12 Dedicated Acres 13 Joint or Infill 14 Consolidation Code 15 Order No.

No allowable will be assigned to this completion until all interests have been consolidated or a non-standard unit has been approved by the division.



### **Tract Map**

Brainard 11 #2H & #3H

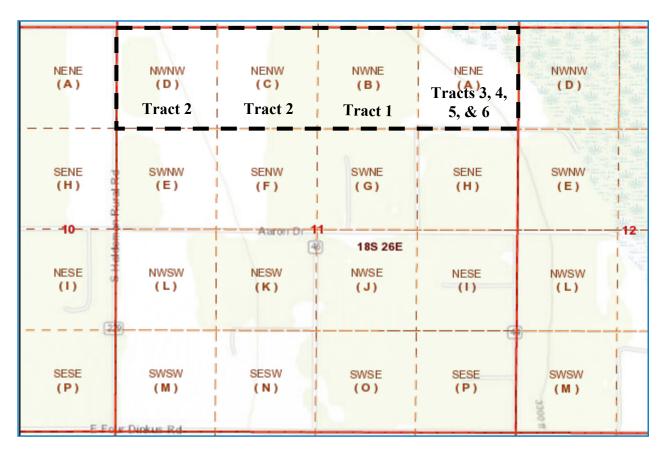
Spacing Unit:


N2N2 of Section 11 – Township 18 South, Range 26 East, NMPM

Limited from the Top of the Yeso Formation down to the Base of the Yeso Formation

Eddy County, New Mexico

Containing 160.00 acres, more or less





BEFORE THE OIL CONSERVATION DIVISION
Santa Fe, New Mexico
Exhibit No. C2
Submitted by: Redwood Operating LLC
Hearing Date: July 7, 2022
Case No. 22855

### Exhibit C-2 Brainard 11 #2H, #3H Ownership Schedule

Name	Interest Type	Working Interest	Fee Mineral
	Tract 1 - NW4NE4 Section 11,	T18S-R26E - 40 acres	
Pecos Oil & Gas LLC	Working Interest	0.95610435	
Sabinal Energy Operating LLC	Working Interest	0.02304025	
Hoya Energy LP	Working Interest	0.02085540	
Thomas P. Stroup	Fee Mineral		0.33333300
Marcus R. Stroup and Agnes			
T. Stroup, as Trustees of the			
Marcus R. Stroup and Agnes			
T. Stroup Revocable Trust			
dated May 12, 2004	Fee Mineral		0.33333400
Stephen A. Glover	Fee Mineral		0.16666650
Deborah K. Tepe	Fee Mineral		0.16666650
Total:		1.00000000	1.00000000
	Tract 2 - N2NW4 Section 11,	T18S-R26E - 80 acres	
Pecos Oil & Gas LLC	Working Interest	1.00000000	
Thomas P. Stroup	Fee Mineral		0.33333300
Marcus R. Stroup and Agnes			
T. Stroup, as Trustees of the			
Marcus R. Stroup and Agnes			
T. Stroup Revocable Trust			
dated May 12, 2004	Fee Mineral		0.33333400
Stephen A. Glover	Fee Mineral		0.16666650
Deborah K. Tepe	Fee Mineral		0.1666650
Sara Johnson	Future Mineral Interest		0.00000000
Paige Huckaby	Future Mineral Interest		0.00000000
Nikki Worley	Future Mineral Interest		0.00000000
Total:		1.00000000	1.00000000
Tract 3 - Fairch	ild's Farm Tracts 302, 305, 307	Section 11, T18S-R26E - 17.2	0 acres
Pecos Oil & Gas LLC	Working Interest	0.95610435	
Sabinal Energy Operating LLC	Working Interest	0.02304025	
Hoya Energy LP	Working Interest	0.02085540	
HTI Resources, Inc.	Fee Mineral		0.50000000
The First National Bank of			
Roswell, Trustee under the			
Living Trust of Laura Lynn			
DeBardeleben	Fee Mineral		0.10416667
Edward Charles Cahoon	Fee Mineral		0.14583333
Dianne C. Magee a/k/a			
Dianne Cahoon	Fee Mineral		0.14583333
Katharine A. Keller	Fee Mineral		0.02604167
Anne K. Silva	Fee Mineral		0.02604167
Redeemed Holdings, LLC	Fee Mineral		0.01692708

Fee Mineral Ownership Schedule		0.00683594
Fee Mineral		0.00227865
Fee Mineral		0.00868057
Fee Mineral		0.01736109
	1.00000000	1.00000000
Fairchild's Farm Tract 303 Section 11, T1	.8S-R26E - 5.55 acres	
	1.00000000	
Fee Mineral		0.33333334
Fee Mineral		0.33333333
Fee Mineral		0.33333333
	1.00000000	1.00000000
irchild's Farm Tract 304, 306 Section 11,	T18S-R26E - 11.10 acres	
	0.95610435	
Working Interest	0.02304025	
	0.02085540	
Fee Mineral		1.00000000
	1.00000000	1.00000000
Fairchild's Farm Tract 308 Section 11. T1	.8S-R26E - 6.15 acres	
	0.95610435	
Working Interest	0.02304025	
Fee Mineral		0.10416667
Fee Mineral		0.10416667
Fee Mineral		0.10416667
Fee Mineral		0.10416667
Fee Mineral		0.03472229
Fee Mineral		0.03472219
Fee Mineral		0.03472219
Fee Mineral		0.00781250
Fee Mineral		0.00781250
Fee Mineral		0.00234375
Fee Mineral		0.00234375
Fee Mineral		0.00234375
Fee Mineral		0.00039063
Fee Mineral		0.00039063
Fee Mineral		0.00039063
		0.00156250
Fee Mineral		0.00195313
	Fee Mineral	Fee Mineral

Rescue Unit of Kenesaw	Fee Mineral Ownership Schedule	0.00195313
Estate of Marilyn Denkert,		
Joel Denkert, Personal Rep.	Fee Mineral	0.00078125
HBP Holdings, LLC	Fee Mineral	0.01041667
Ronald Melvin Rogers	Fee Mineral	0.00520833
Joyce Ann Sasse	Fee Mineral	0.00520833
Swearingen, LLC	Fee Mineral	0.01041667
Jesma Hopper	Fee Mineral	0.03125000
Grant A. Swearingen	Fee Mineral	0.03125000
Brett A. Biery, as Trustee of		
the Meredith E. Hardgrave		
and Helen Joyce Hardgrave		
Revocable Living Trust	Fee Mineral	0.06250000
FlatRock Royalties, LLC	Fee Mineral	0.01406250
Tularosa Oil Company	Fee Mineral	0.01406250
Phoenix Four, LLC	Fee Mineral	0.00312500
Kristi Jones, Trustee of the		
Evalyn Swearingen		
Testamentary Trust	Fee Mineral	0.01041667
Robert Swearingen	Fee Mineral	0.00520833
EnCore Permian Holdings, LP	Fee Mineral	0.00260417
PetroLima, LLC	Fee Mineral	0.00260417
Craig Collins and Sheryl		
Collins, husband and wife	Fee Mineral	0.00520833
Sheryl Collins, individually	Fee Mineral	0.00520833
Dorado Petroleum, LLC	Fee Mineral	0.03125000
Roy G. Barton, Jr. and Claudia		
R. Barton	Fee Mineral	0.01250000
Kenneth W. Brown	Fee Mineral	0.00312500
John A. Brown	Fee Mineral	0.00312500
David B. Brown	Fee Mineral	0.00312500
Estate of Tiffany Gunther,		
Bret Gunther, Personal Rep.	Fee Mineral	0.00312500
James A. Brown, Trustee of		
the James A. Brown Family		
Trust dated April 6, 2011	Fee Mineral	0.00625000
Carnegie Energy, LLC	Fee Mineral	0.01171875
Anthony Moschetto, Trustee		
of the Anthony Louis		
Moschetto Revocable Trust		
dated July 13, 2018, as	Sec. Million	2 22724272
Amended	Fee Mineral	0.00781250
John Evans Richardson	Fee Mineral	0.00078125
Carrie Denise Hall	Fee Mineral	0.00078125
Gerri Lynn Gray	Fee Mineral	0.00078125
Karen M. Bohannon	Fee Mineral	0.00078125
Margaret Mehl	Fee Mineral	0.00312500

Dale Morgan Richardson	Fee Mineral Ownership Schedule	0.00312500
Linda Richardson	Fee Mineral	0.00104167
Harry J. Richardson	Fee Mineral	0.00104167
Robert D. Richardson	Fee Mineral	0.00104167
EnCore Permian Holdings, LP	Fee Mineral	0.00156250
PetroLima, LLC	Fee Mineral	0.00156250
Ranchito AD4, LP	Fee Mineral	0.01562500
Mason Oaks Energy, LLC	Fee Mineral	0.00390625
Donna Phillips	Fee Mineral	0.00078125
Barbara Brown	Fee Mineral	0.00078125
Sharlene Murphy	Fee Mineral	0.00078125
Ronald Peace	Fee Mineral	0.00078125
Elizabeth Nguyen	Fee Mineral	0.00078125
Sonja Lopez	Fee Mineral	0.00390625
Terry A. White and Carla K.		
White, Trustees, or their		
successors in trust for the		
Terry And Carla White Trust		
dated May 7, 2014, and any		
amendments thereto	Fee Mineral	0.02083333
Charlotte E. Wells and		
Kaiulani L. Bumpus	Fee Mineral	0.02083333
Stanico Energy Corporation	Fee Mineral	0.03750000
Rebecca Ann Rother and		
Robert Albert Major, Co-		
Trustees of the John Chalres		
Major Trust created by the		
Will of John Charles Major		
dated April 30, 1986	Fee Mineral	0.01250000
James A. Collier III	Fee Mineral	0.00625000
Gregory A. Collier	Fee Mineral	0.00625000
Total:	1.00000000	1.00000000
	Owners to be Pooled in 160.00 acre spacing unit	
Barbara Brown	Fee Mineral	0.00003003
Carnegie Energy, LLC	Fee Mineral	0.00045044
Carrie Denise Hall	Fee Mineral	0.00003003
Charlotte E. Wells and		
Kaiulani L. Bumpus	Fee Mineral	0.00080078
Christopher Sean Elphick	Fee Mineral	0.00001501
Craig Collins and Sheryl		
Collins, husband and wife	Fee Mineral	0.00020020
Dale Morgan Richardson	Fee Mineral	0.00012012
David B. Brown	Fee Mineral	0.00012012
Donna Phillips	Fee Mineral	0.00003003
Dowden Barrett Man	Fee Mineral	0.00001501
Elizabeth Nguyen	Fee Mineral	0.00003003
EnCore Permian Holdings, LP	Fee Mineral	0.00016016

Estate of Tiffany Gunther,	Ownership Sch	edule	
Bret Gunther, Personal Rep.	Fee Mineral		0.00012012
Gerri Lynn Gray	Fee Mineral		0.00012012
Gregory A. Collier	Fee Mineral		0.00024023
Harry J. Richardson	Fee Mineral	+	0.00024023
Hastings College	Fee Mineral	+	0.00004504
HBP Holdings, LLC	Fee Mineral		0.0004304
HTI Resources, Inc.	Fee Mineral		0.12312500
James A. Collier III	Fee Mineral		0.00024023
	Fee Mineral		0.00024023
Jesma Hopper John A. Brown			
	Fee Mineral	<u> </u>	0.00012012
John Evans Richardson	Fee Mineral	<u> </u>	0.00003003
Justin Nine, et ux Sara Nine	Fee Mineral		0.00400391
Karen M. Bohannon	Fee Mineral		0.00003003
Kenneth W. Brown	Fee Mineral		0.00012012
Linda Richardson	Fee Mineral		0.00004004
Lois Lundblade	Fee Mineral		0.00030029
Marc Lilley, et ux Lisa Lilley	Fee Mineral		0.00400391
Margaret Mehl	Fee Mineral		0.00012012
Mason Oaks Energy, LLC	Fee Mineral		0.00015015
Nikki Worley	Future Mineral Interest		0.00000000
Paige Huckaby	Future Mineral Interest		0.00000000
PetroLima, LLC	Fee Mineral		0.00016016
Ranchito AD4, LP	Fee Mineral		0.00060059
Rescue Unit of Kenesaw	Fee Mineral		0.00007507
Robert D. Richardson	Fee Mineral		0.00004004
Robert Swearingen	Fee Mineral		0.00020020
Ronald Peace	Fee Mineral		0.00003003
Sara Johnson	Future Mineral Interest		0.00000000
Sharlene Murphy	Fee Mineral		0.00003003
Sheryl Collins, individually	Fee Mineral		0.00020020
Sonja Lopez	Fee Mineral		0.00015015
The First National Bank of			
Roswell, Trustee under the			
Living Trust of Laura Lynn			
DeBardeleben	Fee Mineral		0.01119792
Total:		0.0000000	0.1490473
	Owners NOT bein	g Pooled	
Pecos Oil & Gas LLC	Working Interest	0.9795748	
Hoya Energy LP	Working Interest	0.00970428	
Sabinal Energy Operating Co.	Working Interest	0.01072092	
American Legion in Kenesaw	Fee Mineral	0.01072032	0.00006006
Anne K. Silva	Fee Mineral	+	0.00279948
Autic K. Silva	I ce ivilliciai		0.002/3340

Anthony Moschetto, Trustee	Ownership Schedule	
of the Anthony Louis	·	
Moschetto Revocable Trust		
dated July 13, 2018, as		
Amended	Fee Mineral	0.00030029
BMD Exploration, LLC	Fee Mineral	0.00030029
Cemetery Association in	i ee wiiiei ai	0.00003003
Kenesaw	Fee Mineral	0.00007507
Chalfant Operating Inc.	Fee Mineral	0.00007307
Copperhead Resources, LLC	Fee Mineral	0.0009009
Dianne C. Magee a/k/a	i ee wiiierai	0.00003003
Dianne Cahoon	Fee Mineral	0.01567708
Dorado Petroleum, LLC	Fee Mineral	0.00120117
Drew Scott	Fee Mineral	0.0009009
Edward Charles Cahoon	Fee Mineral	0.01567708
EOG Resources, Inc.	Fee Mineral	0.00024495
FlatRock Royalties, LLC	Fee Mineral	0.00054053
Grant A. Swearingen	Fee Mineral	0.00120117
Brett A. Biery, as Trustee of		
the Meredith E. Hardgrave		
and Helen Joyce Hardgrave		
Revocable Living Trust	Fee Mineral	0.00240234
Hope Royalties, LLC	Fee Mineral	0.00400391
James A. Brown, Trustee of		
the James A. Brown Family		
Trust dated April 6, 2011	Fee Mineral	0.00024023
Rebecca Ann Rother and		
Robert Albert Major, Co-		
Trustees of the John Chalres		
Major Trust created by the		
Will of John Charles Major		
dated April 30, 1986	Fee Mineral	0.00048047
Joyce Ann Sasse	Fee Mineral	0.00020020
Katharine A. Keller	Fee Mineral	0.00279948
Estate of Marilyn Denkert,		
Joel Denkert, Personal Rep.	Fee Mineral	0.00003003
Kristi Jones, Trustee of the		
Evalyn Swearingen		
Testamentary Trust	Fee Mineral	0.00040039
Mark McClellan and wife,		
Paula McClellan	Fee Mineral	0.00133464
Matthew M. Chalfant	Fee Mineral	0.00093316
Penasco Petroleum LLC	Fee Mineral	0.00133463
Phoenix Four, LLC	Fee Mineral	0.00012012
Princess Properties, LLC	Fee Mineral	0.00133463
Redeemed Holdings, LLC	Fee Mineral	0.00181966
Ronald Melvin Rogers	Fee Mineral	0.00020020

Roy G. Barton, Jr. and Claudia		Ownership Sch	edule	
R. Barton	Fee Mineral			0.00048047
Senior Center in Kenesaw	Fee Mineral			0.00001501
Sharbro Holdings LLC	Fee Mineral			0.00073486
Solomon Valley Community				
Foundation, an Affiliate of				
the Greater Salina				
Community Foundation	Fee Mineral			0.00030029
Stanico Energy Corporation	Fee Mineral			0.00144141
Swearingen, LLC	Fee Mineral			0.00040039
Terry A. White and Carla K.				
White, Trustees, or their				
successors in trust for the				
Terry And Carla White Trust				
dated May 7, 2014, and any				
amendments thereto	Fee Mineral			0.00080078
Tim Lilley, et ux Tashina Lilley	Fee Mineral			0.00400391
Tularosa Oil Company	Fee Mineral			0.00054053
Thomas P. Stroup	Fee Mineral			0.24999975
Marcus R. Stroup and Agnes				
T. Stroup, as Trustees of the				
Marcus R. Stroup and Agnes				
T. Stroup Revocable Trust				
dated May 12, 2004	Fee Mineral			0.25000050
Stephen A. Glover	Fee Mineral			0.12499988
Deborah K. Tepe	Fee Mineral			0.12499988
Terri Marie Evans	Fee Mineral			0.0115625
James S. Witt	Fee Mineral			0.0115625
John T. Witt	Fee Mineral			0.0115625
Total:				0.85095272
				_
Total Working & Mineral Inter	est:		1 000000	1 000000

### **Correspondence Log**

Sara Johnson, a successor to Kennedy Grandchildren, LLC, successor to Kennedy Oil Co.

(210) 842-0903

chrisjohnson@gvtc.com

<u>6/30/2022-</u> Spoke to Sara Johnson and discussed Leases to be ratified.

Sent copies of Leases and Ratification by email to <a href="mailto:chrisjohnson@gvtc.com">chrisjohnson@gvtc.com</a>

<u>6/29/2022</u>- Followed up w/ Sara Johnson to find time that worked best to discuss any questions she or her relatives had regarding the Ratification

6/28/2022- called Sara Johnson and left voicemail.

• Sara returned call w/voicemail to call back.

<u>6/23/2022-</u> Received a Text from Sara Johnson stating that they were out of town but would return my call next week.

6/22/2022- called Sara Johnson and left message

6/16/2022- Sent Text Message to Sara Johnson following up on our call and email from 6/7 & 6/9

6/9/2022- Sara Johnson returned call. Returned call.

6/7/2022- Received email from Sara stating we could send the leases to her and her relatives.

 Called and spoke to her and she said she would make sure her relatives had a copy of the Ratification and would bring me any questions they had regarding the mineral chain or the Ratification of Oil & Gas Leases.

**6/6/2022**- followed up on email and phone call from May.

Provided the Ratification of Oil and Gas Leases by .pdf attachment. chrisjohnson@gvtc.com

<u>5/25/2022-</u> visited with Chris Johnson, Sara Johnson's husband, regarding the title and circumstances surrounding the new lease covering NW/4 of Sec. 11-T18S-R26E, Eddy Co., below 2,000'.

**5/24/2022**- Received text message from Sara Johnson stating she had several questions.

• She was busy with work but would have her husband contact me tomorrow.

<u>5/17/2022</u>- Sent email to Sara Johnson outlining facts surrounding their future mineral interests and the new Stroup leases that we were seeking to have them ratify.

Provided copies of the 1981 WD (DR 248-614) and MD (DR 248/615).

4/15/2022 - Sara Johnson called 4/14/2022 - called and spoke to Chris Johnson

BEFORE THE OIL CONSERVATION DIVISION
Santa Fe, New Mexico
Exhibit No. C3
Submitted by: Redwood Operating LLC
Hearing Date: July 7, 2022
Case No. 22855

### STATE OF NEW MEXICO ENERGY, MINERALS AND NATURAL RESOURCES DEPARTMENT OIL CONSERVATION DIVISION

APPLICATION OF REDWOOD OPERATING LLC FOR COMPULSORY POOLING, EDDY COUNTY, NEW MEXICO.

**CASE NO. 22855** 

### AFFIDAVIT OF CHARLES SADLER

Charles Sadler, of lawful age and being first duly sworn, declares as follows:

- 1. My name is Charles Sadler, and I work for Redwood Operating LLC, ("Redwood"), as a geologist. Redwood is the contract operator for Pecos Oil & Gas LLC, which is a working interest owner in the proposed horizontal spacing unit in this case. However, Pecos Oil & Gas LLC is not an operator of oil and gas wells or other oil and gas facilities in New Mexico. Therefore, Pecos Oil & Gas LLC has contracted with Redwood Operating LLC to propose wells, operate wells, operate Pecos Oil & Gas LLC's working interests, and generally act on behalf of Pecos Oil & Gas LLC to manage its leasehold interests in New Mexico.
- I have previously testified before the New Mexico Oil Conservation Division as an 2. expert witness in petroleum geology matters and my credentials as an expert petroleum geologist have been accepted by the Division and been made a matter of record.
- 3. I am familiar with the application filed by Redwood in this case, and I have conducted a geologic study of the Yeso formation underlying the subject acreage.
- 4. Redwood Exhibit D-1 is a project location map identifying the proposed horizontal well spacing unit in this case with a red box in the Northwest Shelf area of the Permian Basin.
- 5. **Redwood Exhibit D-2** is a zoomed in project locator map identifying Redwood's proposed Brainard well spacing unit outlined in yellow. BEFORE THE OIL CONSERVATION DIVISION

Santa Fe, New Mexico Exhibit No. D **Submitted by: Redwood Operating LLC** Hearing Date: July 7, 2022

Case No. 22855

Released to Imaging: 7/6/2022 11:02:12 AM

- 6. Redwood Exhibit D-3 is a project area and structure map that depicts the location of the proposed spacing unit with a yellow outline, the location of the proposed Brainard 11 #2H well as a Paddock horizontal well, and the location of the proposed Brainard 11 #3H well as a Blinebry horizontal well within the proposed spacing unit. The exhibit includes the relative locations for the target intervals for the proposed wells.
- 7. Redwood Exhibit D-4 includes the same base structure map as the previous exhibit that is prepared off the top of the Glorieta formation and that is representative of the target intervals within the Paddock and Blinebry zones. The proposed spacing unit acreage is identified with a yellow outline. The contour interval is 10 feet. The structure map shows that the Yeso formation gently dips to the southeast in this area. I do not observe any faulting, pinch outs, or other geologic impediments to developing the targeted intervals with horizontal wells in this area.
- 8. This exhibit also identifies the four wells penetrating the targeted intervals that I used to construct a structural cross-section from A to A' across the acreage. I used these well logs because they penetrate the targeted intervals and are of good quality. In my opinion, these well logs are representative of the geology in the area.
- 9. **Redwood Exhibit D-4** also includes a cross-section of the Yeso formation using the representative wells depicted in Exhibit D-4. It contains a gamma ray, resistivity, and porosity logs for each well. The target interval for the **Brainard 11** #2H well is identified in light blue shading as the Paddock target within the Yeso formation. The target interval for the **Brainard 11** #3H well is identified in light blue shading as the Blinebry target within the Yeso formation. The cross-section demonstrates that the targeted intervals within the Yeso formation extend across the proposed spacing unit.

- 10. In my opinion, the orientation of the wells is the preferred orientation for horizontal well development of the targeted interval in the Yeso formation in this area. This orientation will efficiently and effectively develop the subject acreage.
- 11. Based on my geologic study, the targeted intervals within the Yeso formation underlying the subject area are suitable for development by horizontal wells and the tracts comprising the proposed spacing unit will contribute more-or-less equally to the production from the wellbores.
- 12. In my opinion, the granting of Redwood's applications will be in the best interest of conservation, the prevention of waste, and protection of correlative rights.
- 13. **Redwood Exhibits D-1 through D-4** were either prepared by me or compiled under my direction and supervision.

FURTHER AFFIANT SAYETH NAUGHT.

CHARLES SADLER

STATE OF ARIZONA

COUNTY OF Maricopa

SUBSCRIBED and SWORN to before me this 21 day of June 2022 by Charles Sadler.

NOTARY PUBLIC

My Commission Expires:

9-19-23

JESSIE SALAS
Notary Public - Arizona
Maricopa County
Commission # 572526
My Comm. Expires Sep 19, 2023

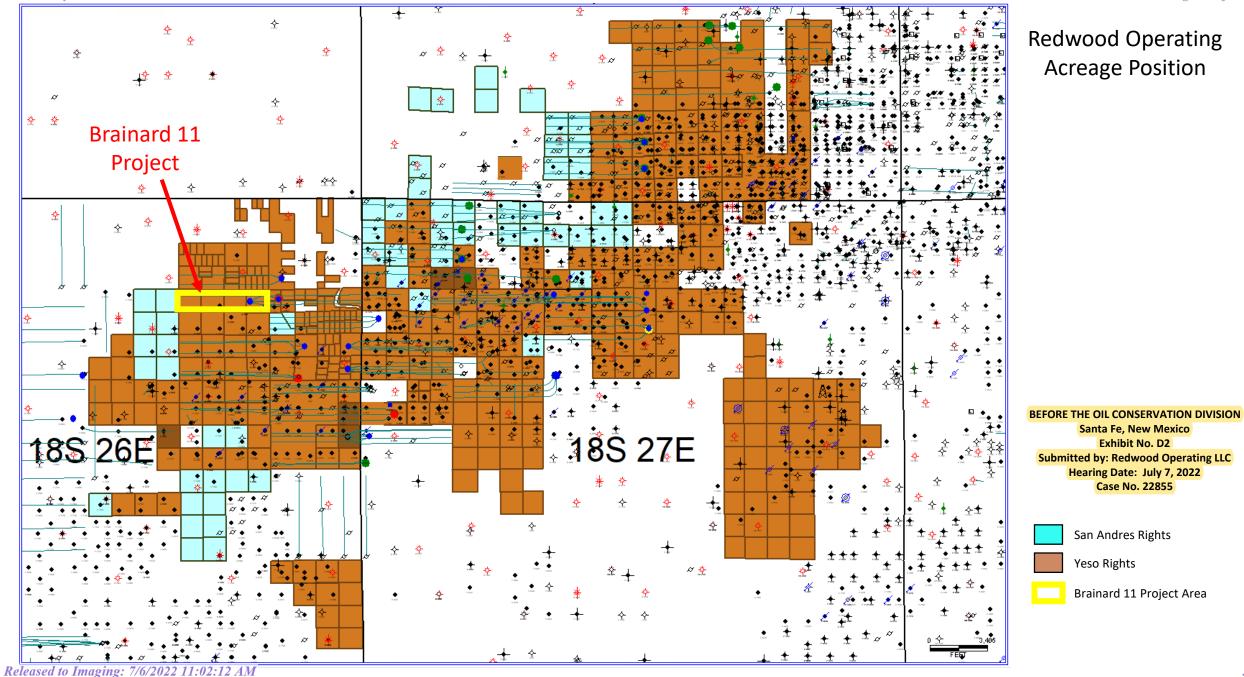
Received by OCD: 7/6/2022 10:54:52 AM Roswell <u>Chaves</u> 100.000 Ta ... Lovington Northwest Shelf Ľea Artesia Hobbs Brainard 11 **Project** Pla ntral B Delaware Basin asin 208.30 Carlsbad


Redwood Operating
Brainard 11 Project
Locator Map

BEFORE THE OIL CONSERVATION DIVISION
Santa Fe, New Mexico
Exhibit No. D1
Submitted by: Redwood Operating LLC
Hearing Date: July 7, 2022
Case No. 22855

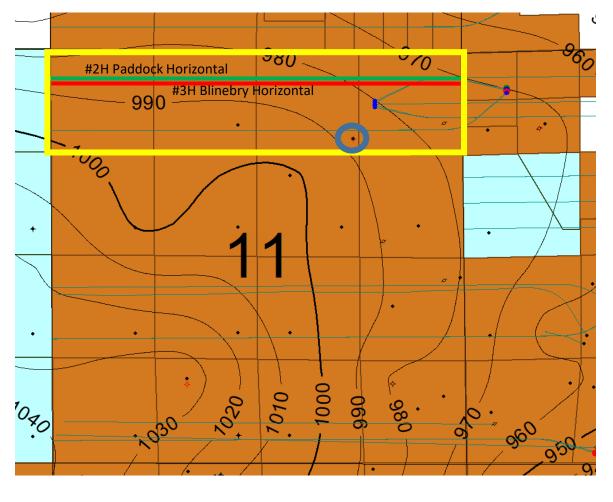
Received by OCD: 7/6/2022 10:54:52 AM

Page 29 of 45





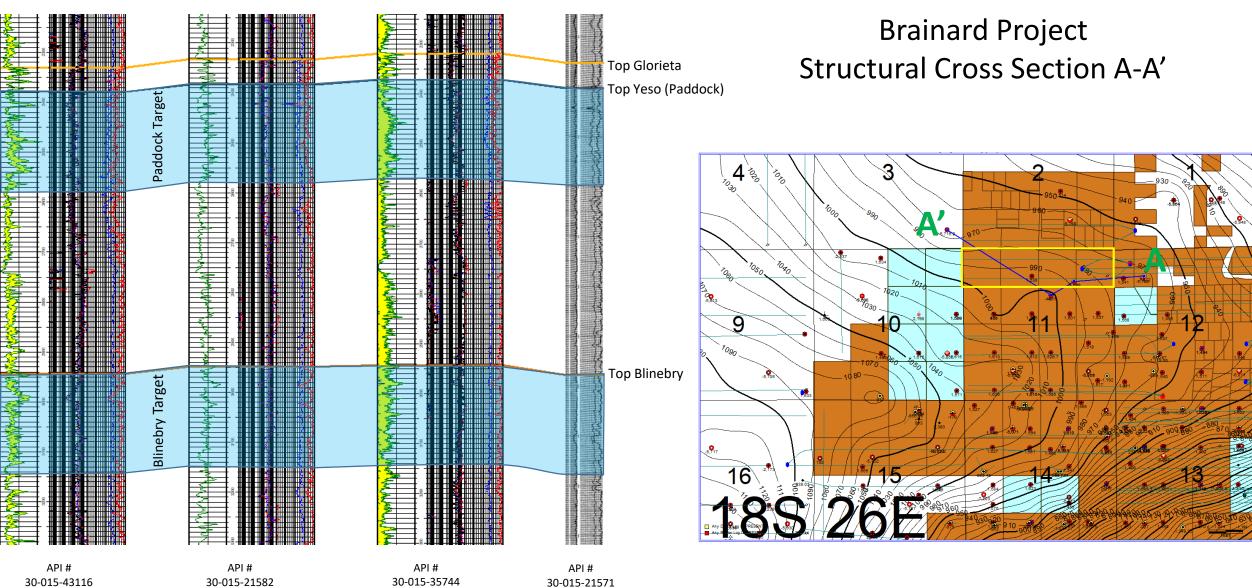
## Brainard Project Area Type Log/Structure Map



Glorieta Structure Map

CI: 10'

Project Area



### **BEFORE THE OIL CONSERVATION DIVISION**

Santa Fe, New Mexico
Exhibit No. D4
Submitted by: Redwood Operating LLC
Hearing Date: July 7, 2022
Case No. 22855



## STATE OF NEW MEXICO DEPARTMENT OF ENERGY, MINERALS AND NATURAL RESOURCES OIL CONSERVATION DIVISION

APPLICATION OF REDWOOD OPERATING LLC FOR COMPULSORY POOLING, EDDY COUNTY, NEW MEXICO.

**CASE NO. 22855** 

### <u>AFFIDAVIT</u>

STATE OF NEW MEXICO	)
	) ss
COUNTY OF SANTA FE	)

Michael H. Feldewert, attorney in fact and authorized representative of the Applicant herein, being first duly sworn, upon oath, states

- 1. The above-referenced application and notice of the hearing on this application was sent by certified mail to the affected parties on the date set forth in the letter attached hereto.
- 2. The spreadsheet attached hereto contains the names of the parties to whom notice was provided.
- 3. The spreadsheet attached hereto contains the information provided by the United States Postal Service on the status of the delivery of this notice as of June 28, 2022.
- 4. I caused a notice to be published to all parties subject to these compulsory pooling proceedings on May 17, 2022 and June 16, 2022. An affidavit of publication from the publication's legal clerk with a copy of the notice publication is attached as Exhibit F.

Michael H. Feldewert

BEFORE THE OIL CONSERVATION DIVISION
Santa Fe, New Mexico
Exhibit No. E
Submitted by: Redwood Operating LLC
Hearing Date: July 7, 2022

Hearing Date: July 7, 2022 Case No. 22855 SUBSCRIBED AND SWORN to before me this 5th day of July, 2022 by Michael H.

Feldewert.

My Commission Expires:

STATE OF NEW MEXICO NOTARY PUBLIC CARLA GARCIA

COMMISSION # 1127528 COMMISSION EXPIRES 11/12/2023

Released to Imaging: 7/6/2022 11:02:12 AM



Adam G. Rankin Phone (505) 988-4421 agrankin@hollandhart.com

May 13, 2022

### <u>VIA CERTIFIED MAIL</u> CERTIFIED RECEIPT REQUESTED

### TO: ALL INTEREST OWNERS SUBJECT TO POOLING PROCEEDINGS

Re: Application of Redwood Operating LLC for compulsory pooling, Eddy County, New Mexico: Brainard 11 #2H and #3H wells

Ladies & Gentlemen:

This letter is to advise you that Redwood Operating LLC has filed the enclosed application with the New Mexico Oil Conservation Division.

During the COVID-19 Public Health Emergency, state buildings are closed to the public and hearings will be conducted remotely. The hearing will be conducted on June 2, 2022, beginning at 8:15 a.m. To participate in the electronic hearing, see the instructions posted on the OCD Hearings website: <a href="http://www.emnrd.state.nm.us/OCD/announcements.html">http://www.emnrd.state.nm.us/OCD/announcements.html</a>.

You are not required to attend this hearing, but as an owner of an interest that may be affected by this application, you may appear and present testimony. Failure to appear at that time and become a party of record will preclude you from challenging the matter at a later date. Parties appearing in cases are required by Division Rule 19.15.4.13.B to file a Pre-hearing Statement four business days in advance of a scheduled hearing. This statement must be filed at the Division's Santa Fe office at the above specified address and should include: the names of the parties and their attorneys; a concise statement of the case; the names of all witnesses the party will call to testify at the hearing; the approximate time the party will need to present its case; and identification of any procedural matters that are to be resolved prior to the hearing.

If you have any questions about this matter, please contact Derik Smith at (575) 627-3477 or deriksmith@redwoodoperating.com.

Sincerely,

Adam G. Rankin

ATTORNEY FOR REDWOOD OPERATING LLC



Adam G. Rankin Phone (505) 988-4421 agrankin@hollandhart.com

June 17, 2022

### <u>VIA CERTIFIED MAIL</u> CERTIFIED RECEIPT REQUESTED

### TO: ALL INTEREST OWNERS SUBJECT TO POOLING PROCEEDINGS

Re: Application of Redwood Operating LLC for compulsory pooling, Eddy County, New Mexico: <u>Brainard 11 #2H and #3H wells</u>

Ladies & Gentlemen:

This letter is to advise you that Redwood Operating LLC has filed the enclosed application with the New Mexico Oil Conservation Division.

During the COVID-19 Public Health Emergency, state buildings are closed to the public and hearings will be conducted remotely. The hearing will be conducted on July 7, 2022, beginning at 8:15 a.m. To participate in the electronic hearing, see the instructions posted on the OCD Hearings website: <a href="http://www.emnrd.state.nm.us/OCD/announcements.html">http://www.emnrd.state.nm.us/OCD/announcements.html</a>.

You are not required to attend this hearing, but as an owner of an interest that may be affected by this application, you may appear and present testimony. Failure to appear at that time and become a party of record will preclude you from challenging the matter at a later date. Parties appearing in cases are required by Division Rule 19.15.4.13.B to file a Pre-hearing Statement four business days in advance of a scheduled hearing. This statement must be filed at the Division's Santa Fe office at the above specified address and should include: the names of the parties and their attorneys; a concise statement of the case; the names of all witnesses the party will call to testify at the hearing; the approximate time the party will need to present its case; and identification of any procedural matters that are to be resolved prior to the hearing.

If you have any questions about this matter, please contact Derik Smith at (575) 627-3477 or deriksmith@redwoodoperating.com.

Sincerely,

Adam G. Rankin

ATTORNEY FOR REDWOOD OPERATING LLC

### Redwood - Brainard 11 2H and 3H Case No. 22855 Postal Delivery Report

TrackingNo	ToName	DeliveryAddress	City	State	Zip	USPS_Status
						Your item was delivered to the front desk, reception area, or mail room at 10:57
9414811898765879321953	Sabinal Energy Operating, LLC	1780 Hughes Landing Blvd Ste 1200	The Woodlands	TX	77380-4024	am on May 16, 2022 in SPRING, TX 77380.
						This is a reminder to arrange for redelivery of your item or your item will be
9414811898765879321618	Justin & Sara Nine	1900 Larkspur Dr	Golden	CO	80401-9114	returned to sender.
9414811898765879321656	Tim & Tashina Lilley	PO Box 310	Parker	CO	80134-0310	Your item was delivered at 10:28 am on May 16, 2022 in PARKER, CO 80134.
						We attempted to deliver your item at 2:37 pm on May 20, 2022 in LAS CRUCES,
						NM 88011 and a notice was left because an authorized recipient was not
9414811898765879321663	Marc & Lisa Lilley	2135 Sedona Hills Pkwy	Las Cruces	NM	88011-4135	available.
						This is a reminder to arrange for redelivery of your item or your item will be
9414811898765879321625	Lois Lundblade	13184 SE 124th Ave	Clackamas	OR	97015-6376	returned to sender.
						Your item was delivered to an individual at the address at 12:24 pm on May 17,
9414811898765879321601	BMD Exploration LLC	510 Vincent St	Houston	TX	77009-4638	2022 in HOUSTON, TX 77009.
						Your package will arrive later than expected, but is still on its way. It is currently in
9414811898765879321694	Christopher Sean Elphick	3209 Cimmaron Ave	Midland	TX	79705-6210	transit to the next facility.
						We attempted to deliver your item at 4:40 pm on May 20, 2022 in AUSTIN, TX
9414811898765879321649	Dowden Barrett Man	11633 Argonne Forest Trl Unit B	Austin	TX	78759-2217	78759 and a notice was left because an authorized recipient was not available.
						Your package will arrive later than expected, but is still on its way. It is currently in
9414811898765879321687	Hastings College	710 N Turner Ave	Hastings	NE	68901-7621	transit to the next facility.
						Your item was picked up at the post office at 10:24 am on May 17, 2022 in
9414811898765879321632	Rescue Unit of Kenesaw	PO Box 43	Kenesaw	NE	68956-0043	KENESAW, NE 68956.
						We attempted to deliver your package at 7:42 pm on May 23, 2022 in
						NAPERVILLE, IL 60564 but could not access the delivery location. We will redeliver
9414811898765879321670	Marilyn Denkert	1330 S 156th Ct Apt 108	Omaha	NE	68130-2575	on the next business day.
						Your item was delivered to an individual at the address at 2:54 pm on May 16,
9414811898765879321960	Hoya Energy LP	26203 Monarch Meadow Ct	Katy	TX	77494-0748	2022 in KATY, TX 77494.
						Your item was delivered to an individual at the address at 11:04 am on May 23,
9414811898765879321113	Liana Darlene Pearson	1107 Oakmont St	Hays	KS	67601-1823	2022 in WICHITA, KS 67204.
						This is a reminder to arrange for redelivery of your item or your item will be
9414811898765879321151	Ronald Melvin Rogers	19955 Indian Summer Ln	Monument	CO	80132-9414	returned to sender.
						Your item was delivered to an individual at the address at 10:18 am on May 16,
9414811898765879321168	Swearingen, LLC	1309 Coffeen Ave Ste 1200	Sheridan	WY	82801-5777	2022 in SHERIDAN, WY 82801.
						Your item was delivered to an individual at the address at 12:50 pm on May 19,
9414811898765879321120	Jesma Hopper	2926 W Columbine Ln	Wichita	KS	67204-5323	2022 in WICHITA, KS 67204.
						Your package will arrive later than expected, but is still on its way. It is currently in
9414811898765879321106	FlatRock Royalties LLC	16607 County Road 1940	Lubbock	TX	79424-1833	transit to the next facility.
						Your item was delivered to an individual at the address at 1:33 pm on May 19,
9414811898765879321199	Howard Swearingen	1250 N 50th Rd	Jamestown	KS	66948-9547	2022 in JAMESTOWN, KS 66948.
						Your item was returned to the sender at 1:06 pm on May 16, 2022 in LAWTON,
9414811898765879321182	Robert Swearingen	2329 SW Evans Ave	Lawton	ОК	73505-7324	OK 73505 because the forwarding order for this address is no longer valid.
9414811898765879321137	EnCore Permian Holdings LP	PO Box 1113	Midland	TX	79702-1113	Your item was delivered at 1:01 pm on May 19, 2022 in MIDLAND, TX 79701.
9414811898765879321175	PetroLima LLC	PO Box 1113	Midland	TX	79702-1113	Your item was delivered at 1:01 pm on May 19, 2022 in MIDLAND, TX 79701.
						Your package will arrive later than expected, but is still on its way. It is currently in
9414811898765879321311	Craig & Sheryl Collins	3242 NW 43rd St	Topeka	KS	66618-2647	transit to the next facility.
						Your package will arrive later than expected, but is still on its way. It is currently in
9414811898765879321922	Sara Johnson	342 Buckeye Trl	Spring Branch	TX	78070-5660	transit to the next facility.
						Your item was delivered to the front desk, reception area, or mail room at 12:01
9414811898765879321359	Dorado Petroleum LLC	6000 Western Pl Ste 120	Fort Worth	TX	76107-4654	pm on May 23, 2022 in FORT WORTH, TX 76107.
						Your item was delivered to an individual at the address at 1:19 pm on May 17,
9414811898765879321366	Kenneth W. Brown	7677 Jayhawk Dr	Riverside	CA	92509-5423	2022 in JURUPA VALLEY, CA 92509.
9414811898765879321328	John A Brown	15626 Ash St	Hesperia	CA	92345-4209	Your item was delivered at 10:25 am on May 20, 2022 in HESPERIA, CA 92345.
						Your item has been delivered to an agent for final delivery in LEAGUE CITY, TX
9414811898765879321304	David B Brown	5216 Blue Cypress Ln	League City	TX	77573-6240	77573 on May 16, 2022 at 12:29 pm.

Received by OCD: 7/6/2022 10:54:52 AM

### Redwood - Brainard 11 2H and 3H Case No. 22855 Postal Delivery Report

						Your item was forwarded to a different address at 10:54 am on May 16, 2022 in
						OWASSO, OK. This was because of forwarding instructions or because the address
9414811898765879321397	Tiffany Gunther Estate	6717 Hummingbird Ct	Owasso	ОК	74055-5040	or ZIP Code on the label was incorrect.
	,	ar a				Your package will arrive later than expected, but is still on its way. It is currently in
9414811898765879321342	Carnegie Energy LLC	4925 Greenville Ave Ste 200	Dallas	TX	75206-0500	transit to the next facility.
3 11 10110307 0307 30213 12	Anthony Moschetto, Trustee of the	is 25 Green in a green 200	Danas	174	75200 0500	and the reachest.
	Anthony Louis Moschetto Revocable Trust					
9414811898765879321380	,	PO Box 600635	Dallas	TX	75360-0635	Your item was delivered at 12:33 pm on May 17, 2022 in DALLAS, TX 75206.
9414811898703879321380	dated July 13, 2018	PO BOX 000033	Dallas	17	73300-0033	This is a reminder to arrange for redelivery of your item or your item will be
0.41.401.1000765070331335	Coorgo Dighardson	4288 American Legion Rd	Abbeville	GA	21001 5451	returned to sender.
9414811898765879321335	George Richardson	4286 American Legion Ku	Abbeville	GA	31001-3431	Teturneu to senuer.
0.41.404.1000765070334.373	Margaret Mohl	702 NE Carabaidas Da	Lana Communit	МО	C400C E430	Your item was delivered at 1:19 pm on May 23, 2022 in LEES SUMMIT, MO 64064.
9414811898765879321373	Margaret Men	702 NE Cambridge Dr	Lees Summit	IVIO	64086-5420	
0.44.404.40007.05.070224.04.4	Dala Maria a Bisharaka	5002 Feet Barre 02	T' - 1 A CI-	OIL	72445	Your item was picked up at a postal facility at 7:35 am on May 18, 2022 in
9414811898765879321014	Dale Morgan Richardson	5093 East Dr no 82	Tinker Afb	OK	/3145	OKLAHOMA CITY, OK 73145.
						Your item arrived at the SANTA FE, NM 87501 post office at 6:23 am on May 21,
9414811898765879321908	Paige Huckaby	PO Box 644	Post	TX	79356-0644	2022 and is ready for pickup.
						Your item was delivered to an individual at the address at 11:17 am on May 16,
9414811898765879321052	Linda Richardson	12981 E 131st St	Fishers	IN	46037-5911	2022 in FISHERS, IN 46037.
						Your item was delivered to an individual at the address at 11:17 am on May 16,
9414811898765879321069	Harry J Richardson	12981 E 131st St	Fishers	IN	46037-5911	2022 in FISHERS, IN 46037.
						Your item was delivered to an individual at the address at 11:17 am on May 16,
9414811898765879321021	Robert D Richardson	12981 E 131st St	Fishers	IN	46037-5911	2022 in FISHERS, IN 46037.
						Your item was delivered to an individual at the address at 10:58 am on May 17,
9414811898765879321007	Ranchito AD4 IP	2100 Ross Ave Ste 1870	Dallas	TX	75201-6773	2022 in DALLAS, TX 75201.
3414011030703073321007	nuncinco / 15-1, El	2100 110337110 310 1070	Danas	174	73201 0773	Your package will arrive later than expected, but is still on its way. It is currently in
9414811898765879321090	Mason Oaks Energy IIC	6125 Luther Ln no 188	Dallas	TX	75225 6202	transit to the next facility.
9414611696765879321090	IVIdSOIT Oaks Effergy, LLC	0123 Lutilei Lii ii0 188	Dallas	17	75225-6202	·
	B		L			This is a reminder to arrange for redelivery of your item or your item will be
9414811898765879321045	Donna Phillips	PO Box 1058	Seminole	OK	74818-1058	returned to sender.
						The delivery status of your item has not been updated as of May 17, 2022, 12:10
9414811898765879321083	Barbara Brown	195 Myers Rd NW	Albuquerque	NM	87114-2343	am. We apologize that it may arrive later than expected.
						Your package will arrive later than expected, but is still on its way. It is currently in
9414811898765879321038	Sharlene Murphy	616 N Burgess St	Holdenville	OK	74848-5627	transit to the next facility.
						Your item was picked up at the post office at 4:15 pm on May 23, 2022 in
9414811898765879321076	Ronald Peace	PO Box 695	Holdenville	OK	74848-0695	HOLDENVILLE, OK 74848.
						Your item has been delivered to an agent for final delivery in ALBUQUERQUE, NM
9414811898765879321410	Elizabeth Nguyen	1324 Bernardo Ct NE	Albuquerque	NM	87113-0007	87113 on May 16, 2022 at 12:02 pm.
						Your item was delivered to an individual at the address at 11:36 am on May 18,
9414811898765879321991	Nikki Worley	4101 Lord Byron Cv	Round Rock	TX	78664-3921	2022 in ROUND ROCK, TX 78664.
3 11 10110307 0307 3021331		1202 2010 371011 01	nound nook	174	7000 : 0522	This is a reminder to arrange for redelivery of your item or your item will be
9414811898765879321458	Sonia Lonez	912 Fairview Ave	Canon City	со	21212-2256	returned to sender.
9414811898703879321438	Sorija Lopez	312 I dii view Ave	Carlott City	CO	81212-2830	Your package will arrive later than expected, but is still on its way. It is currently in
0.41.401.1000765070331.465	Charletta F Walls & Kaiulani I. Bumnus IT	000 Barlon Frother Tal Tale 210	Dfl	TV	70000 2515	, ,
9414811898/658/9321465	Charlotte E Wells & Kaiulani L. Bumpus, JT	900 Broken Feather ITI THE 219	Pflugerville	TX	78660-3515	transit to the next facility.
	Rebecca Ann Rother & Robert Albert					
	Major, Co-Trustees of the John Charles					Your item was delivered to an individual at the address at 1:03 pm on May 16,
9414811898765879321427	Trust	18326 Bluewater Cove Dr	Humble	TX	77346-6162	2022 in HUMBLE, TX 77346.
						Your package will arrive later than expected, but is still on its way. It is currently in
9414811898765879321403	James A Collier III	1101 Pecan Hollow Trl	McKinney	TX	75072-9060	transit to the next facility.
						Your package will arrive later than expected, but is still on its way. It is currently in
9414811898765879321496	Gregory A Collier	5731 NW 19th St Apt 4	Oklahoma City	ОК	73127-2738	transit to the next facility.
		·	i i			Your item has been delivered and is available at a PO Box at 12:56 pm on May 23,
9414811898765879321946	HTI Resources Inc.	PO Box 10690	Savannah	GA	31412-0890	2022 in SAVANNAH, GA 31412.
3======================================	First National Bank of Roswell, Trustee					,
	under the Living Trust of Laura Lynn					Your item was picked up at the post office at 3:07 pm on May 16, 2022 in
9414811898765879321984	,	PO Box 1977	Roswell	NM		ROSWELL, NM 88201.
3414011030/030/3321984	Debardereneri	LO DOV 13/1	Noswell	INIVI	00202-19//	NOSVVLLL, INIVI 00201.

Received by OCD: 7/6/2022 10:54:52 AM

### Redwood - Brainard 11 2H and 3H Case No. 22855 Postal Delivery Report

					Your item was delivered to the front desk, reception area, or mail room at 7:59
9414811898765879321939 EOG Resources, Inc.	104 S 4th St	Artesia	NM	88210-2123	am on May 16, 2022 in ARTESIA, NM 88210.
9414811898765879321977 Chalfant Operating, Inc.	PO Box 3123	Midland	TX	79702-3123	Your item was delivered at 12:43 pm on May 17, 2022 in MIDLAND, TX 79701.

### Redwood - Brainard 11 2H-3H Case No. 22855 notice list addnl Postal Delivery Report

TrackingNo	ToName	DeliveryAddress	City	State	Zip	USPS_Status
						Your package will arrive later than expected, but is still on its
9414811898765878898029	Marc & Lisa Lilley	18720 N 101st St Unit 3021	Scottsdale	AZ	85255-3015	way. It is currently in transit to the next facility.
						This is a reminder to arrange for redelivery of your item or your
9414811898765878898425	John Evans Richardson	537 Highway 70 W Trlr B5	Alamogordo	NM	88310-7601	item will be returned to sender.
						Your item was forwarded to a different address at 10:23 am on
						June 28, 2022 in ABBEVILLE, GA. This was because of forwarding
						instructions or because the address or ZIP Code on the label was
9414811898765878898401	Carrie Denise Hall	402 Vanzant Rd	Abbeville	GA	31001-5439	incorrect.
						Your item was delivered to an individual at the address at 3:21
9414811898765878898494	Gerri Lynn Gray	120 Branch Dr	Fitzgerald	GA	31750-8001	pm on June 21, 2022 in FITZGERALD, GA 31750.
						Your item was picked up at the post office at 3:11 pm on June
9414811898765878898449	Karen M. Bohannon	118A Miami Rd	Fitzgerald	GA	31750-7000	23, 2022 in FITZGERALD, GA 31750.
						Your item was forwarded to a different address at 9:27 am on
						June 21, 2022 in VALLEY CENTER, KS. This was because of
						forwarding instructions or because the address or ZIP Code on
9414811898765878898005	Lois Lundblade	511 W Ness St	Valley Center	KS	67147-4920	the label was incorrect.
						Your item was delivered to an individual at the address at 11:35
9414811898765878898098	Kristi Jones, Trustee of the E	1362 N 80th Rd	Concordia	KS	66901-7126	am on June 24, 2022 in CONCORDIA, KS 66901.
						Your package will arrive later than expected, but is still on its
9414811898765878898043	David B Brown	6341 Stewart Rd	Galveston	TX	77551-1880	way. It is currently in transit to the next facility.
						Your item departed our USPS facility in ALBUQUERQUE, NM
						87101 on June 27, 2022 at 6:39 pm. The item is currently in
9414811898765878898036	Dale Morgan Richardson	5824 E 15th Ter	Kansas City	MO	64126-2452	transit to the destination.
						The delivery status of your item has not been updated as of June
						22, 2022, 12:10 am. We apologize that it may arrive later than
9414811898765878898074	Barbara Brown	195 Myers Rd NW	Albuquerque	NM	87114-2343	expected.
						Your item arrived at the SANTA FE, NM 87504 post office at 8:00
9414811898765878898418	Sonja Lopez	10441 Crossville Hwy	Sparta	TN	38583-3031	am on June 27, 2022 and is ready for pickup.
						Your package will arrive later than expected, but is still on its
9414811898765878898456	Gregory A Collier	3336 NW 12th St Apt 4	Oklahoma City	ОК	73107-5231	way. It is currently in transit to the next facility.
						Your item was delivered at 10:21 am on June 21, 2022 in FORT
9414811898765878898463	HBP Holdings LLC	PO Box 17132	Fort Worth	TX	76102-0132	WORTH, TX 76102.

### **RECEIVED**

Carlsbad Current Argus.

JUN 02 2022

Holland & Hart LLP.

### Affidavit of Publication Ad # 0005257377 This is not an invoice

**HOLLAND & HART** POBOX 2208

SANTA FE, NM 87504

I, a legal clerk of the Carlsbad Current Argus, a newspaper published daily at the City of Carlsbad, in said county of Eddy, state of New Mexico and of general paid circulation in said county; that the same is a duly qualified newspaper under the laws of the State wherein legal notices and advertisements may be published; that the printed notice attached hereto was published in the regular and entire edition of said newspaper and not in supplement thereof in editions dated as follows:

05/17/2022

Legal Clerk

Subscribed and sworn before me this May 17, 2022:

State of WI, County of Brown

NOTARY PUBLIC

My commission expires

Ad # 0005257377 PO #: 22855 # of Affidavits1

This is not an invoice

KATHLEEN ALLEN Notary Public State of Wisconsin

BEFORE THE OIL CONSERVATION DIVISION
Santa Fe, New Mexico
Exhibit No. F
Submitted by: Redwood Operating LLC
Hearing Date: July 7, 2022
Case No. 22855

STATE OF NEW MEXICO ENERGY, MINERALS AND NATURAL RESOURCES DEPART-MENT OIL CONSERVATION DIVI-SION SANTA FE, NEW MEXICO

MENT OIL CONSERVATION DIVISION SANTA FE, NEW MEXICO

The State of New Mexico, Energy Minerals and Natural Resources Department, Oil Conservation Division ("Division") hereby gives notice that the Division will hold public hearings before a hearing examiner on the following case. During the COVID-19 Public Health Emergency, state buildings are closed to the public and Division hearings will be conducted remotely. The public hearing for the following case will be electronic and conducted remotely. The hearing will be conducted on Thursday, June 2, 2022, beginning at 8:15 a.m. To participate in the electronic hearing, see the instructions posted below. The docket may be viewed at https://www.emord.nm.gov/ocd/hearing-info/or obtained from Marlene Salvidrez, at Marlene.Salvidrez@state.nm.us. Documents filled in the case may be viewed at https://bocdimage.emnrd.nm.gov/Imaging/Default.aspx. If you are an individual with a disability who needs a reader, amplifier, qualified sign language interpreter, or other form of auxiliary aid or service to attend or participate in a hearing, contact Marlene Salvidrez at Marlene Salvidrez@state.nm.us, or the New Mexico Relay Network at 1-600-659-1779, no later than May 22, 2022.

Persons may view and participate in the hearings through the following link:

https://nmemnrd.webex.com/nm emrrd/onstage/g.php?MTID=e5 d4dc968d44b04fb315a668f626e 0591

Event number: 2481 803 6002 Event password: : SvuQUiw73bi

Join by video: 24818036002@nm emnrd.webex.com You can also dial 173.243.2.68 and enter your meeting number Numeric Password: 156446

Join by audio: 1-844-992-4726 United States Toll Free Access code: 2481 803 6002

STATE OF NEW MEXICO TO: All named parties and persons having any right, title, interest or claim in the following case and notice to the public.

(NOTE: All land descriptions herein refer to the New Mexico Principal Meridian whether or not so stated.)

To: All interest owners subject to pooling proceedings, including: Sabinal Energy Operating, LLC; Hoya Energy LP; Sara Johnson, her heirs and devisees; Paige Huckaby, her heirs and devisees; Nikki Worley, his or her heirs and devisees; HTI Resources Inc.; First National Bank of Roswell, Trustee under the Living Trust of Laura Lynn DeBardeleben; EOG Resources, Inc.; Chalfant Operating, Inc.; Justin & Sara Nine, their heirs and devisees; Tim & Tashina Lilley, their heirs and devisees; Marc & Lisa Lilley, their heirs and devisees; BMD Exploration LLC; Christopher Scan Elphick, his heirs and devisees; Dowden Barrett Man, his heirs and devisees; Liana Darlene Pearson, her heirs and devisees; Ronald Melvin Rogers, his heirs and devisees; Ronald Melvin Rogers, his heirs and devisees; Ronald Melvin Rogers, his heirs and devisees; FlatRock Royalties LLC; Howard

Swearingen, his heirs and devisees; Robert Swearingen, his heirs and devisees; EnCore Permian Holdings LP; PetroLima LLC; Craig & Sheryl Collins, their heirs and devisees; Dorado Petroleum LLC; Kenneth W. Brown, his heirs and devisees; John A Brown, his heirs and devisees; Donid B Brown, his heirs and devisees; David B Brown, his heirs and devisees; Energy LLC; Anthony Moschetto, Trustee of the Anthony Louis Moschetto Revocable Trust dated July 13, 2018; George Richardson, his heirs and devisees; Margaret Mehl, her heirs and devisees; Margaret Mehl, her heirs and devisees; Dale Morgan Richardson, his heirs and devisees; Harry J Richardson, his heirs and devisees; Ranchito AD4, LP; Mason Oaks Energy, LLC; Donna Phillips, her heirs and devisees; Ranchito her heirs and devisees; Ranchito AD4, LP; Mason Oaks Energy, LLC; Donna Phillips, her heirs and devisees; Ranchito her heirs and devisees; Ranchito her heirs and devisees; Ronald Peaco, his heirs and devisees; Ronald Peaco, his heirs and devisees; Ronald Peaco, his heirs and devisees; Rebecca Ann Rother & Robert Albert Major, Co-Trustees of the John Charles and devisees; Rabert Albert Major, Co-Trustees of the John Charles and Gevisees; Allert Major, Co-Trustees of the John Charles and Gevisees; Application of Rebused Casetter Her for the Peace of Rebused

A Collier, his heirs and devisees.

Case No. 22855: Application of Redwood Operating LLC for compulsory pooling, Eddy County, New Mexico. Applicant in the above-styled cause seeks an order pooling all uncommitted interests in a 160-acre, more or less, horizontal well spacing unit in the Yeso formation comprised of the N/2 N/2 of Section 11, Township 18 South, Range 26 East, NMPM, Eddy County, New Mexico. Applicant proposes to initially dedicate the above-referenced spacing unit to the Brainard 11 #2H well and the Brainard 11 #2H well and the Brainard 11 #2H well, both of which are to be horizontally drilled from a surface location in the NW/4 NW/4 (Unit D) of Section 12, Township 18 South, Range 26 East, to bottom hole locations in the NW/4 NW/4 (Unit D) of Section 11, Township 18 South, Range 26 East, Also to be considered will be the cost of crilling and completing said wells and the allocation of the cost thereof, actual operating costs, charges for supervision, designation of applicant as operator of the wells, and a 200% charge for risk involved in drilling said wells. Said area is located approximately 9 miles south of Artesia, New Mexico.

15257377, Current Argus, May 17, 2022

### Carlsbad Current Argus:

### Affidavit of Publication Ad # 0005304578 This is not an invoice

HOLLAND AND HART POBOX 2208

SANTA FE, NM 87504

I, a legal clerk of the Carlsbad Current Argus, a newspaper published daily at the City of Carlsbad, in said county of Eddy, state of New Mexico and of general paid circulation in said county; that the same is a duly qualified newspaper under the laws of the State wherein legal notices and advertisements may be published; that the printed notice attached hereto was published in the regular and entire edition of said newspaper and not in supplement thereof in editions dated as follows:

06/19/2022

Subscribed and sworn before me this June 19, 2022:

State of WI, County of Brown NOTARY PUBLIC

My commission expires

Ad # 0005304578 PO #: Case No. 22855 # of Affidavits 1

This is not an invoice

KATHLEEN ALLEN Notary Public State of Wisconsin STATE OF NEW MEXICO ENERGY, MINERALS AND NATURAL RESOURCES DEPARTMENT OIL CONSERVATION DIVISION SANTA FE, NEW MEXICO

The State of New Mexico, Energy Minerals and Natural Resources Department, Oil Conservation Division ("Division") hereby gives notice that the Division will hold public hearings before a hearing examiner on the following case. During the COVID-19 Public Health Emergency, state buildings are closed to the public and Division hearings will be conducted remotely. The public hearing for the following case will be electronic and conducted remotely. The public hearing will be conducted on Thursday, July 7, 2022, beginning at 8:15 a.m. To participate in the electronic hearing, see the instructions posted below. The docket may be viewed at https://www.emnrd.nm.gov/ocd/hearing-info/ or obtained from Marlene Salvidrez@state.nm.us. Documents filed in the case may be viewed at https://ocdimage.emnrd.nm.gov/maging/Default.aspx. If you are an individual with a disability who needs a reader, amplifier, qualified sign language interpreter, or other form of auxiliary aid or service to attend or participate in a hearing, contact Marlene Salvidrez@state.nm.us, or the New Mexico Relay Network at 1-800-659-1779, no later than June 27, 2022.

Persons may view and participate in the hearings through the following link:

https://nmemnrd.webex.com /nmemnrd/onstage/g.php?M TID=e29a55db1164da76e4e 10cd24585779e8

Event number: 2498 639 5029 Event password: K3bNFEgdM98

Join by video: 24986395029 @nmemnrd.webex.com You can also dial 173.243.2.68 and enter your meeting number Numeric Password: 507711

Join by audio: 1-844-992-4726 United States Toll Free Access code: 2498 639 502

STATE OF NEW MEXICO TO: All named parties and persons having any right, title, interest or claim in the following case and notice to the public.

(NOTE: All land descriptions herein refer to the New Mexico Principal Meridian whether or not so stated.)

To: All interest owners subject to pooling proceedings, including: Kristi Jones, Trustee of the Evalyn Swearingen Testamentary John Evans Richardson, his heirs and devisees; Carrie Denise Hall, her heirs and devisees; Gerri Lynn Gray, his or her heirs and devisees; and Karen M. Bohannon, her heirs and devisees.

Case No. 22855: Application of Redwood Operating LLC for compulsory pooling, Eddy County, New Mexico. Applicant in the above-styled cause seeks an order pooling all uncommitted interests in a 160-acre, more or less, horizontal well spacing unit in the Yeso formation comprised of the N/2 N/2 of Section 11, Township 18 South, Range 26 East, NMPM, Eddy County, New Mexico. Applicant proposes to initially dedicate the above-referenced spacing unit to the Brainard 11 #2H well and the Brainard 11 #3H well, both of which are to be horizontally drilled from a surface location in the NW/4 NW/4 (Unit D) of Section 12, Township 18 South, Range 26 East, to bottom hole locations in the NW/4 NW/4 (Unit D) of Section 11, Township 18 South, Range 26 East. Also to be considered will be the cost of drilling and completing said wells and the allocation of the cost thereof, actual operating costs, charges for supervision, designation of applicant as operator of the wells, and a 200% charge for risk involved in drilling said wells. Said area is located approximately 9 miles south of Artesia, New Mexico. #5304578, Current Argus, June 19, 2022