## STATE OF NEW MEXICO DEPARTMENT OF ENERGY, MINERALS AND NATURAL RECOURCES OIL CONSERVATION DIVISION

APPLICATION OF COLGATE OPERATING, LLC TO POOL ADDITIONAL INTERESTS UNDER ORDER NO. R-22280 LEA COUNTY, NEW MEXICO

CASE NO. 23152 ORDER NO. R-22280

#### **EXHIBIT INDEX**

Exhibit A	Self-Affirmed Statement of Travis Macha
A-1	Application & Proposed Notice of Hearing
A-2	Order No. 22280
A-3	Plat of Tracts, Ownership Interests, Uncommitted Interests to be Pooled
A-4	Sample Communitization Agreement
A-5	Chronology of Contact
Exhibit B	Self-Affirmed Statement of Dana S. Hardy
B-1	Sample Notice Letter to All Interested Parties
B-2	Chart of Notice to All Interested Parties and Certified Mail Receipts
B-3	Affidavit of Publication for October 18, 2022

## STATE OF NEW MEXICO DEPARTMENT OF ENERGY, MINERALS AND NATURAL RESOURCES OIL CONSERVATION DIVISION

APPLICATION OF COLGATE OPERATING, LLC TO POOL ADDITIONAL INTERESTS UNDER ORDER NO. R-22280, LEA COUNTY, NEW MEXICO

CASE NO. 23152 ORDER NO. R-22280

### SELF-AFFIRMED STATEMENT OF TRAVIS MACHA

- 1. I am a Senior Landman of Colgate Operating, LLC ("Colgate"). I am over 18 years of age, have personal knowledge of the matters addressed herein, and am competent to provide this Self-Affirmed Statement. I have previously testified before the New Mexico Oil Conservation Division ("Division"), and my credentials as an expert in petroleum land matters were accepted and made a matter of record.
- 2. I am familiar with the land matters involved in this case. Copies of the application and proposed hearing notice are attached as **Exhibit A-1**.
- 3. None of the parties proposed to be pooled in this case indicated opposition to this matter proceeding by affidavit, therefore I do not expect any opposition at hearing.
- 4. On September 26, 2022, the Division issued Order No. R-22280 "(Order") in Case No. 22791, which pooled uncommitted interests in the Wolfcamp formation underlying a standard horizontal spacing unit comprised of the E/2 E/2 of Sections 18 and 19, Township 20 South, Range 34 East, Lea County, New Mexico ("Unit"). The Order further dedicated the Unit to the Batman Fed Com 204H well ("Well") and designated Colgate as operator of the Unit and Well.
  - 5. A copy of the Order is attached as **Exhibit A-2**.

Colgate Operating, LLC Case No. 23152 Exhibit A

- 6. Since the Order was entered, Colgate has identified additional uncommitted interests in the Unit that have not been pooled under the terms of the Order. In this case, Colgate is only seeking to pool record title owners.
- 7. **Exhibit A-3** provides a plat of the tracts included in the Unit, identifies the interests in each tract, and identifies the additional uncommitted interests to be pooled under the terms of the Order, which are highlighted in yellow. The additional interest owners to be pooled are locatable in that Colgate believes it has valid addresses for them. To locate contact information for these parties, I searched public county records and databases and conducted internet searches using various search engines.
- 8. **Exhibit A-4** is a sample communitization agreement letter that I sent to the additional parties to be pooled under the terms of the Order.
- 9. In my opinion, Colgate made a good-faith effort to reach voluntary joinder as indicated by the chronology of contact described in **Exhibit A-5**.
- 10. Colgate requests the additional uncommitted interests to be pooled under the terms of the Order.
- 11. In my opinion, the granting of Colgate's application would serve the interests of conservation and prevention of waste.
- 12. The attached exhibits were either prepared by me of under my supervision or were compiled from company business records.
- 13. I understand this Self-Affirmed Statement will be used as written testimony in the subject cases. I affirm that my testimony above is true and correct and it made under penalty of perjury under the laws of the State of New Mexico. My testimony is made as of the date handwritten next to my signature below.

Travis Macha

10-18-22

Date

STATE OF NEW MEXICO
DEPARTMENT OF ENERGY, MINERALS AND NATURAL RESOURCES
OIL CONSERVATION DIVISION

APPLICATION OF COLGATE OPERATING, LLC TO POOL ADDITIONAL INTERESTS UNDER ORDER NO. R-22280, LEA COUNTY, NEW MEXICO.

**CASE NO. 23152 ORDER NO. R-22280** 

#### **APPLICATION**

Pursuant to NMSA § 70-2-17, Colgate Operating, LLC ("Applicant") (OGRID No. 371449) files this application with the Oil Conservation Division ("Division") for the limited purpose of pooling additional uncommitted interests under the terms of Division Order No. R-22280. Applicant states the following in support of its application.

- 1. On September 26, 2022, the Division entered Order No. R-22280 ("Order") in Case No. 22791, which pooled all uncommitted interests in the Wolfcamp formation underlying a standard horizontal spacing unit comprised of the E/2 E/2 of Sections 18 and 19, Township 20 South, Range 34 East, Lea County, New Mexico ("Unit"). The Order further dedicated the Unit to the Batman Fed Com 204H well ("Well") and designated Applicant as operator of the Unit and Well.
- 2. Since the Order was entered, Applicant has identified additional interests in the Unit that have not been pooled under the terms of the Order.
- 3. Applicant has undertaken diligent, good-faith efforts to obtain voluntary agreements from the additional interest owners but has been unable to obtain voluntary agreements from the owners.

Colgate Operating, LLC Case No. 23152 Exhibit A-1 4. In order to allow Applicant to obtain its just and fair share of the oil and gas underlying the subject lands, the additional interests should be pooled into the Unit pursuant to the terms of the Order.

WHEREFORE, Applicant requests this application be set for hearing before an Examiner of the Division on November 3, 2022, and, after notice and hearing, the Division pool the additional uncommitted interests into the Unit pursuant to the terms of Division Order No. R-22280.

Respectfully submitted,

HINKLE SHANOR LLP

/s/ Dana S. Hardy

Dana S. Hardy Jaclyn M. McLean Yarithza Peña P.O. Box 2068 Santa Fe, NM 87504-2068 Phone: (505) 982-4554 Facsimile: (505) 982-8623

dhardy@hinklelawfirm.com jmclean@hinklelawfirm.com ypena@hinklelawfirm.com

Counsel for Colgate Operating, LLC

**Application of Colgate Operating, LLC To Pool Additional Interests Under Order No. R-22280, Lea County, New Mexico.** Applicant seeks an order pooling additional uncommitted interests under the terms of Division Order No. R-22280. Order No R-22280 ("Order") pooled all uncommitted interests in the Wolfcamp formation underlying a standard horizontal spacing unit comprised of the E/2 E/2 of Sections 18 and 19, Township 20 South, Range 34 East, Lea County, New Mexico ("Unit"). The Order further dedicated the Unit to the Batman Fed Com 204H well ("Well") and designated Applicant as operator of the Unit and Well. Since entry of the Order, Applicant has identified additional interests in the Unit that should be pooled under the terms of the Order. The Well is located approximately 27.62 miles southwest of Hobbs, New Mexico.

## STATE OF NEW MEXICO ENERGY, MINERALS AND NATURAL RESOURCES DEPARTMENT OIL CONSERVATION DIVISION

IN THE MATTER OF APPLICATION FOR COMPULSORY POOLING SUBMITTED BY COLGATE OPERATING, LLC

CASE NO. 22791 ORDER NO. R-22280

#### <u>ORDER</u>

The Director of the New Mexico Oil Conservation Division ("OCD"), having heard this matter through a Hearing Examiner on June 2, 2022, and after considering the testimony, evidence, and recommendation of the Hearing Examiner, issues the following Order.

#### FINDINGS OF FACT

- 1. Colgate Operating, LLC ("Operator") submitted an application ("Application") to compulsory pool the uncommitted oil and gas interests within the spacing unit ("Unit") described in Exhibit A. The Unit is expected to be a standard horizontal spacing unit. 19.15.16.15(B) NMAC. Operator seeks to be designated the operator of the Unit.
- 2. Operator will dedicate the well(s) described in Exhibit A ("Well(s)") to the Unit.
- 3. Operator proposes the supervision and risk charges for the Well(s) described in Exhibit A.
- 4. Operator identified the owners of uncommitted interests in oil and gas minerals in the Unit and provided evidence that notice was given.
- 5. The Application was heard by the Hearing Examiner on the date specified above, during which Operator presented evidence through affidavits in support of the Application. No other party presented evidence at the hearing.

#### **CONCLUSIONS OF LAW**

- 6. OCD has jurisdiction to issue this Order pursuant to NMSA 1978, Section 70-2-17.
- 7. Operator is the owner of an oil and gas working interest within the Unit.
- 8. Operator satisfied the notice requirements for the Application and the hearing as required by 19.15.4.12 NMAC.
- 9. OCD satisfied the notice requirements for the hearing as required by 19.15.4.9 NMAC.
- 10. Operator has the right to drill the Well(s) to a common source of supply at the

Colgate Operating, LLC Case No. 23152 Exhibit A-2

- depth(s) and location(s) in the Unit described in Exhibit A.
- 11. The Unit contains separately owned uncommitted interests in oil and gas minerals.
- 12. Some of the owners of the uncommitted interests have not agreed to commit their interests to the Unit.
- 13. The pooling of uncommitted interests in the Unit will prevent waste and protect correlative rights, including the drilling of unnecessary wells.
- 14. This Order affords to the owner of an uncommitted interest the opportunity to produce his just and equitable share of the oil or gas in the pool.

#### **ORDER**

- 15. The uncommitted interests in the Unit are pooled as set forth in Exhibit A.
- 16. The Unit shall be dedicated to the Well(s) set forth in Exhibit A.
- 17. Operator is designated as operator of the Unit and the Well(s).
- 18. If the location of a well will be unorthodox under the spacing rules in effect at the time of completion, Operator shall obtain the OCD's approval for a non-standard location in accordance with 19.15.16.15(C) NMAC.
- 19. The Operator shall commence drilling the Well(s) within one year after the date of this Order, and complete each Well no later than one (1) year after the commencement of drilling the Well.
- 20. This Order shall terminate automatically if Operator fails to comply with Paragraph 19 unless Operator obtains an extension by amending this Order for good cause shown.
- 21. The infill well requirements in 19.15.13.9 NMAC through 19.15.13.12 NMAC shall be applicable.
- 22. Operator shall submit each owner of an uncommitted working interest in the pool ("Pooled Working Interest") an itemized schedule of estimated costs to drill, complete, and equip the well ("Estimated Well Costs").
- 23. No later than thirty (30) days after Operator submits the Estimated Well Costs, the owner of a Pooled Working Interest shall elect whether to pay its share of the Estimated Well Costs or its share of the actual costs to drill, complete and equip the well ("Actual Well Costs") out of production from the well. An owner of a Pooled Working Interest who elects to pay its share of the Estimated Well Costs shall render payment to Operator no later than thirty (30) days after the expiration of the election period, and shall be liable for operating costs, but not risk charges, for the

CASE NO. 22791 ORDER NO. R-22280

Page 2 of 6

well. An owner of a Pooled Working Interest who fails to pay its share of the Estimated Well Costs or who elects to pay its share of the Actual Well Costs out of production from the well shall be considered to be a "Non-Consenting Pooled Working Interest."

- 24. No later than one hundred eighty (180) days after Operator submits a Form C-105 for a well, Operator shall submit to each owner of a Pooled Working Interest an itemized schedule of the Actual Well Costs. The Actual Well Costs shall be considered to be the Reasonable Well Costs unless an owner of a Pooled Working Interest files a written objection no later than forty-five (45) days after receipt of the schedule. If an owner of a Pooled Working Interest files a timely written objection, OCD shall determine the Reasonable Well Costs after public notice and hearing.
- 25. No later than sixty (60) days after the expiration of the period to file a written objection to the Actual Well Costs or OCD's order determining the Reasonable Well Costs, whichever is later, each owner of a Pooled Working Interest who paid its share of the Estimated Well Costs shall pay to Operator its share of the Reasonable Well Costs that exceed the Estimated Well Costs, or Operator shall pay to each owner of a Pooled Working Interest who paid its share of the Estimated Well Costs its share of the Estimated Well Costs that exceed the Reasonable Well Costs.
- 26. The reasonable charges for supervision to drill and produce a well ("Supervision Charges") shall not exceed the rates specified in Exhibit A, provided however that the rates shall be adjusted annually pursuant to the COPAS form entitled "Accounting Procedure-Joint Operations."
- 27. No later than within ninety (90) days after Operator submits a Form C-105 for a well, Operator shall submit to each owner of a Pooled Working Interest an itemized schedule of the reasonable charges for operating and maintaining the well ("Operating Charges"), provided however that Operating Charges shall not include the Reasonable Well Costs or Supervision Charges. The Operating Charges shall be considered final unless an owner of a Pooled Working Interest files a written objection no later than forty-five (45) days after receipt of the schedule. If an owner of a Pooled Working Interest files a timely written objection, OCD shall determine the Operating Charges after public notice and hearing.
- 28. Operator may withhold the following costs and charges from the share of production due to each owner of a Pooled Working Interest who paid its share of the Estimated Well Costs: (a) the proportionate share of the Supervision Charges; and (b) the proportionate share of the Operating Charges.
- 29. Operator may withhold the following costs and charges from the share of production due to each owner of a Non-Consenting Pooled Working Interest: (a) the proportionate share of the Reasonable Well Costs; (b) the proportionate share

- of the Supervision and Operating Charges; and (c) the percentage of the Reasonable Well Costs specified as the charge for risk described in Exhibit A.
- 30. Operator shall distribute a proportionate share of the costs and charges withheld pursuant to paragraph 29 to each Pooled Working Interest that paid its share of the Estimated Well Costs.
- 31. Each year on the anniversary of this Order, and no later than ninety (90) days after each payout, Operator shall provide to each owner of a Non-Consenting Pooled Working Interest a schedule of the revenue attributable to a well and the Supervision and Operating Costs charged against that revenue.
- 32. Any cost or charge that is paid out of production shall be withheld only from the share due to an owner of a Pooled Working Interest. No cost or charge shall be withheld from the share due to an owner of a royalty interests. For the purpose of this Order, an unleased mineral interest shall consist of a seven-eighths (7/8) working interest and a one-eighth (1/8) royalty interest.
- 33. Except as provided above, Operator shall hold the revenue attributable to a well that is not disbursed for any reason for the account of the person(s) entitled to the revenue as provided in the Oil and Gas Proceeds Payment Act, NMSA 1978, Sections 70-10-1 *et seq.*, and relinquish such revenue as provided in the Uniform Unclaimed Property Act, NMSA 1978, Sections 7-8A-1 *et seq.*
- 34. The Unit shall terminate if (a) the owners of all Pooled Working Interests reach a voluntary agreement; or (b) the well(s) drilled on the Unit are plugged and abandoned in accordance with the applicable rules. Operator shall inform OCD no later than thirty (30) days after such occurrence.
- 35. OCD retains jurisdiction of this matter for the entry of such orders as may be deemed necessary.

STATE OF NEW MEXICO
OUT CONSERVATION DIVISION
ADRIENNE SANDOVAL

**DIRECTOR** AES/jag

Date: 9/26/2022

#### Exhibit A

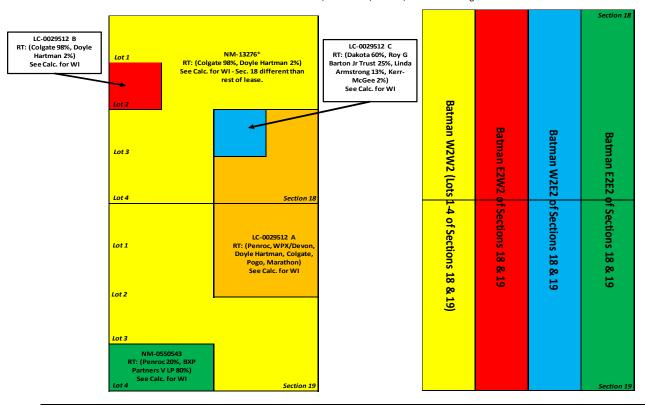
ALL INFORMATION IN THE APPLICATION MUST BE SUPPORTED BY SIGNED AFFIDAVITS								
Case No.:	22791							
Hearing Date:	6/2/2022							
Applicant	Colgate Operating, LLC							
Designated Operator & OGRID	371449							
Applicant's Counsel	Hinkle Shanor LLP							
Case Title	Application of Colgate Operating, LLC for Compulsory Pooling, Lea							
case fille	County, New Mexico							
Entries of Appearance/Intervenors	XTO Energy, Inc., Fasken Oil & Ranch Ltd.							
Well Family	Batman Fed Com							
Formation/Pool								
Formation Name(s) or Vertical Extent	Wolfcamp Formation							
Primary Product (Oil or Gas)	Oil							
Pooling this vertical extent	Wolfcamp Formation							
Pool Name and Pool Code	WC-025 G-08 S203429P; Wolfamp Pool (98247)							
Well Location Setback Rules	Standard							
Spacing Unit Size	320							
Spacing Unit								
Type (Horizontal/Vertical)	Horizontal							
Size (Acres)	320							
Building Blocks	quarter-quarter							
Orientation	North/South							
Description: TRS/County	E/2 E/2 of Sections 18 and 19, Township 20 South, Range 34 East, Le							
bescription. They county	County, New Mexico							
Standard Horizontal Well Spacing Unit (Y/N), If No, describe	Yes							
Other Situations	163							
Depth Severance: Y/N. If yes, description	No							
Proximity Tracts: If yes, description	No							
Proximity Defining Well: if yes, description	N/A							
Well(s)	IVA							
Name & API (if assigned), surface and bottom hole location,	Add wells as needed							
footages, completion target, orientation, completion status								
(standard or non-standard)								
Well#1	Batman Fed Com 204H (API # pending)							
	SHL: 206' FNL & 1255' FEL, Unit A, Section 18, T20S-R34E							
	BHL: 10' FSL & 330' FEL, Unit P, Section 19, T20S-R34E							
	Completion Target: Wolfcamp (Approx. 11,054' TVD)							
	Well Orientation: North to South							
Horizontal Well First and Last Take Points	Exhibit A-2							
Completion Target (Formation, TVD and MD)	Exhibit A-4							
AFE Capex and Operating Costs								
Drilling Supervision/Month \$	\$8,000.00							
Production Supervision/Month \$	\$800.00							
Justification for Supervision Costs	Exhibit A							
Requested Risk Charge	200%							
Notice of Hearing								
Proposed Notice of Hearing	Exhibit A-1							
Proof of Mailed Notice of Hearing (20 days before hearing)	Exhibit C-2							
Proof of Published Notice of Hearing (10 days before hearing)	Exhibit C-3							
Ownership Determination								

Received by OCD: 5/31/2022 11:54:26 AM	Page 4 of 12
Tract List (including lease numbers & owners)	Exhibit A-3
Pooled Parties (including ownership type)	Exhibit A-3
Unlocatable Parties to be Pooled	Exhibit A-3
Ownership Depth Severance (including percentage above &	
below)	N/A
Joinder	
Sample Copy of Proposal Letter	Exhibit A-4
List of Interest Owners (ie Exhibit A of JOA)	Exhibit A-3
Chronology of Contact with Non-Joined Working Interests	Exhibit A-5
Overhead Rates In Proposal Letter	Exhibit A-4
Cost Estimate to Drill and Complete	Exhibit A-4
Cost Estimate to Equip Well	Exhibit A-4
Cost Estimate for Production Facilities	Exhibit A-4
Geology	
Summary (including special considerations)	Exhibit B
Spacing Unit Schematic	Exhibit B-3
Gross Isopach	N/A
Well Orientation (with rationale)	Exhibit B
Target Formation	Exhibit B
HSU Cross Section	Exhibit B-5, B-6
Depth Severance Discussion	N/A
Forms, Figures and Tables	
C-102	Exhibit A-2
Tracts	Exhibit A-3
Summary of Interests, Unit Recapitulation (Tracts)	Exhibit A-3
General Location Map (including basin)	Exhibit B-2
Well Bore Location Map	Exhibit B-3
Structure Contour Map - Subsea Depth	Exhibit B-4
Cross Section Location Map (including wells)	Exhibit B-3
Cross Section (including Landing Zone)	Exhibit B-5, B-6
Additional Information	Special Provisions - See Exhibit A, Paragraph 14
CERTIFICATION: I hereby certify that the information	
provided in this checklist is complete and accurate.	
Printed Name (Attorney or Party Representative):	Dana S. Hardy
Signed Name (Attorney or Party Representative):	/s/ Dana S. Hardy
Date:	5/31/2022

Released to Imaging: 5/31/2022 12:35:20 PM

#### Land Exhibit: E2E2 - Batman Federal Com (WOLFCAMP)

Section 18 & 19: E2E2, T20S-R34E, Lea Co., NM - Containing 320.00 Acres



#### Owners pooled via 11/3/2022 Hearing

		Docume	ents Sent	
Owner	Pooling?	Proposal	<b>Com Agmt</b>	Notes
Doyle Hartman	Υ	N	Υ	Record Title Only - Yet to Sign Com Agreement
Lerwick Ltp	Υ	N	Υ	Record Title Only - Yet to Sign Com Agreement
Khody Land & Minerals Co.	Υ	Ν	Υ	Record Title Only - Yet to Sign Com Agreement

#### Owners Covered via 6/2/2022 Hearing

		Docume	nts Sent		
Owner	Pooling?	Proposal	JOA	Certified Mail Number	Notes
Colgate Production, LLC	N/A	Υ	Υ	N/A	
XTO Holdings, LLC	Υ	Υ	Υ	7021 2720 0001 4876 7554	
Marathon Oil Permian	Υ	Υ	Υ	7021 2720 0001 4876 7653	
Devon Energy Prod. Co.	Υ	Υ	Υ	7021 2720 0001 4876 7691	
Fasken Land & Minerals	N	Υ	Υ	7021 2720 0001 4876 7639	All documents executed
Mizel Resources, A Trust	Υ	Υ	Υ	7021 2720 0001 4876 7561	Indicated participation - may remove from application
Yosemite Creek O&G	Υ	Υ	Υ	7021 2720 0001 4876 7608	Indicated participation - may remove from application
Tierra Media Resources	Υ	Υ	Υ	7021 2720 0001 4876 7776	In process of signing JOA - may remove from application
Pogo Resources	Υ	Υ	Υ	7021 2720 0001 4876 7684	Title Issue
Southwest Royalties	Υ	Υ	Υ	7021 2720 0001 4876 7806	Signed AFEs, Not JOA or Coms
Larry Nermyr	Υ	Υ	Υ	7021 2720 0001 4876 7646	
Ruth Sutton	Υ	Υ	Υ	7021 2720 0001 4876 7578	UNLOCATABLE
Grey Wolf Land	N	Υ	Υ	7021 2720 0001 4876 7677	All documents executed
Penroc Oil Corp	Υ	N	N	7021 2720 0000 2076 9928	Record Title Only - Yet to Sign Com Agreement
BXP Partners V LP	Υ	N	N	7021 2720 0000 2076 9942	Record Title Only - Yet to Sign Com Agreement
WPX Energy Permian LLC	Υ	N	N	7021 2720 0000 2076 9935	Record Title Only - Yet to Sign Com Agreement
Dakota Resources	Υ	N	N	7021 2720 0000 2076 9881	Record Title Only - Yet to Sign Com Agreement
Roy G Barton Jr Trust	Υ	N	N	7021 2720 0000 2076 9898	Record Title Only - Yet to Sign Com Agreement
Linda Armstrong	Υ	N	N	7021 2720 0000 2076 9904	Record Title Only - Yet to Sign Com Agreement
Kerr-Mcgee Oil & Gas	Υ	N	N	7021 2720 0000 2076 9911	Record Title Only - Yet to Sign Com Agreement

<sup>\*</sup>Please Note Oxy USA, Inc. has assigned all rights and interest unto Colgate Production, LLC. Record title transfers are processing with the BLM

Offered JOA Basis - (1280.32 Gross Acres) - Leasehold interest pursuant to County Chain of Title														
Tract	<b>Gross Acres</b>	Colgate	Fasken	хто	Marathon	Mizel	Yosemite	<b>Grey Wolf</b>	Tierra Media	Pogo	Southwest	Nermyer	Sutton	Devon
Sec 18: SWNW, S2NE	120	19.086%	24.500%	49.000%	0.760%	3.063%	3.063%	0.016%	0.000%	0.245%	0.245%	0.016%	0.008%	0.000%
Sec 18: Lot 1, N2NE, NENW	160	19.086%	24.500%	49.000%	0.760%	3.063%	3.063%	0.016%	0.000%	0.245%	0.245%	0.016%	0.008%	0.000%
Sec 18: SESW, NESE	80	0.711%	0.000%	88.000%	10.760%	0.000%	0.000%	0.016%	0.490%	0.000%	0.000%	0.016%	0.008%	0.000%
Sec 18: Lots 3-4, E2SW	160.03	0.961%	0.000%	98.000%	0.510%	0.000%	0.000%	0.016%	0.490%	0.000%	0.000%	0.016%	0.008%	0.000%
Sec 18: NWSE	40	0.711%	0.000%	98.000%	0.760%	0.000%	0.000%	0.016%	0.000%	0.245%	0.245%	0.016%	0.008%	0.000%
Sec 18: Lot 2	40.01	19.086%	24.500%	49.000%	0.760%	3.063%	3.063%	0.016%	0.000%	0.245%	0.245%	0.016%	0.008%	0.000%
Sec 18: SESE	40	3.200%	0.000%	76.670%	18.368%	0.000%	0.000%	0.052%	1.632%	0.000%	0.000%	0.052%	0.026%	0.000%
Sec 19: Lot 3, NWSW, SENW	120.08	98.711%	0.000%	0.000%	0.760%	0.000%	0.000%	0.016%	0.490%	0.000%	0.000%	0.008%	0.008%	0.000%
Sec 19: Lots 1, 2, NENW, N2SE, SESE, SWSE	280.09	0.711%	0.000%	58.800%	0.760%	0.000%	0.000%	0.016%	0.490%	0.000%	0.000%	0.008%	0.008%	39.200%
Sec 19: NE	160	90.000%	0.000%	10.000%	0.000%	0.000%	0.000%	0.000%	0.000%	0.000%	0.000%	0.000%	0.000%	0.000%
Sec 19: Lot 4, SESW	80.11	0.000%	0.000%	0.000%	100.000%	0.000%	0.000%	0.000%	0.000%	0.000%	0.000%	0.000%	0.000%	0.000%
TOTAL	1280.32													

Tract Contractual Interest Pursuant to previous Farmout and Joint Operating Agreements														
Tract	Gross Acres	Colgate	Fasken	XTO	Marathon	Mizel	Yosemite	Grey Wolf	Tierra Media	Pogo	Southwest	Nermyer	Sutton	Devon
Sec 18: All	640.04	19.086%	24.500%	46.083%	3.677%	3.063%	3.063%	0.016%	0.016%	0.245%	0.245%	0.016%	0.008%	0.000%
Sec 19: Lot 3, NWSW, SENW	120.08	98.711%	0.000%	0.000%	0.760%	0.000%	0.000%	0.016%	0.490%	0.000%	0.000%	0.008%	0.008%	0.000%
Sec 19: Lots 1, 2, NENW, N2SE, SESE, SWSE	280.09	0.711%	0.000%	58.800%	0.760%	0.000%	0.000%	0.016%	0.490%	0.000%	0.000%	0.008%	0.008%	39.200%
Sec 19: NE	160	90.000%	0.000%	10.000%	0.000%	0.000%	0.000%	0.000%	0.000%	0.000%	0.000%	0.000%	0.000%	0.000%
Sec 19: Lot 4, SESW	80.11	0.000%	0.000%	0.000%	100.000%	0.000%	0.000%	0.000%	0.000%	0.000%	0.000%	0.000%	0.000%	0.000%
TOTAL	1280.32													

Batman E2E2 Unit Capitulation Summary (Taking into account all prior Agreements)														
Tract	Gross Acres	Colgate	Fasken	XTO	Marathon	Mizel	Yosemite	Grey Wolf	Tierra Media	Pogo	Southwest	Nermyer	Sutton	Devon
Batman 1280.32 Acre JOA Offering	1280.32	30.202%	12.248%	37.150%	8.333%	1.531%	1.531%	0.013%	0.161%	0.122%	0.122%	0.010%	0.006%	8.576%
Batman E2E2 AS-POOLED Unit	320	32.221%	12.250%	40.242%	2.029%	1.531%	1.531%	0.012%	0.130%	0.123%	0.123%	0.010%	0.006%	9.800%

Colgate Operating, LLC Case No. 23152 Exhibit A-3

Colgate Operating, LLC
Case No. 23152
Exhibit A-4

#### Federal Communitization Agreement

Contract No.	

THIS AGREEMENT entered into as of the 1<sup>st</sup> day of April, 2022, by and between the parties subscribing, ratifying, or consenting hereto, such parties being hereinafter referred to as "parties hereto."

#### WITNESSETH:

WHEREAS, the Act of February 25, 1920 (41 Stat. 437), as amended and supplemented, authorizes communitization or drilling agreements communitizing or pooling a Federal oil and gas lease, or any portion thereof, with other lands, whether or not owned by the United States, when separate tracts under such Federal lease cannot be independently developed and operated in conformity with an established well-spacing program for the field or area and such communitization or pooling is determined to be in the public interest; and

WHEREAS, the parties hereto own working, royalty or other leasehold interests, or operating rights under the oil and gas leases and lands subject to this agreement which cannot be independently developed and operated in conformity with the well-spacing program established for the field or area in which said lands are located; and

WHEREAS, the parties hereto desire to communitize and pool their respective mineral interests in lands subject to this agreement for the purpose of developing and producing communitized substances in accordance with the terms and conditions of this agreement:

NOW, THEREFORE, in consideration of the premises and the mutual advantages to the parties hereto, it is mutually covenanted and agreed by and between the parties hereto as follows:

1. The lands covered by this agreement (hereinafter referred to as "communitized area") are described as follows:

Township 20 South, Range 34 East:

Section 18: E/2E/2

Lea County, New Mexico

Township 20 South, Range 34 East:

Section 19: E/2E/2

Lea County, New Mexico

Containing **320.00** acres, and this agreement shall include only the Wolfcamp formation underlying said lands and the associated gaseous hydrocarbons hereafter referred to as "communitized substances," producible from such formation.

2. Attached hereto, and made a part of this agreement for all purposes is Exhibit "A", a plat designating the communitized area and, Exhibit "B", designating the operator of the communitized area and showing the acreage, percentage and

Released to Imaging: 11/1/2022 4:52:36 PM

ownership of oil and gas interests in all lands within the communitized area, and the authorization, if any, for communitizing or pooling any patented or fee lands within the communitized area.

- 3. The Operator of the communitized area shall be Colgate Operating, LLC, whose address is 300 N. Marienfeld Street, Suite 1000, Midland, Texas 79701. All matters of operations shall be governed by the operator under and pursuant to the terms and provisions of this agreement. A successor operator maybe designated by the owners of the working interest in the communitized area and four (4) executed copies of a designation of successor operator shall be filed with the Authorized Officer.
- 4. Operator shall furnish the Secretary of the Interior, or his authorized representative, with a log and history of any well drilled on the communitized area, monthly reports of operations, statements of oil and gas sales and royalties and such other reports as are deemed necessary to compute monthly the royalty due the United States, as specified in the applicable oil and gas operating regulations.
- 5. The communitized area shall be developed and operated as an entirety, with the understanding and agreement between the parties hereto that all communitized substances produced there from shall be allocated among the leaseholds comprising said area in the proportion that the acreage interest of each leasehold bears to the entire acreage interest committed to this agreement.

If the communitized area approved in this Agreement contains unleased Federal lands, the value of 1/8<sup>th</sup> or 12 ½ percent for the Federal lands, of the production that would be allocated to such Federal lands, described above, if such lands were leased, committed and entitled to participation, shall be payable as compensatory royalties to the Federal government. The remaining 7/8<sup>th</sup> should be placed into an escrow account set up by the operator. Parties to the Agreement holding working interest in committed leases within the applicable communitized area are responsible for such royalty payments on the volume of the production reallocated from the unleased Federal lands to their communitized tracts as set forth in Exhibit "B" attached hereto. The value of such production subject to the payment of said royalties shall be determined pursuant to the method set forth in 30 CFR Part 1206 for the unleased Federal lands. Payment of compensatory royalties on the production reallocated from the unleased Federal lands to the committed tracts within the communitized area shall fulfill the Federal royalty obligation for such production. Payment of compensatory royalties, as provided herein, shall accrue

from the date the committed tracts in the communitized area that includes unleased Federal land receive a production allocation, and shall be due and payable by the last day of the calendar month next following the calendar month of actual production. Payment due under this provision shall end when the Federal tract is leased or when production of communitized substances ceases within the communitized area and the Communitization Agreement is terminated, whichever occurs first.

Any party acquiring a Federal lease of the unleased Federal lands included in the communitized area established hereunder, will be subject to this Agreement as of the effective date of the Federal leases to said party (ies). Upon issuance of the Federal lease and payment of its proportionate cost of the well, including drilling, completing and equipping the well, the acquiring party (ies) shall own the working interest described in the Tract, as described on Exhibit "B", and shall have the rights and obligations of said working interest as to the effective date of the Federal Lease.

- 6. The royalties payable on communitized substances allocated to the individual leases comprising the communitized area and the rentals provided for in said leases shall be determined and paid on the basis prescribed in each of the individual leases. Payments of rentals under the terms of leases subject to this agreement shall not be affected by this agreement except as provided for under the terms and provisions of said leases or as may herein be otherwise provided. Except as herein modified and changed, the oil and gas leases subject to this agreement shall remain in full force and effect as originally made and issued. It is agreed that for any Federal lease bearing a sliding- or step-scale rate of royalty, such rate shall be determined separately as to production from each communitization agreement to which such lease may be committed, and separately as to any noncommunitized lease production, provided, however, as to leases where the rate of royalty for gas is based on total lease production per day, such rate shall be determined by the sum of all communitized production allocated to such a lease plus any noncommunitized lease production.
- 7. There shall be no obligation on the lessees to offset any well or wells completed in the same formation as covered by this agreement on separate component tracts into which the communitized area is now or may hereafter be divided, nor shall any lessee be required to measure separately communitized substances by reason of the diverse ownership thereof, but the lessees hereto shall not be released from their obligation to protect said communitized area from drainage of communitized substances by a well or wells which may be drilled offsetting said area.
- 8. The commencement, completion, continued operation, or production of a well or wells for communitized substances on the communitized area shall be construed and considered as the commencement, completion, continued operation, or production on each and all of the lands within and comprising said communitized

- area, and operations or production pursuant to this agreement shall be deemed to be operations or production as to each lease committed hereto.
- 9. Production of communitized substances and disposal thereof shall be in conformity with allocation, allotments, and quotas made or fixed by any duly authorized person or regulatory body under applicable Federal or State statutes. This agreement shall be subject to all applicable Federal and State laws or executive orders, rules and regulations, and no party hereto shall suffer a forfeiture or be liable in damages for failure to comply with any of the provisions of this agreement if such compliance is prevented by, or if such failure results from, compliance with any such laws, orders, rules or regulations.
- 10. The date of this agreement is April 1, 2022, and it shall become effective as of this date or from the onset of production of communitized substances, whichever is earlier upon execution by the necessary parties, notwithstanding the date of execution, and upon approval by the Secretary of the Interior or by his duly authorized representative, and shall remain in force and effect for a period of 2 years and for as long as communitized substances are, or can be, produced from the communitized area in paying quantities: Provided, that prior to production in paying quantities from the communitized area and upon fulfillment of all requirements of the Secretary of the Interior, or his duly authorized representative, with respect to any dry hole or abandoned well, this agreement may be terminated at any time by mutual agreement of the parties hereto. This agreement shall not terminate upon cessation of production if, within 60 days thereafter, reworking or drilling operations on the communitized area are commenced and are thereafter conducted with reasonable diligence during the period of nonproduction. The 2year term of this agreement will not in itself serve to extend the term of any Federal lease which would otherwise expire during said period.
- 11. The covenants herein shall be construed to be covenants running with the land with respect to the communitized interests of the parties hereto and their successors in interests until this agreement terminates and any grant, transfer, or conveyance of any such land or interest subject hereto, whether voluntary or not, shall be and hereby is conditioned upon the assumption of all obligations hereunder by the grantee, transferee, or other successor in interest, and as to Federal land shall be subject to approval by the Secretary of the Interior, or his duly authorized representative.
- 12. It is agreed between the parties hereto that the Secretary of the Interior, or his duly authorized representative, shall have the right of supervision over all Fee and State mineral operations within the communitized area to the extent necessary to monitor production and measurement, and assure that no avoidable loss of hydrocarbons occur in which the United States has an interest pursuant to applicable oil and gas regulations of the Department of the Interior relating to such production and measurement.

- 13. This agreement shall be binding upon the parties hereto and shall extend to and be binding upon their respective heirs, executors, administrators, successors, and assigns.
- 14. This agreement may be executed in any number of counterparts, no one of which needs to be executed by all parties, or may be ratified or consented to by separate instrument, in writing, specifically referring hereto, and shall be binding upon all parties who have executed such a counterpart, ratification or consent hereto with the same force and effect as if all parties had signed the same document.
- 15. <u>Nondiscrimination.</u> In connection with the performance of work under this agreement, the operator agrees to comply with all the provisions of Section 202(1) to (7) inclusive, of Executive Order 11246 (30F.R. 12319), as amended, which are hereby incorporated by reference in this agreement.

IN WITNESS WHEREOF, the parties hereto have executed this agreement as of the day and year first above written and have set opposite their respective names the date of execution.

**COLGATE OPERATING, LLC** 

# Date: \_\_\_\_\_ By: \_\_\_\_\_\_Brandon Gaynor, Senior Vice President

#### **ACKNOWLEDGEMENT**

)
) ss. )
20, before me, a Notary Public appeared Brandon Gaynor, known to me to be the Operating, LLC, the corporation that executed the ledged to me such corporation executed the same.
My commission expires

	COLGATE PRODUCTION, LLC (Working Interest Owner/Lessee of Record)
Date:	By: Brandon Gaynor, Senior Vice President

#### **ACKNOWLEDGEMENT**

STATE OF TEXAS	)
COUNTY OF MIDLAND	) ss. )
for the State of Texas, personal Senior Vice President of Colga	20, before me, a Notary Public lly appeared Brandon Gaynor, known to me to be the ate Production, LLC, the corporation that executed the owledged to me such corporation executed the same.
(SEAL)	
Notary Public	My commission expires

	<b>Doyle Hartman</b> (Lessee of Record)
Date:	By:
	Name:
	Title:
	ACKNOWLEDGEMENT
	(Representative Capacity)
STATE OF	
COUNTY OF	) ss. )
On this day of the State of known to me to be the	, 20, before me, a Notary Public for, personally appeared
of	, the corporation that executed the acknowledged to me such corporation executed the same.
(SEAL)	
Notary Public	My commission expires
	ACKNOWLEDGEMENT (Individual capacity)
STATE OFCOUNTY OF	)
On thisday of the State of	, 20, before me, a Notary Public for, personally appeared
(SEAL)	
Notary Public	My commission expires

	<b>Penroc Oil Corporation</b> (Lessee of Record)
Date:	By:
	Name:
	Title:
	ACKNOWLEDGEMENT
	(Representative Capacity)
STATE OF	)
COUNTY OF	
On this day of the State of known to me to be the	, 20, before me, a Notary Public for, personally appeared
of foregoing instrument and ac	, the corporation that executed the cknowledged to me such corporation executed the same.
(SEAL)	
Notary Public	My commission expires
	ACKNOWLEDGEMENT
	(Individual capacity)
STATE OFCOUNTY OF	)
On this day of	. 20 . before me. a Notary Public for
the State of	, 20, before me, a Notary Public for, personally appeared
(SEAL)	
N . D 11'	
Notary Public	My commission expires

	WPX Energy Permian, LLC (Lessee of Record)
Date:	By:
	Name:
	Title:
	ACKNOWLEDGEMENT
	(Representative Capacity)
STATE OF	)
COUNTY OF	) ss. )
On this day of the State of known to me to be the _ of foregoing instrument and	
(SEAL)	
Notary Public	My commission expires
	ACKNOWLEDGEMENT (Individual capacity)
STATE OFCOUNTY OF	)
On thisday of	, 20, before me, a Notary Public for, personally appeared
	, personany appeared
(SEAL)	

MENT city)  before me, a Notary Public for the corporation that executed the corporation executed the same.
MENT city) before me, a Notary Public for
MENT city) before me, a Notary Public for
before me, a Notary Public for
before me, a Notary Public for
he corporation that executed the corporation executed the same.
commission expires
MENT y)
, before me, a Notary Public ed
MENT

	<b>Devon Energy Production Co. LP</b> (Lessee of Record/Working Interest Owner)
Date:	By:
	Name:
	Title:
	ACKNOWLEDGEMENT
	(Representative Capacity)
STATE OF	)
COUNTY OF	) ss. )
On thisday of the State of	, 20, before me, a Notary Public for, personally appeared
of	, the corporation that executed the acknowledged to me such corporation executed the same.
(SEAL)	Same wreaged to the sach corporation executed the same.
Notary Public	My commission expires
	ACKNOWLEDGEMENT (Individual capacity)
STATE OFCOUNTY OF	)
On thisday offor the State of	, 20, before me, a Notary Public, personally appeared
(SEAL)	

Notary Public Released to Imaging: 11/1/2022 4:52:36 PM

	Pogo Resources, LLC (Lessee of Record/Working Interest Owner)
Date:	By:
	Name:
	Title:
	ACKNOWLEDGEMENT
	(Representative Capacity)
STATE OF	)
COUNTY OF	) ss. )
On thisday of the State of known to me to be the	, 20, before me, a Notary Public for, personally appeared
offoregoing instrument an	, the corporation that executed the ad acknowledged to me such corporation executed the same.
(SEAL)	
Notary Public	My commission expires
	ACKNOWLEDGEMENT (Individual capacity)
STATE OFCOUNTY OF	)
On thisday of the State of	, 20, before me, a Notary Public for, personally appeared
(SEAL)	
Notary Public	My commission expires

	Marathon Oil Permian, LLC (Lessee of Record/Working Interest Owner)
Date:	By:
	Name:
	Title:
	ACKNOWLEDGEMENT
	(Representative Capacity)
STATE OF	)
COUNTY OF	) ss. )
On this day of the State of	, 20, before me, a Notary Public for , personally appeared
offoregoing instrument and ac	, the corporation that executed the knowledged to me such corporation executed the same.
(SEAL)	
Notary Public	My commission expires
Notary Fuoric	wy commission expires
	ACKNOWLEDGEMENT (Individual capacity)
STATE OF	)
On thisday of the State of	, 20, before me, a Notary Public for
(SEAL)	

	XTO Holdings, LLC (Working Interest Owner)
Date:	By:
	Name:
	Title:
${f A}$	CKNOWLEDGEMENT
	(Representative Capacity)
STATE OF	) ss.
known to me to be the	
(SEAL)	
Notary Public	My commission expires
A	CKNOWLEDGEMENT (Individual capacity)
STATE OFCOUNTY OF	)
On thisday of for the State of	, 20, before me, a Notary Public, personally appeared
(SEAL)	

Released to Imaging: 11/1/2022 4:52:36 PM

Notary Public	My commission expires
	Estate of James Davidson (Working Interest Owner)
Date:	By:
	Name:
	Title:
	ACKNOWLEDGEMENT
	(Representative Capacity)
STATE OF	
COUNTY OF	) ss. )
On thisday of the State of	
offoregoing instrument and	, the corporation that executed the d acknowledged to me such corporation executed the same.
(SEAL)	
Notary Public	My commission expires
	ACKNOWLEDGEMENT (Individual capacity)
STATE OFCOUNTY OF	
On thisday of for the State of	, 20, before me, a Notary Public, personally appeared
(SEAL)	

Notary Public Released to Imaging: 11/1/2022 4:52:36 PM

	Southwest Royalties, Inc. (Working Interest Owner)
Oate:	By:
	Name:
	Title:
	ACKNOWLEDGEMENT
	(Representative Capacity)
STATE OF	)
COUNTY OF	) ss.
On thisday of the State of	, 20, before me, a Notary Public for, personally appeared
known to me to be the of	, the corporation that executed the
foregoing instrument and a	acknowledged to me such corporation executed the same.
(SEAL)	
Notary Public	My commission expires
	ACKNOWLEDGEMENT (Individual capacity)
STATE OF	(Individual capacity)
STATE OFCOUNTY OF	(Individual capacity)
	(Individual capacity)
	(Individual capacity)

Notary Public Released to Imaging: 11/1/2022 4:52:36 PM

Released to Imaging: 11/1/2022 4:52:36 PM

	Tierra Media Resources, LP (Working Interest Owner)
Date:	By:
	Name:
	Title:
	ACKNOWLEDGEMENT
	(Representative Capacity)
STATE OF	)
COUNTY OF	) SS.
On thisday of the State of known to me to be the	, 20, before me, a Notary Public for, personally appeared
offoregoing instrument and ac	, the corporation that executed the eknowledged to me such corporation executed the same.
(SEAL)	
Notary Public	My commission expires
	ACKNOWLEDGEMENT (Individual capacity)
STATE OF	)
STATE OFCOUNTY OF	)
On thisday of for the State of	, 20, before me, a Notary Public, personally appeared
(SEAL)	

	Larry Nermyr (Working Interest Owner)
Date:	By:
	Name:
	Title:
	ACKNOWLEDGEMENT
	(Representative Capacity)
STATE OF	)
COUNTY OF	) ss.
On thisday of the State of known to me to be the	, 20, before me, a Notary Public for, personally appeared
of foregoing instrument and ac	, the corporation that executed the eknowledged to me such corporation executed the same.
(SEAL)	
Notary Public	My commission expires
	ACKNOWLEDGEMENT (Individual capacity)
STATE OFCOUNTY OF	)
COUNTY OF	)
On thisday of for the State of	, 20, before me, a Notary Public, personally appeared
(SEAL)	

Released to Imaging: 11/1/2022 4:52:36 PM

	Jack Fletcher (Working Interest Owner)	
Date:	By:	
	Name:	
	Title:	
AC	CKNOWLEDGEMENT	
(	(Representative Capacity)	
STATE OF	) ee	
COUNTY OF	<u> </u>	
On this day of, the State of, known to me to be the	, 20, before me, a Notary Public for personally appeared	
of	, the corporation that executed the owledged to me such corporation executed the same.	
(SEAL)		
Notary Public	My commission expires	
ACKNOWLEDGEMENT (Individual capacity)		
STATE OFCOUNTY OF	)	
On this day of for the State of	, 20, before me, a Notary Public, personally appeared	
(SEAL)		

	Mizel Resources, A Trust (Working Interest Owner)
Date:	By:
	Name:
	Title:
	ACKNOWLEDGEMENT
	(Representative Capacity)
STATE OF	)
COUNTY OF	) ss. )
the State of	, 20, before me, a Notary Public for, personally appeared
of	the corporation that executed the cknowledged to me such corporation executed the same.
(SEAL)	
Notary Public	My commission expires
	ACKNOWLEDGEMENT (Individual capacity)
STATE OFCOUNTY OF	)
On thisday of for the State of	, 20, before me, a Notary Public, personally appeared
(SEAL)	

	Fasken Land & Minerals, Ltd. (Working Interest Owner)
Date:	By:
	Name:
	Title:
	ACKNOWLEDGEMENT
	(Representative Capacity)
STATE OF	)
COUNTY OF	) ss. )
the State of	, 20, before me, a Notary Public for, personally appeared
of_	the corporation that executed the acknowledged to me such corporation executed the same.
(SEAL)	
Notary Public	My commission expires
	ACKNOWLEDGEMENT (Individual capacity)
STATE OFCOUNTY OF	)
On thisday of for the State of	, 20, before me, a Notary Public, personally appeared
(SEAL)	

	Ruth Sutton (Working Interest Owner)	
Date:	By:	
	Name:	
	Title:	
	ACKNOWLEDGEMENT	
	(Representative Capacity)	
STATE OF	) ee	
On thisday of the State of known to me to be the of	, 20, before me, a Notary Public for, personally appeared	
(SEAL)		
Notary Public	My commission expires	
ACKNOWLEDGEMENT (Individual capacity)		
STATE OFCOUNTY OF	)	
On thisday of for the State of	, 20, before me, a Notary Public	
(SEAL)		

	Grey Wolf Land Services, LLC (Working Interest Owner)
Date:	By:
	Name:
	Title:
	ACKNOWLEDGEMENT
	(Representative Capacity)
STATE OF	)
COUNTY OF	) ss. )
the State of	, 20, before me, a Notary Public for, personally appeared
of	the corporation that executed the acknowledged to me such corporation executed the same.
(SEAL)	ionine wreaged to me such corporation enceded the sume.
Notary Public	My commission expires
	ACKNOWLEDGEMENT (Individual capacity)
STATE OFCOUNTY OF	)
On this day of for the State of	, 20, before me, a Notary Public, personally appeared
(SEAL)	

	Yosemite Creek Oil & Gas, LLC (Working Interest Owner)
Date:	By:
	Name:
	Title:
AC	KNOWLEDGEMENT
(F	Representative Capacity)
STATE OFCOUNTY OF	) ss.
On thisday of, p	, 20, before me, a Notary Public for personally appeared, the corporation that executed the wledged to me such corporation executed the same.
(SEAL)	
Notary Public	My commission expires
AC	KNOWLEDGEMENT (Individual capacity)
STATE OFCOUNTY OF	) )
On thisday of for the State of	, 20, before me, a Notary Public
(SEAL)	

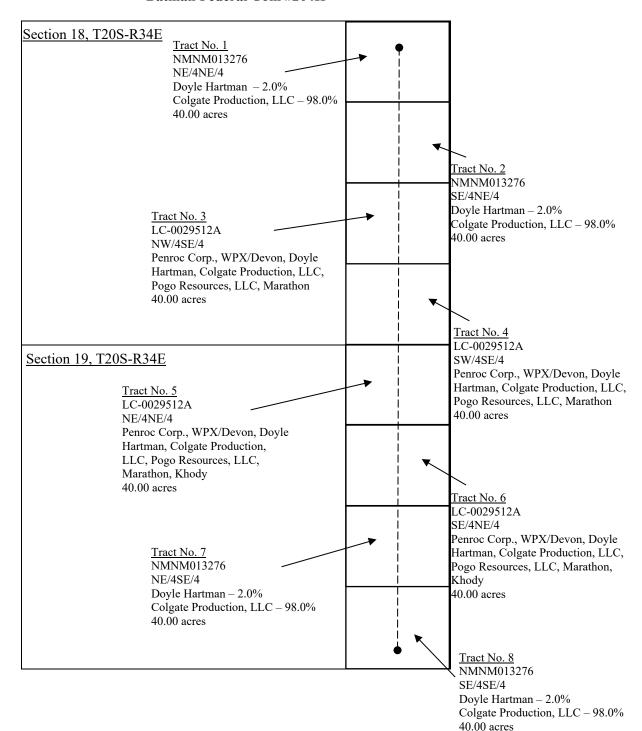
	XTO Energy, Inc. (Working Interest Owner)
Date:	By:
	Name:
	Title:
	ACKNOWLEDGEMENT
	(Representative Capacity)
STATE OFCOUNTY OF	) aa
On thisday of the State of known to me to be the of	, 20, before me, a Notary Public for , personally appeared
(SEAL)	
Notary Public	My commission expires
	ACKNOWLEDGEMENT (Individual capacity)
STATE OFCOUNTY OF	)
On thisday of for the State of	, 20, before me, a Notary Public
(SEAL)	

#### **EXHIBIT "A"**

Plat of communitized area covering **320.00** acres in the E/2E/2 of Section 18, T20S-R34E and the E/2E/2 of Section 19, T20S-R34E, Lea County, New Mexico, as written in Section 1 above.

#### Well Name/No.

#### **Batman Federal Com #204H**



#### **EXHIBIT "B"**

To Communitization Agreement Dated April 1, 2022 embracing the following described land in the E/2E/2 of Section 18, T20S-R34E and the E/2E/2 of Section 19, T20S-R34E, Lea County, New Mexico, as written in Section 1 above.

Operator of Communitized Area:

#### **COLGATE OPERATING, LLC**

#### DESCRIPTION OF LEASES COMMITTED

#### TRACT NO. 1

Lease Serial Number: NMNM013276
Lease Date: November 1, 1959

**Lease Term:** 5 years

**Lessor:** United States of America

Original Lessee: Cities Service Oil Company and Olsen Oils,

Inc.

Current Lessee of Record: Doyle Hartman – 2.0% & Colgate Production,

LLC - 98.0%

**Description of Land Committed:** NE/4NE/4 Section 18, T20S-R34E

Number of Acres: 40.00 acres
Royalty Rate: 12.50%

Name and Percent ORRI Owners: N/A

Name of Working Interest Owners: XTO Holdings, LLC – 0.49000000, Colgate Production, LLC – 0.19085940, Estate of James Davidson – 0.00250000, Southwest Royalties,

Inc. – 0.00490000, Marathon Oil Permian – 0.00510000, Larry Nermyr – 0.00015630, Jack Fletcher – 0.00007810, Mizel Resources, A Trust – 0.03062500, Fasken Land & Minerals, Ltd. – 0.24500000, Ruth Sutton – 0.00007810, Grey Wolf Land Services, LLC – 0.00007810,

Yosemite Creek Oil & Gas, LLC – 0.03062500

#### TRACT NO. 2

Lease Serial Number: NMNM013276
Lease Date: November 1, 1959

**Lease Term:** 5 years

**Lessor:** United States of America

Original Lessee: Cities Service Oil Company and Olsen Oils,

Inc.

**Current Lessee of Record:** Doyle Hartman – 2.0% & Colgate Production,

LLC - 98.0%

**Description of Land Committed:** SE/4NE/4 Section 18, T20S-R34E

Number of Acres: 40.00 acres
Royalty Rate: 12.50%
Name and Percent ORRI Owners: N/A

Name of Working Interest Owners: XTO Holdings, LLC – 0.49000000, Colgate

Production, LLC -0.19085940, Estate of James Davidson -0.00250000, Southwest Royalties, Inc. -0.00490000, Marathon Oil Permian -0.00510000, Larry Nermyr -0.00015630, Jack Fletcher -0.00007810, Mizel Resources, A Trust -0.03062500, Fasken Land & Minerals, Ltd. -0.24500000, Ruth Sutton -0.00007810, Grey Wolf Land Services, LLC -0.00007810,

Yosemite Creek Oil & Gas, LLC – 0.03062500

#### TRACT NO. 3

Lease Serial Number: NMLC-0029512A Lease Date: February 1, 1951

**Lease Term:** 5 years

**Lessor:** United States of America

Original Lessee: Cities Service Oil Company and Olsen Oils,

Inc.

Current Lessee of Record: Penroc Corp., WPX Energy Permian, LLC,

Devon Energy Production Co LP, Doyle Hartman, Colgate Production, LLC, Pogo Resources, LLC, Marathon Oil Permian, LLC

**Description of Land Committed:** NE/4SE/4 Section 18, T20S-R34E

Number of Acres: 40.00 acres Royalty Rate: 12.50%

Name and Percent ORRI Owners: Peggy Barrett – 0.0022377, John W. Bockman –

0.0100000, Braille Institute of America, Inc. – 0.0057869, Lois Clarke – 0.0012500, Crump

Family Trust – 0.0016667, Culbertson

Management Trust, by Shirley C. Wallace, Trustee – 0.0030000, Dakota Resources, Inc. – 0.0150000,

Frances Georgeanna Lesniak 2001 Trust – 0.0000694, Gladys Holbrook – 0.0012500, J.L. Crump Testamentary Trust, by Jessie Blevins

Crump, et al, as Trustees – 0.0050000, Jessica Ann Furlong 2001 Trust – 0.0000694, Jessie Blevins Crump Family Trust f/b/o David C. Blevins, IV – 0.0008333, Jessie Blevins Crump Family Trust f/b/o Sue Blevins – 0.0008333, Jones Louis Blevins Family Trust – 0.0004167, Kimberley Sue Furlong 2001 Trust – 0.0000694, Marshall & Winston, Inc. -0.0125000, Colgate Production, LLC - 0.0176000, Richard B. Lynn 2001 Trust -0.0000694, Richard B. Lynn 2009 Trust – 0.0004167, Sabine Royalty Trust, by Simmons Bank – 0.0050000, Sandra McFadden Furlong 2001 Trust – 0.0000694, Selma E. Andrews Perpetual Charitable Trust – 0.0044754, E.R. Stanley -0.0012500, R.O. Walker -0.0006250, D.M. Wallace – 0.0006250, Wheat Company – 0.0050000, William M. Lynn 2001 Trust – 0.0000694, William M. Lynn 2009 Trust – 0.0004167

**Name of Working Interest Owners:** 

XTO Holdings, LLC – 0.88000000, Colgate Production, LLC – 0.00710940, Estate of James Davidson – 0.00250000, Southwest Royalties, Inc. – 0.00490000, Larry Nermyr – 0.00015630, Jack Fletcher – 0.00007810, Ruth Sutton – 0.00007810, Yosemite Creek Oil & Gas, LLC – 0.00020000, Marathon Permian Oil, LLC – 0.1049781

#### TRACT NO. 4

Lease Serial Number: NMLC-0029512A Lease Date: February 1, 1951

**Lease Term:** 5 years

**Lessor:** United States of America

Original Lessee: Cities Service Oil Company and Olsen Oils,

Inc.

Current Lessee of Record: Penroc Corp., WPX Energy Permian, LLC,

Devon Energy Production Co LP, Doyle Hartman, Colgate Production, LLC, Pogo Resources, LLC, Marathon Oil Permian, LLC

**Description of Land Committed:** SE/4SE/4 Section 18, T20S-R34E

Number of Acres: 40.00 acres

Royalty Rate: 12.50%

Name and Percent ORRI Owners:

Peggy Barrett – 0.0022377, John W. Bockman – 0.0100000, Braille Institute of America, Inc. – 0.0057869, Lois Clarke – 0.0012500, Crump Family Trust – 0.0016667, Culbertson Management Trust, by Shirley C. Wallace, Trustee -0.0030000, Dakota Resources, Inc. -0.0150000, Frances Georgeanna Lesniak 2001 Trust – 0.0000694, Gladys Holbrook – 0.0012500, J.L. Crump Testamentary Trust, by Jessie Blevins Crump, et al, as Trustees – 0.0050000, Jessica Ann Furlong 2001 Trust – 0.0000694, Jessie Blevins Crump Family Trust f/b/o David C. Blevins, IV – 0.0008333, Jessie Blevins Crump Family Trust f/b/o Sue Blevins – 0.0008333, Jones Louis Blevins Family Trust – 0.0004167, Kimberley Sue Furlong 2001 Trust – 0.0000694, Marshall & Winston, Inc. -0.0125000, Colgate Production, LLC – 0.0176000, Richard B. Lynn 2001 Trust – 0.0000694, Richard B. Lynn 2009 Trust -0.0004167, Sabine Royalty Trust, by Simmons Bank – 0.0050000, Sandra McFadden Furlong 2001 Trust – 0.0000694, Selma E. Andrews Perpetual Charitable Trust – 0.0044754, E.R. Stanley -0.0012500, R.O. Walker -0.0006250, D.M. Wallace – 0.0006250, Wheat Company – 0.0050000, William M. Lynn 2001 Trust – 0.0000694, William M. Lynn 2009 Trust – 0.0004167

**Name of Working Interest Owners:** 

XTO Holdings, LLC – 0.76670000, Colgate Production, LLC – 0.03199920, Southwest Royalties, Inc. – 0.01631700, Larry Nermyr – 0.00052030, Ruth Sutton – 0.00026020, Grey Wolf Land Services, LLC – 0.00052030, Marathon Permian Oil, LLC – 0.183683

#### TRACT NO. 5

Lease Serial Number: NMLC-0029512A Lease Date: February 1, 1951

**Lease Term:** 5 years

**Lessor:** United States of America

Original Lessee: Cities Service Oil Company and Olsen Oils,

Inc.

Current Lessee of Record: Penroc Corp., WPX Energy Permian, LLC,

Devon Energy Production Co LP, Doyle Hartman, Colgate Production, LLC, Pogo Resources, LLC, Marathon Oil Permian, LLC,

Khody Land & Minerals Co.

**Description of Land Committed:** 

**Number of Acres: Royalty Rate:** 

**Name and Percent ORRI Owners:** 

NE/4NE/4 Section 19, T20S-R34E

40.00 acres 12.50%

Culbertson Management Trust, by Shirley C.

Wallace, Trustee – 0.03000000, Marshall & Winston, Inc. – 0.01250000, John W. Bockman – 0.0100000, Nogal Ranch, Ltd. -0.01000000, Braille Institute of America, Inc. – 0.005787626, J. L. Crump Testamentary Trust, by Jessie Blevins Crump, et al, Trustees – 0.00500000, Charles A. & Diane J. Roberts – 0.00500000, Sabine Royalty Trust by Simmons Bank – 0.00500000, Wheat Company – 0.00500000, Selma E. Andrews Perpetual Charitable Trust – 0.004475400, Peggy Barrett – 0.002237000, Crump Family Trust – 0.001666670, Lois Clarke – 0.001250000, Gladys

Holbrook – 0.001250000, D.M. Wallace –

0.001250000, Jessie Blevins Crump Family Trust f/b/o David C. Blevins, IV – 0.000833330, Jessie Blevins Crump Family Trust f/b/o Sue Blevins – 0.000833330, E.R. Stanley -0.00062500, R.O. Walker – 0.00062500, Jones Louis Blevins Family Trust – 0.000416660, Richard B. Lynn 2009 Trust - 0.000416660, William M. Lynn 2009 Trust -0.000416660, Frances Georgeanna Lesniak 2001 Trust – 0.000069444, Jessica Ann Furlong 2001 Trust – 0.000069444, Kimberley Sue Furlong 2001 Trust – 0.000069444, Richard B. Lynn 2001 Trust -0.000069444, Sandra McFadden Furlong 2001 Trust – 0.000069444, William M. Lynn 2001 Trust

**Name of Working Interest Owners:** 

Colgate Production, LLC – 0.90000000, XTO

Holdings, LLC - 0.10000000

-0.000069444

#### TRACT NO. 6

**Lease Serial Number:** NMLC-0029512A

**Lease Date:** February 1, 1951

Lease Term: 5 years

Lessor: United States of America

Cities Service Oil Company and Olsen Oils, **Original Lessee:** 

Penroc Corp., WPX Energy Permian, LLC, **Current Lessee of Record:** 

> Devon Energy Production Co LP, Doyle Hartman, Colgate Production, LLC, Pogo Resources, LLC, Marathon Oil Permian, LLC,

Khody Land & Minerals Co.

**Description of Land Committed:** SE/4NE/4 Section 19, T20S-R34E

**Number of Acres:** 40.00 acres **Royalty Rate:** 12.50%

Name and Percent ORRI Owners: Culbertson Management Trust, by Shirley C.

> Wallace, Trustee – 0.03000000, Marshall & Winston, Inc. – 0.01250000, John W. Bockman – 0.0100000, Nogal Ranch, Ltd. -0.01000000, Braille Institute of America, Inc. – 0.005787626, J. L. Crump Testamentary Trust, by Jessie Blevins Crump, et al, Trustees – 0.00500000, Charles A. & Diane J. Roberts – 0.00500000, Sabine Royalty Trust by Simmons Bank -0.00500000, Wheat Company – 0.00500000, Selma E. Andrews Perpetual Charitable Trust – 0.004475400, Peggy Barrett – 0.002237000, Crump Family Trust – 0.001666670, Lois Clarke – 0.001250000, Gladys

Holbrook – 0.001250000, D.M. Wallace –

0.001250000, Jessie Blevins Crump Family Trust f/b/o David C. Blevins, IV – 0.000833330, Jessie Blevins Crump Family Trust f/b/o Sue Blevins – 0.000833330, E.R. Stanley -0.00062500, R.O. Walker – 0.00062500, Jones Louis Blevins Family Trust – 0.000416660, Richard B. Lynn 2009 Trust -0.000416660, William M. Lynn 2009 Trust -0.000416660, Frances Georgeanna Lesniak 2001 Trust – 0.000069444, Jessica Ann Furlong 2001 Trust – 0.000069444, Kimberley Sue Furlong 2001 Trust – 0.000069444, Richard B. Lynn 2001 Trust - 0.000069444, Sandra McFadden Furlong 2001 Trust – 0.000069444, William M. Lynn 2001 Trust

-0.000069444

Colgate Production, LLC – 0.90000000, XTO **Name of Working Interest Owners:** 

Holdings, LLC - 0.10000000

#### TRACT NO. 7

**Lease Serial Number:** NMNM013276 **Lease Date:** November 1, 1959

Lease Term: 5 years

United States of America Lessor:

Cities Service Oil Company and Olsen Oils, **Original Lessee:** 

**Current Lessee of Record:** Doyle Hartman – 2.0% & Colgate Production,

LLC - 98.0%

**Description of Land Committed:** NE/4SE/4 Section 19, T20S-R34E

**Number of Acres:** 40.00 acres **Royalty Rate:** 12.50%

Name and Percent ORRI Owners: N/A

Name of Working Interest Owners: Colgate Production, LLC – 0.00710940, XTO

Energy, Inc. -0.58800000, Devon Energy

Production Co. LP – 0.39200000, Estate of James Davidson – 0.00250000, Southwest Royalties, Inc. – 0.00490000, Marathon Oil Permian – 0.0049000, Larry Nermyr – 0.00015630, Jack

Fletcher – 0.00007810, Ruth Sutton –

0.00007810, Grey Wolf Land Services, LLC – 0.00007810, Yalch Operating, LLC – 0.00020000

#### TRACT NO. 8

**Lease Serial Number:** NMNM013276

Lease Date: November 1, 1959

**Lease Term:** 5 years

**Lessor:** United States of America

Original Lessee: Cities Service Oil Company and Olsen Oils,

Inc.

Current Lessee of Record: Doyle Hartman – 2.0% & Colgate Production,

LLC - 98.0%

**Description of Land Committed:** SE/4SE/4 Section 19, T20S-R34E

Number of Acres: 40.00 acres
Royalty Rate: 12.50%

Name and Percent ORRI Owners: N/A

Name of Working Interest Owners: Colgate Production, LLC – 0.00710940, XTO

Energy, Inc. -0.58800000, Devon Energy

Production Co. LP - 0.39200000, Estate of James

Davidson – 0.00250000, STierra Media Resources, LP – 0.00490000, Marathon Oil Permian – 0.0051000, Larry Nermyr –

0.00015630, Jack Fletcher – 0.00007810, Ruth

Sutton – 0.00007810, Grey Wolf Land Services,

LLC - 0.00007810

### **RECAPITULATION**

		Percentage of Interest
<u>Tract No.</u>	No. of Acres Committed	in Communitized Area
1	40.00	12.50%
2	40.00	12.50%
3	40.00	12.50%
4	40.00	12.50%
5	40.00	12.50%
6	40.00	12.50%
7	40.00	12.50%
8	40.00	12.50%
Total	320.00	100%



#### Batman - Chronology of Communication/Events

Note: Due to long communication timeline and process with potash development, this communication timeline includes events prior to initial well proposals. Please see April 4,2022 forward for proposal.

December 22, 2021 - February 15, 2022 - Colgate purchases and closes on three working interest owners (J Cleo Thompson, Davis Land & Minerals, and Desert Rainbow) in Sections 18 and 19. (Most interest owners contacted in this time frame in attempt to purchase interest)

December 22, 2021 – Colgate notifies BLM it is set to close acquisition of Oxy acreage within Sections 18 & 19 with the intent of immediately filing for a Potash Development Area. Discussions of proper notification, drill island on siting, etc. were had at this time as well.

January 7, 2022 – Contacted Surface owner (Kenneth Smith, Inc.) in the NW/4 of Section 18 to begin SUA negotiations

January 12, 2022 – Drilling and Division Order Title Opinion Ordered

January 14, 2022 – Second legal opinion of specific title issue ordered from separate law firm to ensure accuracy and implement into already ordered DDOTO.

January 18, 2022 – Batman Surface Pads/SHLs Staked

January 18, 2022 – Contacted Intrepid giving them a heads up and detailed plan of development for Batman as this DOES lie in Potash and Intrepid had the right to protest. (This is prior to sending official Development Area Notices).

January 18, 2022 – Initial reach out to XTO to attempt to begin trade/acquisition discussions to obtain XTO interest in Batman Unit.

January 19, 2022 – Colgate employees (Travis Macha, Landman & Patrick Godwin, VP of Land) fly to Houston from Midland with initial trade proposal to Marathon in attempt to obtain Marathon in interest in Batman.

January 21, 2022 – Colgate closes acquisition of Oxy interest in Sections 18 and 19.

January 22, 2022 – Further correspondence with Marathon on potential trade. (Additional correspondence on 1/24/22, 1/26/22, 1/27/22, 2/2/22, 2/9/22, 2/10/22, 2/14/22

January 24, 2022 – Colgate provides JC Data (mailing service) with Development Area Notifications for mailing to all affected owners (Surface owners, Working Interest Owners, Grazing Lease Owners, Record Title Owners) within Sections 18 and 19 as well as the offset notification area as required by the BLM detailing Batman plan of development.

January 24, 2022 – Conversation with Larry Nermyer – He is in retirement home, currently unable to mail but likely will not participate

300 N. Marienfeld St., Suite 1000, Midland, Texas 79701 P: (432) 695-4222 | F: (432) 695-4063 www.ColgateEnergy.com Colgate Operating, LLC Case No. 23152 Exhibit A-5



January 25, 2022 – Further correspondence with Intrepid

February 1, 2022 – BLM on site and surface clearance. (Cleared drill island and tank battery location as well as road/flowline paths)

February 3, 2022 – JC Data mails all Colgate Batman Development Area Notifications to all affected interest owners.

February 10, 2022 – Colgate in person meeting in Houston with Intrepid VP, Travis Mcbain obtaining final so-ahead sign off from Intrepid on Batman Development Area (notification of no-contest)

February 10, 2022 - Colgate dinner with Marathon, lightly discussing Batman potential deal

February 14, 2022 – Colgate updated trade proposal sent to Marathon. Addition correspondence on 2/22/22, 3/11/22, 3/16/22, 3/21/22, 3/24/22, 3/27/22, 3/28/22, 4/14/22, 5/5/22 – further detailed below

February 14, 2022 – Colgate discussion with XTO on Batman DA and plan to develop. Provided Colgate information for potential deal. Additional correspondence on: 2/15/22, 2/16/22, 2/17/22, 2/18/22, 2/22/22, 2/25/22, 3/3/22, 3/7/22, 3/8/22, 3/10/22, 3/22/22, 3/23/22, 3/29/22, 4/13/22 – further detailed below

February 14, 2022 – Colgate discussion with Jack Fletcher's nephew

February 14, 2022 – Colgate update to the BLM on discussions with owners within Batman DA. Additional correspondence with BLM on 2/28/22, 3/14/22

February 14, 2022 – Colgate discussion with BXP on potential title issues with BXP interest or lack thereof in Sections 18 & 19. Further correspondence with BXP on 2/16/22, 2/18/22, 2/22/22, 3/4/22

February 15, 2022 – Cash offer to purchase XTO interest sent

February 16, 2022 - Additional correspondence and increased cash offer to XTO on interest in Batman

February 23, 2022 – Initial cash offer sent to Fasken Land & Minerals. Additional correspondence with Fasken on 2/23/22, 3/16/22, 3/24/22, 3/30/22

March 11, 2022 – Cash offer to Marathon on interest in Batman as trade discussions had not been progressing.

March 21, 2022 – Menu of trade offers sent to Marathon

March 23, 2022 – Virtual meeting between XTO and Colgate technical teams to discuss Batman development and increased cash offer to XTO

March 24, 2022 – Call with Marathon – they cut off trade discussions in Batman as their exploration team already had acreage in a trade with a third-party.

March 27, 2022 – New trade offer sent to Marathon. Did not go anywhere 300 N. Marienfeld St., Suite 1000, Midland, Texas 79701 P: (432) 695-4222 | F: (432) 695-4063

www.ColgateEnergy.com



March 30, 2022 – BLM notifies Colgate of Batman Approved Development Area

April 5, 2022 – Colgate Employees (Travis Macha, Landman / Patrick Godwin, VP of Land, and David DiGian, Geologist) fly to Houston to meet with Marathon & XTO to continue potential deal discussions around Batman.

April 4, 2022 – Colgate proposes all 24 Batman wells (proposal included the JOA form)

April 6, 2022 – Colgate sends out clarification of Bottom Hole Location

April 11, 2022 – Colgate communication with Merlyn Westbrook (beneficiary of the Estate of Ronnie Westbrook) explaining development and process. Westbrook needs to file probate in State of New Mexico. Further correspondence on 4/19/22 and 5/24/22

April 11, 2022 – Conversation with Mizel Resources & Yosemite Creek Oil & Gas (represented by Cventures, Inc.)

April 14, 2022 – Correspondence with Tierra Media Resources, LP on their interest in Batman

April 14, 2022 – Correspondence with Pogo Resources on their interest in Batman

April 18, 2022 – Correspondence with Southwest Royalties on their interest in Batman

April 18, 2022 – Correspondence with Cventures as representatives for Mizel Resources & Yosemite Creek Oil & Gas

April 19, 2022 – Correspondence with Grey Wolf on their interest in Batman

April 28, 2022 - Correspondence with Southwest Royalties on Batman Development

May 2, 2022 – Mailed all Overriding Royalty Interest Owners ratifications of the Batman units/communitization agreements

May 5, 2022 – Clarification from Marathon sent to Colgate on their intent to work a trade but won't involve their interest in Batman

May 6, 2022 – Further correspondence with Pogo Resources on their interest in Batman

May 6, 2022 – Colgate communication to XTO notifying them since trade discussions nor the cash offers have gained traction with XTO, our intent is to move forward without a deal, emphasizing their option to participate in the Batman development

May 9, 2022 - Further correspondence with Tierra Media on the process of Batman proposals

May 9, 2022 – Signatures received from Grey Wolf. More signatures received 5/16/22.

300 N. Marienfeld St., Suite 1000, Midland, Texas 79701 P: (432) 695-4222 | F: (432) 695-4063 www.ColgateEnergy.com



May 10, 2022 – In person meeting with Cventures as representatives for Mizel Resources & Yosemite Creek Oil & Gas on Batman Development

May 10, 2022 – Mailed all Working Interest and Record Title owners the Communitization Agreement forms

May 12, 2022 – Final conversation between XTO and Colgate as it relates to a potential deal - discussion of participation in Batman option moving forward. More light discussions on this topic on 5/13/22

May 13, 2022 – Further correspondence with Tierra media on their interest in Batman

May 16, 2022 – Correspondence with Marathon on Batman

May 17, 2022 – Correspondence with Fasken on JOA provision requests. More correspondence on this on 5/19/22, 5/23/22 and 5/24/22.

May 19, 2022 – Correspondence with XTO with Colgate's acceptance to allow for special provisions for XTO within potential pooling orders. (More participation friendly provisions). Further correspondence on these requests on 5/20/22 and 5/23/22. (All indicating Colgate's acceptance to XTO requests)

May 20, 2022 - Correspondence with Penroc on their Communitization Agreement signatures

May 24, 2022 – Correspondence with Fasken indicating Fasken has routed JOA for signature.

May 26, 2022 - Received Fasken Signatures for Coms/JOA

July 2022 – September 2022 – Multiple attempts made for Doyle Hartman to execute Com Agreements, including conversation with their attorney whereas they indicated they would execute them (which has not happened)

# STATE OF NEW MEXICO DEPARTMENT OF ENERGY, MINERALS AND NATURAL RECOURCES OIL CONSERVATION DIVISION

APPLICATION OF COLGATE OPERATING, LLC TO POOL ADDITIONAL INTERESTS UNDER ORDER NO. R-22280 LEA COUNTY, NEW MEXICO

CASE NO. 23152 ORDER NO. R-22280

#### SELF-AFFIRMED STATEMENT OF DANA S. HARDY

- I am attorney in fact and authorized representative of Colgate Operating, LLC, the Applicant herein.
  - 2. I am familiar with the Notice Letter attached as **Exhibit B-1**
- 3. The above referenced Application was provided along with the Notice Letter, to the recipients listed in **Exhibit B-2**. Exhibit B-2 also provides the date each Notice Letter was sent and the date each return was received and includes copies of the certified mail green cards and white slips as supporting documentation for proof of mailing.
- 4. On October 18, 2022, I caused a notice to be published to all interested parties in the Hobbs News Sun. An Affidavit of Publication from the Legal Clerk of the Hobbs News Sun, along with a copy of the notice publication, is attached as **Exhibit B-3**.
- 5. I understand that this Self-Affirmed Statement will be used as written testimony in this case. I affirm that my testimony in paragraphs 1 through 4 above is true and correct and is made under penalty of perjury under the laws of the State of New Mexico. My testimony is made as of the date handwritten next to my signature below.

/s/ Dana S. Hardy Dana S. Hardy October 28, 2022 Date

> Colgate Operating, LLC Case No. 23152 Exhibit B



#### HINKLE SHANOR LLP

ATTORNEYS AT LAW
PO BOX 2068
SANTA FE, NEW MEXICO 87504
505-982-4554 (FAX) 505-982-8623

WRITER:

Dana S. Hardy, Partner dhardy@hinklelawfirm.com

October 7, 2022

#### <u>VIA CERTIFIED MAIL</u> RETURN RECEIPT REQUESTED

#### TO ALL PARTIES ENTITLED TO NOTICE

Re: Case Nos. 23151, 23152, 23155, 23156 - Applications of Colgate Operating, LLC to Pool Additional Interests under Order Nos. R-22279, R-22280, R-22283, and R-22284, Lea County, New Mexico.

To whom it may concern:

This letter is to advise you that the enclosed applications were filed with the New Mexico Oil Conservation Division. The hearing will be conducted on **November 3, 2022** beginning at 8:15 a.m.

Hearings are currently conducted remotely. To participate in the electronic hearing, see the instructions posted on the OCD Hearings website: <a href="https://www.emnrd.nm.gov/ocd/hearing-info/">https://www.emnrd.nm.gov/ocd/hearing-info/</a>. You are not required to attend this hearing, but as an owner of an interest that may be affected by this application, you may appear and present testimony. Failure to appear at that time and become a party of record will preclude you from challenging the matter at a later date.

Pursuant to Division Rule 19.15.4.13.B, a party who intends to present evidence at the hearing shall file a pre-hearing statement and serve copies on other parties, or the attorneys of parties who are represented by counsel, at least four business days in advance of a scheduled hearing, but in no event later than 5:00 p.m. mountain time, on the Thursday preceding the scheduled hearing date. The statement must be submitted through the OCD E-Permitting system (<a href="https://www.apps.emnrd.state.nm.us/ocd/ocdpermitting/">https://www.apps.emnrd.state.nm.us/ocd/ocdpermitting/</a>) or via e-mail to ocd.hearings@state.nm.us and should include: the names of the parties and their attorneys, a concise statement of the case, the names of all witnesses the party will call to testify at the hearing, the approximate time the party will need to present its case, and identification of any procedural matters that are to be resolved prior to the hearing.

Please contact Travis Macha at (432) 400-1037 if you have questions about this matter.

Sincerely,

/s/ Dana S. Hardy

Dana S. Hardy

Colgate Operating, LLC Case No. 23152 Exhibit B-1

Enclosure

PO BOX 10 ROSWELL, NEW MEXICO 88202 575-622-6510 (FAX) 575-623-9332 PO BOX 1720 ARTESIA, NEW MEXICO 88211 575-622-6510 (FAX) 575-746-6316

PO BOX 2068 SANTA FE, NEW MEXICO 87504 505-982-4554 (FAX) 505-982-8623 7601 JEFFERSON ST NE • SUITE 180 ALBUQUERQUE, NEW MEXICO 87109 505-858-8320 (FAX) 505-858-8321



#### HINKLE SHANOR LLP

ATTORNEYS AT LAW
PO BOX 2068
SANTA FE, NEW MEXICO 87504
505-982-4554 (FAX) 505-982-8623

WRITER:

Dana S. Hardy, Partner dhardy@hinklelawfirm.com

October 7, 2022

### VIA CERTIFIED MAIL RETURN RECEIPT REQUESTED

Doyle Hartman P.O. Box 10426 Midland, TX 79702

Re:

Case Nos. 23149 -23156 - Applications of Colgate Operating, LLC to Pool Additional Interests under Order Nos. R-22277, R-22278, R-22279, R-22280, R-22281, R-22282, R-22283, and R-22284, Lea County, New Mexico.

Dear Mr. Hartman:

This letter is to advise you that the enclosed applications were filed with the New Mexico Oil Conservation Division. You are receiving this notice because you are a record title owner of the leases at issue, and Colgate seeks to pool your record title interest. The hearing will be conducted on **November 3**, 2022 beginning at 8:15 a.m.

Hearings are currently conducted remotely. To participate in the electronic hearing, see the instructions posted on the OCD Hearings website: <a href="https://www.emnrd.nm.gov/ocd/hearing-info/">https://www.emnrd.nm.gov/ocd/hearing-info/</a>. You are not required to attend this hearing, but as an owner of an interest that may be affected by this application, you may appear and present testimony. Failure to appear at that time and become a party of record will preclude you from challenging the matter at a later date.

Pursuant to Division Rule 19.15.4.13.B, a party who intends to present evidence at the hearing shall file a pre-hearing statement and serve copies on other parties, or the attorneys of parties who are represented by counsel, at least four business days in advance of a scheduled hearing, but in no event later than 5:00 p.m. mountain time, on the Thursday preceding the scheduled hearing date. The statement must be submitted through the OCD E-Permitting system (<a href="https://www.apps.emnrd.state.nm.us/ocd/ocdpermitting/">https://www.apps.emnrd.state.nm.us/ocd/ocdpermitting/</a>) or via e-mail to <a href="https://www.apps.emnrd.state.nm.us/ocd/ocdpermitting/">ocd.hearings@state.nm.us</a> and should include: the names of the parties and their attorneys, a concise statement of the case, the names of all witnesses the party will call to testify at the hearing, the approximate time the party will need to present its case, and identification of any procedural matters that are to be resolved prior to the hearing.

Please contact Travis Macha at (432) 400-1037 if you have any questions about this matter.

Sincerely,	
/s/ Dana S. Hardy	
Dana S. Hardy	

Enclosure

PO BOX 10 ROSWELL, NEW MEXICO 88202 575-622-6510 (FAX) 575-623-9332 PO BOX 1720 ARTESIA, NEW MEXICO 88211 575-622-6510 (FAX) 575-746-6316 PO BOX 2068 SANTA FE, NEW MEXICO 87504 505-982-4554 (FAX) 505-982-8623 7601 JEFFERSON ST NE • SUITE 180 ALBUQUERQUE, NEW MEXICO 87109 505-858-8320 (FAX) 505-858-8321

# STATE OF NEW MEXICO DEPARTMENT OF ENERGY, MINERALS AND NATURAL RESOURCES OIL CONSERVATION DIVISION

APPLICATION OF COLGATE OPERATING, LLC TO POOL ADDITIONAL INTERESTS UNDER ORDER NOs. R-22277-84, LEA COUNTY, NEW MEXICO.

CASE NOs. 23149-56 ORDER NOs. R-22277-84

#### NOTICE LETTER CHART

PARTY	NOTICE LETTER SENT	RETURN RECEIVED
Doyle Hartman	10/07/22	10/31/22
P.O. Box 10426		
Midland, TX 79702		

Colgate Operating, LLC Case No. 23152 Exhibit B-2


# STATE OF NEW MEXICO DEPARTMENT OF ENERGY, MINERALS AND NATURAL RESOURCES OIL CONSERVATION DIVISION

APPLICATION OF COLGATE OPERATING,
LLC TO POOL ADDITIONAL
INTERESTS UNDER ORDER NOs. R-22279-80
AND R-22283-84, LEA COUNTY,
CASE NOs. 23151-52 & 23155-56
ORDER NOs. R-22279-80 & R-22283-84

#### NOTICE LETTER CHART


PARTY	NOTICE LETTER SENT	RETURN RECEIVED
Khody Land & Minerals Co.	10/07/22	Per USPS Tracking
333 W. Sheridan Ave.		(Last checked 10/31/22):
Oklahoma City, OK 73102-5010		
		10/15/22 – Item in transit
		to next facility.
Lerwick Ltp	10/07/22	10/17/22
101 Brookline Drive		
Ashefille, NC 28803		











### Affidavit of Publication

STATE OF NEW MEXICO COUNTY OF LEA

I, Daniel Russell, Publisher of the Hobbs News-Sun, a newspaper published at Hobbs, New Mexico, solemnly swear that the clipping attached hereto was published in the regular and entire issue of said newspaper, and not a supplement thereof for a period of 1 issue(s).

> Beginning with the issue dated October 18, 2022 and ending with the issue dated October 18, 2022.

Publisher

Sworn and subscribed to before me this 18th day of October 2022.

Business Manager

My commission expires January 29, 2023

(Seal)

GUSSIE BLACK Notary Public - State of New Mexico Commission # 1087526 My Comm. Expires Jan 29, 2023

This newspaper is duly qualified to publish legal notices or advertisements within the meaning of Section 3, Chapter 167, Laws of 1937 and payment of fees for said

LEGAL NOTICE October 18, 2022

This is to notify all interested parties, including Doyle Hartman; Lerwick Ltp.; Khody Land & Minerals Co.; and their successors and assigns, that the New Mexico Oil Conservation Division will conduct a hearing on an application submitted by Colgate Operating, LLC (Case No. 23152). The hearing will be conducted remotely on November 3, 2022, beginning at 8:15 a.m. To participate in the electronic hearing, see the instructions posted on the OCD Hearings website for that date: https://www.emnrd.nm.gov/ocd/hearing-info/. Applicant applies for an order pooling additional uncommitted interests under the terms of Division Order No. R-22280. Order No. R-22280 pooled all uncommitted interests in the Wolfcamp formation underlying a standard horizontal spacing unit comprised of the E/2 E/2 of Sections 18 and 19. Township 20 South, Range 34 East, Lea County, New Mexico ("Unit"). The Order further dedicated the Unit to the Batman Fed Com 204H well ("Well") and designated Applicant as operator of the Unit and Well. Since entry of the Order, Applicant has identified additional interests in the Unit that should be pooled under the terms of the Order. The Well is located approximately 27.62 miles southwest of Hobbs, New Mexico.

02107475

GILBERT HINKLE, SHANOR LLP PO BOX 2068 SANTA FE, NM 87504 00272090

Colgate Operating, LLC Case No. 23152 Exhibit B-3