# APPLICATION OF SPUR ENERGYPARTNERS LLC FOR COMPULSORYPOOLING, EDDY COUNTY, NEW MEXICO.CASE NO. 23094

#### **NOTICE OF SUPPLEMENTAL EXHIBITS**

Spur Energy Partners LLC is providing notice that it is submitting the following supplemental exhibits: (1) Compulsory Pooling Checklist, which has been updated with respect to the hearing date; and (2) Supplemental Self-Affirmed Statement of Dana S. Hardy and attached Supplemental Exhibits C-1 through C-4, which include updated notice information.

Respectfully submitted,

HINKLE SHANOR, LLP

/s/ Dana S. Hardy

Dana S. Hardy Jaclyn McLean Yarithza Peña P.O. Box 2068 Santa Fe, NM 87504-2068 Phone: (505) 982-4554 Facsimile: (505) 982-8623 dhardy@hinklelawfirm.com jmclean@hinklelawfirm.com ypena@hinklelawfirm.com *Counsel for Spur Energy Partners LLC* 

#### **CERTIFICATE OF SERVICE**

I hereby certify that a true and correct copy of the foregoing Notice of Supplemental Exhibits was sent to the following counsel of record by electronic mail on November 15, 2022.

Benjamin B. Holliday HOLLIDAY ENERGY LAW GROUP, PC 4040 Broadway, Suite 350 San Antonio, Texas 78209 Phone: (210) 469-3197 ben@theenergylawgroup.com ben-svc@theenergylawgroup.com Counsel for Silverback Operating II, LLC

/s/ Dana S. Hardy

### COMPUESORY POOLING APPLICATION CHECKLIST

### ALL INFORMATION IN THE APPLICATION MUST BE SUPPORTED BY SIGNED AFFIDAVITS

Case No.:	23094		
Hearing Date:	11/17/2022		
Applicant	Spur Energy Partners, LLC		
Designated Operator & OGRID	OGRID # 328947		
Applicant's Counsel	Hinkle Shanor LLP		
Case Title	Application of Spur Energy Partners, LLC for Compulsory Pooling, Eddy		
	County, New Mexico.		
Entries of Appearance/Intervenors	Silverback Operating II, LLC		
Well Family	Taylorcrest		
Formation/Pool			
Formation Name(s) or Vertical Extent	Yeso		
Primary Product (Oil or Gas)	Oil		
Pooling this vertical extent	Yeso		
Pool Name and Pool Code	Red Lake; Glorieta-Yeso, Northeast Pool (Code 96836)		
Well Location Setback Rules	Statewide		
Spacing Unit Size	320-acre		
Spacing Unit			
Type (Horizontal/Vertical)	Horizontal		
Size (Acres)	320-acre		
Building Blocks			
Orientation	quarter-quarter		
	East/West		
Description: TRS/County	N/2 of Section 25, Township 17 South, Range 27 East, Eddy County		
Standard Horizontal Well Spacing Unit (Y/N), If No, describe	Yes		
Other Situations			
Depth Severance: Y/N. If yes, description	No.		
Proximity Tracts: If yes, description	Yes. The completed interval of the Taylorcrest 25 Federal 10H well		
	will be located within 330'of the quarter-quarter section line		
	separating the N/2 N/2 and S/2 N/2 of Section 25 to allow for the		
	creation of a 320-acre standard horizontal spacing unit.		
Proximity Defining Well: if yes, description	Taylorcrest 25 Federal 10H		
Well(s)			
Name & API (if assigned), surface and bottom hole location,	Add wells as needed		
footages, completion target, orientation, completion status			
(standard or non-standard)			
Well #1	Taylorcrest 25 Federal 10H (API # pending)		
Weii#1	SHL: 728' FNL & 72' FEL (Unit A), Section 25, T17S-R27E		
	BHL: 1323' FNL & 50' FWL (Unit E), Section 25, T175-R27E		
	Completion Target: Yeso Formation (Approx. 3320' TVD)		
Well #2	Taylorcrest 25 Federal 20H (API # pending)		
	SHL: 688' FNL & 72' FEL (Unit A), Section 25, T17S-R27E		
	BHL: 413' FNL & 50' FWL (Unit D), Section 25, T17S-R27E		
	Completion Target: Yeso Formation (Approx. 3430' TVD)		
Well #3	Taylorcrest 25 Federal 21H (API # pending)		
	SHL: 2097' FNL & 933' FWL (Lot 2), Section 30, T17S-R28E		
	BHL: 2234' FNL & 50' FWL (Unit E), Section 25, T17S-R27E		
	Completion Target: Yeso Formation (Approx. 3440' TVD)		
Well #4	Taylorcrest 25 Federal 70H (API # pending)		
	SHL: 708' FNL & 72' FEL (Unit A), Section 25, T17S-R27E		
	BHL: 801' FNL & 50' FWL (Unit D), Section 25, T17S-R27E		
	Completion Target: Yeso Formation (Approx. 3962' TVD)		

Touleverset 25 Federal 7111 (ADI # nending)		
	Page 4 of 2	
Exhibit A-4		
•		
200%		
Exhibit C-1, C-2, C-3		
Fyhihit C-4		
Exhibit A-3		
Exhibit A-3		
	·	
Fyhihit Δ-Δ		
Exhibit A-3		
Exhibit A-5		
Exhibit A-4		
	———————————————————————————————————————	
Evhihit B		
	—	
	—	
Fyhihit Δ_2		
	———————————————————————————————————————	
	—	
	—	
	—	
	———————————————————————————————————————	
Dana C. Hardy		
Dana S. Hardy		
•		
/s/ Dana S. Hardy 11/14/2022		
	SHL: 2089' FNL & 915' FWL (Lot 2), Section 30, T17S-R28E BHL: 1804' FNL & 50' FWL (Unit E), Section 25, T17S-R27E Completion Target: Yeso Formation (Approx. 4012' TVD) Taylorcrest 25 Federal 90H (API # pending) SHL: 2081' FNL & 896' FWL (Lot 2), Section 30, T17S-R28E BHL: 2043' FNL & 50' FWL (Unit E), Section 25, T17S-R27E Completion Target: Yeso Formation (Approx. 4250' TVD) Exhibit A-2 Exhibit A-4 S8,000.00 Exhibit A-1 Exhibit A-1 Exhibit A-1 Exhibit A-1 Exhibit A-1 Exhibit C-1, C-2, C-3 Exhibit C-4 Exhibit A-3 Exhibit A-3 Exhibit A-3 Exhibit A-3 Exhibit A-4 Exhibit B Exhibit B-1 Exhibit B-2 Exhibit B-3 Exhibit B-3	

#### APPLICATION OF SPUR ENERGY PARTNERS LLC FOR COMPULSORY POOLING, EDDY COUNTY, NEW MEXICO

Case No. 23094

#### SUPPLEMENTAL SELF-AFFIRMED STATEMENT OF DANA S. HARDY

1. I am attorney in fact and authorized representative of Spur Energy Partners, LLC, the Applicant herein.

2. I am familiar with the Notice Letter attached as **Exhibit C-1 (SUPP)** and caused the Notice Letter to be sent to the parties set out in the chart attached as **Exhibit C-2 (SUPP)**.

3. The above-referenced Application was provided, along with the Notice Letters, to the recipients listed in Exhibit C-2 (SUPP.)

4. Exhibit C-2 (SUPP) also provides the date each Notice Letter was sent and the date each return was received.

5. Copies of the certified mail green cards and white slips are attached as **Exhibit C-3 (SUPP)** as supporting documentation for proof of mailing and the information provided on Exhibit C-2 (SUPP).

6. On October 13, 2022, I caused a notice to be published to all interested parties in the Carlsbad Current Argus. An Affidavit of Publication from the Legal Clerk of the Carlsbad Current Argus, along with a copy of the notice publication, is attached as **Exhibit C-4 (SUPP)**.

/s/ Dana S. Hardy Dana S. Hardy November 14, 2022\_ Date

> Spur Energy Partners LLC Case No. 23094 Exhibit C (SUPP)



### HINKLE SHANOR LLP

ATTORNEYS AT LAW P.O. BOX 2068 SANTA FE, NEW MEXICO 87504 505-982-4554 (FAX) 505-982-8623

WRITER: Dana S. Hardy, Partner dhardy@hinklelawfirm.com

## VIA CERTIFIED MAIL

October 5, 2022

# <u>RETURN RECEIPT REQUESTED</u>

TO ALL PARTIES ENTITLED TO NOTICE

# Re: Case No. 23094 - Application of Spur Energy Partners, LLC for Compulsory Pooling, Eddy County, New Mexico.

To whom it may concern:

This letter is to advise you that the enclosed application was filed with the New Mexico Oil Conservation Division. The hearing will be conducted on **November 3**, **2022** beginning at 8:15 a.m.

Hearings are currently conducted remotely. To participate in the electronic hearing, see the instructions posted on the OCD Hearings website: <u>https://www.emnrd.nm.gov/ocd/hearing-info/</u>. You are not required to attend this hearing, but as an owner of an interest that may be affected by this application, you may appear and present testimony. Failure to appear at that time and become a party of record will preclude you from challenging the matter at a later date.

Pursuant to Division Rule 19.15.4.13.B, a party who intends to present evidence at the hearing shall file a pre-hearing statement and serve copies on other parties, or the attorneys of parties who are represented by counsel, at least four business days in advance of a scheduled hearing, but in no event later than 5:00 p.m. Mountain Time, on the Thursday preceding the scheduled hearing date. The statement must be submitted through the OCD E-Permitting system (https://wwwapps.emnrd.state.nm.us/ocd/ocdpermitting/) or via e-mail to ocd.hearings@state.nm.us and should include: the names of the parties and their attorneys, a concise statement of the case, the names of all witnesses the party will call to testify at the hearing, the approximate time the party will need to present its case, and identification of any procedural matters that are to be resolved prior to the hearing.

Please do not hesitate to contact me if you have questions regarding this matter.

Sincerely,

/s/ Dana S. Hardy

Dana S. Hardy

Enclosure

PO BOX 10 ROSWELL, NEW MEXICO 88202 (575) 622-6510 FAX (575) 623-9332 7601 JEFFERSON ST NE · SUITE 180 ALBUQUERQUE, NEW MEXICO 87109 505-858-8320 (FAX) 505-858-8321 Spur Energy Partners LLC Case No. 23094 Exhibit C-1 (SUPP)

PO BOX 2068 SANTA FE, NEW MEXICO 87504 (505) 982-4554 FAX (505) 982-8623

#### APPLICATION OF SPUR ENERGY PARTNERS LLC FOR COMPULSORY POOLING, EDDY COUNTY, NEW MEXICO

CASE NO. 23094

#### NOTICE LETTER CHART

g 4/22): hal ffice. g 4/22): transit
ual ffice. g 4/22):
ffice. g 4/22):
ffice. g 4/22):
g 4/22):
4/22):
4/22):
4/22):
4/22):
4/22):
,
transit
transit
<b>5</b>
4/22):
rived at
5
4/22):
ed to an
dress.

Spur Energy Partners LLC Case No. 23094 Exhibit C-2 (SUPP)

#### APPLICATION OF SPUR ENERGY PARTNERS LLC FOR COMPULSORY POOLING, EDDY COUNTY, NEW MEXICO

CASE NO. 23094

#### NOTICE LETTER CHART

Leonard Latch aka Rex Leonard Latch c/o Leonard Mason 3741 Ridge Rd SE	10/05/22	10/17/22
Smyrna, GA 30080 Longfellow LH, LLC 8115 Preston Road, Ste 800 Dallas, TX 75225	10/05/22	10/14/22
Manix Royalty, LLC 3300 N "A" Street, Bldg 8, Ste 106 Midland, TX 79705	10/05/22	10/18/22 Return to sender.
Matthews-Link Properties, Ltd. 500 W. Texas, TWR 1, Ste 1260 Midland, TX 79701	10/05/22	10/18/22 Return to sender.
McCaw Properties LLC P.O. Box 376 Artesia, NM 88211	10/05/22	10/13/22
W.C. McManus c/o Leslie Alura Spikes Green 211 N 3rd Street Geneva, IL 60134	10/05/22	10/24/22 Return to sender.
W.C. McManus c/o Cynthia Spikes High 2308 Lawnmont Avenue Austin, TX 78756	10/05/22	Per USPS Tracking (Last checked 11/14/22): 10/24/22 – Delivered to an individual at the address.
W.C. McManus c/o Johnnie Kay Spikes Moore 7003 Oxford Avenue Lubbock, TX 79413	10/05/22	10/18/22 Return to sender.
W.C. McManus c/o Patsy Ann Spikes Sherrod 2008 Crescent Road Victoria, BC V8S2H2	10/05/22	10/25/22
Milagros de Gloria, Inc. P.O. Box 10886 Midland, TX 79702	10/05/22	10/17/22

#### APPLICATION OF SPUR ENERGY PARTNERS LLC FOR COMPULSORY POOLING, EDDY COUNTY, NEW MEXICO

CASE NO. 23094

#### NOTICE LETTER CHART

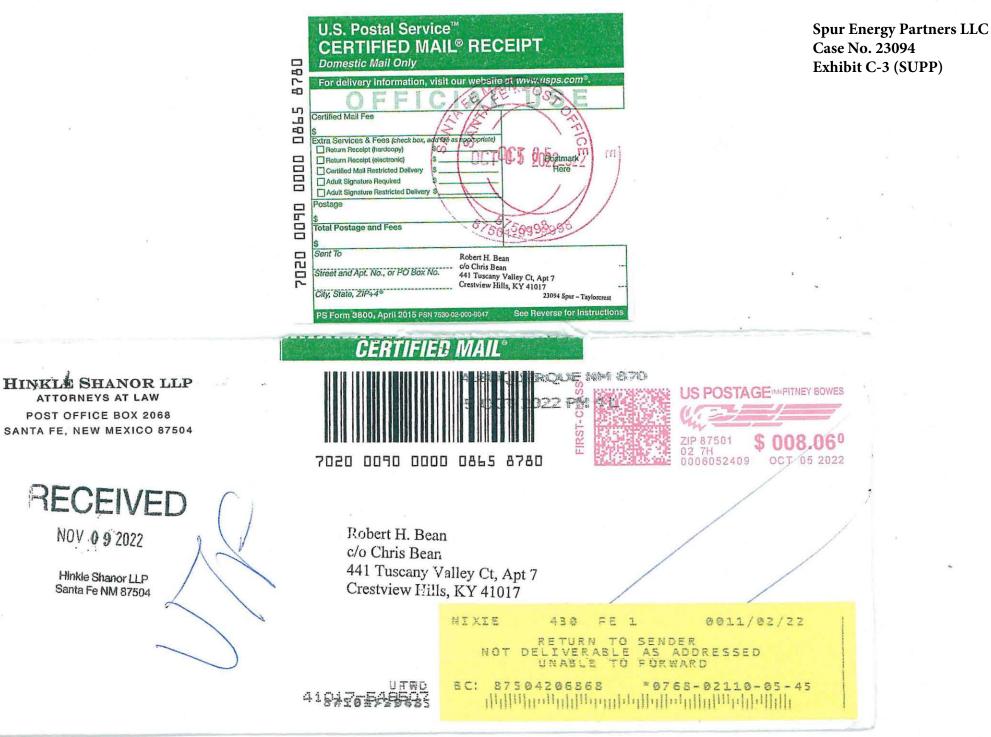
Mission Resources Company	10/05/22	10/18/22
Mission Creek Resources, LLC		Return to sender.
25511 Budde Rd,		
The Woodlands, TX 77380		
Pecos Oil & Gas LLC	10/05/22	10/14/22
P.O. Box 1370		
Artesia, NM 88211		
Pure Energy Group, Inc.	10/05/22	Per USPS Tracking
22610 US Highway 281 North #218		(Last checked 11/14/22):
San Antonio, TX 78258		
		10/14/22 – Item in transit
		to next facility.
William "W.M." Ryan	10/05/22	10/11/22
c/o Debra Jo Nash		
6916 Freeport Ave		
Lubbock, TX 79424		
William "W.M." Ryan	10/05/22	11/19/22
c/o David L. Price		Return to sender.
1424 Blackhawk Circle		
Granbury, TX 76048		
Silverback O-1, LLC	10/05/22	10/14/22
19707 IH 10 W, Ste 201		
San Antonio, TX 78257		
Bobby L. Smith	10/05/22	Per USPS Tracking
11201 Norfolk Ave #12		(Last checked 11/14/22):
Lubbock, TX 79423		
		11/10/22 – Individual
		picked up item from post
		office.
Thomas Ray Smith	10/05/22	Per USPS Tracking
5818 Dominion Ridge Circle		(Last checked 11/14/22):
San Angelo, TX 76904		
		10/14/22 – Item in transit
		to next facility.
C. Alvin White	10/05/22	Per USPS Tracking
c/o Byron H White		(Last checked 11/14/22):
80 Celestial Way		
Jupiter, FL 33458		10/31/22 – Item delivered
		to individual at the address.

#### APPLICATION OF SPUR ENERGY PARTNERS LLC FOR COMPULSORY POOLING, EDDY COUNTY, NEW MEXICO

CASE NO. 23094

#### NOTICE LETTER CHART

C. Alvin White c/o Geoffrey B White 66 Boyden Rd	10/05/22	10/17/22
Conway, MA 01341		
Yates Brothers, a partnership	10/05/22	10/13/22
P.O. Box 1394		
Artesia, NM 88211		



Released to Imaging: 11/15/2022 9:32:46 AM



RETURN TO

SENDER

اللوالطياطيا والمتالوبا لوالسا والطيلية الطيلية الطيلية المتلا

\*

EIMIPITNEY BOWES

 $008.06^{\circ}$ 

and the

S

0006052409 COCT 05 2022

0010/09/22

\* 2693-82368-89-26

ZIP 87501

02 7H

31

FE 1

TURN TO SENDER VERABLE AS ADDRESSED ABLE TO FORWARD

S

799

T. UNABLE

NOT DE

UTF

ççşjo

BC: 87504206868

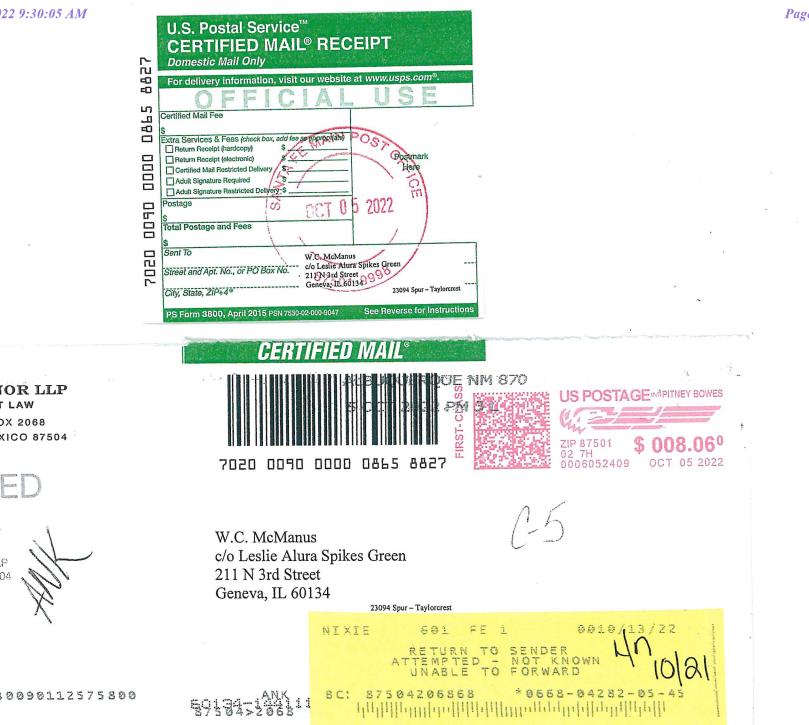




ATTORNEYS AT LAW DCT 2022 PM POST OFFICE BOX 2068 SANTA FE, NEW MEXICO 87504 JOIN 2290 0000 3427 2236 RECEIVED Matthews-Link Properties, Ltd. 500 W. Texas, TWR 1, Ste 1/260 OCT 1 8 2022 Midland, TX 797/01 Hinkle Shanor LLP Santa Fe NM 87504 MIXIE

\_.<u>....................</u>

Released to Imaging: 11/15/2022 9:32:46 AM



#### HINKLE SHANOR LLP ATTORNEYS AT LAW POST OFFICE BOX 2068 SANTA FE, NEW MEXICO 87504





Hinkle Shanor LLP Santa Fe NM 87504

Released to Imaging: 11/15/2022 9:32:46 AM

Received by OCD: 11/15/2022 9:30:05 AM





1

SENDER

ADDRE

55

10

0

IEN

11 17 16

87504206868

IA

875043388-820901

BC:

0010/12/22

HINKLE SHANOR LLP ATTORNEYS AT LAW POST OFFICE BOX 2068 SANTA FE, NEW MEXICO 87504

```
ECEIVED
OCT 182022
```

Hinkle Shanor LLP Santa Fe NM 87504







U.S. Postal Service<sup>™</sup>









Received by

m

r-

μ

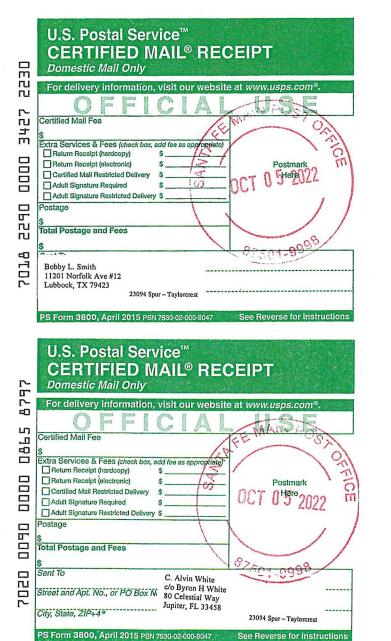
229

-0

701

п





U.S. Postal Service<sup>™</sup> **CERTIFIED MAIL® RECEIPT** T Domestic Mail Only 8111 For delivery information, visit our website at www.usps.com® MAINP 07E0 Certified Mail Fee FICE Extra Services & Fees (check box, add fee as appropriate) Return Receipt (hardcopy) ш s Postmark Hege022 S Return Receipt (electronic) \$ CT Certified Mail Restricted Delivery \$ Adult Signature Required \$ Adult Signature Restricted Delivery \$ 50 Postage 60 Total Postage and Fees 0098 1501 7021 Thomas Ray Smith 5818 Dominion Ridge Circle ŝ San Angelo, TX 76904 23094 Spur - Taylorcrest ĨĈ. PS Form 3800, April 2015 PSN 7530-02-000-9047 See Reverse for Instructions

### **Carlsbad Current Argus.**

Affidavit of Publication Ad # 0005446216 This is not an invoice

#### HINKLE SHANOR LLP 218 MONTEZUMA

#### SANTA FE, NM 87501

I, a legal clerk of the **Carlsbad Current Argus**, a newspaper published daily at the City of Carlsbad, in said county of Eddy, state of New Mexico and of general paid circulation in said county; that the same is a duly qualified newspaper under the laws of the State wherein legal notices and advertisements may be published; that the printed notice attached hereto was published in the regular and entire edition of said newspaper and not in supplement thereof in editions dated as follows:

10/13/2022

Legal Clerk

Subscribed and sworn before me this October 13,

2022:

State of WI, County of Brown NOTARY PUBLIC

1-7-95

KATHLEEN ALLEN Notary Public State of Wisconsin

My commission expires

Ad # 0005446216 PO #: Case No. 23094 # of Affidavits1

This is not an invoice

Spur Energy Partners LLC Case No. 23094 Exhibit C-4 (SUPP)

Received by OCD: 11/15/2022 9:30:05 AM

This is to notify all interest-ed parties, including Long-fellow LH, LLC; Silverback O-1, LLC; Pecos Oil & Gas LLC; Matthews-Link Properties, Ltd.; Sandra Jacobs; Bobby L. Smith; Milagros de Gloria, Inc.; Thomas Ray Smith; McCaw Properties LLC; Yates Brothers, a partnership: Cliff McCaw Properties LLC; Yates Brothers, a partnership; Cliff L. Dean; C. Alvin White; Robert N. Bean; W.C. McMa-nus; Leonard Latch; Frank Bass; William Ryan; Manix Royalty, LLC; John & Theresa Hillman Family Properties, LP; Pure Energy Group, Inc.; ConocoPhillips Company; Mission Resources Company; and their successors and as-Mission Resources Company; and their successors and as-signs, that the New Mexico Oil Conservation Division will conduct a hearing on an application submitted by Spur Energy Partners, LLC (Case No. 23094). The hear-ing will be conducted re-motely on November 3, 2022, beginning at 8:15 a.m. To participate in the elec-tronic hearing, see the in-structions posted on the OCD Hearings website for that date: https://www.emnr d.nm.gov/ocd/hearing-info/ d.nm.gov/ocd/hearing-info/, Applicant applies for an or-der pooling all uncommitted mineral interests in the Yeso formation underlying a 320acre, more or less, standard horizontal spacing unit com-prised of the N/2 of Section 25, Township 17 South, Range 27 East, Eddy County, New Mexico ("Unit"). The Unit will be dedicated to the following units and the start Unit Will be dedicated to the following wells: Taylorcrest 25 Federal 10H, to be hori-zontally drilled from a sur-face hole location in the NE/4 NE/4 (Unit A) of Section 25, Township 17 South, Range 27 East, to a bottom hole location in the SW/4 NW/4 (Unit E) of Section 25, Township 17 South, Range 27 East; the Taylorcrest 25 Federal 20H and Taylorcrest 25 Federal 20H and Taylorcrest 25 Federal 70H, to be hori-zontally drilled from a sur-face hole location in the NE/4 NE/4 (Unit A) of Section 25, Township 17 South, Range 27 East, to a bottom hole location in the NW/4 NW/4 (Unit D) of Section 25, Township 17 South, Range 27 East; and the Taylorcrest 25 Federal 21H, Taylorcrest 25 Federal 21H, Taylorcrest 25 Federal 21H, Taylorcrest 25 Federal 71H, and Taylorcrest 25 Federal 90H, to be horizontally drilled from a surface hole location in Lot 2 (SW/4 NW/4 equiva-lent) of Section 30, Township 17 South, Range 27 East, to a bottom hole lo-cation in the SV/4 NW/4 (Unit E) of Section 25, Township 17 South, Range 27 East, The completed in-tervals of the wells will be orthodox. The completed in-terval of the Taylorcrest 25 Federal 10H well will be lo-cated within 330'of the quarter-quarter section line separating the N/2 N/2 and S20 Acre standard horizon-tal spacing unit. Also to be considered will be the cost of drilling and completion of drilling and completing the wells and the allocation

of the cost, the designation of Spur as the operator of the wells, and a 200% charge for the risk involved in drilling and completing the wells. The wells are lo-cated approximately 9 miles southeast of Artesia, New Mexico. #5446216, Current Argus, October 13, 2022

•