# STATE OF NEW MEXICO ENERGY, MINERALS AND NATURAL RESOURCES DEPARTMENT OIL CONSERVATION DIVISION

APPLICATION OF OXY USA INC. FOR COMPULSORY POOLING, LEA COUNTY, NEW MEXICO.

**CASE NO. 23204** 

## NOTICE OF REVISED EXHIBIT A, EXHIBIT C-1 AND EXHIBIT C-2

OXY USA Inc., applicant in the above-referenced case, gives notice that it is filing the attached exhibits for acceptance into the record.

Revised Exhibit A: Compulsory Pooling Application Checklist is a corrected copy of the compulsory pooling checklist that includes the requested overhead and administrative rates for drilling and producing the wells in this case.

**Revised Exhibit C-1: C-102s** is a corrected copy of the C-102s that includes the pool name and pool code.

Revised Exhibit C-2: Land Tracts Map and Ownership Schedule is a corrected copy of the land tract map that matches the projected well paths indicated in the diagram to the projected well paths indicated in the C-102s.

Respectfully submitted,

HOLLAND & HART LLP

Michael H. Feldewert
Adam G. Rankin
Julia Broggi
Paula M. Vance
Post Office Box 2208
Santa Fe, New Mexico 87504-2208
(505) 988-4421
(505) 983-6043 Facsimile
mfeldewert@hollandhart.com
agrankin@hollandhart.com
jbroggi@hollandhart.com
pmvance@hollandhart.com

ATTORNEYS FOR OXY USA INC.

## **COMPULSORY POOLING APPLICATION CHECKLIST**

## ALL INFORMATION IN THE APPLICATION MUST BE SUPPORTED BY SIGNED AFFIDAVITS

Case: 23204	APPLICANT'S RESPONSE
Date	December 1, 2022
Applicant	OXY USA Inc.
Designated Operator & OGRID (affiliation if applicable)	OGRID No. 16696
Applicant's Counsel:	Holland & Hart LLP
Case Title:	APPLICATION OF OXY USA INC. FOR COMPULSORY POOLING, LEA COUNTY, NEW MEXICO.
Entries of Appearance/Intervenors:	N/A
Well Family	Stack Cats 25_36
Formation/Pool	
Formation Name(s) or Vertical Extent:	Wolfcamp (oil)
Primary Product (Oil or Gas):	Oil
Pooling this vertical extent:	N/A
Pool Name and Pool Code:	WC-025 G-08 S223227D; Upper Wolfcamp [Pool code 98286]
Well Location Setback Rules:	Statewide oil rules
Spacing Unit Size:	640 acres
Spacing Unit	
Type (Horizontal/Vertical)	Horizontal
Size (Acres)	640
Building Blocks:	40 acres
Orientation:	North-South
Description: TRS/County	W/2 of Sections 25 and 36, Township 22 South, Range 32 East, NMPM, Lea County, New Mexico
Standard Horizontal Well Spacing Unit (Y/N), If No, describe	Yes
Other Situations	
Depth Severance: Y/N. If yes, description	No
Proximity Tracts: If yes, description  BEFORE THE OIL CONSERVATION DIVISION  Santa Fe, New Mexico  Revised Exhibit No. A  Submitted by: OXY USA Inc.  Hearing Date: December 1, 2022  Case No. 23204	Yes; The completed interval of the Stack Cats 25 36  Fed Com #311H is expected to remain within 330 feet of the adjoining quarter-quarter section (or equivalent) tracts to allow inclusion of these proximity tracts within the proposed horizontal spacing unit under 19.15.16.15.B(1)(b) NMAC.
Proximity Defining Well: if yes, description	Stack Cats 25 36 Fed Com #311H; see above.
Applicant's Ownership in Each Tract	See Exhibit C-2
Well(s)	
Name & API (if assigned), surface and bottom hole location, footages, completion target, orientation, completion status Retended bragingstanded 2 2:55:06 PM	

AECEIVER DY OCD. 12///2022 2.40.20 FM	Tuges
Tract List (including lease numbers and owners)	Exhibit C-2
Pooled Parties (including ownership type)	Exhibit C-2
Unlocatable Parties to be Pooled	N/A
Ownership Depth Severance (including percentage above & below)	N/A
Joinder	
Sample Copy of Proposal Letter	Exhibit C-3
List of Interest Owners (ie Exhibit A of JOA)	Exhibit C-2
Chronology of Contact with Non-Joined Working Interests	Exhibit C-4
Overhead Rates In Proposal Letter	Exhibit C-3; JOA
Cost Estimate to Drill and Complete	Exhibit C-3
Cost Estimate to Equip Well	Exhibit C-3
Cost Estimate for Production Facilities	Exhibit C-3
Geology	
Summary (including special considerations)	Exhibit D
Spacing Unit Schematic	Exhibit D-1, D-2
Gunbarrel/Lateral Trajectory Schematic	N/A
Well Orientation (with rationale)	Exhibit D
Target Formation	Exhibit D, D-3, D-4
HSU Cross Section	Exhibit D-3
Depth Severance Discussion	N/A
Forms, Figures and Tables	
C-102	Exhibit C-1
Tracts	Exhibit C-2
Summary of Interests, Unit Recapitulation (Tracts)	Exhibit C-2
General Location Map (including basin)	Exhibit D-1, D-2
Well Bore Location Map	Exhibit D-1, D-2
Structure Contour Map - Subsea Depth	Exhibit D-3
Cross Section Location Map (including wells)	Exhibit D-3, D-4
Cross Section (including Landing Zone)	Exhibit D-3, D-4
Additional Information	
Special Provisions/Stipulations	N/A
CERTIFICATION: I hereby certify that the information pro	
Printed Name (Attorney or Party Representative):	Paula M. Vance
Signed Name (Attorney or Party Representative):	
Date:	7-Dec-22

<u>District I</u> 1625 N. French Dr., Hobbs, NM 88240 Phone: (575) 393-6161 Fax: (575) 393-0720

District III

<u>District II</u> 811 S. First St., Artesia, NM 88210 Phone: (575) 748-1283 Fax: (575) 748-9720

1000 Rio Brazos Road, Aztec, NM 87410 Phone: (505) 334-6178 Fax: (505) 334-6170 District IV

1220 S. St. Francis Dr., Santa Fe, NM 87505 Phone: (505) 476-3460 Fax: (505) 476-3462 State of New Mexico
Energy, Minerals & Natural Resources Department
OIL CONSERVATION DIVISION
1220 South St. Francis Dr.

Santa Fe, NM 87505

Form C-102 Revised August 1, 2011 Submit one copy to appropriate District Office

WELL LOCATION AND ACREAGE DEDICATION PLAT

<sup>1</sup> API Number		<sup>2</sup> Pool Code <sup>3</sup> Pool Na			
30-025-		98177	WC-025 G-09 S223332A, UPR WOLFCAMP		
<sup>4</sup> Property Code			roperty Name	<sup>6</sup> Well Number	
		STACK CAT	'S 25_36 FED COM	31H	
7 OGRID No.		8 O <sub>l</sub>	perator Name	<sup>9</sup> Elevation	
16696		OXY	USA INC.	3756'	


<sup>10</sup> Surface Location

UL or lot no.	Section	Township	Range	Lot Idn	Feet from the	North/South line	Feet from the	East/West line	County	l
N	24	22S	32E		390	SOUTH	1335	WEST	LEA	ĺ
D 77.1.7 1 70.D100 D 0 0										

<sup>11</sup> Bottom Hole Location If Different From Surface

UL or lot no.	Section	Township	Range	Lot Idn	Feet from the	North/South line	Feet from the	East/West line	County
M	36	22S	32E		20	SOUTH	330	WEST	LEA
12 Dedicated Acres	13 Joint or	Infill 14	Consolidation	Code 15 Or	der No.				
640.0									

No allowable will be assigned to this completion until all interests have been consolidated or a non-standard unit has been approved by the division.



Distances/areas relative to NAD 83 Combined Scale Factor: 0.99975697 Convergence Angle: 00°04'14.40001"

BEFORE THE OIL CONSERVATION DIVISION
Santa Fe, New Mexico
REVISED Exhibit No. C-1
Submitted by: OXY USA Inc.
Hearing Date: December 1, 2022
Case No. 23204

District I

1625 N. French Dr., Hobbs, NM 88240 Phone: (575) 393-6161 Fax: (575) 393-0720 District II

811 S. First St., Artesia, NM 88210 Phone: (575) 748-1283 Fax: (575) 748-9720 District III

1000 Rio Brazos Road, Aztec, NM 87410 Phone: (505) 334-6178 Fax: (505) 334-6170 District IV

1220 S. St. Francis Dr., Santa Fe, NM 87505 Phone: (505) 476-3460 Fax: (505) 476-3462

State of New Mexico

Energy, Minerals & Natural Resources Department OIL CONSERVATION DIVISION 1220 South St. Francis Dr.

Santa Fe, NM 87505

Form C-102 Revised August 1, 2011 Submit one copy to appropriate District Office

## WELL LOCATION AND ACREAGE DEDICATION PLAT


<sup>1</sup> API Number		<sup>2</sup> Pool Code	<sup>3</sup> Pool Name		
30-025-		98177	WC-025 G-09 S223332A, UPR WOLFCAMP		
<sup>4</sup> Property Code <sup>5</sup> P			roperty Name 6 Well Number		
		STACK CAT	'S 25_36 FED COM	32H	
<sup>7</sup> OGRID No.		8 O <sub>l</sub>	perator Name	<sup>9</sup> Elevation	
16696 OXY			USA INC.	3757'	

## <sup>10</sup> Surface Location

UL or lot no.	Section	Township	Range	Lot Idn	Feet from the	North/South line	Feet from the	East/West line	County	ĺ
N	24	22S	32E		390	SOUTH	1395	WEST	LEA	ĺ
<sup>11</sup> Bottom Hole Location If Different From Surface										

UL or lot no.	Section	Township	Range	Lot Idn	Feet from the	North/South line	Feet from the	East/West line	County
N	36	22S	32E		20	SOUTH	1730	WEST	LEA
12 Dedicated Acres	13 Joint or	r Infill 14	Consolidation	Code 15 Or	der No.				
640.0									

No allowable will be assigned to this completion until all interests have been consolidated or a non-standard unit has been approved by the division.



Distances/areas relative to NAD 83 Combined Scale Factor: 0.99975697 Convergence Angle: 00°04'14.40001"

District I

1625 N. French Dr., Hobbs, NM 88240 Phone: (575) 393-6161 Fax: (575) 393-0720 District II

811 S. First St., Artesia, NM 88210 Phone: (575) 748-1283 Fax: (575) 748-9720

District III 1000 Rio Brazos Road, Aztec, NM 87410 Phone: (505) 334-6178 Fax: (505) 334-6170

District IV

1220 S. St. Francis Dr., Santa Fe, NM 87505 Phone: (505) 476-3460 Fax: (505) 476-3462

## State of New Mexico Energy, Minerals & Natural Resources Department OIL CONSERVATION DIVISION 1220 South St. Francis Dr. Santa Fe, NM 87505

Form C-102 Revised August 1, 2011 Submit one copy to appropriate District Office

WELL LOCATION AND ACREAGE DEDICATION PLAT

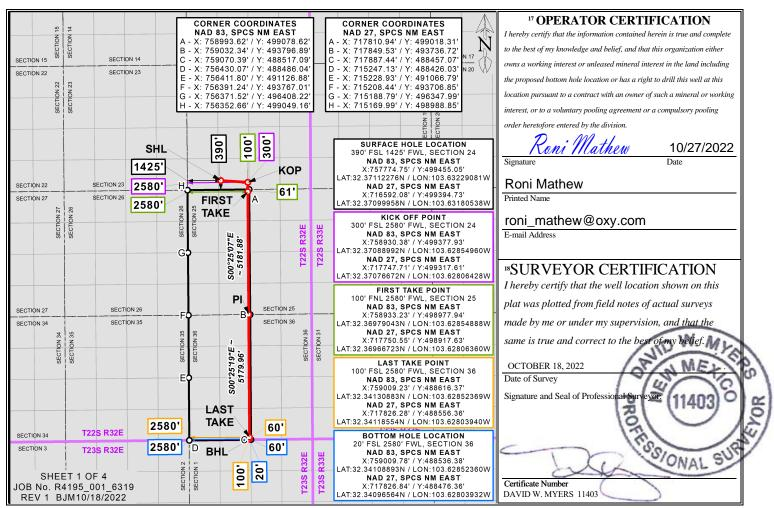
<sup>1</sup> API Number		<sup>2</sup> Pool Code	<sup>3</sup> Pool Name		
30-025-		98177	WC-025 G-09 S223332A, UPR WOLFCAMP		
<sup>4</sup> Property Code		<sup>5</sup> P1	roperty Name	<sup>6</sup> Well Number	
		STACK CAT	S 25_36 FED COM	33H	
<sup>7</sup> OGRID No.		8 O <sub>l</sub>	perator Name	<sup>9</sup> Elevation	
16696 OXY			USA INC.	3757'	

<sup>10</sup> Surface Location

UL or lot no.	Section	Township	Range	Lot Idn	Feet from the	North/South line	Feet from the	East/West line	County
N	24	22S	32E		390	SOUTH	1425	WEST	LEA
<sup>11</sup> Bottom Hole Location If Different From Surface									
III. or lot no	Section	Township	Range	Lot Idn	Feet from the	North/South line	Feet from the	Fact/West line	County

UL or lot no.	Section	Township	Range	Lot Idn	Feet from the	North/South line	Feet from the	East/West line	County
N	36	22S	32E		20	SOUTH	2580	WEST	LEA
12 Dedicated Acres	<sup>13</sup> Joint or	Infill <sup>14</sup> (	Consolidation	Code 15 Or	der No.				
640.0									

No allowable will be assigned to this completion until all interests have been consolidated or a non-standard unit has been approved by the division.



Distances/areas relative to NAD 83 Combined Scale Factor: 0.99975697 Convergence Angle: 00°04'14.40001"

District I

1625 N. French Dr., Hobbs, NM 88240 Phone: (575) 393-6161 Fax: (575) 393-0720 District II

811 S. First St., Artesia, NM 88210

Phone: (575) 748-1283 Fax: (575) 748-9720 District III

1000 Rio Brazos Road, Aztec, NM 87410 Phone: (505) 334-6178 Fax: (505) 334-6170 District IV

1220 S. St. Francis Dr., Santa Fe, NM 87505 Phone: (505) 476-3460 Fax: (505) 476-3462 State of New Mexico

Energy, Minerals & Natural Resources Department OIL CONSERVATION DIVISION 1220 South St. Francis Dr.

Santa Fe, NM 87505

Form C-102 Revised August 1, 2011 Submit one copy to appropriate District Office

## WELL LOCATION AND ACREAGE DEDICATION PLAT

<sup>1</sup> API Number		<sup>2</sup> Pool Code	<sup>3</sup> Pool Name		
30-025-		98177	WC-025 G-09 S223332A, UPR WOLFCAMP		
<sup>4</sup> Property Code			Property Name <sup>6</sup> Well Number		
		STACK CAT	'S 25_36 FED COM	311H	
<sup>7</sup> OGRID No.		8 O <sub>l</sub>	perator Name	<sup>9</sup> Elevation	
16696 OXY			USA INC.	3757'	

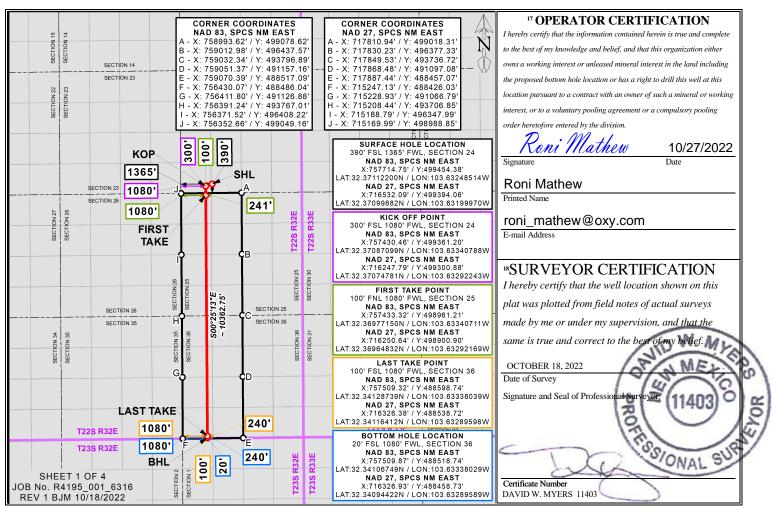
## <sup>10</sup> Surface Location

UL or lot no.	Section	Township	Range	Lot Idn	Feet from the	North/South line	Feet from the	East/West line	County
N	24	22S	32E		390	SOUTH	1365	WEST	LEA

#### <sup>11</sup> Bottom Hole Location If Different From Surface

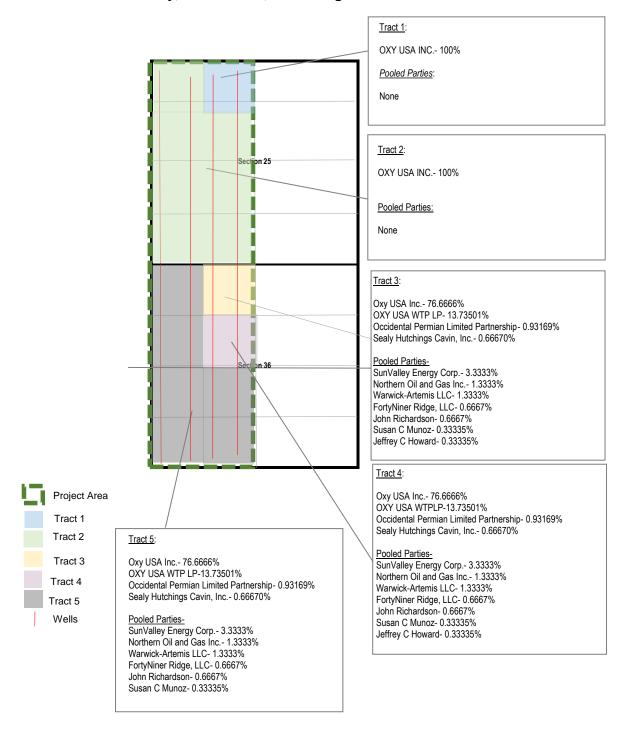
			DU		c Location ii	Difficient 1 101.	II Surracc		
UL or lot no.	Section	Township	Range	Lot Idn	Feet from the	North/South line	Feet from the	East/West line	County
M	36	22S	32E		20	SOUTH	1080	WEST	LEA
12 Dedicated Acres 13 Joint or Infill 14 Consolidation Code			Code 15 Or	der No.					
640.0									

No allowable will be assigned to this completion until all interests have been consolidated or a non-standard unit has been approved by the division.



Distances/areas relative to NAD 83 Combined Scale Factor: 0.99975697 Convergence Angle: 00°04'14.40001"

## W/2 of Section 25 and 36, T22S-R32E, Lea County, New Mexico, containing 640 acres



		W/2 of Section 25 and 36,Township 22 South, Range 32 East, Lea County, NM	Total Acres in proposed spacing unit:	640
			,	
Tract 1	100 000000%	NE/4NW/4 of Section 25  OXY USA INC.	Acres contributed to proposed spacing unit:	40
	100.00000070	OAT GOATING.		
		Total Committed Interest Total Uncommitted Interest		100.000000% 0.000000%
Tract 2		NW/4NW/4, S/2NW/4,SW/4 of Section 25		
	100.000000%	OXY USA INC.	Acres contributed to proposed spacing unit:	280
		Total Committed Interest		100.000000%
		Total Uncommitted Interest		0.000000%
Tract 3		NE/4NW/4 of Section 36	Acres contributed to proposed spacing unit:	40
		OXY USA Inc.		
		OXY USA WTP Limited Partnership Occidental Permian Limited Partnership		
		SunValley Energy Corporation		
		Northern Oil and Gas Inc.		
		Warwick-Artemis LLC		
		FortyNiner Ridge, LLC John Richardson		
		Sealy Hutchings Cavin, Inc.		
		Susan C. Munoz		
	0.333350% 100.000000%	Jeffrey C. Howard		
		Total Committed Interest		92.000000%
		Total Uncommitted Interest		8.000000%
Tract 4		SE/ANW/A of Section 36		
Tract 4		SE/4NW/4 of Section 36	Acres contributed to proposed spacing unit:	40
Tract 4	76.666600%	SE/4NW/4 of Section 36  OXY USA Inc.	Acres contributed to proposed spacing unit:	40
Tract 4	13.735009%	OXY USA Inc. OXY USA WTP Limited Partnership	Acres contributed to proposed spacing unit:	40
Tract 4	13.735009% 0.931691%	OXY USA Inc. OXY USA WTP Limited Partnership Occidental Permian Limited Partnership	Acres contributed to proposed spacing unit:	40
Tract 4	13.735009% 0.931691% 3.333300%	OXY USA Inc. OXY USA WTP Limited Partnership	Acres contributed to proposed spacing unit:	40
Tract 4	13.735009% 0.931691% 3.333300% 1.333300% 1.333300%	OXY USA Inc. OXY USA WTP Limited Partnership Occidental Permian Limited Partnership SunValley Energy Corporation Northern Oil and Gas Inc. Warwick-Artemis LLC	Acres contributed to proposed spacing unit:	40
Tract 4	13.735009% 0.931691% 3.333300% 1.333300% 0.666700%	OXY USA Inc. OXY USA WTP Limited Partnership Occidental Permian Limited Partnership SunValley Energy Corporation Northern Oil and Gas Inc. Warwick-Artemis LLC FortyNiner Ridge, LLC	Acres contributed to proposed spacing unit:	40
Tract 4	13.735009% 0.931691% 3.333300% 1.333300% 0.666700% 0.666700%	OXY USA Inc. OXY USA WTP Limited Partnership Occidental Permian Limited Partnership SunValley Energy Corporation Northern Oil and Gas Inc. Warwick-Artemis LLC FortyNiner Ridge, LLC John Richardson	Acres contributed to proposed spacing unit:	40
Tract 4	13.735009% 0.931691% 3.333300% 1.333300% 0.666700% 0.666700% 0.666700%	OXY USA Inc. OXY USA WTP Limited Partnership Occidental Permian Limited Partnership SunValley Energy Corporation Northern Oil and Gas Inc. Warwick-Artemis LLC FortyNiner Ridge, LLC	Acres contributed to proposed spacing unit:	40
Tract 4	13.735009% 0.931691% 3.333300% 1.333300% 0.666700% 0.666700% 0.666700% 0.333350% 0.333350%	OXY USA Inc. OXY USA NTP Limited Partnership Occidental Permian Limited Partnership SunValley Energy Corporation Northern Oil and Gas Inc. Warwick-Artemis LLC FortyNiner Ridge, LLC John Richardson Sealy Hutchings Cavin, Inc. Susan C. Munoz Jeffrey C. Howard	Acres contributed to proposed spacing unit:	40
Tract 4	13.735009% 0.931691% 3.333300% 1.333300% 0.666700% 0.666700% 0.666700% 0.333350%	OXY USA Inc. OXY USA NTP Limited Partnership Occidental Permian Limited Partnership SunValley Energy Corporation Northern Oil and Gas Inc. Warwick-Artemis LLC FortyNiner Ridge, LLC John Richardson Sealy Hutchings Cavin, Inc. Susan C. Munoz Jeffrey C. Howard	Acres contributed to proposed spacing unit:	40
Tract 4	13.735009% 0.931691% 3.333300% 1.333300% 0.666700% 0.666700% 0.666700% 0.333350% 0.333350%	OXY USA Inc. OXY USA NTP Limited Partnership Occidental Permian Limited Partnership SunValley Energy Corporation Northern Oil and Gas Inc. Warwick-Artemis LLC FortyNiner Ridge, LLC John Richardson Sealy Hutchings Cavin, Inc. Susan C. Munoz Jeffrey C. Howard	Acres contributed to proposed spacing unit:	92.000000%
Tract 4	13.735009% 0.931691% 3.333300% 1.333300% 0.666700% 0.666700% 0.666700% 0.333350% 0.333350%	OXY USA Inc. OXY USA WTP Limited Partnership Occidental Permian Limited Partnership SunValley Energy Corporation Northern Oil and Gas Inc. Warwick-Artemis LLC FortyNiner Ridge, LLC John Richardson Sealy Hutchings Cavin, Inc. Susan C. Munoz Jeffrey C. Howard	Acres contributed to proposed spacing unit:	
Tract 4	13.735009% 0.931691% 3.333300% 1.333300% 0.666700% 0.666700% 0.666700% 0.333350% 0.333350%	OXY USA Inc. OXY USA WTP Limited Partnership Occidental Permian Limited Partnership SunValley Energy Corporation Northern Oil and Gas Inc. Warwick-Artemis LLC FortyNiner Ridge, LLC John Richardson Sealy Hutchings Cavin, Inc. Susan C. Munoz Jeffrey C. Howard		92.000000% 8.000000%
	13.735009% 0.931691% 3.333300% 1.333300% 0.666700% 0.666700% 0.666700% 0.333350% 100.000000%	OXY USA Inc. OXY USA WTP Limited Partnership Occidental Permian Limited Partnership SunValley Energy Corporation Northern Oil and Gas Inc. Warwick-Artemis LLC FortyNiner Ridge, LLC John Richardson Sealy Hutchings Cavin, Inc. Susan C. Munoz Jeffrey C. Howard  Total Committed Interest Total Uncommitted Interest W/2NW/4, SW/4 of Section 36	Acres contributed to proposed spacing unit:  Acres contributed to proposed spacing unit:	92.000000%
	13.735009% 0.931691% 3.333300% 1.333300% 0.666700% 0.666700% 0.666700% 0.333350% 100.000000%	OXY USA Inc. OXY USA WTP Limited Partnership Occidental Permian Limited Partnership SunValley Energy Corporation Northern Oil and Gas Inc. Warwick-Artemis LLC FortyNiner Ridge, LLC John Richardson Sealy Hutchings Cavin, Inc. Susan C. Munoz Jeffrey C. Howard  Total Committed Interest Total Uncommitted Interest W/2NW/4, SW/4 of Section 36 OXY USA Inc.		92.000000% 8.000000%
	13.735009% 0.931691% 3.333300% 1.333300% 0.666700% 0.666700% 0.333350% 100.000000% 76.666600% 13.735009% 0.931691%	OXY USA Inc. OXY USA WTP Limited Partnership Occidental Permian Limited Partnership SunValley Energy Corporation Northern Oil and Gas Inc. Warwick-Artemis LLC FortyNiner Ridge, LLC John Richardson Sealy Hutchings Cavin, Inc. Susan C. Munoz Jeffrey C. Howard  Total Committed Interest Total Uncommitted Interest W/2NW/4, SW/4 of Section 36  OXY USA Inc. OXY USA Inc. OXY USA WTP Limited Partnership Occidental Permian Limited Partnership		92.000000% 8.000000%
	13.735009% 0.931691% 3.333300% 1.333300% 0.666700% 0.666700% 0.666700% 0.333350% 100.000000%  76.666600% 13.735009% 0.931691% 3.333300%	OXY USA Inc. OXY USA WTP Limited Partnership Occidental Permian Limited Partnership SunValley Energy Corporation Northern Oil and Gas Inc. Warwick-Artemis LLC FortyNiner Ridge, LLC John Richardson Sealy Hutchings Cavin, Inc. Susan C. Munoz Jeffrey C. Howard  Total Committed Interest Total Uncommitted Interest W/2NW/4, SW/4 of Section 36  OXY USA Inc. OXY USA Inc. OXY USA WTP Limited Partnership Occidental Permian Limited Partnership SunValley Energy Corporation		92.000000% 8.000000%
	13.735009% 0.931691% 3.333300% 1.333300% 0.666700% 0.666700% 0.333350% 100.000000%  76.666600% 13.735009% 0.931691% 3.333300% 1.333300%	OXY USA Inc. OXY USA WTP Limited Partnership Occidental Permian Limited Partnership SunValley Energy Corporation Northern Oil and Gas Inc. Warwick-Artemis LLC FortyNiner Ridge, LLC John Richardson Sealy Hutchings Cavin, Inc. Susan C. Munoz Jeffrey C. Howard  Total Committed Interest Total Uncommitted Interest W/2NW/4, SW/4 of Section 36  OXY USA Inc. OXY USA NTP Limited Partnership Occidental Permian Limited Partnership SunValley Energy Corporation Northern Oil and Gas Inc.		92.000000% 8.000000%
	13.735009% 0.931691% 3.333300% 1.333300% 0.666700% 0.666700% 0.333350% 100.000000%  76.666600% 13.735009% 0.931691% 3.333300% 1.333300% 1.333300%	OXY USA Inc. OXY USA WTP Limited Partnership Occidental Permian Limited Partnership SunValley Energy Corporation Northern Oil and Gas Inc. Warwick-Artemis LLC FortyNiner Ridge, LLC John Richardson Sealy Hutchings Cavin, Inc. Susan C. Munoz Jeffrey C. Howard  Total Committed Interest Total Uncommitted Interest W/2NW/4, SW/4 of Section 36  OXY USA Inc. OXY USA Inc. OXY USA WTP Limited Partnership Occidental Permian Limited Partnership SunValley Energy Corporation		92.000000% 8.000000%
	13.735009% 0.931691% 3.333300% 1.333300% 0.666700% 0.666700% 0.666700% 0.333350% 100.000000%  76.666600% 13.735009% 0.931691% 3.333300% 1.333300% 0.666700%	OXY USA Inc. OXY USA WTP Limited Partnership Occidental Permian Limited Partnership SunValley Energy Corporation Northern Oil and Gas Inc. Warwick-Artemis LLC FortyNiner Ridge, LLC John Richardson Sealy Hutchings Cavin, Inc. Susan C. Munoz Jeffrey C. Howard  Total Committed Interest Total Uncommitted Interest W/2NW/4, SW/4 of Section 36  OXY USA Inc. OXY USA WTP Limited Partnership Occidental Permian Limited Partnership SunValley Energy Corporation Northern Oil and Gas Inc. Warwick-Artemis LLC		92.000000% 8.000000%
	13.735009% 0.931691% 3.333300% 1.333300% 0.666700% 0.666700% 0.333350% 100.000000%  76.666600% 0.931691% 3.333300% 1.333300% 1.333300% 0.666700% 0.666700% 0.666700%	OXY USA Inc. OXY USA WTP Limited Partnership Occidental Permian Limited Partnership SunValley Energy Corporation Northern Oil and Gas Inc. Warwick-Artemis LLC FortyNiner Ridge, LLC John Richardson Sealy Hutchings Cavin, Inc. Susan C. Munoz Jeffrey C. Howard  Total Committed Interest Total Uncommitted Interest W/2NW/4, SW/4 of Section 36  OXY USA Inc. OXY USA Inc. OXY USA WTP Limited Partnership Occidental Permian Limited Partnership SunValley Energy Corporation Northern Oil and Gas Inc. Warwick-Artemis LLC FortyNiner Ridge, LLC John Richardson Sealy Hutchings Cavin, Inc.		92.000000% 8.000000%
	13.735009% 0.931691% 3.333300% 1.333300% 0.666700% 0.666700% 0.333350% 100.000000%  76.666600% 13.735009% 0.931691% 3.333300% 1.333300% 1.333300% 0.666700% 0.666700% 0.666700% 0.666700% 0.333350%	OXY USA Inc. OXY USA WTP Limited Partnership Occidental Permian Limited Partnership SunValley Energy Corporation Northern Oil and Gas Inc. Warwick-Artemis LLC FortyNiner Ridge, LLC John Richardson Sealy Hutchings Cavin, Inc. Susan C. Munoz Jeffrey C. Howard  Total Committed Interest Total Uncommitted Interest Wi2NW/4, SW/4 of Section 36  OXY USA Inc. OXY USA WTP Limited Partnership Occidental Permian Limited Partnership SunValley Energy Corporation Northern Oil and Gas Inc. Warwick-Artemis LLC FortyNiner Ridge, LLC John Richardson Sealy Hutchings Cavin, Inc. Susan C. Munoz		92.000000% 8.000000%
	13.735009% 0.931691% 3.333300% 1.333300% 0.666700% 0.666700% 0.333350% 100.000000%  76.666600% 13.735009% 0.931691% 3.333300% 1.333300% 1.333300% 0.666700% 0.666700% 0.666700% 0.666700% 0.333350%	OXY USA Inc. OXY USA WTP Limited Partnership Occidental Permian Limited Partnership SunValley Energy Corporation Northern Oil and Gas Inc. Warwick-Artemis LLC FortyNiner Ridge, LLC John Richardson Sealy Hutchings Cavin, Inc. Susan C. Munoz Jeffrey C. Howard  Total Committed Interest Total Uncommitted Interest Wi2NW/4, SW/4 of Section 36  OXY USA Inc. OXY USA WTP Limited Partnership Occidental Permian Limited Partnership SunValley Energy Corporation Northern Oil and Gas Inc. Warwick-Artemis LLC FortyNiner Ridge, LLC John Richardson Sealy Hutchings Cavin, Inc. Susan C. Munoz Jeffrey C. Howard		92.000000% 8.000000%
	13.735009% 0.931691% 3.333300% 1.333300% 0.666700% 0.666700% 0.666700% 0.333350% 100.00000%  76.666600% 13.735009% 0.931691% 3.333300% 1.333300% 0.666700% 0.666700% 0.333350%	OXY USA Inc. OXY USA WTP Limited Partnership Occidental Permian Limited Partnership SunValley Energy Corporation Northern Oil and Gas Inc. Warwick-Artemis LLC FortyNiner Ridge, LLC John Richardson Sealy Hutchings Cavin, Inc. Susan C. Munoz Jeffrey C. Howard  Total Committed Interest Total Uncommitted Interest Wi2NW/4, SW/4 of Section 36  OXY USA Inc. OXY USA WTP Limited Partnership Occidental Permian Limited Partnership SunValley Energy Corporation Northern Oil and Gas Inc. Warwick-Artemis LLC FortyNiner Ridge, LLC John Richardson Sealy Hutchings Cavin, Inc. Susan C. Munoz Jeffrey C. Howard		92.000000% 8.000000%

KEY
Indicates Party to be Pooled