STATE OF NEW MEXICO DEPARTMENT OF ENERGY, MINERALS AND NATURAL RESOURCES OIL CONSERVATION DIVISION

APPLICATION OF BTA OIL PRODUCERS, LLC FOR COMPULSORY POOLING, LEA COUNTY, NEW MEXICO.

CASE NO. 23326

EXHIBIT INDEX

Compulsory Pooling Checklist

Exhibit A	Self-Affirmed Statement of Kristeen Ramos
A-1	Application & Proposed Notice of Hearing
A-2	C-102
A-3	Plat of Tracts, Tract Ownership, Pooled Parties, Unit Recapitulation
A-4	Sample Well Proposal Letter & AFE
A-5	Chronology of Contact
Exhibit B	Self-Affirmed Statement of David Childers
B-1	Project Location Map
B-2	Subsea Structure Map
B-3	Stratigraphic Cross-Section
B-4	Gross Isopach Map
Exhibit C	Self-Affirmed Statement of Dana S. Hardy
C-1	Sample Notice Letter to All Interested Parties
C-2	Chart of Notice to All Interested Parties
C-3	Copies of Certified Mail Green Cards and White Slips
C-4	Affidavit of Publication for January 22, 2023

COMPULSORY POOLING APPLICATION CHECKLIST

Case: 23326	APPLICANT'S RESPONSE
Date	March 2, 2023
Applicant	BTA Oil Producers, LLC
Designated Operator & OGRID (affiliation if applicable)	OGRID No. 260297
Applicant's Counsel:	Hinkle Shanor LLP
Case Title:	Application of BTA Oil Producers, LLC for Compulsory Pooling, Lea County, New Mexico.
Entries of Appearance/Intervenors:	None
Well Family	Hideout
Formation/Pool	
Formation Name(s) or Vertical Extent:	Pennsylvanian Shale
Primary Product (Oil or Gas):	Oil
Pooling this vertical extent:	Pennsylvanian Shale
Pool Name and Pool Code:	Upper Pennsylvanian Pool (Code 98333)
Well Location Setback Rules:	Statewide
Spacing Unit	
Type (Horizontal/Vertical)	Horizontal
Size (Acres)	240-acres
Building Blocks:	quarter-quarter
Orientation:	South/North
Description: TRS/County	W/2 E/2 of Section 13 and the W/2 NE/4 of Section 24, Township 17 South, Range 35 East, Lea County
Standard Horizontal Well Spacing Unit (Y/N), If No, describe <u>and is</u> approval of non-standard unit requested in this application?	Yes.
Other Situations	
Depth Severance: Y/N. If yes, description	No
Proximity Tracts: If yes, description	No
Proximity Defining Well: if yes, description	N/A
Applicant's Ownership in Each Tract	Exhibit A-3
Well(s)	
Name & API (if assigned), surface and bottom hole location, footages, completion target, orientation, completion status (standard or non-standard)	Add wells as needed
Well #1	Hideout 22115 24-13 State Com #2H (API #) SHL: 2400' FNL & 1335' FEL (Unit G), Section 24, T17S, R35E BHL: 50' FNL & 1980' FEL (Unit B), Section 13, T17S, R35E Completion Target: Pennsylvanian Shale (Approx. 11,595' TVD)
Horizontal Well First and Last Take Points	Exhibit A-2
Completion Target (Formation, TVD and MD)	Exhibit A-4
AFE Capex and Operating Costs	
Drilling Supervision/Month \$	\$8,000.00
Production Supervision/Month \$	\$800.00
untification for Supervision 2005#511:43:52 AM	Exhibit A

Received by OCD: 2/28/2023 11:37:52 AM

<u>Received by OCD: 2/28/2023 11:37:52 AM</u>	Page 3 of
Requested Risk Charge	200%
Notice of Hearing	
Proposed Notice of Hearing	Exhibit A-1
Proof of Mailed Notice of Hearing (20 days before hearing)	Exhibit C-1, Exhibit C-2, Exhibit C-3
Proof of Published Notice of Hearing (10 days before hearing)	Exhibit C-4
Ownership Determination	
Land Ownership Schematic of the Spacing Unit	Exhibit A-3
Tract List (including lease numbers and owners)	Exhibit A-3
If approval of Non-Standard Spacing Unit is requested, Tract List (including lease numbers and owners) of Tracts subject to notice requirements.	N/A
Pooled Parties (including ownership type)	Exhibit A-3
Unlocatable Parties to be Pooled	N/A
Ownership Depth Severance (including percentage above & below)	N/A
Joinder	
Sample Copy of Proposal Letter	Exhibit A-4
List of Interest Owners (ie Exhibit A of JOA)	Exhibit A-3
Chronology of Contact with Non-Joined Working Interests	Exhibit A-5
Overhead Rates In Proposal Letter	Exhibit A-4
Cost Estimate to Drill and Complete	Exhibit A-4
Cost Estimate to Equip Well	Exhibit A-4
Cost Estimate for Production Facilities	Exhibit A-4
Geology	
Summary (including special considerations)	Exhibit B
Spacing Unit Schematic	Exhibit B-1
Gunbarrel/Lateral Trajectory Schematic	N/A
Well Orientation (with rationale)	Exhibit B
Target Formation	Exhibit B
HSU Cross Section	Exhibit B-2
Depth Severance Discussion	N/A
Forms, Figures and Tables	
C-102	Exhibit A-2
Tracts	Exhibit A-3
Summary of Interests, Unit Recapitulation (Tracts)	Exhibit A-3
General Location Map (including basin)	Exhibit B-1
Well Bore Location Map	Exhibit B-1
Structure Contour Map - Subsea Depth	Exhibit B-2
Cross Section Location Map (including wells)	Exhibit B-2
Cross Section (including Landing Zone) Additional Information	Exhibit B-3
Special Provisions/Stipulations	N/A
CERTIFICATION: I hereby certify that the information provided in t	this checklist is complete and accurate.
Printed Name (Attorney or Party Representative):	Dana S. Hardy

Released to Imaging: 2/28/2023 11:43:52 AM

<u>Received by OCD: 2/28/2023 11:37:52 AM</u>		Page 4 of 66
Signed Name (Attorney or Party Representative):	/s/ Dana S. Hardy	
Date:		2/28/2023

STATE OF NEW MEXICO DEPARTMENT OF ENERGY, MINERALS AND NATURAL RESOURCES OIL CONSERVATION DIVISION

APPLICATION OF BTA OIL PRODUCERS, LLC FOR COMPULSORY POOLING, LEA COUNTY, NEW MEXICO

CASE NO. 23326

SELF-AFFIRMED STATEMENT OF KRISTEEN RAMOS

1. I am a landman at BTA Oil Producers, LLC ("BTA") and am over 18 years of age. I have personal knowledge of the matters addressed herein and am competent to provide this Self-Affirmed Statement. I have previously testified before the New Mexico Oil Conservation Division ("Division") and my credentials as an expert in petroleum land matters were accepted and made a matter of record.

2. I am familiar with the land matters involved in the above-referenced case. Copies of BTA's application and proposed hearing notice are attached as **Exhibit A-1**.

3. None of the parties proposed to be pooled in this case indicated opposition to this matter proceeding by affidavit, therefore I do not expect any opposition at hearing.

4. BTA seeks an order pooling all uncommitted mineral interests in the Pennsylvanian Shale formation underlying a 240-acre, more or less, standard horizontal spacing unit comprised of the W/2 E/2 of Section 13 and the W/2 NE/4 of Section 24, Township 17 South, Range 35 East, Lea County, New Mexico ("Unit").

5. The Unit will be dedicated to the **Hideout 22115 24-13 State Com #2H** well ("Well"), which will be completed in the Upper Pennsylvanian Pool (Code 98333). The Well will be horizontally drilled from a surface hole location in the SW/4 NE/4 (Unit G) of Section 24 to a bottom hole location in the NW/4 NE/4 (Unit B) of Section 13.

BTA Oil Producers, LLC - Case No. 23326 Exhibit A

6. The completed interval of the Well will be orthodox.

7. **Exhibit A-2** contains the C-102 for the Well.

8. **Exhibit A-3** contains a plat identifying ownership by tract in the Unit. This exhibit also includes any applicable lease numbers, a unit recapitulation, and the interests BTA seeks to pool highlighted in yellow. All of the parties are locatable in that BTA believes it located valid addresses for them.

9. To locate the interest owners, BTA conducted a diligent search of all county public records including phone directories and computer databases. BTA also performed internet searches on multiple databases, including LexisNexis Accurint, which is a paid subscription service.

10. **Exhibit A-4** contains a sample well proposal letter and AFE sent to working interest owners for the Well. The estimated costs reflected on the AFE are fair and reasonable and comparable to the cost of other wells of similar depth and length drilled in the subject formation in the area.

11. In my opinion, BTA made a good-faith effort to reach voluntary joinder of uncommitted interests in the Well as indicated by the chronology of contact described in **Exhibit A-5**.

12. BTA requests overhead and administrative rates of \$8,000 per month while the Well is being drilled and \$800 per month while the Well is producing. These rates are fair and are comparable to the rates charged by BTA and other operators in the vicinity.

13. The attached exhibits were either prepared by me or under my supervision or were compiled from company business records.

14. In my opinion, the granting of BTA's application will serve the interests of conservation, the protection of correlative rights, and the prevention of waste.

15. I understand this Self-Affirmed Statement will be used as written testimony in this case. I affirm that my testimony above is true and correct and is made under penalty of perjury under the laws of the State of New Mexico. My testimony is made as of the date handwritten next to my signature below.

eno Kristeen Ramos

2-24-23

Date

STATE OF NEW MEXICO DEPARTMENT OF ENERGY, MINERALS AND NATURAL RESOURCES OIL CONSERVATION DIVISION

APPLICATION OF BTA OIL PRODUCERS, LLC FOR COMPULSORY POOLING, LEA COUNTY, NEW MEXICO.

CASE NO. 23326

APPLICATION

Pursuant to NMSA 1978, § 70-2-17, BTA Oil Producers, LLC (OGRID No. 260297) ("BTA" or "Applicant") applies for an order pooling all uncommitted interests in the Pennsylvanian Shale formation underlying a 240-acre, more or less, standard horizontal spacing unit comprised of the W/2 E/2 of Section 13 and the W/2 NE/4 of Section 24, Township 17 South, Range 35 East, Lea County, New Mexico ("Unit"). In support of this application, BTA states the following.

1. Applicant is a working interest owner in the Unit and has the right to drill wells thereon.

2. The Unit will be dedicated to the **Hideout 22115 24-13 State Com #2H** well ("Well"), to be drilled from a surface hole location in the SW/4 NE/4 (Unit G) of Section 24 to a bottom hole location in the NW/4 NE/4 (Unit B) of Section 13.

3. The completed interval of the Well will be orthodox.

4. Applicant has undertaken diligent, good-faith efforts to obtain voluntary agreements from all interest owners to participate in the drilling of the Well but has been unable to obtain voluntary agreements from all interest owners.

5. The pooling of uncommitted interests will avoid the drilling of unnecessary wells, prevent waste, and protect correlative rights.

6. In order to allow Applicant to obtain its just and fair share of the oil and gas underlying the subject lands, all uncommitted interests in the Unit should be pooled and Applicant should be designated as the operator of the Well and Unit.

WHEREFORE, Applicant requests that this application be set for hearing before an Examiner of the Oil Conservation Division on March 2, 2023, and, after notice and hearing as required by law, the Division enter an order:

- A. Pooling all uncommitted interests in the Unit;
- B. Approving the Well in the Unit;
- C. Designating Applicant as operator of the Unit and the Well to be drilled thereon;
- D. Authorizing Applicant to recover its costs of drilling, equipping and completing the Well;
- E. Approving the actual operating charged and costs of supervision while drilling and after completion, together with a provision adjusting the rated pursuant to the COPAS accounting procedures; and
- F. Imposing a 200% penalty for the risk assumed by Applicant in drilling and completing the Well against any working interest owner who does not voluntarily participate in the drilling of the Well.

Respectfully submitted,

HINKLE SHANOR LLP

<u>/s/ Dana S. Hardy</u> Dana S. Hardy Jaclyn M. McLean Yarithza Peña P.O. Box 2068 Santa Fe, NM 87504-2068 Phone: (505) 982-4554

dhardy@hinklelawfirm.com jmclean@hinklelawfirm.com ypena@hinklelawfirm.com *Counsel for BTA Oil Producers, LLC* Application of BTA Oil Producers, LLC for Compulsory Pooling, Lea County, New Mexico. Applicant seeks an order pooling all uncommitted interests in the Pennsylvanian Shale formation underlying a 240-acre, more or less, standard horizontal spacing unit comprised of the W/2 E/2 of Section 13 and the W/2 NE/4 of Section 24, Township 17 South, Range 35 East, Lea County, New Mexico ("Unit"). The Unit will be dedicated to the **Hideout 22115 24-13 State Com #2H** well ("Well"), to be drilled from a surface hole location in the SW/4 NE/4 (Unit G) of Section 24 to a bottom hole location in the NW/4 NE/4 (Unit B) of Section 13. The completed interval of the Well will be orthodox. Also to be considered will be the cost of drilling and completing the Well and the allocation of the cost, the designation of Applicant as operator of the Well, and a 200% charge for the risk involved in drilling and completing the Well. The Well is located approximately 9 miles southwest of Lovington, New Mexico. 1625 N. French Dr., Hobbs, NM 88240

Phone: (575) 393-6161 Fax: (575) 393-0720

District I

Form C-102

Revised August 1, 2011

District II			Energy, Winerars & Natural Resources Department							•	
811 S. First St., Artesia Phone: (575) 748-1283		OIL CONSERVATION DIVISION							Sub	mit one o	copy to appropriate
District III	. ,			1	1220 South	n St. I	Francis Dr.				District Office
Phone: (505) 334-6178 District IV 1220 S. St. Francis Dr.,	azos Road, Aztec, NM 87410) 334-6178 Fax: (505) 334-6170 Santa Fe, NM 87505 Santa Fe, NM 87505								AM	ENDED REPORT	
Phone: (505) 476-3460	Fax: (505) 470		VELL LC	OCATIO	ON AND A	ACR	EAGE DEDIC	CATION PLA	Т		
¹ A	API Number	r		² Pool Co	ode			³ Pool Na	me		
				9883.	33		Ul	pper Pennsylv	vanian F	Pool	
⁴ Property C	Code				⁵ Pro	perty N	lame			⁶ 1	Well Number
]	HIDEC	DUT 22115	5 24-	13 STATE CO	DM		02H	
⁷ OGRID N	No.				⁸ Op	erator N	lame			⁹ Elevation	
26029	7			BT	'A OIL PR	ODU	JCERS, LLC			3903'	
L	•				¹⁰ Surf	ace L	ocation				
UL or lot no.	Section	Township	Range	Lot Id	dn Feet fro	om the	North/South line	Feet from the	East	/West line	County
G	24	17S	35E		2400)	NORTH	1335	EAS	ST	LEA
			и Во	ttom H	ole Locati	on If	Different Fron	n Surface			
UL or lot no.	Section	Township	Township Range Lot Idn Feet from the North/South line Feet from the						East	/West line	County
В	13	17S	35E	50 NORTH 1980				EAS	ST	LEA	
¹² Dedicated Acres 240	¹³ Joint of	r Infill ¹⁴	Consolidation	Code ¹⁵	Order No.						

State of New Mexico

Energy, Minerals & Natural Resources Department

No allowable will be assigned to this completion until all interests have been consolidated or a non-standard unit has been approved by the division.

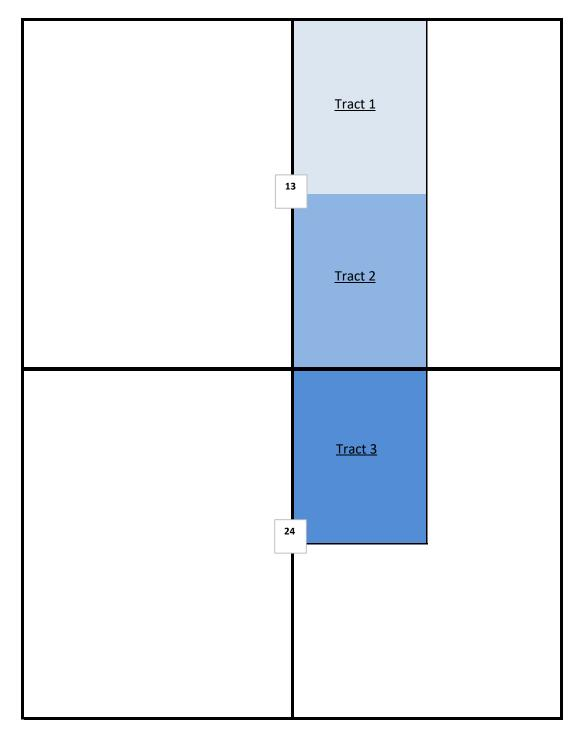
SECTION 11	SECTION 12 SECTION 12	100 [°] section 12	section 7	SECTION 7	NOLDUS SECTION 8	Properties of the proposed bottom hole location or has a right to drill this well at this location pursuant to a contract with an owner of such a mineral or working
SECTION 11 SECTION 14		8	40001	SECTION 18	SECTION 17	interest, or to a voluntary pooling agreement or a compulsory pooling
SECTION 14	SECTION 13 N00°33'53"W ~ 5204.64'	LAST TAKE	1980'		SECTON 18 SECTON 17	order heretofore entered by the division.
	00N ∼					Signature Date
	2540 [°]	2400'			SURFACE HOLE LOCATION	Printed Name
SECTION 14 SECTION 23	PI	54		SECTION 18 SECTION 19	2400' FNL 1335' FEL, SECTION 24 NAD 83, SPCS NM EAST X:825988.34' / Y:663630.24' LAT:32.82091770N / LON:103.406735 NAD 27, SPCS NM EAST	E-mail Address
N 23	0N 24				X:784809.56' / Y:663565.90' LAT:32.82079665N / LON:103.4062402	^{27W} ¹⁸ SURVEYOR CERTIFICATION
SECTION 23	section 24 N00°33'53'		1335'		FIRST TAKE POINT 2540' FNL 1980' FEL, SECTION 24 NAD 83, SPCS NM EAST X:825344.72' / Y:663487.11'	I hereby certify that the well location shown on this plat was plotted from field notes of actual surveys
	FIRST TAKE		1980'		LAT:32.82053982N / LON:103.408834 NAD 27, SPCS NM EAST	^{38W} made by me or under my supervision, and that the
		SHL			X:784165.93' / Y:663422.75' LAT:32.82041871N / LON:103.408339	same is true and correct to the best of my belief.
SECTION 23	SECTION 2	4		SECTION 19	LAST TAKE POINT 100' FNL 1980' FEL, SECTION 13 NAD 83, SPCS NM EAST X:825268.51' / Y:671221.30'	SEPTEMBER 21, 2022
SECTION 26	SECTION 2	5 SECTION 25	SECTION 30	SECTION 30	LAT:32.84179741N / LON:103.408862; NAD 27, SPCS NM EAST X:784089.94' / Y:671156.77' LAT:32.84167648N / LON:103.408366;	21653
SECTION 26	SECTION 25	R35E SECT			BOTTOM HOLE LOCATION 50' FNL 1980' FEL, SECTION 13 NAD 83, SPCS NM EAST	Jogh P. Storm B
		T17S R	T17S R36E		X:825268.01' / Y:671271.30' LAT:32.84193483N / LON:103.4088623	LLOYD P. SHORT 21653 ONAL SUR
SHEET 1 JOB No. R42 REV 0 BJM 7	82_001	4	1		NAD 27, SPCS NM EAST X:784089.44' / Y:671206.77' LAT:32.84181390N / LON:103.4083663	Certificate Number

Distances/areas relative to NAD 83 Combined Scale Factor: 0.99981955 Convergence Angle: 00°30'16.81000"

Horizontal Spacing Unit

SECTION PLAT

W/2 E/2 of Section 13 and W/2 NE/4 of Section 24, Township 17 South, Range 35 East, County of Lea, State of New Mexico



BTA Oil Producers, LLC - Case No. 23326 Exhibit A-3 Tract 1: W/2 NE/4 of Section 13 (80 acres) - State of New Mexico VA-1351

SBI West Texas	49.00000% WI
BTA Oil Producers, LLC/V-F Petroleum, Inc.	44.00000% WI
Fuel Products, Inc.	4.00000% WI
Sandhills Oil Company	2.00000% WI
Sandra Lawlis	1.00000% WI
	Total: 100.00000% WI

Tract 2: W/2 SE/4 of Section 13 (80 acres) - State of NM E-7567

SBI West Texas	42.421900% WI
BTA Oil Producers, LLC/V-F Petroleum, Inc.	31.007800% WI
Fuel Products, Inc.	10.781300% WI
John F. Herbig, Jr.	8.906200% WI
West Pecos Trading Company, LLC	6.250000% WI
Sandra Lawlis	.316400% WI
Marcus Wayne Luna	.316400% WI

Total: 100.00000% WI

Tract 3: W/2 NE/4 of Section 24 (80 acres) - State of NM B-2531

Read & Stephens, Inc. Maverick Permian, LLC First Century Oil, Inc. **CBR Oil Properties, LLC BTA Oil Producers, LLC** Fuel Products, Inc. Bernhardt Oil Corporation PDIII Exploration, Ltd. Tierra Encantada, LLC Clark Family LP New Mexico Western Minerals, Inc. Bean Family Limited Company J&L Exploration, LLC Highland (Texas) Energy Company CLM Production Co. Cactus Operating Company

28.750000% WI 25.000000% WI 7.500000% WI 7.500000% WI 5.000000% WI 5.00000% WI 3.750000% WI 3.750000% WI 3.750000% WI 3.000000% WI 2.000000% WI 2.000000% WI 1.000000% WI 1.000000% WI .500000% WI .500000% WI

Total: 100.00000% WI

RECAPITULATION

		Percentage of Interest in
Tract Number	Number of Acres Committed	Communitized Area
1	80	33.333333%
2	80	33.333333%
3	80	33.333334%
TOTAL	240	100.00000%



CARLTON BEAL, JR. BARRY BEAL SPENCER BEAL KELLY BEAL BARRY BEAL, JR. STUART BEAL ROBERT DAVENPORT, JR. ASHLEY BEAL LAFEVERS ALEX BEAL

BTA OIL PRODUCERS, LLC

104 SOUTH PECOS STREET MIDLAND, TEXAS 79701-5021 432-682-3753 FAX 432-683-0311

October 10, 2022

GULF COAST DISTRICT TOTAL PLAZA 1201 LOUISIANA STREET, STE. 3375 HOUSTON, TEXAS 770C2 713-658-0077 FAX 713-655-0346

ROCKY MOUNTAIN DISTRICT 600 17TH STREET, STE. 2230 SOUTH DENVER, COLORADO 80202 303-534-4404 FAX 303-534-4661

In re: Well Proposal Hideout 22115 24-13 State Com #2H SHL: 2,400' FNL & 1,335' FEL Section 24 BHL: 50' FNL & 1,980' FEL Section 13 FTP: 2,540' FNL & 1,980' FEL Section 24 LTP: 100' FNL & 1,980' FEL of Section 13 T-17-S, R-35-E Lea County, New Mexico BTA 22115 Village

Read & Stevens, Inc. 400 North Pennsylvania Avenue Roswell, New Mexico

Attn: Mrs. Betty Young

Dear Mrs. Young:

Under the terms of that certain Development Agreement dated effective September 1, 2022, between V-F Petroleum, Inc. and BTA Oil Producers, LLC ("BTA"), BTA, as Operator, proposes to drill the Hideout 22115 24-13 State Com #2H Well (the"Well"), a horizontal, Pennsylvanian Shale Well with a TVD of 11,595' and a MD of 19,068'. The Well will be drilled as a one and one/half mile horizontal well at the above captioned location (the "Operation"). The Cumulative Well Costs of the Operation are estimated to be \$10,553,148.00 as detailed in our enclosed Authority for Expenditure ("AFE").

BTA proposes drilling the Well under the terms of a new 2015 AAPL Form 610-2015 Model Form Operating Agreement with following general provisions:

- 300% / 100% / 300% non-consent penalty;
- \$8,000.00 / \$800.00 drilling and producing rates;
- Contract Area of 240.00 acres, being the W/2 E/2 of Section 13 and the W/2 NE/4 of Section 24, T17S, R35E, limited to the Pennsylvanian Shale Formation; and
- BTA Oil Producers, LLC named as Operator.

Received by OCD: 2/28/2023 11:37:52 AM

BTA Oil Producers, LLC - Case No. 23326 Exhibit A-4 If you do not wish to participate in the proposed wells, BTA would like to acquire your interest within the spacing unit(s) under a term assignment. The assignment will contain these general provisions:

• Three Year Primary Term;

Released to Imaging: 2/28/2023 11:43:52 AM

- \$1,500/net acre, delivering an effective 75% net revenue interest to BTA;
- ORRI reserved to assignor, equal to the positive difference between 25% and existing burdens.

Find enclosed two (2) copies of our AFE for the drilling of the Hideout 22115 24-13 State Com #2H Well. If you elect to participate in the drilling of the Well, please so indicate by returning a signed copy of this letter along with a signed copy of the AFE to this office using the enclosed envelope. Please note the Well is a horizontal well and there will not be a casing point election.

Your election must be received by BTA within 30 days of your receipt of this letter. In the event that there has been no election after 30 days from your receipt of this letter, BTA will submit an application for a Compulsory Pooling Order with the New Mexico Oil Conservation Division.

Should you have any questions or require further information, please let me know.

Sincerely. Kristeen Ramos Landman

Elect to Participate in the Hideout 22115 24-13 State Com #2H Well (Send well information requirements to BTA)

Elect to not to participate in the Hideout 22115 24-13 State Com #2H Well

Read & Stevens, Inc.

By:	
Title:	
Date:	

Well Name: Location:	Hideout 22115 24-13 State Com #02H (PSGB) SHL: 2400 FNL & 1335 FEL Sec 24, 17S, 35E FTP: 2540 FNL & 1980 FEL Sec 24, 17S, 35E	Total Depth:	11,595' TVD 19,068' MD
	LTP: 100 FNL & 1980 FEL Sec 13, 17S, 35E, Lea County, NM BHL: 50 FNL & 1980 FEL, Sec 13, 17S, 35E	Formation:	Penn Shale

	Date Prepared: 7/13/2022				
		NE	Prepared By: NE	TW	
	INTANGIBLE COSTS	DRY	CASED HOLE	COMPLETION	TOTAL COSTS
CODE	FORMATION EVALUATION	\$	\$	\$	\$
2203 2204	Logs Cores	8,000		20,000	28,000
2205	DST LOCATION & ACCESS				
2211	Survey & Stake	5,000			5,000
2212 2213	Damages Road & Location	50,000 85,000		45,000	50,000 130,000
2214	Other Location DRILLING RIG	130,000			130,000
2223	Mobilization	205,000			205,000
2225 2226	Daywork Footage	583,000	106,000		689,000
2227	Turnkey DRILLING SUPPLIES				
2232	Bits	75,000			75,000
2233 2234	BHA Fuel	45,000 247,500	45,000	60,000	105,000 292,500
2236	Other Supplies MUD RELATED				
2241	Mud Purchase	135,000	5,000		140,000
2242 2244	Mud Rental Fresh Water	55,000	1,000	500,000	556,000
2245	Brine	45,000		,	45,000
2246 2247	Solids Control (Closed Loop) Mud Monitor	33,000 28,000	6,000		39,000 28,000
2249	Mud Related Other DRILLING SERVICES	8,000			8,000
2252	BOP Related	15,000	4,000		19,000
2253 2254	Casing Related Welding	38,000 8,000	95,000 2,000	5,000	133,000 15,000
2255 2256	Trucking Rental Equipment	22,500 82,000	10,000	54,000	86,500 440,000
2250	Other Services (Direction/GR Services)	297,000	8,000	350,000	297,000
2261	CEMENT Casing Cementing	115,000	165,000		280,000
2262	Other Cementing	110,000	100,000	150,000	150,000
2266	CONTRACT SERVICES Engineering	8,000			8,000
2267 2268	Geological Roustabout	22,000 6,000		45,000	22,000
2269	Wellsite Supervision	81,400	14,800	70,000	51,000 166,200
2270	Other Contract Services COMPLETION SERVICES	25,000			25,000
2272	Pulling Unit			20,000	20,000
2273 2276	Drilling Rig Perforate			272,000	272,000
2277 2278	Stimulation Other Compl, Services			2,792,600 200,000	2,792,600 200,000
	OVERHEAD				
2280	Drilling & Administrative	10,000 \$ 2,467,400	\$ 461,800	\$ 4,593,600	20,000 \$ 7,522,800
	TANGIBLE COSTS				
CODE	TUBULARS				
2311 2312	Surface Casing (10 3/4" @ 2125') Intermediate Casing (7 5/8" @ 11,408')	148,000 645,000			148,000 645,000
2313	Drlg Liner & Hanger		700.000		
2314 2315	Production Casing (5-1/2" x 5" @ TD) Production Liner & Hanger (10,000 - TD)		730,000		730,000
2316	Other Tubulars WELL EQUIPMENT				
2321	Well Head	25,000	27,000	85,000	137,000
2322 2325	Flowline Tubing			75,000 100,000	75,000 100,000
2326 2327	Rods Pumps				
2328	Pumping Unit				
2329 2331	Subsurface Equipment Other Well Equipment	35,000	25,000	35,000 3,000	35,000 63,000
	LEASE EQUIPMENT				
2361 2362	Tanks Separators			75,000 100,000	75,000 100,000
2363 2364	Heater Treater Pumps			25,000 15,000	25,000 15,000
2365	Electrical System			100,000	100,000
2366 2367	Meters Connectors			20,000 65,000	20,000 65,000
2368 2369	Lact Equipment			100,000	100,000
2009	Other Lease Equipment				
	SUBTOTAL - TANGIBLES	853,000	782,000	798,000	2,433,000
0050	SYSTEMS				
2353 2353	Gas Line Tangibles Gas Line Intangibles				
2381 2382	Compresssor Gas Plant Tangibles				
2382	Gas Plant Intangibles				
2384	Dehydrator				
	SUBTOTAL - SYSTEMS				
	TOTAL TANGIBLE COSTS	\$ 853,000	\$ 782,000	\$ 798,000	\$ 2,433,000
	GENERAL CONTINGENCIES	199,224	74,628	323,496	597,348
	TOTALS BY PHASE	\$ 3,519,624	\$ 1,318,428	\$ 5,715,096	\$ 10,553,148
		2			0 10,000,140
	CUMULATIVE WELL COSTS	\$ 3,519,624	\$ 4,838,052	\$ 10,553,148	
	Initial Routing Date:				
	NE RTW BMM, RB BRH, LJH, RMD, BBJ				
	Land Approval Block:				
	APPROVED BY:				
	COMPANY:				

COMPANY: ____

Page 18 of 66

SBI West Texas I LLC	
	1) 11/28/22 -Well proposal sent via Federal Express.
	2) 11/29/22 -Fed Ex confirmed delivery.
	3) 11/30/22 -Spoke to Andrew Bishop by phone and discussed the leases involved
	and the interest that they owned. Mr. Bishop requested a technical contact. I provided him with Britton Mcquien's contact information and forwarded the
	JOA by email.
	4) 12/7/22 - Sent an email to Andrew Bishop to ask if he had any questions
	regarding the well proposal and JOA and provided updated working interest
	and NRI.
	5) 12/14/22 -Spoke with Mr. Bishop. They will likely not participate and are more
	interested in selling all or part of their interest.
	6) 1/5/23 -Spoke with Mr. Bishop about purchasing their interest.
	7) 1/12/23 - Contacted Andrew Bishop with an offer to purchase from BTA.
	8) 2/14/23 - Spoke with Andrew Bishop about selling their interest to BTA.
	9) 2/23/23 - Spoke with Andrew Bishop about purchasing their interest.
V C Detroloum Inc. et al	
V-F Petroleum Inc, et al	1) 10/12/22 -Well proposal sent via Federal Express.
	2) 10/17/22 -Fed Ex confirmed delivery.
	3) 12/8/22 -Spoke with Jerry Gahr regarding well proposal. We discussed the fact
	that the V-F Petroleum group is under a Development Agreement and JOA
	with BTA. I informed him that this proposal was informational only.
	4) 1/18/23 -Email correspondence with Jordan Shaw about their receipt of our
	Compulsory Pooling Application.
	5) 2/6/23 -Phone conversation with Jordan Shaw. He is would like V-F removed
	from Pooled Party List.
Read & Stevens, Inc.	
	1) 10/10/22 -Emailed and sent via Federal Express Overnight service the well
	proposal to Betty Young. 2) 10/11/22 - Email correspondence with Betty Young regarding their ownership
	in the well and the other working interest owners in the well that Betty
	represents. Forwarded the JOA by email to Betty.
	3) 10/18/22 -Email correspondence with Lydia Dominguez at Read & Stevens
	regarding their working interest and net revenue interest and 30 day time
	frame for electing.
	4) 11/29/22 -Emailed Betty Young and Lydia Lara to discuss BTA not receiving
	their well proposal election.
	5) 12/1/2022 -Received a phone call from James Read requesting a phone call
	with our team to discuss geology, etc. Provided Mr. Read with Britton
	McQuien's contact information. Britton spoke with Mr. Read and discussed the
	well in detail.
	6) 12/28/22 -Received an email from Mr. Read letting me know that they are still
	reviewing the proposal and would elect right after the first of the year.

.

7) 1/11/23 -Emailed Mr. Read to see if Read & Stephens had come to a decision	
on participation in the well.	

- 8) 1/12/23 -Mr. Read emailed me to say they were meeting on 1/13/23 to discuss and make a decision.
- 9) 1/20/23 -Was informed via email from David Dagian that Permian Resources acquired Read & Stevens, Inc. He asked for interest amount in each well and had questions on the AFE for and the proposed JOA.

Maverick Permian, LLC

- 1) 10/10/22 -Emailed and sent via Federal Express Overnight service the well proposal to Emma Kelly.
- 2) 10/12/22 -Email correspondence with Emma Kelly discussing Maverick's WI/NRI in the Hideout 22115 24-13 State Com #1H.
- 10/21/22 -Email correspondence with Emma Kelly regarding BTA's other development in the area. Emma suggest she would be will to execute Hideout well election and JOA after reviewing production on another BTA well in the area.
- 4) 10/26/22 -Email correspondence with Emma Kelly proposing an agreement between BTA and Maverick to allow time to review the requested production and confirming the terms of the Hideout election and JOA.
- 5) 11/3/22 Maverick Permian, LLC and BTA Oil Producers, LLC executed the Letter Agreement agreeing to the JOA and timeframe for electing on the Hideout 22115 24-13 State Com #2H.

Fuel Products, Inc.

- 1) 10/12/22 -Well proposal sent via Federal Express.
- 2) 10/17/22 -Fed Ex confirmed delivery.
- 12/8/22 -Spoke with Jerry Gahr regarding well proposal. We discussed the fact that the V-F Petroleum group is under a Development Agreement and JOA with BTA and that that Fuel Products is part of the V-F Petroleum group.
- 4) 1/18/23 -Email correspondence with Jordan Shaw about their receipt of our Compulsory Pooling Application. Discussed by phone that Fuel Products, Inc. is not named in the Development Agreement between BTA and VF and that we needed to work on an Amendment or Letter Agreement including them.
- 5) 2/6/23 -Phone conversation with Jordan Shaw. He is working on a Letter Agreement that would make Fuel Products subject to the BTA/VF Development Agreement and JOA.
- 6) 2/20/23 -Emailed Jordan Shaw to inquire on Letter Agreement. He informed me that VF Petroleum may be acquiring Fueld Products, Inc.'s interest in this well. He promised to be back in touch on 2/21/23.
- 7) 2/23/23 Received a Letter Agreement from Fuel Products, Inc. agreeing to execute the JOA attached to the Letter Agreement.

•

John F. Herbig	
-	1) 12/1/22 -Well proposal sent via Federal Express.
	2) 12/5/22 -Fed Ex confirmed delivery.
	 3) 12/14/22 -Spoke with John Herbig. He would like to term assign his interest to BTA.
	 2/21/23 -Left a voice message and emailed Mr. Herbig with proposed Term Assignment.
First Century Oil, Inc.	
	 10/10/22 -Emailed and sent via Federal Express Overnight service the well proposal to Betty Young.
	2) 10/11/22 - Email correspondence with Betty Young regarding their ownership in the well and the other working interest owners in the well that Betty represents. Forwarded the JOA by email to Betty.
	 3) 10/18/22 -Email correspondence with Lydia Dominguez regarding their working interest and net revenue interest and 30 day time frame for electing.
	 4) 11/29/22 -Emailed Betty Young and Lydia Lara to discuss BTA not receiving their well proposal election.
	5) 12/1/2022 -Received a phone call from James Read requesting a phone call with our team to discuss geology, etc. Provided Mr. Read with Britton McQuien's contact information. Britton spoke with Mr. Read and discussed the
	well in detail. 6) 12/28/22 -Received an email from Mr. Read letting me know that they are still
	reviewing the proposal and would elect right after the first of the year. 7) 1/11/23 -Emailed Mr. Read to see if they had come to a decision on
	participation in the well. 8) 1/12/23 -Mr. Read emailed me to say they were meeting on 1/13/23 to discus and make a decision.
	 9) 1/20/23 -Was informed via email from David Dagian that Permian Resources acquired First Century Oil, Inc. He asked for interest amount in each well and had questions on the AFE for and the proposed JOA.
CBR Oil Properties, LLC	
	 10/10/22 -Emailed and sent via Federal Express Overnight service the well proposal to Betty Young.
	 2) 10/11/22 - Email correspondence with Betty Young regarding their ownership in the well and the other working interest owners in the well that Betty represents. Forwarded the JOA by email to Betty.
	3) 10/18/22 -Email correspondence with Lydia Dominguez regarding their working interest and net revenue interest and 30 day time frame for electing.
	 4) 11/29/22 -Emailed Betty Young and Lydia Lara to discuss BTA not receiving their well proposal election.
	5) 12/1/2022 -Received a phone call from James Read requesting a phone call with our team to discuss geology, etc. Provided Mr. Read with Britton McQuien's contact information. Britton spoke with Mr. Read and discussed th well in detail.

- 6) 12/28/22 -Received an email from Mr. Read letting me know that they are still reviewing the proposal and would elect right after the first of the year.
- 7) 1/11/23 -Emailed Mr. Read to see if they had come to a decision on participation in the well.
- 8) 1/12/23 -Mr. Read emailed me to say they were meeting on 1/13/23 to discuss and make a decision.
- 9) 1/27/23 -Received CBR's election to participate.
- 10) 1/31/23 -Emailed Betty Young another copy of the proposed JOA.
- 11) 2/21/23 -Emailed Lydia Domingues a copy of the proposed JOA. Spoke with Lydia by phone who said that Mrs. Young would execute the JOA on 2/23/23 and would send to me by overnight service.
- 12) 2/23/23 Received executed JOA.

Marlu Partners LP/ West Pecos Trading Company, LLC

- 1) 11/28/22 -Well proposal sent via Federal Express.
- 2) 11/29/22 -Fed Ex confirmed delivery.
- 3) 11/30/22 -Spoke with Benjamin Browning regarding their ownership and the leases involved.
- 4) 12/5/22 -Emailed Mr. Browning ownership information, lease information, and JOA. Received an email from William Ditto with West Pecos Trading Company. West Pecos has agreed to purchase the interest of Marlu Partners LP. Rex Barker and I spoke to William Ditto and Aaron Davis by phone to discuss the well proposals and the interest owned by Marlu.
- 5) 1/18/23 -Received Assignments from Marlu to West Pecos. Emailed well proposal to West Pecos Trading Company.
- 6) 1/20/23 -Received election to participate.
- 7) 2/20/23 -Negotiated JOA terms with William Ditto.
- 8) 2/21/23 JOA was executed by West Pecos Trading Co.

Dollyworks Partners LP/ West Pecos Trading Company, LLC

- 1) 11/28/22 -Well proposal sent via Federal Express.
- 2) 11/29/22 -Fed Ex confirmed delivery.
- 3) 11/30/22 -Spoke with Benjamin Browning regarding their ownership and the leases involved.
- 4) 12/5/22 -Emailed Mr. Browning ownership information, lease information, and JOA. Received an email from William Ditto with West Pecos Trading Company. West Pecos has agreed to purchase the interest of Dollyworks Partners LP. Rex Barker and I spoke to William Ditto and Aaron Davis by phone to discuss the well proposals and the interest owned by Marlu.
- 5) 1/18/23 -Received Assignments from Dollyworks to West Pecos. Emailed well proposal to West Pecos Trading Company.
- 6) 1/20/23 -Received election to participate.
- 7) 2/20/23 -Negotiated JOA terms with William Ditto.
- 8) 2/21/23 JOA was executed by West Pecos Trading Co.

HHB Limited Partnership

- 1) 10/12/22 -Well proposal sent via Federal Express.
- 2) 10/17/22 -Fed Ex confirmed delivery.

- 3) 11/29/22 -Spoke with Robert Bass. He had not seen well proposal and provided me with a mailing address and email adress to send to. Emailed and sent well proposal by Federal Express overnight service.
- 4) 12/5/22 -Spoke with Robert Bass. He indicated that he would prefer to term assign this interest to BTA.
- 5) 1/20/23 -Robert Bass emailed well proposal election to not participate and reiterated that he would like to term assign. I let him know that I was verifying title and that I would forward a proposed Term Assignment to him as soon as possible.
- 6) 2/17/2023 -Emailed our proposed Term Assignment to Robert Bass.
- 7) 2/20/2023 -Robert Bass emailed copy of executed Term Assignment and stated that he forwarded the orginial by mail.
- 8) 2/24/23 Executed Term Assignment was received and sent for recording.

Tierra Encantada , LLC

- 1) 10/10/22 -Emailed and sent via Federal Express Overnight service the well proposal to Betty Young.
- 2) 10/11/22 Email correspondence with Betty Young regarding their ownership in the well and the other working interest owners in the well that Betty represents. Forwarded the JOA by email to Betty.
- 10/18/22 -Email correspondence with Lydia Dominguez regarding their working interest and net revenue interest and 30 day time frame for electing.
- 4) 11/29/22 -Emailed Betty Young and Lydia Lara to discuss BTA not receiving their well proposal election.
- 5) 12/1/2022 -Received a phone call from James Read requesting a phone call with our team to discuss geology, etc. Provided Mr. Read with Britton McQuien's contact information. Britton spoke with Mr. Read and discussed the well in detail.
- 6) 12/28/22 -Received an email from Mr. Read letting me know that they are still reviewing the proposal and would elect right after the first of the year.
- 7) 1/11/23 -Emailed Mr. Read to see if they had come to a decision on participation in the well.
- 8) 1/12/23 -Mr. Read emailed me to say they were meeting on 1/13/23 to discuss and make a decision.
- 9) 1/27/23 -Received Tierra Encantada's election to participate.
- 10) 1/31/23 -Emailed Betty Young another copy of the proposed JOA.
- 11) 2/21/23 -Emailed Lydia Domingues a copy of the proposed JOA. Spoke with Lydia by phone who said that Mrs. Young would execute the JOA on 2/23/23 and would send to me by overnight service.

Bernhardt Oil Corporation

- 1) 10/12/22 -Well proposal sent via Federal Express.
- 2) 10/17/22 -Fed Ex confirmed delivery.

- 3) 10/27/22 -Spoke with Valerie Lorenz regarding interest owned. I emailed her a copy of the proposed JOA.
- 4) 11/21/22 -Received election to participate.
- 5) 2/21/23 -Emailed another copy of the JOA to Valerie Lorenz.
- 6) 2/23/23 Received executed JOA.

Laura K. Read, LLC/PDIII Exploration, LTD

- 1) 10/12/22 -Well proposal sent via Federal Express to Mrs. Read and emailed to her accountant Deborah Goluska.
- 2) 10/14/22 -Fed Ex confirmed delivery.
- 3) 10/19/22 -Spoke with Randy Watts, Laura Reed's landman, regarding interest owned.
- 4) 11/7/22 -Received an email from PDIII Exploration with attached Assignments from Laura K. Read to PDIII. Emailed well proposals to PDIII Exploration. Received PDIII's election to participate.
- 5) 2/21/23 -Emailed another copy of the proposed JOA.
- 6) 2/22/23 Received executed JOA.

Sandhills Oil Company

- 1) 12/1/22 -Well proposal sent via Federal Express.
- 2) 12/5/22 -Fed Ex confirmed delivery.
- 3) 12/14/22 -Spoke with John Herbig. He would like to term assign his interest to BTA.
- 2/21/23 -Left a voice message and emailed Mr. Herbig with proposed Term Assignment. Received an email from Mr. Herbig who said he was reviewing the Term Assignment.

Clark Family, LP

- 1) 10/12/22 -Well proposal sent via Federal Express.
- 2) 10/14/22 -Fed Ex confirmed delivery.
- 3) 12/14/22 -Spoke with Betty Young with Read & Stevens regarding Clark Family, LP's contact information. This family is a former investor of Read & Steven's and Mrs. Young provided the most recent contact information she had.
- 4) 12/15/22 -Tried to reach Clark Family, LP by phone. No response.

New Mexico Western Minerals, Inc.

- 1) 10/12/22 -Well proposal sent via certified mail.
- 2) 10/18/22 -Certified mail delivery confirmed.
- 3) 10/20/22 -Spoke with Sandra Carrica regarding the interest owned. She suggested that they will likely participate.
- 4) 10/25/22 -Received their election to participate.
- 5) 2/1/23 -Emailed a copy of proposed JOA.
- 6) 2/21/23 -Emailed another copy of proposed JOA

Bean Family Limited Company

- 1) 10/12/22 -Well proposal sent via Federal Express.
- 2) 10/19/22 -Fed Ex was returned as undeliverable. Contacted Betty Young who provided a PO Box to mail to.
- 3) 10/20/22 -Spoke with Sandra Carrica who confirmed that she represented Bean Family Limited Company.
- 4) 10/24/22 -Certified mail delivery confirmed.
- 5) 10/25/22 -Received their election to participate.
- 5) 2/1/23 -Emailed a copy of proposed JOA.
- 6) 2/21/23 -Emailed another copy of proposed JOA

Sandra Lawlis

- 1) 10/12/22 -Well proposal sent via Federal Express.
- 2) 10/17/22 -Fed Ex confirmed delivery.
- 3) 12/8/22 -Spoke with Jerry Gahr regarding well proposal. We discussed the fact that the V-F Petroleum group is under a Development Agreement and JOA with BTA and that that Sandra Lawlis is part of the V-F Petroleum group.
- 4) 1/18/23 -Email correspondence with Jordan Shaw about their receipt of our Compulsory Pooling Application. Discussed by phone that Sandra Lawlis is not named in the Development Agreement between BTA and VF and that we needed to work on an Amendment or Letter Agreement including them.
- 5) 2/6/23 -Phone conversation with Jordan Shaw. He is working on a Letter Agreement that make Sandra Lawlis subject to the BTA/VF Development Agreement and JOA.
- 6) 2/20/23 -Emailed Jordan Shaw to inquire on Letter Agreement. He informed me that VF Petroleum may be acquiring Sandra Lawlis's interest in this well. He promised to be back in touch on 2/21/23.
- 7) 2/23/23 Received email from Jordan Shaw stating that Sandra Lawlis would be executing an ABOS from herself to Fuel Products, Inc.

J&L Exploration, LLC

- 1) 10/12/22 -Well proposal sent via Federal Express.
- 2) 10/14/22 -Fed Ex confirmed delivery.
- 3) 12/14/22 -Spoke with Betty Young with Read & Stevens regarding J&L Exploration's contact information. This entity is a former investor of Read & Steven's and Mrs. Young provided the most recent contact information she had.
- 4) 12/15/22 -Tried to reach J&L Exploration, LLC by phone. No response.

Highland Texas Energy Company

- 1) 10/12/22 -Well proposal sent via Federal Express.
- 2) 10/14/22 -Fed Ex confirmed delivery.
- 3) 10/28/22 -Received an email from Gary Richardson with their election to participate.
- 4) 1/31/23 -Emailed a copy of proposed JOA to Gary Richardson.

5) 2/16/23 -Received a scanned copy of executed JOA. Mr. Richardson said he will forward original signatures by mail.

- 1) 10/12/22 -Well proposal sent via Federal Express.
- 2) 10/21/22 Well proposal sent to a second address via Federal Express.
- 3) 10/24/22 -Fed Ex confirmed delivery.
- 4) 10/25/22 -Spoke with John Maxey. He requested a copy of the JOA. JOA was
- 5) 11/9/22 Received election to participate.
- 6) 2/20/23 -Received an email from John Maxey stating that he would be executing the JOA and returning it to me this week.

Cactus Operating Company

- 1) 10/12/22 -Well proposal sent via Federal Express.
- 2) 10/14/22 -Fed Ex confirmed delivery.
- 12/14/22 -Spoke with Betty Young with Read & Stevens regarding Cactus Operating's contact information. This entity is a former investor of Read & Steven's and Mrs. Young provided the most recent contact information she had.
- 4) 12/15/22 -Tried to reach Cactus Operating Company by phone. No response.

Estate of William A. Bradshaw, III

- 1) 10/12/22 -Well proposal sent via Federal Express.
- 2) 10/17/22 -Fed Ex confirmed delivery.
- 3) 10/28/22 -Received an email from Gary Richardson with a notification of sale from the Estate of William A. Bradshaw, III to Highland Texas Energy Company.
 I was informed that the assignments were pending recording. Received an election to participate.
- 4) 1/31/23 -Emailed a copy of the proposed JOA to Gary Richardson. Asked about recorded Assignments.
- 5) 2/16/23 -Received a scanned copy of executed JOA. Mr. Richardson said he will forward original signatures by mail.

Marcus Wayne Luna

- 1) 10/12/22 -Well proposal sent via Federal Express.
- 2) 10/17/22 -Fed Ex confirmed delivery.
- 3) 12/8/22 -Spoke with Jerry Gahr regarding well proposal. We discussed the fact that the V-F Petroleum group is under a Development Agreement and JOA with BTA and that that Marcus Wayne Luna is part of the V-F Petroleum group.

- 4) 1/18/23 -Email correspondence with Jordan Shaw about their receipt of our Compulsory Pooling Application. Discussed by phone that Marcus Wayne Luna is not named in the Development Agreement between BTA and VF and that we needed to work on an Amendment or Letter Agreement including them.
- 5) 2/6/23 -Phone conversation with Jordan Shaw. He is working on a Letter Agreement that make Marcus Wayne Luna subject to the BTA/VF Development Agreement and JOA.
- 6) 2/20/23 -Emailed Jordan Shaw to inquire on Letter Agreement. He informed me that VF Petroleum may be acquiring Marcus Wayne Luna's interest in this well. He promised to be back in touch on 2/21/23.
- 7) 2/23/23 Received email from Jordan Shaw stating that Marcus Wayne would be executing an ABOS from himself to Fuel Products, Inc.

STATE OF NEW MEXICO DEPARTMENT OF ENERGY, MINERALS AND NATURAL RESOURCES OIL CONSERVATION DIVISION

APPLICATION OF BTA OIL PRODUCERS, LLC FOR COMPULSORY POOLING, LEA COUNTY, NEW MEXICO

CASE NO. 23326

SELF-AFFIRMED STATEMENT OF DAVID CHILDERS

1. I am a geologist at BTA Oil Producers, LLC ("BTA") and am over 18 years of age. I have personal knowledge of the matters addressed herein and am competent to provide this Self-Affirmed Statement. I have previously testified before the Division and my credentials as an expert in geology were accepted as a matter of record.

2. I am familiar with the geological matters that pertain to the above-referenced case.

3. Exhibit B-1 is a project location map that shows the location of the proposed Hideout 22115 24-13 State Com #2H well.

4. BTA is targeting the Pennsylvanian Shale Formation. **Exhibit B-2** is a subsea structure map that I prepared for this interval with 100-foot contours. The proposed horizontal well spacing unit is highlighted in red and the initial well is depicted with a **BLACK** dashed line. The structure map shows the Pennsylvanian Shale Formation. The structure appears consistent across the proposed spacing unit and I do not observe any faulting, pinch outs, or other geologic impediments to drilling horizontal wells in this area.

5. **Exhibit B-2** also shows a cross-section line in **BLUE** running North to South reflecting **THREE** wells penetrating the Pennsylvanian Shale Formation that I used to construct a stratigraphic cross-section from A to A'. These wells contain good logs and I consider them representative of the geology in the subject area.

BTA Oil Producers, LLC - Case No. 23326 Exhibit B

Released to Imaging: 2/28/2023 11:43:52 AM

1

6. **Exhibit B-3** is a stratigraphic cross-section that I prepared using the logs from the **THREE** wells noted on Exhibit B-2. Each well in the cross-section contains the gamma ray in the first track and resistivity in the second track. The initial target interval is labeled and marked. The cross-section demonstrates that the targeted interval is continuous across the proposed spacing unit.

7. Exhibit B-4 is a Gross Isopach map of the Pennsylvanian Shale Formation interval. The proposed horizontal well spacing unit is highlighted in red and the initial well is depicted with a BLACK dashed line. The anticipated gross thickness of the Pennsylvanian Shale Formation interval is 375 to 440 ft. The gross isopach map demonstrates that the Pennsylvanian Shale Formation interval is present across the proposed spacing unit. The location of the previous crosssection from A-A' in Exhibit B-3 is also shown as a BLUE line on this map.

8. In my opinion, a stand-up orientation for the well is appropriate to properly develop the subject acreage because of an established directional pattern and the known fracture orientation in this portion of the trend. Stand-up orientation is also supported by a study of the production of stand-up vs laydown orientation in the area, with stand-up well results being significantly better.

9. Based on my geologic study, the Pennsylvanian Shale Formation underlying the subject area is suitable for development by horizontal wells and the acreage comprising the proposed spacing unit will be productive and contribute proportionately to the production from the well.

10. In my opinion, the granting of BTA's application will serve the interests of conservation, the protection of correlative rights, and the prevention of waste.

11. The exhibits attached hereto were either prepared by me or under my supervision or were compiled from company business records.

Released to Imaging: 2/28/2023 11:43:52 AM

2

į.

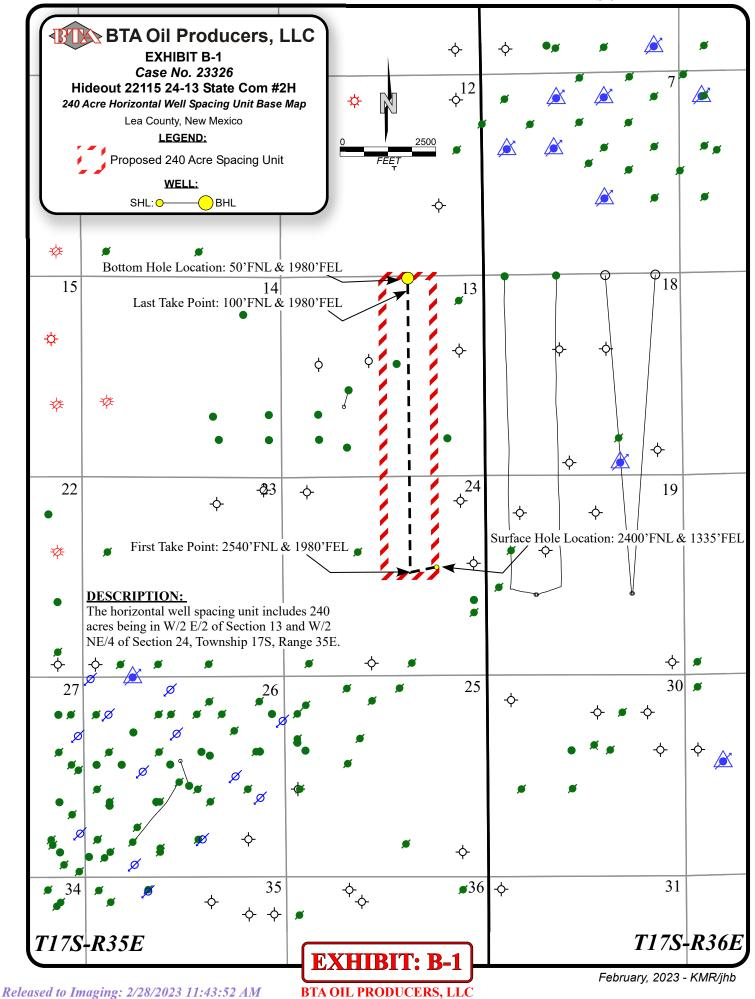
I understand this Self-Affirmed Statement will be used as written testimony in this 12. case. I affirm my testimony above is true and correct and is made under penalty of perjury under the laws of the State of New Mexico. My testimony is made as of the date identified next to my signature below.

PAG

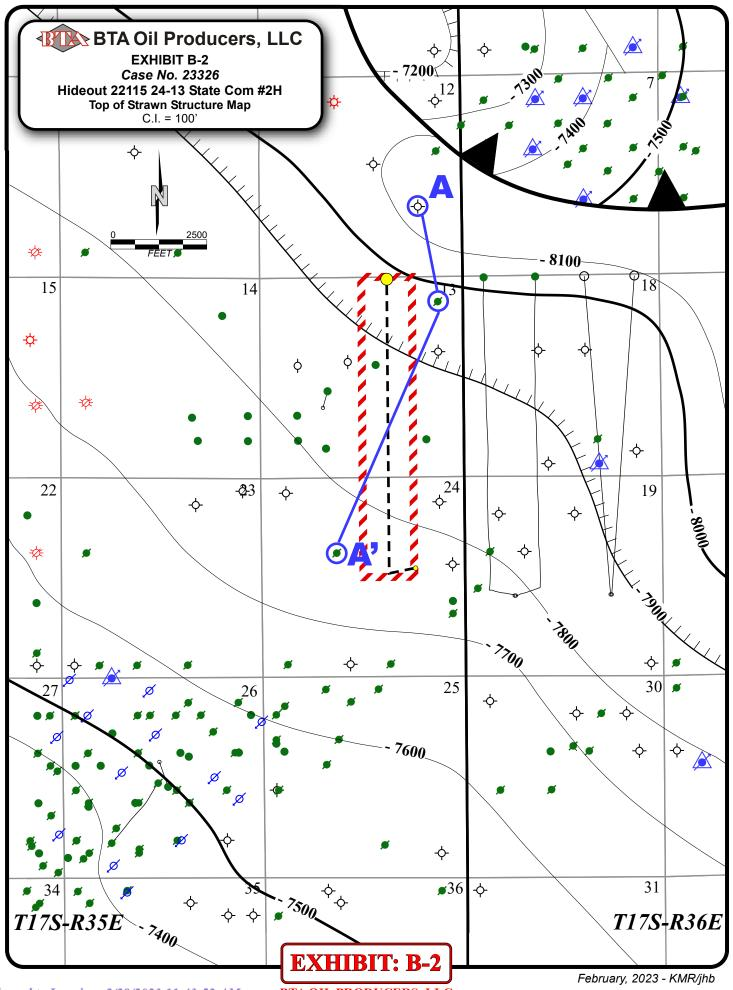
David Childers

2/23/2023 Date

Received by OCD: 2/28/2023 11:37:52 AM

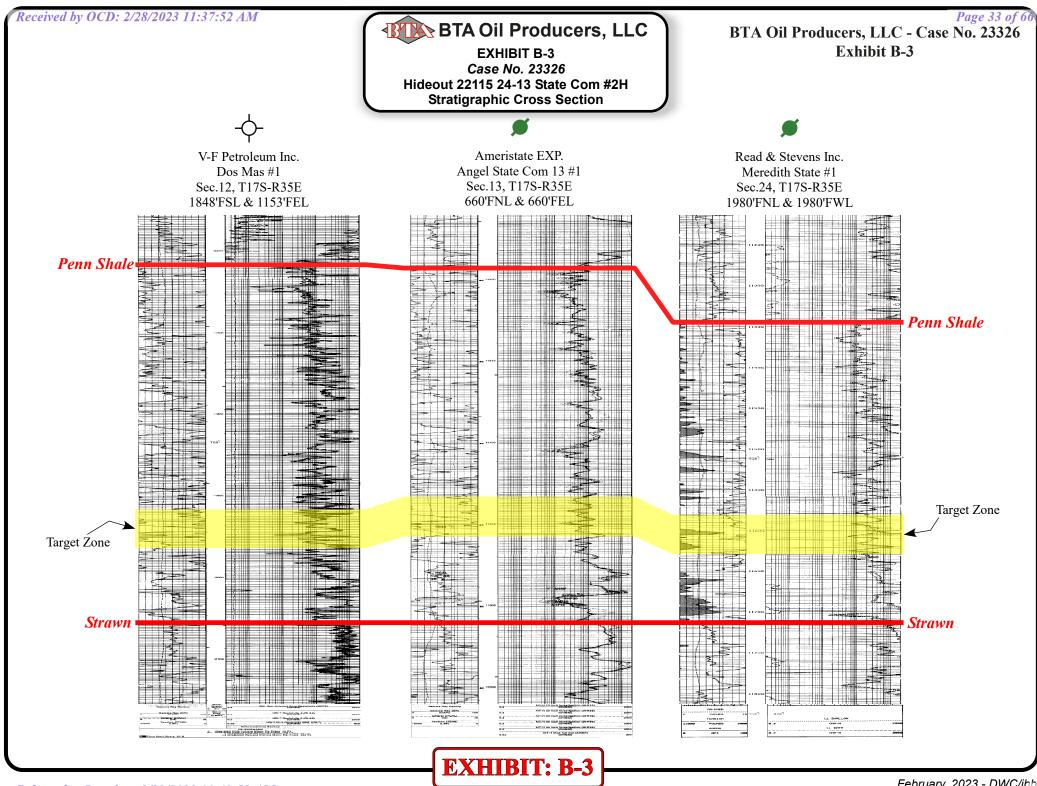


Received by OCD: 2/28/2023 11:37:52 AM



Released to Imaging: 2/28/2023 11:43:52 AM

BTA OIL PRODUCERS, LLC

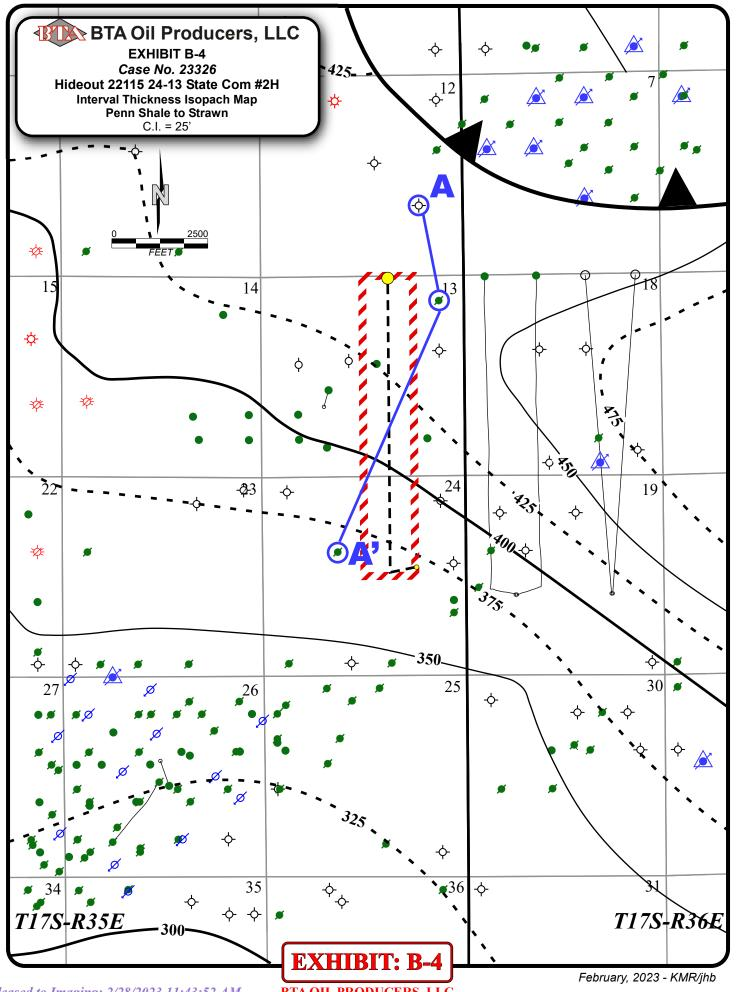


BTA OIL PRODUCERS, LLC

Released to Imaging: 2/28/2023 11:43:52 AM

February, 2023 - DWC/jhb

Received by OCD: 2/28/2023 11:37:52 AM



Released to Imaging: 2/28/2023 11:43:52 AM

BTA OIL PRODUCERS, LLC

STATE OF NEW MEXICO DEPARTMENT OF ENERGY, MINERALS AND NATURAL RESOURCES OIL CONSERVATION DIVISION

APPLICATION OF BTA OIL PRODUCERS, LLC FOR COMPULSORY POOLING, LEA COUNTY, NEW MEXICO

CASE NO. 23326

SELF-AFFIRMED STATEMENT OF DANA S. HARDY

1. I am attorney in fact and authorized representative of BTA Oil Producers, LLC the Applicant herein.

2. I am familiar with the Notice Letter attached as **Exhibit C-1** and caused the Notice Letter, along with the Application in this case, to be sent to the parties set out in the chart attached as **Exhibit C-2**.

3. Exhibit C-2 also provides the date each Notice Letter was sent and the date each return was received.

4. Copies of the certified mail green cards and white slips are attached as Exhibit C-3 as supporting documentation for proof of mailing and the information provided on Exhibit C-2.

5. On January 22, 2023, I caused a notice to be published to all interested parties in the Hobbs News-Sun. An Affidavit of Publication from the Legal Clerk of the Hobbs News-Sun, along with a copy of the notice publication, is attached as **Exhibit C-4**.

6. I understand this Self-Affirmed Statement will be used as written testimony in the subject cases. I affirm that my testimony above is true and correct and it made under penalty of perjury under the laws of the State of New Mexico. My testimony is made as of the date handwritten next to my signature below.

<u>/s/ Dana S. Hardy</u> Dana S. Hardy February 26, 2023 Date

BTA Oil Producers, LLC – Case No. 23326 Exhibit C



HINKLE SHANOR LLP

ATTORNEYS AT LAW P.O. BOX 2068 SANTA FE, NEW MEXICO 87504 505-982-4554 (FAX) 505-982-8623

January 12, 2023

WRITER: Dana S. Hardy, Partner dhardy@hinklelawfirm.com

<u>VIA CERTIFIED MAIL</u> RETURN RECEIPT REQUESTED

TO ALL PARTIES ENTITLED TO NOTICE

Re: Case No. 23326 – Application of BTA Oil Producers, LLC for Compulsory Pooling, Lea County, New Mexico.

To whom it may concern:

This letter is to advise you that the enclosed application was filed with the New Mexico Oil Conservation Division. The hearing will be conducted on **March 2, 2023** beginning at 8:15 a.m.

Hearings are currently conducted remotely. To participate in the electronic hearing, see the instructions posted on the OCD Hearings website: <u>https://www.emnrd.nm.gov/ocd/hearing-info/</u>. You are not required to attend this hearing, but as an owner of an interest that may be affected by this application, you may appear and present testimony. Failure to appear at that time and become a party of record will preclude you from challenging the matter at a later date.

Pursuant to Division Rule 19.15.4.13.B, a party who intends to present evidence at the hearing shall file a pre-hearing statement and serve copies on other parties, or the attorneys of parties who are represented by counsel, at least four business days in advance of a scheduled hearing, but in no event later than 5:00 p.m. Mountain Time, on the Thursday preceding the scheduled hearing date. The statement must be submitted through the OCD E-Permitting system (https://wwwapps.emnrd.nm.gov/OCD/OCDPermitting/default.aspx) or via e-mail to ocd.hearings@emnrd.nm.gov and should include: the names of the parties and their attorneys, a concise statement of the case, the names of all witnesses the party will call to testify at the hearing, the approximate time the party will need to present its case, and identification of any procedural matters that are to be resolved prior to the hearing.

Please contact Kristeen Ramos, Landman for BTA Oil Producers, LLC, by phone at (432) 682-3753 if you have questions regarding this matter.

Sincerely,

/s/ Dana S. Hardy Dana S. Hardy

Enclosure

PO BOX 10 ROSWELL, NEW MEXICO 88202 (575) 622-6510 FAX (575) 623-9332 7601 JEFFERSON ST NE · SUITE 180 ALBUQUERQUE, NEW MEXICO 87109 505-858-8320 (FAX) 505-858-8321 PO BOX 2068 SANTA FE, NEW MEXICO 87504 (505) 982-4554 FAX (505) 982-8623

Released to Imaging: 2/28/2023 11:43:52 AM

BTA Oil Producers, LLC – Case No. 23326 Exhibit C-1

STATE OF NEW MEXICO DEPARTMENT OF ENERGY, MINERALS AND NATURAL RESOURCES OIL CONSERVATION DIVISION

APPLICATION OF BTA OIL PRODUCERS, LLC FOR COMPULSORY POOLING, LEA COUNTY, NEW MEXICO.

CASE NO. 23326

NOTICE LETTER CHART

PARTY	NOTICE LETTER SENT	RETURN RECEIVED
Bean Family Limited Company	01/12/23	01/20/23
PO Box 45750		
Rio Rancho, New Mexico 87174		
Bernhardt Oil Corporation	01/12/23	01/23/23
12170 Jacie Circle		
Oklahoma City, Oklahoma 73130		
CBR Oil Properties, LLC	01/12/23	01/20/23
PO Box 1518		
Roswell, New Mexico 88202		
CLM Production Company	01/12/23	01/20/23
PO Box 881		
Roswell, New Mexico 88201		
Cactus Operating Company	01/12/23	01/25/23
1907 West Jefferson Avenue		
Lovington, New Mexico 88260		Return to Sender
Clark Family, LP	01/12/23	01/23/23
21966 Windrose Point		
New Caney, Texas 77357		
Dollyworks Partners, LP	01/12/23	01/20/23
777 Main Street, Suite 3250		
Fort Worth, Texas 76102		
Estate of William A. Bradshaw, III	01/12/23	01/23/23
PO Box 778		
Roswell, New Mexico 88202		
First Century Oil, Inc.	01/12/23	01/20/23
PO Box 1518		
Roswell, New Mexico 88202		
Fuel Products, Inc.	01/12/23	01/30/23
PO Box 3098		
Midland, Texas 79702		
HHB Limited Partnership	01/12/23	01/20/23
1414 East 39th Street, #437		
Tulsa, Oklahoma 74105		
John F. Herbig, Jr.	01/12/23	01/30/23
306 West Wall Street, Suite 720		
Midland, Texas 79701		

.

STATE OF NEW MEXICO DEPARTMENT OF ENERGY, MINERALS AND NATURAL RESOURCES OIL CONSERVATION DIVISION

APPLICATION OF BTA OIL PRODUCERS, LLC FOR COMPULSORY POOLING, LEA COUNTY, NEW MEXICO.

CASE NO. 23326

NOTICE LETTER CHART

11886 Greenville Avenue, Suite 106 01/12/23 01/23/23 J&L Exploration, LLC 01/12/23 01/23/23 2610 Gaye Drive Reswell, New Mexico 88201 Return to Sender Laura K. Read, LLC 01/12/23 02/03/23 1217 West Third Street 01/12/23 02/03/23 Roswell, New Mexico 88203 01/12/23 01/23/23 Sandra Lawlis 01/12/23 01/23/23 500 West Texas Avenue, Suite 350 01/12/23 01/23/23 Midland, Texas 79701 01/12/23 01/23/23 Marlu Partners LP 01/12/23 01/20/23 777 Main Street, Suite 3250 01/12/23 01/20/23 Fort Worth, Texas 76102 01/12/23 01/20/23 New Mexico Western Minerals, Inc. 01/12/23 01/20/23 PO Box 45750 01/12/23 01/20/23 Rio Rancho, New Mexico 87174 01/12/23 01/26/23 PO Box 871 01/12/23 01/26/23 Midland, Texas 79702 01/12/23 01/23/23 Read & Stevens, Inc. 01/12/23 01/23/23	Highland Texas Energy Company	01/12/23	01/20/23
J&L Exploration, LLC 01/12/23 01/23/23 2610 Gaye Drive Reswell, New Mexico 88201 Return to Sender Laura K. Read, LLC 01/12/23 02/03/23 1217 West Third Street 01/12/23 02/03/23 Roswell, New Mexico 88203 01/12/23 01/23/23 Sandra Lawlis 01/12/23 01/23/23 500 West Texas Avenue, Suite 350 01/12/23 01/23/23 Midland, Texas 79701 01/12/23 01/23/23 Marcus Wayne Luna 01/12/23 01/20/23 500 West Texas Avenue, Suite 350 01/12/23 01/20/23 Marlu Partners LP 01/12/23 01/20/23 777 Main Street, Suite 3250 01/12/23 01/20/23 Fort Worth, Texas 76102 01/12/23 01/20/23 New Mexico Western Minerals, Inc. 01/12/23 01/20/23 PO Box 45750 Rio Rancho, New Mexico 87174 01/12/23 PDIII Exploration, LTD. 01/12/23 01/26/23 PO Box 871 01/12/23 01/23/23 Midland, Texas 79702 01/12/23 01/23/23	11886 Greenville Avenue, Suite 106 Dallas, Texas, 75243		
2610 Gaye Drive Roswell, New Mexico 88201Return to SenderLaura K. Read, LLC01/12/2302/03/231217 West Third Street Roswell, New Mexico 8820301/12/2301/23/23Sandra Lawlis01/12/2301/23/23500 West Texas Avenue, Suite 350 Midland, Texas 7970101/12/2301/23/23Marcus Wayne Luna 		01/12/23	01/23/23
Roswell, New Mexico 88201 Return to Sender Laura K. Read, LLC 01/12/23 02/03/23 1217 West Third Street 01/12/23 02/03/23 Roswell, New Mexico 88203 01/12/23 01/23/23 Sandra Lawlis 01/12/23 01/23/23 500 West Texas Avenue, Suite 350 01/12/23 01/23/23 Midland, Texas 79701 01/12/23 01/23/23 Marcus Wayne Luna 01/12/23 01/23/23 500 West Texas Avenue, Suite 350 01/12/23 01/20/23 Midland, Texas 79701 01/12/23 01/20/23 Marlu Partners LP 01/12/23 01/20/23 777 Main Street, Suite 3250 01/12/23 01/20/23 Fort Worth, Texas 76102 01/12/23 01/20/23 New Mexico Western Minerals, Inc. 01/12/23 01/20/23 PO Box 45750 01/12/23 01/26/23 Rio Rancho, New Mexico 87174 01/12/23 01/26/23 PO Box 871 01/12/23 01/23/23 Midland, Texas 79702 01/12/23 01/23/23			
1217 West Third Street 01/12/23 Roswell, New Mexico 88203 01/12/23 Sandra Lawlis 01/12/23 500 West Texas Avenue, Suite 350 01/23/23 Midland, Texas 79701 01/12/23 Marcus Wayne Luna 01/12/23 500 West Texas Avenue, Suite 350 01/12/23 Midland, Texas 79701 01/12/23 Marlu Partners LP 01/12/23 777 Main Street, Suite 3250 01/20/23 Fort Worth, Texas 76102 01/12/23 New Mexico Western Minerals, Inc. 01/12/23 PO Box 45750 01/12/23 Rio Rancho, New Mexico 87174 01/12/23 PDIII Exploration, LTD. 01/12/23 PO Box 871 01/12/23 Midland, Texas 79702 01/12/23 Read & Stevens, Inc. 01/12/23	5		Return to Sender
Roswell, New Mexico 88203 01/12/23 01/23/23 Sandra Lawlis 01/12/23 01/23/23 500 West Texas Avenue, Suite 350 01/12/23 01/23/23 Marcus Wayne Luna 01/12/23 01/23/23 500 West Texas Avenue, Suite 350 01/12/23 01/23/23 Marcus Wayne Luna 01/12/23 01/23/23 500 West Texas Avenue, Suite 350 01/12/23 01/20/23 Marlu Partners LP 01/12/23 01/20/23 777 Main Street, Suite 3250 01/12/23 01/20/23 Fort Worth, Texas 76102 01/12/23 01/20/23 New Mexico Western Minerals, Inc. 01/12/23 01/20/23 PO Box 45750 01/12/23 01/20/23 Rio Rancho, New Mexico 87174 01/12/23 01/26/23 PO Box 871 01/12/23 01/26/23 PO Box 871 01/12/23 01/26/23 Midland, Texas 79702 01/12/23 01/23/23	Laura K. Read, LLC	01/12/23	02/03/23
Sandra Lawlis 01/12/23 01/23/23 500 West Texas Avenue, Suite 350 01/12/23 01/23/23 Marcus Wayne Luna 01/12/23 01/23/23 500 West Texas Avenue, Suite 350 01/12/23 01/23/23 Midland, Texas 79701 01/12/23 01/20/23 Marlu Partners LP 01/12/23 01/20/23 777 Main Street, Suite 3250 01/12/23 01/20/23 Fort Worth, Texas 76102 01/12/23 01/20/23 New Mexico Western Minerals, Inc. 01/12/23 01/20/23 PO Box 45750 01/12/23 01/26/23 PO Box 871 01/12/23 01/26/23 PO Box 871 01/12/23 01/23/23 Midland, Texas 79702 01/12/23 01/23/23	1217 West Third Street		
500 West Texas Avenue, Suite 350 01/12/23 Marcus Wayne Luna 01/12/23 500 West Texas Avenue, Suite 350 01/23/23 Midland, Texas 79701 01/12/23 Marlu Partners LP 01/12/23 777 Main Street, Suite 3250 01/20/23 Fort Worth, Texas 76102 01/12/23 New Mexico Western Minerals, Inc. 01/12/23 PO Box 45750 01/12/23 Rio Rancho, New Mexico 87174 01/12/23 PO Box 871 01/12/23 Midland, Texas 79702 01/12/23 Read & Stevens, Inc. 01/12/23	Roswell, New Mexico 88203		
Midland, Texas 79701 01/12/23 01/23/23 Marcus Wayne Luna 01/12/23 01/23/23 500 West Texas Avenue, Suite 350 01/12/23 01/20/23 Marlu Partners LP 01/12/23 01/20/23 777 Main Street, Suite 3250 01/12/23 01/20/23 Fort Worth, Texas 76102 01/12/23 01/20/23 New Mexico Western Minerals, Inc. 01/12/23 01/20/23 PO Box 45750 01/12/23 01/20/23 Rio Rancho, New Mexico 87174 01/12/23 01/26/23 PO Box 871 01/12/23 01/26/23 Midland, Texas 79702 01/12/23 01/23/23		01/12/23	01/23/23
Marcus Wayne Luna 01/12/23 01/23/23 500 West Texas Avenue, Suite 350 01/12/23 01/23/23 Marlu Partners LP 01/12/23 01/20/23 777 Main Street, Suite 3250 01/12/23 01/20/23 Fort Worth, Texas 76102 01/12/23 01/20/23 New Mexico Western Minerals, Inc. 01/12/23 01/20/23 PO Box 45750 01/12/23 01/20/23 Rio Rancho, New Mexico 87174 01/12/23 01/26/23 PO Box 871 01/12/23 01/26/23 Midland, Texas 79702 01/12/23 01/23/23	500 West Texas Avenue, Suite 350		
500 West Texas Avenue, Suite 350 01/10/20 Marlu Partners LP 01/12/23 777 Main Street, Suite 3250 01/20/23 Fort Worth, Texas 76102 01/12/23 New Mexico Western Minerals, Inc. 01/12/23 PO Box 45750 01/20/23 Rio Rancho, New Mexico 87174 01/12/23 PDIII Exploration, LTD. 01/12/23 PO Box 871 01/26/23 Midland, Texas 79702 01/12/23 Read & Stevens, Inc. 01/12/23			
Midland, Texas 79701 01/12/23 01/20/23 Marlu Partners LP 01/12/23 01/20/23 777 Main Street, Suite 3250 01/20/23 01/20/23 Fort Worth, Texas 76102 01/12/23 01/20/23 New Mexico Western Minerals, Inc. 01/12/23 01/20/23 PO Box 45750 01/12/23 01/20/23 Rio Rancho, New Mexico 87174 01/12/23 01/26/23 PO Box 871 01/12/23 01/26/23 Midland, Texas 79702 01/12/23 01/23/23	•	01/12/23	01/23/23
Marlu Partners LP 01/12/23 01/20/23 777 Main Street, Suite 3250 01/20/23 01/20/23 Fort Worth, Texas 76102 01/12/23 01/20/23 New Mexico Western Minerals, Inc. 01/12/23 01/20/23 PO Box 45750 01/20/23 01/20/23 Rio Rancho, New Mexico 87174 01/12/23 01/26/23 PO Box 871 01/12/23 01/26/23 Midland, Texas 79702 01/12/23 01/23/23			
777 Main Street, Suite 3250 01/20/23 Fort Worth, Texas 76102 01/12/23 New Mexico Western Minerals, Inc. 01/12/23 PO Box 45750 01/20/23 Rio Rancho, New Mexico 87174 01/12/23 PDIII Exploration, LTD. 01/12/23 PO Box 871 01/26/23 Midland, Texas 79702 01/12/23 Read & Stevens, Inc. 01/12/23			
Fort Worth, Texas 7610201/12/23New Mexico Western Minerals, Inc. PO Box 45750 Rio Rancho, New Mexico 8717401/12/2301/20/23PDIII Exploration, LTD. PO Box 871 Midland, Texas 7970201/12/2301/26/23Read & Stevens, Inc.01/12/2301/23/23		01/12/23	01/20/23
New Mexico Western Minerals, Inc. 01/12/23 01/20/23 PO Box 45750 01/20/23 01/20/23 Rio Rancho, New Mexico 87174 01/12/23 01/26/23 PDIII Exploration, LTD. 01/12/23 01/26/23 PO Box 871 01/12/23 01/26/23 Midland, Texas 79702 01/12/23 01/23/23	-		
PO Box 45750 01/12/23 Rio Rancho, New Mexico 87174 01/12/23 PDIII Exploration, LTD. 01/12/23 PO Box 871 01/26/23 Midland, Texas 79702 01/12/23 Read & Stevens, Inc. 01/12/23			
Rio Rancho, New Mexico 87174 01/12/23 PDIII Exploration, LTD. 01/12/23 PO Box 871 01/26/23 Midland, Texas 79702 01/12/23 Read & Stevens, Inc. 01/12/23		01/12/23	01/20/23
PDIII Exploration, LTD. 01/12/23 01/26/23 PO Box 871 Midland, Texas 79702 01/23/23 Read & Stevens, Inc. 01/12/23 01/23/23			
PO Box 871 Midland, Texas 79702 Read & Stevens, Inc. 01/12/23		01/10/02	01/06/02
Midland, Texas 79702 01/12/23 Read & Stevens, Inc. 01/12/23	1 7	01/12/23	01/26/23
Read & Stevens, Inc. 01/12/23 01/23/23			
	· · · · · · · · · · · · · · · · · · ·	01/10/22	01/02/02
400 North Pennsvivania Avenue		01/12/23	01/23/23
Roswell, New Mexico 88201			
Koswen, New Mexico 88201 SBI West Texas I LLC 01/12/23 01/23/23		01/12/22	01/22/22
SBI west Texas I LLC 01/12/23 01/23/23 6702 Broadway 01/23/23 01/23/23		01/12/23	01/23/23
Galveston, Texas 77554	-		
Sandhills Oil Company 01/12/23 01/30/23		01/12/23	01/30/23
306 West Wall Street, Suite 720		01/12/23	01/30/23
Midland, Texas 79701	· · · · · · · · · · · · · · · · · · ·		
Tierra Encantada, LLC01/12/2301/20/23		01/12/23	01/20/23
PO Box 811			
Roswell, New Mexico 88202			
V-F Petroleum Inc. 01/12/23 01/20/23		01/12/23	01/20/23
500 West Texas Avenue, Suite 350			
Midland, Texas 79701	· · · · · · · · · · · · · · · · · · ·		

STATE OF NEW MEXICO DEPARTMENT OF ENERGY, MINERALS AND NATURAL RESOURCES OIL CONSERVATION DIVISION

APPLICATION OF BTA OIL PRODUCERS, LLC FOR COMPULSORY POOLING, LEA COUNTY, NEW MEXICO.

CASE NO. 23326

NOTICE LETTER CHART

West Pecos Trading Company, LLC	01/12/23	01/23/23
8849 Larson Street		
Houston, Texas 77055		





BTA Oil Producers, LLC – Case No. 23326 Exhibit C-3



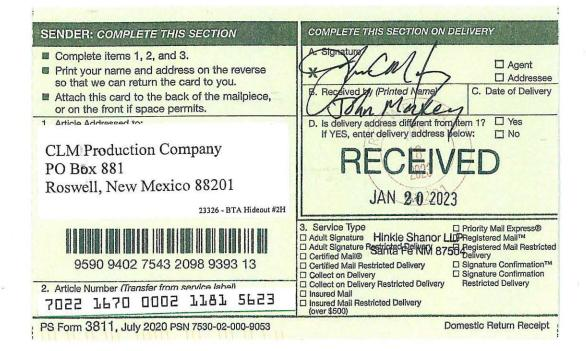



Released to Imaging: 2/28/2023 11:43:52 AM

















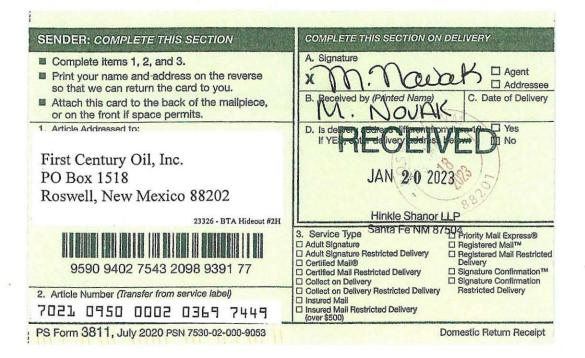






Released to Imaging: 2/28/2023 11:43:52 AM

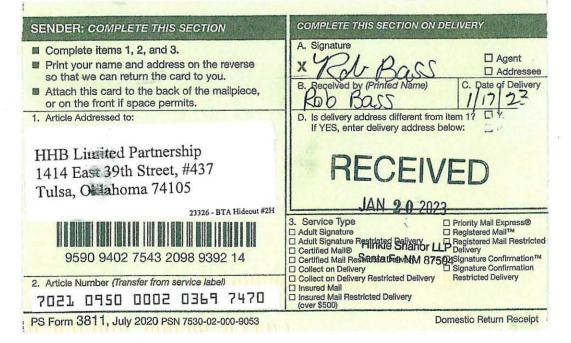
6449	U.S. Postal Service [™] CERTIFIED MAIL [®] RECEIPT Domestic Mail Only		
Ŧ	For delivery information, visit our website at www.usps.com [®] .		
r	OFFICIAL		
5	Certified Mail Fee		
036	\$		
	Extra Services & Fees (check box, add fee as appropriate)		
пц	Return Receipt (electronic) \$ Postnitark		
2000	Certified Mall Restricted Delivery \$ Here		
	Adult Signature Restricted Delivery \$		
	Postage		
0360	s Total Postage and Fees		
	01-9950		
-7	Sent To		
7021	First Century Oil, Inc.		
2	PO Box 1518 Roswell, New Mexico 88202		
	23326 - BTA Hideout #2H		
	PS Form 3800, April 2015 PSN 7530-02-000-9947 See Reverse for Instructions		



Received by OCD: 2/28/2023	CERTIFIED MAIL [®] RECEIPT
	For delivery information, visit our website at cyvy.usps.com
	Certified Mail Fee
9 30	Postage \$ Total Postage and Fees \$
	Sent To Fuel Products, Inc. PO Box 3098 Midland, Texas 79702 (23326 - BTA Hideout #2H
	PS Form 3800, April 2015 PSN 7630-02-000-8047 See Reverse for Instruction







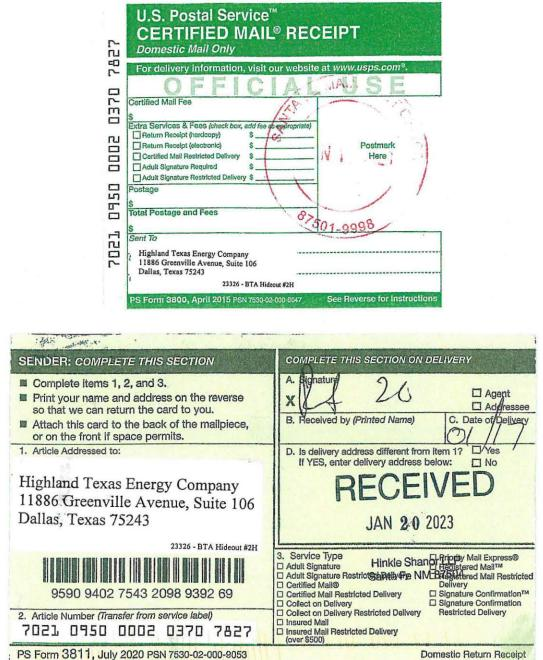




PS Form 3811, July 2020 PSN 7530-02-000-9053

Domestic Return Receipt

Released to Imaging: 2/28/2023 11:43:52 AM

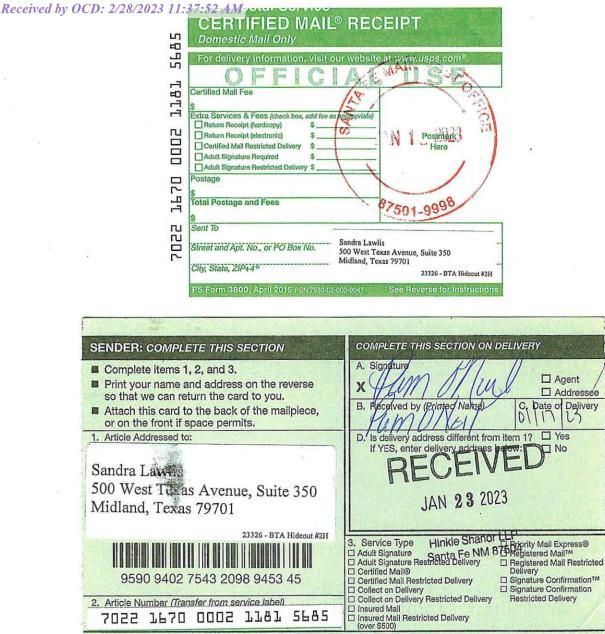


Domestic Return Receipt





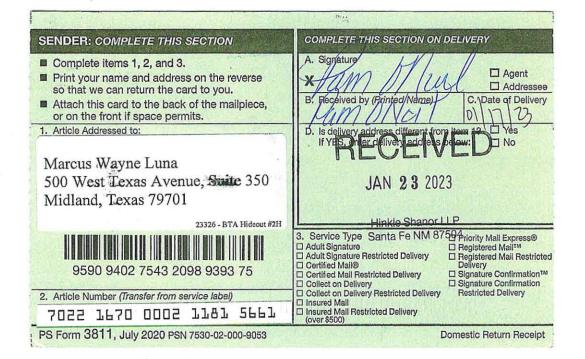




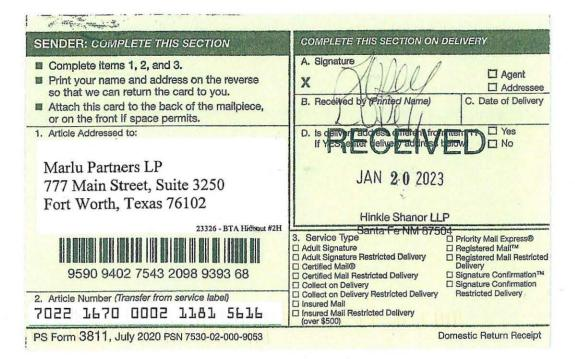
Domestic Return Receipt

PS Form 3811, July 2020 PSN 7530-02-000-9053






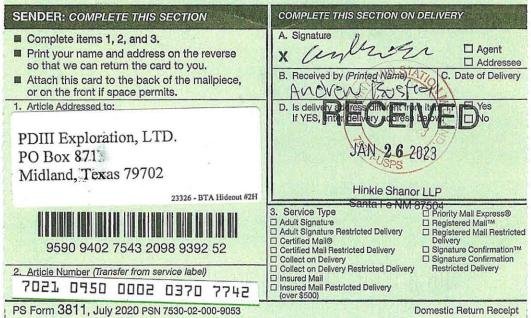




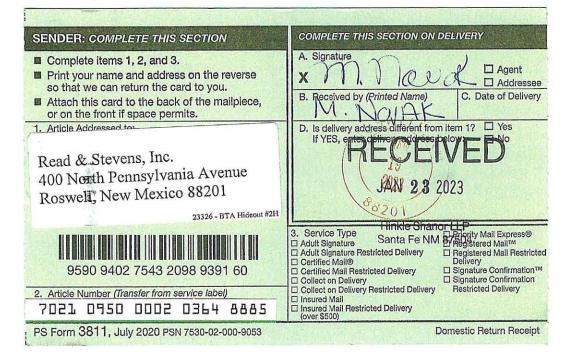




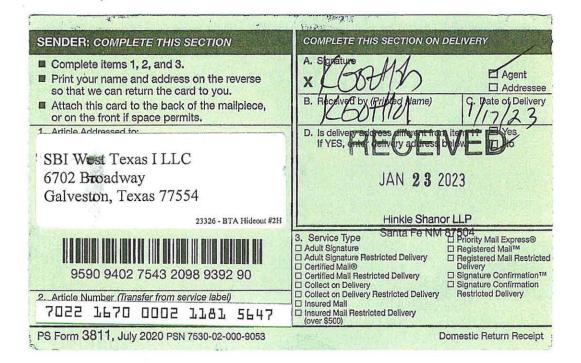




































HINKLE SHANOR LLP ATTORNEYS AT LAW POST OFFICE BOX 2068 SANTA FE, NEW MEXICO 87504



JAN 25 2023

Hinkle Shanor LLP

9ml	Cactus Operating Com 1907 West Jefferson A	
	Lovington, New Me	NIXIE 750 FE 1 0001/21/23 RETURN TO SENDER ATTEMPTED - NOT KNOWN UNASLE TO FORWARD
	ANK 89336039068	8C: 87504206868 *0968-01114-12-41



HINKLE SHANOR LLP ATTORNEYS AT LAW POST OFFICE BOX 2068 SANTA FE, NEW MEXICO 87504



Affidavit of Publication

STATE OF NEW MEXICO COUNTY OF LEA

I, Daniel Russell, Publisher of the Hobbs News-Sun, a newspaper published at Hobbs, New Mexico, solemnly swear that the clipping attached hereto was published in the regular and entire issue of said newspaper, and not a supplement thereof for a period of 1 issue(s).

> Beginning with the issue dated January 22, 2023 and ending with the issue dated January 22, 2023.

Publisher

Sworn and subscribed to before me this 22nd day of January 2023.

sieRuth Black

Business Manager

My commission expires January 29, 2027

(Seal) STATE OF NEW MEXICO NOTARY PUBLIC GUSSIE RUTH BLACK COMMISSION # 1087526 COMMISSION EXPIRES 01/29/2027

This newspaper is duly qualified to publish legal notices or advertisements within the meaning of Section 3, Chapter 167, Laws of 1937 and payment of fees for said 02107475

GILBERT HINKLE, SHANOR LLP PO BOX 2068 SANTA FE, NM 87504

LEGAL NOTICE January 22, 2023

This is to notify all interested parties, including Read & Stevens, Inc., First Century Oil, Inc., CBR Oil Properties, LLC, Tierra Encantada, LLC, HHB Limited Partnership, Fuel Products, Inc., Bernhardt Oil Corporation, PDIII Exploration, LTD, Clark Family, LP, New Mexico Western Minerals, Inc., Bean Family Limited Company, J&L Exploration, LLC, Highland Texas Energy Company, Estate of William A. Bradshaw, III, CLM Production Company, Cactus Operating Company, SBI West Texas I LLC. Sandhills Oil Company, John F. Herbig, Jr., Laura K. Read, LLC, Marlu Partners, LP, Dollyworks Partners, LP, Marcus Wayne Luna, West Pecos Trading Company, LLC, Sandra Lawlis, V-F Petroleum Inc.; and their successors and assigns, that the New Mexico Oil Conservation Division will conduct a hearing on an application submitted by BTA Oil Producers, LLC (Case No. 23326). The hearing will be conducted remotely on March 2, 2023, beginning at 8:15 a.m. To participate in the electronic hearing, see the Instructions posted on the OCD Hearings we b s it e for that date: https://www.emnrd.nm.gov/ocd/hearing-info/. Applicant applies for an order pooling all uncommitted interests in the Pennsylvanian Shale formation underlying a 240-acre, more or less, standard horizontal spacing unit comprised of the W/2 E/2 of Section 13 and the W/2 NE/4 of Section 24, Township 17 South, Range 35 East, Lea County, New Mexico ("Unit"). The Unit will be dedicated to the Hideout 22115 24-13 State Com #2H well ("Well"), to be drilled from a surface hole location in the SW/4 NE/4 (Unit G) of Section 24 to a bottom hole location in the NW/4 NE/4 (Unit B) of Section 13. The completed Interval of the Well will be orthodox. Also to be considered will be the cost of drilling and completing the Well and the allocation of the Well, and a 200% charge for the risk involved in drilling and completing the Well and the allocation of the Well, and a 200% charge for the risk involved in drilling and completing the Well. The Well is located approximately 9 miles southwest of Lovi

00275101

BTA Oil Producers, LLC – Case No. 23326 Exhibit C-4