BEFORE THE OIL CONSERVATION DIVISION EXAMINER HEARING JUNE 1, 2023

CASE NO. 23528

RIDDLER 10 FEDERAL COM #171H & #131H WELLS

LEA COUNTY, NEW MEXICO

READ & STEVENS, INC.



STATE OF NEW MEXICO ENERGY, MINERALS AND NATURAL RESOURCES DEPARTMENT OIL CONSERVATION DIVISION

APPLICATION OF READ & STEVENS, INC. FOR COMPULSORY POOLING, LEA COUNTY, NEW MEXICO.

CASE NO. 23528

TABLE OF CONTENTS

- Compulsory Pooling Application Checklist
- Application of Read & Stevens, Inc. for Compulsory Pooling
- Read & Stevens Exhibit A: Self-Affirmed Statement of Travis Macha, Landman

o Read & Stevens Exhibit A-1: C-102

Read & Stevens Exhibit A-2:
 Read & Stevens Exhibit A-3:
 Land Tract Map and Ownership Schedule
 Sample Well Proposal Letters with AFE

o Read & Stevens Exhibit A-4: Chronology of Contacts

• Read & Stevens Exhibit B: Self-Affirmed Statement of Ira Bradford, Geologist

o Read & Stevens Exhibit B-1: Locator map

o Read & Stevens Exhibit B-2: Cross-Section Locator map

o Read & Stevens Exhibit B-3: Subsea – Third Bone Spring (Harkey Sand) Structure

map

o Read & Stevens Exhibit B-4: Subsea – Third Bone Spring Structure map

o Read & Stevens Exhibit B-5: Stratigraphic Cross-Section

o Read & Stevens Exhibit B-6: Gun Barrel Diagram

- Read & Stevens Exhibit C: Self-Affirmed Statement of Notice
- Read & Stevens Exhibit D: Affidavit of Publication for the Case

COMPULSORY POOLING APPLICATION CHECKLIST

ALL INFORMATION IN THE APPLICATION MUST BE SUPPORTED BY SIGNED AFFIDAVITS

Case: 23528	APPLICANT'S RESPONSE
Date	June 1, 2023
Applicant	Read & Stevens, Inc.
Designated Operator & OGRID (affiliation if applicable)	Permian Resources Operating, LLC (372165)
Applicant's Counsel:	Holland & Hart LLP
Case Title:	APPLICATION OF READ & STEVENS, INC. FOR COMPULSORY POOLING, LEA COUNTY, NEW MEXICO
Entries of Appearance/Intervenors:	Sandstone Properties, LLC
Well Family	Riddler
Formation/Pool	
Formation Name(s) or Vertical Extent:	Bone Spring formation
Primary Product (Oil or Gas):	Oil
Pooling this vertical extent:	N/A
Pool Name and Pool Code:	Teas; Bone Spring (58960)
Well Location Setback Rules:	Statewide setbacks
Spacing Unit	
Type (Horizontal/Vertical)	Horizontal
Size (Acres)	160-acre, more or less
Building Blocks:	40 acres
Orientation:	Standup
Description: TRS/County	W/2 W/2 of Section 10, Township 20 South, Range 34 East, NMPM, Lea County, New Mexico
Standard Horizontal Well Spacing Unit (Y/N), If No, describe and is approval of non-standard unit requested in this application?	Yes
Other Situations	
Depth Severance: Y/N. If yes, description	N/A
Proximity Tracts: If yes, description	No
Proximity Defining Well: if yes, description	No
Applicant's Ownership in Each Tract	Exhibit A-2
Well(s)	
Name & API (if assigned), surface and bottom hole location, footages, completion target, orientation, completion status (standard or non-standard)	Add wells as needed

Well #2	Riddler 10 Fed Com 171H: SHL: 230' FNL, 487' FWL (Unit D) of Section 10 BHL: 10' FSL, 990' FWL (Unit M) of Section 10 Completion Target: Bone Spring formation Well Orientation: North-South Completion Location expected to be: Standard Riddler 10 Fed Com 131H: SHL: 230' FNL, 520' FWL (Unit D) of Section 10 BHL: 10' FSL, 330' FWL (Unit M) of Section 10 Completion Target: Bone Spring formation Well Orientation: North-South Completion Location expected to be: Standard	4 of
Horizontal Well First and Last Take Points Completion Target (Formation, TVD and MD)	Exhibit A-1 Exhibit A-3	
Completion Target (Formation, TVD and MD)	EXNIDIT A-3	
AFE Capex and Operating Costs		
Drilling Supervision/Month \$	\$8,000	
Production Supervision/Month \$	\$800	
Justification for Supervision Costs	Exhibit A	
Requested Risk Charge	200%	
Notice of Hearing		
Proposed Notice of Hearing	See Application	
Proof of Mailed Notice of Hearing (20 days before hearing)	Exhibit C	
Proof of Published Notice of Hearing (10 days before hearing)	Exhibit D	
Ownership Determination		
Land Ownership Schematic of the Spacing Unit	Exhibit A-2	
Tract List (including lease numbers and owners) If approval of Non-Standard Spacing Unit is requested, Tract List (including lease numbers and owners) of Tracts subject to notice requirements.	Exhibit A-2 N/A	
Pooled Parties (including ownership type)	Exhibit A-2	
	N/A	
Ownership Depth Severance (including percentage above & below)	N/A	
Joinder		
Sample Copy of Proposal Letter	Exhibit A-3	
List of Interest Owners (ie Exhibit A of JOA)	Exhibit A-2	
Chronology of Contact with Non-Joined Working Interests	Exhibit A-4	
Overhead Rates In Proposal Letter	Exhibit A-3	
Cost Estimate to Drill and Complete	Exhibit A-3	
Cost Estimate to Equip Well	Exhibit A-3	
Cost Estimate for Production Facilities	Exhibit A-3	

Geology OCD: 5/30/2023 6:20:53 PM	Page 5
Summary (including special considerations)	Exhibit B
Spacing Unit Schematic	Exhibit B-1
Gunbarrel/Lateral Trajectory Schematic	Exhibit B-6
Well Orientation (with rationale)	Exhibit B
Target Formation	Exhibit B, B-5
HSU Cross Section	Exhibit B-3, B-4, B-5
Depth Severance Discussion	N/A
Forms, Figures and Tables	
C-102	Exhibit A-1
Tracts	Exhibit A-2
Summary of Interests, Unit Recapitulation (Tracts)	Exhibit A-2
General Location Map (including basin)	Exhibit B-1
Well Bore Location Map	Exhibit B-1, B-2
Structure Contour Map - Subsea Depth	Exhibit B-3, B-4
Cross Section Location Map (including wells)	Exhibit B-2, B-3, B-4, B-5
Cross Section (including Landing Zone)	Exhibit B-2, B-3, B-4, B-5
Additional Information	
Special Provisions/Stipulations	N/A
CERTIFICATION: I hereby certify that the information prov	vided in this checklist is complete and accurate.
Printed Name (Attorney or Party Representative):	Paula M Vance
Signed Name (Attorney or Party Representative):	Ph 2/2-
Date:	5/30/2023

STATE OF NEW MEXICO ENERGY, MINERALS AND NATURAL RESOURCES DEPARTMENT OIL CONSERVATION DIVISION

APPLICATION OF READ & STEVENS, INC. FOR COMPULSORY POOLING, LEA COUNTY, NEW MEXICO.

CASE NO. 23528

APPLICATION

Read & Stevens, Inc. ("Applicant"), through undersigned attorneys, hereby files this application with the Oil Conservation Division pursuant to the provisions of NMSA 1978, § 70-2-17, for an order pooling all uncommitted interests in the Bone Spring formation underlying a standard 160-acre, more or less, horizontal well spacing unit comprised of the W/2 W/2 of Section 10, Township 20 South, Range 34 East, NMPM, Lea County, New Mexico. In support of its application, Read & Stevens, Inc. states:

- 1. Applicant is a working interest owner in the proposed horizontal spacing unit and has the right to drill thereon.
- 2. Applicant seeks to designate Permian Resources Operating, LLC (OGRID No. 372165) as the operator of the proposed horizontal spacing unit.
- 3. Applicant seeks to initially dedicate the above-referenced horizontal spacing unit to the proposed **Riddler 10 Federal Com 171H** and **Riddler 10 Federal Com 131H** wells, both to be horizontally drilled from a surface location in the NW/4 NW/4 (Unit D) of Section 10 to a bottom hole location in the SW/4 SW/4 (Unit M) of Section 10.
- 4. Applicant has sought and been unable to obtain voluntary agreement for the development of these lands from all interest owners in the subject spacing unit.

5. The pooling of interests will allow Applicant to obtain a just and fair share of the oil and gas underlying the subject lands, avoid the drilling of unnecessary wells, will prevent waste, and will protect correlative rights.

WHEREFORE, Applicant requests that this application be set for hearing before an Examiner of the Oil Conservation Division on June 1, 2023, and, after notice and hearing as required by law, the Division enter an order:

- A. Approving the horizontal well spacing unit and pooling all uncommitted interests therein;
- B. Designating Permian Resources Operating, LLC as operator of this horizontal spacing unit and the horizontal wells to be drilled thereon;
- C. Authorizing Applicant to recover its costs of drilling, completing, and equipping the wells;
- D. Approving the actual operating charges and costs of supervision while drilling and after completion, together with a provision adjusting the rates pursuant to the COPAS accounting procedures; and
- E. Imposing a 200% penalty for the risk assumed by Applicant in drilling and completing the wells against any working interest owner who does not voluntarily participate in the drilling of the wells.

Respectfully submitted,

HOLLAND & HART LLP

Bv:

Michael H. Feldewert
Adam G. Rankin
Julia Broggi
Paula M. Vance
Post Office Box 2208
Santa Fe, NM 87504
505-988-4421
505-983-6043 Facsimile
mfeldewert@hollandhart.com
agrankin@hollandhart.com
jbroggi@hollandhart.com
pmvance@hollandhart.com

ATTORNEYS FOR READ & STEVENS, INC.

CASE :

Application of Read & Stevens, Inc. for Compulsory Pooling, Lea County, New Mexico. Applicant in the above-styled cause seeks an order pooling all uncommitted interests in the Bone Spring formation underlying a standard 160-acre, more or less, horizontal well spacing unit comprised of the W/2 W/2 of Section 10, Township 20 South, Range 34 East, NMPM, Lea County, New Mexico. Said unit will be initially dedicated to the proposed Riddler 10 Federal Com 171H and Riddler 10 Federal Com 131H, wells, both to be horizontally drilled from a surface location in the NW/4 NW/4 (Unit D) of Section 10 to a bottom hole location in the SW/4 SW/4 (Unit M) of Section 10. Also, to be considered will be the cost of drilling and completing the wells and the allocation of the cost thereof, actual operating costs and charges for supervision, designation of Permian Resources Operating, LLC as operator of the wells, and a 200% charge for risk involved in drilling said wells. Said area is located approximately 25 miles southwest of Hobbs, New Mexico.

Received by OCD: 5/30/2023 6:20:53 PM

Page 10 of 45

STATE OF NEW MEXICO ENERGY, MINERALS AND NATURAL RESOURCES DEPARTMENT OIL CONSERVATION DIVISION

APPLICATIONS OF READ & STEVENS, INC. FOR COMPULSORY POOLING, LEA COUNTY, NEW MEXICO.

CASE NOS. 23528–23529

SELF-AFFIRMED STATEMENT OF TRAVIS MACHA

1. My name is Travis Macha. I work for Permian Resources Operating, LLC

("Permian") as a Senior Landman.

2. I have previously testified before the New Mexico Oil Conservation Division

("Division") as an expert witness in petroleum land matters. My credentials as a petroleum

landman have been accepted by the Division and made a matter of record.

3. I am familiar with the applications filed by Read & Stevens, Inc. ("Read &

Stevens") in these cases, and I am familiar with the status of the lands in the subject area.

4. None of the uncommitted parties in these cases have indicated opposition to

proceeding by self-affirmed statement and, therefore, I do not expect any opposition at the hearing.

5. Under these consolidated cases, Read & Stevens seeks orders pooling all

uncommitted mineral interests in the Bone Spring formation underlying the referenced acreage all

1

in Township 20 South, Range 34 East, NMPM, Lea County, New Mexico, as follows:

Under Case No. 23528, Read & Stevens seeks to pool a standard 160-acre, more

or less, horizontal well spacing unit comprised of the W/2 W/2 of Section 10, and

initially dedicate this Bone Spring spacing unit to the proposed Riddler 10 Federal

Com 171H and Riddler 10 Federal Com 131H wells, both to be horizontally

BEFORE THE OIL CONSERVATION DIVISION
Santa Fe, New Mexico
Exhibit No. A

Submitted by: Read & Stevens, Inc.
Hearing Date: June 1, 2023

Case No. 23528

- drilled from a surface location in the NW/4 NW/4 (Unit D) of Section 10 to a bottom hole location in the SW/4 SW/4 (Unit M) of Section 10.
- Under Case No. 23529, Read & Stevens seeks to pool a standard 160-acre, more or less, horizontal well spacing unit comprised of the E/2 W/2 of Section 10, and initially dedicate this Bone Spring spacing unit to the proposed Riddler 10 Federal Com 172H and the Riddler 10 Federal Com 132H wells, both to be horizontally drilled from a surface location in the NW/4 NW/4 (Unit D) of Section 10 to a bottom hole location in the SE/4 SW/4 (Unit N) of Section 10.
- 6. **Read & Stevens Exhibit A-1** contains a draft Form C-102 for the wells in these spacing units. These forms demonstrate that the completed interval for the each of the wells will comply with statewide setbacks for oil wells. The exhibit shows that the wells will be assigned to the Teas; Bone Spring (58960).
- 7. **Read & Stevens Exhibit A-2** identifies the tracts of land comprising the horizontal spacing units, the ownership interests in each tract, and a recapitulation of the Riddler 10 Unit ownership (W/2). The interest owners that Read & Stevens seeks to pool are highlighted in yellow. The subject acreage is comprised of federal lands.
- 8. **Read & Stevens Exhibit A-3** contains a sample of the well proposal letter and AFE for each well that was sent to owners with a working interest. The costs reflected in the AFE are consistent with what Read & Stevens and other operators have incurred for drilling similar horizontal wells in the area in this formation.
- 9. Read & Stevens requests that the overhead and administrative costs for drilling and producing the proposed wells be set at \$8,000 per month while drilling and \$800 per month while

producing. These costs are consistent with what other operators are charging in this area for similar wells.

- 10. **Read & Stevens Exhibit A-4** contains a general summary of the contacts with the uncommitted interest owners. As indicated in the exhibit, Read & Stevens has made a good faith effort to locate and has had communications with the majority of the parties that it seeks to pool in these cases in an effort to reach voluntary joinder. In my opinion, Read & Stevens has undertaken good faith efforts to reach an agreement with the uncommitted interest owners.
- 11. Read & Stevens has provided the law firm of Holland & Hart LLP with the names and addresses of the parties that Read & Stevens seeks to pool and instructed that they be notified of this hearing. Read & Stevens has conducted a diligent search of all public records in the county where the property is located, reviewed telephone directories, and conducted computer searches to locate contact information for each interest owner.
- 12. **Read & Stevens Exhibits A-1 through A-4** were either prepared by me or compiled under my direction and supervision.
- 13. I affirm under penalty of perjury under the laws of the State of New Mexico that the foregoing statements are true and correct. I understand that this self-affirmed statement will be used as written testimony in these cases. This statement is made on the date next to my signature below.

m

5/25/2023

Travis Macha

Date

<u>District I</u> 1625 N. French Dr., Hobbs, NM 88240

Phone: (575) 393-6161 Fax: (575) 393-0720

District II 811 S. First St., Artesia, NM 88210 Phone: (575) 748-1283 Fax: (575) 748-9720

District III 1000 Rio Brazos Road, Aztec, NM 87410

ne: (505) 334-6178 Fax: (505) 334-6170

District IV 1220 S. St. Francis Dr., Santa Fe, NM 87505 Phone: (505) 476-3460 Fax: (505) 476-3462

BEFORE THE OIL CONSERVATION DIVISION
Santa Fe, New Mexico
Exhibit No. A-1
Submitted by: Read & Stevens, Inc.
Hearing Date: June 1, 2023
Case No. 23528

Form C-102 Revised August 1, 2011 Submit one copy to appropriate District Office

17 OPERATOR

CERTIFICATION

I hereby certify that the information containe herein is true and complete to the best of my knowledge and belief, and that this considered and veney, and make the consistency organization either owns a working interest or unleased mineral interest in the land including

unteased mineral interest in the land including the proposed bottom hole location or has a right to drill this well at this location pursuant to a contract with an owner of such a mineral or working interest, or to a voluntary pooling

agreement or a compulsory pooling order heretofore entered by the division.

Signature

Printed Name

E-mail Address

☐ AMENDED REPORT

State of New Mexico Energy, Minerals & Natural Resources Department OIL CONSERVATION DIVISION

1220 South St. Francis Dr. Santa Fe, NM 87505

WELL LOCATION AND ACREAGE DEDICATION PLAT

¹ API Number ² Pool Code 30-025-PENDING 58960			³ Pool Name TEAS; BONE SPRING				
4 Property Code			operty Name ER 10 FED COM	⁶ Well Number 171H			
⁷ OGRID No. 372165			perator Name CES OPERATING, LLC	⁹ Elevation 3632.7'			

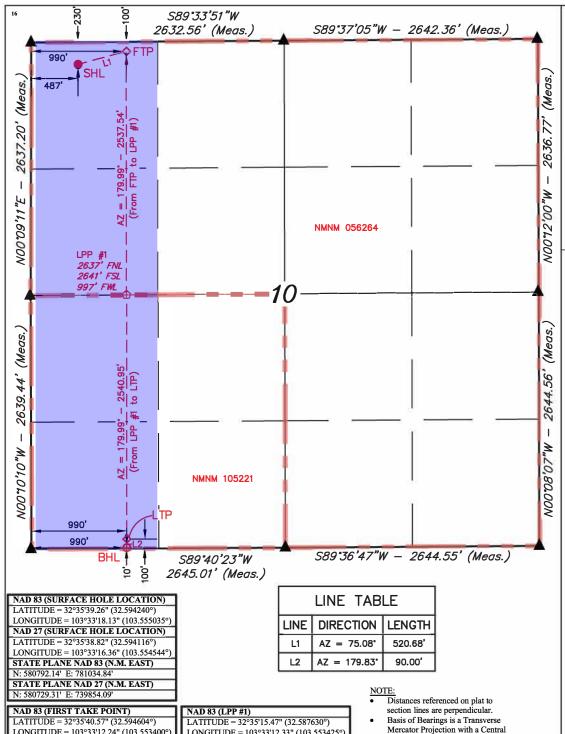
Surface Location

- 1						Q				
-	UL or lot no.	Section	Township	Range	Lot Idn	Feet from the	North/South line	Feet from the	East/West line	County
	D	10	20S	34E		230	NORTH	487	WEST	LEA

¹¹ Bottom Hole Location If Different From Surface

	UL or lot no. M	Section 10	Township 20S	Range 34E	Lot Idn	Feet from the 10	North/South line SOUTH	Feet from the 990	East/West line WEST	County LEA
ı	12 Dedicated Acre	es 13	Joint or Infill	14 Conso	olidation Code	15 Order No.				

No allowable will be assigned to this completion until all interests have been consolidated or a non-standard unit has been approved by the division.



NAD 83 (FIRST TAKE POINT) LATITUDE = 32°35'40.57" (32.594604°) LONGITUDE = 103°33'12.24" (103.553400° NAD 27 (FIRST TAKE POINT)
LATITUDE = 32°35'40.13" (32.594480°) NAD 27 (LPP #1)

LONGITUDE = 103°33'10.47" (103.5529 STATE PLANE NAD 83 (N.M. EAST)

STATE PLANE NAD 27 (N.M. EAST)

NAD 83 (LAST TAKE POINT) LATITUDE = 32°34'50.33" (32.580648°) LATITUDE = 32°34'90.35" (22.580648°) LONGITUDE = 103°33'12.42" (103.553449°) NAD 27 (LAST TAKE POINT) LATITUDE = 32°34'49.89" (32.580524°) LONGITUDE = 103°33'10.65" (103.552959°) STATE PLANE NAD 83 (N.M. EAST) N: 575850.72' E: 781559.50' NAD 83 (LPP #1) LATITUDE = 32°35'15.47" (32.587630°) LONGITUDE = 103°33'12.33" (103.553425°)

LATITUDE = 32°35'15.03" (32.587507°) LONGITUDE = 103°33'10.56" (103.5529 STATE PLANE NAD 83 (N.M. EAST) 578391 22' F: 781548 40 STATE PLANE NAD 27 (N.M. EAST) N: 578328.46' E: 740367.57

NAD 83 (BOTTOM HOLE LOCATION)

LATITUDE = 32°34'49.44' (32.360400')

NAD 27 (BOTTOM HOLE LOCATION)

LATITUDE = 32°34'49.00" (32.580277°)

LONGITUDE = 103°33'10.65" (103.552959°)

STATE PLANE NAD 83 (N.M. EAST) N: 5/5/60./12 E. /61395.30

STATE PLANE NAD 27 (N.M. EAST)

N: 575788.04 E: 740378.60 N: 575788.06 E: 740379.24 N: 575698.06 N: 575698.06 N: 575698.06 N: 575698.06 N: 575698.06 N: 575698.00 N: 575698.

000 DRAWN BY: L.M.W. 03-02-23

Mercator Projection with a Central Meridian of W103°53'00" (NAD 83)

= SURFACE HOLE LOCATION.

= TAKE POINT.

= LEASE PENETRATION POINT.

O = BOTTOM HOLE LOCATION.

= SECTION CORNERS LOCATED.

= LEASE LINE. 000 SCALE

18 SURVEYOR

CERTIFICATION

I hereby certify that the well location shown on this plat was plotted from field notes of actual surveys made by me or under my supervision, and that the same is true and correct to the best of my belief.

March 02, 2023

Date of Survey Signature and Seal of Professional Surveyor:



Certificate Number:

<u>District I</u> 1625 N. French Dr., Hobbs, NM 88240 Phone: (575) 393-6161 Fax: (575) 393-0720

District II 811 S. First St., Artesia, NM 88210 Phone: (575) 748-1283 Fax: (575) 748-9720 District III 1000 Rio Brazos Road, Aztec, NM 87410

one: (505) 334-6178 Fax: (505) 334-6170 District IV 1220 S. St. Francis Dr., Santa Fe, NM 87505 Phone: (505) 476-3460 Fax: (505) 476-3462

State of New Mexico Energy, Minerals & Natural Resources Department OIL CONSERVATION DIVISION 1220 South St. Francis Dr. Santa Fe, NM 87505

Form C-102 Revised August 1, 2011 Submit one copy to appropriate District Office

☐ AMENDED REPORT

17 OPERATOR

CERTIFICATION

I hereby certify that the information containe herein is true and complete to the best of my knowledge and belief, and that this

convicage and veney, and man income organization either owns a working interest or unleased mineral interest in the land including

unteased mineral interest in the land including the proposed bottom hole location or has a right to drill this well at this location pursuant to a contract with an owner of such a mineral or working interest, or to a voluntary pooling

agreement or a compulsory pooling order heretofore entered by the division.

Signature

Printed Name

E-mail Address

WELL LOCATION AND ACREAGE DEDICATION PLAT

¹ API Number 30-025-PENDING		² Pool Code 58960	VG			
4 Propertty Circle			operty Name GR 10 FED COM 131H			
⁷ OGRID №. 372165		8 OI	perator Name CES OPERATING, LLC	9 Elevation 3632.9'		

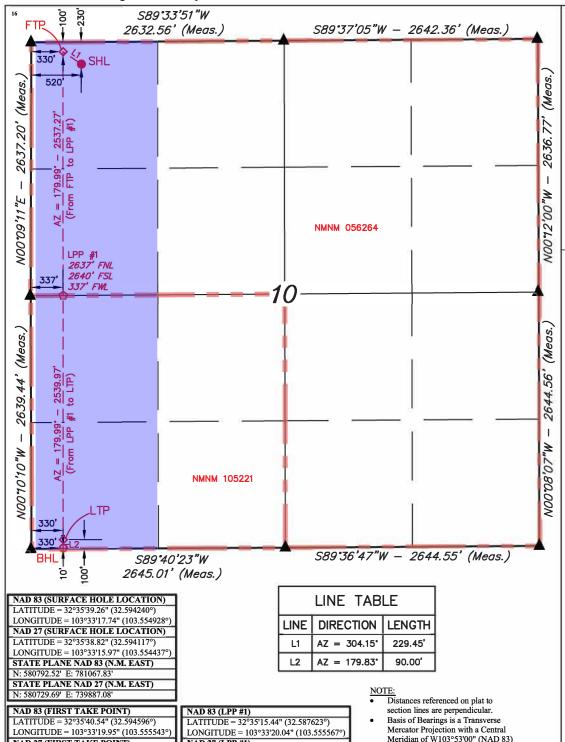
Surface Location

1	UL or lot no.	Section	Township	Range	Lot Idn	Feet from the	North/South line	Feet from the	East/West line	County
	D	10	20S	34Ē		230	NORTH	520	WEST	LEA

¹¹ Bottom Hole Location If Different From Surface

	UL or lot no. M	Secti 1(Township 20S	Range 34E	Lot Idn	Feet from the 10		North/South line SOUTH	Feet from the 330	East/West line WEST	County LEA
ĺ	12 Dedicated Acre 160	es	¹³ J ₀	int or Infill	14 Conso	olidation Code	15 Orde	r No.				

No allowable will be assigned to this completion until all interests have been consolidated or a non-standard unit has been approved by the division.



18 SURVEYOR

CERTIFICATION

I hereby certify that the well location shown on this plat was plotted from field notes of actual surveys made by me or under my supervision, and that the same is true and correct to the best of my belief.

March 02, 2023

Date of Survey Signature and Seal of Professional Surveyor:

BUCHE EW 03-02 -23 ONAL

Certificate Number:

000

NAD 83 (LPP #1) LATITUDE = 32°35'15.44" (32.587623°) LONGITUDE = 103°33'20.04" (103.555567°

NAD 27 (LPP #1)

LATITUDE = 32°35'15.00" (32.587500°) LONGITUDE = 103°33'18.27" (103.5550 STATE PLANE NAD 83 (N.M. EAST)

STATE PLANE NAD 27 (N.M. EAST)

N: 578320.92' E: 739707.71

NAD 83 (BOTTOM HOLE LOCATION)

LATITUDE = 13°33'20.13" (103.555591°)

NAD 27 (BOTTOM HOLE LOCATION)

LATITUDE = 103°33'48.98" (32.580272°)

LONGITUDE = 103°33'18.36" (103.555101°)

STATE PLANE NAD 83 (N.M. EAST)

N. 536754 131" E. 79000 20"

N: 575754 18' E: 780900

SCALE

Mercator Projection with a Central Meridian of W103°53'00" (NAD 83)

= SURFACE HOLE LOCATION.

= LEASE PENETRATION POINT.

= SECTION CORNERS LOCATED.

O = BOTTOM HOLE LOCATION.

= TAKE POINT.

N: 5/5844.10 E: /80899.04 STATE PLANE NAD 27 (N.M. EAST)
N: 575781.40 E: 739718.75 Released to imaging. 5/31/2025 N: 575691.51 E: 739719.39 N: 575691.51 E: 739719.30 N: 575691.51 E: 739719.30 N: 575691.51 E: 739719.30 N: 575691.51 N: 575691

LATITUDE = 32°34°30.31" (32.380643°)

NAD 27 (LAST TAKE POINT)

LATITUDE = 32°34'49.87" (32.580520°)

LONGITUDE = 103°33'18.36" (103.555511°)

STATE PLANE NAD 83 (N.M. EAST)

N: 575844.16' E: 780899.64'

NAD 27 (FIRST TAKE POINT)
LATITUDE = 32°35'40.10" (32.594472°)

LONGITUDE = 103°33'18.19" (103.5550 STATE PLANE NAD 83 (N.M. EAST)

STATE PLANE NAD 27 (N.M. EAST)

NAD 83 (LAST TAKE POINT) LATITUDE = 32°34'50.31" (32.580643°)

DRAWN BY: L.M.W. 03-02-23

= LEASE LINE.

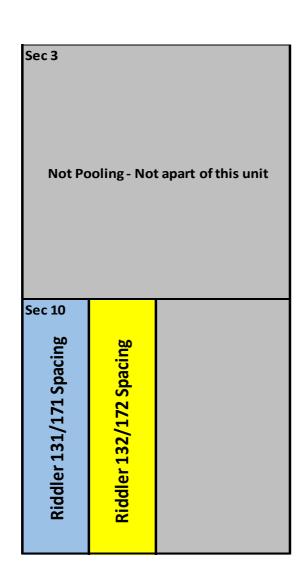
000

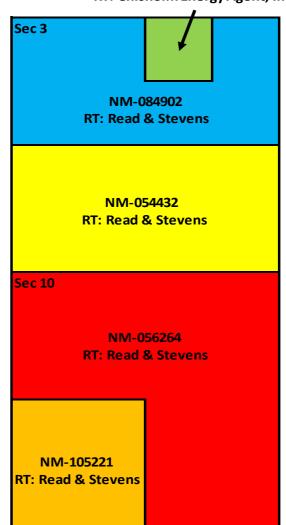
69: CF9 'H<9'C=@7 CBG9FJ5 H=CB'8 =J=G=CB' GUbHJ: YžBYk'A YI JWc 91\]V]hBc"5!& Gi Va]HHYX'Vm FYUX/ 'GHYj Ybgž=bW' <YUI']b['8 UHY.'>i bY'%28\$&' 7 UgY'Bc"&') &,

Land Exhibit: Ridder Federal Com 131H, 132H, 171H, 172H

Section 10: W2, T20S-R34E, Lea Co., NM







Pooled List:		D	ocuments S	ent	
Owner	Pooling?	Proposal	JOA	Com Agmt	Notes
Permian Resources Operating, LLC	N/A	N/A	N/A	N/A	
Read & Stevens, Inc.	N/A	N/A	N/A	N/A	
,	Υ	N	N	Y	
Citation 1987-II Investment LP	Υ	Υ	Υ	Υ	
Stevens Oil and Gas, LLC	Υ	Υ	Υ	Υ	To sign sign JOA
Abby Corporation	Υ	Υ	Υ	Υ	
MRC Permian Co.	Υ	Υ	Υ	Y	
Advance Energy Partners Hat Mesa LLC	Υ	Υ	Υ	Υ	
CBR Oil Properties, LLC	Υ	Υ	Υ	Υ	
First Century Oil	N	N	N	N	
Sandstone Properties	Υ	Υ	Υ	Υ	
Bernhardt Oil Corp	Υ	Υ	Υ	Υ	
Cross-N-Oil Co	Υ	Υ	Υ	Y	
FISCO, Inc.	Υ	Υ	Υ	Y	To sign sign JOA
Westway Petro Four	Υ	Υ	Υ	Υ	
Seegers Drilling Company	Υ	Υ	Υ	Υ	
NL Stevens III	Υ	Υ	Υ	Υ	To sign sign JOA
B&N Energy, LLC	Υ	Υ	Υ	Υ	
PBEX, LLC	Υ	Υ	Υ	Υ	
Jane S. Grimshaw	Υ	Υ	Υ	Υ	
Judy S. Ferreri	Υ	Υ	Υ	Υ	
Paul L. Sisk and Helen I. Sisk Charitable Trust	Υ	Υ	Υ	Υ	
Union Hill Oil & Gas Co., Inc.	Υ	Υ	Υ	Υ	
SNS Oil and Gas	Υ	Υ	Υ	Υ	
Thomas & Carolyn Beall	Υ	Υ	Υ	Υ	
Diamond Star Production Co. LLC	Υ	Υ	Υ	Υ	
Lincoln Oil and Gas	Υ	Υ	Υ	Υ	
Sharron Stone Trollinger Trust	Υ	Υ	Υ	Υ	
Tierra Encantada, LLC	Υ	Υ	Υ	Υ	
Sealy Hutch Cavin	Υ	Υ	Υ	Υ	
Turner Royalties	Υ	Υ	Υ	Υ	
Loveless land Holdings LLC	Υ	Υ	Υ	Υ	
Highland (Texas) Energy Co	Υ	Υ	Υ	Υ	
Hillier LLC	Υ	Υ	Υ	Υ	
Wood Family Non-Exempt Trust	Υ	Υ	Υ	Υ	
Carolyn J Chester Trust dated 8/11/1995	Υ	Y	Υ	Υ	
HM Investments Ltd	Υ	Υ	Υ	Y	
Marjorie C Echols	Υ	Y	Y	Υ	
Laura K Read, LLC	Υ	Υ	Y	Y	
Pat Pruitt	Υ	Υ	Y	Y	
Jamie Dennis	Υ	Y	Y	Υ	
David K Henderson	Υ	Y	Y	Y	
Scott Miller	Υ	Y	Υ	Υ	
Andrea Miller Bunnett	Υ	Υ	Υ	Υ	
Richardson Oil Company	Υ	Y	Υ	Υ	
David M. Stevens	Υ	Υ	Υ	Υ	

KEY: Parties highlighted in yellow are to be pooled.

Land Exhibit: Ridder Federal Com 131H, 132H, 171H, 172H

Section 10: W2, T20S-R34E, Lea Co., NM

Leasehold Ownership - Bone Spring								
Owner	Section 10: NW	Section 10: SW						
Read & Stevens, Inc.	23.845898000%	100.000000%						
Jeanne Lea Miller	0.166668000%	0.000000%						
Citation 1987-II Investment LP	15.000000000%	0.000000%						
Stevens Oil and Gas, LLC	5.000000000%	0.000000%						
Abby Corporation	6.250000000%	0.00000%						
MRC Permian Co.	6.000000000%	0.00000%						
Advance Energy Partners Hat Mesa LLC	5.000000000%	0.00000%						
CBR Oil Properties, LLC	4.000000000%	0.00000%						
First Century Oil	3.500000000%	0.00000%						
Sandstone Properties	3.500000000%	0.000000%						
Bernhardt Oil Corp	3.000000000%	0.000000%						
Cross-N-Oil Co	2.500000000%	0.00000%						
FISCO, Inc.	2.000000000%	0.00000%						
Westway Petro Four	2.700000000%	0.000000%						
Seegers Drilling Company	2.000000000%	0.000000%						
NL Stevens III	1.00000000%	0.000000%						
B&N Energy, LLC	0.500000000%	0.000000%						
PBEX, LLC	0.250000000%	0.000000%						
Jane S. Grimshaw	0.125000000%	0.000000%						
Judy S. Ferreri	0.125000000%	0.000000%						
Paul L. Sisk and Helen I. Sisk Charitable Trust	1.00000000%	0.000000% 0.000000%						
Union Hill Oil & Gas Co., Inc.	1.00000000%							
SNS Oil and Gas	1.110700000%	0.000000%						
Thomas & Carolyn Beall	1.045900000%	0.000000%						
Diamond Star Production Co. LLC	1.011900000%	0.000000%						
Lincoln Oil and Gas	0.495200000%	0.000000%						
Sharron Stone Trollinger Trust	1.00000000%	0.000000%						
Tierra Encantada, LLC	1.00000000%	0.000000%						
		0.000000%						
Sealy Hutch Cavin	0.500000000%							
Turner Royalties	0.500000000%	0.000000%						
Loveless land Holdings LLC	0.500000000% 0.990400000%	0.000000%						
Highland (Texas) Energy Co		0.000000%						
Hillier LLC	0.80000000%	0.000000%						
Wood Family Non-Exempt Trust FBO James Ralph Wood, III	0.500000000%	0.000000%						
Carolyn J Chester, Trustee of the Carolyn J Chester Trust dated 8/11/1995	0.500000000%	0.000000%						
HM Investments Ltd	0.500000000%	0.000000%						
Marjorie C Echols	0.250000000%	0.00000%						
Laura K Read, LLC	0.125000000%	0.00000%						
Pat Pruitt	0.125000000%	0.00000%						
Jamie Dennis	0.125000000%	0.00000%						
David K Henderson	0.125000000%	0.00000%						
Scott Miller	0.166668000%	0.00000%						
Andrea Miller Bunnett	0.166668000%	0.00000%						
Richardson Oil Company	TBD - Title	0.000000%						
David M. Stevens	TBD - Title	0.00000%						

Unit Capitulation on Next Page

Land Exhibit: Ridder Federal Com 131H, 132H, 171H, 172H

Section 10: W2, T20S-R34E, Lea Co., NM

Unit Capitulation	
Owner	WI
Read & Stevens, Inc.	61.92%
Jeanne Lea Miller	0.08%
Citation 1987-II Investment LP	7.50%
Stevens Oil and Gas, LLC	2.50%
Abby Corporation	3.13%
MRC Permian Co.	3.00%
Advance Energy Partners Hat Mesa LLC	2.50%
CBR Oil Properties, LLC	2.00%
First Century Oil	1.75%
Sandstone Properties	1.75%
Bernhardt Oil Corp	1.50%
Cross-N-Oil Co	1.25%
FISCO, Inc.	1.00%
Westway Petro Four	1.35%
Seegers Drilling Company	1.00%
NL Stevens III	0.50%
B&N Energy, LLC	0.25%
PBEX, LLC	0.13%
Jane S. Grimshaw	0.06%
Judy S. Ferreri	0.06%
Paul L. Sisk and Helen I. Sisk Charitable Trust	0.50%
Union Hill Oil & Gas Co., Inc.	0.50%
SNS Oil and Gas	0.56%
Thomas & Carolyn Beall	0.52%
Diamond Star Production Co. LLC	0.51%
Lincoln Oil and Gas	0.25%
Sharron Stone Trollinger Trust	0.50%
Tierra Encantada, LLC	0.50%
Sealy Hutch Cavin	0.25%
Turner Royalties	0.25%
Loveless land Holdings LLC	0.25%
Highland (Texas) Energy Co	0.50%
Hillier LLC	0.40%
Wood Family Non-Exempt Trust FBO James Ralph Wood, III	0.25%
Carolyn J Chester, Trustee of the Carolyn J Chester Trust dated 8/11/1995	0.25%
HM Investments Ltd	0.25%
Marjorie C Echols	0.13%
Laura K Read, LLC	0.06%
Pat Pruitt	0.06%
Jamie Dennis	0.06%
David K Henderson	0.06%
Scott Miller	0.08%
Andrea Miller Bunnett	0.08%
Richardson Oil Company	TBD - Title
David M. Stevens	TBD - Title



300 N. MARIENFELD STREET, SUITE 1000 MIDLAND, TX 79701

OFFICE 432.695.4222 **FAX** 432.695.4063

February 17, 2023 Via Certified Mail

Abby Corporation 145 Ocean Pines Terrace Jupiter, Florida 33477

RE: Riddler 3-10 Federal Com & Riddler 10 Federal Com – Well Proposals

Sections 3 & 10, T20S-R34E Lea County, New Mexico

To Whom It May Concern:

Permian Resources Operating, LLC, as operator for Read & Stevens, Inc. ("Permian"), hereby proposes the drilling and completion of the following seventeen (17) wells, the Riddler 3-10 and Riddler 10 Federal Com wells at approximate locations within Township 20 South, Range 34 East:

1. Riddler 3-10 Federal Com 111H – Northwest Pad

SHL: 280' FNL & 1,560' FWL (or at a legal location within Lot 3) of Section 3

BHL: 10' FSL & 330' FWL of Section 10 FTP: 100' FNL &330' FWL of Section 3 LTP: 100' FSL & 330' FWL of Section 10

TVD: Approximately 9,625' TMD: Approximately 19,910'

Proration Unit: Lot 4, SWNW, W2SW of Section 3 and W2W2 of 10 of T20S-R34E

Targeted Interval: 1st Bone Spring Total Cost: See attached AFE

2. Riddler 3-10 Federal Com 112H - Northwest Pad

SHL: 280' FNL & 1,650' FWL (or at a legal location within Lot 3) of Section 3

BHL: 10' FSL & 1,650' FWL of Section 10 FTP: 100' FNL & 1,650' FWL of Section 3 LTP: 100' FSL & 1,650' FWL of Section 10

TVD: Approximately 9,625' TMD: Approximately 19,910'

Proration Unit: Lot 3, SENW, E2SW of Section 3 and E2W2 of 10 of T20S-R34E

Targeted Interval: 1st Bone Spring Total Cost: See attached AFE

3. Riddler 3-10 Federal Com 113H - Northeast Pad

SHL: 250' FNL & 1,030' FEL (or at a legal location within Lot 1) of Section 3

BHL: 10' FSL & 2,310' FEL of Section 10 FTP: 100' FNL & 2,310' FEL of Section 3 LTP: 100' FSL & 2,310' FEL of Section 10

TVD: Approximately 9,645' TMD: Approximately 19,930'

Proration Unit: Lot 2, SWNE, W2SE of Section 3 and W2E2 of 10 of T20S-R34E

Targeted Interval: 1st Bone Spring Total Cost: See attached AFE

BEFORE THE OIL CONSERVATION DIVISION
Santa Fe, New Mexico
Exhibit No. A-3
Submitted by: Read & Stevens, Inc.
Hearing Date: June 1, 2023
Case No. 23528

4. Riddler 3-10 Federal Com 114H - Northeast Pad

SHL: 250' FNL & 997' FEL (or at a legal location within Lot 1) of Section 3

BHL: 10' FSL & 990' FEL of Section 10 FTP: 100' FNL & 990' FEL of Section 3 LTP: 100' FSL & 990' FEL of Section 10

TVD: Approximately 9,645' TMD: Approximately 19,930'

Proration Unit: Lot 1, SENE, E2SE of Section 3 and E2E2 of 10 of T20S-R34E

Targeted Interval: 1st Bone Spring Total Cost: See attached AFE

5. Riddler 3-10 Federal Com 121H - Northwest Pad

SHL: 280' FNL & 1,626' FWL (or at a legal location within Lot 3) of Section 3

BHL: 10' FSL & 330' FWL of Section 10 FTP: 100' FNL &330' FWL of Section 3 LTP: 100' FSL & 330' FWL of Section 10

TVD: Approximately 10,350' TMD: Approximately 20,635'

Proration Unit: Lot 4, SWNW, W2SW of Section 3 and W2W2 of 10 of T20S-R34E

Targeted Interval: 2nd Bone Spring Total Cost: See attached AFE

6. Ridder 3-10 Federal Com 122H - Northwest Pad

SHL: 280' FNL & 1,659' FWL (or at a legal location within Lot 3) of Section 3

BHL: 10' FSL & 990' FWL of Section 10 FTP: 100' FNL & 990' FWL of Section 3 LTP: 100' FSL & 990' FWL of Section 10

TVD: Approximately 10,000' TMD: Approximately 20,285'

Proration Unit: Lot 4, SWNW, W2SW of Section 3 and W2W2 of 10 of T20S-R34E

Targeted Interval: 2nd Bone Spring Total Cost: See attached AFE

7. Ridder 3-10 Federal Com 123H - Northwest Pad

SHL: 280' FNL & 1,692' FWL (or at a legal location within Lot 3) of Section 3

BHL: 10' FSL & 1,650' FWL of Section 10 FTP: 100' FNL & 1,650' FWL of Section 3 LTP: 100' FSL & 1,650' FWL of Section 10

TVD: Approximately 10,360' TMD: Approximately 20,655'

Proration Unit: Lot 3, SENW, E2SW of Section 3 and E2W2 of 10 of T20S-R34E

Targeted Interval: 2nd Bone Spring Total Cost: See attached AFE

8. Ridder 3-10 Federal Com 124H - Northwest Pad

SHL: 280' FNL & 1,725' FWL (or at a legal location within Lot 3) of Section 3

BHL: 10' FSL & 2,310' FWL of Section 10 FTP: 100' FNL & 2,310' FWL of Section 3 LTP: 100' FSL & 2,310' FWL of Section 10

TVD: Approximately 10,015' TMD: Approximately 20,300'

Proration Unit: Lot 3, SENW, E2SW of Section 3 and E2W2 of 10 of T20S-R34E

Targeted Interval: 2nd Bone Spring Total Cost: See attached AFE

9. Ridder 3-10 Federal Com 125H - Northeast Pad

SHL: 250' FNL & 964' FEL (or at a legal location within Lot 1) of Section 3

BHL: 10' FSL & 2,310' FEL of Section 10 FTP: 100' FNL & 2,310' FEL of Section 3 LTP: 100' FSL & 2,310' FEL of Section 10

TVD: Approximately 10,370' TMD: Approximately 20,655'

Proration Unit: Lot 2, SWNE, W2SE of Section 3 and W2E2 of 10 of T20S-R34E

Targeted Interval: 2nd Bone Spring Total Cost: See attached AFE

10. Ridder 3-10 Federal Com 126H - Northeast Pad

SHL: 250' FNL & 931' FEL (or at a legal location within Lot 1) of Section 3

BHL: 10' FSL & 1,650' FEL of Section 10 FTP: 100' FNL & 1,650' FEL of Section 3 LTP: 100' FSL & 1,650' FEL of Section 10

TVD: Approximately 10,045' TMD: Approximately 20,330'

Proration Unit: Lot 2, SWNE, W2SE of Section 3 and W2E2 of 10 of T20S-R34E

Targeted Interval: 2nd Bone Spring Total Cost: See attached AFE

11. Ridder 3-10 Federal Com 127H - Northeast Pad

SHL: 250' FNL & 898' FEL (or at a legal location within Lot 1) of Section 3

BHL: 10' FSL & 990' FEL of Section 10 FTP: 100' FNL & 990' FEL of Section 3 LTP: 100' FSL & 990' FEL of Section 10

TVD: Approximately 10,390' TMD: Approximately 20,675'

Proration Unit: Lot 1, SENE, E2SE of Section 3 and E2E2 of 10 of T20S-R34E

Targeted Interval: 2nd Bone Spring Total Cost: See attached AFE

12. Ridder 3-10 Federal Com 128H - Northeast Pad

SHL: 250' FNL & 865' FEL (or at a legal location within Lot 1) of Section 3

BHL: 10' FSL & 330' FEL of Section 10 FTP: 100' FNL & 330' FEL of Section 3 LTP: 100' FSL & 330' FEL of Section 10

TVD: Approximately 10,045' TMD: Approximately 20,330'

Proration Unit: Lot 1, SENE, E2SE of Section 3 and E2E2 of 10 of T20S-R34E

Targeted Interval: 2nd Bone Spring Total Cost: See attached AFE

13. Ridder 10 Federal Com 171H - South Pad

SHL: 185' FNL & 540' FWL (or at a legal location within unit letter D) of Section 10

BHL: 10' FSL & 990' FWL of Section 10 FTP: 100' FNL & 990' FWL of Section 10 LTP: 100' FSL & 990' FWL of Section 10

TVD: Approximately 10,505' TMD: Approximately 15,790'

Proration Unit: W2W2 of Section 10 of T20S-R34E Targeted Interval: 3rd Bone Spring Carb (Harkey)

Total Cost: See attached AFE

14. Ridder 10 Federal Com 172H - South Pad

SHL: 185' FNL & 672' FWL (or at a legal location within unit letter D) of Section 10

BHL: 10' FSL & 2,310' FWL of Section 10 FTP: 100' FNL & 2,310' FWL of Section 10 LTP: 100' FSL & 2,310' FWL of Section 10

TVD: Approximately 10,505' TMD: Approximately 15,790'

Proration Unit: E2W2 of Section 10 of T20S-R34E Targeted Interval: 3rd Bone Spring Carb (Harkey)

Total Cost: See attached AFE

15. Ridder 10 Federal Com 131H - South Pad

SHL: 185' FNL & 573' FWL (or at a legal location within unit letter D) of Section 10

BHL: 10' FSL & 330' FWL of Section 10 FTP: 100' FNL & 330' FWL of Section 10 LTP: 100' FSL & 330' FWL of Section 10

TVD: Approximately 10,910' TMD: Approximately 16,195'

Proration Unit: W2W2 of Section 10 of T20S-R34E

Targeted Interval: 3rd Bone Spring Total Cost: See attached AFE

16. Ridder 10 Federal Com 132H - South Pad

SHL: 185' FNL & 639' FWL (or at a legal location within unit letter D) of Section 10

BHL: 10' FSL & 1,650' FWL of Section 10 FTP: 100' FNL & 1,650' FWL of Section 10 LTP: 100' FSL & 1,650' FWL of Section 10

TVD: Approximately 10,910' TMD: Approximately 16,195'

Proration Unit: E2W2 of Section 10 of T20S-R34E

Targeted Interval: 3rd Bone Spring Total Cost: See attached AFE

17. Ridder 10 Federal Com 201H - South Pad

SHL: 185' FNL & 606' FWL (or at a legal location within unit letter D) of Section 10

BHL: 10' FSL & 990' FWL of Section 10 FTP: 100' FNL & 990' FWL of Section 10 LTP: 100' FSL & 990' FWL of Section 10

TVD: Approximately 10,980' TMD: Approximately 16,265'

Proration Unit: W2W2 of Section 10 of T20S-R34E

Targeted Interval: Wolfcamp XY Total Cost: See attached AFE

[Continued on Next Page]

The locations, TVDs, and targets are approximate and subject to change dependent on surface or subsurface issues encountered. These locations do fall within an approved potash drill island, so any surface changes remain subject to BLM approval. Permian is proposing to drill these wells under the modified terms of the 1989 AAPL Operating Agreement and a form of said Operating Agreement is enclosed. The Operating Agreement has the following general provisions:

- -100%/300%/300% non-consent provisions
- \$8,000/\$800 drilling and producing rates
- Permian Resources Operating, LLC named as Operator

Note that communitization agreements for each spacing unit shall be sent in a separate mailing.

Please indicate your election to participate in the drilling and completion of the proposed wells in the space provided below. Please sign and return one copy of this letter, a signed copy of the proposed AFE, and your geologic well requirements.

In the interest of time, should we not reach an agreement within thirty (30) days of the date of your receipt of this letter, Permian will apply to the New Mexico Oil Conservation Division for compulsory pooling of your interest into a spacing unit for the proposed well. If you do not wish to participate, Permian would be interested in acquiring your interest in the subject lands which is subject to further mutually agreeable negotiation.

Thank you for your time and consideration, if you have any questions at all, please don't hesitate to contact me at 432.400.1037 or by email at travis.macha@permianres.com

Respectfully,

Travis Macha

Senior Landman

Enclosures

[Elections on page to follow]

Riddler Federal Com Elections:

Well Elections:							
(Please indicate your responses in the spaces below)							
Well(s) Elect to Participate Elect to NOT Participate							
Riddler 3-10 Federal Com 111H							
Riddler 3-10 Federal Com 112H							
Riddler 3-10 Federal Com 113H							
Riddler 3-10 Federal Com 114H							
Riddler 3-10 Federal Com 121H							
Riddler 3-10 Federal Com 122H							
Riddler 3-10 Federal Com 123H							
Riddler 3-10 Federal Com 124H							
Riddler 3-10 Federal Com 125H							
Riddler 3-10 Federal Com 126H							
Riddler 3-10 Federal Com 127H							
Riddler 3-10 Federal Com 128H							
Riddler 10 Federal Com 171H							
Riddler 10 Federal Com 172H							
Riddler 10 Federal Com 131H							
Riddler 10 Federal Com 132H							
Riddler 10 Federal Com 201H							

Company Name (If Applicable):	
Ву:	
Printed Name:	
Date:	

Permian Resources Operating, LLC 300 N. Marienfeld St., Ste. 1000 Midland, TX 79701 Phone (432) 695-4222 • Fax (432) 695-4063

DATE:		CO313 AND AUTHO	DRIZATION FOR EXPEN		1
DATE: WELL NAME:	2.17.2023 Riddler 10 Federal Com 13	31H		AFE NO.: FIELD:	1 Teas; Bone Spring
LOCATION:	Section 10, T20S-R34E			MD/TVD:	16,195' / 10,910'
COUNTY/STATE:	Lea County, New Mexico	_		LATERAL LENGTH:	5,000'
Permian WI:				DRILLING DAYS:	12.0
GEOLOGIC TARGET:	TBSG			COMPLETION DAYS:	11
REMARKS:	Drill a horizontal TBSG we AL install cost	ell and complete witl	h 23 stages. AFE include	es drilling, completions,	flowback and Initial
INTANGIBLE (COSTS	DRILLING COSTS	COMPLETION COSTS	PRODUCTION COSTS	TOTAL COSTS
1 Land / Legal / Regulatory	\$	41,375	0	37,500	\$ 78,875
2 Location, Surveys & Damas	ges	201,795	12,656	2,500	216,951
4 Freight / Transportation 5 Rental - Surface Equipment		33,362 87,089	30,666 150,896	25,000 105,000	89,028 342,985
6 Rental - Downhole Equipmen		143,896	41,893	105,000	185,789
7 Rental - Living Quarters		33,681	38,162	-	71,843
10 Directional Drilling, Surve	eys	300,888 528,038	-	-	300,888 528,038
11 Drilling 12 Drill Bits	_	70,172		<u> </u>	70,172
13 Fuel & Power	_	132,346	507,893	-	640,239
14 Cementing & Float Equip		170,425	-	15,000	170,425 15,000
15 Completion Unit, Swab, C 16 Perforating, Wireline, Slic			- 275,385	15,000	275,385
17 High Pressure Pump Truc	_	-	86,351	-	86,351
18 Completion Unit, Swab, C	CTU	- 72 (07	102,609	-	102,609
20 Mud Circulation System 21 Mud Logging	_	73,697 12,279	-	<u> </u>	73,697 12,279
22 Logging / Formation Evalu	ation	5,092	5,841	-	10,934
23 Mud & Chemicals	_	253,459	306,941	10,000	570,400
24 Water 25 Stimulation	_	30,442	463,457 570,217	180,000	673,899 570,217
26 Stimulation Flowback & I	Disp	-	85,183	130,000	215,183
28 Mud/Wastewater Dispos		135,266	42,835	-	178,101
30 Rig Supervision / Enginee 32 Drlg & Completion Overh	_	84,896 7,301	93,458	21,667	200,021 7,301
35 Labor	<u> </u>	107,424	48,676	101,667	257,768
54 Proppant	_	-	879,265	-	879,265
95 Insurance	_	10,269	- 17,106	3,833	10,269 20,939
97 Contingency 99 Plugging & Abandonment	<u> </u>		-	-	- 20,939
	TOTAL INTANGIBLES >	2,463,192	3,759,493	632,167	6,854,851
TANGIBLE C	OSTS	DRILLING COSTS	COMPLETION COSTS	PRODUCTION COSTS	TOTAL COSTS
60 Surface Casing	\$	85,623	0		\$ 85,623
61 Intermediate Casing 62 Drilling Liner	_	241,165	-	-	241,165
63 Production Casing	_	481,260			481,260
64 Production Liner	_	-	-	-	-
65 Tubing	_	-	-	140,000	140,000
66 Wellhead 67 Packers, Liner Hangers	_	45,405 10,319		40,000 20,000	85,405 30,319
68 Tanks	_	-	-	45,833	45,833
69 Production Vessels		-	-	126,667	126,667
70 Flow Lines 71 Rod string	_			66,667	66,667
72 Artificial Lift Equipment	_	-	-	90,000	90,000
73 Compressor		-	-	5,833	5,833
74 Installation Costs 75 Surface Pumps	_	<u> </u>	-	61,667	61,667
76 Downhole Pumps	-			-	-
77 Measurement & Meter Ins		-	-	116,667	116,667
78 Gas Conditioning / Dehyd		-	-	20,000	20,000
79 Interconnecting Facility Pi 80 Gathering / Bulk Lines	- Prints		-	20,000	- 20,000
81 Valves, Dumps, Controlle		-	-	108,333	108,333
82 Tank / Facility Containme 83 Flare Stack	nt	-	-	43,333 16,667	43,333 16,667
84 Electrical / Grounding	_	 -		50,000	50,000
85 Communications / SCADA	A	-		36,667	36,667
86 Instrumentation / Safety	TOTAL TANGENTS.	-	-	833	833
	TOTAL TANGIBLES > TOTAL COSTS >	863,772 3,326,964	3,759,493	989,167 1,621,334	1,852,939 8,707,791
EPARED BY Permian Reso Drilling Engineer Completions Engineer Production Engineer	ources Operating, LLC: : PS : ML	0,020,001	0,00,130	2,022,002	9,01,72
mian Resources Operating	z. LLC APPROVAL:				
			TO.		
Co-CEC	WH	Co-Cl	EO	VP - Oper	ations
VP - Land & Legal		VP - Geoscieno	***		Cu.,
N OPERATING PARTNE	R APPROVAL:				
Company Name:	:		Working Interest (%):	T	ax ID:
Signed by	:		Date:		
			·		
Title	:		Approval:	Yes	No (mark one)

Permian Resources Operating, LLC 300 N. Marienfeld St., Ste. 1000 Midland, TX 79701 Phone (432) 695-4222 • Fax (432) 695-4063

DRILLING COSTS \$ 40,41 197,09 32,58 85,05 140,54 32,89 293,87 515,73 68,53 129,26 166,45	COMPLETION COSTS 1 0 3 12,361 5 29,951 9 147,380 3 40,917 6 37,273 7 - 5 - 7 2 496,059 4 - 268,969	AFE NO.: FIELD: MD/TVD: LATERAL LENGTH: DRILLING DAYS: COMPLETION DAYS: des drilling, completions, PRODUCTION COSTS 37,500 2,500 25,000 105,000	1 Teas; Bone Spring 15,790' / 10,505' 5,000' 12.0 11 flowback and Initial TOTAL COSTS \$ 77,911 211,954 87,537 337,440 181,460 70,169 293,877 515,735 68,537
DRILLING COSTS \$ 40,41 197,09 32,58 88,505 140,54 32,89 293,87 515,73 68,53 68,53 129,6 166,45 71,98	COMPLETION COSTS 1 0 3 12,361 5 29,951 9 147,380 3 40,917 6 37,273 7 - 5 - 7 2 496,059 4 - 268,969	MD/TVD: LATERAL LENGTH: DRILLING DAYS: COMPLETION DAYS: des drilling, completions, PRODUCTION COSTS 37,500 2,500 25,000 105,000	15,790' / 10,505' 5,000' 12.0 11 flowback and Initial TOTAL COSTS \$ 77,911 211,954 87,537 337,440 181,460 70,169 293,877 515,735
rizontal TBSG well and comple cost DRILLING COSTS 40,41 197,09 32,58 85,05 140,54 32,89 293,87 515,73 68,53 129,26 166,45 71,98 71,98 198,000 1	COMPLETION COSTS 1 0 3 12,361 5 29,951 9 147,380 3 40,917 6 37,273 7 - 5 - 7 2 496,059 4 - 268,969	LATERAL LENGTH: DRILLING DAYS: COMPLETION DAYS: des drilling, completions, PRODUCTION COSTS 37,500 2,500 25,000 105,000	5,000' 12.0 11 flowback and Initial TOTAL COSTS \$ 77,911 211,954 87,537 337,440 181,460 70,169 293,877 515,735
DRILLING COSTS \$ 40,41 197,09 32,58 85,055 140,54 32,89 293,87 515,73 68,53 129,26 166,45 71,98	COMPLETION COSTS 1 0 3 12,361 5 29,951 9 147,380 3 40,917 6 37,273 7 - 5 - 7 2 496,059 4 - 268,969	DRILLING DAYS: COMPLETION DAYS: des drilling, completions, PRODUCTION COSTS 37,500 2,500 25,000 105,000	12.0 11 flowback and Initial TOTAL COSTS \$ 77,911 211,954 87,537 337,440 181,460 70,169 293,877 515,735
DRILLING COSTS \$ 40,41 197,09 32,58 85,05 140,54 32,89 293,87 515,73 66,55 129,26 166,45 71,98	COMPLETION COSTS 1 0 3 12,361 5 29,951 9 147,380 3 40,917 6 37,273 7 - 5 - 7 2 496,059 4 - 268,969	PRODUCTION COSTS 37,500 2,500 25,000 105,000	11 flowback and Initial TOTAL COSTS \$ 77,911 211,954 87,537 337,440 181,460 70,169 293,877 515,735
DRILLING COSTS \$ 40,41 197,09 32,58 85,05 140,54 32,89 293,87 515,73 66,55 129,26 166,45 71,98	COMPLETION COSTS 1 0 3 12,361 5 29,951 9 147,380 3 40,917 6 37,273 7 - 5 - 7 2 496,059 4 - 268,969	PRODUCTION COSTS 37,500 2,500 25,000 105,000	TOTAL COSTS \$ 77,911 211,954 87,537 337,440 181,460 70,169 293,877 515,735
DRILLING COSTS \$ 40,41 197,09 32,58 85,05 140,54 32,89 293,87 515,73 66,55 129,26 166,45 71,98	COMPLETION COSTS 1 0 3 12,361 5 29,951 9 147,380 3 40,917 6 37,273 7 - 5 - 7 2 496,059 4 - 268,969	PRODUCTION COSTS 37,500 2,500 25,000 105,000	TOTAL COSTS \$ 77,911 211,954 87,537 337,440 181,460 70,169 293,877 515,735
DRILLING COSTS \$ 40,41 197,09 32,58 88,505 140,54 32,89 293,87 515,73 68,53 129,26 166,45 71,98	COSTS 1 0 3 12,361 5 29,951 9 147,380 3 40,917 6 37,273 7 - 5 - 7 2 496,059 4 - 268,969	COSTS 37,500 2,500 25,000 105,000	COSTS \$ 77,911 211,954 87,537 337,440 181,460 70,169 293,877 515,735
\$ 40,41 197,09 32,58 85,05 140,54 32,89 293,87 515,73 68,53 129,26 166,45	1 0 3 12,361 5 29,951 9 147,380 3 40,917 6 37,273 7 - 5 - 7 - 2 496,059 4 - 268,969	37,500 2,500 25,000 105,000	\$ 77,911 211,954 87,537 337,440 181,460 70,169 293,877 515,735
32,58 85,05 140,54 32,89 293,87 515,73 68,53 129,26 166,45	5 29,951 9 147,380 3 40,917 6 37,273 7 - 5 - 7 - 2 496,059 4 - 268,969	25,000 105,000 - - - - - -	87,537 337,440 181,460 70,169 293,877 515,735
85,05 140,54 32,89 293,87 515,73 68,53 129,26 166,45 71,98	9 147,380 3 40,917 6 37,273 7 - 5 - 7 - 2 496,059 4 - 268,969	105,000	337,440 181,460 70,169 293,877 515,735
140,54 32,89 293,87 515,73 68,53 129,66 166,45 71,98	3 40,917 6 37,273 7 - 5 - 7 - 2 496,059 4 - 268,969	- - - - - -	181,460 70,169 293,877 515,735
32,89 293,87 515,73 68,53 129,26 166,45 71,98	6 37,273 7 - 5 - 7 - 7 - 2 496,059 4 - 268,969	-	70,169 293,877 515,735
515,73 68,53 129,26 166,45 - - - - - 71,98	7	-	515,735
68,53 129,26 166,45 - - - - - 71,98	7 - 496,059 4 - 268,969		
129,26 166,45 - - - - - - 71,98	2 496,059 4 - - 268,969		68.537
166,45 	268,969		625,321
71,98			166,454
71,98		15,000	15,000
71,98		-	268,969
	84,340 100,219		84,340
			100,219 71,980
11,99			11,993
4,97		-	10,679
247,55		10,000	557,343
29,73		180,000	662,391
-	556,931 83,198	130,000	556,931 213,198
		-	173,951
82,91	91,281	21,667	195,865
	_	-	7,131
			254,130 858,779
	_		10,030
	16,708	3,833	20,541
-	0	-	-
NTANGIBLES > 2,405,79	99 3,671,896	632,167	6,709,863
DRILLING COSTS	COMPLETION COSTS	PRODUCTION COSTS	TOTAL COSTS
		-	\$ 83,628
235,54		-	235,546
-	0	-	-
	_		470,046
		140.000	140,000
44,34	_	40,000	84,347
10,07		20,000	30,079
-			45,833
			126,667 66,667
	0	90,000	90,000
-	0	5,833	5,833
-		-	-
			61,667
			116,667
		-	-
-	0	20,000	20,000
-	0	400.000	-
-			108,333 43,333
			16,667
		50,000	50,000
	0	36,667	36,667
-	0	833	833
			1,832,813
OTAL COSTS > 3,249,44	6 3,671,896	1,621,334	8,542,676
	82,918 7,131 104,921 - 10,036 NTANGIBLES > 2,405,79 DRILLING COSTS \$ 83,628 235,544 470,046	82,918	S2,918



Riddler 3-10 and 10 - Chronology of Communication

February 17, 2023 – Well proposals, JOAs sent out.

February 21, 2023 – Correspondence with SNS Oil & Gas

February 22, 2023 – Correspondence with Bean Family LP (PR later purchases)

February 23, 2023 – Correspondence with Sandstone Properties

February 23, 2023 – Correspondence with Prospector LLC

February 24, 2023 – Correspondence with Sisk Charitable Trust

February 27, 2023 – Correspondence with Prospector LLC

March 1, 2023 – Correspondence with Chevron

March 1, 2023 – Correspondence with Stauss/Keay Family (PR later purchases)

March 1 & 2, 2023 – Correspondence with Sisk Charitable Trust

March 6, 2023 – Correspondence with Chevron

March 7, 2023 – Correspondence with Loveless Land Holdings

March 8, 2023 – Correspondence with Seegers Drilling Co.

March 8, 2023 – Correspondence with High Divide LLC

March 9, 2023 – Correspondence with Sisk Charitable Trust

March 9, 2023 – Correspondence with Sharron Trollinger

March 9, 2023 – Correspondence with Jane Grimshaw

March 9, 2023 – Correspondence with PBEX

March 10, 2023 - Coms Sent

March 11, 2023 – Correspondence with Jane Grimshaw

March 13, 2023 – Correspondence with Bean Family LP (PR later purchases)

March 14, 2023 – Correspondence with Loveless Land Holdings

BEFORE THE OIL CONSERVATION DIVISION
Santa Fe, New Mexico
Exhibit No. A-4
Submitted by: Read & Stevens, Inc.
Hearing Date: June 1, 2023
Case No. 23528

March 14, 2023 – Correspondence with DBH Partnership (PR later purchases)

March 17, 2023 – Correspondence with Pat Pruitt

March 17, 2023 – Correspondence with David Stevens

March 17, 2023 – Correspondence with Chevron

March 17, 2023 – Correspondence with Sealy Cavin

March 17, 2023 – Correspondence with Sunburst & CBR

March 19, 2023 – Correspondence with Stevens Oil & Gas, Larry Stevens, and FISCO

March 20, 2023 – Correspondence with DBH Partnership (PR later purchases)

March 22, 2023 – Correspondence with Chisholm Energy (Owned by Earthstone Energy)

March 22, 2023 - Correspondence with David Stevens

March 23, 2023 – Correspondence with Sandstone Properties

March 25, 2023 – Correspondence with Sisk Charitable Trust

March 27, 2023 – Correspondence with Chisholm Energy (Owned by Earthstone Energy)

March 28, 2023 - Correspondence with Weimer

March 30, 2023 – Correspondence with Sandstone Properties

April 11, 2023 – Correspondence with Bean Family LP (PR later purchases)

April 11, 2023 – Contacted Holland & Hart for pooling

April 11, 2023 – Correspondence with High Divide LLC

April 12, 2023 – Correspondence with SNS Oil & Gas

April 16, 2023 - Correspondence with Turner Royalties

April 25, 2023 - Correspondence with Highland (Texas)

April 26, 2023 – Correspondence with Sandstone Properties

April 29, 2023 - Correspondence with Stevens Oil & Gas, Larry Stevens, and FISCO

February 22-April 30 – Various phone calls with multiple a number of non-op owners

300 N. Marienfeld St., Suite 1000, Midland, Texas 79701 P: (432) 695-4222 | F: (432) 695-4063 www.ColgateEnergy.com May 2 & 3, 2023 – Correspondence with Cross N Oil

May 9, 2023 – Correspondence with High Divide LLC

May 15, 2023 – Correspondence with Joseph Cox – Contractual interest

May 2023 – PR Closes on acquisition of NM Western, Bean Family LP, Keay/Strauss Family, DHB Partnership.

STATE OF NEW MEXICO ENERGY, MINERALS AND NATURAL RESOURCES DEPARTMENT OIL CONSERVATION DIVISION

APPLICATIONS OF READ & STEVENS, INC. FOR COMPULSORY POOLING, LEA COUNTY, NEW MEXICO.

CASE NOS. 23528-23529

SELF-AFFIRMED STATEMENT OF IRA BRADFORD

- My name is Ira Bradford. I work for Permian Resources Operating, LLC 1. ("Permian") as a Geologist.
- I have previously testified before the New Mexico Oil Conservation Division 2. ("Division") as an expert witness in petroleum geology matters. My credentials as a petroleum geologist have been accepted by the Division and made a matter of record.
- 3. I am familiar with the applications filed by Read & Stevens, Inc. ("Read & Stevens") in these cases, and I have conducted a geologic study of the lands in the subject area.
 - Read & Stevens has targeted the Bone Spring formation in these cases. 4.
- 5. Read & Stevens Exhibit B-1 is a regional locator map that identifies the Riddler project area, in proximity to the Capitan Reef within the Delaware Basin, for the Bone Spring horizontal spacing units that are the subject of these applications.
- Read & Stevens Exhibit B-2 is a cross section location map for the proposed 6. horizontal spacing units ("units") within the Bone Spring formation. The approximate locations of the proposed units are outlined in blue. Existing producing wells in the targeted intervals are represented by solid lines. This map identifies the cross-section running from A-A' with the cross-section well names and a black line in proximity to the proposed wells.

Released to Imaging: 5/31/2023 8:14:58 AM BEFORE THE OIL CONSERVATION DIVISION Santa Fe, New Mexico Exhibit No. B Submitted by: Read & Stevens, Inc. Hearing Date: June 1, 2023 Case No. 23528

Received by OCD: 5/30/2023 6:20:53 PM

- 8. **Read & Stevens Exhibit B-4** is a subsea structure map that I prepared for the Third Bone Spring Sand formation, with a contour interval of 50 feet. The structure map shows the Bone Spring gently dipping to the Southeast. The Bone Spring structure appears consistent across the wellbore paths. I do not observe any faulting, pinchouts, or other geologic impediments in the spacing units. This map also shows the relative location of the two proposed Third Bone Spring Sand wells as dashed red lines, as well as the offset producers as solid red lines.
- 9. **Read & Stevens Exhibit B-5** is a stratigraphic cross-section that I prepared displaying open-hole logs run over the Bone Spring from the representative wells denoted from A to A'. For each well in the cross-section, the exhibit shows the following logs: gamma ray, resistivity, and porosity. The interval is labeled and marked. The logs in the cross-section demonstrate that the interval is continuous across each spacing unit.
- 10. **Read & Stevens Exhibit B-6** is a gun-barrel diagram showing the proposed development of the Harkey sand and the Third Bone Spring Sand in the Riddler 3-10 Fed Com Unit with the individual pooled units outlined in blue.
- 11. In my opinion, standup orientation of the proposed wells is the appropriate orientation for horizontal well development in this area because it is near perpendicular to the maximum horizontal stress of the area.

- 12. Based on my geologic study, the Bone Spring formation underlying the subject area is suitable for development by horizontal wells and the acreage comprising the proposed spacing units will contribute more-or-less equally to the production from the wellbores. I have not identified any geologic impediments to drilling horizontal wells in the area of the spacing unit proposed.
- 13. In my opinion, horizontal drilling will be the most efficient method to develop this acreage, to prevent the drilling of unnecessary wells, and to result in the greatest ultimate recovery, and that approving Read & Stevens's application will be in the best interest of conservation, the prevention of waste, and protection of correlative rights.
- 14. **Read & Stevens Exhibits B-1 through B-6** were either prepared by me or compiled under my direction and supervision.
- 15. I affirm under penalty of perjury under the laws of the State of New Mexico that the foregoing statements are true and correct. I understand that this self-affirmed statement will be used as written testimony in these cases. This statement is made on the date next to my

signature below.

Ira Bradford

5/26/2023

Released to Imaging: 5/31/2023 8:14:58 AM

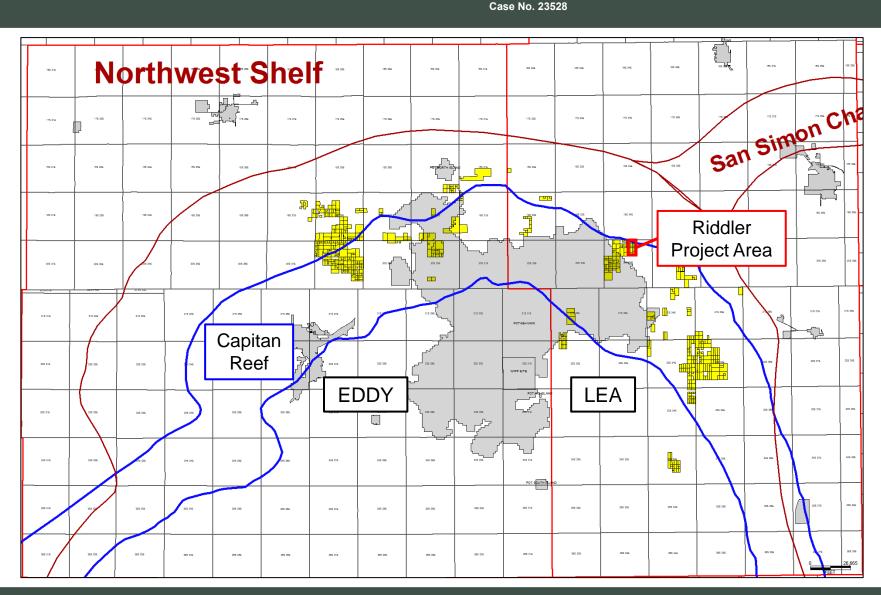
Date

BEFORE THE OIL CONSERVATION DIVISION Santa Fe, New Mexico Exhibit No. B-1 Submitted by: Read & Stevens, Inc. Hearing Date: June 1, 2023

Exhibit B-1



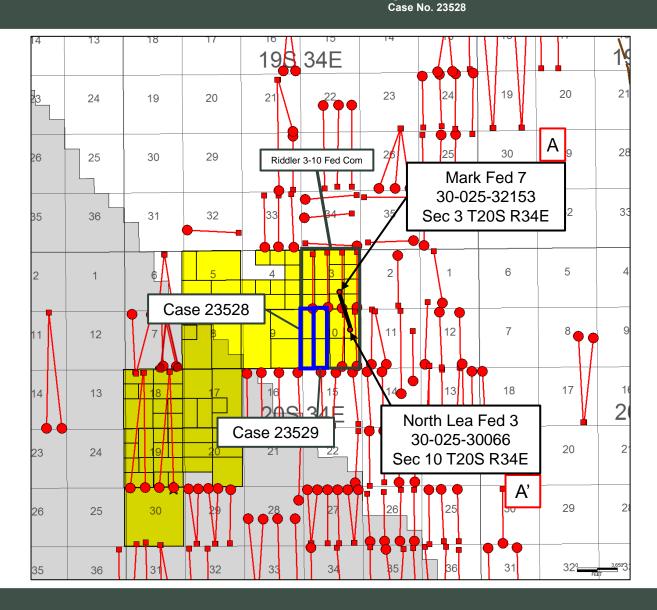
Regional Locator Map Riddler 10 Fed Com



BEFORE THE OIL CONSERVATION DIVISION Santa Fe, New Mexico Exhibit No. B-2 Submitted by: Read & Stevens, Inc.

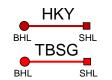
Exhibit No. B-2
mitted by: Read & Stevens, Inc.
Hearing Date: June 1, 2023

Cross-Section Locator Map Riddler 10 Fed Com





Page 34 of 45



Permian Resources



Riddler 3-10 Fed Com

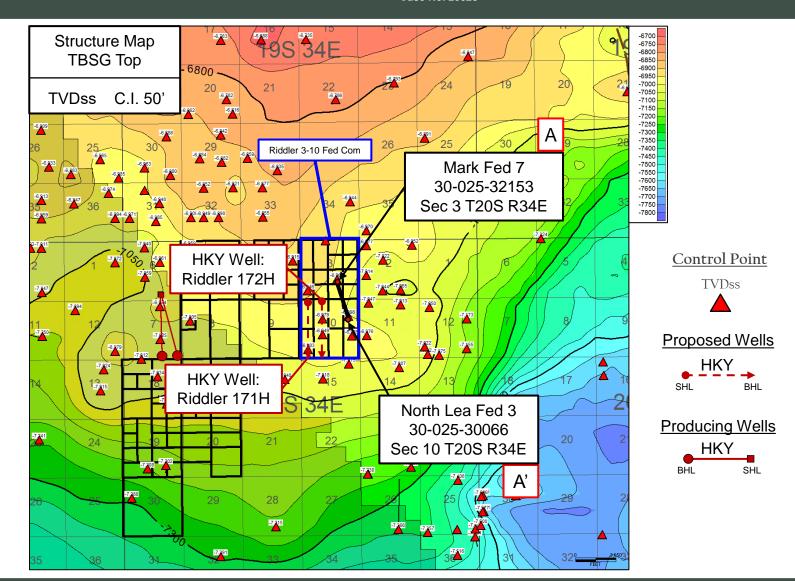
Harkey Sand – Structure Map

BEFORE THE OIL CONSERVATION DIVISION Santa Fe, New Mexico

Exhibit No. B-3 Submitted by: Read & Stevens, Inc. Hearing Date: June 1, 2023 Case No. 23528








Permian Resources Riddler 10 Fed Com

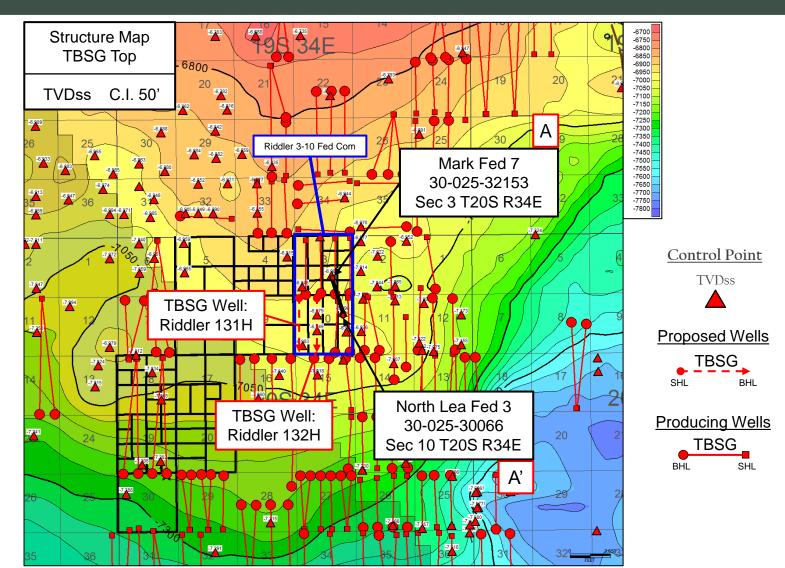
Third Bone Spring – Structure Map

BEFORE THE OIL CONSERVATION DIVISION Santa Fe, New Mexico Exhibit No. B-4

Submitted by: Read & Stevens, Inc. Hearing Date: June 1, 2023 Case No. 23528







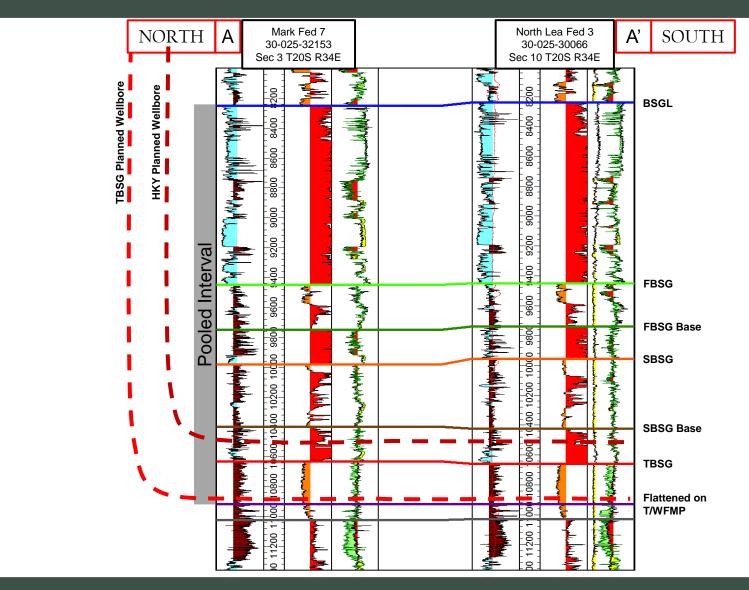
Permian Resources

BEFORE THE OIL CONSERVATION DIVISION Santa Fe, New Mexico Exhibit No. B-5

Submitted by: Read & Stevens, Inc.
Hearing Date: June 1, 2023
Case No. 23528



Stratigraphic Cross-Section A-A' Riddler 10 Fed Com

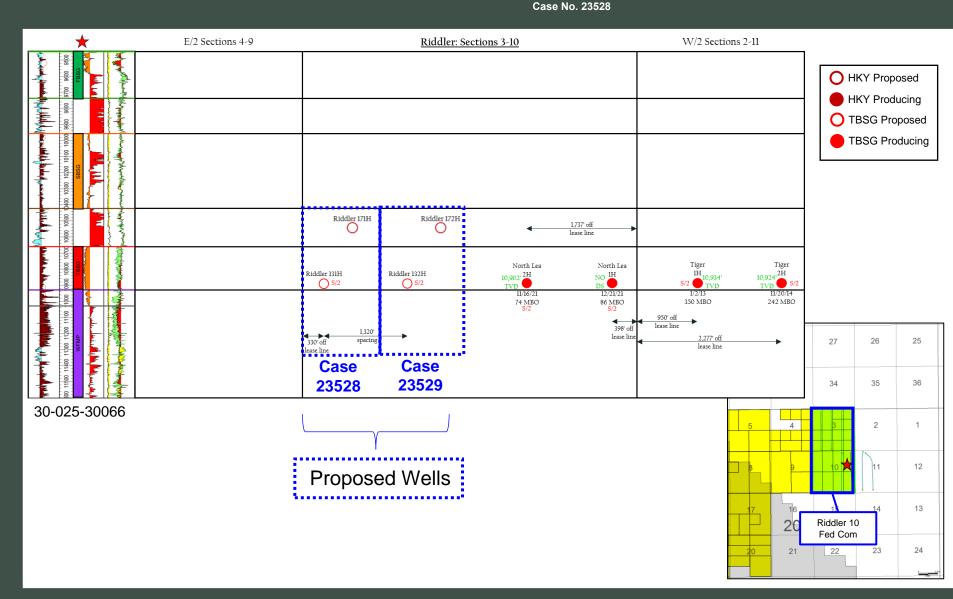


BEFORE THE OIL CONSERVATION DIVISION Santa Fe, New Mexico Exhibit No. B-6 Submitted by: Read & Stevens, Inc. Hearing Date: June 1, 2023

Exhibit B-6



Gun Barrel Development Plan Riddler 10 Fed Com



STATE OF NEW MEXICO ENERGY, MINERALS AND NATURAL RESOURCES DEPARTMENT OIL CONSERVATION DIVISION

APPLICATION OF READ & STEVENS, INC. FOR COMPULSORY POOLING, LEA COUNTY, NEW MEXICO.

CASE NO. 23528

SELF-AFFIRMED STATEMENT OF PAULA M. VANCE

1. I am attorney in fact and authorized representative of Read & Stevens, Inc.,

("Read & Stevens"), the Applicant herein. I have personal knowledge of the matter addressed

herein and am competent to provide this self-affirmed statement.

2. The above-referenced application and notice of the hearing on this application

was sent by certified mail to the affected parties on the date set forth in the letter attached hereto.

3. The spreadsheet attached hereto contains the names of the parties to whom notice

was provided.

4. The spreadsheet attached hereto contains the information provided by the United

States Postal Service on the status of the delivery of this notice as of May 24, 2023.

5. I caused a notice to be published to all parties subject to this compulsory pooling

proceeding. An affidavit of publication from the publication's legal clerk with a copy of the notice

publication is attached as Exhibit D.

6. I affirm under penalty of perjury under the laws of the State of New Mexico that

the foregoing statements are true and correct. I understand that this self-affirmed statement will be

used as written testimony in this case. This statement is made on the date next to my signature

below.

5/30/2023

Paula M. Vance

Date

69: CF9 'H<9 'C=@7 CBG9 FJ5 H±CB'8 =J±G±CB' GUbHJ: YžBYk 'A YI]Wc 9I \]V]hBc"7 Gi Va]hhYX'Vm FYUX/ 'GhYj Ybgž±bW' < YUf]b['8 UhY.'>i bY'%28\$&'

7 UgY Bc "&') &,



Paula M. Vance Associate Phone (505) 988-4421 Email pmvance@hollandhart.com

May 12, 2023

VIA CERTIFIED MAIL CERTIFIED RECEIPT REQUESTED

TO: ALL INTEREST OWNERS SUBJECT TO POOLING PROCEEDINGS

Re: Application of Read & Stevens, Inc. for Compulsory Pooling, Lea County,

New Mexico: Riddler 10 Federal Com #171H & #131H wells

Ladies & Gentlemen:

This letter is to advise you that Read & Stevens, Inc. has filed the enclosed application with the New Mexico Oil Conservation Division. A hearing has been requested before a Division Examiner on June 1, 2023, and the status of the hearing can be monitored through the Division's website at https://www.emnrd.nm.gov/ocd/.

The hearing will be conducted on June 1, 2023, beginning at 8:15 a.m. Due to ongoing construction and associated space limitations at the Wendell Chino Building, Parties, Counsel for Parties, and the public are encouraged to attend/participate via the Webex Meeting platform. To participate in the electronic hearing, see the instructions posted on the OCD Hearings website: https://www.emnrd.nm.gov/ocd/hearing-info/.

You are not required to attend this hearing, but as an owner of an interest that may be affected by this application, you may appear and present testimony. Failure to appear at that time and become a party of record will preclude you from challenging the matter at a later date. Parties appearing in cases are required to file a Pre-hearing Statement four business days in advance of a scheduled hearing that complies with the provisions of NMAC 19.15.4.13.B.

If you have any questions about this matter, please contact Travis Macha at (432) 400-1037 or travis.macha@permianres.com.

Sincerely,

Paula M. Vance

ATTORNEY FOR READ & STEVENS, INC.

TrackingNo	ToName	DeliveryAddress	City	State	Zip	USPS_Status
						Your item was delivered to the front desk, reception area,
						or mail room at 12:26 pm on May 15, 2023 in ROSWELL,
9414811898765424680337	Sunburst Energy, LLC	400 N Pennsylvania Ave Ste 1000	Roswell	NM	88201-4780	NM 88201.
						Your item was delivered to an individual at the address at
9414811898765424680344	Joann E. Jensen Family Trust	1702 NW Ridge Rd	Ankeny	IA	50023-6704	11:51 am on May 16, 2023 in ANKENY, IA 50023.
						Your package will arrive later than expected, but is still on
9414811898765424680399	Chevron U.S.A., Inc.	6301 Deauville	Midland	TX	79706-2964	its way. It is currently in transit to the next facility.
						Your package will arrive later than expected, but is still on
9414811898765424680320	Western Oil Company, Inc.	1762 Queens Hwy	Carlsbad	NM	88220-9476	its way. It is currently in transit to the next facility.
						This is a reminder to arrange for redelivery of your item or
9414811898765424680368	Turner, Marion T.	21 Arroyo Hondo Trl	Santa Fe	NM	87508	your item will be returned to sender.
						Your item was returned to the sender at 1:27 pm on May
						16, 2023 in DALLAS, TX 75230 because the forwarding
9414811898765424680351	Seegers, Paul	12720 Hillcrest Rd Ste 530	Dallas	TX	75230-2000	order for this address is no longer valid.
						Your package will arrive later than expected, but is still on
9414811898765424680313	Richter, Glenda L.	9 Willowood St	Dallas	TX	75205-3829	its way. It is currently in transit to the next facility.
						Your item was picked up at the post office at 9:47 am on
9414811898765424680184	Prospector, LLC	PO Box 429	Roswell	NM	88202-0429	May 16, 2023 in ROSWELL, NM 88201.
						Your item was picked up at the post office at 4:25 pm on
9414811898765424680146	High Divide, LLC	5750 Swiss Ave	Dallas	TX	75214-4637	May 16, 2023 in DALLAS, TX 75214.
						Your item was picked up at the post office at 9:36 am on
9414811898765424680191	Cox, Joseph, et ux	1411 Churchill Ave	Wolfforth	TX	79382-3306	May 16, 2023 in WOLFFORTH, TX 79382.
						Your item was delivered to an individual at the address at
9414811898765424680108	Bunnett, Andrea Miller	4329 Glenwick Ln	Dallas	TX	75205-1034	4:34 pm on May 15, 2023 in DALLAS, TX 75205.
						Your item was delivered to an individual at the address at
9414811898765424680122	Bowtie Slash Energy, Inc.	3140 Kessler Pl	Roswell	NM	88201	1:24 pm on May 15, 2023 in ROSWELL, NM 88201.
						Your item was delivered to an individual at the address at
9414811898765424680160	Earthstone Permian LLC	1400 Woodloch Forest Dr Ste 300	The Wood	TX	77380-1197	1:31 pm on May 15, 2023 in SPRING, TX 77380.
						Your item was delivered at 1:37 pm on May 16, 2023 in
9414811898765424680153	Beall, Thomas M. & Carolyn	PO Box 3098	Midland	TX	79702-3098	MIDLAND, TX 79701.
	Wood Family Non-Exempt					Your item arrived at our USPS facility in OKLAHOMA CITY
	Trus FBO James Ralph					OK DISTRIBUTION CENTER on May 23, 2023 at 1:15 pm.
9414811898765424680115	Wood, III	7278 Lane Park Dr	Dallas	TX	75225-2470	The item is currently in transit to the destination.
						Your item was delivered to an individual at the address at
9414811898765424680672	Weimer, Inc.	6842 N Baltusrol Ln	Charlotte	NC	28210-7364	1:17 pm on May 16, 2023 in CHARLOTTE, NC 28210.
						Your item was delivered to an individual at the address at
9414811898765424680634	Union Hill Oil & Gas Co., Inc.	7712 Glenshannon Cir	Dallas	TX	75225-2054	4:17 pm on May 15, 2023 in DALLAS, TX 75225.
						Your package will arrive later than expected, but is still on
9414811898765424680689	Turner Royalties, LLC	1610 Wynkoop St Ste 200	Denver	со	80202-1135	its way. It is currently in transit to the next facility.
						Your item was delivered to an individual at the address at
9414811898765424680696	Turner Royalties, LLC	16A Brass Horse Rd	Santa Fe	NM	87508	1:32 pm on May 18, 2023 in SANTA FE, NM 87508.

						Your item was picked up at the post office at 12:01 pm on
9414811898765424680603	Tierra Encantada, LLC	PO Box 811	Roswell	NM	88202-0811	May 16, 2023 in ROSWELL, NM 88201.
						Your package will arrive later than expected, but is still on
9414811898765424680627	Stevens, N.L., III	1000 Louisiana St Ste 3400	Houston	TX	77002-5011	its way. It is currently in transit to the next facility.
						Your package will arrive later than expected, but is still on
9414811898765424680665	Stevens, David M.	400 N Pennsylvania Ave Ste 940	Roswell	NM	88201-4779	its way. It is currently in transit to the next facility.
						Your item was delivered to an individual at the address at
9414811898765424680658	Stevens, David M.	3101 Diamond A Dr	Roswell	NM	88201-3420	1:52 pm on May 16, 2023 in ROSWELL, NM 88201.
						Your item was picked up at the post office at 1:43 pm on
9414811898765424680610	Stevens Oil & Gas, LLC	PO Box 3087	Roswell	NM	88202-3087	May 16, 2023 in ROSWELL, NM 88201.
	Sharron Stone Trollinger					Your item was delivered to an individual at the address at
9414811898765424680979	Trust	6026 Meadowcreek Dr	Dallas	TX	75248-5452	12:42 pm on May 16, 2023 in DALLAS, TX 75248.
						Your item was returned to the sender at 1:27 pm on May
						16, 2023 in DALLAS, TX 75230 because the forwarding
9414811898765424680986	Seegers Drilling Company	12720 Hillcrest Rd Ste 530	Dallas	TX	75230-2000	order for this address is no longer valid.
						Your item was delivered to an individual at the address at
9414811898765424680931	Seegers Drilling Company	14140 Midway Rd Ste 202	Dallas	TX	75244-3672	2:36 pm on May 16, 2023 in DALLAS, TX 75244.
						Your item was picked up at the post office at 10:54 am on
9414811898765424680993	Sealy Hutchings Cavin, Inc.	PO Box 1125	Roswell	NM	88202-1125	May 16, 2023 in ROSWELL, NM 88201.
						Your item was delivered to an individual at the address at
9414811898765424680900	Sandstone Properties, LLC	200 3rd St NW	Albuquerq	NM	87102-3334	2:43 pm on May 15, 2023 in ALBUQUERQUE, NM 87102.
						Your item was delivered to an individual at the address at
9414811898765424680924	Sandstone Properties, LLC	40 First Plaza Ctr NW Ste 601-N	Albuquerq	NM	87102-3355	12:26 pm on May 23, 2023 in ALBUQUERQUE, NM 87102.
						Your item was delivered to the front desk, reception area,
	S.N.S. Oil & Gas Properties,					or mail room at 1:18 pm on May 16, 2023 in ARDMORE,
9414811898765424680962	-	301 W Main St Ste 550	Ardmore	ОК	73401-6325	OK 73401.
	S.N.S. Oil & Gas Properties,					Your item was picked up at the post office at 10:34 am on
9414811898765424680917	Inc.	PO Box 2234	Ardmore	ОК	73402-2234	May 15, 2023 in ARDMORE, OK 73401.
	Richardson Oil Company,					Your item has been delivered to an agent for final delivery
9414811898765424680771	LLC	11886 Greenville Ave Ste 106	Dallas	TX	75243-3569	in DALLAS, TX 75243 on May 15, 2023 at 2:14 pm.
						This is a reminder to pick up your item before May 29,
						2023 or your item will be returned on May 30, 2023.
0.44.404.40007.55.40.45007.00	D. 31 D.1	20.2			00000 0400	Please pick up the item at the ROSWELL, NM 88202 Post
9414811898765424680733	Pruitt, Pat	PO Box 3422	Roswell	NM	88202-3422	Office.
						This is a reminder to pick up your item before May 29,
						2023 or your item will be returned on May 30, 2023.
0.44.404.4000765.42.46667742	DDEV II.C	DO D. 10350	NATALLA A	T./	70702 7252	Please pick up the item at the MIDLAND, TX 79702 Post
9414811898765424680740	PBEA, LLC	PO Box 10250	Midland	TX	79702-7250	Office.

	Paul L Sisk and Helen I Sisk					
	Charitable Trust Charles W.					Your item was delivered to the front desk, reception area,
	Harris, Ruth Sowards, & Alva					or mail room at 10:21 am on May 15, 2023 in TULSA, OK
9414811898765424680795	Jo Eaton, Trustees	5319 S Lewis Ave Ste 110	Tulsa	ОК	74105-6536	74105.
						Your package will arrive later than expected, but is still on
9414811898765424680702	MRC Permian Company	5400 Lbj Fwy Ste 1500	Dallas	TX	75240-1017	its way. It is currently in transit to the next facility.
						Your package will arrive later than expected, but is still on
9414811898765424680726	Miller, William C. deceased	8222 Douglas Ave Ste 570	Dallas	TX	75225-5936	its way. It is currently in transit to the next facility.
						We were unable to deliver your package at 11:33 am on
						May 15, 2023 in DALLAS, TX 75220 because the business
						was closed. We will redeliver on the next business day. No
9414811898765424680764	Miller, Scott	2626 Myrtle Springs Ave Ste 100	Dallas	TX	75220-2515	action needed.
						This is a reminder to arrange for redelivery of your item or
9414811898765424680757	Miller, Jeanne Lea	5817 Dexter Dr	Dallas	TX	75230-5090	your item will be returned to sender.
	Lucinda Loveless Revocable					Your package will arrive later than expected, but is still on
9414811898765424680719	Trust 12/21/2006	PO Box 8	Hobbs	NM	88241-0008	its way. It is currently in transit to the next facility.
						Your package will arrive later than expected, but is still on
9414811898765424680870	Loveless, Lucinda	1630 Vista Del Cerro	Las Cruces	NM	88007-8901	its way. It is currently in transit to the next facility.
						Your package will arrive later than expected, but is still on
9414811898765424680832	Loveless, Lucinda	PO Box 8	Hobbs	NM	88241-0008	its way. It is currently in transit to the next facility.
						Your package will arrive later than expected, but is still on
9414811898765424680887	Loveless Land Holdings, LLC	4023 Goodfellow Dr	Dallas	TX	75229-2811	its way. It is currently in transit to the next facility.
						USPS is now in possession of your item as of 11:42 am on
9414811898765424680849	Loveless Land Holdings, LLC	PO Box 12454	Dallas	TX	75225-0454	May 20, 2023 in DALLAS, TX 75225.
						Your item was returned to the sender at 8:24 am on May
						22, 2023 in ROSWELL, NM 88201 because the forwarding
9414811898765424680894	Lincoln Oil & Gas, LLC	701 Three Cross Dr	Roswell	NM	88201-7831	order for this address is no longer valid.
						Your item was picked up at the post office at 3:08 pm on
9414811898765424680801	Laura K. Read, LLC	PO Box 21622	Albuquero	NM	87154-1622	May 23, 2023 in ALBUQUERQUE, NM 87111.
						Your item was delivered to an individual at the address at
9414811898765424680825	HM Investments, Ltd.	1433 Lincoln Pl	Carrollton	TX	75006-1406	1:46 pm on May 17, 2023 in CARROLLTON, TX 75006.
						Your item was delivered to an individual at the address at
9414811898765424680863	Hillier, LLC	6046 Azalea Ln	Dallas	TX	75230-3406	3:02 pm on May 15, 2023 in DALLAS, TX 75230.
	Highland Texas Energy					Your item has been delivered to an agent for final delivery
9414811898765424680856	Company	11886 Greenville Ave Ste 106	Dallas	TX	75243-3569	in DALLAS, TX 75243 on May 16, 2023 at 11:26 am.
			L .			Your package will arrive later than expected, but is still on
9414811898765424680818	Grimshaw, Jane Scisson	4934 E 92nd St	Tulsa	OK	74137-4020	its way. It is currently in transit to the next facility.
						Your package will arrive later than expected, but is still on
9414811898765424680276	FISCO Inc.	1000 Louisiana St Ste 3400	Houston	TX	77002-5011	its way. It is currently in transit to the next facility.

						Your item arrived at our USPS facility in OKLAHOMA CITY
						OK DISTRIBUTION CENTER on May 23, 2023 at 10:45 am.
9414811898765424680238	Echols, Marjorie C. deceased	10320 Stone Canyon Rd Unit 1068	Dallas	TX	75230-4833	The item is currently in transit to the destination.
	Diamond Star Production	,				Your item was delivered to an individual at the address at
9414811898765424680283	Company, LLC	13660 Deering Ln	Moorpark	CA	93021-2845	2:34 pm on May 17, 2023 in MOORPARK, CA 93021.
	, , ,	Ţ.				Your item was delivered to an individual at the address at
9414811898765424680245	DHB Partnership	8144 Walnut Hill Ln unit 982-51	Dallas	TX	75231-4388	10:31 am on May 15, 2023 in DALLAS, TX 75231.
						Your package will arrive later than expected, but is still on
9414811898765424680290	Dennis, Jamie	PO Box 1518	Roswell	NM	88202-1518	its way. It is currently in transit to the next facility.
						Your item was delivered to an individual at the address at
9414811898765424680221	Cross-N-Oil Company	604 Crossen Ranch Ln	Gainesville	TX	76240-8035	2:44 pm on May 15, 2023 in GAINESVILLE, TX 76240.
						Your item was picked up at the post office at 9:16 am on
9414811898765424680214	CBR Oil Properties LLC	PO Box 1518	Roswell	NM	88202-1518	May 15, 2023 in ROSWELL, NM 88201.
	Carolyn J. Chester Trust					
	dated 8/11/199 Carolyn J.					Your package will arrive later than expected, but is still on
9414811898765424682577	Chester, Trustee	20214 Stormy Pine Ln	Spring	TX	77379-2715	its way. It is currently in transit to the next facility.
						Your item was delivered to an individual at the address at
9414811898765424682584	Bunnett, Andrea Miller	4329 Glenwick Ln	Dallas	TX	75205-1034	4:34 pm on May 15, 2023 in DALLAS, TX 75205.
						Your item was delivered to an individual at the address at
9414811898765424682546	Bernhardt Oil Corporation	12170 Jaycie Cir	Midwest C	OK	73130-8459	11:10 am on May 15, 2023 in OKLAHOMA CITY, OK 73130.
						This is a reminder to arrange for redelivery of your item or
9414811898765424682591	Beall, Thomas M. & Carolyn	1414 Country Club Dr	Midland	TX	79701-5713	your item will be returned to sender.
						Your item was delivered to the front desk, reception area,
						or mail room at 4:25 pm on May 19, 2023 in LOS GATOS,
9414811898765424682508	B&N Energy, LLC	PO Box 1277	Los Gatos	CA	95031	CA 95030.
						Your item was delivered to the front desk, reception area,
	Advance Energy Partners					or mail room at 3:54 pm on May 15, 2023 in HOUSTON,
9414811898765424682522	Hat Mesa, LLC	11490 Westheimer Rd Ste 950	Houston	TX	77077-6841	TX 77077.
						This is a reminder to arrange for redelivery of your item or
9414811898765424682553	Abby Corporation	500 N Main St Ste 827	Roswell	NM	88201-4771	your item will be returned to sender.
						Your item was delivered to an individual at the address at
9414811898765424682515	Abby Corporation	145 Ocean Pines Ter	Jupiter	FL	33477-9670	12:52 pm on May 17, 2023 in JUPITER, FL 33477.

W DIDLO

Affidavit of Publication

STATE OF NEW MEXICO COUNTY OF LEA

I, Daniel Russell, Publisher of the Hobbs News-Sun, a newspaper published at Hobbs, New Mexico, solemnly swear that the clipping attached hereto was publishe in the regular and entire issue of said newspaper, and not a supplement thereof for a period of 1 issue(s).

> Beginning with the issue dated May 17, 2023 and ending with the issue dated May 17, 2023.

Publisher

Sworn and subscribed to before me this 17th day of May 2023.

Business Manager

My commission expires January 29, 2027

(Seal)

STATE OF NEW MEXICO
NOTARY PUBLIC
GUSSIE RUTH BLACK
COMMISSION # 1087526
COMMISSION EXPIRES 01/29/2027

This newspaper is duly qualified to publish legal notices or advertisements within the meaning of Section 3, Chapter 167, Laws of 1937 and payment of fees for said

LEGAL NOTICE May 17, 2023

STATE OF NEW MEXICO
ENERGY, MINERALS AND NATURAL RESOURCES DEPARTMENT
OIL CONSERVATION DIVISION
SANTA FE, NEW MEXICO

The State of New Mexico, Energy Minerals and Natural Resources Department, Oil Conservation Division ("Division") hereby gives notice that the Division will hold public hearings before a hearing examiner on the following case. The hearing will be conducted remotely on Thursday, June 1, 2023, beginning at 8:15 a.m. To participate in the electronic hearing, see the instructions posted below. The docket may be viewed at https://www.emrd.nm.gov/ocd/hearing-info/ or obtained from Marlene Salvidrez, at Marlene.Salvidrez@emnrd.nm.gov. Documents filed in the case may be viewed at https://ocdimage.emnrd.nm.gov/lmaging/Default.aspx. If you are an individual with a disability who needs a reader, amplifier, qualified sign language interpreter, or other form of auxiliary aid or service to attend or participate in a hearing, contact Marlene Salvidrez at Marlene.Salvidrez@emnrd.nm.gov, or the New Mexico Relay Network at 1-800-659-1779, no later than May 22, 2023.

Persons may view and participate in the hearings through the following link:

https://nmemnrd.webex.com/nmemnrd/j.php?MTID=ma6ae23341387d744a0ac0dd42666b517 Webinar number: 2487 125 5805

Join by video system: 24871255805@nmemnrd.webex.com You can also dial 173.243.2.68 and enter your webinar number

Join by phone: 1-844-992-4726 United States Toll Free +1-408-418-9388 United States Toll Access code: 2487 125 5805

Panelist password: SVkzTp8GF43 (78598784 from phones and video systems)

STATE OF NEW MEXICO TO:
All named parties and persons
having any right, title, interest
or claim in the following case
and notice to the public.

(NOTE: All land descriptions herein refer to the New Mexico Principal Meridian whether or not so stated.)

To: All interest owners subject to pooling proceedings, including: Abby Corporation; Advance Energy Partners Hat Mesa, LLC; B&N Energy, LLC; Beall, Thomas M. & Carolyn, their heirs and devisees; Bernhardt Oil Corporation; Bunnett, Andrea Miller, her heirs and devisees; Carolyn J. Chester Trust dated 8/11/1995; CBR Oil Properties LLC; Cross-N-Oil Company; Dennis, Jamie, his or her heirs and devisees; DHB Partnership; Diamond Star Production Company, LLC; Echols, Marjorie C. (deceased), her heirs and devisees; FISCO Inc.; Grimshaw, Jane Scisson, her heirs and devisees; Highland Texas Energy Company; Hillier, LLC; HM Investments, Ltd.; Laura K. Read, LLC; Lincoln Oil & Gas, LLC; Loveless Land Holdings, LLC; Loveless, Lucinda, her heirs and devisees; Miller, Scott, his heirs and devisees; Miller, William C. (deceased), his heirs and devisees; MRC Permian Company; Paul L. Sisk and Helen I. Sisk Charitable Trust Charles W. Harris, Ruth Sowards, & Alva Jo Eaton, Trustees; PBEX, LLC; Pruitt, Pat, his or her heirs and devisees; Richardson Oil Company, LLC; S.N.S. Oil & Gas Properties, Inc.; Sandstone Properties, LLC; Sealy Hutchings Cavin, Inc.; Seegers Drilling Company; Sharron Stone Trollinger Trust; Stevens Oil & Gas, LLC; Stevens, David M., his heirs and devisees; Stevens, N.L., Ill, his heirs and devisees; Tierra Encantada, LLC; Turner Royalties, LLC; Union Hill Oil & Gas Co., Inc.; Weimer, Inc.; Wood Family Non-Exempt Trust FBO James Ralph Wood, Ill James Ralph Wood, Ill, Sole Trustee; Earthstone Permian LLC; Bowtie Slash Energy, Inc.; Bunnett, Andrea Miller, her heirs and devisees; Cox, Joseph, et ux, their heirs and devisees; High Divide, LLC; Prospector, LLC; Richter, Glenda L., her heirs and devisees; Seegers, Paul, his heirs and devisees; Turner, Marion T., her heirs and devisees; Western Oil Company, Inc.; Chevron U.S.A., Inc.; Joann E. Jensen Family Trust; and Sunburst Energy, LLC.

Case No. 23528: Application of Read & Stevens, Inc. for Compulsory Pooling, Lea County, New Mexico. Applicant in the above-styled cause seeks an order pooling all uncommitted interests in the Bone Spring formation underlying a standard 160-acre, more or-less, horizontal well spacing unit comprised of the W/2 W/2 of Section 10, Township 20 South, Range 34 East, NMPM, Lea County, New Mexico. Said unit will be initially dedicated to the proposed Riddler 10 Federal Com 171H and Riddler 10 Federal Com 131H, wells, both to be horizontally drilled from a surface location in the NW/4 NW/4 (Unit D) of Section 10 to a bottom hole location in the SW/4 SW/4 (Unit M) of Section 10. Also, to be considered will be the cost of drilling and completing the wells and the allocation of the cost thereof, actual operating costs and charges for supervision, designation of Permian Resources Operating, LLC as operator of the wells, and a 200% charge for risk involved in drilling said wells. Said area is located approximately 25 miles southwest of Hobbs, New Mexico.

67100754

00278692

HOLLAND & HART LLC PO BOX 2208 SANTA FE, NM 87504-2208

BEFORE THE OIL CONSERVATION DIVISION
Santa Fe, New Mexico
Exhibit No. D
Submitted by: Read & Stevens, Inc.
Hearing Date: June 1, 2023
Case No. 23528

- contact a medial