BEFORE THE OIL CONSERVATION DIVISION EXAMINER HEARING JUNE 1, 2023

CASE NO. 23530

RIDDLER 10 FEDERAL COM #201H WELL

LEA COUNTY, NEW MEXICO

READ & STEVENS, INC.



STATE OF NEW MEXICO ENERGY, MINERALS AND NATURAL RESOURCES DEPARTMENT OIL CONSERVATION DIVISION

APPLICATION OF READ & STEVENS, INC. FOR COMPULSORY POOLING, LEA COUNTY, NEW MEXICO.

CASE NO. 23530

TABLE OF CONTENTS

- Compulsory Pooling Application Checklist
- Application of Read & Stevens, Inc. for Compulsory Pooling
- Read & Stevens Exhibit A: Self-Affirmed Statement of Travis Macha, Landman

o Read & Stevens Exhibit A-1: C-102

Read & Stevens Exhibit A-2:
 Read & Stevens Exhibit A-3:
 Land Tract Map and Ownership Schedule
 Sample Well Proposal Letters with AFE

o Read & Stevens Exhibit A-4: Chronology of Contacts

• Read & Stevens Exhibit B: Self-Affirmed Statement of Ira Bradford, Geologist

o Read & Stevens Exhibit B-1: Locator map

o Read & Stevens Exhibit B-2: Cross-Section Locator map

o Read & Stevens Exhibit B-3: Subsea – Wolfcamp Structure map

o Read & Stevens Exhibit B-4: Stratigraphic Cross-Section

- Read & Stevens Exhibit C: Self-Affirmed Statement of Notice
- Read & Stevens Exhibit D: Affidavit of Publication for the Case

COMPULSORY POOLING APPLICATION CHECKLIST

ALL INFORMATION IN THE APPLICATION MUST BE SUPPORTED BY SIGNED AFFIDAVITS

Case: 23530	APPLICANT'S RESPONSE
Date	June 1, 2023
Applicant	Read & Stevens, Inc.
Designated Operator & OGRID (affiliation if applicable)	Permian Resources Operating, LLC (372165)
Applicant's Counsel:	Holland & Hart LLP
Case Title:	APPLICATION OF READ & STEVENS, INC. FOR COMPULSORY POOLING, LEA COUNTY, NEW MEXICO
Entries of Appearance/Intervenors:	Sandstone Properties, LLC
Well Family	Riddler
Formation/Pool	
Formation Name(s) or Vertical Extent:	Wolfcamp (oil)
Primary Product (Oil or Gas):	Oil
Pooling this vertical extent:	N/A
Pool Name and Pool Code:	Tonto; Wolfcamp [59500]
Well Location Setback Rules:	Statewide setbacks
Spacing Unit	
Type (Horizontal/Vertical)	Horizontal
Size (Acres)	160-acre, more or less
Building Blocks:	40 acres
Orientation:	Standup
Description: TRS/County	W/2 W/2 of Section 10, Township 20 South, Range 34 East, NMPM, Lea County, New Mexico
Standard Horizontal Well Spacing Unit (Y/N), If No, describe and	Yes
is approval of non-standard unit requested in this application?	
Other Situations	
Depth Severance: Y/N. If yes, description	N/A
Proximity Tracts: If yes, description	No
Proximity Defining Well: if yes, description	No
Applicant's Ownership in Each Tract	Exhibit A-2
Well(s)	
Name & API (if assigned), surface and bottom hole location, footages, completion target, orientation, completion status (standard or non-standard)	Add wells as needed

W 就能ived by OCD: 5/30/2023 6:23:29 PM	Riddler 10 Fed Com 201H: SHL: 230' FNL, 553' FWL (Unit D) of Section 10 BHL: 10' FSL, 990' FWL (Unit M) of Section 10 Completion Target: Wolfcamp formation Well Orientation: North-South Completion Location expected to be: Standard
Horizontal Well First and Last Take Points	Exhibit A-1
Completion Target (Formation, TVD and MD)	Exhibit A-3
AFE Capex and Operating Costs	
Drilling Supervision/Month \$	\$8,000
Production Supervision/Month \$	\$800
Justification for Supervision Costs	Exhibit A
Requested Risk Charge	200%
Notice of Hearing	
Proposed Notice of Hearing	See Application
Proof of Mailed Notice of Hearing (20 days before hearing)	Exhibit C
Proof of Published Notice of Hearing (10 days before hearing)	Exhibit D
Ownership Determination	
Land Ownership Schematic of the Spacing Unit	Exhibit A-2
Tract List (including lease numbers and owners)	Exhibit A-2
If approval of Non-Standard Spacing Unit is requested, Tract List (including lease numbers and owners) of Tracts subject to notice requirements.	N/A
Pooled Parties (including ownership type)	Exhibit A-2
Unlocatable Parties to be Pooled	N/A
Ownership Depth Severance (including percentage above & below)	N/A
Joinder	
Sample Copy of Proposal Letter	Exhibit A-3
List of Interest Owners (ie Exhibit A of JOA)	Exhibit A-2
Chronology of Contact with Non-Joined Working Interests	Exhibit A-4
Overhead Rates In Proposal Letter	Exhibit A-3
Cost Estimate to Drill and Complete	Exhibit A-3
Cost Estimate to Equip Well	Exhibit A-3
Cost Estimate for Production Facilities	Exhibit A-3
Geology	
Summary (including special considerations)	Exhibit B
Spacing Unit Schematic	Exhibit B-1
Gunbarrel/Lateral Trajectory Schematic	N/A
, , , , , , , , , , , , , , , , , , , ,	1 -

Well Orientation (with rationale)	Exhibit B Page 5
Target Formation	Exhibit B, B-4
HSU Cross Section	Exhibit B-3, B-4
Depth Severance Discussion	N/A
Forms, Figures and Tables	
C-102	Exhibit A-1
Tracts	Exhibit A-2
Summary of Interests, Unit Recapitulation (Tracts)	Exhibit A-2
General Location Map (including basin)	Exhibit B-1
Well Bore Location Map	Exhibit B-1, B-2
Structure Contour Map - Subsea Depth	Exhibit B-3, B-4
Cross Section Location Map (including wells)	Exhibit B-2, B-3, B-4
Cross Section (including Landing Zone)	Exhibit B-2, B-3, B-4
Additional Information	
Special Provisions/Stipulations	N/A
CERTIFICATION: I hereby certify that the information pro	ovided in this checklist is complete and accurate.
Printed Name (Attorney or Party Representative):	Paula M Vance
Signed Name (Attorney or Party Representative):	- Ph Sho 1/-
Date:	5/30/2023

STATE OF NEW MEXICO ENERGY, MINERALS AND NATURAL RESOURCES DEPARTMENT OIL CONSERVATION DIVISION

APPLICATION OF READ & STEVENS, INC. FOR COMPULSORY POOLING, LEA COUNTY, NEW MEXICO.

CASE NO. 23530

APPLICATION

Read & Stevens, Inc. ("Applicant"), through undersigned attorneys, hereby files this application with the Oil Conservation Division pursuant to the provisions of NMSA 1978, § 70-2-17, for an order pooling all uncommitted interests in the Wolfcamp (oil) formation underlying a standard 160-acre, more or less, horizontal well spacing unit comprised of the W/2 W/2 of Section 10, Township 20 South, Range 34 East, NMPM, Lea County, New Mexico. In support of its application, Read & Stevens, Inc. states:

- 1. Applicant is a working interest owner in the proposed horizontal spacing unit and has the right to drill thereon.
- Applicant seeks to designate Permian Resources Operating, LLC (OGRID No.
 372165) as the operator of the proposed horizontal spacing unit.
- 3. Applicant seeks to initially dedicate the above-referenced horizontal spacing unit to the proposed **Riddler 10 Federal Com 201H** well, to be horizontally drilled from a surface location in the NW/4 NW/4 (Unit D) of Section 10 to a bottom hole location in the SW/4 SW/4 (Unit M) of Section 10.
- 4. Applicant has sought and been unable to obtain voluntary agreement for the development of these lands from all interest owners in the subject spacing unit.

5. The pooling of interests will allow Applicant to obtain a just and fair share of the oil and gas underlying the subject lands, avoid the drilling of unnecessary wells, will prevent waste, and will protect correlative rights.

WHEREFORE, Applicant requests that this application be set for hearing before an Examiner of the Oil Conservation Division on June 1, 2023, and, after notice and hearing as required by law, the Division enter an order:

- A. Approving the horizontal well spacing unit and pooling all uncommitted interests therein;
- B. Designating Permian Resources Operating, LLC as operator of this horizontal spacing unit and the horizontal well to be drilled thereon;
- C. Authorizing Applicant to recover its costs of drilling, completing, and equipping the well;
- D. Approving the actual operating charges and costs of supervision while drilling and after completion, together with a provision adjusting the rates pursuant to the COPAS accounting procedures; and
- E. Imposing a 200% penalty for the risk assumed by Applicant in drilling and completing the well against any working interest owner who does not voluntarily participate in the drilling of the well.

Respectfully submitted,

HOLLAND & HART LLP

By:

Michael H. Feldewert
Adam G. Rankin
Julia Broggi
Paula M. Vance
Post Office Box 2208
Santa Fe, NM 87504
505-988-4421
505-983-6043 Facsimile
mfeldewert@hollandhart.com
agrankin@hollandhart.com
jbroggi@hollandhart.com
pmvance@hollandhart.com

ATTORNEYS FOR READ & STEVENS, INC.

CASE :

Application of Read & Stevens, Inc. for Compulsory Pooling, Lea County, New Mexico. Applicant in the above-styled cause seeks an order pooling all uncommitted interests in the Wolfcamp (oil) formation underlying a standard 160-acre, more or less, horizontal well spacing unit comprised of the W/2 W/2 of Section 10, Township 20 South, Range 34 East, NMPM, Lea County, New Mexico. Said unit will be initially dedicated to the proposed Riddler 10 Federal Com 201H well, to be horizontally drilled from a surface location in the NW/4 NW/4 (Unit D) of Section 10 to a bottom hole location in the SW/4 SW/4 (Unit M) of Section 10. Also, to be considered will be the cost of drilling and completing the well and the allocation of the cost thereof, actual operating costs and charges for supervision, designation of Permian Resources Operating, LLC as operator of the well, and a 200% charge for risk involved in drilling said well. Said area is located approximately 25 miles southwest of Hobbs, New Mexico.

Received by OCD: 5/30/2023 6:23:29 PM

Page 10 of 41

STATE OF NEW MEXICO ENERGY, MINERALS AND NATURAL RESOURCES DEPARTMENT OIL CONSERVATION DIVISION

APPLICATION OF READ & STEVENS, INC. FOR COMPULSORY POOLING, LEA COUNTY, NEW MEXICO.

CASE NO. 23530

SELF-AFFIRMED STATEMENT OF TRAVIS MACHA

1. My name is Travis Macha. I work for Permian Resources Operating, LLC

("Permian") as a Senior Landman.

2. I have previously testified before the New Mexico Oil Conservation Division

("Division") as an expert witness in petroleum land matters. My credentials as a petroleum

landman have been accepted by the Division and made a matter of record.

3. I am familiar with the application filed by Read & Stevens, Inc. ("Read & Stevens")

in this case, and I am familiar with the status of the lands in the subject area.

4. None of the uncommitted parties in this case have indicated opposition to

proceeding by self-affirmed statement and, therefore, I do not expect any opposition at the hearing.

5. In Case No. 23530, Read & Stevens seeks an order pooling all uncommitted

interests in the Wolfcamp (oil) formation underlying a standard 160-acre, more or less, horizontal

well spacing unit comprised of the W/2 W/2 of Section 10, Township 20 South, Range 34 East,

NMPM, Lea County, New Mexico. Read & Stevens seeks to initially dedicate the above-

referenced horizontal spacing unit to the proposed Riddler 10 Federal Com 201H well, to be

horizontally drilled from a surface location in the NW/4 NW/4 (Unit D) of Section 10 to a bottom

1

hole location in the SW/4 SW/4 (Unit M) of Section 10.

69: CF9 'H<9 'C=@7 CBG9 FJ5 H±CB'8 =J=G±CB' GUbHJ: YžBYk 'A YI]W: 9I\]V]hBc"5

91\]V]hiBc"5 GiVa]hhYX'Vm"FYUX/`'GhYjYbgz̃=bW" <YUf]b[`8UhY.`>ibY'%z̃&\$&'

7 UgY'Bc"&')'\$

- 6. **Read & Stevens Exhibit A-1** contains a draft Form C-102 for the well in this spacing unit. This form demonstrates that the completed interval for the well will comply with statewide setbacks for oil wells. The exhibit shows that the well will be assigned to the Tonto; Wolfcamp (59500).
- 7. **Read & Stevens Exhibit A-2** identifies the tracts of land comprising the horizontal spacing unit, the ownership interests in each tract, and ownership interests on a spacing unit basis. The interest owners that Read & Stevens seeks to pool are highlighted in yellow. The subject acreage is comprised of federal lands.
- 8. **Read & Stevens Exhibit A-3** contains a sample of the well proposal letter and AFE for the well that was sent to owners with a working interest. The costs reflected in the AFE are consistent with what Read & Stevens and other operators have incurred for drilling similar horizontal wells in the area in this formation.
- 9. Read & Stevens requests that the overhead and administrative costs for drilling and producing the proposed well be set at \$8,000 per month while drilling and \$800 per month while producing. These costs are consistent with what other operators are charging in this area for similar wells.
- 10. **Read & Stevens Exhibit A-4** contains a general summary of the contacts with the uncommitted interest owners. As indicated in the exhibit, Read & Stevens has made a good faith effort to locate and has had communications with the majority of the parties that it seeks to pool in this case in an effort to reach voluntary joinder. In my opinion, Read & Stevens has undertaken good faith efforts to reach an agreement with the uncommitted interest owners.
- 11. Read & Stevens has provided the law firm of Holland & Hart LLP with the names and addresses of the parties that Read & Stevens seeks to pool and instructed that they be notified

of this hearing. Read & Stevens has conducted a diligent search of all public records in the county where the property is located, reviewed telephone directories, and conducted computer searches to locate contact information for each interest owner.

- 12. **Read & Stevens Exhibits A-1 through A-4** were either prepared by me or compiled under my direction and supervision.
- 13. I affirm under penalty of perjury under the laws of the State of New Mexico that the foregoing statements are true and correct. I understand that this self-affirmed statement will be used as written testimony in this case. This statement is made on the date next to my signature below.

5/25/2023

_

Travis Macha

Date

BEFORE THE OIL CONSERVATION DIVISION

Santa Fe, New Mexico
Exhibit No. A-1
Submitted by: Read & Stevens, Inc.
Hearing Date: June 1, 2023
Case No. 23530 Form C-102 Revised August 1, 2011

Submit one copy to appropriate District Office

☐ AMENDED REPORT

17 OPERATOR

CERTIFICATION

I hereby certify that the information containe herein is true and complete to the best of my knowledge and belief, and that this

chowleage and veney, and man important or organization either owns a working interest or unleased mineral interest in the land including

unteased mineral interest in the land including the proposed bottom hole location or has a right to drill this well at this location pursuant to a contract with an owner of such a mineral or working interest, or to a voluntary pooling

agreement or a compulsory pooling order heretofore entered by the division.

Signature

Printed Name

E-mail Address

State of New Mexico

Energy, Minerals & Natural Resources Department OIL CONSERVATION DIVISION 1220 South St. Francis Dr. Santa Fe, NM 87505

District IV 1220 S. St. Francis Dr., Santa Fe, NM 87505 Phone: (505) 476-3460 Fax: (505) 476-3462

one: (505) 334-6178 Fax: (505) 334-6170

<u>District I</u> 1625 N. French Dr., Hobbs, NM 88240

Phone: (575) 393-6161 Fax: (575) 393-0720

District II 811 S. First St., Artesia, NM 88210 Phone: (575) 748-1283 Fax: (575) 748-9720

District III 1000 Rio Brazos Road, Aztec, NM 87410

WELL LOCATION AND ACREAGE DEDICATION PLAT

¹ API Number 30-025-PENDI		² Pool Code 59500	³ Pool Name TONTO; WOLFCAMP	
4 Property Code		⁶ Well Number 201H		
⁷ OGRID No. 372165			perator Name CES OPERATING, LLC	⁹ Elevation 3633.4'

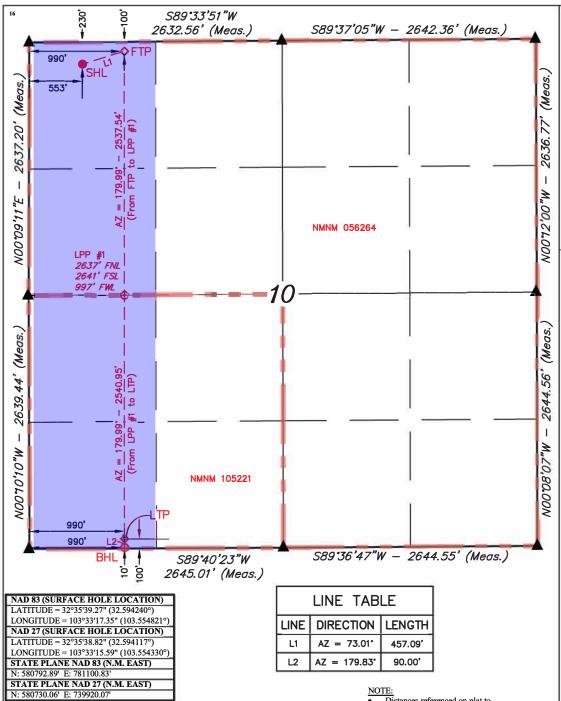
Surface Location

UL or lot no. Secti	tion Township 0 20S	Range 34E	Lot Idn	Feet from the 230	North/South line NORTH	Feet from the 553	East/West line WEST	County LEA
---------------------	------------------------	--------------	---------	-------------------	---------------------------	-------------------	------------------------	---------------

¹¹ Bottom Hole Location If Different From Surface

M M	10	20S	34E	Lot Idn	10	SOUTH	990	WEST	LEA
12 Dedicated Acre 160	es 13 Jo	oint or Infill	14 Conso	olidation Code	15 Order No.				

No allowable will be assigned to this completion until all interests have been consolidated or a non-standard unit has been approved by the division.



NAD 83 (FIRST TAKE POINT) LATITUDE = 32°35'40.57" (32.594604°) LONGITUDE = 103°33'12.24" (103.553400°

NAD 27 (FIRST TAKE POINT)
LATITUDE = 32°35'40.13" (32.594480°) LONGITUDE = 103°33'10.47" (103.5529 **STATE PLANE NAD 83 (N.M. EAST)** N: 580928.31' E: 781537.31' STATE PLANE NAD 27 (N.M. EAST) 580865.47' E: 740356.5

NAD 83 (LAST TAKE POINT) LATITUDE = 32°34'50.33" (32.580648°)

LATITUDE = 32°34'90.35" (22.580648°) LONGITUDE = 103°33'12.42" (103.553449°) NAD 27 (LAST TAKE POINT) LATITUDE = 32°34'49.89" (32.580524°) LONGITUDE = 103°33'10.65" (103.552959°) STATE PLANE NAD 83 (N.M. EAST) N: 575850.72' E: 781559.50'

NAD 83 (LPP #1) LATITUDE = 32°35'15.47" (32.587630°) LONGITUDE = 103°33'12.33" (103.553425°)

NAD 27 (LPP #1) LATITUDE = 32°35'15.03" (32.587507°) LONGITUDE = 103°33'10.56" (103.5529 STATE PLANE NAD 83 (N.M. EAST) 578391 22' F: 781548 40

STATE PLANE NAD 27 (N.M. EAST) N: 578328.46' E: 740367.57

NAD 83 (BOTTOM HOLE LOCATION)

LATITUDE = 32°34'49.44' (32.360400')

NAD 27 (BOTTOM HOLE LOCATION)

LATITUDE = 32°34'49.00" (32.580277°)

LONGITUDE = 103°33'10.65" (103.552959°)

STATE PLANE NAD 83 (N.M. EAST) N: 5/5850.12' E: /81559.50'

STATE PLANE NAD 27 (N.M. EAST)

N: 575788.04' E: 740378.60'

Reteased to imaging. 5/31/2025

N: 575698.06' E: 740379.24'

NOTE:

Distances referenced on plat to section lines are perpendicular.

Basis of Bearings is a Transverse Mercator Projection with a Central Meridian of W103°53'00" (NAD 83)

= SURFACE HOLE LOCATION.

= TAKE POINT.

= LEASE PENETRATION POINT.

O = BOTTOM HOLE LOCATION.

= SECTION CORNERS LOCATED.

= LEASE LINE. 000 000 SCALE DRAWN BY: L.M.W. 03-02-23

18 SURVEYOR

CERTIFICATION

I hereby certify that the well location shown on this plat was plotted from field notes of supervision, and that the same is true and correct to the best of my belief.

March 02, 2023

Date of Survey Signature and Seal of Professional Surveyor:



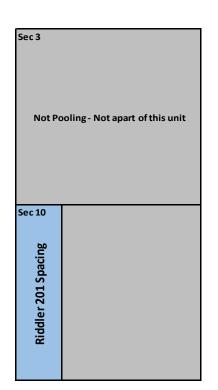
Certificate Number:

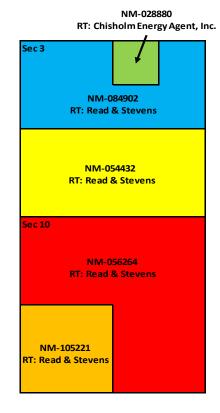
BEFORE THE OIL CONSERVATION DIVISION of 41
Santa Fe, New Mexico
Exhibit No. A-2
Submitted by: Read & Stevens, Inc.

Submitted by: Read & Stevens, Inc. Hearing Date: June 1, 2023 Case No. 23530

Land Exhibit: Ridder Federal Com 201H

Section 10: W2W2, T20S-R34E, Lea Co., NM





Pooled List:	D	ocuments S	ent		
Owner	Pooling?	Proposal JOA Com Agmt			Notes
Permian Resources Operating, LLC	N/A	N/A	N/A	N/A	
Read & Stevens, Inc.	N/A	N/A	N/A	N/A	
neda a stevens, men	Y	N	N	Υ	
Citation 1987-II Investment LP	Y	Y	Y	Υ	
Stevens Oil and Gas, LLC	Y	Y	Y	Y	To sign sign JOA
Abby Corporation	Y	Y	Y	Y	TO SIGH SIGH SOA
MRC Permian Co.	Y	Y	Y	Y	
Advance Energy Partners Hat Mesa LLC	Y	Y	Y	Y	
CBR Oil Properties, LLC	Y	Y	Y	Y	
First Century Oil	N	N N	N	N	
Sandstone Properties	Y	Y	Y	Υ	
Bernhardt Oil Corp	Y	Y	Y	Y	
Cross-N-Oil Co	Y	Y	Y	Y	
FISCO, Inc.	Y	Y	Y	Y	To sign sign JOA
Westway Petro Four	Y	Y	Y	Y	TO SIGIT SIGIT TO A
Seegers Drilling Company	Y	Y	Y	Y	
NL Stevens III	Y	Y	Y	Y	To sign sign IOA
B&N Energy, LLC	Y	Y	Y	Y	To sign sign JOA
PBEX, LLC	Y	Y	Y	Y	
Jane S. Grimshaw	Y	Y	Y	Y	
	Y	Y		Y	
Judy S. Ferreri			Y		
Paul L. Sisk and Helen I. Sisk Charitable Trust	Υ	Y	Y	Y	
Union Hill Oil & Gas Co., Inc.	Y	Y	Y	Y	
SNS Oil and Gas	Υ	Y	Y	Υ	
Thomas & Carolyn Beall	Υ	Y	Y	Y	
Diamond Star Production Co. LLC	Y	Y	Y	Y	
Lincoln Oil and Gas	Y	Y	Y	Υ	
Sharron Stone Trollinger Trust	Υ	Υ	Y	Υ	
Tierra Encantada, LLC	Υ	Υ	Υ	Υ	
Sealy Hutch Cavin	Υ	Υ	Υ	Υ	
Turner Royalties	Υ	Υ	Y	Υ	
Loveless land Holdings LLC	Υ	Υ	Υ	Υ	
Highland (Texas) Energy Co	Υ	Y	Υ	Υ	
Hillier LLC	Υ	Y	Υ	Υ	
Wood Family Non-Exempt Trust	Υ	Υ	Υ	Υ	
Carolyn J Chester Trust dated 8/11/1995	Υ	Υ	Υ	Υ	
HM Investments Ltd	Υ	Υ	Υ	Υ	
Marjorie C Echols	Υ	Υ	Υ	Υ	
Laura K Read, LLC	Υ	Υ	Υ	Υ	
Pat Pruitt	Υ	Υ	Υ	Υ	
Jamie Dennis	Υ	Υ	Υ	Υ	
David K Henderson	Υ	Υ	Υ	Υ	
Scott Miller	Υ	Υ	Υ	Υ	
Andrea Miller Bunnett	Υ	Υ	Υ	Υ	
Lucinda Loveless	Υ	Υ	Υ	Υ	
Lucinda Loveless Revocable Trust	Υ	Υ	Υ	Υ	
Weimer, Inc.	Υ	Υ	Υ	Υ	
Richardson Oil Company	Υ	Υ	Υ	Υ	
David M. Stevens	Υ	Υ	Υ	Y	

KEY: Parties highlighted in yellow are to be pooled.

<u>Land Exhibit: Ridder Federal Com 201H</u> Section 10: W2W2, T20S-R34E, Lea Co., NM

Leasehold Ownership - Wolfcamp						
Owner	Section 10: NW	Section 10: SW				
Read & Stevens, Inc.	22.845898000%	100.000000%				
Jeanne Lea Miller	0.166668000%	0.00000%				
Citation 1987-II Investment LP	15.000000000%	0.00000%				
Stevens Oil and Gas, LLC	5.000000000%	0.000000%				
Abby Corporation	6.250000000%	0.00000%				
MRC Permian Co.	6.000000000%	0.00000%				
Advance Energy Partners Hat Mesa LLC	5.000000000%	0.00000%				
CBR Oil Properties, LLC	4.000000000%	0.00000%				
First Century Oil	3.500000000%	0.00000%				
Sandstone Properties	3.500000000%	0.00000%				
Bernhardt Oil Corp	3.000000000%	0.00000%				
Cross-N-Oil Co	2.500000000%	0.00000%				
FISCO, Inc.	2.000000000%	0.00000%				
Westway Petro Four	2.700000000%	0.00000%				
Seegers Drilling Company	2.000000000%	0.00000%				
NL Stevens III	1.000000000%	0.00000%				
B&N Energy, LLC	0.500000000%	0.000000%				
PBEX, LLC	0.250000000%	0.00000%				
Jane S. Grimshaw	0.125000000%	0.00000%				
Judy S. Ferreri	0.125000000%	0.00000%				
Paul L. Sisk and Helen I. Sisk Charitable Trust	1.000000000%	0.00000%				
Union Hill Oil & Gas Co., Inc.	1.000000000%	0.00000%				
SNS Oil and Gas	1.110700000%	0.00000%				
Thomas & Carolyn Beall	1.045900000%	0.00000%				
Diamond Star Production Co. LLC	1.011900000%	0.000000%				
Lincoln Oil and Gas	0.495200000%	0.000000%				
Sharron Stone Trollinger Trust	1.000000000%	0.000000%				
Tierra Encantada, LLC	1.000000000%	0.000000%				
Sealy Hutch Cavin	0.500000000%	0.00000%				
Turner Royalties	0.500000000%	0.00000%				
Loveless land Holdings LLC	0.500000000%	0.00000%				
Highland (Texas) Energy Co	0.990400000%	0.00000%				
Hillier LLC	0.800000000%	0.00000%				
Wood Family Non-Exempt Trust FBO James Ralph Wood, III	0.500000000%	0.00000%				
Carolyn J Chester, Trustee of the Carolyn J Chester Trust dated 8/11/1995	0.500000000%	0.00000%				
HM Investments Ltd	0.500000000%	0.000000%				
Marjorie C Echols	0.250000000%	0.000000%				
Laura K Read, LLC	0.125000000%	0.000000%				
Pat Pruitt	0.125000000%	0.00000%				
Jamie Dennis	0.125000000%	0.000000%				
David K Henderson	0.125000000%	0.000000%				
Scott Miller	0.166668000%	0.000000%				
Andrea Miller Bunnett	0.166668000%	0.000000%				
Lucinda Loveless	0.250000000%	0.000000%				
Lucinda Loveless Revocable Trust	0.250000000%	0.000000%				
Weimer, Inc.	0.500000000%	0.000000%				
Richardson Oil Company	TBD - Title	0.000000%				
David M. Stevens	TBD - Title	0.000000%				

Unit Capitulation on Next Page

<u>Land Exhibit: Ridder Federal Com 201H</u> Section 10: W2W2, T20S-R34E, Lea Co., NM

Unit Capitulation	
Owner	WI
Read & Stevens, Inc.	61.42%
Jeanne Lea Miller	0.08%
Citation 1987-II Investment LP	7.50%
Stevens Oil and Gas, LLC	2.50%
Abby Corporation	3.13%
MRC Permian Co.	3.00%
Advance Energy Partners Hat Mesa LLC	2.50%
CBR Oil Properties, LLC	2.00%
First Century Oil	1.75%
Sandstone Properties	1.75%
Bernhardt Oil Corp	1.50%
Cross-N-Oil Co	1.25%
FISCO, Inc.	1.00%
Westway Petro Four	1.35%
Seegers Drilling Company	1.00%
NL Stevens III	0.50%
B&N Energy, LLC	0.25%
PBEX, LLC	0.13%
Jane S. Grimshaw	0.06%
Judy S. Ferreri	0.06%
Paul L. Sisk and Helen I. Sisk Charitable Trust	0.50%
Union Hill Oil & Gas Co., Inc.	0.50%
SNS Oil and Gas	0.56%
Thomas & Carolyn Beall	0.52%
Diamond Star Production Co. LLC	0.51%
Lincoln Oil and Gas	0.25%
Sharron Stone Trollinger Trust	0.50%
Tierra Encantada, LLC	0.50%
Sealy Hutch Cavin	0.25%
Turner Royalties	0.25%
Loveless land Holdings LLC	0.25%
Highland (Texas) Energy Co	0.50%
Hillier LLC	0.40%
Wood Family Non-Exempt Trust FBO James Ralph Wood, III	0.25%
Carolyn J Chester, Trustee of the Carolyn J Chester Trust dated 8/11/1995	0.25%
HM Investments Ltd	0.25%
Marjorie C Echols	0.13%
Laura K Read, LLC	0.06%
Pat Pruitt	0.06%
Jamie Dennis	0.06%
David K Henderson	0.06%
Scott Miller	0.08%
Andrea Miller Bunnett	0.08%
Lucinda Loveless	0.13%
Lucinda Loveless Revocable Trust	0.13%
Weimer, Inc.	0.25%
Richardson Oil Company	TBD- Title
David M. Stevens	TBD- Title



300 N. MARIENFELD STREET, SUITE 1000 MIDLAND, TX 79701

OFFICE 432.695.4222 **FAX** 432.695.4063

February 17, 2023

Via Certified Mail

Abby Corporation 145 Ocean Pines Terrace Jupiter, Florida 33477

RE: Riddler 3-10 Federal Com & Riddler 10 Federal Com – Well Proposals

Sections 3 & 10, T20S-R34E Lea County, New Mexico

To Whom It May Concern:

Permian Resources Operating, LLC, as operator for Read & Stevens, Inc. ("Permian"), hereby proposes the drilling and completion of the following seventeen (17) wells, the Riddler 3-10 and Riddler 10 Federal Com wells at approximate locations within Township 20 South, Range 34 East:

1. Riddler 3-10 Federal Com 111H - Northwest Pad

SHL: 280' FNL & 1,560' FWL (or at a legal location within Lot 3) of Section 3

BHL: 10' FSL & 330' FWL of Section 10 FTP: 100' FNL &330' FWL of Section 3 LTP: 100' FSL & 330' FWL of Section 10

TVD: Approximately 9,625' TMD: Approximately 19,910'

Proration Unit: Lot 4, SWNW, W2SW of Section 3 and W2W2 of 10 of T20S-R34E

Targeted Interval: 1st Bone Spring Total Cost: See attached AFE

2. Riddler 3-10 Federal Com 112H – Northwest Pad

SHL: 280' FNL & 1,650' FWL (or at a legal location within Lot 3) of Section 3

BHL: 10' FSL & 1,650' FWL of Section 10 FTP: 100' FNL & 1,650' FWL of Section 3 LTP: 100' FSL & 1,650' FWL of Section 10

TVD: Approximately 9,625' TMD: Approximately 19,910'

Proration Unit: Lot 3, SENW, E2SW of Section 3 and E2W2 of 10 of T20S-R34E

Targeted Interval: 1st Bone Spring Total Cost: See attached AFE

3. Riddler 3-10 Federal Com 113H - Northeast Pad

SHL: 250' FNL & 1,030' FEL (or at a legal location within Lot 1) of Section 3

BHL: 10' FSL & 2,310' FEL of Section 10 FTP: 100' FNL & 2,310' FEL of Section 3 LTP: 100' FSL & 2,310' FEL of Section 10

TVD: Approximately 9,645' TMD: Approximately 19,930'

Proration Unit: Lot 2, SWNE, W2SE of Section 3 and W2E2 of 10 of T20S-R34E

Targeted Interval: 1st Bone Spring Total Cost: See attached AFE

BEFORE THE OIL CONSERVATION DIVISION
Santa Fe, New Mexico
Exhibit No. A-3
Submitted by: Read & Stevens, Inc.
Hearing Date: June 1, 2023
Case No. 23530

4. Riddler 3-10 Federal Com 114H - Northeast Pad

SHL: 250' FNL & 997' FEL (or at a legal location within Lot 1) of Section 3

BHL: 10' FSL & 990' FEL of Section 10 FTP: 100' FNL & 990' FEL of Section 3 LTP: 100' FSL & 990' FEL of Section 10

TVD: Approximately 9,645' TMD: Approximately 19,930'

Proration Unit: Lot 1, SENE, E2SE of Section 3 and E2E2 of 10 of T20S-R34E

Targeted Interval: 1st Bone Spring Total Cost: See attached AFE

5. Riddler 3-10 Federal Com 121H - Northwest Pad

SHL: 280' FNL & 1,626' FWL (or at a legal location within Lot 3) of Section 3

BHL: 10' FSL & 330' FWL of Section 10 FTP: 100' FNL &330' FWL of Section 3 LTP: 100' FSL & 330' FWL of Section 10

TVD: Approximately 10,350' TMD: Approximately 20,635'

Proration Unit: Lot 4, SWNW, W2SW of Section 3 and W2W2 of 10 of T20S-R34E

Targeted Interval: 2nd Bone Spring Total Cost: See attached AFE

6. Ridder 3-10 Federal Com 122H - Northwest Pad

SHL: 280' FNL & 1,659' FWL (or at a legal location within Lot 3) of Section 3

BHL: 10' FSL & 990' FWL of Section 10 FTP: 100' FNL & 990' FWL of Section 3 LTP: 100' FSL & 990' FWL of Section 10

TVD: Approximately 10,000' TMD: Approximately 20,285'

Proration Unit: Lot 4, SWNW, W2SW of Section 3 and W2W2 of 10 of T20S-R34E

Targeted Interval: 2nd Bone Spring Total Cost: See attached AFE

7. Ridder 3-10 Federal Com 123H - Northwest Pad

SHL: 280' FNL & 1,692' FWL (or at a legal location within Lot 3) of Section 3

BHL: 10' FSL & 1,650' FWL of Section 10 FTP: 100' FNL & 1,650' FWL of Section 3 LTP: 100' FSL & 1,650' FWL of Section 10

TVD: Approximately 10,360' TMD: Approximately 20,655'

Proration Unit: Lot 3, SENW, E2SW of Section 3 and E2W2 of 10 of T20S-R34E

Targeted Interval: 2nd Bone Spring Total Cost: See attached AFE

8. Ridder 3-10 Federal Com 124H - Northwest Pad

SHL: 280' FNL & 1,725' FWL (or at a legal location within Lot 3) of Section 3

BHL: 10' FSL & 2,310' FWL of Section 10 FTP: 100' FNL & 2,310' FWL of Section 3 LTP: 100' FSL & 2,310' FWL of Section 10

TVD: Approximately 10,015' TMD: Approximately 20,300'

Proration Unit: Lot 3, SENW, E2SW of Section 3 and E2W2 of 10 of T20S-R34E

Targeted Interval: 2nd Bone Spring Total Cost: See attached AFE

9. Ridder 3-10 Federal Com 125H - Northeast Pad

SHL: 250' FNL & 964' FEL (or at a legal location within Lot 1) of Section 3

BHL: 10' FSL & 2,310' FEL of Section 10 FTP: 100' FNL & 2,310' FEL of Section 3 LTP: 100' FSL & 2,310' FEL of Section 10

TVD: Approximately 10,370' TMD: Approximately 20,655'

Proration Unit: Lot 2, SWNE, W2SE of Section 3 and W2E2 of 10 of T20S-R34E

Targeted Interval: 2nd Bone Spring Total Cost: See attached AFE

10. Ridder 3-10 Federal Com 126H - Northeast Pad

SHL: 250' FNL & 931' FEL (or at a legal location within Lot 1) of Section 3

BHL: 10' FSL & 1,650' FEL of Section 10 FTP: 100' FNL & 1,650' FEL of Section 3 LTP: 100' FSL & 1,650' FEL of Section 10

TVD: Approximately 10,045' TMD: Approximately 20,330'

Proration Unit: Lot 2, SWNE, W2SE of Section 3 and W2E2 of 10 of T20S-R34E

Targeted Interval: 2nd Bone Spring Total Cost: See attached AFE

11. Ridder 3-10 Federal Com 127H - Northeast Pad

SHL: 250' FNL & 898' FEL (or at a legal location within Lot 1) of Section 3

BHL: 10' FSL & 990' FEL of Section 10 FTP: 100' FNL & 990' FEL of Section 3 LTP: 100' FSL & 990' FEL of Section 10

TVD: Approximately 10,390' TMD: Approximately 20,675'

Proration Unit: Lot 1, SENE, E2SE of Section 3 and E2E2 of 10 of T20S-R34E

Targeted Interval: 2nd Bone Spring Total Cost: See attached AFE

12. Ridder 3-10 Federal Com 128H - Northeast Pad

SHL: 250' FNL & 865' FEL (or at a legal location within Lot 1) of Section 3

BHL: 10' FSL & 330' FEL of Section 10 FTP: 100' FNL & 330' FEL of Section 3 LTP: 100' FSL & 330' FEL of Section 10

TVD: Approximately 10,045' TMD: Approximately 20,330'

Proration Unit: Lot 1, SENE, E2SE of Section 3 and E2E2 of 10 of T20S-R34E

Targeted Interval: 2nd Bone Spring Total Cost: See attached AFE

13. Ridder 10 Federal Com 171H - South Pad

SHL: 185' FNL & 540' FWL (or at a legal location within unit letter D) of Section 10

BHL: 10' FSL & 990' FWL of Section 10 FTP: 100' FNL & 990' FWL of Section 10 LTP: 100' FSL & 990' FWL of Section 10

TVD: Approximately 10,505' TMD: Approximately 15,790'

Proration Unit: W2W2 of Section 10 of T20S-R34E Targeted Interval: 3rd Bone Spring Carb (Harkey)

Total Cost: See attached AFE

14. Ridder 10 Federal Com 172H - South Pad

SHL: 185' FNL & 672' FWL (or at a legal location within unit letter D) of Section 10

BHL: 10' FSL & 2,310' FWL of Section 10 FTP: 100' FNL & 2,310' FWL of Section 10 LTP: 100' FSL & 2,310' FWL of Section 10

TVD: Approximately 10,505' TMD: Approximately 15,790'

Proration Unit: E2W2 of Section 10 of T20S-R34E Targeted Interval: 3rd Bone Spring Carb (Harkey)

Total Cost: See attached AFE

15. Ridder 10 Federal Com 131H – South Pad

SHL: 185' FNL & 573' FWL (or at a legal location within unit letter D) of Section 10

BHL: 10' FSL & 330' FWL of Section 10 FTP: 100' FNL & 330' FWL of Section 10 LTP: 100' FSL & 330' FWL of Section 10

TVD: Approximately 10,910' TMD: Approximately 16,195'

Proration Unit: W2W2 of Section 10 of T20S-R34E

Targeted Interval: 3rd Bone Spring Total Cost: See attached AFE

16. Ridder 10 Federal Com 132H - South Pad

SHL: 185' FNL & 639' FWL (or at a legal location within unit letter D) of Section 10

BHL: 10' FSL & 1,650' FWL of Section 10 FTP: 100' FNL & 1,650' FWL of Section 10 LTP: 100' FSL & 1,650' FWL of Section 10

TVD: Approximately 10,910' TMD: Approximately 16,195'

Proration Unit: E2W2 of Section 10 of T20S-R34E

Targeted Interval: 3rd Bone Spring Total Cost: See attached AFE

17. Ridder 10 Federal Com 201H - South Pad

SHL: 185' FNL & 606' FWL (or at a legal location within unit letter D) of Section 10

BHL: 10' FSL & 990' FWL of Section 10 FTP: 100' FNL & 990' FWL of Section 10 LTP: 100' FSL & 990' FWL of Section 10

TVD: Approximately 10,980' TMD: Approximately 16,265'

Proration Unit: W2W2 of Section 10 of T20S-R34E

Targeted Interval: Wolfcamp XY Total Cost: See attached AFE

[Continued on Next Page]

The locations, TVDs, and targets are approximate and subject to change dependent on surface or subsurface issues encountered. These locations do fall within an approved potash drill island, so any surface changes remain subject to BLM approval. Permian is proposing to drill these wells under the modified terms of the 1989 AAPL Operating Agreement and a form of said Operating Agreement is enclosed. The Operating Agreement has the following general provisions:

- -100%/300%/300% non-consent provisions
- \$8,000/\$800 drilling and producing rates
- Permian Resources Operating, LLC named as Operator

Note that communitization agreements for each spacing unit shall be sent in a separate mailing.

Please indicate your election to participate in the drilling and completion of the proposed wells in the space provided below. Please sign and return one copy of this letter, a signed copy of the proposed AFE, and your geologic well requirements.

In the interest of time, should we not reach an agreement within thirty (30) days of the date of your receipt of this letter, Permian will apply to the New Mexico Oil Conservation Division for compulsory pooling of your interest into a spacing unit for the proposed well. If you do not wish to participate, Permian would be interested in acquiring your interest in the subject lands which is subject to further mutually agreeable negotiation.

Thank you for your time and consideration, if you have any questions at all, please don't hesitate to contact me at 432.400.1037 or by email at travis.macha@permianres.com

Respectfully,

Travis Macha

Senior Landman

Enclosures

[Elections on page to follow]

Riddler Federal Com Elections:

Well Elections:							
(Please indicate your responses in the spaces below)							
Well(s)	Elect to Participate	Elect to <u>NOT</u> Participate					
Riddler 3-10 Federal Com 111H							
Riddler 3-10 Federal Com 112H							
Riddler 3-10 Federal Com 113H							
Riddler 3-10 Federal Com 114H							
Riddler 3-10 Federal Com 121H							
Riddler 3-10 Federal Com 122H							
Riddler 3-10 Federal Com 123H							
Riddler 3-10 Federal Com 124H							
Riddler 3-10 Federal Com 125H							
Riddler 3-10 Federal Com 126H							
Riddler 3-10 Federal Com 127H							
Riddler 3-10 Federal Com 128H							
Riddler 10 Federal Com 171H							
Riddler 10 Federal Com 172H							
Riddler 10 Federal Com 131H							
Riddler 10 Federal Com 132H							
Riddler 10 Federal Com 201H							

Company Name (If Applicable):	
Ву:	
Printed Name:	
Date:	

Permian Resources Operating, LLC 300 N. Marienfeld St., Ste. 1000 Midland, TX 79701

DATE:	2.17.2023		PRIZATION FOR EXPENDI	AFE NO.:	1
VELL NAME:	Riddler 10 Federal Com 2	201H		FIELD:	Tonto; Wolfcamp
OCATION:	Section 10, T20S-R34E	20111		MD/TVD:	16,265' / 10,980'
COUNTY/STATE:	Lea County, New Mexico			LATERAL LENGTH:	5,000'
Permian WI:	Eca County, Ivew Mexico			DRILLING DAYS:	12.0
GEOLOGIC TARGET:	WCXY			COMPLETION DAYS:	11
	Drill a horizontal WCXY	well and complete wi		_	
REMARKS:	AL install cost				
DELANCED	T. COCTC	DRILLING COSTS	COMPLETION COSTS	PRODUCTION COSTS	TOTAL COSTS
INTANGIBL Land/Legal/Regulatory		42,823	-	37,500	\$ 80,323
Location, Surveys & Dan		208,858	13,099	2,500	224,456
Freight/Transportation		34,530	31,739	25,000	91,269
Rental - Surface Equipme Rental - Downhole Equipme		90,137 148,932	156,177 43,359	105,000	351,314 192,291
Rental - Living Quarters	· ·	34,860	39,498		74,358
0 Directional Drilling, Su	rveys	311,419	-	-	311,419
1 Drilling		546,520	-	-	546,520
.2 Drill Bits .3 Fuel & Power		72,628 136,978	525,669		72,628 662,647
4 Cementing & Float Equ	ip .	176,390	525,669	-	176,390
5 Completion Unit, Swab	•	-	-	15,000	15,000
6 Perforating, Wireline, S		-	285,024	-	285,024
7 High Pressure Pump Tr			89,374		89,374
8 Completion Unit, Swab O Mud Circulation System	·	76,276	106,201		106,201 76,276
1 Mud Logging	•	12,709	-		12,709
2 Logging/Formation Ev	aluation	5,271	6,046	-	11,316
23 Mud & Chemicals		262,330	317,684	10,000	590,014
24 Water 25 Stimulation		31,508	479,678 590,174	180,000	691,185 590,174
26 Stimulation Flowback &	Disp		88,165	130,000	218,165
28 Mud/Wastewater Disp	-	140,000	44,334	-	184,335
30 Rig Supervision / Engin		87,867	96,729	21,667	206,263
32 Drlg & Completion Ove	rhead	7,557	- E0 280	101 667	7,557
35 Labor 54 Proppant	•	111,184	50,380 910,040	101,667	263,231 910,040
95 Insurance	•	10,628	-	-	10,628
97 Contingency	•	-	17,705	3,833	21,538
99 Plugging & Abandonm		-	-	-	-
	TOTAL INTANGIBLES >	2,549,404	3,891,075	632,167	7,072,64
TANGIBLE	COSTS	DRILLING COSTS	COMPLETION COSTS	PRODUCTION COSTS	TOTAL COSTS
0 Surface Casing	\$	88,620	-	-	\$ 88,620
61 Intermediate Casing		249,606	-	-	249,606
62 Drilling Liner 63 Production Casing	•	498,104			498,104
64 Production Casing	•	498,104			498,104
65 Tubing	•	-		140,000	140,000
66 Wellhead		46,994	-	40,000	86,994
67 Packers, Liner Hangers		10,681	-	20,000	30,681
68 Tanks 69 Production Vessels		-	-	45,833 126,667	45,833 126,667
70 Flow Lines	•			66,667	66,667
71 Rod string	•	-	-	-	-
72 Artificial Lift Equipmen	ıt	-	-	90,000	90,000
73 Compressor				5,833	5,833
74 Installation Costs 75 Surface Pumps	•			61,667	61,667
6 Downhole Pumps	•	-	-	-	-
77 Measurement & Meter	installation	-	-	116,667	116,667
78 Gas Conditioning/Deh	· _	-	-	20.000	-
79 Interconnecting Facility 80 Gathering / Bulk Lines	riping	-	-	20,000	20,000
31 Valves, Dumps, Contro	llers .		-	108,333	108,333
32 Tank / Facility Contains		-	-	43,333	43,333
33 Flare Stack	•	-	-	16,667	16,667
84 Electrical / Grounding	D.4	-	-	50,000	50,000
35 Communications / SCA 36 Instrumentation / Safet		<u> </u>		36,667 833	36,667 833
oo mstrumentation/ Safety	TOTAL TANGIBLES >	894,004		989,167	1,883,17
	TOTAL COSTS >	3,443,408	3,891,075	1,621,334	8,955,81
		·		· ·	
PARED BY Permian Re	esources Operating, LLC:				
Drilling Engine	eer: PS				
Completions Engine					
Production Engine					
den Berger	IICAPPROVA				
ian Resources Operati					
Co-C	EO WH	Co-CI	EO IW	VP - Opera	
VD I 1 0. T -		VD C	,		CRM
VP - Land & Le	gal BG	VP - Geoscieno	SO		
OPERATING PARTY	IER APPROVAL:				
N OPERATING PARTN Company Nar		_	Working Interest (%):	_ Ta	x ID:



Riddler 3-10 and 10 - Chronology of Communication

February 17, 2023 – Well proposals, JOAs sent out.

February 21, 2023 – Correspondence with SNS Oil & Gas

February 22, 2023 – Correspondence with Bean Family LP (PR later purchases)

February 23, 2023 – Correspondence with Sandstone Properties

February 23, 2023 – Correspondence with Prospector LLC

February 24, 2023 – Correspondence with Sisk Charitable Trust

February 27, 2023 – Correspondence with Prospector LLC

March 1, 2023 – Correspondence with Chevron

March 1, 2023 – Correspondence with Stauss/Keay Family (PR later purchases)

March 1 & 2, 2023 – Correspondence with Sisk Charitable Trust

March 6, 2023 – Correspondence with Chevron

March 7, 2023 – Correspondence with Loveless Land Holdings

March 8, 2023 – Correspondence with Seegers Drilling Co.

March 8, 2023 – Correspondence with High Divide LLC

March 9, 2023 – Correspondence with Sisk Charitable Trust

March 9, 2023 – Correspondence with Sharron Trollinger

March 9, 2023 – Correspondence with Jane Grimshaw

March 9, 2023 – Correspondence with PBEX

March 10, 2023 - Coms Sent

March 11, 2023 – Correspondence with Jane Grimshaw

March 13, 2023 – Correspondence with Bean Family LP (PR later purchases)

March 14, 2023 – Correspondence with Loveless Land Holdings

BEFORE THE OIL CONSERVATION DIVISION
Santa Fe, New Mexico
Exhibit No. A-4
Submitted by: Read & Stevens, Inc.
Hearing Date: June 1, 2023
Case No. 235' \$

March 14, 2023 – Correspondence with DBH Partnership (PR later purchases)

March 17, 2023 – Correspondence with Pat Pruitt

March 17, 2023 – Correspondence with David Stevens

March 17, 2023 – Correspondence with Chevron

March 17, 2023 – Correspondence with Sealy Cavin

March 17, 2023 – Correspondence with Sunburst & CBR

March 19, 2023 - Correspondence with Stevens Oil & Gas, Larry Stevens, and FISCO

March 20, 2023 – Correspondence with DBH Partnership (PR later purchases)

March 22, 2023 – Correspondence with Chisholm Energy (Owned by Earthstone Energy)

March 22, 2023 - Correspondence with David Stevens

March 23, 2023 – Correspondence with Sandstone Properties

March 25, 2023 – Correspondence with Sisk Charitable Trust

March 27, 2023 – Correspondence with Chisholm Energy (Owned by Earthstone Energy)

March 28, 2023 - Correspondence with Weimer

March 30, 2023 – Correspondence with Sandstone Properties

April 11, 2023 – Correspondence with Bean Family LP (PR later purchases)

April 11, 2023 – Contacted Holland & Hart for pooling

April 11, 2023 – Correspondence with High Divide LLC

April 12, 2023 – Correspondence with SNS Oil & Gas

April 16, 2023 - Correspondence with Turner Royalties

April 25, 2023 - Correspondence with Highland (Texas)

April 26, 2023 – Correspondence with Sandstone Properties

April 29, 2023 - Correspondence with Stevens Oil & Gas, Larry Stevens, and FISCO

February 22-April 30 – Various phone calls with multiple a number of non-op owners

300 N. Marienfeld St., Suite 1000, Midland, Texas 79701 P: (432) 695-4222 | F: (432) 695-4063 www.ColgateEnergy.com May 2 & 3, 2023 – Correspondence with Cross N Oil

May 9, 2023 – Correspondence with High Divide LLC

May 15, 2023 – Correspondence with Joseph Cox – Contractual interest

May 2023 – PR Closes on acquisition of NM Western, Bean Family LP, Keay/Strauss Family, DHB Partnership.

STATE OF NEW MEXICO ENERGY, MINERALS AND NATURAL RESOURCES DEPARTMENT OIL CONSERVATION DIVISION

APPLICATION OF READ & STEVENS, INC. FOR COMPULSORY POOLING, LEA COUNTY, NEW MEXICO.

CASE NO. 23530

SELF-AFFIRMED STATEMENT OF IRA BRADFORD

1. My name is Ira Bradford. I work for Permian Resources Operating, LLC ("Permian") as a Geologist.

- 2. I have previously testified before the New Mexico Oil Conservation Division ("Division") as an expert witness in petroleum geology matters. My credentials as a petroleum geologist have been accepted by the Division and made a matter of record.
- 3. I am familiar with the application filed by Read & Stevens, Inc. ("Read & Stevens") in this case, and I have conducted a geologic study of the lands in the subject area.
 - Read & Stevens has targeted the Wolfcamp formation in this case. 4.
- 5. Read & Stevens Exhibit B-1 is a regional locator map that identifies the Riddler project area, in proximity to the Capitan Reef within the Delaware Basin, for the Wolfcamp horizontal spacing unit that is the subject of this application.
- 6. Read & Stevens Exhibit B-2 is a cross section location map for the proposed horizontal spacing unit ("Unit") within the Wolfcamp formation. The approximate wellbore paths for the proposed Riddler 10 Federal com 201H well is represented by a dashed line. Existing producing wells in the targeted interval are represented by solid lines. This map identifies the cross-section running from A-A' with the cross-section well names and a black line in proximity to the proposed well.

BEFORE THE OIL CONSERVATION DIVISION Santa Fe, New Mexico Exhibit No. B Submitted by: Read & Stevens, Inc. Hearing Date: June 1, 2023 Case No. 23530

Released to Imaging: 5/31/2023 8:16:25 AM

- 7. **Read & Stevens Exhibit B-3** is a Subsea Structure map on the Wolfcamp formation in TVD subsea with a contour interval of 50 feet. The map identifies the approximate wellbore path for the proposed well with a purple dashed line. It also identifies the location of the cross-section running from A-A' in proximity to the proposed well. The data points are indicated by red triangles. The map demonstrates the formation is gently dipping to the West/Southwest in this area. I do not observe any faulting, pinch-outs, or geologic impediments to developing the targeted interval with horizontal wells.
- 8. Read & Stevens Exhibit B-4 is a stratigraphic cross-section that I prepared displaying open-hole logs run over the Wolfcamp from the representative wells denoted from A to A'. For each well in the cross-section, the exhibit shows the following logs: gamma ray, resistivity, and porosity. The interval is labeled and marked. The logs in the cross-section demonstrate that the interval is continuous across the entire spacing unit.
- 9. In my opinion, standup orientation of the proposed well is the appropriate orientation for horizontal well development in this area because it is near perpendicular to the maximum horizontal stress of the area.
- 10. Based on my geologic study, the Wolfcamp formation underlying the subject area is suitable for development by horizontal wells and the acreage comprising the proposed spacing unit will contribute more-or-less equally to the production from the wellbore. I have not identified any geologic impediments to drilling horizontal wells in the area of the spacing unit proposed.
- 11. In my opinion, horizontal drilling will be the most efficient method to develop this acreage, to prevent the drilling of unnecessary wells, and to result in the greatest ultimate

Released to Imaging: 5/31/2023 8:16:25 AM

recovery, and that approving Read & Stevens's application will be in the best interest of conservation, the prevention of waste, and protection of correlative rights.

- 12. **Read & Stevens Exhibits B-1 through B-4** were either prepared by me or compiled under my direction and supervision.
- 13. I affirm under penalty of perjury under the laws of the State of New Mexico that the foregoing statements are true and correct. I understand that this self-affirmed statement will be used as written testimony in this case. This statement is made on the date next to my signature below.

Ira Bradford

Date

5/25/2023

Released to Imaging: 5/31/2023 8:16:25 AM

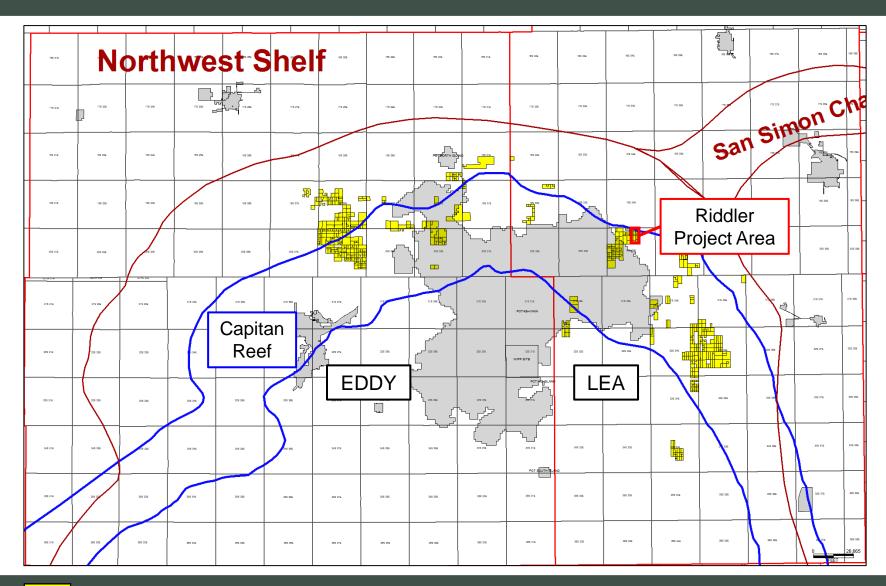
BEFORE THE OIL CONSERVATION DIVISION Santa Fe, New Mexico

Case No. 23530

Santa Fe, New Mexico
Exhibit No. B-1
Submitted by: Read & Stevens, Inc.
Hearing Date: June 1, 2023



Regional Locator Map Riddler 10 Fed Com

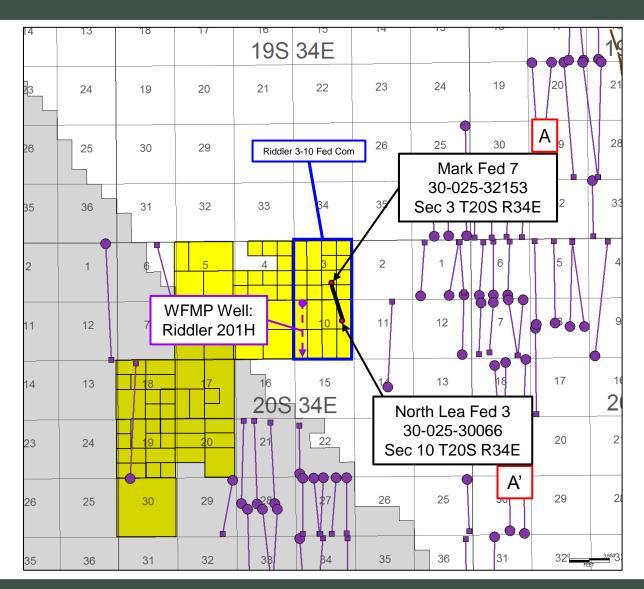


BEFORE THE OIL CONSERVATION DIVISION Santa Fe, New Mexico Exhibit No. B-2

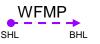
Submitted by: Read & Stevens, Inc. Hearing Date: June 1, 2023 Case No. 23530



Cross-Section Locator Map Riddler 10 Fed Com 201H



Proposed Wells



Producing Wells



Permian Resources



Riddler 10 Fed Com 201H

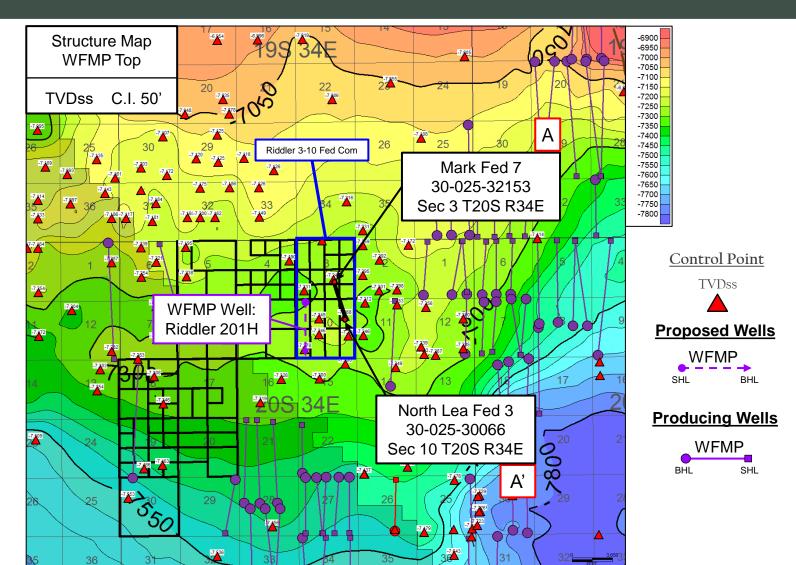
Wolfcamp – Structure Map

BEFORE THE OIL CONSERVATION DIVISION Santa Fe, New Mexico Exhibit No. B-3

Submitted by: Read & Stevens, Inc. Hearing Date: June 1, 2023 Case No. 23530







Permian Resources Riddler 10 Fed Com 201H

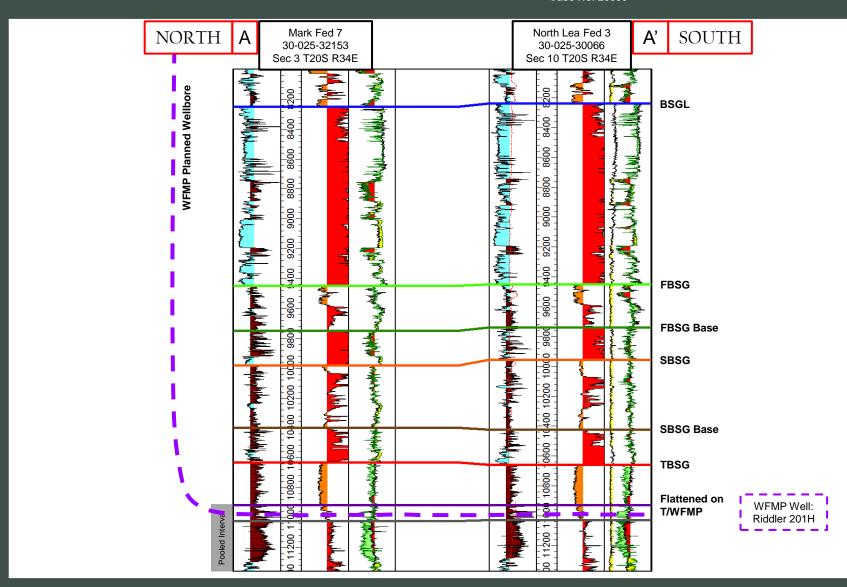
Stratigraphic Cross-Section A-A'

BEFORE THE OIL CONSERVATION DIVISION Santa Fe, New Mexico Exhibit No. B-4

Submitted by: Read & Stevens, Inc. Hearing Date: June 1, 2023 Case No. 23530







STATE OF NEW MEXICO ENERGY, MINERALS AND NATURAL RESOURCES DEPARTMENT OIL CONSERVATION DIVISION

APPLICATION OF READ & STEVENS, INC. FOR COMPULSORY POOLING, LEA COUNTY, NEW MEXICO.

CASE NO. 23530

SELF-AFFIRMED STATEMENT OF PAULA M. VANCE

- I am attorney in fact and authorized representative of Read & Stevens, Inc.,
 ("Read & Stevens"), the Applicant herein. I have personal knowledge of the matter addressed herein and am competent to provide this self-affirmed statement.
- 2. The above-referenced application and notice of the hearing on this application was sent by certified mail to the affected parties on the date set forth in the letter attached hereto.
- The spreadsheet attached hereto contains the names of the parties to whom notice was provided.
- 4. The spreadsheet attached hereto contains the information provided by the United States Postal Service on the status of the delivery of this notice as of May 24, 2023.
- 5. I caused a notice to be published to all parties subject to this compulsory pooling proceeding. An affidavit of publication from the publication's legal clerk with a copy of the notice publication is attached as Exhibit D.
- 6. I affirm under penalty of perjury under the laws of the State of New Mexico that the foregoing statements are true and correct. I understand that this self-affirmed statement will be used as written testimony in this case. This statement is made on the date next to my signature below.

5/30/2023 D. t.

Paula M. Vance

Date

BEFORE THE OIL CONSERVATION DIVISION
Santa Fe, New Mexico
Exhibit No. C
Submitted by: Read & Stevens, Inc.
Hearing Date: June 1, 2023
Case No. 23530



Paula M. Vance Associate Phone (505) 988-4421 Email pmvance@hollandhart.com

May 12, 2023

<u>VIA CERTIFIED MAIL</u> CERTIFIED RECEIPT REQUESTED

TO: ALL INTEREST OWNERS SUBJECT TO POOLING PROCEEDINGS

Re: Application of Read & Stevens, Inc. for Compulsory Pooling, Lea County,

New Mexico: Riddler 10 Federal Com #201H well

Ladies & Gentlemen:

This letter is to advise you that Read & Stevens, Inc. has filed the enclosed application with the New Mexico Oil Conservation Division. A hearing has been requested before a Division Examiner on June 1, 2023, and the status of the hearing can be monitored through the Division's website at https://www.emnrd.nm.gov/ocd/.

The hearing will be conducted on June 1, 2023, beginning at 8:15 a.m. Due to ongoing construction and associated space limitations at the Wendell Chino Building, Parties, Counsel for Parties, and the public are encouraged to attend/participate via the Webex Meeting platform. To participate in the electronic hearing, see the instructions posted on the OCD Hearings website: https://www.emnrd.nm.gov/ocd/hearing-info/.

You are not required to attend this hearing, but as an owner of an interest that may be affected by this application, you may appear and present testimony. Failure to appear at that time and become a party of record will preclude you from challenging the matter at a later date. Parties appearing in cases are required to file a Pre-hearing Statement four business days in advance of a scheduled hearing that complies with the provisions of NMAC 19.15.4.13.B.

If you have any questions about this matter, please contact Travis Macha at (432) 400-1037 or travis.macha@permianres.com.

Sincerely,

Paula M. Vance

ATTORNEY FOR READ & STEVENS, INC.

TrackingNo	ToName	DeliveryAddress	City	State	Zip	USPS_Status
						Your item was delivered to the front desk, reception area,
						or mail room at 12:26 pm on May 15, 2023 in ROSWELL,
9414811898765424680337	Sunburst Energy, LLC	400 N Pennsylvania Ave Ste 1000	Roswell	NM	88201-4780	NM 88201.
						Your item was delivered to an individual at the address at
9414811898765424680344	Joann E. Jensen Family Trust	1702 NW Ridge Rd	Ankeny	IA	50023-6704	11:51 am on May 16, 2023 in ANKENY, IA 50023.
						Your package will arrive later than expected, but is still on
9414811898765424680399	Chevron U.S.A., Inc.	6301 Deauville	Midland	TX	79706-2964	its way. It is currently in transit to the next facility.
						Your package will arrive later than expected, but is still on
9414811898765424680320	Western Oil Company, Inc.	1762 Queens Hwy	Carlsbad	NM	88220-9476	its way. It is currently in transit to the next facility.
						This is a reminder to arrange for redelivery of your item or
9414811898765424680368	Turner, Marion T.	21 Arroyo Hondo Trl	Santa Fe	NM	87508	your item will be returned to sender.
						Your item was returned to the sender at 1:27 pm on May
						16, 2023 in DALLAS, TX 75230 because the forwarding
9414811898765424680351	Seegers, Paul	12720 Hillcrest Rd Ste 530	Dallas	TX	75230-2000	order for this address is no longer valid.
						Your package will arrive later than expected, but is still on
9414811898765424680313	Richter, Glenda L.	9 Willowood St	Dallas	TX	75205-3829	its way. It is currently in transit to the next facility.
						Your item was picked up at the post office at 9:47 am on
9414811898765424680184	Prospector, LLC	PO Box 429	Roswell	NM	88202-0429	May 16, 2023 in ROSWELL, NM 88201.
						Your item was picked up at the post office at 4:25 pm on
9414811898765424680146	High Divide, LLC	5750 Swiss Ave	Dallas	TX	75214-4637	May 16, 2023 in DALLAS, TX 75214.
						Your item was picked up at the post office at 9:36 am on
9414811898765424680191	Cox, Joseph, et ux	1411 Churchill Ave	Wolfforth	TX	79382-3306	May 16, 2023 in WOLFFORTH, TX 79382.
						Your item was delivered to an individual at the address at
9414811898765424680108	Bunnett, Andrea Miller	4329 Glenwick Ln	Dallas	TX	75205-1034	4:34 pm on May 15, 2023 in DALLAS, TX 75205.
						Your item was delivered to an individual at the address at
9414811898765424680122	Bowtie Slash Energy, Inc.	3140 Kessler Pl	Roswell	NM	88201	1:24 pm on May 15, 2023 in ROSWELL, NM 88201.
						Your item was delivered to an individual at the address at
9414811898765424680160	Earthstone Permian LLC	1400 Woodloch Forest Dr Ste 300	The Wood	TX	77380-1197	1:31 pm on May 15, 2023 in SPRING, TX 77380.
						Your item was delivered at 1:37 pm on May 16, 2023 in
9414811898765424680153	Beall, Thomas M. & Carolyn	PO Box 3098	Midland	TX	79702-3098	MIDLAND, TX 79701.
	Wood Family Non-Exempt					Your item arrived at our USPS facility in OKLAHOMA CITY
	Trus FBO James Ralph					OK DISTRIBUTION CENTER on May 23, 2023 at 1:15 pm.
9414811898765424680115	Wood, III	7278 Lane Park Dr	Dallas	TX	75225-2470	The item is currently in transit to the destination.
						Your item was delivered to an individual at the address at
9414811898765424680672	Weimer, Inc.	6842 N Baltusrol Ln	Charlotte	NC	28210-7364	1:17 pm on May 16, 2023 in CHARLOTTE, NC 28210.
						Your item was delivered to an individual at the address at
9414811898765424680634	Union Hill Oil & Gas Co., Inc.	7712 Glenshannon Cir	Dallas	TX	75225-2054	4:17 pm on May 15, 2023 in DALLAS, TX 75225.
						Your package will arrive later than expected, but is still on
9414811898765424680689	Turner Royalties, LLC	1610 Wynkoop St Ste 200	Denver	СО	80202-1135	its way. It is currently in transit to the next facility.
						Your item was delivered to an individual at the address at
9414811898765424680696	Turner Royalties, LLC	16A Brass Horse Rd	Santa Fe	NM	87508	1:32 pm on May 18, 2023 in SANTA FE, NM 87508.

						Your item was picked up at the post office at 12:01 pm on
9414811898765424680603	Tierra Encantada, LLC	PO Box 811	Roswell	NM	88202-0811	May 16, 2023 in ROSWELL, NM 88201.
						Your package will arrive later than expected, but is still on
9414811898765424680627	Stevens, N.L., III	1000 Louisiana St Ste 3400	Houston	TX	77002-5011	its way. It is currently in transit to the next facility.
						Your package will arrive later than expected, but is still on
9414811898765424680665	Stevens, David M.	400 N Pennsylvania Ave Ste 940	Roswell	NM	88201-4779	its way. It is currently in transit to the next facility.
						Your item was delivered to an individual at the address at
9414811898765424680658	Stevens, David M.	3101 Diamond A Dr	Roswell	NM	88201-3420	1:52 pm on May 16, 2023 in ROSWELL, NM 88201.
						Your item was picked up at the post office at 1:43 pm on
9414811898765424680610	Stevens Oil & Gas, LLC	PO Box 3087	Roswell	NM	88202-3087	May 16, 2023 in ROSWELL, NM 88201.
	Sharron Stone Trollinger					Your item was delivered to an individual at the address at
9414811898765424680979	Trust	6026 Meadowcreek Dr	Dallas	TX	75248-5452	12:42 pm on May 16, 2023 in DALLAS, TX 75248.
						Your item was returned to the sender at 1:27 pm on May
						16, 2023 in DALLAS, TX 75230 because the forwarding
9414811898765424680986	Seegers Drilling Company	12720 Hillcrest Rd Ste 530	Dallas	TX	75230-2000	order for this address is no longer valid.
						Your item was delivered to an individual at the address at
9414811898765424680931	Seegers Drilling Company	14140 Midway Rd Ste 202	Dallas	TX	75244-3672	2:36 pm on May 16, 2023 in DALLAS, TX 75244.
						Your item was picked up at the post office at 10:54 am on
9414811898765424680993	Sealy Hutchings Cavin, Inc.	PO Box 1125	Roswell	NM	88202-1125	May 16, 2023 in ROSWELL, NM 88201.
						Your item was delivered to an individual at the address at
9414811898765424680900	Sandstone Properties, LLC	200 3rd St NW	Albuquerq	NM	87102-3334	2:43 pm on May 15, 2023 in ALBUQUERQUE, NM 87102.
						Your item was delivered to an individual at the address at
9414811898765424680924	Sandstone Properties, LLC	40 First Plaza Ctr NW Ste 601-N	Albuquerq	NM	87102-3355	12:26 pm on May 23, 2023 in ALBUQUERQUE, NM 87102.
						Your item was delivered to the front desk, reception area,
	S.N.S. Oil & Gas Properties,					or mail room at 1:18 pm on May 16, 2023 in ARDMORE,
9414811898765424680962	-	301 W Main St Ste 550	Ardmore	ОК	73401-6325	OK 73401.
	S.N.S. Oil & Gas Properties,					Your item was picked up at the post office at 10:34 am on
9414811898765424680917	Inc.	PO Box 2234	Ardmore	ОК	73402-2234	May 15, 2023 in ARDMORE, OK 73401.
	Richardson Oil Company,					Your item has been delivered to an agent for final delivery
9414811898765424680771	LLC	11886 Greenville Ave Ste 106	Dallas	TX	75243-3569	in DALLAS, TX 75243 on May 15, 2023 at 2:14 pm.
						This is a reminder to pick up your item before May 29,
						2023 or your item will be returned on May 30, 2023.
						Please pick up the item at the ROSWELL, NM 88202 Post
9414811898765424680733	Pruitt, Pat	PO Box 3422	Roswell	NM	88202-3422	Office.
						This is a reminder to pick up your item before May 29,
						2023 or your item will be returned on May 30, 2023.
0.44.404.4000765.42.46667.42	DDEV II.C	DO D. 10350	NATALLA A	T./	70702 7252	Please pick up the item at the MIDLAND, TX 79702 Post
9414811898765424680740	PBEA, LLC	PO Box 10250	Midland	TX	79702-7250	Office.

	Paul L Sisk and Helen I Sisk					
	Charitable Trust Charles W.					Your item was delivered to the front desk, reception area,
	Harris, Ruth Sowards, & Alva					or mail room at 10:21 am on May 15, 2023 in TULSA, OK
9414811898765424680795	Jo Eaton, Trustees	5319 S Lewis Ave Ste 110	Tulsa	OK	74105-6536	74105.
						Your package will arrive later than expected, but is still on
9414811898765424680702	MRC Permian Company	5400 Lbj Fwy Ste 1500	Dallas	TX	75240-1017	its way. It is currently in transit to the next facility.
						Your package will arrive later than expected, but is still on
9414811898765424680726	Miller, William C. deceased	8222 Douglas Ave Ste 570	Dallas	TX	75225-5936	its way. It is currently in transit to the next facility.
						We were unable to deliver your package at 11:33 am on
						May 15, 2023 in DALLAS, TX 75220 because the business
						was closed. We will redeliver on the next business day. No
9414811898765424680764	Miller, Scott	2626 Myrtle Springs Ave Ste 100	Dallas	TX	75220-2515	action needed.
						This is a reminder to arrange for redelivery of your item or
9414811898765424680757	Miller, Jeanne Lea	5817 Dexter Dr	Dallas	TX	75230-5090	your item will be returned to sender.
	Lucinda Loveless Revocable					Your package will arrive later than expected, but is still on
9414811898765424680719	Trust 12/21/2006	PO Box 8	Hobbs	NM	88241-0008	its way. It is currently in transit to the next facility.
						Your package will arrive later than expected, but is still on
9414811898765424680870	Loveless, Lucinda	1630 Vista Del Cerro	Las Cruces	NM	88007-8901	its way. It is currently in transit to the next facility.
						Your package will arrive later than expected, but is still on
9414811898765424680832	Loveless, Lucinda	PO Box 8	Hobbs	NM	88241-0008	its way. It is currently in transit to the next facility.
						Your package will arrive later than expected, but is still on
9414811898765424680887	Loveless Land Holdings, LLC	4023 Goodfellow Dr	Dallas	TX	75229-2811	its way. It is currently in transit to the next facility.
						USPS is now in possession of your item as of 11:42 am on
9414811898765424680849	Loveless Land Holdings, LLC	PO Box 12454	Dallas	TX	75225-0454	May 20, 2023 in DALLAS, TX 75225.
						Your item was returned to the sender at 8:24 am on May
						22, 2023 in ROSWELL, NM 88201 because the forwarding
9414811898765424680894	Lincoln Oil & Gas, LLC	701 Three Cross Dr	Roswell	NM	88201-7831	order for this address is no longer valid.
						Your item was picked up at the post office at 3:08 pm on
9414811898765424680801	Laura K. Read, LLC	PO Box 21622	Albuquerq	NM	87154-1622	May 23, 2023 in ALBUQUERQUE, NM 87111.
						Your item was delivered to an individual at the address at
9414811898765424680825	HM Investments, Ltd.	1433 Lincoln Pl	Carrollton	TX	75006-1406	1:46 pm on May 17, 2023 in CARROLLTON, TX 75006.
						Your item was delivered to an individual at the address at
9414811898765424680863	Hillier, LLC	6046 Azalea Ln	Dallas	TX	75230-3406	3:02 pm on May 15, 2023 in DALLAS, TX 75230.
	Highland Texas Energy					Your item has been delivered to an agent for final delivery
9414811898765424680856	Company	11886 Greenville Ave Ste 106	Dallas	TX	75243-3569	in DALLAS, TX 75243 on May 16, 2023 at 11:26 am.
						Your package will arrive later than expected, but is still on
9414811898765424680818	Grimshaw, Jane Scisson	4934 E 92nd St	Tulsa	ОК	74137-4020	its way. It is currently in transit to the next facility.
						Your package will arrive later than expected, but is still on
9414811898765424680276	FISCO Inc.	1000 Louisiana St Ste 3400	Houston	TX	77002-5011	its way. It is currently in transit to the next facility.

						Your item arrived at our USPS facility in OKLAHOMA CITY
						OK DISTRIBUTION CENTER on May 23, 2023 at 10:45 am.
9414811898765424680238	Echols, Marjorie C. deceased	10320 Stone Canyon Rd Unit 1068	Dallas	TX	75230-4833	The item is currently in transit to the destination.
	Diamond Star Production	,				Your item was delivered to an individual at the address at
9414811898765424680283	Company, LLC	13660 Deering Ln	Moorpark	CA	93021-2845	2:34 pm on May 17, 2023 in MOORPARK, CA 93021.
						Your item was delivered to an individual at the address at
9414811898765424680245	DHB Partnership	8144 Walnut Hill Ln unit 982-51	Dallas	TX	75231-4388	10:31 am on May 15, 2023 in DALLAS, TX 75231.
						Your package will arrive later than expected, but is still on
9414811898765424680290	Dennis, Jamie	PO Box 1518	Roswell	NM	88202-1518	its way. It is currently in transit to the next facility.
						Your item was delivered to an individual at the address at
9414811898765424680221	Cross-N-Oil Company	604 Crossen Ranch Ln	Gainesville	TX	76240-8035	2:44 pm on May 15, 2023 in GAINESVILLE, TX 76240.
						Your item was picked up at the post office at 9:16 am on
9414811898765424680214	CBR Oil Properties LLC	PO Box 1518	Roswell	NM	88202-1518	May 15, 2023 in ROSWELL, NM 88201.
	Carolyn J. Chester Trust					
	dated 8/11/199 Carolyn J.					Your package will arrive later than expected, but is still on
9414811898765424682577	Chester, Trustee	20214 Stormy Pine Ln	Spring	TX	77379-2715	its way. It is currently in transit to the next facility.
						Your item was delivered to an individual at the address at
9414811898765424682584	Bunnett, Andrea Miller	4329 Glenwick Ln	Dallas	TX	75205-1034	4:34 pm on May 15, 2023 in DALLAS, TX 75205.
						Your item was delivered to an individual at the address at
9414811898765424682546	Bernhardt Oil Corporation	12170 Jaycie Cir	Midwest C	ОК	73130-8459	11:10 am on May 15, 2023 in OKLAHOMA CITY, OK 73130.
						This is a reminder to arrange for redelivery of your item or
9414811898765424682591	Beall, Thomas M. & Carolyn	1414 Country Club Dr	Midland	TX	79701-5713	your item will be returned to sender.
						Your item was delivered to the front desk, reception area,
						or mail room at 4:25 pm on May 19, 2023 in LOS GATOS,
9414811898765424682508	B&N Energy, LLC	PO Box 1277	Los Gatos	CA	95031	CA 95030.
						Your item was delivered to the front desk, reception area,
	Advance Energy Partners					or mail room at 3:54 pm on May 15, 2023 in HOUSTON,
9414811898765424682522	Hat Mesa, LLC	11490 Westheimer Rd Ste 950	Houston	TX	77077-6841	TX 77077.
						This is a reminder to arrange for redelivery of your item or
9414811898765424682553	Abby Corporation	500 N Main St Ste 827	Roswell	NM	88201-4771	your item will be returned to sender.
						Your item was delivered to an individual at the address at
9414811898765424682515	Abby Corporation	145 Ocean Pines Ter	Jupiter	FL	33477-9670	12:52 pm on May 17, 2023 in JUPITER, FL 33477.

Affidavit of Publication

STATE OF NEW MEXICO COUNTY OF LEA

I, Daniel Russell, Publisher of the Hobbs News-Sun, a newspaper published at Hobbs, New Mexico, solemnly swear that the clipping attached hereto was published in the regular and entire issue of said newspaper, and not a supplement thereof for a period of 1 issue(s).

> Beginning with the issue dated May 17, 2023 and ending with the issue dated May 17, 2023.

Publisher

Sworn and subscribed to before me this 17th day of May 2023.

Business Manager

My commission expires January 29, 2027

(Seal) STATE OF NEW MEXICO NOTARY PUBLIC

GUSSIE RUTH BLACK COMMISSION # 1087526 COMMISSION EXPIRES 01/29/2027

This newspaper is duly qualified to publish legal notices or advertisements within the meaning of Section 3, Chapter 167, Laws of 1937 and payment of fees for said

LEGAL NOTICE May 17, 2023

STATE OF NEW MEXICO
ENERGY, MINERALS AND NATURAL RESOURCES DEPARTMENT
OIL CONSERVATION DIVISION
SANTA FE, NEW MEXICO

The State of New Mexico, Energy Minerals and Natural Resources Department, Oil Conservation Division ("Division") hereby gives notice that the Division will hold public hearings before a hearing examiner on the following case. The hearing will be conducted remotely on Thursday, June 1, 2023, beginning at 8:15 a.m. To participate in the electronic hearing, see the instructions posted below. The docket may be viewed at https://www.emnrd.nm.gov/ocd/hearing-info/ or obtained from Marlene Salvidrez, at Marlene.Salvidrez@emnrd.nm.gov. Documents filed in the case may be viewed at https://ocdimage.emnrd.nm.gov/lmaging/Default.aspx. If you are an individual with a disability who needs a reader, amplifier, qualified sign language interpreter, or other form of auxiliary aid or service to attend or participate in a hearing, contact Marlene Salvidrez at Marlene.Salvidrez@emnrd.nm.gov, or the New Mexico Relay Network at 1-800-659-1779, no later than May 22, 2023.

Persons may view and participate in the hearings through the following link:

https://nmemnrd.webex.com/nmemnrd/j.php?MTID=ma6ae23341387d744a0ac0dd42666b517 Webinar number: 2487 125 5805

Join by video system: 24871255805@nmemnrd.webex.com You can also dial 173.243.2.68 and enter your webinar number

Join by phone: 1-844-992-4726 United States Toll Free +1-408-418-9388 United States Toll Access code: 2487 125 5805

Panelist password: SVkzTp8GF43 (78598784 from phones and video systems)

STATE OF NEW MEXICO TO: All named parties and persons having any right, title, interest or claim in the following case and notice to the public.

(NOTE: All land descriptions herein refer to the New Mexico Principal Meridian whether or not so stated.)

To: All interest owners subject to pooling proceedings, including: Abby Corporation; Advance Energy Partners Hat Mesa, LLC; B&N Energy, LLC; Beall, Thomas M. & Carolyn, their heirs and devisees; Bernhardt Oil Corporation; Bunnett, Andrea Miller, her heirs and devisees; Carolyn J. Chester Trust dated 8/11/1995; CBR Oil Properties LLC; Cross-N-Oil Company; Dennis, Jamie, his or her heirs and devisees; DHB Partnership; Diamond Star Production Company, LLC; Echols, Marjorie C. (deceased), her heirs and devisees; FISCO Inc.; Grimshaw, Jane Scisson, her heirs and devisees; Highland Texas Energy Company; Hillier, LLC; HM Investments, Ltd.; Laura K. Read, LLC; Lincoln Oil & Gas, LLC; Loveless Laund Holdings, LLC; Loveless, Lucinda, her heirs and devisees; Lucinda Loveless Revocable Trust 12/21/2006; Miller, Jeanne Lea, her heirs and devisees; Miller, Scott, his heirs and devisees; Miller, William C. (deceased), his heirs and devisees; MRC Permian Company; Paul L. Sisk and Helen I. Sisk Charitable Trust Charles W. Harris, Ruth Sowards, & Alva Jo Eaton, Trustees; PBEX, LLC; Pruitt, Pat, his or her heirs and devisees; Richardson Oil Company, LLC; S.N.S. Oil & Gas Properties, Inc.; Sandstone Properties, LLC; Seally Hutchings Cavin, Inc.; Seegers Drilling Company; Sharron Stone Trollinger Trust; Stevens Oil & Gas, LLC; Stevens, David M., his heirs and devisees; Stevens, N.L., III, his heirs and devisees; Tierra Encantada, LLC; Turner Royalties, LLC; Union Hill Oil & Gas Co., Inc.; Weimer, Inc.; Wood Family Non-Exempt Trust FBO James Ralph Wood, Ill James Ralph Wood, Ill, Sole Trustee; Earthstone Permian LLC; Bowtie Slash Energy, Inc.; Bunnett, Andrea Miller, her heirs and devisees; Cox, Joseph, et ux, their heirs and devisees; High Divide, LLC; Prospector, LLC; Richter, Glenda L., her heirs and devisees; Seegers, Paul, his heirs and devisees; Turner, Marion T., her heirs and devisees; Western Oil Company, Inc.; Chevron U.S.A., Inc.; Joann E. Jensen Family Trust; and Sunburst Energy, LLC.

Case No. 23530: Application of Read & Stevens, Inc. for Compulsory Pooling, Lea County, New Mexico. Applicant in the above-styled cause seeks an order pooling all uncommitted interests in the Wolfcamp (oil) formation underlying a standard 160-acre, more or less, horizontal well spacing unit comprised of the W/2 W/2 of Section 10, Township 20 South, Range 34 East, NMPM, Lea County, New Mexico. Said unit will be initially dedicated to the proposed Riddler 10 Federal Com 201H well, to be horizontally drilled from a surface location in the NW/4 NW/4 (Unit D) of Section 10 to a bottom hole location in the SW/4 SW/4 (Unit M) of Section 10. Also, to be considered will be the cost of drilling and completing the well and the allocation of the cost thereof, actual operating costs and charges for supervision, designation of Permian Resources Operating, LLC as operator of the well, and a 200% charge for risk involved in drilling said well. Said area is located approximately 25 miles southwest of Hobbs, New Mexico.

67100754

00278694

HOLLAND & HART LLC PO BOX 2208 SANTA FE, NM 87504-2208

BEFORE THE OIL CONSERVATION DIVISION
Santa Fe, New Mexico
Exhibit No. D
Submitted by: Read & Stevens, Inc.
Hearing Date: June 1, 2023
Case No. 23530