APPLICATION OF STEWARD ENERGY II, LLC FOR COMPULSORY POOLING, LEA COUNTY, NEW MEXICO

CASE NO. 23577

HEARING EXHIBITS

Compulsory Pooling Checklist

Exhibit A	Self-Affirmed Statement of Taylor Warren
A-1	Application & Proposed Notice of Hearing
A-2	C-102
A-3	Plat of Tracts, Tract Ownership, Applicable Lease Numbers, Pooled Parties, Unit Recapitulation
A-4	Sample Well Proposal Letter and AFE
A-5	Chronology of Contact
Exhibit B	Self-Affirmed Statement of Shane Seals
B-1	Location Map, Subsea Structure Map, Gunbarrel Diagram
B-2	Stratigraphic Cross-Section
Exhibit C	Self-Affirmed Statement of Dana S. Hardy
C-1	Sample Notice Letter to All Interested Parties
C-2	Chart of Notice to All Interested Parties
C-3	Copies of Certified Mail Receipts and Returns
C-4	Affidavit of Publication for June 6, 2023

COMPULSORY POCEING APPLICATION CHECKLIST

Page 2 of 48

ALL INFORMATION IN THE APPLI	CATION MUST BE SUPPORTED	BY SIGNED AFFIDAVITS

Case: 23577	APPLICANT'S RESPONSE
Date	July 6, 2023
Applicant	Steward Energy II, LLC
Designated Operator & OGRID (affiliation if applicable)	OGRID No. 371682
Applicant's Counsel:	Hinkle Shanor LLP
Case Title:	Application of Steward Energy II, LLC for Compulsory Pooling, Lea County, New Mexico.
Entries of Appearance/Intervenors:	None
Well Family	Vince
Formation/Pool	
Formation Name(s) or Vertical Extent:	San Andres
Primary Product (Oil or Gas):	Oil
Pooling this vertical extent:	San Andres
Pool Name and Pool Code:	Bronco; San Andres, South Pool (Code 7500)
Well Location Setback Rules:	Statewide
Spacing Unit	
Type (Horizontal/Vertical)	Horizontal
Size (Acres)	479.62-acres
Building Blocks:	quarter-quarter
Orientation:	North/South
Description: TRS/County	W/2 of Section 2 and the NW/4 of Section 11, Township 13 South, Range 38 East, Lea County
Standard Horizontal Well Spacing Unit (Y/N), If No, describe and is approval of non-standard unit requested in this application?	Yes
Other Situations	
Depth Severance: Y/N. If yes, description	No
Proximity Tracts: If yes, description	Yes. The completed interval of the Vince Federal 5H well will be located within 330' of the quarter-quarter section line separating the W/2 W/2 and E/2 W/2 of Section 2 and the W/2 NW/4 and E/2 NW/4 of Section 11 to allow for the creation of a 479.62-acre standard spacing unit.
Proximity Defining Well: if yes, description	Vince Federal 5H
Applicant's Ownership in Each Tract	Exhibit A-3
Well(s)	
Name & API (if assigned), surface and bottom hole location, footages, completion target, orientation, completion status (standard or non-standard)	Add wells as needed
Well #1	Vince Federal 5H (API #) SHL: 1001' FSL & 1248' FWL (Unit M), Section 35, T12S, R38E BHL: 2540' FNL & 1224' FWL (Unit E), Section 11, T13S, R38E Completion Target: San Andres (Approx. 5,300' TVD)
Horizontal Well First and Last Take Points	Exhibit A-2
Completion Target (Formation, TVD and MD)	Exhibit A-4
AFE Capex and Operating Costs	

- Pressing d by QCD+ 6/20/2022 2:40:10 DM	Daga 2	of 1
Dr.RKKgiseddwigGr.Pk/6/Add2023 2:40:18 PM	\$7,000.00 Page 3)J 4
Production Supervision/Month \$	\$700.00	ı
Justification for Supervision Costs	Exhibit A	l
Requested Risk Charge	200%	ı
Notice of Hearing		1
Proposed Notice of Hearing	Exhibit A-1	I
Proof of Mailed Notice of Hearing (20 days before hearing)	Exhibit C-1, Exhibit C-2, Exhibit C-3	ı
Proof of Published Notice of Hearing (10 days before hearing)	Exhibit C-4	I
Ownership Determination		ı
Land Ownership Schematic of the Spacing Unit	Exhibit A-3	ı
Tract List (including lease numbers and owners)	Exhibit A-3	ı
If approval of Non-Standard Spacing Unit is requested, Tract List (including lease numbers and owners) of Tracts subject to notice		ı
requirements.	N/A	ı
Pooled Parties (including ownership type)	Exhibit A-3	I
Unlocatable Parties to be Pooled	N/A	I
Ownership Depth Severance (including percentage above & below)	N/A	I
Joinder		I
Sample Copy of Proposal Letter	Exhibit A-4	ı
List of Interest Owners (ie Exhibit A of JOA)	Exhibit A-3	l
Chronology of Contact with Non-Joined Working Interests	Exhibit A-5	l
Overhead Rates In Proposal Letter	Exhibit A-4	ı
Cost Estimate to Drill and Complete	Exhibit A-4	ı
Cost Estimate to Equip Well	Exhibit A-4	ı
Cost Estimate for Production Facilities	Exhibit A-4	ı
Geology		ı
Summary (including special considerations)	Exhibit B	ı
Spacing Unit Schematic	Exhibit B-1	ı
Gunbarrel/Lateral Trajectory Schematic	Exhibit B-1	ı
Well Orientation (with rationale)	Exhibit B	ı
Target Formation	Exhibit B	ı
HSU Cross Section	Exhibit B-2	ı
Depth Severance Discussion	N/A	I
Forms, Figures and Tables		ı
C-102	Exhibit A-2	ı
Tracts	Exhibit A-3	l
Summary of Interests, Unit Recapitulation (Tracts)	Exhibit A-3	ı
General Location Map (including basin)	Exhibit B-1	ı
Well Bore Location Map	Exhibit B-1	ı
Structure Contour Map - Subsea Depth	Exhibit B-1	l
Cross Section Location Map (including wells)	Exhibit B-1	ı
Cross Section (including Landing Zone)	Exhibit B-2	ı
Additional Information		i

Spreamed In Oas Dipulled 2023 2:40:18 PM	N/A	Page 4 of
CERTIFICATION: I hereby certify that the information provide	d in this checklist is complete and accurate.	
Printed Name (Attorney or Party Representative):	Dana S. Hardy	
Signed Name (Attorney or Party Representative):	/s/ Dana S. Hardy	
Date:		6/30/2023

APPLICATION OF STEWARD ENERGY II, LLC FOR COMPULSORY POOLING, LEA COUNTY, NEW MEXICO

CASE NO. 23577

SELF-AFFIRMED STATEMENT OF TAYLOR WARREN

- 1. I am a land manager with Steward Energy II, LLC ("Steward"). I am over the age of 18, have personal knowledge of the matters addressed herein, and am competent to provide this Self-Affirmed Statement, I have previously testified before the New Mexico Oil Conservation Division ("Division") and my credentials as an expert in petroleum land matters were accepted and made a matter of record.
- 2. I am familiar with the land matters involved in the above-referenced case. Copies of Steward's Application and proposed hearing notice are attached as **Exhibit A-1**.
- 3. None of the parties proposed to be pooled in this case indicated opposition to this matter proceeding by affidavit, therefore I do not expect any opposition at hearing.
- 4. Steward seeks an order pooling all uncommitted interests in the Bronco; San Andres, South Pool (Code 7500) within the San Andres formation underlying a 479.62-acre, more or less, standard horizontal spacing unit comprised of the W/2 of Section 2 and the NW/4 of Section 11, Township 13 South, Range 38 East, Lea County, New Mexico ("Unit").
- 5. The Unit will be dedicated to the **Vince Federal 5H** well ("Well"), which will be horizontally drilled from a surface hole location in the SW/4 SW/4 (Unit M) of Section 35, Township 12 South, Range 38 East, to a bottom hole location in the SW/4 NW/4 (Unit E) of Section 11, Township 13 South, Range 38 East.
 - 6. The completed interval of the Well will be orthodox.

Steward Energy II, LLC Case No. 23577 Exhibit A

- 7. The completed interval of the Well will be located within 330' of the quarter-quarter section line separating the W/2 W/2 and E/2 W/2 of Section 2 and the W/2 NW/4 and E/2 NW/4 of Section 11 to allow for the creation of a 479.62-acre standard horizontal spacing unit.
 - 8. **Exhibit A-2** contains the C-102 for the Well.
- 9. **Exhibit A-3** contains a plat identifying ownership by tract in the Unit. This exhibit also includes any applicable lease numbers, a unit recapitulation, and the interests Steward seeks to pool highlighted in yellow.
- 10. Steward located an address for each party it seeks to pool, but it is unclear whether each address is valid since some of the hearing notice letters were returned as undeliverable. As discussed below, Steward conducted extensive research to locate the parties it seeks to pool.
- 11. With respect to Steward's efforts to locate parties, Steward conducted a diligent search of all relevant county public records, phone directors and computer databases a landman in the normal course of business would search. Over the course of several years since leasing activity began, the lease broker, Shaw Interests, Inc., and our in-house Landman, Cooper Newlan, each conducted their own diligent searches, and worked in conjunction, to locate unlocatable parties. Each used https://www.google.com/ to obtain as many details as possible prior to conducting searching on websites that included the following:

https://accurint.com/ (a Lexis-Nexis paid subscription search service)

https://www.ancestry.com/

https://www.familysearch.org/en/

https://www.findagrave.com/

https://www.legacy.com/

https://www.newspapers.com/

https://www.whitepages.com/

- 12. Shaw Interests, Inc. sent correspondence and lease offer packages to confirmed and prospective addresses. Additionally, telephone calls were made in an attempt to reach the relatives/heirs.
- 13. **Exhibit A-4** contains a sample well proposal letter and AFE sent to working interest owners for the Well. The estimated costs reflected on the AFE are fair and reasonable and comparable to the cost of other wells of similar depth and length drilled in the subject formation in the area.
- 14. In my opinion, Steward made a good-faith effort to reach voluntary joinder of uncommitted interests in the Well as indicated by the chronology of contact described in **Exhibit A-5**.
- 15. Steward requests overhead and administrative rates of \$7,000.00 per month while the Well is being drilled and \$700.00 per month while the Well is producing. These rates are fair and are comparable to the rates charged by Steward and other operators in the vicinity.
- 16. The attached exhibits were either prepared by me or under my supervision or were compiled from company business records.
- 17. In my opinion, the granting of Steward's application would serve the interests of conservation, the protection of correlative rights, and the prevention of waste.
- 18. I understand this Self-Affirmed Statement will be used as written testimony in this case. I affirm that my testimony above is true and correct and is made under penalty of perjury under the laws of the State of New Mexico. My testimony is made as of the date handwritten next to my signature below.

06/27/2023

Date

APPLICATION OF STEWARD ENERGY II, LLC FOR COMPULSORY POOLING, LEA COUNTY, NEW MEXICO

CASE NO. 23577

APPLICATION

Pursuant to NMSA 1978, § 70-2-17, Steward Energy II, LLC (OGRID No. 371682) ("Applicant") applies for an order pooling all uncommitted mineral interests in the San Andres formation underlying a 479.62-acre, more or less, standard horizontal spacing unit comprised of the W/2 of Section 2 and the NW/4 of Section 11, Township 13 South, Range 38 East, Lea County, New Mexico ("Unit"). In support of its application, Steward states the following:

- 1. Applicant is a working interest owner in the Unit and has the right to drill wells thereon.
- 2. The Unit will be dedicated to the **Vince Federal 5H** well, to be drilled from a surface hole location in the SW/4 SW/4 (Unit M) of Section 35, Township 12 South, Range 38 East, to a bottom hole location in the SW/4 NW/4 (Unit E) of Section 11, Township 13 South, Range 38 East.
 - 3. The completed interval of the Well will be orthodox.
- 4. The completed interval of the Well will be located within 330' of the quarter-quarter section line separating the W/2 W/2 and E/2 W/2 of Section 2 and the W/2 NW/4 and E/2 NW/4 of Section 11 to allow for the creation of a 479.62-acre standard horizontal spacing unit.
- 5. Applicant has undertaken diligent, good-faith efforts to obtain voluntary agreements from all interest owners to participate in the drilling of the Well but has been unable to obtain voluntary agreements from all interest owners.

Steward Energy II, LLC Case No. 23577 Exhibit A-1

- 6. The pooling of uncommitted interests will avoid the drilling of unnecessary wells, prevent waste, and protect correlative rights.
- 7. In order to allow Applicant to obtain its just and fair share of the oil and gas underlying the subject lands, all uncommitted interests in the Unit should be pooled and Applicant should be designated the operator of the Well and Unit.

WHEREFORE, Applicant requests that this application be set for hearing before an Examiner of the Oil Conservation Division on July 6, 2023, and, after notice and hearing as required by law, the Division enter an order:

- A. Pooling all uncommitted interests in the Unit;
- B. Approving the Well in the Unit;
- C. Designating Applicant as operator of the Unit and the Well to be drilled thereon;
- D. Authorizing Applicant to recover its costs of drilling, equipping and completing the
 Well;
- E. Approving the actual operating charges and costs of supervision while drilling and after completion, together with a provision adjusting the rates pursuant to the COPAS accounting procedures; and
- F. Imposing a 200% penalty for the risk assumed by Applicant in drilling and completing the Well against any working interest owner who does not voluntarily participate in the drilling of the Well.

Respectfully submitted,

HINKLE SHANOR LLP

/s/ Dana S. Hardy

Dana S. Hardy

Jaclyn M. McLean Yarithza Peña P.O. Box 2068 Santa Fe, NM 87504-2068 Phone: (505) 982-4554 dhardy@hinklelawfirm.com jmclean@hinklelawfirm.com ypena@hinklelawfirm.com Counsel for Steward Energy II, LLC Application of Steward Energy II, LLC for Compulsory Pooling, Lea County, New Mexico. Applicant seeks an order pooling all uncommitted mineral interests in the San Andres formation underlying a 479.62-acre, more or less, standard horizontal spacing unit comprised of the W/2 of Section 2 and the NW/4 of Section 11, Township 13 South, Range 38 East, Lea County, New Mexico ("Unit"). The Unit will be dedicated to the Vince Federal 5H well ("Well"), to be drilled from a surface hole location in the SW/4 SW/4 (Unit M) of Section 35, Township 12 South, Range 38 East, to a bottom hole location in the SW/4 NW/4 (Unit E) of Section 11, Township 13 South, Range 38 East. The completed interval of the Well will be orthodox. The completed interval of the Well will be located within 330' of the quarter-quarter section line separating the W/2 W/2 and E/2 W/2 of Section 2 and the W/2 NW/4 and E/2 NW/4 of Section 11 to allow for the creation of a 480-acre standard horizontal spacing unit. Also to be considered will be the cost of drilling and completing the Well and the allocation of the cost, the designation of Applicant as the operator of the Well, and a 200% charge for the risk involved in drilling and completing the Well. The Well is located approximately 14.5 miles SE of Tatum, New Mexico.

District II

District III

District IV

Phone: (575) 393-6161 Fax: (575) 393-0720

ne: (575) 748-1283 Fax: (575) 748-9720

1000 Rio Brazos Road, Aztec, NM 87410 Phone: (505) 334-6178 Fax: (505) 334-6170

Phone: (505) 476-3460 Fax: (505) 476-3462

State of New Mexico Energy, Minerals & Natural Resources Department

OIL CONSERVATION DIVISION 1220 South St. Francis Dr. Santa Fe, NM 87505

Form C-102 Revised August 1, 2011 Submit one copy to appropriate

☐ AMENDED REPORT

District Office

WELL LOCATION AND ACREAGE DEDICATION PLAT

	WEEL EGENTION AND MERCHAGE BEDICATION I EAT							
API Number		Pool Code 7500	Bronco; San Andres, South Pool					
Property Code		Property VINCE	Well Number #5H					
OGRID No. 371682		Operator Name STEWARD ENERGY II, LLC		Elevation 3792'				

 Surface Location

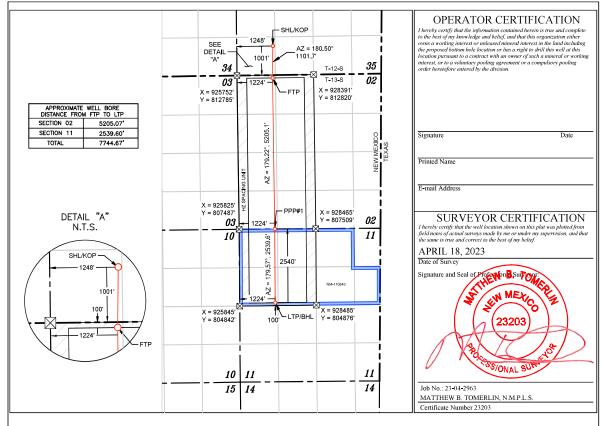
 UL or lot no.
 Section
 Township
 Range
 Lot Idn
 Feet from the
 North/South line
 Feet from the
 East/West line
 County

 M
 35
 12 S
 38 E
 1001
 SOUTH
 1248
 WEST
 LEA

Bottom Hole Location If Different From Surface

UL or lot no.	Section	Township	Range	Lot Idn	Feet from the	North/South line	Feet from the	East/West line	County
E	11	13 S	38 E		2540	NORTH	1224	WEST	LEA
Dedicated Acres	Joint or	Infill	Consolidation Co	de O	rder No.		•		
479.62									

No allowable will be assigned to this completion until all interests have been consolidated or a non-standard unit has been approved by the division



ı	NAD 83 (SHL/KOP)
ı	LATITUDE = 33.230712°
ı	LONGITUDE = -103.072158°
ı	NAD 27 (SHL/KOP)
ı	LATITUDE = 33.230605°
ı	LONGITUDE = -103.071659°
ı	STATE PLANE NAD 83 (N.M. EAST)
ı	N: 813803.27' E: 926987.34'
ı	STATE PLANE NAD 27 (N.M. EAST)
ı	N; 813740,15' E; 885811,48'

NAD 83 (FTP)
LATITUDE = 33,227685°
LONGITUDE = -103.072233°
NAD 27 (FTP)
LATITUDE = 33.227578°
LONGITUDE = -103.071734°
STATE PLANE NAD 83 (N.M. EAST)
N: 812701.60' E: 926977.68'
STATE PLANE NAD 27 (N.M. EAST)
N; 812638,51' E; 885801,82'

_	
I	NAD 83 (PPP #1)
Г	LATITUDE = 33.213382°
l	LONGITUDE = -103.072206°
I	NAD 27 (PPP #1)
ſ	LATITUDE = 33.213275°
ı	LONGITUDE = -103.071707°
ſ	STATE PLANE NAD 83 (N.M. EAST)
ľ	N: 807497.02' E: 927048.91'
ſ	STATE PLANE NAD 27 (N.M. EAST)
ı	N: 807434.08' E: 885873.02'

NAD 83 (LTP/BHL)
LATITUDE = 33,206403°
LONGITUDE = -103.072244°
NAD 27 (LTP/BHL)
LATITUDE = 33.206296°
LONGITUDE = -103.071745°
STATE PLANE NAD 83 (N.M. EAST)
N: 804957.49' E: 927067.90'
STATE PLANE NAD 27 (N.M. EAST)
N: 804894.62' E: 885892.00'

NOTES

1. ALL COORDINATES, BEARINGS, AND DISTANCES CONTAINED HEREIN ARE GRID, BASED UPON THE NEW MEXICO STATE PLANE COORDINATES SYSTEM, NORTH AMERICAN DATUM 83, NEW MEXICO EAST (3001), NAVD 88.

2. THIS DOCUMENT IS BASED UPON AN ON THE GROUND SURVEY PERFORMED DURING APRIL, 2023, CERTIFICATION OF THIS DOCUMENT IS ONLY TO THE LOCATION OF THIS EASEMENT IN RELATION TO RECORDED MONUMENT OF DEEDS PROVIDED BY THE CLIENT.

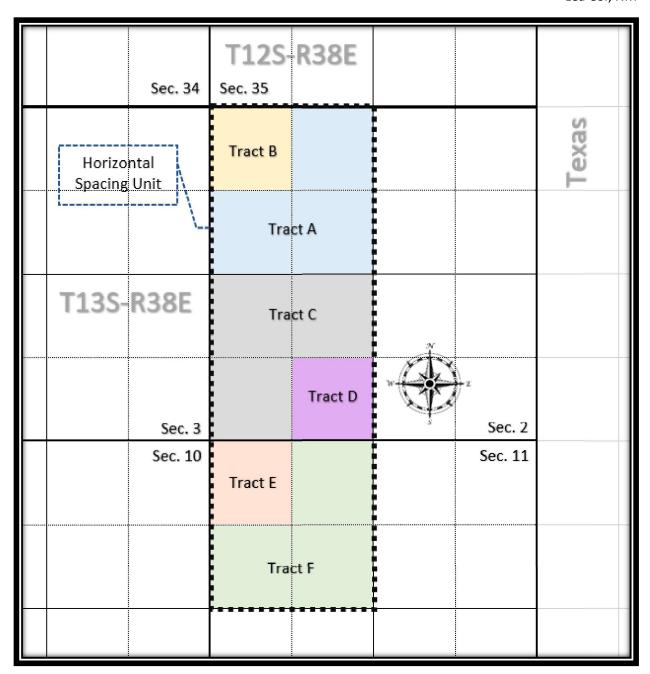
 ELEVATIONS MSL, DERIVED FROM G.N.S.S. OBSERVATION AND DERIVED FROM SAID ON-THE-GROUND SURVEY.



Steward Energy II, LLC

Case No. 23577 - Exhibit A-2

Vince Federal W/2 of Section 2 & NW/4 of Section 11, T13S-R38E, N.M.P.M Lea Co., NM



Steward Energy II, LLC Case No. 23577 Exhibit A-3

Tract A - (Lot 3 and the S/2NW/4 of Section 2, T13S-R38E, being 119.82 Acres)

Steward Energy II, LLC WI 90.768704%

Tract B - (Lot 4 of Section 2, T13S-R38E, being 39.80 Acres)

Steward Energy II, LLC WI 87.253079%

Tract C - (W/2SW/4 and the NE/4SW/4 of Section 2, T13S-R38E, being 120.00 Acres)

Steward Energy II, LLC WI 100.000000%

Tract D - (SE/4SW/4 of Section 2, T13S-R38E, being 40.00 Acres)

Steward Energy II, LLC WI 100.000000%

Tract E - (NW/4NW/4 of Section 11, T13S-R38E, being 40.00 Acres)

Steward Energy II, LLC WI 87.145375%

<u>Tract F - (E/2NW/4 and the SW/4NW/4 of Section 11, T13S-R38E, being 120.00 Acres)</u>

Steward Energy II, LLC WI 85.020375%

Tract A

(Lot 3 and the S/2NW/4 of Section 2, T13S-R38E, being 119.82 Acres)

Committed

<u>Owner</u>	<u>Type</u>		<u>Ownership</u>	<u>Status</u>
Steward Energy II, LLC	WI		90.768704%	Committed
		Total:	90.768704%	

Uncommitted

<u>Owner</u>	<u>Type</u>		<u>Ownership</u>	<u>Status</u>
Carnegie Energy, LLC	MI		0.410883%	Uncommitted
Estate of Ellen Ann "Patsy" Berry	MI		0.334462%	Uncommitted
First Roswell Company	MI		2.632129%	Uncommitted
Roy G. Barton & Opal Barton Revocable Trust, dated 1/28/1982	MI		5.853822%	Uncommitted
		Total:	9.231296%	

Grand Total: 100.000000%

Tract B

(Lot 4 of Section 2, T13S-R38E, being 39.80 Acres)

Committed

<u>Owner</u>	<u>Type</u>		<u>Ownership</u>	<u>Status</u>
Steward Energy II, LLC	WI		87.253079%	Committed
		Total:	87.253079%	

Uncommitted

<u>Owner</u>	<u>Туре</u>	<u>Ownership</u>	<u>Status</u>
Carnegie Energy, LLC	MI	0.410883%	Uncommitted
Estate of Dale Doyle Derrick	MI	1.171875%	Uncommitted
Estate of Ellen Ann "Patsy" Berry	MI	0.334462%	Uncommitted

		Grand Total:	100.000000%	
		Total:	12.746921%	
Roy G. Barton & Opal Barton Revocable Trust, dated 1/28/1982	MI		5.853822%	Uncommitted
First Roswell Company	MI		2.632129%	Uncommitted
Estate of Lewis Sneed Derrick	MI		1.171875%	Uncommitted
Estate of James Roy Derrick	MI		1.171875%	Uncommitted

Tract C

(W/2SW/4 and the NE/4SW/4 of Section 2, T13S-R38E, being 120.00 Acres)

Committed

<u>Owner</u>	<u>Type</u>		<u>Ownership</u>	<u>Status</u>
Steward Energy II, LLC	WI		100.000000%	Committed
		Total:	100.000000%	

Uncommitted

<u>Owner</u>	<u>Type</u>	<u>Ownership</u>	<u>Status</u>
None	MI / WI	0.000000%	Uncommitted
	Total:	0.000000%	
	Grand Total:	100.000000%	

Tract D

(SE/4SW/4 of Section 2, T13S-R38E, being 40.00 Acres)

Committed

<u>Owner</u>	<u>Type</u>		<u>Ownership</u>	<u>Status</u>
Steward Energy II, LLC	WI		100.000000%	Committed
		Total:	100.000000%	

Uncommitted

<u>Owner</u>	<u>Type</u>		<u>Ownership</u>	<u>Status</u>
None	MI / WI		0.000000%	Uncommitted
		Total:	0.000000%	

Grand Total: 100.000000%

Tract E

(NW/4NW/4 of Section 11, T13S-R38E, being 40.00 Acres)

Committed

<u>Owner</u>	<u>Type</u>		<u>Ownership</u>	<u>Status</u>
Steward Energy II, LLC	WI		87.145375%	Committed
Slash Exploration Limited Partnership	WI		12.854625%	Committed
		Total:	100.000000%	

Uncommitted

<u>Owner</u>	<u>Type</u>	<u>Ownership</u>	<u>Status</u>
None	MI / WI	0.000000%	Uncommitted
	Total:	0.000000%	
	Grand Total:	100.000000%	

Tract F

(E/2NW/4 and the SW/4NW/4 of Section 11, T13S-R38E, being 120.00 Acres)

Committed

<u>Owner</u>	<u>Type</u>		<u>Ownership</u>	<u>Status</u>
Steward Energy II, LLC	WI		85.020375%	Committed
Slash Exploration Limited Partnership	WI		12.479625%	Committed
		Total:	97.500000%	

Uncommitted

	Grand Total:	100 000000%	
	Total:	2.500000%	
TLW Investments, LLC	WI	2.500000%	Uncommitted
<u>Owner</u>	<u>Type</u>	<u>Ownership</u>	<u>Status</u>

Released to Imaging: 6/30/2023 2:46:30 PM

Recapitulation

Committed

<u>Owner</u>	<u>Type</u>	<u>Ownership</u>
Steward Energy II, LLC	WI	91.816102%
Slash Exploration Limited Partnership	WI	4.194446%
	Total:	96.010547%

Uncommitted

<u>Owner</u>	<u>Type</u>	<u>Ownership</u>
Roy G. Barton & Opal Barton	<mark>MI</mark>	<mark>1.948182%</mark>
Revocable Trust, dated 1/28/1982		
First Roswell Company	MI	<mark>0.875986%</mark>
TLW Investments, LLC	<mark>WI</mark>	0.625495%
TEVV IIIVESTITETIES, EEC	vv i	0.02343370
Carnegie Energy, LLC	MI	<mark>0.136744%</mark>
Estate of Ellen Ann "Patsy" Berry	<mark>MI</mark>	<mark>0.111311%</mark>
		0.00704504
Estate of Dale Doyle Derrick	<mark>MI</mark>	<mark>0.097245%</mark>
Estate of James Roy Derrick	MI	0.097245%
Estate of James Roy Berrier		0.03724370
Estate of Lewis Sneed Derrick	MI	<mark>0.097245%</mark>
	<mark>Total:</mark>	<mark>3.989453%</mark>

Grand Total: 100.000000%

^{*}Parties to be pooled are highlighted in yellow



*******VIA CERTIFIED U.S.P.S. MAIL #7022 0410 0003 5082 9522******

May 2, 2023

Roy G. Barton & Opal Barton Revocable Trust, dated 1/28/1982 1919 North Turner Street Hobbs, NM 88240-2712

Re: Steward Energy II, LLC

Well Proposal - VINCE FEDERAL 5H

W/2 Section 2 & NW/4 Section 11, Township 13 South, Range 38 East

N.M.P.M., Lea County, New Mexico

Dear Mineral Owner,

This letter will serve as notice regarding the plans of Steward Energy II, LLC ("Steward") to drill the VINCE FEDERAL 5H ("Well") as a horizontal well, targeting the San Andres Formation with an approximate total depth drilled of 13,470 feet. The Well's surface hole will be located approximately 1,001 feet from the south boundary line and 1,248 feet from the west boundary line of Section 35, Township 12 South, Range 38 East, N.M.P.M. and is subject to change based on final determination. The producing intervals of the Well will be located within a standard horizontal spacing unit described as being the West Half of Section 2 and the Northwest Quarter of Section 11, Township 13 South, Range 38 East, N.M.P.M. ("Spacing Unit"). The Well's first take point will be located approximately 100 feet from the north boundary line and 1,224 feet from the west boundary line of Section 2. The Well's last take point will be located approximately 100 feet from the south boundary line and 1,224 feet from the west boundary line of Section 11.

Steward's ownership records indicate that you own an unleased mineral interest located within the Spacing Unit, and as an unleased mineral owner you are offered participation in the Well based upon your proportionate mineral interest in the Spacing Unit. Your proportionate interest and share of cost in the Well are noted at the bottom of the attached Authorization for Expenditure ("AFE"). The itemized cost of the Well is listed on the AFE, and the total cost for drilling is \$\$2,225,377.00, with an additional \$4,174,200.00 to complete the well. This AFE is an estimate only and an unleased mineral owner, by execution of same, commits to pay its proportionate share of actual cost incurred.

Please indicate your election as to your participation in the Well by checking the appropriate box in the space provided below and returning the second page of this letter to Steward using the enclosed envelope. In the event you elect to participate in the well, please also sign the bottom of the attached AFE, and include it within the envelope as well.

Steward Energy II, LLC Case No. 23577 Exhibit A-4 Well Proposal VINCE FEDERAL 5H May 2, 2023

Please be advised that Steward has requested a risk penalty in accordance with New Mexico law. In the event you elect NOT to participate, but do desire to lease your mineral interest, please contact Steward's Land Department and request to speak with a Landman regarding your unleased interest.

Your election must be received by Steward within 30 days of the date this proposal was received by you. Failure to respond within 30 days shall be deemed an election NOT to participate. Please send your election to:

Steward Energy II, LLC
Land Department
2600 N. Dallas Parkway, Suite 400
Frisco, Texas 75094

For questions regarding this well proposal please contact the Land Department via email land@stewardenergy.net or call (214) 297-0500.

Respectfully,
Keri Sweet Sr. Landman
Attachment
Proportionate Interest: 1.948180%
The undersigned elects to not to participate in the VINCE FEDERAL 5H well with their proportionate interest.
Roy G. Barton & Opal Barton Revocable Trust, dated 1/28/1982
D.A.
By:Date:



Mr-II at		RIZATION	I TON LAF	LINDITOR	\L	
	Vince Federal 5H					
	Steward Energy II, LLC				AFE Num	
Well Type:	Horizontal Oil	- "	Development Drlg/			ate: 5/1/2023
Legal:	W/2 of Section 2 & NW/4 of Section 11 Township 13 South, Range 38 East, N.M.P.M.	Prop. Depth:	5,300.00' TVD, 13,	470.00' MD	County, St	ate: Lea, NM
			Bronco; San Andre	s, South	Prep.	By: Tim Hilton
Surface L	ocation: 1,001' FSL & 1,248' FWL of Section 35, T12S, R38	BE, N.M.P.M.				
ottom Hole L	ocation: 100' FSL & 1,224' FWL of Section 11, T13S, R38E,	N.M.P.M.				
Project Desc	cription: Drill and Complete a 1.5 mile San Andres	Horizontal with a	tank battery.			
Account #	Cost Breakdown	Drilling	Dry Hole	Completion	Cost Workover	Total
8200.100	Land, Surveying & Legal	\$18,500	\$18,500	•		\$18,500
8200.101	Abstract, Title & Permit	\$60,000	\$60,000			\$60,000
8200.102	ROW & Surface Damages	\$30,000	\$30,000			\$30,000
8200.103	Road, Pad Location & Pit Building	\$88,000	\$88,000			\$88,000
8200.104	Environ, Reg & Safety	\$5,250	\$5,250			\$5,250
8200.105	Well Insurance	\$3,200	\$3,200			\$3,200
8200.113	Contract Labor	\$6,950	\$6,950			\$6,950
8200.114	Consulting Services & Contract Supervision	\$65,500	\$65,500			\$65,500
8200.114	Vacuum & Pump Truck	\$2,500	\$2,500			\$2,500
8200.122	Material Transportation	\$8,400	\$8,400			\$8,400
8200.126	Fuel	\$63,600	\$63,600			\$63,600
8200.120	Chemical-Downhole Treating	\$3,160	\$3,160			\$3,160
	Mud & Additives					
8200.132		\$35,800	\$35,800			\$35,800
8200.140	Mob/Demob	\$85,500	\$85,500			\$85,500
8200.141	Mud Disposal/Pit Closure	\$140,500	\$140,500			\$140,500
8200.142	Trailer Rental, Camp & Catering	\$31,000	\$31,000			\$31,000
8200.144	Drilling Rig - Daywork or Footage	\$201,600	\$201,600			\$201,600
8200.149	Bits, Mills & Reamers	\$24,800	\$24,800			\$24,800
8200.151	Directional Services	\$126,000	\$126,000			\$126,000
8200.160	Casing Crews & Services	\$20,700	\$20,700			\$20,700
8200.161	Cementing Services	\$102,000	\$102,000			\$102,000
8200.169	Water Transfer	\$7,000				\$7,000
8200.170	Water Purchase	\$24,000	\$24,000			\$24,000
8200.175	Surface Equipment Rental & Services	\$95,800	\$95,800			\$95,800
8200.193	Downhole Inspection/Testing - Casing, Tubing & Rods	\$20,650	\$20,650			\$20,650
8200.301	Overhead	\$10,000	\$10,000			\$10,000
	IDC Total:	\$1,273,410	\$1,273,410			\$1,280,410
8250.200	Conductor/Drive Pipe	\$20,800	\$20,800			\$20,800
8250.201	Surface Casing	\$126,431	\$126,431			\$126,431
8250.203	Production Casing	\$733,056	\$733,056			\$733,056
8250.205	Wellhead Equipment, Flow Tee & Meter Run	\$19,680	\$19,680			\$19,680
8250.214	Other Downhole Equipment	\$45,000	\$45,000			\$45,000
	TDC Total:	\$944,967	\$944,967			\$944,967
	Development Drlg/Comp Total:	\$2,218,377	\$2,218,377			\$2,225,377
8300.114	Consulting Services & Contract Supervision					\$75,000
8300.120	Vacuum & Pump Truck					\$10,000
8300.122	Material Transportation					\$12,000
8300.126	Fuel					\$6,000
8300.131	Chemicals - Downhole Treating					\$3,500
8300.142	Trailer Rental, Camp & Catering					\$6,000

Received by O	CD: 6/30/2023 2:40:18 PM					Page 23 of
Account #	Cost Breakdown	Drilling	Dry Hole	Completion Cost	Workover	Total
8300.143	Well Control - BOP, Isolation Assy					\$95,000
8300.146	Completion/Workover Rig					\$20,450
8300.148	Reverse Unit					\$10,000
8300.149	Bits, Mills & Reamers					\$3,900
8300.164	Wireline & Perforating					\$156,000
8300.169	Water Transfer	\$45,000				\$45,000
8300.170	Water Purchase					\$175,250
8300.171	Stimulation - Frac, Acid, Gravel Pack					\$1,950,000
8300.175	Surface Equipment Rental & Services					\$75,000
8300.176	Downhole Equipment Rental & Services					\$30,000
8300.179	Elect & Generator R&M					\$25,000
	ICC Total:					\$2,698,100
8350.205	Wellhead Equipment, Flow Tee & Meter Run	\$16,000				\$16,000
8350.206	Tubing					\$58,000
8350.211	Electric Submersible Pumps					\$265,500
8350.213	Frac Plugs, Bridge Plus, Packers, Tubing Anchors					\$136,000
8350.221	Surface VSD, Transformer, POC & Associated Equipment					\$28,000
8350.234	Surface Pump & LACT's					\$1,600
	TCC Total:					\$505,100
8600.100	Land, Surveying, & Legal	\$4,500				\$4,500
8600.102	ROW & Surface Damages	\$35,000				\$35,000
8600.103	Road, Pad Location & Pit Building	\$30,000				\$30,000
8600.104	Envir, Regulatory & Safety	\$14,000				\$14,000
8600.111	Company Supervision	\$15,500				\$15,500
8600.120	Vaccum & Pump Truck	\$2,500				\$2,500
8600.122	Material Transportation	\$4,000				\$4,000
8600.175	Surface Equipment Rental & Services	\$9,500				\$9,500
	IFC Total:					\$115,000
8650.222	Instrumentation & Meters	\$28,500				\$28,500
8650.223	SCADA & Communications	\$32,000				\$32,000
8650.224	Electrial Installation & Power Generation	\$106,000				\$106,000
8650.229	Prod & SWD Facility Inst.	\$105,000				\$105,000
8650.230	Compressor, Dehy, Line Heater	\$35,000				\$35,000
8650.231	Separator, Heater Treater, FWKO	\$85,000				\$85,000
8650.232	Tanks, Walkways & Stairs	\$260,000				\$260,000
8650.233	Flowline & Gethering Lines	\$20,500				\$20,500
8650.234	Surface Pump & LACTs	\$24,000				\$24,000
8650.235	Miscellaneous Non-Controllable - Pipe, Valves & Fittings	\$160,000				\$160,000
	TFC Total:					\$856,000
	Development Drlg/Comp Total:					\$4,174,200
				Devel	opment Drig/Comp Total:	\$6,399,577
		Net %:	1.948180%		Net Total:	\$124,675
Approve	ed by:	Signatur				
Roy G. Barto	on & Opal					

This AFE is an estimate only and non-operator, by execution of same, commits to pay its proportionate share of actual cost incurred.

Chronology of contact with locatable uncommitted interest:

- November 2017 Steward Energy II, LLC acquired title to one (1) oil and gas lease, from PPC Operating Company LLC, effective 11/1/2017, and begins to maintain, and extend, this acquired lease. Steward Energy II, LLC also begins to acquire oil and gas leases from the remaining unleased mineral owners. There were originally 59 unleased mineral owners located in Tract A.
- November 2017 Steward Energy II, LLC acquired title to one (1) oil and gas lease, from PPC Operating Company LLC, effective 11/1/2017, and begins to maintain, and extend, this acquired lease. Steward Energy II, LLC also begins to acquire oil and gas leases from the remaining unleased mineral owners. There were originally 64 unleased mineral owners located in Tract B.
- November 2017 Steward Energy II, LLC acquired title to three (3) oil and gas leases, from PPC Operating
 Company LLC, effective 11/1/2017, and begins to maintain, and extend, these acquired leases. Steward
 Energy II, LLC also begins to acquire oil and gas leases from the remaining unleased mineral owners. There
 were originally 12 unleased mineral owners located in Tract C.
- August 2021 Steward Energy II, LLC begins to acquire oil and gas leases from the unleased mineral owners. There were originally 12 unleased mineral owners located in Tract D.
- February 2023 On 2/1/2023, Steward Energy II, LLC acquires title to the only oil and gas lease covering Tracts E & F, via Term Assignments from Armstrong Energy Corporation (100%), Chimney Rock Oil and Gas, LLC (100%), Gunsight Limited Partnership (100%), Rio Potomac Investments, LLC (100%) & Slash Exploration Limited Partnership (85%). The United States of America, by the U.S. Department of the Interior Bureau of Land Management, is the sole mineral owner in Tracts E & F and the subject lease has been held by production since its execution on 9/1/2003 to Doug J. Schutz.
- May 2023 Steward Energy II, LLC sends the Vince Federal 5H well proposals to the uncommitted owners via certified U.S. Mail.

Steward Energy II, LLC Case No. 23577 Exhibit A-5

APPLICATION OF STEWARD ENERGY II, LLC FOR COMPULSORY POOLING, LEA COUNTY, NEW MEXICO

CASE NO. 23577

SELF-AFFIRMED STATEMENT OF SHANE SEALS

- 1. I am a geologist at Steward Energy II, LLC ("Steward") and am over 18 years of age. I have personal knowledge of the matters addressed herein and am competent to provide this Self-Affirmed Statement. I have previously testified before the New Mexico Oil Conservation Division ("Division"), and my credentials as an expert in petroleum geology matters were accepted and made a matter of record.
 - 2. I am familiar with the geological matters that pertain to the above-referenced case.
- 3. **Exhibit B-1** is a location map of the proposed horizontal spacing unit ("Unit") within the San Andres formation. The approximate wellbore path for the proposed **Vince Federal 5H** well ("Well") is represented by a light green dashed line. Existing producing wells in the targeted interval are represented by thin, light blue solid lines.
- 4. **Exhibit B-1** also contains a subsea structure map for the top of the Pi Marker in the San Andres formation that is representative of the targeted interval within the formation. The data points are indicated by red circles. The approximate wellbore path for the Well is depicted by a light green dashed line. The map demonstrates the formation is mostly flat in this area. I do not observe any faulting, pinch-outs, or geologic impediments to developing the targeted intervals with horizontal wells.

Steward Energy II, LLC Case No. 23577 Exhibit B

- 5. **Exhibit B-1** identifies three wells penetrating the targeted interval I used to construct a stratigraphic cross-section from A to A'. I used these well logs because they penetrate the targeted interval, are of good quality, and are representative of the geology in the area.
- 6. **Exhibit B-2** is a stratigraphic cross-section using the representative wells identified on **Exhibit B-1**. It contains gamma ray, resistivity, and porosity logs. The proposed landing zone for the Well is labeled on the exhibit. This cross-section demonstrated the target interval is continuous across the Unit.
- 7. In my opinion, a standup orientation for the Well is appropriate to properly develop the subject acreage because of consistent rock properties throughout the Unit and slightly dominant stress regime that yields a preferred fracture orientation in this portion of the trend.
- 8. Based on my geologic study of the area, the targeted interval underlying the Unit is suitable for development by horizontal wells and the tracts comprising the Unit will contribute more or less equally to the production of the Well.
- 9. In my opinion, the granting of Steward's application will serve the interests of conservation, the protection of correlative rights, and the prevention of waste.
- 10. The exhibits attached hereto were either prepared by me or under my supervision or were compiled from company business records.
- 11. I understand this Self-Affirmed Statement will be used as written testimony in this case. I affirm my testimony above is true and correct and is made under penalty of perjury under the laws of the State of New Mexico. My testimony is made as of the date identified next to my signature below.

al al

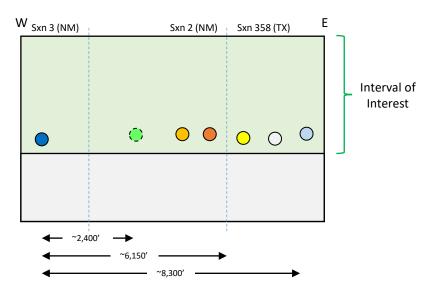
06/23/2023

Shane Seals

Date

Gun Barrel

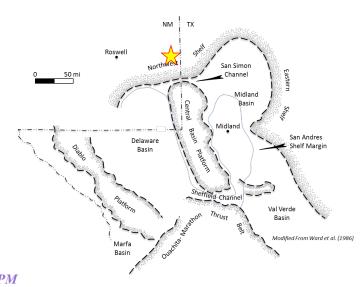
(Not to scale - Refer to map for orientation)




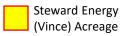
- Wexler Fee #2H (Steward Energy)
- Proposed Vince Fed #5H
- Gilligan Fee #2H (Steward Energy)
- Gilligan Fee #1H (Steward Energy)
- Plush 358 #6H (Steward Energy)
- O Plush 358 #5H (Steward Energy)
- Plush 358 #4H

 Released (at £magarige 6890/2023 2:46:30 PM

Permian Basin System







Proposed Vince Fed #5H (Arrow towards BHL)

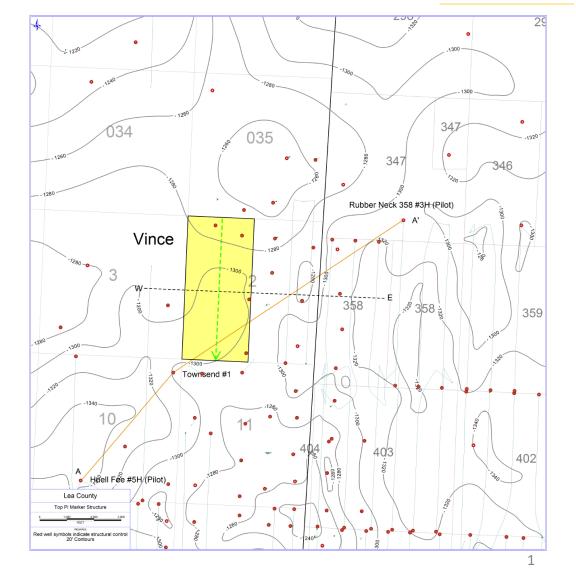
Producing Horizontal San
Andres Well
(Well Symbol at BHL)





Gun Barrel

Cross Section



Page 28 of 48

APPLICATION OF STEWARD ENERGY II, LLC FOR COMPULSORY POOLING, LEA COUNTY, NEW MEXICO.

CASE NO. 23577

SELF-AFFIRMED STATEMENT OF DANA S. HARDY

- I am attorney in fact and authorized representative of Steward Energy II, LLC, the Applicant herein.
- 2. I am familiar with the Notice Letter attached as **Exhibit C-1** and caused the Notice Letter, along with the Application in this case, to be sent to the parties set out in the chart attached as **Exhibit C-2**.
- 3. Exhibit C-2 also provides the date each Notice Letter was sent and the date each return was received.
- 4. Copies of the certified mail green cards and white slips are attached as **Exhibit C-3** as supporting documentation for proof of mailing and the information provided on Exhibit C-2.
- 5. On June 6, 2023, I caused a notice to be published to all interested parties in the Hobbs News-Sun. An Affidavit of Publication from the Legal Clerk of the Hobbs News-Sun, along with a copy of the notice publication, is attached as **Exhibit C-4**.
- 6. I understand this Self-Affirmed Statement will be used as written testimony in the subject cases. I affirm that my testimony above is true and correct and it made under penalty of perjury under the laws of the State of New Mexico. My testimony is made as of the date handwritten next to my signature below.

/s/ Dana S. Hardy
Dana S. Hardy

June 30, 2023 Date

> Steward Energy II, LLC Case No. 23577 Exhibit C



HINKLE SHANOR LLP

ATTORNEYS AT LAW

P.O. BOX 2068 SANTA FE, NEW MEXICO 87504 505-982-4554 (FAX) 505-982-8623

WRITER: Dana S. Hardy, Partner dhardy@hinklelawfirm.com

June 2, 2023

<u>VIA CERTIFIED MAIL</u> RETURN RECEIPT REQUESTED

TO ALL PARTIES ENTITLED TO NOTICE

Re: Case No. 23577 – Application of Steward Energy II, LLC for Compulsory Pooling, Lea County, New Mexico.

To whom it may concern:

This letter is to advise you that the enclosed application was filed with the New Mexico Oil Conservation Division. The hearing will be conducted on **July 6**, **2023** beginning at 8:15 a.m.

Hearings are currently conducted remotely. To participate in the electronic hearing, see the instructions posted on the OCD Hearings website: https://www.emnrd.nm.gov/ocd/hearing-info/. You are not required to attend this hearing, but as an owner of an interest that may be affected by this application, you may appear and present testimony. Failure to appear at that time and become a party of record will preclude you from challenging the matter at a later date.

Pursuant to Division Rule 19.15.4.13.B, a party who intends to present evidence at the hearing shall file a pre-hearing statement and serve copies on other parties, or the attorneys of parties who are represented by counsel, at least four business days in advance of a scheduled hearing, but in no event later than 5:00 p.m. Mountain Time, on the Thursday preceding the scheduled hearing date. The statement must be submitted through the OCD E-Permitting system (https://www.apps.emnrd.nm.gov/OCD/OCDPermitting) or via e-mail to ocd.hearings@emnrd.nm.gov and should include: the names of the parties and their attorneys, a concise statement of the case, the names of all witnesses the party will call to testify at the hearing, the approximate time the party will need to present its case, and identification of any procedural matters that are to be resolved prior to the hearing.

Please contact Cooper Newlan, Senior Landman for Steward Energy II, LLC, by phone at (214) 297-0500 if you have questions regarding this matter.

Sincerely,
/s/ Dana S. Hardy

Dana S. Hardy

Enclosure

Steward Energy II, LLC Case No. 23577 Exhibit C-1

PO BOX 10 ROSWELL, NEW MEXICO 88202 (575) 622-6510 FAX (575) 623-9332 7601 JEFFERSON ST NE · SUITE 180 ALBUQUERQUE, NEW MEXICO 87109 505-858-8320 (FAX) 505-858-8321 PO BOX 2068 SANTA FE, NEW MEXICO 87504 (505) 982-4554 FAX (505) 982-8623

APPLICATION OF STEWARD ENERGY II, LLC FOR COMPULSORY POOLING, LEA COUNTY, NEW MEXICO

CASE NO. 23577

NOTICE LETTER CHART

PARTY	NOTICE LETTER SENT	RETURN RECEIVED
Carnegie Energy, LLC	06/02/23	06/12/23
PO Box 12307		
Dallas, TX 75225-0307		
John Thomas Culver	06/02/23	06/12/23
350 McCarty Lane		
Fredericksburg, TX 78624		
Estate of Dale Doyle Derrick	06/02/23	06/28/23
c/o Jeremy Derrick		
409 2nd St		
Mullin, TX 76864		
Estate of Ellen Ann "Patsy" Berry	06/02/23	Per USPS Tracking (Last
6102 Rickerhill Ln.		Checked 06/28/23):
Austin, TX 78739-1684		
		06/08/23 – Item in transit
		to next facility.
Estate of James Roy Derrick	06/02/23	06/16/23
c/o Cheryl D. Wilkerson		
6400 Sharlands Ave, Apt. D1025		Return to sender.
Reno, NV 89523-2732		
Estate of Lewis Sneed Derrick	06/02/23	06/16/23
c/o Cheryl D. Wilkerson		
6400 Sharlands Ave, Apt. D1025		Return to sender.
Reno, NV 89523-2732		
Estate of Polly Sue Clayton	06/02/23	06/16/23
107 Kansas		
Monahans, TX 79756		Return to sender.
Dorothy Mae Finn	06/02/23	06/16/23
c/o Gary Don Reagan, Guardian Ad Litem		
1819 N Turner Street, Apt 6		Return to sender.
Hobbs, NM 88240		
First Roswell Company	06/02/23	06/08/23
PO Box 1797		
Roswell, NM 88202		
Doris Flemming	06/02/23	06/16/23
c/o Gary Don Reagan, Guardian Ad Litem		
1819 N Turner Street, Apt 6		Return to sender.
Hobbs, NM 88240		

Steward Energy II, LLC Case No. 23577 Exhibit C-2

APPLICATION OF STEWARD ENERGY II, LLC FOR COMPULSORY POOLING, LEA COUNTY, NEW MEXICO

CASE NO. 23577

NOTICE LETTER CHART

Roca Resource Company, Inc.	06/02/23	06/15/23
PO Box 1981		
Midland, TX 79702		
Roy G. Barton & Opal Barton Revocable	06/02/23	06/08/23
Trust, dated 1/28/1982		
1919 North Turner Street		
Hobbs, NM 88240-2712		
TLW Investments, LLC	06/02/23	06/07/23
PO Box 301535		
Dallas, TX 75303-1535		



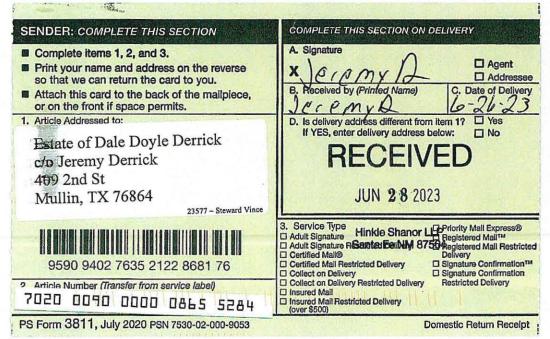


Steward Energy II, LLC Case No. 23577 Exhibit C-3










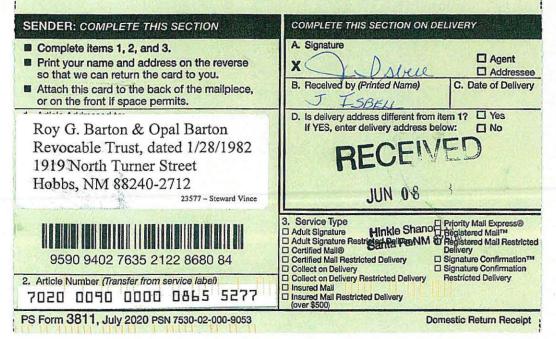




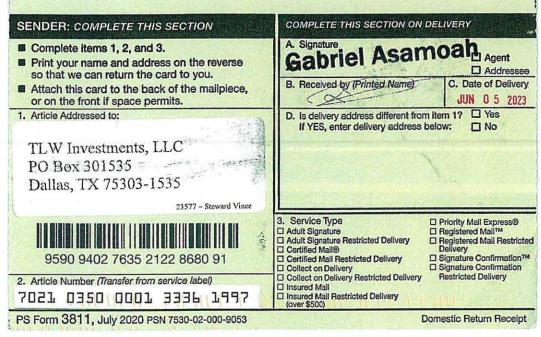














HINKLE SHANOR LLP ATTORNEYS AT LAW

POST OFFICE BOX 2068 SANTA FE, NEW MEXICO 87504

RECEIVED

JUN 16 2023

Hinkle Shanor LLP Santa Fe NM 87504

...1: 93141898613346

CERTIFIED MAIL



ZIP 87501 02 7H 0006052409

Estate of James Roy Derrick c/o Cheryl D. Wilkerson 6400 Sharlands Ave, Apt. D1025 Reno, NV 89523-2732

0006/09/23

NOT DELIVERABLE AS ADDRESSED

87504206868

*0568-03885-02-41 անուսանինիրիիիիկինիրիկինությինի արկիկիրի



HINKLE SHANOR LLP

ATTORNEYS AT LAW
POST OFFICE BOX 2068
SANTA FE, NEW MEXICO 87504

ALEUGUERQU 2000 N. 2023

7021 0950 0002 0368 1622

US POSTAGE IMPITNEY BOWE

ZIP 87501 02 7H 0006052409

\$ 008.10°

FECEIVED

JUN 16 2023

Hinkle Shanor LLP Santa Fe NM 87504

_NG1:98801401898613345

Estate of Lewis Sneed Derrick c/o Cheryl D. Wilkerson 6400 Sharlands Av

Reno, NV 89523NZI XIE

895 FE 1

0005/09/23

NOT DELIVERABLE AS ADDRESSED UNABLE TO FORWARD


EME

8 9 5 10 Non Z A00 5 2 4 5

BSC: 87504206868

*0568-03956-02-41

Միկիսիկիկիկին հրայիկիկիկորիկիկիկիկիկիրիային հ



HINKLE SHANOR LLP

ATTORNEYS AT LAW
POST OFFICE BOX 2068
SANTA FE, NEW MEXICO 87504

RECEIVED

JUN 16 2023

Hinkle Shanor LLP Santa Fe NM 87504



7021 0950 0002 0368 1639

US POSTAGE MPITA

ZIP 87501 \$ 008

02 7H
0006052409 JUN 0

DE 6

Estate of Polly Sue Clayton

107 Kansas

Monahans, TX 79756

MIXIE

799 DE 1

0006/07/23

RETURN TO SENDER NO. SUCH NUMBER UNABLE IN FORWARD

NSN

74784≥2858o7

BC: 87504206868

*0558-02461-02-41

սելիգոլ(ՈՒիՈՒԱլիգերՈրաիՈրերիիայենիայիիիրի



HINKLE SHANOR LLP

ATTORNEYS AT LAW POST OFFICE BOX 2068 SANTA FE, NEW MEXICO 87504

RECEIVED

JUN 16 2023

Hinkle Shanor LLP Santa Fe NM 87504



Dorothy Mae Finn c/o Gary Don Reagan, Guardian Ad Litem 1819 N Turner Street, Apt 6

Hobbs, NM 88240

MIXIE DE 1

0006/08/23

RETURN TO SENDER INSUFFICIENT ADDRESS

IA

BC: 87504205868 887453634768

*0568-03987-02-41 [լիկյենիսելիայիսելիկիկիներունիկիկումիկիրիկիսյինիայինի

Released to Imaging: 6/30/2023 2:46:30 PM



HINKLE SHANOR LLP ATTORNEYS AT LAW

POST OFFICE BOX 2068 SANTA FE, NEW MEXICO 87504

RECEIVED

JUN 16 2023

Hinkle Shanor LLP Santa Fe NM 87504

Certified Mail



US POSTAGE IMIPITNEY BOWES ZIP 87501 02 7H

Doris Flemming c/o Gary Don Reagan, Guardian Ad Litem

1819 N Turner Street, Apt 6 Hobbs, NM 88240

NIXIE

2357

0006/08/25

BC: 87504206868

*0558-04089-02-41 լթիդիներիիկաններություներինորդիկնիիկային

IA 882427-53243-27858



FAQs >

Remove X

USPS Tracking®

Tracking Number:

70200090000008655291

Copy Add to Informed Delivery (https://informeddelivery.usps.com/)

Latest Update

Your package is moving within the USPS network and is on track to be delivered to its final destination. It is currently in transit to the next facility.

Get More Out of USPS Tracking:

USPS Tracking Plus®

Delivered

Out for Delivery

Preparing for Delivery

Moving Through Network

In Transit to Next Facility

June 8, 2023

Departed USPS Regional Facility

AUSTIN TX DISTRIBUTION CENTER June 4, 2023, 11:04 pm

Arrived at USPS Regional Facility

AUSTIN TX DISTRIBUTION CENTER June 4, 2023, 8:26 am

Departed USPS Facility

ALBUQUERQUE, NM 87101 June 2, 2023, 9:30 pm Feedbac

Arrived at USPS Facility ALBUQUERQUE, NM 87101 June 2, 2023, 7:38 pm

Hide Tracking History

Text & Email Updates	~
USPS Tracking Plus®	~
Product Information	~
See Less ^	
Track Another Package	
Enter tracking or barcode numbers	

Need More Help?

Contact USPS Tracking support for further assistance.

FAQs

Affidavit of Publication

STATE OF NEW MEXICO COUNTY OF LEA

I, Daniel Russell, Publisher of the Hobbs News-Sun, a newspaper published at Hobbs, New Mexico, solemnly swear that the clipping attached hereto was published in the regular and entire issue of said newspaper, and not a supplement thereof for a period of 1 issue(s).

> Beginning with the issue dated June 06, 2023 and ending with the issue dated June 06, 2023.

Publisher

Sworn and subscribed to before me this 6th day of June 2023.

Business Manager

My commission expires January 29, 2027

(Seal)

STATE OF NEW MEXICO
NOTARY PUBLIC
GUSSIE RUTH BLACK
COMMISSION # 1087526
COMMISSION EXPIRES 01/29/2027

This newspaper is duly qualified to publish legal notices or advertisements within the meaning of Section 3, Chapter 167, Laws of 1937 and payment of fees for said

LEGAL NOTICE June 6, 2023

This is to notify all interested parties, including Carnegie Energy, LLC; John Thomas Culver; Estate of Dale Doyle Derrick c/o Jeremy Derrick; Estate of Ellen Ann "Patsy" Berry; Estate of James Roy Derrick c/o Cheryl D. Wilkerson; Estate of Lewis Sneed Derrick c/o Cheryl D. Wilkerson; Estate of Polly Sue Clayton; Dorothy Mae Finn c/o Gary Don Reagan; First Roswell Company; Doris Flemming c/o Gary Don Reagan; Roca Resource Company, Inc.; Roy G. Barton & Opal Barton Revocable Trust, dated 1/28/1982; TLW Investments, LLC; and their successors and assigns, that the New Mexico Oil Conservation Division will conduct a hearing on an application submitted by Steward Energy II, LLC (Case No. 23577). The hearing will be conducted remotely on July 6, 2023, beginning at 8:15 a.m. To participate in the electronic hearing, see the instructions posted on the OCD Hearings website for that date https://www.emnrd.nm.gov/ocd/hearing-info/. Applicant applies for an order pooling all uncommitted mineral interests in the San Andres formation underlying a 479.62-acre, more or less, standard horizontal spacing unit comprised of the W/2 of Section 2 and the NW/4 of Section 11, Township 13 South, Range 38 East, Lea County, New Mexico ("Unit"). The Unit will be dedicated to the Vince Federal 5H well ("Well"), to be drilled from a surface hole location in the SW/4 SW/4 (Unit M) of Section 35, Township 12 South, Range 38 East, to a bottom hole location in the SW/4 NW/4 (Unit E) of Section 11, Township 13 South, Range 38 East. The completed interval of the Well will be orthodox. The completed interval of the Well will be orthodox. The completed interval of the Well will be orthodox. The completed interval of the Well will be orthodox. The completed interval of the Well will be orthodox. The completed interval of the Well will be the cost of drilling and completing the Well and the allocation of the cost, the designation of Applicant as the operator of the Well, and a 200% charge for the risk involved in drilling and completing the Well. The

02107475

00279348

GILBERT HINKLE, SHANOR LLP PO BOX 2068 SANTA FE, NM 87504

Steward Energy II, LLC Case No. 23577 Exhibit C-4