# STATE OF NEW MEXICO DEPARTMENT OF ENERGY, MINERALS AND NATURAL RESOURCES OIL CONSERVATION DIVISION

APPLICATION OF COLGATE OPERATING, LLC FOR COMPULSORY POOLING, EDDY COUNTY, NEW MEXICO.

**CASE NO. 23643** 

#### **HEARING EXHIBITS**

#### **Compulsory Pooling Checklist**

Exhibit A	Self-Affirmed Statement of Mark Hajdik
A-1	Application & Proposed Notice of Hearing
A-2	C-102s
A-3	Plat of Tracts, Tract Ownership, Applicable Lease Numbers, Parties to Pool, Unit Recapitulation
A-4	Sample Well Proposal Letter & AFEs
A-5	Chronology of Contact
Exhibit B	Self-Affirmed Statement of Christopher Cantin
B-1	Regional Locator Map
B-2	Cross-Section Location Map of the Koala 9 Fed Com 111H-114H, 121H-124H, and 131H-134H wells
B-3	First Bone Spring Subsea Structure Map
B-4	Second Bone Spring Subsea Structure Map
B-5	Third Bone Spring Subsea Structure Map
B-6	Bone Spring Stratigraphic Cross-Section
B-7	Gun Barrel Diagram of the Koala 9 Fed Com 111H-114H, 121H-124H, and 131H-134H wells
B-8	Cross-Section Location Map of the Koala 9 Fed Com 201H-204H wells
B-9	Wolfcamp Subsea Structure Map
B-10	Wolfcamp Stratigraphic Cross-Section

B-11	Gun Barrel Diagram of the Koala 9 Fed Com 201H-204H wells
Exhibit C	Self-Affirmed Statement of Dana S. Hardy
C-1	Sample Notice Letter to All Interested Parties
C-2	Chart of Notice to All Interested Parties
C-3	Copies of Certified Mail Receipts and Returns
C-4	Affidavit of Publication for July 06, 2023

## COMPULSORY POOLING APPLICATION CHECKLIST

ALL INFORMATION IN THE APPLICATION MUST BE SUPPORTED BY SIGNED AFFIDAVITS								
Case: 23643	APPLICANT'S RESPONSE							
Date	July 20, 2023							
Applicant	Colgate Production, LLC							
Designated Operator & OGRID (affiliation if applicable)	Permian Resources Operating, LLC (OGRID No. 372165)							
Applicant's Counsel:	Hinkle Shanor LLP							
Case Title:	Application of Colgate Production, LLC for Compulsry Pooling, Eddy County, New Mexico							
Entries of Appearance/Intervenors:	Avant Operating, LLC							
Well Family	Koala							
Formation/Pool								
Formation Name(s) or Vertical Extent:	Bone Spring							
Primary Product (Oil or Gas):	Oil							
Pooling this vertical extent:	Bone Spring							
Pool Name and Pool Code:	Burton Flat, Morrow (Pro Gas) (Code 73280)							
Well Location Setback Rules:	Statewide							
Spacing Unit								
Type (Horizontal/Vertical)	Horizontal							
Size (Acres)	320-acre							
Building Blocks:	Quarter-Quarter							
Orientation:	West to East							
Description: TRS/County	S/2 S/2 of Sections 9 and 10, Township 20 South, Range 28 East, Eddy County, New Mexico							
Standard Horizontal Well Spacing Unit (Y/N), If No, describe and is approval of non-standard unit requested in this application?	Yes							
Other Situations								
Depth Severance: Y/N. If yes, description	No							
Proximity Tracts: If yes, description	N/A							
Proximity Defining Well: if yes, description	N/A							
Applicant's Ownership in Each Tract	Exhibit A-3							
Well(s)								
Name & API (if assigned), surface and bottom hole location, footages, completion target, orientation, completion status (standard or non-standard)	Add wells as needed							
Well #1	Koala 9 Fed Com 114H (API #) SHL: 1144' FSL & 105' FEL (Unit P), Section 8, T20S, R28E BHL: 330' FSL & 10' FEL (Unit P), Section 10, T20S, R28E Completion Target: First Bone Spring (6,304' TVD)							
Well #2	Koala 9 Fed Com 124H (API #) SHL: 1144' FSL & 165' FEL (Unit P), Section 8, T20S, R28E BHL: 330' FSL & 10' FEL (Unit P), Section 10, T20S, R28E Completion Target: Second Bone Spring (7,329' TVD)							

WRle##ived by OCD: 7/18/2023 4:45:46 PM	Koala 9 Fed Com 134H (API #)  SHL: 1144' FSL & 225' FEL (Unit P), Section 8, T20S, R28E  BHL: 330' FSL & 10' FEL (Unit P), Section 10, T20S, R28E  Completion Target: Third Bone Spring (8,524' TVD)
Horizontal Well First and Last Take Points	Exhibit A-2
Completion Target (Formation, TVD and MD)	Exhibit A-4
AFE Capex and Operating Costs	
Drilling Supervision/Month \$	\$8,000.00
Production Supervision/Month \$	\$800.00
Justification for Supervision Costs	Exhibit A
Requested Risk Charge	200%
Notice of Hearing	
Proposed Notice of Hearing	Exhibit A-1
Proof of Mailed Notice of Hearing (20 days before hearing)	Exhibit C-1, Exhibit C-2, Exhibit C-3
Proof of Published Notice of Hearing (10 days before hearing)	Exhibit C-4
Ownership Determination	
Land Ownership Schematic of the Spacing Unit	Exhibit A-3
Tract List (including lease numbers and owners)	Exhibit A-3
If approval of Non-Standard Spacing Unit is requested, Tract List (including lease numbers and owners) of Tracts subject to notice requirements.	N/A
Pooled Parties (including ownership type)	Exhibit A-3
Unlocatable Parties to be Pooled	N/A
Ownership Depth Severance (including percentage above & below)	N/A
Joinder	
Sample Copy of Proposal Letter	Exhibit A-4
List of Interest Owners (ie Exhibit A of JOA)	Exhibit A-3
Chronology of Contact with Non-Joined Working Interests	Exhibit A-5
Overhead Rates In Proposal Letter	Exhibit A-4
Cost Estimate to Drill and Complete	Exhibit A-4
Cost Estimate to Equip Well	Exhibit A-4
Cost Estimate for Production Facilities	Exhibit A-4
Geology	
Summary (including special considerations)	Exhibit B
Spacing Unit Schematic	Exhibit B-1
Gunbarrel/Lateral Trajectory Schematic	Exhibit B-7
Well Orientation (with rationale)	Exhibit B
Target Formation	Exhibit B
HSU Cross Section	Exhibit B-2
Depth Severance Discussion	N/A
Forms, Figures and Tables	
C-102	Exhibit A-2
Tracts	Exhibit A-3
Summary of Interests, Unit Recapitulation (Tracts)	Exhibit A-3

w <b>Exercise de Cal</b> m 7618/2023 4:45:46 PM	Exhibit B-2	Page 5 of 1
Structure Contour Map - Subsea Depth	Exhibits B-3, B-4, B-5	
Cross Section Location Map (including wells)	Exhibit B-6	
Cross Section (including Landing Zone)	Exhibit B-6	
Additional Information		
Special Provisions/Stipulations	N/A	
CERTIFICATION: I hereby certify that the information provide	led in this checklist is complete and accurate.	
Printed Name (Attorney or Party Representative):	Dana S. Hardy	
Signed Name (Attorney or Party Representative):	/s/ Dana S. Hardy	
Date:		7/18/2023

# STATE OF NEW MEXICO DEPARTMENT OF ENERGY, MINERALS AND NATURAL RESOURCES OIL CONSERVATION DIVISION

APPLICATION OF COLGATE OPERATING, LLC FOR COMPULSORY POOLING, EDDY COUNTY, NEW MEXICO.

**CASE NO. 23643** 

#### SELF-AFFIRMED STATEMENT OF MARK HAJDIK

- 1. I am a Senior Landman with Permian Resources Operating, LLC ("Permian"). I and am over 18 years of age. I have personal knowledge of the matters addressed herein and am competent to provide this Self-Affirmed Statement. I have previously testified before the New Mexico Oil Conservation Division ("Division") and my credentials as an expert in petroleum land matters were accepted and made a matter of record.
- 2. Prior to the merger of Centennial Resources Development and Colgate Energy in September 2022, I was a Landman with Colgate Operating, LLC. Colgate Operating, LLC ("Colgate") is the applicant and is a working interest owner in the matter addressed herein and seeks to designate Permian as the operator of the spacing unit.
- 3. Copies of Colgate's application and proposed hearing notice are attached as **Exhibit A-1**.
- 4. None of the parties proposed to be pooled in this case indicated opposition to this matter proceeding by affidavit; therefore I do not expect any opposition at hearing.
- 5. Permian Resources seeks an order pooling all uncommitted interests in the Bone Spring formation underlying a 320-acre, more or less, standard horizontal spacing unit comprised of the S/2 S/2 of Sections 9 and 10, Township 20 South, Range 28 East, Eddy County, New Mexico ("Unit").

Colgate Production, LLC Case No. 23643 Exhibit A

- 6. The Unit will be dedicated to the Koala 9 Fed Com 114H, Koala 9 Fed Com 124H, and Koala 9 Fed Com 134H wells ("Wells"), which will be completed in the Old Millman Ranch Bone Spring (Code 48035). The Wells will be drilled from surface hole locations in the SE/4 SE/4 (Unit P) of Section 8 to bottom hole locations in the SE/4 SE/4 (Unit P) of Section 10.
  - 7. The completed intervals of the Wells will be orthodox.
  - 8. **Exhibit A-2** contains the C-102s for the Wells.
- 9. **Exhibit A-3** contains a plat identifying ownership by tract in the Unit. This exhibit also includes any applicable lease numbers, a unit recapitulation, and the interests Colgate seeks to pool highlighted in yellow. All of the parties are locatable in that Colgate believes it located valid addresses for them.
- 10. Colgate has conducted a diligent search of all county public records, including phone directories and computer databases, as well as internet searches, to locate the interest owners it seeks to pool.
- 11. **Exhibit A-4** contains a sample well proposal letter and AFEs sent to working interest owners for the Wells. The estimated costs reflected on the AFEs are fair and reasonable and comparable to the cost of other wells of similar depth and length drilled in the subject formation in the area.
- 12. In my opinion, Colgate made a good-faith effort to reach voluntary joinder of uncommitted interests in the Wells as indicated by the chronology of contact described in **Exhibit** A-5.
- 13. Colgate requests overhead and administrative rates of \$10,000 per month while the Wells are being drilled and \$1,000 per month while the Wells are producing. These rates are fair and are comparable to the rates charged by Colgate and other operators in the vicinity.

- 14. The attached exhibits were either prepared by me or under my supervision or were compiled from company business records.
- 15. In my opinion, the granting of Colgate's application would serve the interests of conservation, the protection of correlative rights, and the prevention of waste.
- 16. I understand this Self-Affirmed Statement will be used as written testimony in this case. I affirm that my testimony above is true and correct and is made under penalty of perjury under the laws of the State of New Mexico. My testimony is made as of the date next to my electronic signature below.

Mark Hajdik

Date

# STATE OF NEW MEXICO DEPARTMENT OF ENERGY, MINERALS AND NATURAL RESOURCES OIL CONSERVATION DIVISION

APPLICATION OF COLGATE OPERATING, LLC FOR COMPULSORY POOLING, EDDY COUNTY, NEW MEXICO.

**CASE NO. 23643** 

#### **APPLICATION**

Pursuant to NMSA § 70-2-17, Colgate Operating, LLC ("Applicant") applies for an order pooling all uncommitted interests in the Bone Spring formation underlying a 320-acre, more or less, standard horizontal spacing unit comprised of the S/2 S/2 of Sections 9 and 10, Township 20 South, Range 28 East, Eddy County, New Mexico ("Unit"). In support of its application, Applicant states the following:

- 1. Applicant is a working interest owner in the Unit and has the right to drill wells thereon.
- Applicant seeks to designate Permian Resources Operating, LLC (OGRID No.
   372165) as operator of the Unit.
- 3. The Unit will be dedicated to the **Koala 9 Fed Com 114H**, **Koala 9 Fed Com 124H**, and **Koala 9 Fed Com 134H** wells ("Wells"), which will be drilled from surface hole locations in the SE/4 SE/4 (Unit P) of Section 8 to bottom hole locations in the SE/4 SE/4 (Unit P) of Section 10.
  - 4. The completed intervals of the Wells will be orthodox.
- 5. Applicant has undertaken diligent, good faith efforts to obtain voluntary agreements from all interest owners to participate in the drilling of the Wells but has been unable to obtain voluntary agreements from all interest owners.

Colgate Production, LLC Case No. 23643 Exhibit A-1

- 6. The pooling of uncommitted interests will avoid the drilling of unnecessary wells, prevent waste, and protest correlative rights.
- 7. In order to allow Applicant to obtain its just and fair share of the oil and gas underlying the subject lands, all uncommitted interests in the Unit should be pooled and Permian Resources Operating, LLC should be designated the operator of the Wells and the Unit.

WHEREFORE, Applicant requests that this application be set for hearing before an Examiner of the Oil Conservation Division on July 6, 2023, and, after notice and hearing as required by law, the Division enter an order:

- A. Pooling all uncommitted interests in the Unit;
- B. Approving the Wells in the Unit;
- C. Designating Permian Resources Operating, LLC as the operator of the Unit and the
   Wells to be drilled thereon;
- D. Authorizing Applicant to recover its costs of drilling, equipping, and completing the Wells;
- E. Approving the actual operating charges and costs of supervision while drilling and after completion, together with a provision adjusting the rates pursuant to the COPAS accounting procedures; and
- F. Imposing a 200% charge for the risk assumed by Applicant in drilling and completing the Wells against any working interest owner who does not voluntarily participate in the drilling of the Wells.

Respectfully submitted,

#### HINKLE SHANOR LLP

/s/ Dana S. Hardy

Dana S. Hardy
Jaclyn M. McLean
Yarithza Peña
P.O. Box 2068
Santa Fe, NM 87504-2068
Phone: (505) 982-4554
dhardy@hinklelawfirm.com
jmclean@hinklelawfirm.com
ypena@hinklelawfirm.com
Counsel for Colgate Operating, LLC

Application of Colgate Production, LLC for Compulsory Pooling, Eddy County, New Mexico. Applicant applies for an order pooling all uncommitted interests in the Bone Spring formation underlying a 320-acre, more or less, standard horizontal spacing unit comprised of the S/2 S/2 of Sections 9 and 10, Township 20 South, Range 28 East, Eddy County, New Mexico ("Unit"). The Unit will be dedicated to the Koala 9 Fed Com 114H, Koala 9 Fed Com 124H, and Koala 9 Fed Com 134H wells ("Wells"), which will be drilled from surface hole locations in the SE/4 SE/4 (Unit P) of Section 8 to bottom hole locations in the SE/4 SE/4 (Unit P) of Section 10. The completed intervals of the Wells will be orthodox. Also to be considered will be the cost of drilling and completing the Wells and the allocation of the costs, the designation of Permian Resources Operating, LLC (OGRID No. 372165) as the operator of the Wells, and a 200% charge for the risk involved in drilling and completing the Wells. The Wells are located approximately 12 miles northeast of Carlsbad, New Mexico.

## Colgate Production, LLC Case No. 23643

Exhibit A-2

State of New Mexico

Energy, Minerals & Natural Resources Department OIL CONSERVATION DIVISION 1220 South St. Francis Dr.

Santa Fe, NM 87505

Form C-102 Revised August 1, 2011 Submit one copy to appropriate District Office

AMENDED REPORT

District I 1625 N. French Dr., Hobbs, NM 88240 Phone: (575) 393-6161 Fax: (575) 393-0720 District II 811 S. First St., Artesia, NM 88210 Phone: (575) 748-1283 Fax: (575) 748-9720

District III 1000 Rio Brazos Road, Aztec, NM 87410 Phone: (505) 334-6178 Fax: (505) 334-6170

1220 S. St. Francis Dr., Santa Fe, NM 87505 Phone: (505) 476-3460 Fax: (505) 476-3462

WELL LOCATION AND ACREAGE DEDICATION PLAT

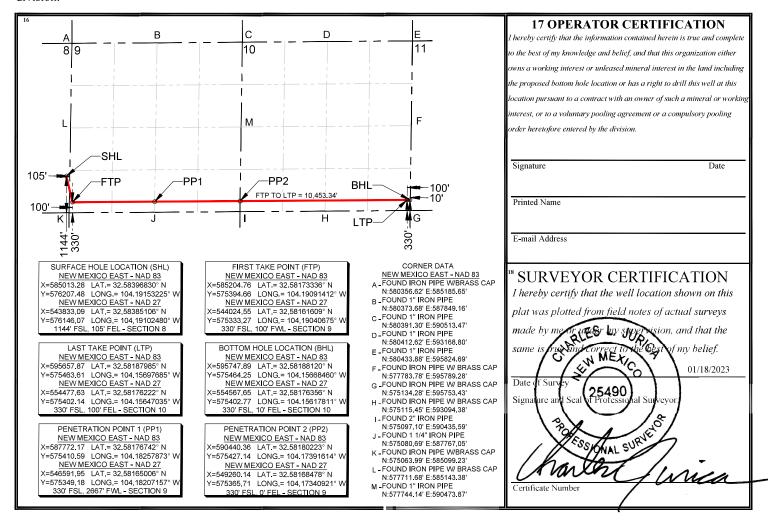
1 API Number		2 Pool Code						
73280 BURTON FLAT				GAS)				
4 Property Code		5 Property Name						
		KOALA 9 FED COM						
7 OGRID No. 372165		<b>8 Operator Name</b> PERMIAN RESOURCES OPERATING, LLC						

<sup>10</sup> Surface Location

UL or lot no.	Section	Township	Range	Lot Idn	Feet from the	North/South line	Feet from the	East/West line	County
P	8	20-S	28-E		1144'	SOUTH	105'	EAST	EDDY
	<sup>11</sup> Bottom Hole Location If Different From Surface								

UL or lot no.	Section	Township	p Range	Lot Idn	Feet from the	North/South line	Feet from the	East/West line	County	
P	10	20-S	28-E		330'	SOUTH	10'	EAST	EDDY	
12 Dedicated Acres	13 Joint o	r Infill 1	14 Consolidatio	n Code 15 C	Order No.					
320										

No allowable will be assigned to this completion until all interests have been consolidated or a non-standard unit has been approved by the division.



District I 1625 N. French Dr., Hobbs, NM 88240

Phone: (575) 393-6161 Fax: (575) 393-0720 District II

811 S. First St., Artesia, NM 88210 Phone: (575) 748-1283 Fax: (575) 748-9720 District III

1000 Rio Brazos Road, Aztec, NM 87410 Phone: (505) 334-6178 Fax: (505) 334-6170

1220 S. St. Francis Dr., Santa Fe, NM 87505 Phone: (505) 476-3460 Fax: (505) 476-3462

### State of New Mexico Energy, Minerals & Natural Resources Department OIL CONSERVATION DIVISION 1220 South St. Francis Dr. Santa Fe, NM 87505

Form C-102 Revised August 1, 2011 Submit one copy to appropriate District Office

AMENDED REPORT

#### WELL LOCATION AND ACREAGE DEDICATION PLAT

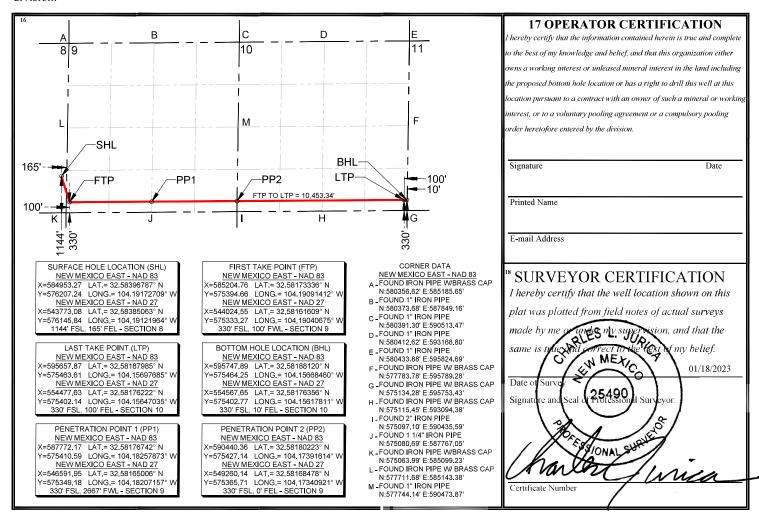
1 API Number		2 Pool Code 3 Pool Name						
		73280	BURTON FLAT, MORROW (PRO	GAS)				
4 Property Code		6 Well Number						
		KOALA 9 FED COM						
7 OGRID No. 372165		8 Operator Name PERMIAN RESOURCES OPERATING, LLC						

<sup>10</sup> Surface Location

UL or lot no.	Section	Township	Range	Lot Idn	Feet from the	North/South line	Feet from the	East/West line	County	ı
Р	8	20-S	28-E		1144'	SOUTH	165'	EAST	EDDY	
			11 Bo	ttom Ho	le Location I	f Different Fro	m Surface			•

	UL or lot no.	Section	Townshi	p Range	Lot Idn	Feet from the	North/South line	Feet from the	East/West line	County
	P	10	20 <b>-</b> S	28-E		330'	SOUTH	10'	EAST	EDDY
12	Dedicated Acres	s 13 Joint o	r Infill	14 Consolidati	on Code 15 C	Order No.				
	320									

No allowable will be assigned to this completion until all interests have been consolidated or a non-standard unit has been approved by the division.



District I

1625 N. French Dr., Hobbs, NM 88240 Phone: (575) 393-6161 Fax: (575) 393-0720 District II

811 S. First St., Artesia, NM 88210 Phone: (575) 748-1283 Fax: (575) 748-9720 <u>District III</u>

1000 Rio Brazos Road, Aztec, NM 87410 Phone: (505) 334-6178 Fax: (505) 334-6170 <u>District IV</u>

1220 S. St. Francis Dr., Santa Fe, NM 87505 Phone: (505) 476-3460 Fax: (505) 476-3462

# State of New Mexico Energy, Minerals & Natural Resources Department OIL CONSERVATION DIVISION 1220 South St. Francis Dr. Santa Fe, NM 87505

Form C-102 Revised August 1, 2011 Submit one copy to appropriate District Office

AMENDED REPORT

#### WELL LOCATION AND ACREAGE DEDICATION PLAT

1 API Numbe	1 API Number		2 Pool Code 3 Pool Name					
		73280	BURTON FLAT, MORROW (PRO	GAS)				
4 Property Code		5 Property Name						
		KOALA 9 FED COM						
7 OGRID No.		8 Operator Name						
372165		PERMIAN RESOUR	RCES OPERATING, LLC	3273.70'				

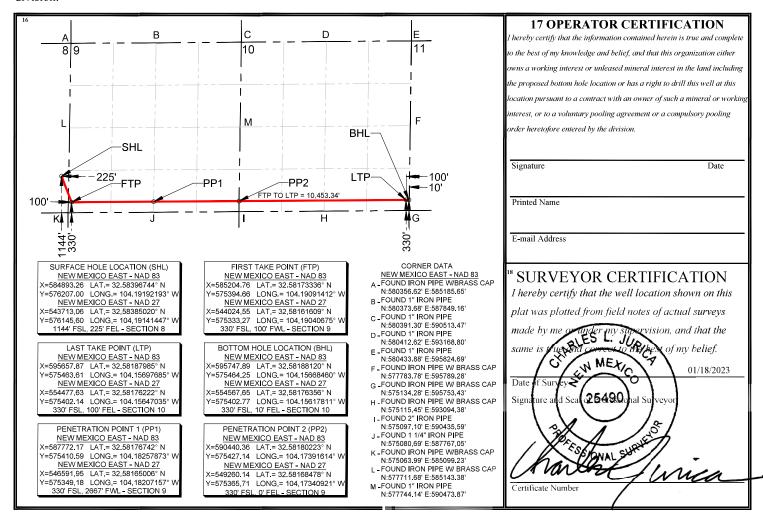
<sup>10</sup> Surface Location

	UL or lot no.	Section	Township	Range	Lot Idn	Feet from the	North/South line	Feet from the	East/West line	County	1
	P	8	20-S	28-E		1144'	SOUTH	225'	EAST	EDDY	
,	<sup>11</sup> Bottom Hole Location If Different From Surface										

Range | Lot Idn | Feet from the | North/South line | Feet from the

UL or lot no.	Section	Township	Range	Lot Idn	Feet from the	North/South line	Feet from the	East/West line	County
P	10	20 <b>-</b> S	28-E		330'	SOUTH	10'	EAST	EDDY
12 Dedicated Ac	res 13 Joint o	or Infill 14	Consolidation	Code 15 O	rder No.				
320									

No allowable will be assigned to this completion until all interests have been consolidated or a non-standard unit has been approved by the division.



KOALA 9 FED COM 114H, 124H, 134H (S/2 S/2)					
WI OWNER	TRACT	NET	WI	FORCE POOL INTEREST	
Colgate Production, LLC	1, 2, 3, 4	310.69	97.09%	Operator - Permian Resources Operating, LLC	
James H. Barnett	2	0.4	0.13%	Yes	
Bonefish, LLC	2	1.6	0.50%	Yes	
Lepakast Properties, LP	2	1.6	0.50%	Yes	
Avant Operating, LLC	2	0.32	0.10%	Yes	
Legion Production Partners, LLC	2	1.12	0.35%	Yes	
Double Cabin Minerals, LLC	2	0.16	0.05%	Yes	
Daniel Energy, Inc.	2	0.4	0.13%	Yes	
Pocahontas Oil Co., Inc.	2	1.6	0.50%	Yes	
Rutter & Wilbanks Corporation	2	1.6	0.50%	Subject to JOA	
Shepherd Oil & Gas, LLC	2	0.2550016	0.08%	Yes	
Charles W. Seltzer Trust	2	0.2549984	0.08%	Yes	
		320.00	100.00%		

3 SWAW SENW SWINE SENE SWAW (E) (F) (G) (H) (E) NMNM 013232	SENW SWINE SENE (F) (H) 20S 28E NMNM 01500
NWSW NESW NWSE NESE NWSW (L) (K) (J) (I)	NESW NWSE NESE (K) (J) (1)
swsw Tract 1 sesw (M) Tract 2 Tract 3 Swsw (M)	SESW Tract 4 <sub>SWSE</sub> SESE (P)

LESSEE OF RECORD	FORCE POOL	TRACT
Chi Energy, Inc.	Yes	2
Dexter Resources	Yes	2
NRM 84-D INCOME LTD	Yes	2
NRM Operating Co	Yes	3

#### OVERRIDING ROYALTY INTERESTS

Elizabeth S. Shelton Living Trust

Prescott A. Sherman Grandchildren's Trust f/b/o Cristina Elizabeth Shelton

Prescott A. Sherman Grandchildren's Trust f/b/o Amy Shelton Murrell

Katherine A. Swaney

Chi Energy, Inc.

Elise A. Lambuth

Estate of Katherine E. Carlisle

Eloise R. Carlisle, Estate

Colgate Production, LLC Case No. 23643 Exhibit A-3 Anna E. Alford Frances K. Alford Adam C. Swaney Ann E. Lambuth James B. Lambuth John Warner Alford John A. Lambuth Emily A. Carlisle Gene H. Davis Chi Energy, Inc. f/b/o Chi Royalty Pool The Wright NM Partners, LP V. W. Adams and wife, Joan Adams Estate of Benjamin I. Cooksey Estate of Suzanne Mitchell Russell C. Williams Robert J. Behme Fred A. Sullivan

\*Parties to be pooled are highlighted in yellow.

Colburn Oil, LP

Anthracite Energy Partners, LLC

Tailwag Resources, LLC



300 N. MARIENFELD STREET, SUITE 1000 MIDLAND, TX 79701

**OFFICE** 432.695.4222 **FAX** 432.695.4063

June 28, 2023 Via Certified Mail

Great Western Drilling Ltd. 700 W Louisiana Ave Midland, TX 79701

RE: Koala 9 Fed Com – Well Proposals

Section 9: All, Section 10: All, T20S-R28E, Bone Spring and Wolfcamp Formations Eddy County, New Mexico

To Whom It May Concern:

Permian Resources Operating, LLC ("Permian"), hereby proposes the drilling and completion of the following eleven (16) wells, the Koala 9 Fed Com 111H, 112H, 113H, 114H, 121H, 122H, 123H, 124H, 131H, 132H, 133H, 134H, 201H, 202H, 203H, & 204H at the following approximate locations within Township 20 South, Range 28 East:

#### 1. Koala 9 Fed Com 111H

SHL: At a legal location in the NE/4NE/4 of Section 8

BHL: At a legal location in Lot A of Section 10 FTP: At a legal location in Lot D of Section 9 LTP: At a legal location in Lot A of Section 10

TVD: 6,218'

TMD: Approximately 16,887'

Proration Unit: N2N2 of Sections 9 and 10

Targeted Interval: 1st Bone Spring Total Cost: See attached AFE

#### 2. Koala 9 Fed Com 112H

SHL: At a legal location in the NE/4NE/4 of Section 8

BHL: At a legal location in Lot H of Section 10 FTP: At a legal location in Lot E of Section 9 LTP: At a legal location in Lot H of Section 10

TVD: 6,218'

TMD: Approximately 16,887'

Proration Unit: S2N2 of Sections 9 and 10

Targeted Interval: 1st Bone Spring Total Cost: See attached AFE

#### 3. Koala 9 Fed Com 113H

SHL: At a legal location in the SE/4 of Section 8 BHL: At a legal location in Lot I of Section 10 FTP: At a legal location in Lot L of Section 9 LTP: At a legal location in Lot I of Section 10

TVD: 6,304'

TMD: Approximately 16,887'

Proration Unit: N2S2 of Sections 9 and 10

Targeted Interval: 1<sup>st</sup> Bone Spring Total Cost: See attached AFE Colgate Production, LLC Case No. 23643 Exhibit A-4

#### 4. Koala 9 Fed Com 114H

SHL: At a legal location in the SE/4 of Section 8 BHL: At a legal location in Lot P of Section 10 FTP: At a legal location in Lot M of Section 9 LTP: At a legal location in Lot P of Section 10

TVD: 6,304'

TMD: Approximately 16,887'

Proration Unit: S2S2 of Sections 9 and 10

Targeted Interval: 1st Bone Spring Total Cost: See attached AFE

#### 5. Koala 9 Fed Com 121H

SHL: At a legal location in the NE/4NE/4 of Section 8

BHL: At a legal location in Lot A of Section 10 FTP: At a legal location in Lot D of Section 9 LTP: At a legal location in Lot A of Section 10

TVD: 7,293'

TMD: Approximately 17982'

Proration Unit: N2N2 of Sections 9 and 10

Targeted Interval: 2<sup>nd</sup> Bone Spring Total Cost: See attached AFE

#### 6. Koala 9 Fed Com 122H

SHL: At a legal location in the NE/4NE/4 of Section 8

BHL: At a legal location in Lot H of Section 10 FTP: At a legal location in Lot E of Section 9 LTP: At a legal location in Lot H of Section 10

TVD: 7293'

TMD: Approximately 17982'

Proration Unit: S2N2 of Sections 9 and 10

Targeted Interval: 2<sup>nd</sup> Bone Spring Total Cost: See attached AFE

#### 7. Koala 9 Fed Com 123H

SHL: At a legal location in the SE/4 of Section 8 BHL: At a legal location in Lot I of Section 10 FTP: At a legal location in Lot L of Section 9 LTP: At a legal location in Lot I of Section 10

TVD: 7,329'

TMD: Approximately 17,982'

Proration Unit: N2S2 of Sections 9 and 10

Targeted Interval: 2<sup>nd</sup> Bone Spring Total Cost: See attached AFE

#### 8. Koala 9 Fed Com 124H

SHL: At a legal location in the SE/4 of Section 8 BHL: At a legal location in Lot P of Section 10 FTP: At a legal location in Lot M of Section 9 LTP: At a legal location in Lot P of Section 10

TVD: 7329'

TMD: Approximately 17982'

Proration Unit: S2S2 of Sections 9 and 10

Targeted Interval: 2nd Bone Spring Total Cost: See attached AFE

#### 9. Koala 9 Fed Com 131H

SHL: At a legal location the NE/4NE/4 of Section 8 BHL: At a legal location in Lot A of Section 10 FTP: At a legal location in Lot D of Section 9 LTP: At a legal location in Lot A of Section 10 TVD: 8498'

TMD: Approximately 19207'

Proration Unit: N2N2 of Sections 9 and 10

Targeted Interval: 3rd Bone Spring Total Cost: See attached AFE

#### 10. Koala 9 Fed Com 132H

SHL: At a legal location the NE/4NE/4 of Section 8 BHL: At a legal location in Lot H of Section 10 FTP: At a legal location in Lot E of Section 9 LTP: At a legal location in Lot H of Section 10

TVD: 8498'

TMD: Approximately 19207'

Proration Unit: S2N2 of Sections 9 and 10

Targeted Interval: 3<sup>rd</sup> Bone Spring Total Cost: See attached AFE

#### 11. Koala 9 Fed Com 133H

SHL: At a legal location the SE/4 of Section 8 BHL: At a legal location in Lot I of Section 10 FTP: At a legal location in Lot L of Section 9 LTP: At a legal location in Lot I of Section 10

TVD: 8524'

TMD: Approximately 19207'

Proration Unit: N2S2 of Sections 9 and 10

Targeted Interval: 3<sup>rd</sup> Bone Spring Total Cost: See attached AFE

#### 12. Koala 9 Fed Com 134H

SHL: At a legal location in the SE/4 of Section 8 BHL: At a legal location in Lot P of Section 10 FTP: At a legal location in Lot M of Section 9 LTP: At a legal location in Lot P of Section 10

TVD: 8524'

TMD: Approximately 19207'

Proration Unit: S2S2 of Sections 9 and 10

Targeted Interval: 3<sup>rd</sup> Bone Spring Total Cost: See attached AFE

#### 13. Koala 9 Fed Com 201H

SHL: At a legal location in the NE/4NE/4 of Section 8

BHL: At a legal location in Lot A of Section 10 FTP: At a legal location in Lot D of Section 9 LTP: At a legal location in Lot A of Section 10

TVD: 8844'

TMD: Approximately 19552'
Targeted Interval: Wolfcamp XY
Total Cost: See attached AFE

#### 14. Koala 9 Fed Com 202H

SHL: At a legal location in the SE/4 of Section 8 BHL: At a legal location in Lot H of Section 10 FTP: At a legal location in Lot E of Section 9 LTP: At a legal location in Lot H of Section 10

TVD: 8844'

TMD: Approximately 19552'
Targeted Interval: Wolfcamp XY
Total Cost: See attached AFE

#### 15. Koala 9 Fed Com 203H

SHL: At a legal location in the SE/4SE/4 of Section 8

BHL: At a legal location in Lot I of Section 10 FTP: At a legal location in Lot L of Section 9 LTP: At a legal location in Lot I of Section 10

TVD: 8854'

TMD: Approximately 19552'
Targeted Interval: Wolfcamp XY
Total Cost: See attached AFE

#### 16. Koala 9 Fed Com 204H

SHL: At a legal location in the SE/4SE/4 of Section 8

BHL: At a legal location in Lot P of Section 10 FTP: At a legal location in Lot M of Section 9 LTP: At a legal location in Lot P of Section 10

TVD: 8854'

TMD: Approximately 19552'
Targeted Interval: Wolfcamp XY
Total Cost: See attached AFE

The locations, TVDs, and targets are approximate and subject to change dependent on surface or subsurface issues encountered. Permian is proposing to drill these wells under the modified terms of the 1989 AAPL Operating Agreement and a form of said Operating Agreement is available upon request. The Operating Agreement has the following general provisions:

- -100%/300%/300% non-consent provisions
- \$10,000/\$1,000 drilling and producing rates
- Permian Resources Operating, LLC named as Operator

Please indicate your election to participate in the drilling and completion of the proposed wells in the space provided below. Please sign and return one copy of this letter, a signed copy of the proposed AFE, a signed copy of the insurance declaration and your geologic well requirements.

In the interest of time, should we not reach an agreement within thirty (30) days of the date of your receipt of this letter, Permian will apply to the New Mexico Oil Conservation Division for compulsory pooling of your interest into a spacing unit for the proposed well. If you do not wish to participate, Permian would be interested in acquiring your interest in the subject lands which is subject to further negotiation.

Thank you for your time and consideration, if you have any questions at all, please don't hesitate to contact me at 432.257.3886 or by email at mark.hajdik@permianres.com.

Respectfully,

Mulflejelik

Mark Hajdik

Senior Staff Landman

Enclosures

(Please indica	Well Elections: te your responses in the space	s below)
Well(s)	Elect to Participate	Elect to NOT Participate
Koala 9 Fed Com 111H		
Koala 9 Fed Com 112H		
Koala 9 Fed Com 113H		
Koala 9 Fed Com 114H		
Koala 9 Fed Com 121H		
Koala 9 Fed Com 122H		
Koala 9 Fed Com 123H		
Koala 9 Fed Com 124H		
Koala 9 Fed Com 131H		
Koala 9 Fed Com 132H		
Koala 9 Fed Com 133H		
Koala 9 Fed Com 134H		
Koala 9 Fed Com 201H		
Koala 9 Fed Com 202H		
Koala 9 Fed Com 203H		
Koala 9 Fed Com 204H		

Company Name (	(If Applicable):	
		_
By:		
Printed Name:		
Date:		

#### Participate / Rejection Declaration

Please return this page to Permian by the date specified in the letter, signed indicating your election to either participate in or reject this insurance program. If you reject the insurance coverage arranged by Permian, then, to the extent that Permian has an obligation to secure any such insurance on your behalf under any applicable agreements or otherwise, Permian will be relieved of such obligation, and Permian will assume that you maintain appropriate levels of insurance and will provide a current Certificate of Insurance upon request. If you fail to make an election within 30 days from receipt of this notice, you will be deemed a participant in the program as detailed on the attached and billed for your percentage participation as such.

I hereby elect to participate in the insurance coverage arranged by Permian Resources Operating, LLC
and understand that I will be charged for such participation.

I hereby elect to reject the insurance coverage arranged by Permian Resources Operation	ıg, İ	LI	L(	С.
---	-------	----	----	----

Agreed this	day of	, 2023 by:
Company Name	(If Applicable):	
Signature		
Printed Name		
Title		· · · · · · · · · · · · · · · · · · ·

Released to Imaging: 7/18/2023 4:49:59 PM

Total (\$)



## **Authorization for Expenditure**

AFE Number		
Drilling Total (\$)	\$3,590,000	_
Completion Total (\$)	\$4,701,336	
Facilities Total (\$)	\$717,342	
Flowback Total (\$)	\$905,000	
AFE Total (\$)	\$9.913.678	

AFE Description	9500' Lateral			
Property Name	Koala 9 Fed Com 114H	State	NM	
AFE Type	Drill and Complete			
Operator	Permian Resources Operating, LLC	Field	Delaware Basin - NM	
Scheduled Spud Date		Estimated TVD (ft)	See Proposal	
Target Zone	See Proposal	Estimated MD (ft)	See Proposal	
Sub-Target Zone				
Non Operator Approval				
Company				
Approved By				
Title				
Date				

Description

#### **Cost Estimate**

Account

, 1000 a	2000p	. ota. (+)	,,,,,,,,,,,,,,,,,,,,,,,,,,,,,,,,,,,,,,,	2000p.i.o	
8015.1000	IDC - PERMITS,LICENSES,ETC	\$15,000.00	8015.1100	IDC - STAKING & SURVEYING	\$15,000.00
8015.1200	IDC - LEGAL, TITLE SERVICES	\$13,000.00	8015.1300	IDC - SURFACE DAMAGE / ROW	\$35,000.00
8015.1310	IDC - PERMANENT EASEMENT	\$12,000.00	8015.1400	IDC - ROAD, LOCATIONS, PITS	\$108,333.33
8015.1500	IDC - RIG MOB / TRUCKING	\$100,000.00	8015.1600	IDC - RIG MOB / STANDBY RATE	\$30,000.00
8015.1700	IDC - DAYWORK CONTRACT	\$608,000.00	8015.1800	IDC - FOOTAGE CONTRACT	\$.00
8015.1900	IDC - DIRECTNL DRILL & SURVEY	\$264,000.00	8015.1950	IDC - Lost in hole	\$.00
8015.2000	IDC - CONDUCTOR HOLE & SERVICE	\$45,000.00	8015.2100	IDC - WIRELINE SVCS CASED&OPEN	\$.00
8015.2150	IDC - Drill Bit	\$87,500.00	8015.2200	IDC - TOOLS, STABILIZERS	\$70,000.00
8015.2300	IDC - FUEL / POWER	\$120,250.00	8015.2350	IDC - Fuel/Mud	\$84,000.00
8015.2400	IDC - RIG WATER	\$10,000.00	8015.2500	IDC - MUD/CHEMICALS/ACIDIZING	\$150,000.00
8015.2600	IDC - MUD LOGGING	\$.00	8015.2700	IDC - INSPECTION, TESTING & REPAIR	\$45,000.00
8015.2800	IDC - CORE ANALYSIS	\$.00	8015.2900	IDC - OPEN/CASED HOLE LOGGING	\$.00
8015.3000	IDC - CEMENT SERV/FLOAT EQUIP	\$160,000.00	8015.3100	IDC - CASING CREW & TOOLS	\$50,000.00
8015.3200	IDC - CONTRACT LABOR/ROUSTABOUT	\$15,000.00	8015.3400	IDC - MATERIALS & SUPPLIES	\$5,000.00
8015.3500	IDC - TRUCKING/VACUUM/ TRANSP	\$28,000.00	8015.3600	IDC - SOLIDS CONTROL/ CLOSED LOOP SYSTEM	\$57,200.00
8015.3700	IDC - DISPOSAL	\$117,500.00	8015.3800	IDC - WELLHEAD PREPARE/REPAIR	\$30,500.00
8015.3900	IDC - FISHING TOOLS & SERVICES	\$.00	8015.4100	IDC - RENTAL EQUIPMENT	\$38,000.00
8015.4200	IDC - MANCAMP	\$38,000.00	8015.4300	IDC - WELLSITE SUPERVISION	\$96,000.00
8015.4400	IDC - SUPERVISION/ENGINEERING	\$.00	8015.4600	IDC - SAFETY / ENVIRONMENTAL	\$13,400.00
8015.4800	IDC - OVERHEAD	\$.00	8015.5000	IDC - WELL CONTROL INSURANCE	\$12,521.67
8015.5200	IDC - CONTINGENCY	\$138,663.63			
Account	Description	Total (\$)	Account	Description	Total (\$)
8020.1000	TDC - CASING - CONDUCTOR	\$.00	8020.1100	TDC - CASING - SURFACE	\$33,834.25
8020.1200	TDC - CASING - INTERMEDIATE - 1	\$177,697.81	8020.1300	TDC - CASING - INTERMEDIATE 2	\$.00
8020.1400	TDC - CASING - PRODUCTION	\$700,724.06	8020.1500	TDC - WELLHEAD EQUIPMENT	\$65,875.00
8020.1700	TDC - PACKER/DOWNHOLE TOOLS	\$.00	8020.1800	TDC - CONTINGENCY	\$.00
Account	Description	Total (\$)	Account	Description	Total (\$)
8025.1000	ICC - STAKING & SURVEYING	\$.00	8025.1100	ICC - ROAD, LOCATIONS, PITS	\$10,500.00
2005 4000	100 01744110	\$.00	002000	100 110/12, 200/1110/10, 1110	<b>\$10,000.00</b>
8025.1200	ICC - COMPLETION RIG	\$.00	8025.1400	ICC - WIRELINE OPEN/CASED HOLE	\$40,000.00
8025.1200		<del></del>			
	ICC - COMPLETION RIG	\$.00	8025.1400	ICC - WIRELINE OPEN/CASED HOLE	\$40,000.00
8025.1500	ICC - COMPLETION RIG ICC - FUEL / POWER	\$.00 \$577,500.00	8025.1400 8025.1600 8025.1800	ICC - WIRELINE OPEN/CASED HOLE ICC - COILED TUBING	\$40,000.00 \$202,346.67
8025.1500 8025.1700	ICC - COMPLETION RIG ICC - FUEL / POWER ICC - CEMENTING & SERVICES	\$.00 \$577,500.00 \$.00	8025.1400 8025.1600 8025.1800	ICC - WIRELINE OPEN/CASED HOLE ICC - COILED TUBING ICC - WATER DISPOSAL/VACUUM TRUCK	\$40,000.00 \$202,346.67 \$16,747.50
8025.1500 8025.1700 8025.1900	ICC - COMPLETION RIG ICC - FUEL / POWER ICC - CEMENTING & SERVICES ICC - INSPECTION & TESTING	\$.00 \$577,500.00 \$.00 \$.00	8025.1400 8025.1600 8025.1800 8025.2000	ICC - WIRELINE OPEN/CASED HOLE ICC - COILED TUBING ICC - WATER DISPOSAL/VACUUM TRUCK ICC - TRUCKING	\$40,000.00 \$202,346.67 \$16,747.50 \$14,375.00
8025.1500 8025.1700 8025.1900 8025.2200	ICC - COMPLETION RIG ICC - FUEL / POWER ICC - CEMENTING & SERVICES ICC - INSPECTION & TESTING ICC - ELECTRIC LOGGING / PERFORATING	\$.00 \$577,500.00 \$.00 \$.00 \$492,476.25	8025.1400 8025.1600 8025.1800 8025.2000 8025.2300	ICC - WIRELINE OPEN/CASED HOLE ICC - COILED TUBING ICC - WATER DISPOSAL/VACUUM TRUCK ICC - TRUCKING ICC - COMPLETION FLUIDS	\$40,000.00 \$202,346.67 \$16,747.50 \$14,375.00 \$10,000.00

8025.3300	ICC - COMMUNICATIONS	\$.00	8025.3400	ICC - RENTAL EQUIPMENT	\$186,678.00
8025.3500	ICC - WELLSITE SUPERVISION	\$51,300.00	8025.3600	ICC - SUPERVISION/ENGINEERING	\$5,000.00
8025.3700	ICC - SAFETY / ENVIRONMENTAL	\$15,000.00	8025.3800	ICC - OVERHEAD	\$10,000.00
8025.4000	ICC - WELL CONTROL INSURANCE	\$.00	8025.4200	ICC - CONTINGENCY	\$.00
8025.3050	ICC - SOURCE WATER	\$230,571.43	8025.4400	ICC - COMPANY LABOR	\$.00
Account	Description	Total (\$)	Account	Description	Total (\$)
8030.1000	TCC - CASING - PRODUCTION	1	8030.1600	TCC - PROD LINER & EQUIPMENT	
8030.1700	TCC - PACKER/DOWNHOLE TOOLS		8030.2000	TCC - WELLHEAD EQUIPMENT	\$47,250.00
Account	Description	Total (\$)	Account	Description	Total (\$)
8035.1400	FAC - ROAD LOCATIONS PITS	\$41,666.67	8035.1600	FAC - TRANSPORTATION TRUCKING	\$5,000.00
8035.2200	FAC - CONTRACT LABOR / ROUSTAB	\$91,666.67	8035.2400	FAC - SUPERVISION	\$5,833.33
8035.2700	FAC - P-LINE F-LINE LINEPIPE	\$.00	8035.2900	FAC - TANK BATTERY	\$70,000.00
8035.3000	FAC - HEATER TREATER/SEPERATOR	\$135,608.33	8035.3200	FAC - VALVES FITTINGS & PIPE	\$108,333.33
8035.3300	FAC - CIRCULATING TRNSFER PUMP	\$7,500.00	8035.3400	FAC - METER & LACT	\$70,000.00
8035.3600	FAC - ELECTRICAL	\$55,000.00	8035.3700	FAC - COMM TELEMETRY & AUTOMAT	\$55,000.00
8035.3800	FAC - FLARE/COMBUSTER	\$15,833.33	8035.4500	FAC - CONTINGENCY	\$.00
8035.1300	FAC - SURFACE DAMAGE / ROW	\$5,000.00	8035.1500	FAC - MATERIALS & SUPPLIES	\$.00
8035.1700	FAC - RENTAL EQUIPMENT	\$4,166.67	8035.1800	FAC - FUEL / POWER	\$.00
8035.1900	FAC - WATER DISPOSAL / SWD	\$.00	8035.2000	FAC - WASTE DISPOSAL	\$.00
8035.2100	FAC - INSPECTION & TESTING	\$1,000.00	8035.2300	FAC - FRAC TANK RENTAL	\$.00
8035.2500	FAC - CONSULTING SERVICES	\$.00	8035.2600	FAC - INJECTION PUMP	\$.00
8035.3100	FAC - DEHYDRATOR EQUIPMENT	\$.00	8035.3500	FAC - COMPRESSOR	\$.00
8035.4000	FAC - SAFETY / ENVIRONMENTAL	\$733.33	8035.4100	FAC - OVERHEAD	\$.00
8035.4300	FAC - INSURANCE	\$.00	8035.1310	FAC - PEMANENT EASEMENT	\$.00
8035.4400	FAC - COMPANY LABOR	\$.00			
Account	Description	Total (\$)	Account	Description	Total (\$)
8036.1000	PLN - PERMITS LICENSES ETC	\$.00	8036.1100	PLN - STAKING & SURVEYING	\$.00
8036.1200	PLN - LEGAL TITLE SERVICES	\$.00	8036.1300	PLN - SURFACE DAMAGE / ROW	\$5,000.00
8036.1310	PLN - PEMANENT EASEMENT	\$.00	8036.1400	PLN - ROAD LOCATIONS PITS	\$.00
8036.1500	PLN - MATERIALS & SUPPLIES	\$.00	8036.1600	PLN - TRANSPORTATION TRUCKING	\$.00
8036.1700	PLN - RENTAL EQUIPMENT	\$.00	8036.1900	PLN - WATER DISPOSAL / SWD	\$.00
8036.2000	PLN - WASTE DISPOSAL	\$.00	8036.2100	PLN - INSPECTION & TESTING	\$.00
8036.2200	PLN - CONTRACT LABOR	\$.00	8036.2300	PLN - FRAC TANK RENTAL	\$.00
8036.2400	PLN - SUPERVISION	\$.00	8036.2500	PLN - CONSULTING SERVICES	\$.00
8036.2700	PLN - PIPELINE	\$.00	8036.2800	PLN - FLOWLINE	\$40,000.00
8036.2900	PLN - TANK BATTERY	\$.00	8036.3000	PLN - SEPARATOR / SCRUBBER	\$.00
8036.3100	PLN - TREATING EQUIPMENT	\$.00	8036.3200	PLN - VALVES FITTINGS & PIPE	\$.00
8036.3300	PLN - PUMP	\$.00	8036.3400	PLN - METER	\$.00
8036.3500	PLN - COMPRESSOR	\$.00	8036.3600	PLN - ELECTRICAL SUPPLIES	\$.00
8036.3610	PLN - POWER DISTRIBUTION MATERIAL	\$.00	8036.3620	PLN - POWER DISTRIBUTION LABOR	\$.00
8036.3700 8036.4300	PLN - AUTOMATION PLN - INSURANCE	\$.00	8036.4400 8036.4400	PLN - SAFETY / ENVIRONMENTAL PLN - COMPANY LABOR	\$.00 \$.00
8036.4500	PLN - CONTINGENCY	\$.00	0030.4400	PLIN - CUIVIPAINT LABOR	\$.00
				Book Anthony	T-(-1/A)
Account	Description I SO PROPERTY OF THE PROPERTY OF T	Total (\$)	Account	Description	Total (\$)
8040.1100	IFC - ROADS LOCATIONS / PITS	\$.00		IFC - COMPLETION RIG	\$30,000.00
8040.1400	IFC - WIRELINE OPEN/CASED HOLE	\$.00	8040.1500	IFC - FUEL / POWER  IFC - CEMENTING & SERVICES	\$.00 \$.00
8040.1600 8040.1899	IFC - COILED TUBING  IFC - FRAC WATER RECOVERY	\$250,000.00	8040.1700 8040.1900	IFC - DEMENTING & SERVICES  IFC - INSPECTION & TESTING	\$5,000.00
8040.2000	IFC - TRUCKING/VACUUM/TRANSP	\$20,000.00	8040.2200	IFC - ELECTRIC LOGGING/PERFORATING	\$5,000.00
8040.2300	IFC - COMPLETION FLUID	\$20,000.00	8040.2400	IFC - CASING CREW AND TOOLS	\$.00
8040.2600	IFC - CONTRACT LABOR/ROUSTABOUT	\$20,000.00	8040.2800	IFC - MATERIAL & SUPPLIES	\$.00
8040.2900	IFC - WELL TESTING / FLOWBACK	\$150,000.00	8040.3100	IFC - WELLHEAD/FRAC TREE REPAIR	\$.00
8040.3200	IFC - FISHING TOOLS & SERVICES	\$.00	8040.3400	IFC - RENTAL EQUIPMENT	\$50,000.00
8040.3500	IFC - WELLSITE SUPERVISION	\$20,000.00	8040.3700	IFC - SAFETY / ENVIRONMENTAL	\$5,000.00
8040.4200	IFC - CONTINGENCY	\$.00	8040.4400	IFC - COMPANY LABOR	\$.00
8040.4500	IFC - SWABBING	\$.00	8040.2500	IFC - WELL STIMULATION/FRACTURE	\$.00
Account	Description	Total (\$)	Account	Description	Total (\$)
8045.1100	TFC - TUBING	\$120,000.00	8045.1200	TFC - SUCKER RODS & ACCESSORY	\$.00
8045.1300	TFC - DOWNHOLE ARTIFICIAL LIFT EQPT	\$25,000.00	8045.1500	TFC - SUBSURFACE PUMPS	\$.00
8045.1600	TFC - PROD LINER & EQUIPMENT	\$.00	8045.1700	TFC - PACKER/DOWNHOLE TOOLS	\$10,000.00
8045.1900	TFC - PUMPING UNITS /SURFACE LIFT EQUIPMENT	\$.00	8045.2000	TFC - WELLHEAD EQUIPMENT	\$40,000.00
8045.2500	TFC - VALVES / CONNECTIONS / FITINGS	\$80,000.00	8045.3100	TFC - MEASURMENT EQUIPMENT	\$30,000.00
8045.3200	TFC - COMM, TELEMETRY & AUTOMATION	\$.00	8045.3400	TFC - CONTRACTOR LABOR INSTALL	\$30,000.00
8045.3500	TFC - CONTINGENCY	\$.00		TFC - COMPANY LABOR	\$.00



## **Authorization for Expenditure**

AFE Number		
Drilling Total (\$)	\$3,590,000	_
Completion Total (\$)	\$4,701,336	
Facilities Total (\$)	\$717,342	
Flowback Total (\$)	\$905,000	
AFE Total (\$)	\$9,913,678	

AFE Description	9500' Lateral			
Property Name	Koala 9 Fed Com 124H	State	NM	
AFE Type	Drill and Complete			
Operator	Permian Resources Operating, LLC	Field	Delaware Basin - NM	
Scheduled Spud Date		Estimated TVD (ft)	See Proposal	
Target Zone	See Proposal	Estimated MD (ft)	See Proposal	
Sub-Target Zone				
Non Operator Approval				
Company				
Approved By				
Title				
Date				

#### **Cost Estimate**

Account	Description	Total (\$)	Account	Description	Total (\$)
8015.1000	IDC - PERMITS,LICENSES,ETC	\$15,000.00	8015.1100	IDC - STAKING & SURVEYING	\$15,000.00
8015.1200	IDC - LEGAL, TITLE SERVICES	\$13,000.00	8015.1300	IDC - SURFACE DAMAGE / ROW	\$35,000.00
8015.1310	IDC - PERMANENT EASEMENT	\$12,000.00	8015.1400	IDC - ROAD, LOCATIONS, PITS	\$108,333.33
8015.1500	IDC - RIG MOB / TRUCKING	\$100,000.00	8015.1600	IDC - RIG MOB / STANDBY RATE	\$30,000.00
8015.1700	IDC - DAYWORK CONTRACT	\$608,000.00	8015.1800	IDC - FOOTAGE CONTRACT	\$.00
8015.1900	IDC - DIRECTNL DRILL & SURVEY	\$264,000.00	8015.1950	IDC - Lost in hole	\$.00
8015.2000	IDC - CONDUCTOR HOLE & SERVICE	\$45,000.00	8015.2100	IDC - WIRELINE SVCS CASED&OPEN	\$.00
8015.2150	IDC - Drill Bit	\$87,500.00	8015.2200	IDC - TOOLS, STABILIZERS	\$70,000.00
8015.2300	IDC - FUEL / POWER	\$120,250.00	8015.2350	IDC - Fuel/Mud	\$84,000.00
8015.2400	IDC - RIG WATER	\$10,000.00	8015.2500	IDC - MUD/CHEMICALS/ACIDIZING	\$150,000.00
8015.2600	IDC - MUD LOGGING	\$.00	8015.2700	IDC - INSPECTION, TESTING & REPAIR	\$45,000.00
8015.2800	IDC - CORE ANALYSIS	\$.00	8015.2900	IDC - OPEN/CASED HOLE LOGGING	\$.00
8015.3000	IDC - CEMENT SERV/FLOAT EQUIP	\$160,000.00	8015.3100	IDC - CASING CREW & TOOLS	\$50,000.00
8015.3200	IDC - CONTRACT LABOR/ROUSTABOUT	\$15,000.00	8015.3400	IDC - MATERIALS & SUPPLIES	\$5,000.00
8015.3500	IDC - TRUCKING/VACUUM/ TRANSP	\$28,000.00	8015.3600	IDC - SOLIDS CONTROL/ CLOSED LOOP SYSTEM	\$57,200.00
8015.3700	IDC - DISPOSAL	\$117,500.00	8015.3800	IDC - WELLHEAD PREPARE/REPAIR	\$30,500.00
8015.3900	IDC - FISHING TOOLS & SERVICES	\$.00	8015.4100	IDC - RENTAL EQUIPMENT	\$38,000.00
8015.4200	IDC - MANCAMP	\$38,000.00	8015.4300	IDC - WELLSITE SUPERVISION	\$96,000.00
8015.4400	IDC - SUPERVISION/ENGINEERING	\$.00	8015.4600	IDC - SAFETY / ENVIRONMENTAL	\$13,400.00
8015.4800	IDC - OVERHEAD	\$.00	8015.5000	IDC - WELL CONTROL INSURANCE	\$12,521.67
8015.5200	IDC - CONTINGENCY	\$138,663.63			
Account	Description	Total (\$)	Account	Description	Total (\$)
8020.1000	TDC - CASING - CONDUCTOR	\$.00	8020.1100	TDC - CASING - SURFACE	\$33,834.25
8020.1200	TDC - CASING - INTERMEDIATE - 1	\$177,697.81	8020.1300	TDC - CASING - INTERMEDIATE 2	\$.00
8020.1400	TDC - CASING - PRODUCTION	\$700,724.06	8020.1500	TDC - WELLHEAD EQUIPMENT	\$65,875.00
8020.1700	TDC - PACKER/DOWNHOLE TOOLS	\$.00	8020.1800	TDC - CONTINGENCY	\$.00
Account	Description	Total (\$)	Account	Description	Total (\$)
8025.1000	ICC - STAKING & SURVEYING	\$.00	8025.1100	ICC - ROAD, LOCATIONS, PITS	\$10,500.00
8025.1200	ICC - COMPLETION RIG	\$.00	8025.1400	ICC - WIRELINE OPEN/CASED HOLE	\$40,000.00
8025.1500	ICC - FUEL / POWER	\$577,500.00	8025.1600	ICC - COILED TUBING	\$202,346.67
8025.1700	ICC - CEMENTING & SERVICES	\$.00	8025.1800	ICC - WATER DISPOSAL/VACUUM TRUCK	\$16,747.50
8025.1900	ICC - INSPECTION & TESTING	\$.00	8025.2000	ICC - TRUCKING	\$14,375.00
8025.2200	ICC - ELECTRIC LOGGING / PERFORATING	\$492,476.25	8025.2300	ICC - COMPLETION FLUIDS	\$10,000.00
8025.2400	ICC - CASING CREW AND TOOLS	\$.00	8025.2500	ICC - WELL STIMULATION/FRACTUR	\$2,608,020.00
8025.2600	ICC - CONTRACT LABOR/ROUSTABOUT	\$15,000.00	8025.3000	ICC - WATER HANDLING	\$128,571.43
8025.3100	ICC - WELLHEAD/FRACTREE REPAIR	\$40,000,00	8025.3200	ICC - FISHING TOOLS & SERVICES	\$.00

8025.3300	ICC - COMMUNICATIONS	\$.00	8025.3400	ICC - RENTAL EQUIPMENT	\$186,678.00
8025.3500	ICC - WELLSITE SUPERVISION	\$51,300.00	8025.3600	ICC - SUPERVISION/ENGINEERING	\$5,000.00
8025.3700	ICC - SAFETY / ENVIRONMENTAL	\$15,000.00	8025.3800	ICC - OVERHEAD	\$10,000.00
8025.4000	ICC - WELL CONTROL INSURANCE	\$.00	8025.4200	ICC - CONTINGENCY	\$.00
8025.3050	ICC - SOURCE WATER	\$230,571.43	8025.4400	ICC - COMPANY LABOR	\$.00
Account	Description	Total (\$)	Account	Description	Total (\$)
8030.1000	TCC - CASING - PRODUCTION		8030.1600	TCC - PROD LINER & EQUIPMENT	
8030.1700	TCC - PACKER/DOWNHOLE TOOLS		8030.2000	TCC - WELLHEAD EQUIPMENT	\$47,250.00
Account	Description	Total (\$)	Account	Description	Total (\$)
8035.1400	FAC - ROAD LOCATIONS PITS	\$41,666.67	8035.1600	FAC - TRANSPORTATION TRUCKING	\$5,000.00
8035.2200	FAC - CONTRACT LABOR / ROUSTAB	\$91,666.67	8035.2400	FAC - SUPERVISION	\$5,833.33
8035.2700	FAC - P-LINE F-LINE LINEPIPE	\$.00	8035.2900	FAC - TANK BATTERY	\$70,000.00
8035.3000	FAC - HEATER TREATER/SEPERATOR	\$135,608.33	8035.3200	FAC - VALVES FITTINGS & PIPE	\$108,333.33
8035.3300	FAC - CIRCULATING TRNSFER PUMP	\$7,500.00	8035.3400	FAC - METER & LACT	\$70,000.00
8035.3600	FAC - ELECTRICAL	\$55,000.00	8035.3700	FAC - COMM TELEMETRY & AUTOMAT	\$55,000.00
8035.3800	FAC - FLARE/COMBUSTER	\$15,833.33	8035.4500	FAC - CONTINGENCY	\$.00
8035.1300	FAC - SURFACE DAMAGE / ROW	\$5,000.00	8035.1500	FAC - MATERIALS & SUPPLIES	\$.00
8035.1700	FAC - RENTAL EQUIPMENT	\$4,166.67	8035.1800	FAC - FUEL / POWER	\$.00
8035.1900	FAC - WATER DISPOSAL / SWD	\$.00	8035.2000	FAC - WASTE DISPOSAL	\$.00
8035.2100	FAC - INSPECTION & TESTING	\$1,000.00	8035.2300	FAC - FRAC TANK RENTAL	\$.00
8035.2500	FAC - CONSULTING SERVICES	\$.00	8035.2600	FAC - INJECTION PUMP	\$.00
8035.3100	FAC - DEHYDRATOR EQUIPMENT	\$.00	8035.3500	FAC - COMPRESSOR	\$.00
8035.4000	FAC - SAFETY / ENVIRONMENTAL	\$733.33	8035.4100	FAC - OVERHEAD	\$.00
8035.4300	FAC - INSURANCE	\$.00	8035.1310	FAC - PEMANENT EASEMENT	\$.00
8035.4400	FAC - COMPANY LABOR	\$.00			
Account	Description	Total (\$)	Account	Description	Total (\$)
8036.1000	PLN - PERMITS LICENSES ETC	\$.00	8036.1100	PLN - STAKING & SURVEYING	\$.00
8036.1200	PLN - LEGAL TITLE SERVICES	\$.00	8036.1300	PLN - SURFACE DAMAGE / ROW	\$5,000.00
8036.1310	PLN - PEMANENT EASEMENT	\$.00	8036.1400	PLN - ROAD LOCATIONS PITS	\$.00
8036.1500	PLN - MATERIALS & SUPPLIES	\$.00	8036.1600	PLN - TRANSPORTATION TRUCKING	\$.00
8036.1700	PLN - RENTAL EQUIPMENT	\$.00	8036.1900	PLN - WATER DISPOSAL / SWD	\$.00
8036.2000	PLN - WASTE DISPOSAL PLN - CONTRACT LABOR	\$.00	8036.2100	PLN - INSPECTION & TESTING PLN - FRAC TANK RENTAL	\$.00
8036.2200 8036.2400	PLN - SUPERVISION	\$.00 \$.00	8036.2300 8036.2500	PLN - CONSULTING SERVICES	\$.00 \$.00
8036.2700	PLN - PIPELINE	\$.00	8036.2800	PLN - FLOWLINE	\$40,000.00
8036.2900	PLN - TANK BATTERY	\$.00	8036.3000	PLN - SEPARATOR / SCRUBBER	\$.00
8036.3100	PLN - TREATING EQUIPMENT	\$.00	8036.3200	PLN - VALVES FITTINGS & PIPE	\$.00
8036.3300	PLN - PUMP	\$.00	8036.3400	PLN - METER	\$.00
8036.3500	PLN - COMPRESSOR	\$.00	8036.3600	PLN - ELECTRICAL SUPPLIES	\$.00
8036.3610	PLN - POWER DISTRIBUTION MATERIAL	\$.00	8036.3620	PLN - POWER DISTRIBUTION LABOR	\$.00
8036.3700	PLN - AUTOMATION	\$.00	8036.4000	PLN - SAFETY / ENVIRONMENTAL	\$.00
8036.4300	PLN - INSURANCE	\$.00	8036.4400	PLN - COMPANY LABOR	\$.00
8036.4500	PLN - CONTINGENCY	\$.00			
Account	Description	Total (\$)	Account	Description	Total (\$)
8040.1100	IFC - ROADS LOCATIONS / PITS	\$.00	8040.1200	IFC - COMPLETION RIG	\$30,000.00
8040.1400	IFC - WIRELINE OPEN/CASED HOLE	\$.00	8040.1500	IFC - FUEL / POWER	\$.00
8040.1600	IFC - COILED TUBING	\$.00	8040.1700	IFC - CEMENTING & SERVICES	\$.00
8040.1899	IFC - FRAC WATER RECOVERY	\$250,000.00	8040.1900	IFC - INSPECTION & TESTING	\$5,000.00
8040.2000	IFC - TRUCKING/VACUUM/TRANSP	\$20,000.00	8040.2200	IFC - ELECTRIC LOGGING/PERFORATING	\$.00
8040.2300	IFC - COMPLETION FLUID	\$20,000.00	8040.2400	IFC - CASING CREW AND TOOLS	\$.00
8040.2600	IFC - CONTRACT LABOR/ROUSTABOUT	\$20,000.00	8040.2800	IFC - MATERIAL & SUPPLIES	\$.00
8040.2900	IFC - WELL TESTING / FLOWBACK	\$150,000.00	8040.3100	IFC - WELLHEAD/FRAC TREE REPAIR	\$.00
8040.3200	IFC - FISHING TOOLS & SERVICES	\$.00	8040.3400	IFC - RENTAL EQUIPMENT	\$50,000.00
8040.3500	IFC - WELLSITE SUPERVISION	\$20,000.00	8040.3700	IFC - SAFETY / ENVIRONMENTAL	\$5,000.00
8040.4200	IFC - CONTINGENCY	\$.00	8040.4400	IFC - COMPANY LABOR	\$.00
8040.4500	IFC - SWABBING	\$.00	8040.2500	IFC - WELL STIMULATION/FRACTURE	\$.00
Account	Description	Total (\$)	Account	Description	Total (\$)
8045.1100	TFC - TUBING	\$120,000.00	8045.1200	TFC - SUCKER RODS & ACCESSORY	\$.00
8045.1300	TFC - DOWNHOLE ARTIFICIAL LIFT EQPT	\$25,000.00	8045.1500	TFC - SUBSURFACE PUMPS	\$.00
8045.1600	TFC - PROD LINER & EQUIPMENT	\$.00	8045.1700	TFC - PACKER/DOWNHOLE TOOLS	\$10,000.00
8045.1900	TFC - PUMPING UNITS /SURFACE LIFT EQUIPMENT	\$.00	8045.2000	TFC - WELLHEAD EQUIPMENT	\$40,000.00
8045.2500	TFC - VALVES / CONNECTIONS / FITINGS	\$80,000.00	8045.3100	TFC - MEASURMENT EQUIPMENT	\$30,000.00
8045.3200	TFC - COMM, TELEMETRY & AUTOMATION	\$.00	8045.3400	TFC - CONTRACTOR LABOR INSTALL	\$30,000.00
8045.3500	TFC - CONTINGENCY	\$.00	8045.4400	TFC - COMPANY LABOR	\$.00



# **Authorization for Expenditure**

AFE Number		
Drilling Total (\$)	\$3,590,000	
Completion Total (\$)	\$4,701,336	
Facilities Total (\$)	\$717,342	
Flowback Total (\$)	\$905,000	
AFE Total (\$)	- \$9,913,678	

AFE Description	9500' Lateral			
Property Name	Koala 9 FEd Com 134H	State	NM	
AFE Type	Drill and Complete			
Operator	Permian Resources Operating, LLC	Field	Delaware Basin - NM	
Scheduled Spud Date		Estimated TVD (ft)	See Proposal	
Target Zone	See Proposal	Estimated MD (ft)	See Proposal	
Sub-Target Zone				
Non Operator Approval				
Company				
Approved By				
Title				
Date				

#### **Cost Estimate**

Account	Description	Total (\$)	Account	Description	Total (\$)
8015.1000	IDC - PERMITS,LICENSES,ETC	\$15,000.00	8015.1100	IDC - STAKING & SURVEYING	\$15,000.00
8015.1200	IDC - LEGAL, TITLE SERVICES	\$13,000.00	8015.1300	IDC - SURFACE DAMAGE / ROW	\$35,000.00
8015.1310	IDC - PERMANENT EASEMENT	\$12,000.00	8015.1400	IDC - ROAD, LOCATIONS, PITS	\$108,333.33
8015.1500	IDC - RIG MOB / TRUCKING	\$100,000.00	8015.1600	IDC - RIG MOB / STANDBY RATE	\$30,000.00
8015.1700	IDC - DAYWORK CONTRACT	\$608,000.00	8015.1800	IDC - FOOTAGE CONTRACT	\$.00
8015.1900	IDC - DIRECTNL DRILL & SURVEY	\$264,000.00	8015.1950	IDC - Lost in hole	\$.00
8015.2000	IDC - CONDUCTOR HOLE & SERVICE	\$45,000.00	8015.2100	IDC - WIRELINE SVCS CASED&OPEN	\$.00
8015.2150	IDC - Drill Bit	\$87,500.00	8015.2200	IDC - TOOLS, STABILIZERS	\$70,000.00
8015.2300	IDC - FUEL / POWER	\$120,250.00	8015.2350	IDC - Fuel/Mud	\$84,000.00
8015.2400	IDC - RIG WATER	\$10,000.00	8015.2500	IDC - MUD/CHEMICALS/ACIDIZING	\$150,000.00
8015.2600	IDC - MUD LOGGING	\$.00	8015.2700	IDC - INSPECTION, TESTING & REPAIR	\$45,000.00
8015.2800	IDC - CORE ANALYSIS	\$.00	8015.2900	IDC - OPEN/CASED HOLE LOGGING	\$.00
8015.3000	IDC - CEMENT SERV/FLOAT EQUIP	\$160,000.00	8015.3100	IDC - CASING CREW & TOOLS	\$50,000.00
8015.3200	IDC - CONTRACT LABOR/ROUSTABOUT	\$15,000.00	8015.3400	IDC - MATERIALS & SUPPLIES	\$5,000.00
8015.3500	IDC - TRUCKING/VACUUM/ TRANSP	\$28,000.00	8015.3600	IDC - SOLIDS CONTROL/ CLOSED LOOP SYSTEM	\$57,200.00
8015.3700	IDC - DISPOSAL	\$117,500.00	8015.3800	IDC - WELLHEAD PREPARE/REPAIR	\$30,500.00
8015.3900	IDC - FISHING TOOLS & SERVICES	\$.00	8015.4100	IDC - RENTAL EQUIPMENT	\$38,000.00
8015.4200	IDC - MANCAMP	\$38,000.00	8015.4300	IDC - WELLSITE SUPERVISION	\$96,000.00
8015.4400	IDC - SUPERVISION/ENGINEERING	\$.00	8015.4600	IDC - SAFETY / ENVIRONMENTAL	\$13,400.00
8015.4800	IDC - OVERHEAD	\$.00	8015.5000	IDC - WELL CONTROL INSURANCE	\$12,521.67
8015.5200	IDC - CONTINGENCY	\$138,663.63			
Account	Description	Total (\$)	Account	Description	Total (\$)
8020.1000	TDC - CASING - CONDUCTOR	\$.00	8020.1100	TDC - CASING - SURFACE	\$33,834.25
8020.1200	TDC - CASING - INTERMEDIATE - 1	\$177,697.81	8020.1300	TDC - CASING - INTERMEDIATE 2	\$.00
8020.1400	TDC - CASING - PRODUCTION	\$700,724.06	8020.1500	TDC - WELLHEAD EQUIPMENT	\$65,875.00
8020.1700	TDC - PACKER/DOWNHOLE TOOLS	\$.00	8020.1800	TDC - CONTINGENCY	\$.00
Account	Description	Total (\$)	Account	Description	Total (\$)
8025.1000	ICC - STAKING & SURVEYING	\$.00	8025.1100	ICC - ROAD, LOCATIONS, PITS	\$10,500.00
8025.1200	ICC - COMPLETION RIG	\$.00	8025.1400	ICC - WIRELINE OPEN/CASED HOLE	\$40,000.00
8025.1500	ICC - FUEL / POWER	\$577,500.00	8025.1600	ICC - COILED TUBING	\$202,346.67
8025.1700	ICC - CEMENTING & SERVICES	\$.00	8025.1800	ICC - WATER DISPOSAL/VACUUM TRUCK	\$16,747.50
8025.1900	ICC - INSPECTION & TESTING	\$.00	8025.2000	ICC - TRUCKING	\$14,375.00
8025.2200	ICC - ELECTRIC LOGGING / PERFORATING	\$492,476.25	8025.2300	ICC - COMPLETION FLUIDS	\$10,000.00
8025.2400	ICC - CASING CREW AND TOOLS	\$.00	8025.2500	ICC - WELL STIMULATION/FRACTUR	\$2,608,020.00
8025.2600	ICC - CONTRACT LABOR/ROUSTABOUT	\$15,000.00	8025.3000	ICC - WATER HANDLING	\$128,571.43
8025.3100	ICC - WELLHEAD/FRACTREE REPAIR	\$40,000.00	8025.3200	ICC - FISHING TOOLS & SERVICES	\$.00

8025.3300	ICC - COMMUNICATIONS	\$.00	8025.3400	ICC - RENTAL EQUIPMENT	\$186,678.00
8025.3500	ICC - WELLSITE SUPERVISION	\$51,300.00	8025.3600	ICC - SUPERVISION/ENGINEERING	\$5,000.00
8025.3700	ICC - SAFETY / ENVIRONMENTAL	\$15,000.00	8025.3800	ICC - OVERHEAD	\$10,000.00
8025.4000	ICC - WELL CONTROL INSURANCE	\$.00	8025.4200	ICC - CONTINGENCY	\$.00
8025.3050	ICC - SOURCE WATER	\$230,571.43	8025.4400	ICC - COMPANY LABOR	\$.00
Account	Description	Total (\$)	Account	Description	Total (\$)
8030.1000	TCC - CASING - PRODUCTION		8030.1600	TCC - PROD LINER & EQUIPMENT	
8030.1700	TCC - PACKER/DOWNHOLE TOOLS		8030.2000	TCC - WELLHEAD EQUIPMENT	\$47,250.00
Account	Description	Total (\$)	Account	Description	Total (\$)
8035.1400	FAC - ROAD LOCATIONS PITS	\$41,666.67	8035.1600	FAC - TRANSPORTATION TRUCKING	\$5,000.00
8035.2200	FAC - CONTRACT LABOR / ROUSTAB	\$91,666.67	8035.2400	FAC - SUPERVISION	\$5,833.33
8035.2700	FAC - P-LINE F-LINE LINEPIPE	\$.00	8035.2900	FAC - TANK BATTERY	\$70,000.00
8035.3000	FAC - HEATER TREATER/SEPERATOR	\$135,608.33	8035.3200	FAC - VALVES FITTINGS & PIPE	\$108,333.33
8035.3300	FAC - CIRCULATING TRNSFER PUMP	\$7,500.00	8035.3400	FAC - METER & LACT	\$70,000.00
8035.3600	FAC - ELECTRICAL	\$55,000.00	8035.3700	FAC - COMM TELEMETRY & AUTOMAT	\$55,000.00
8035.3800	FAC - FLARE/COMBUSTER	\$15,833.33	8035.4500	FAC - CONTINGENCY	\$.00
8035.1300	FAC - SURFACE DAMAGE / ROW	\$5,000.00	8035.1500	FAC - MATERIALS & SUPPLIES	\$.00
8035.1700	FAC - RENTAL EQUIPMENT	\$4,166.67	8035.1800	FAC - FUEL / POWER	\$.00
8035.1900	FAC - WATER DISPOSAL / SWD	\$.00	8035.2000	FAC - WASTE DISPOSAL	\$.00
8035.2100	FAC - INSPECTION & TESTING	\$1,000.00	8035.2300	FAC - FRAC TANK RENTAL	\$.00
8035.2500	FAC - CONSULTING SERVICES	\$.00	8035.2600	FAC - INJECTION PUMP	\$.00
8035.3100	FAC - DEHYDRATOR EQUIPMENT	\$.00	8035.3500	FAC - COMPRESSOR	\$.00
8035.4000	FAC - SAFETY / ENVIRONMENTAL	\$733.33	8035.4100	FAC - OVERHEAD	\$.00
8035.4300	FAC - INSURANCE	\$.00	8035.1310	FAC - PEMANENT EASEMENT	\$.00
8035.4400	FAC - COMPANY LABOR	\$.00			
Account	Description	Total (\$)	Account	Description	Total (\$)
8036.1000	PLN - PERMITS LICENSES ETC	\$.00	8036.1100	PLN - STAKING & SURVEYING	\$.00
8036.1200	PLN - LEGAL TITLE SERVICES	\$.00	8036.1300	PLN - SURFACE DAMAGE / ROW	\$5,000.00
8036.1310	PLN - PEMANENT EASEMENT	\$.00	8036.1400	PLN - ROAD LOCATIONS PITS	\$.00
8036.1500	PLN - MATERIALS & SUPPLIES	\$.00	8036.1600	PLN - TRANSPORTATION TRUCKING	\$.00
8036.1700	PLN - RENTAL EQUIPMENT	\$.00	8036.1900	PLN - WATER DISPOSAL / SWD	\$.00
8036.2000	PLN - WASTE DISPOSAL	\$.00	8036.2100	PLN - INSPECTION & TESTING	\$.00
8036.2200 8036.2400	PLN - CONTRACT LABOR PLN - SUPERVISION	\$.00 \$.00	8036.2300 8036.2500	PLN - FRAC TANK RENTAL PLN - CONSULTING SERVICES	\$.00 \$.00
8036.2700	PLN - PIPELINE	\$.00	8036.2800	PLN - FLOWLINE  PLN - FLOWLINE	\$40,000.00
8036.2900	PLN - TANK BATTERY	\$.00	8036.3000	PLN - SEPARATOR / SCRUBBER	\$.00
8036.3100	PLN - TREATING EQUIPMENT	\$.00	8036.3200	PLN - VALVES FITTINGS & PIPE	\$.00
8036.3300	PLN - PUMP	\$.00	8036.3400	PLN - METER	\$.00
8036.3500	PLN - COMPRESSOR	\$.00	8036.3600	PLN - ELECTRICAL SUPPLIES	\$.00
8036.3610	PLN - POWER DISTRIBUTION MATERIAL	\$.00	8036.3620	PLN - POWER DISTRIBUTION LABOR	\$.00
8036.3700	PLN - AUTOMATION	\$.00	8036.4000	PLN - SAFETY / ENVIRONMENTAL	\$.00
8036.4300	PLN - INSURANCE	\$.00	8036.4400	PLN - COMPANY LABOR	\$.00
8036.4500	PLN - CONTINGENCY	\$.00			
Account	Description	Total (\$)	Account	Description	Total (\$)
8040.1100	IFC - ROADS LOCATIONS / PITS	\$.00	8040.1200	IFC - COMPLETION RIG	\$30,000.00
8040.1400	IFC - WIRELINE OPEN/CASED HOLE	\$.00	8040.1500	IFC - FUEL / POWER	\$.00
8040.1600	IFC - COILED TUBING	\$.00	8040.1700	IFC - CEMENTING & SERVICES	\$.00
8040.1899	IFC - FRAC WATER RECOVERY	\$250,000.00	8040.1900	IFC - INSPECTION & TESTING	\$5,000.00
8040.2000	IFC - TRUCKING/VACUUM/TRANSP	\$20,000.00	8040.2200	IFC - ELECTRIC LOGGING/PERFORATING	\$.00
8040.2300	IFC - COMPLETION FLUID	\$20,000.00	8040.2400	IFC - CASING CREW AND TOOLS	\$.00
8040.2600	IFC - CONTRACT LABOR/ROUSTABOUT	\$20,000.00	8040.2800	IFC - MATERIAL & SUPPLIES	\$.00
8040.2900	IFC - WELL TESTING / FLOWBACK	\$150,000.00	8040.3100	IFC - WELLHEAD/FRAC TREE REPAIR	\$.00
8040.3200	IFC - FISHING TOOLS & SERVICES	\$.00	8040.3400	IFC - RENTAL EQUIPMENT	\$50,000.00
8040.3500	IFC - WELLSITE SUPERVISION	\$20,000.00	8040.3700	IFC - SAFETY / ENVIRONMENTAL	\$5,000.00
8040.4200	IFC - CONTINGENCY	\$.00	8040.4400	IFC - COMPANY LABOR	\$.00
8040.4500	IFC - SWABBING	\$.00	8040.2500	IFC - WELL STIMULATION/FRACTURE	\$.00
Account	Description	Total (\$)	Account	Description	Total (\$)
8045.1100	TFC - TUBING	\$120,000.00	8045.1200	TFC - SUCKER RODS & ACCESSORY	\$.00
8045.1300	TFC - DOWNHOLE ARTIFICIAL LIFT EQPT	\$25,000.00	8045.1500	TFC - SUBSURFACE PUMPS	\$.00
8045.1600	TFC - PROD LINER & EQUIPMENT	\$.00	8045.1700	TFC - PACKER/DOWNHOLE TOOLS	\$10,000.00
8045.1900	TFC - PUMPING UNITS /SURFACE LIFT EQUIPMENT	\$.00	8045.2000	TFC - WELLHEAD EQUIPMENT	\$40,000.00
8045.2500	TFC - VALVES / CONNECTIONS / FITINGS	\$80,000.00	8045.3100	TFC - MEASURMENT EQUIPMENT	\$30,000.00
8045.3200	TFC - COMM, TELEMETRY & AUTOMATION	\$.00	8045.3400	TFC - CONTRACTOR LABOR INSTALL	\$30,000.00
8045.3500	TFC - CONTINGENCY	\$.00	8045.4400	TFC - COMPANY LABOR	\$.00

#### Koala Communication Timeline

March 2023 – Initial proposals sent for the Koala Wells

**March - July 2023** – Exchanged correspondence and phone calls with various parties providing JOA drafts, interest calculations, and overall development plan updates.

July 2023 – Provided Great Western Drilling their interest and a copy of the requested JOA, have not received feedback or signatures to date. Provided Pocahontas Oil a copy of the JOA. They submitted paperwork intended to participate but have not signed the JOA to date.

July 17, 2023 – Rutter and Wilbanks submitted their executed copy of the JOA

**July 2023 to present** – Several parties have not responded to the proposals that were received or were planning to participate via the pooling order.

Colgate Production, LLC Case No. 23643 Exhibit A-5

# STATE OF NEW MEXICO DEPARTMENT OF ENERGY, MINERALS AND NATURAL RESOURCES OIL CONSERVATION DIVISION

APPLICATION OF COLGATE PRODUCTION, LLC FOR COMPULSORY POOLING, EDDY COUNTY, NEW MEXICO.

CASE NO. 23640 - 23643

APPLICATION OF COLGATE PRODUCTION, LLC FOR COMPULSORY POOLING, EDDY COUNTY, NEW MEXICO.

CASE NO. 23644 & 23645

#### SELF-AFFIRMED STATEMENT OF CHRISTOPHER CANTIN

- I am a geologist with Permian Resources Operating, LLC ("Permian Resources").
   I am over 18 years of age, have personal knowledge of the matters addressed herein, and am competent to provide this Self-Affirmed Statement.
  - 2. I am familiar with the geological matters that pertain to the above-referenced case.
- 3. **Exhibit B-1** is a regional locator map that identifies the Koala project area, in proximity to the Capitan Reef within the Delaware Basin, for the Bone Spring & Wolfcamp horizontal spacing units that are the subject of these applications.
- 4. **Exhibit B-2** is a cross section location map for the proposed horizontal spacing units within the Bone Spring formation. The approximate wellbore paths for the proposed **Koala 9 Fed Com 111H-114H**, **Koala 9 Fed Com 121H-124H**, **and Koala 9 Fed Com 131H-134H** wells ("Wells") are represented by black dashed lines. Existing producing wells in the targeted interval are represented by solid lines. This map identifies the cross-section running from A-A' with the cross-section wells' names and a black line in proximity to the proposed Wells. The individual spacing units are outlined in blue boxes and are identified with their respective case numbers.

Colgate Production, LLC Case No. 23643 Exhibit B Received by OCD: 7/18/2023 4:45:46 PM

Page 33 of 138

- 5. **Exhibit B-3** is a Subsea Structure map on the First Bone Spring formation in TVD subsea with a contour interval of 50 ft. The map identifies the approximate wellbore paths for the proposed First Bone Spring Wells with a Black dashed line. It also identifies the location of the cross-section running from A-A' in proximity to the proposed Wells. The data points are indicated by red triangles. The map demonstrates the formation is gently dipping to the east-southeast in this area. I do not observe any faulting, pinch-outs, or geologic impediments to developing the targeted intervals with horizontal wells.
- 6. **Exhibit B-4** is a Subsea Structure map on the Base of the Second Bone Spring formation in TVD subsea with a contour interval of 50 ft. The map identifies the approximate wellbore paths for the proposed Second Bone Spring Wells with an orange dashed line. It also identifies the location of the cross-section running from A-A' in proximity to the proposed Wells. The data points are indicated by red triangles. The map demonstrates the formation is gently dipping to the east-southeast in this area. I do not observe any faulting, pinch-outs, or geologic impediments to developing the targeted intervals with horizontal wells.
- 7. **Exhibit B-5** is a Subsea Structure map on the Third Bone Spring formation in TVD subsea with a contour interval of 50 ft. The map identifies the approximate wellbore paths for the proposed Third Bone Spring Wells with a red dashed line. It also identifies the location of the cross-section running from A-A' in proximity to the proposed Wells. The data points are indicated by red triangles. The map demonstrates the formation is gently dipping to the east-southeast in this area. I do not observe any faulting, pinch-outs, or geologic impediments to developing the targeted intervals with horizontal wells.
- 8. **Exhibit B-6** identifies two wells penetrating the targeted intervals I used to construct a stratigraphic cross-section from A to A' using the representative wells identified on

Exhibit B-2. It contains gamma ray, resistivity, and porosity logs. The cross section is oriented from west to east and is flattened on top of the Wolfcamp formation. The proposed landing zones for the Wells are labeled on the exhibit. The approximate well-paths for the proposed Wells are indicated by dashed lines to be drilled from east to west across the units. This cross-section demonstrates the target intervals are continuous across the Unit.

- 9. **Exhibit B-7** is a gun barrel diagram that shows the Koala 9 Fed Com 111H-114H, Koala 9 Fed Com 121H-124H, and Koala 9 Fed Com 131H-134H wells in the Bone Spring formation. The individual spacing units are outlined in blue boxes and include their respective case numbers.
- 10. **Exhibit B-8** is a cross section location map for the proposed horizontal spacing units within the Wolfcamp formation. The approximate wellbore paths for the proposed **Koala 9 Fed Com 201H-204H** wells ("Wells") are represented by black dashed lines. Existing producing wells in the targeted interval are represented by solid lines. This map identifies the cross-section running from A-A' with the cross-section wells name and a black line in proximity to the proposed Wells. The individual spacing units are outlined in blue boxes and include their respective case numbers.
- 11. **Exhibit B-9** is a Subsea Structure map on the Wolfcamp formation in TVD subsea with a contour interval of 50 ft. The map identifies the approximate wellbore paths for the proposed Wolfcamp Wells with a purple dashed line. It also identifies the location of the cross-section running from A-A' in proximity to the proposed Wells. The data points are indicated by red triangles. The map demonstrates the formation is gently dipping to the east-southeast in this area. I do not observe any faulting, pinch-outs, or geologic impediments to developing the targeted intervals with horizontal wells.

- 12. **Exhibit B-10** identifies two wells penetrating the targeted interval I used to construct a stratigraphic cross-section from A to A' using the representative wells identified on Exhibit B-8. It contains gamma ray, resistivity, and porosity logs. The cross section is oriented from west to east and is flattened on top of the Wolfcamp formation. The proposed landing zone for the wells are labeled on the exhibit. The approximate well-paths for the proposed Wells are indicated by dashed lines to be drilled from east to west across the units. This cross-section demonstrates the target intervals are continuous across the Unit.
- 13. **Exhibit B-11** is a gun barrel diagram that shows the Koala 9 Fed Com 201H-204H wells in the Wolfcamp formation. The individual spacing units are outlined in blue boxes and include their respective case numbers.
- 14. In my opinion, a lay down orientation for the Wells is appropriate to properly develop the subject acreage because of consistent rock properties throughout the units and is the preferred fracture orientation in this portion of the trend.
- 15. Based on my geologic study of the area, the targeted interval underlying the units is suitable for development by horizontal wells and the tracts comprising the units will contribute more or less equally to the production of the Wells.
- 16. In my opinion, the granting of Colgate's application will serve the interests of conservation, the protection of correlative rights, and the prevention of waste.
- 17. The exhibits attached hereto were either prepared by me or under my supervision or were compiled from company business records.
- 18. I understand this Self-Affirmed Statement will be used as written testimony in this case. I affirm my testimony above is true and correct and is made under penalty of perjury under

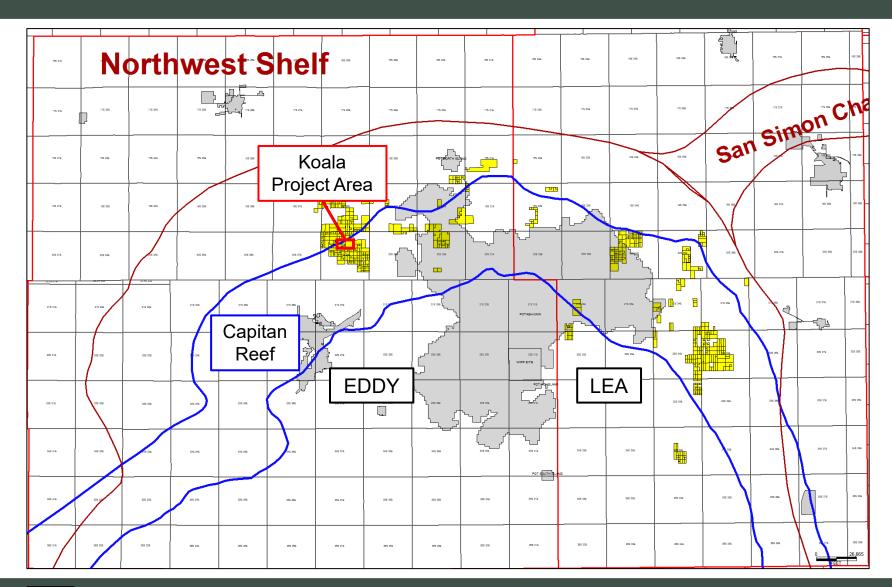
the laws of the State of New Mexico. My testimony is made as of the date identified next to my signature below.


Christopher Cantin

Date

# Page 37 of 138

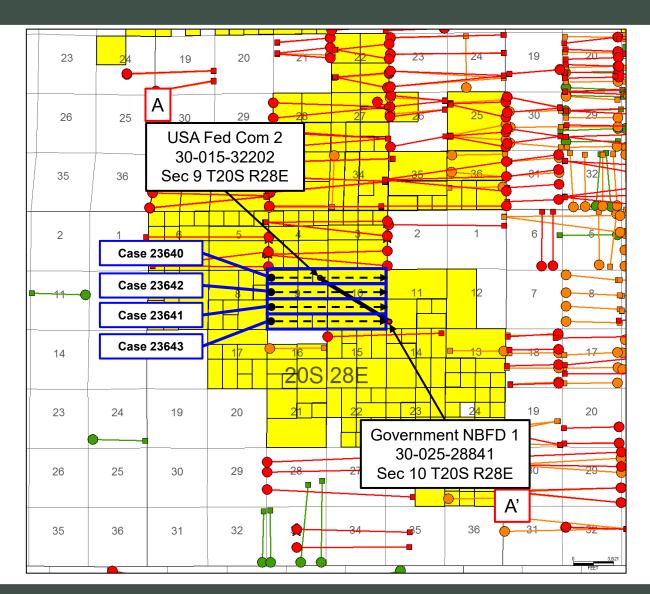
## Regional Locator Map Koala 9 Fed Com







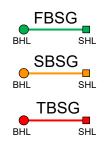
## Cross-Section Locator Map Koala 9 Fed Com Bone Spring



Approximate
Wellbore paths

----SHL BHL

### **Producing Wells**

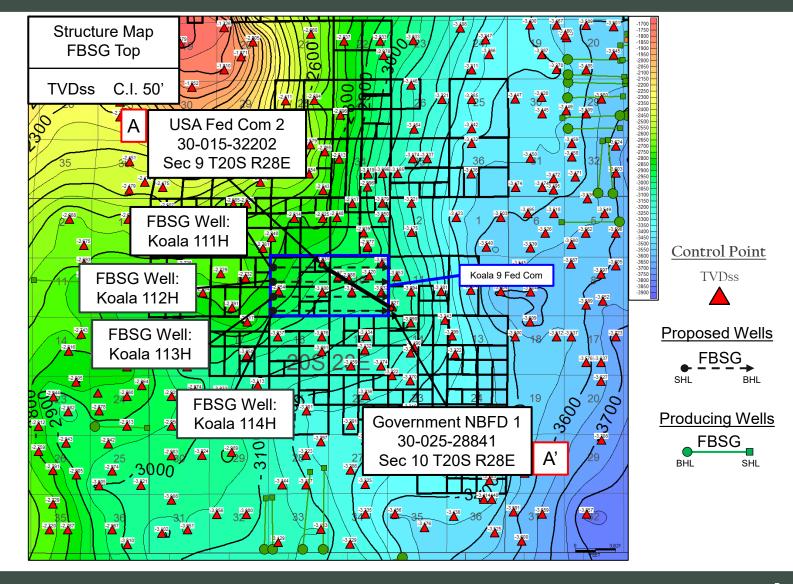




First Bone Spring – Structure Map

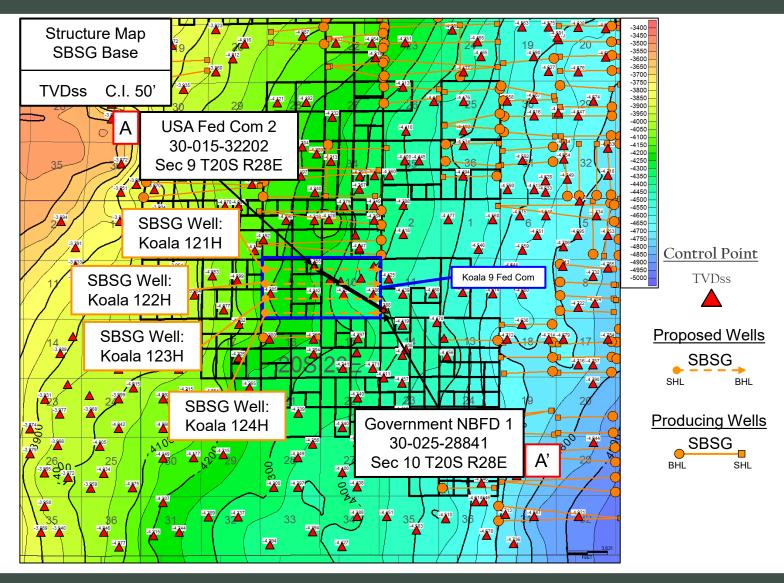
Koala 9 Fed Com 111H, 112H, 113H and 114H

### Colgate Production, LLC Case No. 23643 Exhibit B-3



# Page 41 of 138

### Second Bone Spring – Structure Map Koala 9 Fed Com 121H, 122H, 123H, 124H



Resources

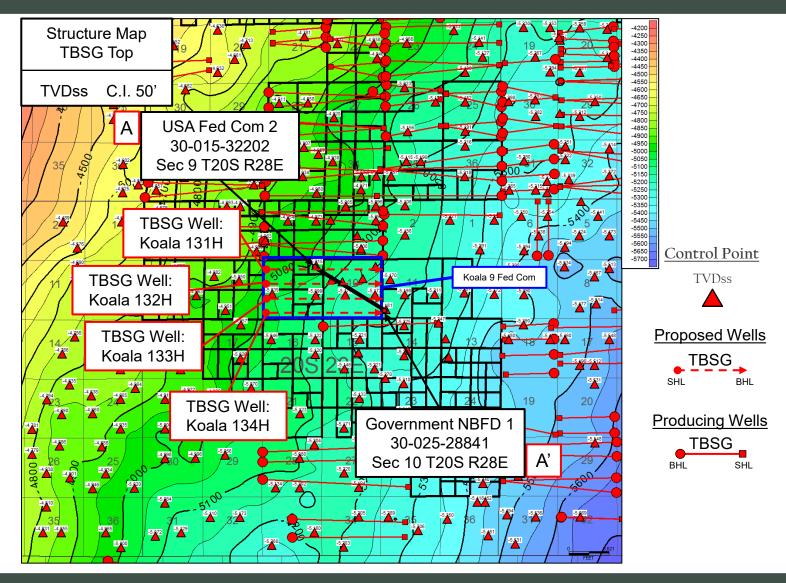
Permian

Third Bone Spring – Structure Map

Koala 9 Fed Com 131H, 132H, 133H & 134H

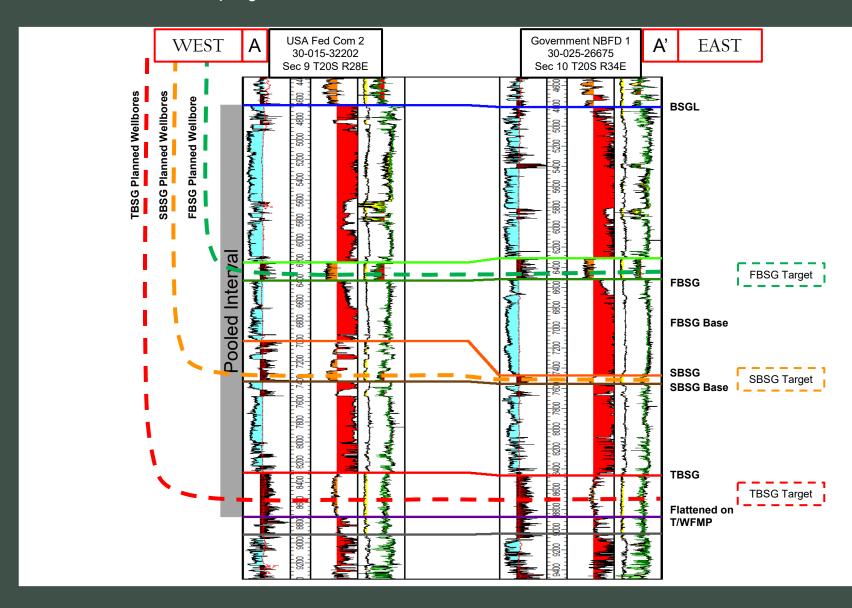
## Exhibit B-5







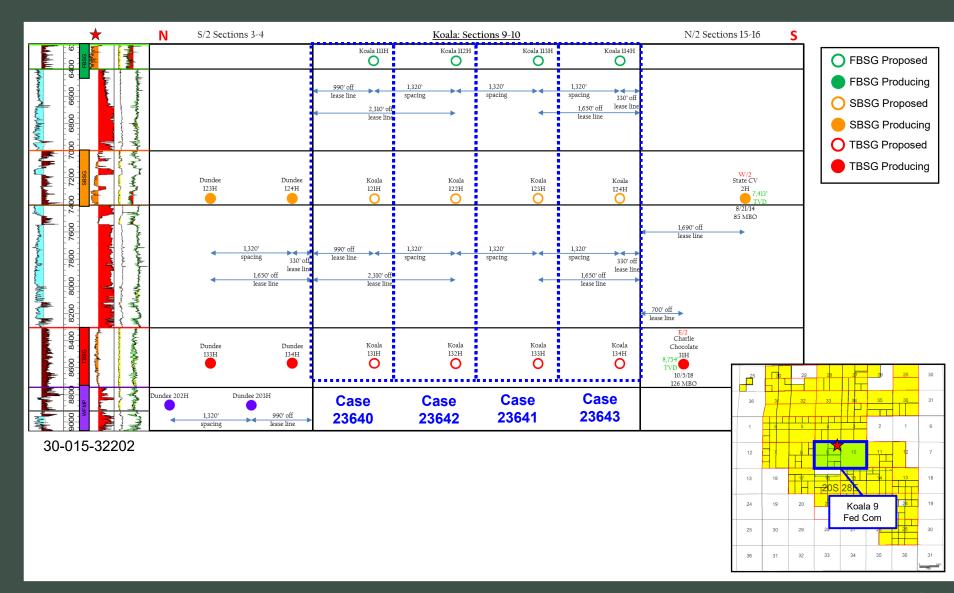
## Stratigraphic Cross-Section A-A' Koala 9 Fed Com Bone Spring

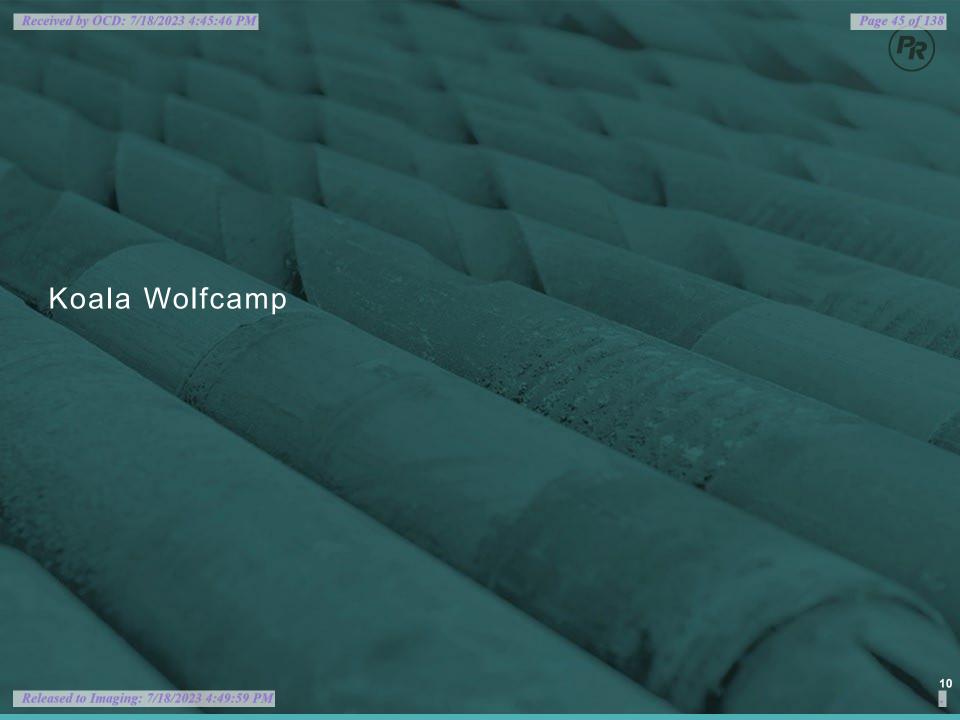


### Colgate Production, LLC Case No. 23643 Exhibit B-7



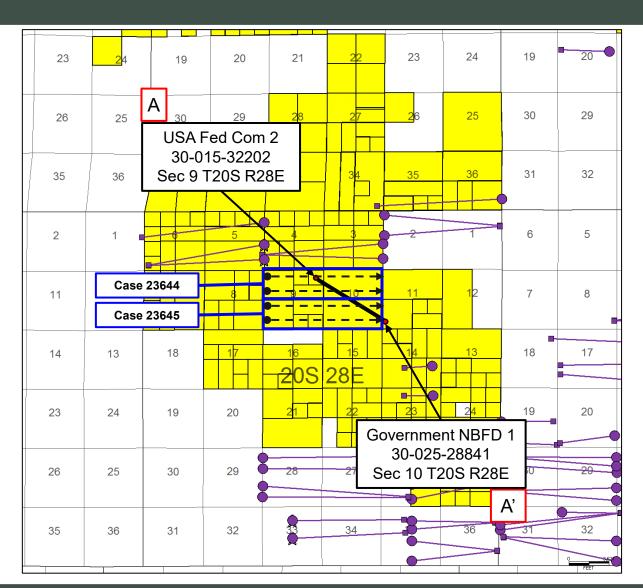
### Gun Barrel Development Plan Koala 9 Fed Com Bone Spring



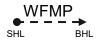


# Page 46 of 138

## Cross-Section Locator Map Koala 9 Fed Com Wolfcamp



### **Proposed Wells**



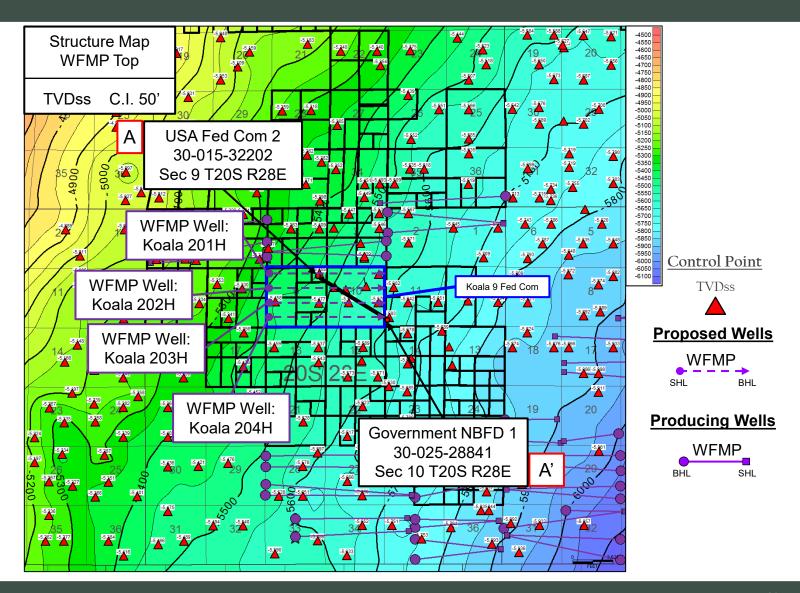
### **Producing Wells**





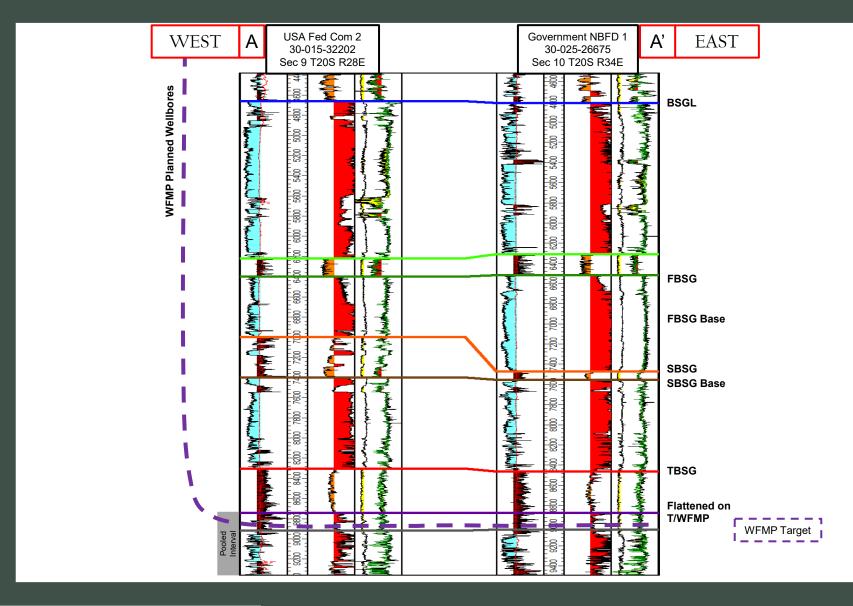
## Wolfcamp – Structure Map Koala 9 Fed Com 201H, 202H, 203H & 204H





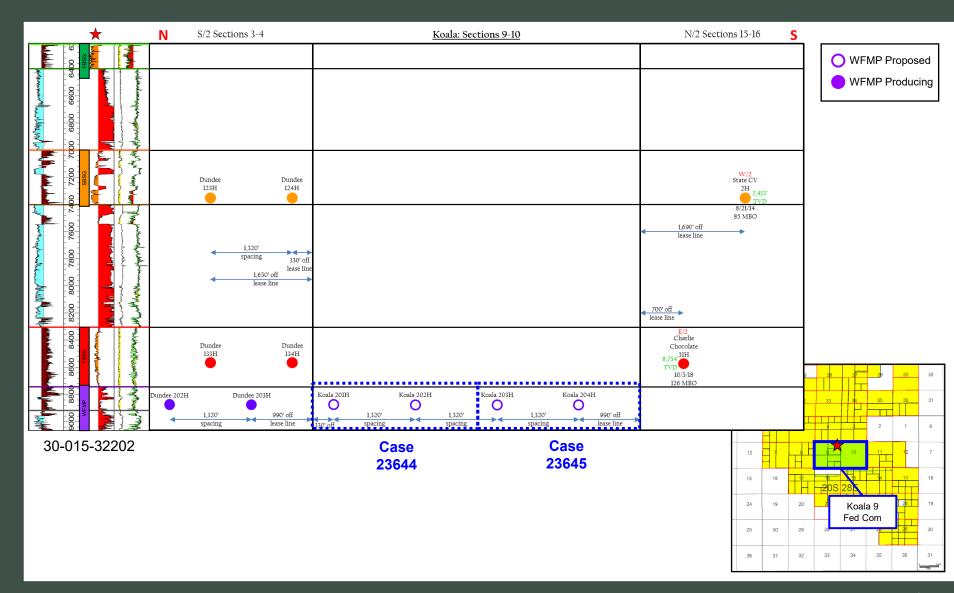
## Stratigraphic Cross-Section A-A' Koala 9 Fed Com Wolfcamp





### Colgate Production, LLC Case No. 23643 Exhibit B-11

## Gun Barrel Development Plan Koala 9 Fed Com Bone Spring



APPLICATION OF COLGATE OPERATING, LLC FOR COMPULSORY POOLING, EDDY COUNTY, NEW MEXICO.

**CASE NO. 23643** 

### SELF-AFFIRMED STATEMENT OF DANA S. HARDY

- I am attorney in fact and authorized representative of Colgate Operating, LLC, the Applicant herein.
- 2. I am familiar with the Notice Letter attached as **Exhibit C-1** and caused the Notice Letter, along with the Application in this case, to be sent to the parties set out in the chart attached as **Exhibit C-2**.
- 3. Exhibit C-2 also provides the date each Notice Letter was sent and the date each return was received.
- 4. Copies of the certified mail green cards and white slips are attached as **Exhibit C-3** as supporting documentation for proof of mailing and the information provided on Exhibit C-2.
- 5. On July 6, 2023, I caused a notice to be published to all interested parties in the Carlsbad Current Argus. An Affidavit of Publication from the Legal Clerk of the Carlsbad Current Argus, along with a copy of the notice publication, is attached as **Exhibit C-4**.
- 6. I understand this Self-Affirmed Statement will be used as written testimony in the subject cases. I affirm that my testimony above is true and correct and it made under penalty of perjury under the laws of the State of New Mexico. My testimony is made as of the date handwritten next to my signature below.

/s/ Dana S. Hardy
Dana S. Hardy

<u>July 18, 2023</u> Date

> Colgate Operating, LLC Case No. 23643 Exhibit C



#### HINKLE SHANOR LLP

## P.O. BOX 2068

SANTA FE, NEW MEXICO 87504 505-982-4554 (FAX) 505-982-8623

WRITER: Dana S. Hardy, Partner dhardy@hinklelawfirm.com

June 29, 2023

### <u>VIA CERTIFIED MAIL</u> RETURN RECEIPT REQUESTED

#### TO ALL PARTIES ENTITLED TO NOTICE

Re: Case Nos. 23640 - 23645 - Applications of Colgate Production, LLC for Compulsory Pooling, Eddy County, New Mexico.

To whom it may concern:

This letter is to advise you that the enclosed applications were filed with the New Mexico Oil Conservation Division. The hearing will be conducted on **July 20**, **2023**, beginning at 8:15 a.m.

Hearings are currently conducted remotely. To participate in the electronic hearing, see the instructions posted on the OCD Hearings website: <a href="https://www.emnrd.nm.gov/ocd/hearing-info/">https://www.emnrd.nm.gov/ocd/hearing-info/</a>. You are not required to attend this hearing, but as an owner of an interest that may be affected by this application, you may appear and present testimony. Failure to appear at that time and become a party of record will preclude you from challenging the matter at a later date.

Pursuant to Division Rule 19.15.4.13.B, a party who intends to present evidence at the hearing shall file a pre-hearing statement and serve copies on other parties, or the attorneys of parties who are represented by counsel, at least four business days in advance of a scheduled hearing, but in no event later than 5:00 p.m. Mountain Time, on the Thursday preceding the scheduled hearing date. The statement must be submitted through the OCD E-Permitting system (<a href="https://www.apps.emnrd.nm.gov/ocd/ocdpermitting/">https://www.apps.emnrd.nm.gov/ocd/ocdpermitting/</a>) or via e-mail to ocd.hearings@emnrd.nm.gov and should include: the names of the parties and their attorneys, a concise statement of the case, the names of all witnesses the party will call to testify at the hearing, the approximate time the party will need to present its case, and identification of any procedural matters that are to be resolved prior to the hearing.

Please contact Mark Hajdik, Senior Staff Landman, at 432-257-3886, if you have questions regarding this matter.

Sincerely.

<b>3</b> /	
/s/ Dana S. Hardy	
Dana S. Hardy	Colgate Operating, LLC
	Case No. 23643

Enclosure

PO BOX 10 ROSWELL, NEW MEXICO 88202 (575) 622-6510 FAX (575) 623-9332 7601 JEFFERSON ST NE · SUITE 180 ALBUQUERQUE, NEW MEXICO 87109 505-858-8320 (FAX) 505-858-8321 PO BOX 2068 SANTA FE, NEW MEXICO 87504 (505) 982-4554 FAX (505) 982-8623

Exhibit C-1



#### HINKLE SHANOR LLP

## ATTORNEYS AT LAW P.O. BOX 2068 SANTA FE, NEW MEXICO 87504

505-982-4554 (FAX) 505-982-8623

WRITER: Dana S. Hardy, Partner dhardy@hinklelawfirm.com

June 30, 2023

### <u>VIA CERTIFIED MAIL</u> RETURN RECEIPT REQUESTED

#### TO ALL PARTIES ENTITLED TO NOTICE

Re: Case Nos. 23640 - 23645 - Applications of Colgate Production, LLC for Compulsory Pooling, Eddy County, New Mexico.

To whom it may concern:

This letter is to advise you that the enclosed applications were filed with the New Mexico Oil Conservation Division. The hearing will be conducted on **July 20, 2023**, beginning at 8:15 a.m.

Hearings are currently conducted remotely. To participate in the electronic hearing, see the instructions posted on the OCD Hearings website: <a href="https://www.emnrd.nm.gov/ocd/hearing-info/">https://www.emnrd.nm.gov/ocd/hearing-info/</a>. You are not required to attend this hearing, but as an owner of an interest that may be affected by this application, you may appear and present testimony. Failure to appear at that time and become a party of record will preclude you from challenging the matter at a later date.

Pursuant to Division Rule 19.15.4.13.B, a party who intends to present evidence at the hearing shall file a pre-hearing statement and serve copies on other parties, or the attorneys of parties who are represented by counsel, at least four business days in advance of a scheduled hearing, but in no event later than 5:00 p.m. Mountain Time, on the Thursday preceding the scheduled hearing date. The statement must be submitted through the OCD E-Permitting system (<a href="https://www.apps.emnrd.nm.gov/ocd/ocdpermitting/">https://www.apps.emnrd.nm.gov/ocd/ocdpermitting/</a>) or via e-mail to ocd.hearings@emnrd.nm.gov and should include: the names of the parties and their attorneys, a concise statement of the case, the names of all witnesses the party will call to testify at the hearing, the approximate time the party will need to present its case, and identification of any procedural matters that are to be resolved prior to the hearing.

Please contact Mark Hajdik, Senior Staff Landman, at 432-257-3886, if you have questions regarding this matter.

Sincerely,	
/s/ Dana S. Hardy	
Dana S. Hardy	

Enclosure

APPLICATION OF COLGATE PRODUCTION, LLC FOR COMPULSORY POOLING, EDDY COUNTY, NEW MEXICO.

**CASE NO. 23640-45** 

#### WI NOTICE LETTER CHART

PARTY	NOTICE LETTER SENT	RETURN RECEIVED
James H. Barnett	06/29/23	Per USPS Tracking
PO Box 4966		(Last Checked 07/12/23):
Midland, TX 79702		
		07/11/23 – Item in transit
		to next facility.
Bonefish, LLC	06/29/23	07/05/23
200 Sunset Road, Ste D		
El Paso, Tx 79922		No signature.
Charles W. Seltzer Trust u/w/o Helen Joy	06/29/23	07/10/23
Seltzer		
5949 Sherry Lane		
Suite 1175		
Dallas, Texas 75225		
Daniel Energy, Inc.	06/29/23	07/06/23
5932 Henslee Ct,		
Granbury, TX, 76049		
Davoil Inc.	06/29/23	07/10/23
6300 Ridglea Pl # 1208		
Fort Worth, TX 76116		
Devon Energy Production Company, LP	06/29/23	07/10/23
333 W Sheridan Ave		
Oklahoma City, OK 73102		
Energen Resources Corporation	06/29/23	Per USPS Tracking
500 W Texas Ave #1200		(Last Checked 07/12/23):
Midland, TX 79701		
		07/05/23 - Item
		delivered to front desk,
		mailroom, or reception
		area.
Great Western Drilling Ltd.	06/29/23	07/06/23
700 W Louisiana Ave		
Midland, TX 79701		
Lepakast Properties, LP	06/29/23	07/07/23
550 West Texas Avenue Suite 1000		
Midland, Texas 79701		
McVay Drilling Inc interest	06/29/23	07/10/23
subsequently conveyed to Legion,		
Avant & Double Cabin		
401 E.B. 1 D1 111 11 3D 400041		

401 E Bender Blvd Hobbs, NM 88241

Colgate Operating, LLC Case No. 23643 Exhibit C-2

APPLICATION OF COLGATE PRODUCTION, LLC FOR COMPULSORY POOLING, EDDY COUNTY, NEW MEXICO.

**CASE NO. 23640-45** 

#### WI NOTICE LETTER CHART

Pocahantas Oil Co., Inc. 4905 Island Dr. Midland, TX, 79707-1411 Attn: Phillip Lawson	06/29/23	07/06/23
Rutter & Wilbanks Corporation Attn: Bill Rutter PO Box 3186 Midland, TX 79702	06/29/23	Per USPS Tracking (Last Checked 07/12/23):  07/07/23 – Item in transit to next facility.
Shauna Seltzer Redwine Trust u/w/o Helen Joy Seltzer 5949 Sherry Lane Suite 1175 Dallas, Texas 75225	06/29/23	07/10/23  No signature.

APPLICATION OF COLGATE PRODUCTION, LLC FOR COMPULSORY POOLING, EDDY COUNTY, NEW MEXICO.

**CASE NO. 23640-45** 

#### ORRI NOTICE LETTER CHART

PARTY	NOTICE LETTER SENT	RETURN RECEIVED
V. W. Adams and wife, Joan Adams	06/29/23	07/10/23
42722 N 3RD Ave		
New River, AZ, 85087		
Anna E. Alford	06/29/23	07/10/23
PO Box 1908		
McCombs, MS 39649		
Frances K. Alford	06/29/23	07/10/23
PO Box 1908		
McCombs, MS 39649		
James L. Alford, Jr.	06/29/23	07/10/23
PO Box 489		
McCombs, MS 39649		
John Warner Alford	06/29/23	07/10/23
9 County Road 154		
Oxford, MS, 38655		
Louis Alford, III	06/29/23	07/10/23
PO Box 1908		
McCombs, MS 39649		
Anthracite Energy Partners, LLC	06/29/23	Per USPS Tracking
3921 Tanforan Ave		(Last Checked 07/13/23):
Midland, TX 79707-1427		0-10-5/2-2
		07/06/23 – Item in transit
	0.540.040	to next facility.
Robert J. Behme	06/29/23	Per USPS Tracking
1809 Woodlawn Dr		(Last Checked 07/13/23):
Washington, IN, 47501		07/10/22 1 1: : 1 1
		07/10/23 – Individual
	06/20/22	picked up at post office.
Emily A. Carlisle	06/29/23	07/10/23
PO Box 1908		
McCombs, MS 39649	06/20/22	07/06/22
Chi Energy, Inc. 212 N Main St # 212	06/29/23	07/06/23
Midland, TX 79701	06/29/23	07/06/23
Chi Energy, Inc. f/b/o Chi Royalty Pool 212 N Main St # 212	00/29/23	07/00/23
Midland, TX 79701		
Iviidiand, 1A /9/01		

APPLICATION OF COLGATE PRODUCTION, LLC FOR COMPULSORY POOLING, EDDY COUNTY, NEW MEXICO.

**CASE NO. 23640-45** 

#### ORRI NOTICE LETTER CHART

Colburn Oil, LP 2612 Hughes St	06/29/23	Per USPS Tracking (Last Checked 07/13/23):
Midland, TX 79705-6124		(Lust Checked 07/13/23).
1717/03/0121		07/06/23 – Item in transit
		to next facility.
Gene H. Davis	06/29/23	07/07/23
2000 E 12th Ave Unit 31		
Denver, CO, 80206		No signature.
Elizabeth S. Shelton Living Trust	06/29/23	07/10/23
315 N Orchard LN		
Covington, LA, 70433		
Eloise R. Carlisle, Estate	06/29/23	07/11/23
6408 Forest Hills Dr		
Austin, TX, 78746		
Estate of Benjamin I. Cooksey	06/29/23	07/13/23
5761 Whitechapel Dr		
Cincinnati, OH, 45236		No signature.
Estate of Katherine E. Carlisle	06/29/23	Per USPS Tracking
431 Carlisle RD		(Last Checked 07/13/23):
Sarah, MS, 38665		
		07/06/23 – Item returned
		to sender.
Estate of Suzanne Mitchell	06/29/23	07/10/23
1509 State St		
Washington, IN, 47501	0.6/20/22	07/12/22
Ann E. Lambuth	06/29/23	07/13/23
PO Box 489		
McCombs, MS 39649	06/29/23	Day LICDO Taradain a
Elise A. Lambuth 147 Harber St	00/29/23	Per USPS Tracking (Last Checked 07/13/23):
Ridgeland, MS 39157		(Last Checked 07/13/23).
Ridgeland, Wis 39137		07/06/23 – Delivered to
		individual at the address.
James B. Lambuth	06/29/23	07/10/23
PO Box 489	00/27/23	07/10/23
McCombs, MS 39649		
John A. Lambuth	06/29/23	07/10/23
PO Box 489	00.25.20	5 / · · · · · · · · ·
McCombs, MS 39649		
1v10C011103, 1v13 370 <del>1</del> 3		

APPLICATION OF COLGATE PRODUCTION, LLC FOR COMPULSORY POOLING, EDDY COUNTY, NEW MEXICO.

**CASE NO. 23640-45** 

#### ORRI NOTICE LETTER CHART

Prescott A. Sherman Grandchildren's Trust f/b/o Amy Shelton Murrell 499 Lackland CT Mount Pleasant, SC, 29464	06/29/23	07/14/23
Prescott A. Sherman Grandchildren's Trust f/b/o Cristina Elizabeth Shelton 315 N Orchard LN Covington, LA, 70433	06/29/23	Per USPS Tracking (Last Checked 07/13/23):  07/08/23 – Delivery attempted.
Fred A. Sullivan 418 R St Bedford, IN, 47421	06/29/23	Per USPS Tracking (Last Checked 07/13/23):  07/12/23 – Item in transit to the destination.
Adam C. Swaney PO Box 489 McCombs, MS 39649	06/29/23	07/10/23
Katherine A. Swaney 10106 Dogwood Ave Palm Beach Gardens, FL 33410	06/29/23	07/10/23
Tailwag Resources, LLC 309 W 7th St STE 915 Fort Worth, TX 76102-6903	06/29/23	07/10/23
Russell C. Williams 912 Brett Cabel Rd Washington, IN, 47501	06/29/23	Per USPS Tracking (Last Checked 07/13/23):  07/11/23 – Item returned to sender.
The Wright NM Partners, LP 212 N Main St # 212 Midland, TX 79701	06/29/23	07/06/23

APPLICATION OF COLGATE PRODUCTION, LLC FOR COMPULSORY POOLING, EDDY COUNTY, NEW MEXICO.

**CASE NO. 23640-45** 

#### RTO NOTICE LETTER CHART


PARTY	NOTICE LETTER SENT	RETURN RECEIVED
Burton Flat Investors, Ltd.	06/30/23	Per USPS Tracking
PO Box 1799		(Last Checked 07/12/23):
Midland, TX 79702		
		07/12/23 – Item in transit
		to the destination.
NRM 84-D Income, Ltd.	06/30/23	Per USPS Tracking
c/o Natural Resource Management		(Last Checked 07/12/23):
Corporation		
2121 San Jacinto Street		07/07/23 – Item in transit
Dallas, TX		to next facility.
NRM Operating Company, LP	06/30/23	Per USPS Tracking
c/o Natural Resource Management		(Last Checked 07/12/23):
Corporation		
2121 San Jacinto Street		07/07/23 – Item in transit
Dallas, TX		to next facility.
Oxy USA Inc.	06/30/23	07/10/23
c/o New Mexico Land Negotiator		
5 Greenway Plaza, Suite 110		
Houston, TX 77046		
Frey N. Rad,	06/30/23	07/10/23
d/b/a Dexter Resources Co.		
PO Box 7015		
Midland, TX 79708		
John R. Seay	06/30/23	07/11/23
2603 Jones Rd Apt 310		
Austin, TX 78745		



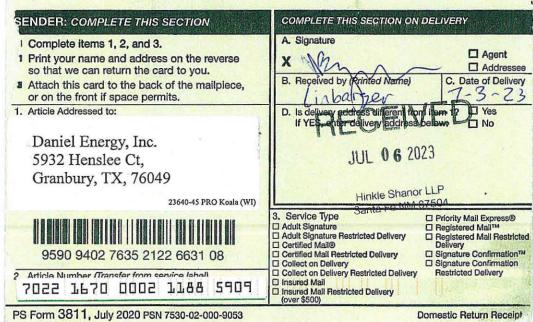
NDER: COMPLETE THIS SECTION	COMPLETE THIS SECTION ON D	DELIVERY
Complete items 1, 2, and 3.  Print your name and address on the reverse so that we can return the card to you.	A. Signature	☐ Agent ☐ Addressee
Attach this card to the back of the mailpiece, or on the front if space permits.	B. Received by (Printed Name)	C. Date of Delivery
1. Article Addressed to:	D. Is delivery address differential if YES, enter delivery address to	elow Po No
Bonefish, LLC 200 Sunset Road, Ste D El Paso, Tx 79922	JUL <b>0 5</b> 2023	
	Hinkle Shanor LL	
9590 9402 7635 2122 6631 39	3. Service Type  ☐ Adult Signature ☐ Adult Signature Restricted Delivery ☐ Certified Mail® ☐ Certified Mail Restricted Delivery ☐ Collect on Delivery	<ul> <li>□ Priority Mail Express®</li> <li>□ Registered Mail The Properties</li> <li>□ Registered Mail Restricter Delivery</li> <li>□ Signature Confirmation</li> <li>□ Signature Confirmation</li> </ul>
2. Article Number (Transfer from service label) 7022 1670 0002 1188 5886	☐ Collect on Delivery Restricted Delivery ☐ Insured Mail ☐ Insured Mail Restricted Delivery (over \$500)	Restricted Delivery

Colgate Operating, LLC Case No. 23643 Exhibit C-3

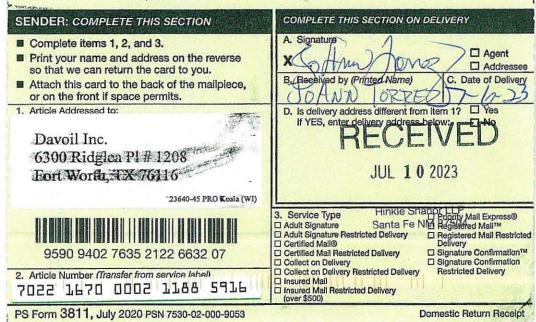








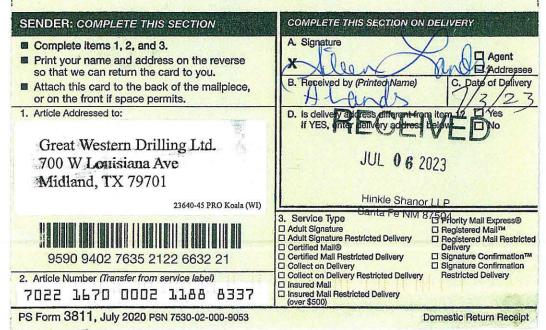








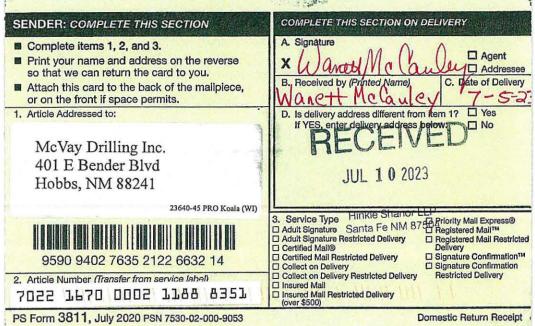




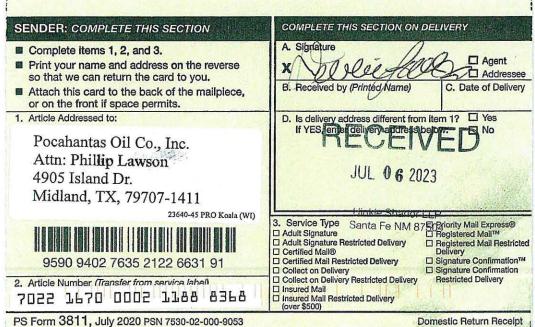
ተተ	U.S. Postal Service <sup>™</sup> CERTIFIED MAIL <sup>®</sup> RECEIPT  Domestic Mail Only		
	For delivery information, visit our website	at www.usps.com <sup>®</sup> .	
1188	Certifled Mail Fee \$ Extra Services & Fees (check box, edd fee as appropriate)	USE	
0000	Extra 3-divides or Pees (priecular, adu rea as approprieta participator)    Feturn Receipt (leactronic)     Certified Mall Restricted Delivery     Adult Signature Required     Adult Signature Restricted Delivery	Postmark Here	
1670	Postage \$ Total Postage and Fees		
7022	\$   Sent To		
	PS Form 3800, April 2015 PSN 7530-02-000-9047	See Reverse for Instructions	

SENDER: COMPLETE THIS SECTION	COMPLETE THIS SECTION ON DELIVERY
<ul> <li>Complete items 1, 2, and 3.</li> <li>Print your name and address on the reverse so that we can return the card to you.</li> <li>Attach this card to the back of the mailpiece, or on the front if space permits.</li> </ul>	A. Signature  XCULetture Agent  Addressee  B. Received by (Printed Name)  C. Date of Delivery
1. Article Addressed to:	D. Is delivery address different from item 1? ☐ Yes If YES, enter delivery address below: ☐ No
Lepakast Properties, LP 550 West Texas Ave Suite 1000 Midland, Texas 79701	RECEIVED JUL 07 2023
9590 9402 7635 2122 6631 84  2. Article Number (Transfer from service label) 7022 1670 0002 1188 8344	3. Service Type  □ Adult Signature Hinkle Shanor LLT □ Registered Mail™ □ Adult Signature Service Politice 7500 Registered Mail Restricter □ Certified Mail® □ Certified Mail Restricted Delivery □ Collect on Delivery Restricted Delivery □ Collect on Delivery Restricted Delivery □ Insured Mail Restricted Delivery □ Insured Mail Restricted Delivery □ Insured Mail Restricted Delivery □ Signature Confirmation Restricted Delivery □ Insured Mail Restricted Delivery □ Signature Confirmation
PS Form 3811, July 2020 PSN 7530-02-000-9053	Domestic Return Receipt

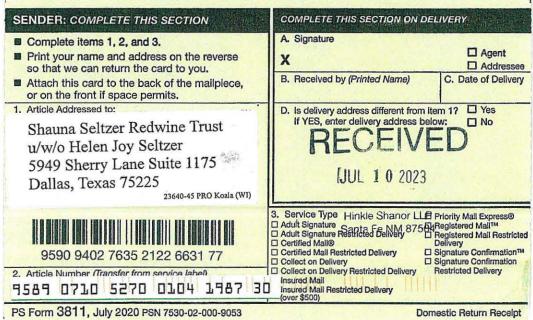




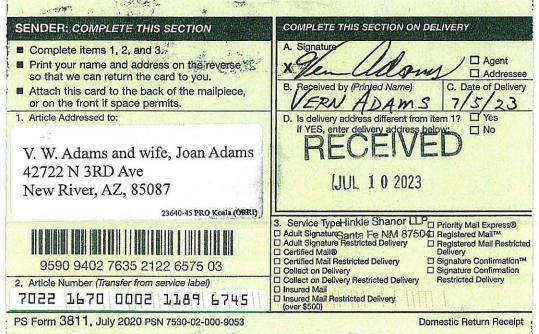




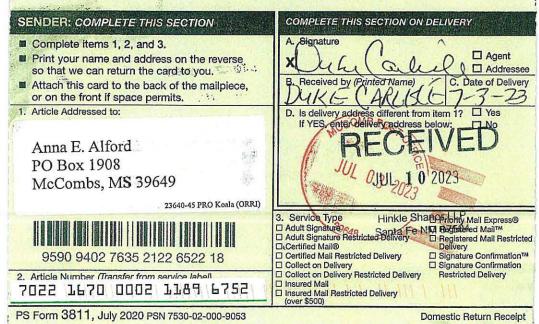













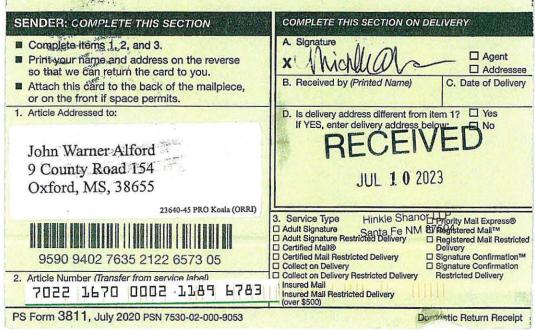


















SENDER: COMPLETE THIS SECTION	COMPLETE THIS SECTION ON DELIVERY
<ul> <li>Complete items 1, 2, and 3.</li> <li>Print your name and address on the reverse so that we can return the card to you.</li> <li>Attach this card to the back of the mailpiece, or on the front if space permits.</li> <li>1. Article Addressed to:</li> </ul>	A Signature  A Signature  A Agent  Addressee  B. Received by (Printed Name)  C. Date of Delivery  D. Is delivery address different from item 1?   Yes
Emily A. Carlisle PO Box 1908 McCombs, MS 39649	RECEIVED  JUL 1 0 2023
9590 9402 7635 2122 6573 43  2. Article Number ( <i>Transfer from service label</i> )	3. Service Type  □ Adult Signature Hinkle Shanor □ Registered Mail™ □ Adult Signature Restricted Pelivery □ Certified Mail © NM 875 Delivery □ Certified Mail Restricted Delivery □ Collect on Delivery □ Collect on Delivery Restricted Delivery □ Insured Mail □ Insured Mail
7022 1670 0002 1189 6684	Insured Mail Restricted Delivery (over \$500)

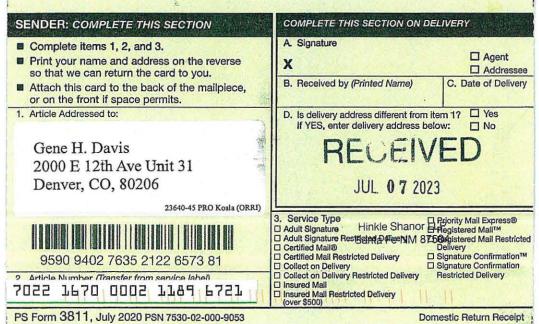
















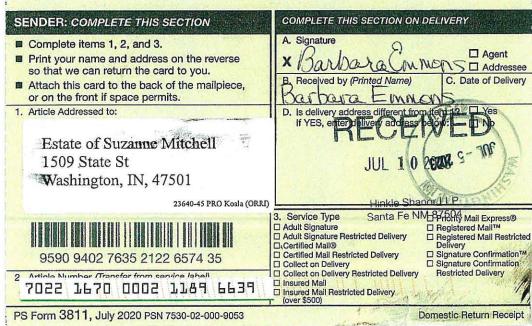




1.	U.S. Postal Service™ CERTIFIED MAIL® RECEIPT Domestic Mail Only
4901	For delivery information, visit our website at www.usps.com®.
0002 1189 4	Certified Mail Fee  \$  Extra Services & Fees (check bax) add fee as appropriate)  Return Receipt (hardcony \$  Return Receipt (electrons \$  Certified Mail Restricted Delivery \$  Adult Signature Required \$  Adult Signature Restricted Delivery \$
1670	Postage \$ Total Postage and Fees
7022	Sent To  Estate of Benjamin I. Cooksey  5761 Whitechapel Dr  Cincinnati, OH, 45236  City, State, ZIP+  Estate of Benjamin I. Cooksey  5761 Whitechapel Dr  Cincinnati, OH, 45236
	PS Form 3800, April 2015 PSN 7530-02-000-9047 See Reverse for Instructions

SENDER: COMPLETE THIS SECTION	COMPLETE THIS SECTION ON DELIVERY
<ul> <li>Complete items 1, 2, and 3.</li> <li>Print your name and address on the reverse so that we can return the card to you.</li> <li>Attach this card to the back of the mailpiece, or on the front if space permits.</li> </ul>	A. Signature  X
Estate of Benjamin I. Cooksey 5761 Whitechapel Dr Cincinnati, OH, 4523	D. Is delivery address different from item 1?
9590 9402 7635 2122 6574 11  2 Article Number (Transfer from service label) 7022 1670 0002 1189 4901	3. Service Type
PS Form 3811, July 2020 PSN 7530-02-000-9053	Domestic Return Receipt





SENDER: COMPLETE THIS SECTION	COMPLETE THIS SECTION ON DELIVERY
Print your name and address on the reverse so that we can return the card to you.  Attach this card to the back of the mailpiece, or on the front if space permits.  1. Article Addressed to:  Ann E. Lambuth PO Box 489 McCombs, MS 39649	A. Signature  Agent Addressee B. Received by (Printed Name)  D. Is delivery address different from item 1? If YES, enter delivery address below:  No  RECEIVED  JUL 13 2023
9590 9402 7635 2122 6574 42  2 Article Number (Transfer from carries Inhal) 7022 1670 0002 1189 6646	3. Service Type
PS Form 3811, July 2020 PSN 7530-02-000-9053	Domestic Return Receipt

	U.S. Postal Service™ CERTIFIED MAIL® REC	CEIPT
0999	Domestic Mail Only	
П		ACCORDING TO A STATE OF THE STA
고	For delivery information, visit our websit	e at www.usps.com®.
-11	OFFINA	INCE
m		
ED	Certified Mail Fee	80
1,189	s /3 C	8
П	Extra Services & Fees (check box, add in a appropriate)	Postmark
	Return Receipt (hardcopy) \$	1 =1
2000	Return Receipt (electronic) \$	
금	Certified Mail Restricted Delivery \$	Here
百	Adult Signature Required \$	2 7
	Adult Signature Restricted Delivery \$	
	Postage	
1670	\$	
끸	Total Postage and Fees	
• •	S	
П	Sent To	
ш	James B. Lambuth	
702	Street and Apt. I PO Box 489	
1	McCombs, MS 39649	,,,,,,,,,,,,,,,,,,,,,,,,,,,,,,,,,,,,,,,
	City, State, ZiP+ 23640-45 PRO Koala (ORRI)	
	PS Form 3800, April 2015 PSN 7530-02-000-9047	See Reverse for Instructions
1		



- 0	Domestic Mail Only	
	For delivery information, visit our website	at www.usps.com®.
	OFFICIAL	USE
1	Certified Mail Fee	Cor time
1	\$	
	Extra Services & Fees (check box, add tee as appropriate)  Return Receipt (nardcopy)  \$	
1	Return Regelet (electronic)	Postmark
	Certified Mail Restricted Delivery \$	. Here
!	Adult Signature Required \$  Adult Signature Restricted Balivery \$	
	Postage	
	\$	
1	Total Postage and Fees	
	\$	
	Sent To	
	Street and PO Box 489	
	McCombs, MS 39649	
- 1	City, State 23640-45 PRO Koala (ORRI)	

SENDER: COMPLETE THIS SECTION	COMPLETE THIS SECTION ON DELIVERY
Complete items 1, 2, and 3.  Print your name and address on the reverse so that we can return the card to you.  Attach this card to the back of the mailpiece, or on the front if space permits.	A. Signature  Agent Addressee  B. Received by (Printed Name)  C. Date of Delivery
John A. Lambuth PO Box 489 McCombs: 133 39649	D. Is delivery address different from item 1? ' Yes If YES, enter delivery address below: No RECEIVED  JUL 1 0 2023
9590 9402 7635 2122 6574 73  2. Article Number (Transfer from service label) 7022 1670 0002 1189 6677	3. Service Type Hinkle Shanor LLP: Priority Mail Express® Adult Signature Restricted Polivery Registered Mail Restricted Delivery Delivery Signature Confirmation Restricted Delivery Signature Confirmation Restricted Delivery Insured Mail Restricted Delivery Restricted Delivery Restricted Delivery Restricted Delivery (over \$500)


Received by OCD: 7/18/2023 4:45:46 PM






K The second sec	
SENDER: COMPLETE THIS SECTION	COMPLETE THIS SECTION ON DELIVERY
<ul> <li>Complete items 1, 2, and 3.</li> <li>Print your name and address on the reverse so that we can return the card to you.</li> <li>Attach this card to the back of the mailplece, or on the front if space permits.</li> </ul>	A. Signature  A. Signature  Agent  Addressee  B. Received by (Printed Name)  C. Date of Delivery
1. Article Addressed to:  Adam C. Swaney PO Box 489 McCombs, MS 39649	D. Is delivery address different from item 1?
23640-45 PRO Koala (ORRI)  9590 9402 7635 2122 6476 27  2. Article Number (Transfer from service label)  7022 1670 0002 1189 4857	3. Service Type   Hinkle Shanor   Friority Mail Express®   Adult Signature Restricted Delivery   Registered Mail Restricted Certified Mail Restricted Delivery   Signature Confirmation   Signature Confirmation   Signature Confirmation   Restricted Delivery   Insured Mail Restricted Delivery   Restricted Deli
PS Form 3811, July 2020 PSN 7530-02-000-9053	Domestic Return Receipt

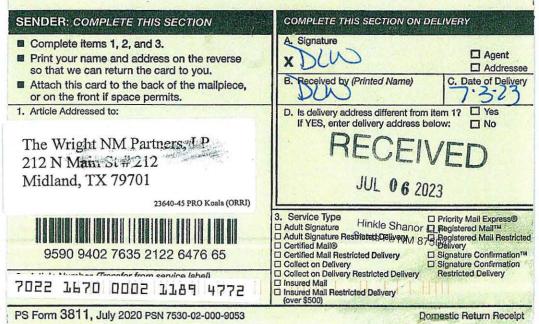








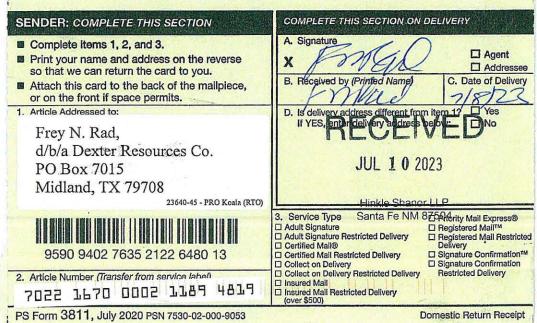



















FAQs >

Remove X

#### **Tracking Number:**

## 70221670000211885879

Copy Add to Informed Delivery (https://informeddelivery.usps.com/)

## **Latest Update**

Your package is moving within the USPS network and is on track to be delivered to its final destination. It is currently in transit to the next facility.

#### Get More Out of USPS Tracking:

USPS Tracking Plus®

## Moving Through Network

In Transit to Next Facility

July 11, 2023

#### **Arrived at USPS Regional Facility**

OKLAHOMA CITY OK DISTRIBUTION CENTER July 8, 2023, 12:37 pm

#### **Insufficient Address**

MIDLAND, TX 79704 July 3, 2023, 1:31 pm

#### **Arrived at USPS Regional Facility**

MIDLAND TX DISTRIBUTION CENTER July 1, 2023, 7:54 pm

#### **Departed USPS Facility**

ALBUQUERQUE, NM 87101 June 30, 2023, 4:00 am

**Arrived at USPS Facility** 

edhack

ALBUQUERQUE, NM 87101 June 29, 2023, 10:44 pm

**Hide Tracking History** 

Text & Email Updates	<b>~</b>
USPS Tracking Plus®	~
Product Information	~
See Less 🔨	
Гrack Another Package	
Enter tracking or barcode numbers	

# **Need More Help?**

Contact USPS Tracking support for further assistance.



FAQs >

Remove X

#### **Tracking Number:**

## 70221670000211885930

Copy Add to Informed Delivery (https://informeddelivery.usps.com/)

### **Latest Update**

Your item was delivered to the front desk, reception area, or mail room at 10:40 am on July 5, 2023 in MIDLAND, TX 79701.

#### **Get More Out of USPS Tracking:**

USPS Tracking Plus®

#### **Delivered**

Delivered, Front Desk/Reception/Mail Room

MIDLAND, TX 79701 July 5, 2023, 10:40 am

#### **Redelivery Scheduled for Next Business Day**

MIDLAND, TX 79701 July 3, 2023, 2:28 pm

#### In Transit to Next Facility

July 2, 2023

#### **Departed USPS Regional Facility**

MIDLAND TX DISTRIBUTION CENTER July 1, 2023, 10:28 pm

#### **Arrived at USPS Regional Facility**

MIDLAND TX DISTRIBUTION CENTER July 1, 2023, 7:54 pm

#### **Departed USPS Facility**

Feedback

ALBUQUERQUE, NM 87101 June 30, 2023, 4:00 am

**Arrived at USPS Facility** 

ALBUQUERQUE, NM 87101 June 29, 2023, 10:44 pm

**Hide Tracking History** 

Text & Email Updates	<b>V</b>
USPS Tracking Plus®	~
Product Information	~
See Less ^	
Track Another Package	
Enter tracking or barcode numbers	

## **Need More Help?**

Contact USPS Tracking support for further assistance.



FAQs >

Remove X

**Tracking Number:** 

## 9589071052700104198723

Copy Add to Informed Delivery (https://informeddelivery.usps.com/)

### **Latest Update**

Your package is moving within the USPS network and is on track to be delivered to its final destination. It is currently in transit to the next facility.

#### **Get More Out of USPS Tracking:**

USPS Tracking Plus®

**Delivered** 

**Out for Delivery** 

**Preparing for Delivery** 

## **Moving Through Network**

In Transit to Next Facility

July 7, 2023

#### **Departed USPS Regional Facility**

MIDLAND TX DISTRIBUTION CENTER July 3, 2023, 1:51 am

#### Arrived at USPS Regional Facility

MIDLAND TX DISTRIBUTION CENTER July 1, 2023, 7:54 pm

#### **Departed USPS Facility**

ALBUQUERQUE, NM 87101 June 30, 2023, 4:00 am Feedback

Arrived at USPS Facility
ALBUQUERQUE, NM 87101
June 29, 2023, 10:44 pm

**Hide Tracking History** 

Text & Email Updates	~
USPS Tracking Plus®	~
Product Information	~
See Less 🔨	
Track Another Package	
Enter tracking or barcode numbers	

## **Need More Help?**

Contact USPS Tracking support for further assistance.



FAQs >

Remove X

#### **Tracking Number:**

## 70221670000211896806

Copy Add to Informed Delivery (https://informeddelivery.usps.com/)

### **Latest Update**

Your package is moving within the USPS network and is on track to be delivered to its final destination. It is currently in transit to the next facility.

#### **Get More Out of USPS Tracking:**

**USPS Tracking Plus®** 

**Delivered** 

**Out for Delivery** 

**Preparing for Delivery** 

## **Moving Through Network**

In Transit to Next Facility

July 6, 2023

#### **Departed USPS Regional Facility**

MIDLAND TX DISTRIBUTION CENTER July 2, 2023, 1:33 am

#### **Arrived at USPS Regional Facility**

MIDLAND TX DISTRIBUTION CENTER July 1, 2023, 7:54 pm

#### **Departed USPS Facility**

ALBUQUERQUE, NM 87101 June 30, 2023, 4:00 am Feedback

Arrived at USPS Facility
ALBUQUERQUE, NM 87101
June 29, 2023, 10:45 pm

**Hide Tracking History** 

Text & Email Updates	~
USPS Tracking Plus®	~
Product Information	~
See Less ^	
Track Another Package	
Enter tracking or barcode numbers	

## **Need More Help?**

Contact USPS Tracking support for further assistance.

FAQs >

Remove X

#### **Tracking Number:**

## 70221670000211896813

Copy Add to Informed Delivery (https://informeddelivery.usps.com/)

### **Latest Update**

Your item was picked up at the post office at 1:22 pm on July 10, 2023 in WASHINGTON, IN 47501.

#### **Get More Out of USPS Tracking:**

**USPS Tracking Plus®** 

#### **Delivered**

#### Delivered, Individual Picked Up at Post Office

WASHINGTON, IN 47501 July 10, 2023, 1:22 pm

#### In Transit to Next Facility

July 7, 2023

#### **Departed USPS Regional Facility**

EVANSVILLE IN DISTRIBUTION CENTER ANNEX July 3, 2023, 6:06 pm

#### **Arrived at USPS Regional Facility**

EVANSVILLE IN DISTRIBUTION CENTER ANNEX July 3, 2023, 1:57 pm

#### **Departed USPS Facility**

ALBUQUERQUE, NM 87101 June 30, 2023, 4:00 am

#### **Arrived at USPS Facility**

ALBUQUERQUE, NM 87101

Feedbar

Enter tracking or barcode numbers

June 29, 2023, 10:44 pm

Hide Tracking History

Text & Email Updates

USPS Tracking Plus®

Product Information

See Less ^

Track Another Package

## **Need More Help?**

Contact USPS Tracking support for further assistance.

1670 0002

7022

U.S. Postal Service<sup>™</sup> CERTIFIED MAIL® RECEIPT Domestic Mail Only **6714** For delivery information, visit our website at www.usps.com® 1189 Certified Mail Fee S

Extra Services & Fees (effect box, add fee as appropriate)

Return Receipt (refidopy)

Return Receipt (electronic)

Certified Mail Restricted Delivery

Adult Signature Restricted Delivery \$

Adult signature Restricted Delivery \$ Postmark Here 8750 \$
Total Postage and Fees Colburn Oil, LP 2612 Flugues, St Midland, TX 19705-64245 23640-45 PRO Koala (ORRI) Street City, &

FAQs >

Remove X

### **Tracking Number:**

## 70221670000211896714

Copy Add to Informed Delivery (https://informeddelivery.usps.com/)

### **Latest Update**

Your package is moving within the USPS network and is on track to be delivered to its final destination. It is currently in transit to the next facility.

### **Get More Out of USPS Tracking:**

**USPS Tracking Plus®** 

**Delivered** 

**Out for Delivery** 

**Preparing for Delivery** 

### **Moving Through Network**

In Transit to Next Facility

July 6, 2023

### **Departed USPS Regional Facility**

MIDLAND TX DISTRIBUTION CENTER July 2, 2023, 1:32 am

### **Arrived at USPS Regional Facility**

MIDLAND TX DISTRIBUTION CENTER July 1, 2023, 9:33 pm

### **Departed USPS Facility**

ALBUQUERQUE, NM 87101 June 30, 2023, 4:00 am Feedbac

Arrived at USPS Facility
ALBUQUERQUE, NM 87101
June 29, 2023, 10:44 pm

**Hide Tracking History** 

Text & Email Updates	~
USPS Tracking Plus®	~
Product Information	~
See Less ^	
Track Another Package	
Enter tracking or barcode numbers	

## **Need More Help?**

Contact USPS Tracking support for further assistance.

U.S. Postal Service<sup>™</sup> CERTIFIED MAIL® RECEIPT Domestic Mail Only 4918 For delivery information, visit our website at www.usps.com® 1189 Certified Mall Fee

\$

Extra Services & Fees (check box, add fee as appropriate)

Return Receipt (hardcopy)

Return Receipt (electronic)

Certified Mall Restricted Delivery

Adult Signature Required

Adult Signature Restricted Delivery

Postagie 1670 0002 Postmark Here Total Postage and Fees 7022 \$ Sent To Estate of Katherine E. Carlisle Street and Ap. 431 Carlisle RD Sarah, MS, 38665 23640-45 PRO Koala (ORRI) City, State, Zli

FAQs >

Remove X

### **Tracking Number:**

## 70221670000211894918

Copy Add to Informed Delivery (https://informeddelivery.usps.com/)

### **Latest Update**

Your item was returned to the sender on July 6, 2023 at 7:49 am in SARAH, MS 38665 because the addressee was not known at the delivery address noted on the package.

### **Get More Out of USPS Tracking:**

**USPS Tracking Plus®** 

### **Alert**

### Addressee Unknown

SARAH, MS 38665 July 6, 2023, 7:49 am

### **Available for Pickup**

SARAH, MS 38665 July 6, 2023, 7:49 am

#### **Addressee Unknown**

SARAH, MS 38665 July 5, 2023, 12:03 pm

### **Departed USPS Regional Facility**

MEMPHIS TN DISTRIBUTION CENTER July 4, 2023, 9:41 pm

### In Transit to Next Facility

July 3, 2023

### **Arrived at USPS Regional Facility**

eedback

MEMPHIS TN DISTRIBUTION CENTER July 1, 2023, 12:42 pm

### **Departed USPS Facility**

ALBUQUERQUE, NM 87101 June 30, 2023, 4:00 am

### **Arrived at USPS Facility**

ALBUQUERQUE, NM 87101 June 29, 2023, 10:44 pm

**Hide Tracking History** 

Text & Email Updates	~
USPS Tracking Plus®	~
Product Information	~
See Less ^	
Track Another Package	
Enter tracking or barcode numbers	

## **Need More Help?**

Contact USPS Tracking support for further assistance.

Street and City, State,

# U.S. Postal Service<sup>™</sup> CERTIFIED MAIL<sup>®</sup> RECEIPT Certified Mail Fee S Extra Services & Fees (speck box, add fee as appl | Return Receipt fine (copy) | Return Receipt (sectronic) | Certified Mauf Postricied Delivery \$ | Adult Signature Recluired | Adult Signature Restricted Delivery \$ | Postage Postmark Here Total Postage and Fees Elise A. Lambuth 147 Harber St Ridgeland, MS 39157 Sent To

23640-45 PRO Koala (ORRI)

FAQs >

Remove X

### **Tracking Number:**

## 70221670000211896653

Copy Add to Informed Delivery (https://informeddelivery.usps.com/)

### **Latest Update**

Your item was delivered to an individual at the address at 11:45 am on July 6, 2023 in RIDGELAND, MS 39157.

### **Get More Out of USPS Tracking:**

**USPS Tracking Plus®** 

### **Delivered**

**Delivered, Left with Individual** 

RIDGELAND, MS 39157 July 6, 2023, 11:45 am

### **Redelivery Scheduled**

RIDGELAND, MS 39157 July 5, 2023

### **Notice Left (No Authorized Recipient Available)**

RIDGELAND, MS 39157 July 3, 2023, 12:56 pm

### In Transit to Next Facility

July 2, 2023

### **Arrived at USPS Regional Facility**

JACKSON MS DISTRIBUTION CENTER July 1, 2023, 8:19 pm

### **Departed USPS Facility**

dback

ALBUQUERQUE, NM 87101 June 30, 2023, 4:00 am

**Arrived at USPS Facility** 


ALBUQUERQUE, NM 87101 June 29, 2023, 10:44 pm

**Hide Tracking History** 

Text & Email Updates	~
USPS Tracking Plus®	~
Product Information	~
See Less ^	
Track Another Package	
Enter tracking or barcode numbers	

## **Need More Help?**

Contact USPS Tracking support for further assistance.



FAQs >

Remove X

### **Tracking Number:**

### 70221670000211894833

Copy Schedule a Redelivery (https://tools.usps.com/redelivery.htm)

### **Latest Update**

This is a reminder to arrange for redelivery of your item before July 17, 2023 or your item will be returned on July 18, 2023. You may arrange redelivery by using the Schedule a Redelivery feature on this page or may pick up the item at the Post Office indicated on the notice.

### **Get More Out of USPS Tracking:**

**USPS Tracking Plus®** 

### **Delivery Attempt: Action Needed**

Reminder to Schedule Redelivery of your item before July 17, 2023

July 8, 2023

### Notice Left (Receptacle Full/Item Oversized)

COVINGTON, LA 70433 July 3, 2023, 11:39 am

### **Departed USPS Regional Facility**

NEW ORLEANS LA DISTRIBUTION CENTER July 2, 2023, 11:46 pm

### **Arrived at USPS Regional Facility**

NEW ORLEANS LA DISTRIBUTION CENTER July 2, 2023, 1:40 pm

#### **Departed USPS Regional Facility**

SHREVEPORT LA DISTRIBUTION CENTER July 1, 2023, 6:13 pm

#### **Arrived at USPS Regional Facility**

Released to Imaging: 7/18/2023 4:49:59 PM

SHREVEPORT LA DISTRIBUTION CENTEF
July 1, 2023, 5:14 pm

### **Departed USPS Facility**

ALBUQUERQUE, NM 87101 June 30, 2023, 4:00 am

### **Arrived at USPS Facility**

ALBUQUERQUE, NM 87101 June 29, 2023, 10:44 pm

**Hide Tracking History** 

Text & Email Updates	~
Schedule Redelivery	~
USPS Tracking Plus®	~
Product Information	~
See Less ^	
Track Another Package	
Enter tracking or barcode numbers	

## **Need More Help?**

Contact USPS Tracking support for further assistance.



FAQs >

Remove X

### **Tracking Number:**

## 70221670000211894840

Copy Add to Informed Delivery (https://informeddelivery.usps.com/)

### **Latest Update**

Your item departed our USPS facility in INDIANAPOLIS IN DISTRIBUTION CENTER on July 12, 2023 at 11:13 am. The item is currently in transit to the destination.

### **Get More Out of USPS Tracking:**

**USPS Tracking Plus®** 

### **Moving Through Network**

**Departed USPS Regional Facility** 

INDIANAPOLIS IN DISTRIBUTION CENTER July 12, 2023, 11:13 am

### Reminder to Schedule Redelivery of your item

July 8, 2023

### **Notice Left (No Authorized Recipient Available)**

BEDFORD, IN 47421 July 3, 2023, 5:08 pm

#### In Transit to Next Facility

July 2, 2023

#### **Arrived at USPS Regional Facility**

INDIANAPOLIS IN DISTRIBUTION CENTER July 2, 2023, 11:48 am

### **Departed USPS Facility**

ALBUQUERQUE, NM 87101

edback

June 30, 2023, 4:00 am

Arrived at USPS Facility

ALBUQUERQUE, NM 87101

June 29, 2023, 10:44 pm

**Hide Tracking History** 

Text & Email Updates

USPS Tracking Plus®

Product Information

See Less 

Track Another Package

Enter tracking or barcode numbers

## **Need More Help?**

Contact USPS Tracking support for further assistance.

88	U.S. Postal Service™ CERTIFIED MAIL® RECEIPT Domestic Mail Only
48	For delivery information, visit our website at www.usps.com®.
11.89	OF CEICIAL USE
2000	Extra Services & Fees (check box, ⅆ fee as appropriate)  Return Receipt (nardcopy)  Return Receipt (electronic)  Return Receipt (electronic)  Adult Signature Required  Adult Signature Required  Adult Signature Restricted Delivery \$
1670	Postage \$ Total Postage and Fees
7022	\$ Sent To  Russell C. Williams  Street and Apt. N 912 Brett Cabel Rd Washington, IN, 47501
	City, State, ZIP+ 23640-45 PRO Koala (ORRI)

FAQs >

Remove X

### **Tracking Number:**

## 70221670000211894888

Copy Add to Informed Delivery (https://informeddelivery.usps.com/)

### **Latest Update**

Your item was returned to the sender on July 11, 2023 at 4:20 pm in WASHINGTON, IN 47501 because it could not be delivered as addressed.

### **Get More Out of USPS Tracking:**

**USPS Tracking Plus®** 

### **Alert**

### **Return to Sender**

WASHINGTON, IN 47501 July 11, 2023, 4:20 pm

### **Return to Sender**

WASHINGTON, IN 47501 July 11, 2023, 7:57 am

### **Notice Left (No Authorized Recipient Available)**

WASHINGTON, IN 47501 July 8, 2023, 2:46 pm

#### **Out for Delivery**

WASHINGTON, IN 47501 July 8, 2023, 7:38 am

#### **Arrived at Post Office**

WASHINGTON, IN 47501 July 8, 2023, 7:27 am

### **Departed USPS Regional Facility**

Released to Imaging: 7/18/2023 4:49:59 PM

=eedback

EVANSVILLE IN DISTRIBUTION CENTER ANNEX July 7, 2023, 4:47 pm

### In Transit to Next Facility

July 6, 2023

### **Arrived at USPS Regional Facility**

EVANSVILLE IN DISTRIBUTION CENTER ANNEX July 5, 2023, 12:30 pm

### **Departed USPS Regional Facility**

COPPELL TX DISTRIBUTION CENTER July 4, 2023, 12:38 am

### **Arrived at USPS Regional Facility**

COPPELL TX DISTRIBUTION CENTER July 2, 2023, 2:08 pm

### **Departed USPS Regional Facility**

FORT WORTH TX DISTRIBUTION CENTER July 1, 2023, 9:30 pm

### **Arrived at USPS Regional Facility**

FORT WORTH TX DISTRIBUTION CENTER July 1, 2023, 3:43 pm

**Hide Tracking History** 

Text & Email Updates	~
USPS Tracking Plus®	~
Product Information	~
See	Less 🔨

Track Another Package

Enter tracking or barcode numbers



FAQs >

Remove X

### **Tracking Number:**

## 70221670000211894789

Copy Add to Informed Delivery (https://informeddelivery.usps.com/)

### **Latest Update**

Your item departed our USPS facility in OKLAHOMA CITY OK DISTRIBUTION CENTER on July 12, 2023 at 7:54 am. The item is currently in transit to the destination.

### **Get More Out of USPS Tracking:**

USPS Tracking Plus®

## Moving Through Network

**Departed USPS Regional Facility** 

OKLAHOMA CITY OK DISTRIBUTION CENTER July 12, 2023, 7:54 am

### **Arrived at USPS Regional Facility**

OKLAHOMA CITY OK DISTRIBUTION CENTER July 11, 2023, 8:52 am

### Addressee Unknown

MIDLAND, TX 79701 July 5, 2023, 11:06 am

#### Available for Pickup

MIDLAND, TX 79702 July 3, 2023, 11:04 am

#### **Arrived at Post Office**

MIDLAND, TX 79701 July 3, 2023, 10:55 am

Departed USPS Regional Facility

Released to Imaging: 7/18/2023 4:49:59 PM

Feedbac

MIDLAND TX DISTRIBUTION CENTER July 3, 2023, 1:48 am
A : - 1 - 1 HODO D - : - 1 E - 33
Arrived at USPS Regional Facility
MIDLAND TX DISTRIBUTION CENTER July 2, 2023, 8:00 pm

In Transit to Next Facility
July 2, 2023

Departed USPS Facility ALBUQUERQUE, NM 87101 June 30, 2023, 11:10 pm

Arrived at USPS Facility ALBUQUERQUE, NM 87101 June 30, 2023, 10:49 pm

**Hide Tracking History** 

Text & Email Updates	~
USPS Tracking Plus®	~
Product Information	~
See Less ^	
Track Another Package	
Enter tracking or barcode numbers	

## **Need More Help?**

Contact USPS Tracking support for further assistance.



FAQs >

Remove X

### **Tracking Number:**

## 70221670000211894802

Copy Add to Informed Delivery (https://informeddelivery.usps.com/)

### **Latest Update**

Your package is moving within the USPS network and is on track to be delivered to its final destination. It is currently in transit to the next facility.

### **Get More Out of USPS Tracking:**

USPS Tracking Plus®

**Delivered** 

**Out for Delivery** 

**Preparing for Delivery** 

### **Moving Through Network**

In Transit to Next Facility

July 7, 2023

### **Departed USPS Regional Facility**

DALLAS TX DISTRIBUTION CENTER July 3, 2023, 8:51 pm

#### Arrived at USPS Regional Facility

DALLAS TX DISTRIBUTION CENTER July 2, 2023, 2:27 pm

### **Departed USPS Facility**

ALBUQUERQUE, NM 87101 June 30, 2023, 11:10 pm Feedback

Arrived at USPS Facility
ALBUQUERQUE, NM 87101
June 30, 2023, 10:49 pm

**Hide Tracking History** 

Text & Email Updates	~
USPS Tracking Plus®	~
Product Information	~
See Less ^	
Track Another Package	
Enter tracking or barcode numbers	

## **Need More Help?**

Contact USPS Tracking support for further assistance.



FAQs >

Remove X

### **Tracking Number:**

## 70221670000211896820

Copy Add to Informed Delivery (https://informeddelivery.usps.com/)

### **Latest Update**

Your package is moving within the USPS network and is on track to be delivered to its final destination. It is currently in transit to the next facility.

### **Get More Out of USPS Tracking:**

USPS Tracking Plus®

**Delivered** 

**Out for Delivery** 

**Preparing for Delivery** 

### **Moving Through Network**

In Transit to Next Facility

July 7, 2023

### **Departed USPS Regional Facility**

DALLAS TX DISTRIBUTION CENTER July 3, 2023, 8:51 pm

#### Arrived at USPS Regional Facility

DALLAS TX DISTRIBUTION CENTER July 2, 2023, 2:27 pm

### **Departed USPS Facility**

ALBUQUERQUE, NM 87101 June 30, 2023, 11:10 pm Feedback

Arrived at USPS Facility
ALBUQUERQUE, NM 87101
June 30, 2023, 10:49 pm

**Hide Tracking History** 

Text & Email Updates	~
USPS Tracking Plus®	~
Product Information	~
See Less ^	
Track Another Package	
Enter tracking or barcode numbers	

## **Need More Help?**

Contact USPS Tracking support for further assistance.

## Carlsbad Current Argus.

# Affidavit of Publication Ad # 0005758035 This is not an invoice

HINKLE SHANOR, LLP POBOX 2068

SANTA FE, NM 87504

I, a legal clerk of the Carlsbad Current Argus, a newspaper published daily at the City of Carlsbad, in said county of Eddy, state of New Mexico and of general paid circulation in said county; that the same is a duly qualified newspaper under the laws of the State wherein legal notices and advertisements may be published; that the printed notice attached hereto was published in the regular and entire edition of said newspaper and not in supplement thereof in editions dated as follows:

07/06/2023

Legal Clerk

Subscribed and sworn before me this July 6, 2023:

State of WI, County of Brown NOTARY PUBLIC

My commission expires

Ad # 0005758035 PO #: 23643 # of Affidavits 1

This is not an invoice

KATHLEEN ALLEN Notary Public State of Wisconsin

> Colgate Operating, LLC Case No. 23643 Exhibit C-4

This is to notify all interested parties, including James H. Barnett; Bonefish, LLC; Lepakast Properties, LP; McVay Drilling Inc.; Daniel Energy, Inc.; Pocahantas Oil Co., Inc.; Rutter & Wilbanks Corporation; Shauna Seltzer Redwine Trust u/w/o Helen Joy Seltzer; Charles W. Selt-Joy Seltzer; Charles W. Seltzer zer Trust u/w/o Helen Joy Seltzer; Davoil Inc.; Devon Energy Production Compa-ny, LP; Energen Resources Corporation; Great Western Drilling Ltd.; Elizabeth S. Shelton Living Trust; Prescott A. Sherman Grand-children's Trust file Cristina children's Trust f/b/o Cristina Elizabeth Shelton; Prescott A. Sherman Grandchildren's A. Sherman Grandchildren's Trust f/b/o Amy Shelton Murrell; Katherine A. Swaney; Chi Energy, Inc.; Elise A. Lambuth; James L. Alford, Jr.; Estate of Katherine E. Carlisle; Eloise R. Carlisle, Estate; Anna E. Alford; Louis Alford, Ill; Frances K. Alford; Adam C. Swaney; Ann E. Lambuth; James B. Lambuth; James B. Lambuth; John Warner Alford; John A. Lambuth; Emily A. Carlisle; Gene H. Davis; Chi Energy, Inc. f/b/o Chi Royalty Pool; The Wright NM Partners, LP; V. W. Adams and wife, Joan Adams; Estate of Benjamin I. The Wright NM Partners, LP; V. W. Adams and wife, Joan Adams; Estate of Benjamin I. Cooksey; Estate of Suzanne Mitchell; Russell C. Williams; Robert J. Behme; Fred A. Sullivan; Colburn Oil, LP; Anthracite Energy Partners, LLC; Tailwag Resources, LLC; Burton Flat Investors, Ltd.; John R. Seay; NRM 84-D Income, Ltd. c/o Natural Resource Management Corporation; Frey N. Rad d/b/a Dexter Resources Co.; NRM Operating Company, LP c/o Natural Resource Management Corporation; Oxy USA Inc. c/o New Mexico Land Negotiator; and their successors and assigns, that the New Mexico Oil Conservation Division will conduct a hearing on an application submitted by Colgate Operating, LLC (Case No. 23643). The hearing will be conducted remotely on July 20, 2023, beginning at 8:15 a.m. To participate in the electronic hearing, see the instructions posted on the tronic hearing, see the in-structions posted on the OCD Hearings website for that date: https://www.emnr d.nm.gov/ocd/hearing-info/. Applicant applies for an order pooling all uncommitted interests in the Bone Spring formation underlying a 320acre, more or less, standard horizontal spacing unit com-prised of the S/2 S/2 of Sec-tions 9 and 10, Township 20 South, Range 28 East, Eddy County, New Mexico ("Uni-t"). The Unit will be dedicated to the Koala 9 Fed Com 114H, Koala 9 Fed Com 124H, and Koala 9 Fed Com 134H wells ("Wells"), which will be drilled from surface hole locations in the SE/4 SE/4 (Unit P) of Section 8 to bottom hole locations in the SE/4 SE/4 (Unit P) of Section 10. The completed intervals of the Wells will be orthodox. Also to be considered will be the cost of drilling

and completing the wells and the allocation of the costs, the designation of Permian Resources Operating, LLC (OGRID No. 372165) as the operator of the Wells, and a 200% charge for the risk involved in drilling and completing the Wells. The Wells are located approximately 12 miles northeast of Carlsbad, New Mexico. #5758035, Current Argus, July 6, 2023