BEFORE THE OIL CONSERVATION DIVISION EXAMINER HEARING SEPTEMBER 7, 2023

CASE No. 23750

ALYSON 3332 FED COM #201H

EDDY COUNTY, NEW MEXICO



STATE OF NEW MEXICO ENERGY, MINERALS AND NATURAL RESOURCES DEPARTMENT OIL CONSERVATION DIVISION

APPLICATION OF MRC PERMIAN COMPANY FOR COMPULSORY POOLING, EDDY COUNTY, NEW MEXICO.

CASE NO. 23750

TABLE OF CONTENTS

- Matador Exhibit A: Compulsory Pooling Application Checklist
- Matador Exhibit B: Application of MRC Permian Company for Compulsory Pooling
- Matador Exhibit C: Self-Affirmed Statement of Hawks Holder, Landman

o Matador Exhibit C-1: C-102

Matador Exhibit C-2: Land Tract Map

o Matador Exhibit C-3: Uncommitted Working Interest Owners & ORRI

o Matador Exhibit C-4: Sample Well Proposal Letter with AFEs

o Matador Exhibit C-5: Chronology of Contacts

• Matador Exhibit D: Self-Affirmed Statement of Andrew Parker, Geologist

o Matador Exhibit D-1: Locator map

o Matador Exhibit D-2: Subsea structure & cross-section map

o Matador Exhibit D-3: Stratigraphic cross-section

- Matador Exhibit E: Self-Affirmed Statement of Notice
- Matador Exhibit F: Affidavit of Publication for the Case

COMPULSORY POOLING APPLICATION CHECKLIST

Page 3 of

ALL INFORMATION IN THE APPLICATION MUST	DE CHIDDANDTEIN DV CIZNIEIN AEEHNAMITC
IALL INFORIVIATION IN THE APPLICATION IVIUST	DE SUPPUNTED DI SIGNED AFFIDAVITS

Case: 23750	APPLICANT'S RESPONSE					
Date	September 7, 2023					
Applicant	MRC Permian Company					
Designated Operator & OGRID (affiliation if applicable)	Matador Production Company (OGRID No. 228937)					
Applicant's Counsel:	Holland & Hart LLP					
Case Title:	APPLICATION OF MRC PERMIAN COMPANY FOR COMPULSORY POOLING, EDDY COUNTY, NEW MEXICO.					
Entries of Appearance/Intervenors:	Permian Resources, Operating, LLC and Mewbourne Oil Company					
Well Family	Alsyon					
Formation/Pool						
Formation Name(s) or Vertical Extent:	Wolfcamp Formation					
Primary Product (Oil or Gas):	Oil					
Pooling this vertical extent:	N/A					
Pool Name and Pool Code:	WC-015 G-07 S203032G; WOLFCAMP [97963]					
Well Location Setback Rules:	Statewide oil rules					
Spacing Unit						
Type (Horizontal/Vertical)	Horizontal					
Size (Acres)	240					
Building Blocks:	40 acres					
Orientation:	East-West					
Description: TRS/County	N/2 N/2 of Section 33 and the N/2 NE/4 of Section 32, Township 20 South, Range 30 East, NMPM, Eddy County, New Mexico					
Standard Horizontal Well Spacing Unit (Y/N), If No, describe and is approval of non-standard unit requested in this application?	Yes					
Other Situations						
Depth Severance: Y/N. If yes, description	No BEFORE THE OIL CONSERVATION DIVISION Santa Fe, New Mexico					
Proximity Tracts: If yes, description	No Exhibit No. A Submitted by: MRC Permian Company					
Proximity Defining Well: if yes, description	N/A Hearing Date: September 7, 2023 Case No. 23750					
Applicant's Ownership in Each Tract	Exhibit C-3					
Well(s)						
Name & API (if assigned), surface and bottom hole location, footages, completion target, orientation, completion status (standard or non-standard)	Add wells as needed					

Released to Imaging: 9/5/2023 11:24:24 AM

Horizontal Well First and Last Take Points Completion Target (Formation, TVD and MD)	Alyson 3332 Fed Com #201H well SHL: 822' FNL, 804' FEL (Unit A) of Section 33 BHL: 660' FNL, 2,531' FEL (Unit B) of Section 32 Target: Wolfcamp Orientation: East-West Completion: Standard Location Exhibit C-1 Exhibit C-4
Completion ranger (Formation, 175 and 1115)	EXHIBIT C-4
AFE Capex and Operating Costs	
Drilling Supervision/Month \$	\$8,000
Production Supervision/Month \$	\$800
Justification for Supervision Costs	Exhibit C
Requested Risk Charge	200%
Notice of Hearing	
Proposed Notice of Hearing	Exhibit B
Proof of Mailed Notice of Hearing (20 days before hearing)	Exhibit E
Proof of Published Notice of Hearing (10 days before hearing)	Exhibit F
Ownership Determination	
Land Ownership Schematic of the Spacing Unit	Exhibit C-2
Tract List (including lease numbers and owners)	Exhibit C-2
If approval of Non-Standard Spacing Unit is requested, Tract List (including lease numbers and owners) of Tracts subject to notice requirements.	N/A
Pooled Parties (including ownership type)	Exhibit C-3
Unlocatable Parties to be Pooled	N/A
Ownership Depth Severance (including percentage above & below)	N/A
Joinder	
Sample Copy of Proposal Letter	Exhibit C-4
List of Interest Owners (ie Exhibit A of JOA)	Exhibit C-3
Chronology of Contact with Non-Joined Working Interests	Exhibit C-5
Overhead Rates In Proposal Letter	Exhibit C-4
Cost Estimate to Drill and Complete	Exhibit C-4
Cost Estimate to Equip Well	Exhibit C-4
Cost Estimate for Production Facilities	Exhibit C-4
Geology	
Summary (including special considerations)	Exhibit D
Spacing Unit Schematic	Exhibit D-1
Gunbarrel/Lateral Trajectory Schematic	N/A

Released to Imaging: 9/5/2023 11:24:24 AM

well circles of the control of the c	Exhibit D Page 5 o
Target Formation	Exhibit D, D-3
HSU Cross Section	Exhibit D-3
Depth Severance Discussion	N/A
Forms, Figures and Tables	
C-102	Exhibit C-1
Tracts	Exhibit C-2
Summary of Interests, Unit Recapitulation (Tracts)	Exhibit C-3
General Location Map (including basin)	Exhibit D-1
Well Bore Location Map	Exhibit D-1
Structure Contour Map - Subsea Depth	Exhibit D-2
Cross Section Location Map (including wells)	Exhibit D-3
Cross Section (including Landing Zone)	Exhibit D-3
Additional Information	
Special Provisions/Stipulations	N/A
CERTIFICATION: I hereby certify that the information pro	ovided in this checklist is complete and accurate.
Printed Name (Attorney or Party Representative):	Paula M. Vance
Signed Name (Attorney or Party Representative):	Phone I
Date:	9/5/2023

Received by OCD: 9/5/2023 10:274201AM

Page 6 lof 41

STATE OF NEW MEXICO ENERGY, MINERALS AND NATURAL RESOURCES DEPARTMENT OIL CONSERVATION DIVISION

APPLICATION OF MRC PERMIAN COMPANY FOR COMPULSORY POOLING, EDDY COUNTY, NEW MEXICO.

CASE NO. <u>23750</u>

APPLICATION

MRC Permian Company ("MRC" or "Applicant"), through undersigned attorneys, files

this application with the Oil Conservation Division pursuant to the provisions of NMSA 1978, §

70-2-17, for an order pooling all uncommitted mineral owners in a standard 240-acre, more or less,

horizontal well spacing unit in the Wolfcamp formation underlying the N2N2 of Section 33 and

the N2NE4 of Section 32, Township 20 South, Range 30 East, NMPM, Eddy County, New

Mexico. In support of its application, MRC states:

1. Applicant is a working interest owner in the proposed horizontal well spacing unit

and has the right to drill thereon.

2. Applicant seeks to designate Matador Production Company (OGRID No. 228937)

as the operator of the proposed horizontal spacing unit.

3. Applicant seeks to initially dedicate the above-referenced horizontal well spacing

unit to the proposed Alyson 3332 Fed Com 201H well to be horizontally drilled from a surface

hole location in the NE4NE4 (Unit A) of Section 33, with a first take point in the NE4NE4 (Unit

A) and a last take point in the NW4NE4 (Unit B) of Section 32.

4. Applicant has sought and been unable to obtain voluntary agreement for the

development of these lands from all interest owners in the subject spacing unit.

69: CF9 'H<9' C=©7 CBG9 FJ5 H±CB'8 =J±G⊕CB' GUbHJ: YžBYk 'AYI]Wc 9I\]V]hBc"6 GiVa]HhYX'Vm'AF7'DYfa]Ub'7 cadUbmi 5. The pooling of interests will allow Applicant to obtain a just and fair share of the oil and gas underlying the subject lands, avoid the drilling of unnecessary wells, will prevent waste, and will protect correlative rights.

WHEREFORE, Applicant requests that this application be set for hearing before an Examiner of the Oil Conservation Division on September 7, 2023, and, after notice and hearing as required by law, the Division enter an order:

- A. Pooling all uncommitted interest owners in the proposed horizontal well spacing unit;
- B. Designating Matador Production Company as operator of this horizontal well spacing unit and the wells to be drilled thereon;
- C. Authorizing Applicant to recover its costs of drilling, completing, and equipping the wells;
- D. Approving the actual operating charges and costs of supervision while drilling and after completion, together with a provision adjusting the rates pursuant to the COPAS accounting procedures; and
- E. Imposing a 200% penalty for the risk assumed by Applicant in drilling and completing the wells against any working interest owner who does not voluntarily participate in the drilling of the wells.

Respectfully submitted,

HOLLAND & HART LLP

Michael H. Feldewert

Adam G. Rankin

Julia Broggi

Paula M. Vance

Post Office Box 2208

Santa Fe, NM 87504

505-988-4421

505-983-6043 Facsimile

mfeldewert@hollandhart.com

agrankin@hollandhart.com

jbroggi@hollandhart.com

pmvance@hollandhart.com

ATTORNEYS FOR MRC PERMIAN COMPANY

CASE :

Application of MRC Permian Company for Compulsory Pooling, Eddy County, New Mexico. Applicant in the above-styled cause seeks an order pooling all uncommitted mineral owners in a standard 240-acre horizontal well spacing unit in the Wolfcamp formation underlying the N2N2 of Section 33 and the N2NE4 of Section 32, Township 20 South, Range 30 East, NMPM, Eddy County, New Mexico. Said unit will be initially dedicated to the proposed Alyson 3332 Fed Com 201H well to be horizontally drilled from a surface hole location in the NE4NE4 (Unit A) of Section 33, with a first take point in the NE4NE4 (Unit A) and a last take point in the NW4NE4 (Unit B) of Section 32. Also, to be considered will be the cost of drilling and completing the well and the allocation of the cost thereof, actual operating costs and charges for supervision, designation of Matador Production Company as operator of the well, and a 200% charge for risk involved in drilling said well. Said area is located approximately 16 miles northeast of Carlsbad, New Mexico.

STATE OF NEW MEXICO ENERGY, MINERALS AND NATURAL RESOURCES DEPARTMENT OIL CONSERVATION DIVISION

APPLICATION OF MRC PERMIAN COMPANY FOR COMPULSORY POOLING, EDDY COUNTY, NEW MEXICO.

CASE NO. 23750

SELF-AFFIRMED STATEMENT OF HAWKS HOLDER

Hawks Holder, of lawful age and being first duly sworn, declares as follows:

1. My name is Hawks Holder. I work for MRC Energy Company, an affiliate of

Matador Production Company ("Matador"), as a Landman.

2. I have previously testified before the New Mexico Oil Conservation Division as an

expert witness in petroleum land matters. My credentials as a petroleum landman have been

accepted by the Division and made a matter of public record.

3. I am familiar with the application filed by Matador in this case, and I am familiar

with the status of the lands in the subject area.

4. In this case, Matador is seeking an order pooling all uncommitted interests in the

Wolfcamp formation in the standard 240-acre, more or less, horizontal well spacing unit

comprised of the N/2 N/2 of Section 33 and the N/2 NE/4 of Section 32, Township 20

South, Range 30 East, NMPM, Eddy County, New Mexico, and initially dedicate this

Wolfcamp spacing unit to the proposed Alyson 3332 Fed Com 201H well, to be

horizontally drilled from a surface hole location in the NE/4 NE/4 (Unit A) of Section

33, with a first take point in the NE/4 NE/4 (Unit A) of Section 33 and a last take point

in the NW/4 NE/4 (Unit B) of Section 32.

BEFORE THE OIL CONSERVATION DIVISION Santa Fe, New Mexico

- 5. Matador understands this well will be placed in the WC-015 G-07 S203032G; WOLFCAMP (97963) pool.
 - 6. **Matador Exhibit C-1** contains the Form C-102 for the proposed well.
- 7. The completed intervals for the proposed well will remain within the standard setbacks required by the statewide rules set forth in 19.15.16.15 NMAC.
- 8. **Matador Exhibit C-2** identifies the tracts of land comprising the proposed horizontal spacing units. The land in the proposed spacing unit is comprised of federal and state lands.
- 9. **Matador Exhibit C-3** identifies for the working interest owners that Matador is seeking to pool along with their respective ownership interest in the proposed horizontal spacing unit. **Matador Exhibit C-3** also identifies the overriding royalty interest owners and record title owners that Matador seeks to pool in this case.
 - 10. There are no depth severances within the Wolfcamp formation for this acreage.
- While Matador was working to put this unit together, Matador proposed the above well to each of the working interest parties it seeks to pool. **Matador Exhibit C-4** contains a sample well proposal letter that was sent to those parties, along with the AFE sent to working interest owners for each well. The costs reflected in the AFE are consistent with what other operators have incurred for drilling similar horizontal wells in the area.
- 12. In addition to sending well proposal letters and AFEs, I have called or emailed each of the working interest owners Matador seeks to pool. As indicated in **Matador Exhibit C-5**, we have been able to contact and have discussions with all of the working interest owners we seek to pool.

- 13. **Matador Exhibit C-5** contains a summary chronology of Matador's contacts and attempted contacts with the uncommitted working interest owners. In my opinion, Matador has undertaken good faith efforts to reach an agreement with the uncommitted mineral owners that Matador seeks to pool in this case.
- 14. Matador has made an estimate of overhead and administrative costs for drilling and producing the proposed well. It is \$8,000/month while drilling, and \$800/month while producing. These costs are consistent with what other operators are charging in this area for these types of wells. Matador respectfully requests that these administrative and overhead costs be incorporated into any order entered by the Division in this case.
- 15. I provided Matador's outside counsel, Holland & Hart, a list of names and addresses for the parties that Matador is seeking to pool. In compiling this notice list, Matador conducted a diligent search of all public records in the county where the proposed wells are located and of phone directories, including computer searches.
- 16. **Matador Exhibits C-1 through C-5** were either prepared by me or compiled under my direction and supervision.
- 17. I affirm under penalty of perjury under the laws of the State of New Mexico that the foregoing statements are true and correct. I understand that this self-affirmed statement will be used as written testimony in this case. This statement is made on the date next to my signature below.

Als. Alser 8/31/2023

Hawks Holder Date

Exhibit C-1

District I 1625 N. French Dr., Hobbs, NM. 88240 Phone: (575) 393-6161 Fax: (575) 393-0720 District II 811 S. First St., Artesia, NM 88210 Phone: (575) 748-1283 Fax: (575) 748-9720 District III 1000 Rio Brazos Road, Azlec, NM 87410 Phone: (505) 334-6178 Fax: (505) 334-6170 District IV 1220 S. St. Francis Dr., Senta Fe., NM 87505 Phone: (505) 476-3460 Fax: (505) 476-3462 State of New Mexico

Heari
Energy, Minerals & Natural Resources

Department

Hearing Date: September 7, 2023

TCCS Case No. 23750 Revised August 1, 2011

Submit one copy to appropriate

Submit one copy to appropriate

District Office

OIL CONSERVATION DIVISION 1220 South St. Francis Dr. Santa Fe, NM 87505

AMENDED REPORT

WELL LOCATION AND ACREAGE DEDICATION PLAT API Number WC-015 97963 52030326 Property Name Property Code ALYSON 3332 FED COM 201H ⁷OGRID No. Operator Name Elevation MATADOR PRODUCTION COMPANY 3334 228937 ¹⁰Surface Location UL or lot no. Section Township Rang Feet from the North/South lin Feet from the East/West lin Lot Id 33 20-S 30-E 822 NORTH 804 EAST **EDDY** Α ¹¹Bottom Hole Location If Different From Surface East/West li UL or lot no. Feet from the Feet from th 20-S 30-E NORTH В 32 660 2531' EAST **EDDY** Dedicated Acres Joint or Infill Order No. 240

No allowable will be assigned to this completion until all interests have been consolidated or a non-standard unit has been approved by the division.




Exhibit C-2

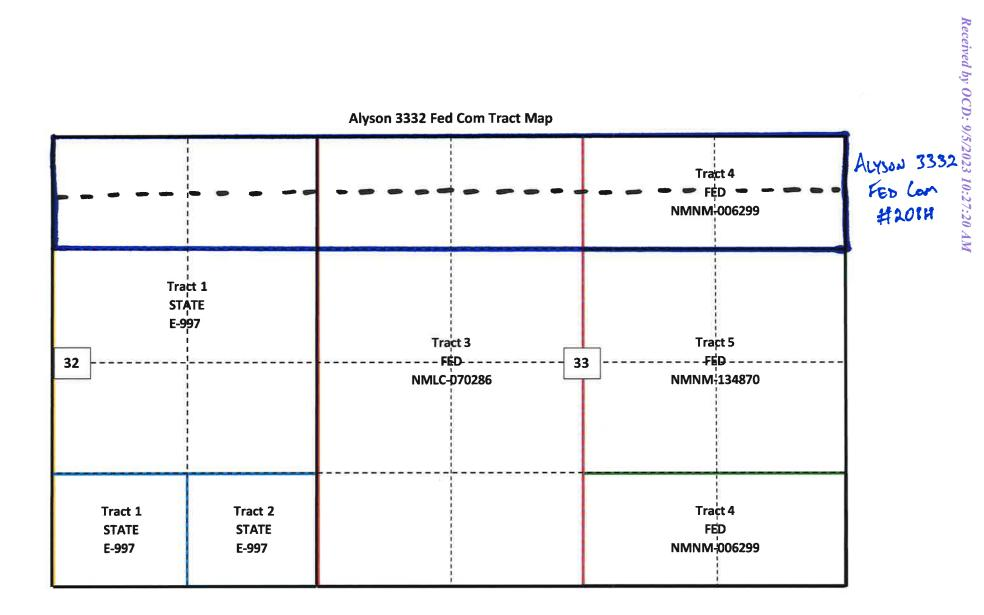


Exhibit C-3

Alyson 3332 Fed Com #201H Summary of Interests

MRC Permian

76.180846%

Voluntary Joinder

3.999022%

Tract:

4

4

Interest:

3.153465% 16.666667%

Compulsory Pool	19.820132%
Isary Pool Interest Owner	Description

Yates Energy Corporation Colgate Production, LLC WI Merrion Oil & Gas Corporation Cynx Petroleum Consultants, Inc. Alexander Oil and Gas, LLC Alexander Oil and Gas, LLC Alexander Oil and Gas, LLC ORRI Alexander Oil and Gas, LLC ORRI Cope Properties, LLC ORRI DASCO Energy Corporation Fonay Oil & Gas, LLC ORRI Powder Horn Investments, LLC ORRI RR Resources Ltd. Co. Teaco Energy ORRI Underwood, LLC ORRI W&C Oil Properties, LLC ORRI Watson Oil and Gas, LLC ORRI Trust u/t/a dated July 8, 1994 Delmar Hudson, Trustee of Lindy's Living Trust u/t/a dated September 9, 2002 Moore & Shelton Company, Ltd. ORRI Zorro Partners, Ltd. ORRI Zorro Partners, Ltd. ORRI Frost Bank, Trustee of the Josephine T. Hudson Testamentary Trust f/b/o J. Terrell Compound Properties ORRI Pat Guthrie, Trustee of the Guthrie Family Trust dated July 12, 1993 B&G Royalties ORRI Rolla R. Hinkle, III ORRI Barbe Development, LLC ORRI The Toles Company ORRI Mark McClellan and Paula McClellan ORRI SMP Titan Blex, LP ORRI MSH Family Real Estate Partnership II, LLC ORRI	Compulsary Pool Interest Owner:	Description:
Merrion Oil & Gas Corporation Lynx Petroleum Consultants, Inc. Alexander Oil and Gas, LLC ORRI Cope Properties, LLC ORRI DASCO Energy Corporation Fonay Oil & Gas, LLC Powder Horn Investments, LLC RR Resources Ltd. Co. RRI Teaco Energy ORRI Underwood, LLC Watson Oil and Gas, LLC Francis Hill Hudson, Trustee of Lindy's Living Trust ut/ta dated July 8, 1994 Delmar Hudson Lewis, Trustee of the Delmar Hudson Lewis Living Trust ut/a dated September 9, 2002 Moore & Shelton Company, Ltd. Zorro Partners, Ltd. ORRI Zorro Partners Ard Oil, Ltd. Frost Bank, Trustee of the Josephine T. Hudson Testamentary Trust f/b/o J. Terrell Compound Properties ORRI Pat Guthrie, Trustee of the Guthrie Family Trust dated July 12, 1993 B&G Royalties Penasco Petroleum, LLC ORRI Rolla R. Hinkle, III ORRI Barbe Development, LLC ORRI The Toles Company Mark McClellan and Paula McClellan Pegasus Resources, LLC ORRI SMP Sidecar Titan Mineral Holdings, LP ORRI MSH Family Real Estate Partnership II, LLC ORRI MSH Family Real Estate Partnership II, LLC	Yates Energy Corporation	WI
Lynx Petroleum Consultants, Inc. Alexander Oil and Gas, LLC Alexander Oil and Gas, LLC ORRI Hal Brunson Cope Properties, LLC ORRI DASCO Energy Corporation Fonay Oil & Gas, LLC ORRI Powder Horn Investments, LLC ORRI RR Resources Ltd. Co. Teaco Energy Underwood, LLC Watson Oil and Gas, LLC Francis Hill Hudson, Trustee of Lindy's Living Trust ut/ta dated July 8, 1994 Delmar Hudson Lewis, Trustee of the Delmar Hudson Lewis Living Trust ut/ta dated September 9, 2002 Moore & Shelton Company, Ltd. Zorro Partners, Ltd. Ard Oil, Ltd. Frost Bank, Trustee of the Josephine T. Hudson Testamentary Trust f/b/o J. Terrell Compound Properties Pat Guthrie, Trustee of the Guthrie Family Trust dated July 12, 1993 B&G Royalties ORRI Penasco Petroleum, LLC ORRI Rolla R. Hinkle, III ORRI Mark McClellan and Paula McClellan Pegasus Resources, LLC ORRI SMP Sidecar Titan Mineral Holdings, LP ORRI MSH Family Real Estate Partnership II, LLC ORRI MSH Family Real Estate Partnership II, LLC	Colgate Production, LLC	WI
Alexander Oil and Gas, LLC Hal Brunson Cope Properties, LLC ORRI DASCO Energy Corporation Fonay Oil & Gas, LLC Powder Horn Investments, LLC RR Resources Ltd. Co. Teaco Energy Underwood, LLC Watson Oil and Gas, LLC Francis Hill Hudson, Trustee of Lindy's Living Trust ut//a dated July 8, 1994 Delmar Hudson Lewis, Trustee of the Delmar Hudson Lewis Living Trust ut//a dated September 9, 2002 Moore & Shelton Company, Ltd. Zorro Partners, Ltd. Javelina Partners Ard Oil, Ltd. Frost Bank, Trustee of the Josephine T. Hudson Testamentary Trust ti/lo J. Terrell Compound Properties Compound Properties Pat Guthrie, Trustee of the Guthrie Family Trust dated July 12, 1993 B&G Royalties ORRI Rolla R. Hinkle, III Barbe Development, LLC Chad Barbe The Toles Company Mark McClellan and Paula McClellan Pegasus Resources, LLC ORRI SMP Sidecar Titan Mineral Holdings, LP ORRI MSH Family Real Estate Partnership II, LLC	Merrion Oil & Gas Corporation	ORRI
Hal Brunson ORRI Cope Properties, LLC ORRI DASCO Energy Corporation ORRI Fonay Oil & Gas, LLC ORRI Powder Horn Investments, LLC ORRI RR Resources Ltd. Co. ORRI Underwood, LLC ORRI W&C Oil Properties, LLC ORRI Watson Oil and Gas, LLC ORRI Trust ut//a dated July 8, 1994 Delmar Hudson, Trustee of tindy's Living Trust ut//a dated July 8, 1994 Delmar Hudson Lewis, Truste of the Delmar Hudson Lewis Living Trust ut//a dated September 9, 2002 Moore & Shelton Company, Ltd. ORRI Zorro Partners, Ltd. ORRI Javelina Partners ORRI Ard Oil, Ltd. ORRI Frost Bank, Trustee of the Josephine T. Hudson Testamentary Trust t///o J. Terrell Compound Properties ORRI Pat Guthrie, Trustee of the Guthrie Family Trust dated July 12, 1993 B&G Royalties ORRI Rolla R. Hinkle, III ORRI Barbe Development, LLC ORRI The Toles Company ORRI Mark McClellan and Paula McClellan ORRI Pegasus Resources, LLC ORRI SMP Sidecar Titan Mineral Holdings, LP ORRI MSH Family Real Estate Partnership II, LLC ORRI	Lynx Petroleum Consultants, Inc.	ORRI
Cope Properties, LLC ORRI DASCO Energy Corporation ORRI Fonay Oil & Gas, LLC ORRI Powder Horn Investments, LLC ORRI RR Resources Ltd. Co. ORRI Underwood, LLC ORRI W&C Oil Properties, LLC ORRI Watson Oil and Gas, LLC ORRI Trust u/t/a dated July 8, 1994 Delmar Hudson Lewis, Trustee of the Delmar Hudson Lewis Living Trust u/t/a dated September 9, 2002 Moore & Shelton Company, Ltd. ORRI Zorro Partners, Ltd. ORRI Ard Oil, Ltd. ORRI Frost Bank, Trustee of the Josephine T. Hudson ORRI Frost Bank, Trustee of the Guthrie Family Trust ORRI Compound Properties ORRI Pat Guthrie, Trustee of the Guthrie Family Trust ORRI Rolla R. Hinkle, III ORRI Barbe Development, LLC ORRI Mark McClellan and Paula McClellan ORRI West Bend Energy Partners, LLC ORRI SMP Sidecar Titan Mineral Holdings, LP ORRI MSH Family Real Estate Partnership II, LLC ORRI	Alexander Oil and Gas, LLC	ORRI
DASCO Energy Corporation Fonay Oil & Gas, LLC ORRI Powder Horn Investments, LLC ORRI RR Resources Ltd. Co. ORRI Underwood, LLC W&C Oil Properties, LLC ORRI Watson Oil and Gas, LLC ORRI Tract ufta dated July 8, 1994 Delmar Hudson Lewis, Trustee of the Delmar Hudson Lewis Living Trust ufta dated September 9, 2002 Moore & Shelton Company, Ltd. ORRI Ard Oil, Ltd. ORRI Frost Bank, Trustee of the Josephine T. Hudson Testamentary Trust f/b/o J. Terrell Compound Properties ORRI Pat Guthrie, Trustee of the Guthrie Family Trust dated July 12, 1993 B&G Royalties Penasco Petroleum, LLC ORRI Rolla R. Hinkle, III ORRI The Toles Company Mark McClellan and Paula McClellan Pegasus Resources, LLC ORRI SMP Sidecar Titan Mineral Holdings, LP ORRI MSH Family Real Estate Partnership II, LLC ORRI MSH Family Real Estate Partnership II, LLC	Hal Brunson	ORRI
Fonay Oil & Gas, LLC Powder Horn Investments, LLC RR Resources Ltd. Co. ORRI Teaco Energy ORRI Underwood, LLC W&C Oil Properties, LLC ORRI Watson Oil and Gas, LLC Francis Hill Hudson, Trustee of Lindy's Living Trust u/t/a dated July 8, 1994 Delmar Hudson Lewis, Trustee of the Delmar Hudson Lewis Living Trust u/t/a dated September 9, 2002 Moore & Shelton Company, Ltd. ORRI Zorro Partners, Ltd. Javelina Partners Ard Oil, Ltd. Frost Bank, Trustee of the Josephine T. Hudson Testamentary Trust f/b/o J. Terrell Compound Properties ORRI Pat Guthrie, Trustee of the Guthrie Family Trust dated July 12, 1993 B&G Royalties ORRI Rolla R. Hinkle, III ORRI Barbe Development, LLC ORRI The Toles Company Mark McClellan and Paula McClellan Pegasus Resources, LLC ORRI SMP Sidecar Titan Mineral Holdings, LP ORRI MSH Family Real Estate Partnership II, LLC ORRI MSH Family Real Estate Partnership II, LLC	Cope Properties, LLC	ORRI
Powder Horn Investments, LLC RR Resources Ltd. Co. ORRI Teaco Energy Underwood, LLC W&C Oil Properties, LLC Watson Oil and Gas, LLC Francis Hill Hudson, Trustee of Lindy's Living Trust u/t/a dated July 8, 1994 Delmar Hudson Lewis, Trustee of the Delmar Hudson Lewis Living Trust u/t/a dated September 9, 2002 Moore & Shelton Company, Ltd. Zorro Partners, Ltd. Javelina Partners Ard Oil, Ltd. Frost Bank, Trustee of the Josephine T. Hudson Testamentary Trust f/b/o J. Terrell Compound Properties Pat Guthrie, Trustee of the Guthrie Family Trust dated July 12, 1993 B&G Royalties ORRI Rolla R. Hinkle, III ORRI Barbe Development, LLC ORRI The Toles Company Mark McClellan and Paula McClellan Pegasus Resources, LLC ORRI SMP Sidecar Titan Mineral Holdings, LP ORRI MSH Family Real Estate Partnership II, LLC ORRI MSH Family Real Estate Partnership II, LLC ORRI	DASCO Energy Corporation	ORRI
RR Resources Ltd. Co. ORRI Teaco Energy ORRI Underwood, LLC ORRI W&C Oil Properties, LLC ORRI Watson Oil and Gas, LLC ORRI Francis Hill Hudson, Trustee of Lindy's Living Trust u/t/a dated July 8, 1994 Delmar Hudson Lewis, Trustee of the Delmar Hudson Lewis Living Trust u/t/a dated September 9, 2002 Moore & Shelton Company, Ltd. ORRI Zorro Partners, Ltd. ORRI Javelina Partners ORRI Ard Oil, Ltd. ORRI Frost Bank, Trustee of the Josephine T. Hudson Testamentary Trust f/b/o J. Terrell Compound Properties ORRI Pat Guthrie, Trustee of the Guthrie Family Trust dated July 12, 1993 B&G Royalties ORRI Penasco Petroleum, LLC ORRI Rolla R. Hinkle, III ORRI Barbe Development, LLC ORRI The Toles Company ORRI Mark McClellan and Paula McClellan ORRI Pegasus Resources, LLC ORRI SMP Sidecar Titan Mineral Holdings, LP ORRI MSH Family Real Estate Partnership II, LLC	Fonay Oil & Gas, LLC	ORRI
Teaco Energy ORRI Underwood, LLC ORRI W&C Oil Properties, LLC ORRI Watson Oil and Gas, LLC ORRI Francis Hill Hudson, Trustee of Lindy's Living Trust u/t/a dated July 8, 1994 Delmar Hudson Lewis, Trustee of the Delmar Hudson Lewis Living Trust u/t/a dated September 9, 2002 Moore & Shelton Company, Ltd. ORRI Zorro Partners, Ltd. ORRI Javelina Partners ORRI Ard Oil, Ltd. ORRI Frost Bank, Trustee of the Josephine T. Hudson Testamentary Trust f/b/o J. Terrell Compound Properties ORRI Pat Guthrie, Trustee of the Guthrie Family Trust dated July 12, 1993 B&G Royalties ORRI Penasco Petroleum, LLC ORRI Rolla R. Hinkle, III ORRI Barbe Development, LLC ORRI The Toles Company ORRI Mark McClellan and Paula McClellan ORRI SMP Sidecar Titan Mineral Holdings, LP ORRI MSH Family Real Estate Partnership II, LLC ORRI	Powder Horn Investments, LLC	ORRI
Underwood, LLC W&C Oil Properties, LLC Watson Oil and Gas, LLC Francis Hill Hudson, Trustee of Lindy's Living Trust u/t/a dated July 8, 1994 Delmar Hudson Lewis, Trustee of the Delmar Hudson Lewis Living Trust u/t/a dated September 9, 2002 Moore & Shelton Company, Ltd. Zorro Partners, Ltd. Javelina Partners Ard Oil, Ltd. Frost Bank, Trustee of the Josephine T. Hudson Testamentary Trust f/b/o J. Terrell Compound Properties Pat Guthrie, Trustee of the Guthrie Family Trust dated July 12, 1993 B&G Royalties Penasco Petroleum, LLC Rolla R. Hinkle, III Barbe Development, LLC Chad Barbe Chad Barbe ORRI The Toles Company Mark McClellan and Paula McClellan Pegasus Resources, LLC ORRI SMP Sidecar Titan Mineral Holdings, LP ORRI MSH Family Real Estate Partnership II, LLC ORRI MSH Family Real Estate Partnership II, LLC	RR Resources Ltd. Co.	ORRI
Underwood, LLC W&C Oil Properties, LLC Watson Oil and Gas, LLC ORRI Francis Hill Hudson, Trustee of Lindy's Living Trust u/t/a dated July 8, 1994 Delmar Hudson Lewis, Trustee of the Delmar Hudson Lewis Living Trust u/t/a dated September 9, 2002 Moore & Shelton Company, Ltd. Zorro Partners, Ltd. Javelina Partners ORRI Ard Oil, Ltd. Frost Bank, Trustee of the Josephine T. Hudson Testamentary Trust f/b/o J. Terrell Compound Properties ORRI Pat Guthrie, Trustee of the Guthrie Family Trust dated July 12, 1993 B&G Royalties Penasco Petroleum, LLC Rolla R. Hinkle, III ORRI Barbe Development, LLC ORRI The Toles Company Mark McClellan and Paula McClellan Pegasus Resources, LLC ORRI SMP Sidecar Titan Mineral Holdings, LP ORRI MSH Family Real Estate Partnership II, LLC ORRI MSH Family Real Estate Partnership II, LLC	Teaco Energy	ORRI
Watson Oil and Gas, LLC Francis Hill Hudson, Trustee of Lindy's Living Trust u/t/a dated July 8, 1994 Delmar Hudson Lewis, Trustee of the Delmar Hudson Lewis Living Trust u/t/a dated September 9, 2002 Moore & Shelton Company, Ltd. Zorro Partners, Ltd. Javelina Partners Ard Oil, Ltd. Frost Bank, Trustee of the Josephine T. Hudson Testamentary Trust f/b/o J. Terrell Compound Properties Pat Guthrie, Trustee of the Guthrie Family Trust dated July 12, 1993 B&G Royalties Penasco Petroleum, LLC Rolla R. Hinkle, III Barbe Development, LLC Chad Barbe Chad Barbe The Toles Company Mark McClellan and Paula McClellan Pegasus Resources, LLC ORRI SMP Sidecar Titan Mineral Holdings, LP ORRI MSH Family Real Estate Partnership II, LLC ORRI MSH Family Real Estate Partnership II, LLC		ORRI
Francis Hill Hudson, Trustee of Lindy's Living Trust u/t/a dated July 8, 1994 Delmar Hudson Lewis, Trustee of the Delmar Hudson Lewis Living Trust u/t/a dated September 9, 2002 Moore & Shelton Company, Ltd. Zorro Partners, Ltd. Javelina Partners ORRI Ard Oil, Ltd. Frost Bank, Trustee of the Josephine T. Hudson Testamentary Trust f/b/o J. Terrell Compound Properties ORRI Pat Guthrie, Trustee of the Guthrie Family Trust dated July 12, 1993 B&G Royalties ORRI Penasco Petroleum, LLC ORRI Rolla R. Hinkle, III ORRI Barbe Development, LLC ORRI Chad Barbe ORRI The Toles Company ORRI Mark McClellan and Paula McClellan Pegasus Resources, LLC ORRI SMP Sidecar Titan Mineral Holdings, LP ORRI MSH Family Real Estate Partnership II, LLC ORRI	W&C Oil Properties, LLC	ORRI
Trust u/t/a dated July 8, 1994 Delmar Hudson Lewis, Trustee of the Delmar Hudson Lewis Living Trust u/t/a dated September 9, 2002 Moore & Shelton Company, Ltd. ORRI Zorro Partners, Ltd. ORRI Javelina Partners ORRI Ard Oil, Ltd. ORRI Frost Bank, Trustee of the Josephine T. Hudson Testamentary Trust f/b/o J. Terrell Compound Properties ORRI Pat Guthrie, Trustee of the Guthrie Family Trust dated July 12, 1993 B&G Royalties ORRI Penasco Petroleum, LLC ORRI Rolla R. Hinkle, III ORRI Barbe Development, LLC ORRI Chad Barbe ORRI The Toles Company ORRI Mark McClellan and Paula McClellan ORRI Pegasus Resources, LLC ORRI SMP Sidecar Titan Mineral Holdings, LP ORRI MSH Family Real Estate Partnership II, LLC	Watson Oil and Gas, LLC	ORRI
Delmar Hudson Lewis, Trustee of the Delmar Hudson Lewis Living Trust u/t/a dated September 9, 2002 Moore & Shelton Company, Ltd. ORRI Zorro Partners, Ltd. ORRI Javelina Partners ORRI Ard Oil, Ltd. ORRI Frost Bank, Trustee of the Josephine T. Hudson Testamentary Trust f/b/o J. Terrell Compound Properties ORRI Pat Guthrie, Trustee of the Guthrie Family Trust dated July 12, 1993 B&G Royalties ORRI Penasco Petroleum, LLC ORRI Rolla R. Hinkle, III ORRI Barbe Development, LLC ORRI The Toles Company ORRI Mark McClellan and Paula McClellan ORRI Pegasus Resources, LLC ORRI SMP Sidecar Titan Mineral Holdings, LP ORRI SMP Titan Mineral Holdings, LP ORRI MSH Family Real Estate Partnership II, LLC	Francis Hill Hudson, Trustee of Lindy's Living	ORRI
Hudson Lewis Living Trust u/t/a dated September 9, 2002 Moore & Shelton Company, Ltd. ORRI Zorro Partners, Ltd. ORRI Javelina Partners ORRI Ard Oil, Ltd. ORRI Frost Bank, Trustee of the Josephine T. Hudson Testamentary Trust f/b/o J. Terrell Compound Properties ORRI Pat Guthrie, Trustee of the Guthrie Family Trust dated July 12, 1993 B&G Royalties ORRI Penasco Petroleum, LLC ORRI Rolla R. Hinkle, III ORRI Barbe Development, LLC ORRI Chad Barbe ORRI The Toles Company ORRI Mark McClellan and Paula McClellan ORRI Pegasus Resources, LLC ORRI SMP Sidecar Titan Mineral Holdings, LP ORRI SMP Titan Mineral Holdings, LP ORRI MSH Family Real Estate Partnership II, LLC	Trust u/t/a dated July 8, 1994	
9, 2002 Moore & Shelton Company, Ltd. ORRI Zorro Partners, Ltd. ORRI Javelina Partners ORRI Ard Oil, Ltd. ORRI Frost Bank, Trustee of the Josephine T. Hudson Testamentary Trust f/b/o J. Terrell Compound Properties ORRI Pat Guthrie, Trustee of the Guthrie Family Trust dated July 12, 1993 B&G Royalties ORRI Penasco Petroleum, LLC ORRI Rolla R. Hinkle, III ORRI Barbe Development, LLC ORRI Chad Barbe ORRI The Toles Company ORRI Mark McClellan and Paula McClellan ORRI Pegasus Resources, LLC ORRI West Bend Energy Partners, LLC ORRI SMP Sidecar Titan Mineral Holdings, LP ORRI SMP Titan Mineral Holdings, LP ORRI	Delmar Hudson Lewis, Trustee of the Delmar	ORRI
Moore & Shelton Company, Ltd. Zorro Partners, Ltd. Javelina Partners ORRI Ard Oil, Ltd. Frost Bank, Trustee of the Josephine T. Hudson Testamentary Trust f/b/o J. Terrell Compound Properties ORRI Pat Guthrie, Trustee of the Guthrie Family Trust dated July 12, 1993 B&G Royalties ORRI Penasco Petroleum, LLC ORRI Rolla R. Hinkle, III ORRI Barbe Development, LLC Chad Barbe ORRI The Toles Company Mark McClellan and Paula McClellan Pegasus Resources, LLC ORRI West Bend Energy Partners, LLC SMP Sidecar Titan Mineral Holdings, LP ORRI MSH Family Real Estate Partnership II, LLC ORRI	Hudson Lewis Living Trust u/t/a dated September	
Zorro Partners, Ltd. Javelina Partners ORRI Ard Oil, Ltd. Frost Bank, Trustee of the Josephine T. Hudson Testamentary Trust f/b/o J. Terrell Compound Properties Pat Guthrie, Trustee of the Guthrie Family Trust dated July 12, 1993 B&G Royalties ORRI Penasco Petroleum, LLC Rolla R. Hinkle, III Barbe Development, LLC Chad Barbe ORRI The Toles Company Mark McClellan and Paula McClellan Pegasus Resources, LLC West Bend Energy Partners, LLC SMP Sidecar Titan Mineral Holdings, LP SMP Titan Mineral Holdings, LP ORRI MSH Family Real Estate Partnership II, LLC ORRI	9, 2002	
Javelina Partners Ard Oil, Ltd. ORRI Frost Bank, Trustee of the Josephine T. Hudson Testamentary Trust f/b/o J. Terrell Compound Properties ORRI Pat Guthrie, Trustee of the Guthrie Family Trust dated July 12, 1993 B&G Royalties ORRI Penasco Petroleum, LLC ORRI Rolla R. Hinkle, III ORRI Barbe Development, LLC ORRI Chad Barbe ORRI The Toles Company ORRI Mark McClellan and Paula McClellan Pegasus Resources, LLC ORRI West Bend Energy Partners, LLC ORRI SMP Sidecar Titan Mineral Holdings, LP ORRI MSH Family Real Estate Partnership II, LLC ORRI		
Ard Oil, Ltd. Frost Bank, Trustee of the Josephine T. Hudson Testamentary Trust f/b/o J. Terrell Compound Properties Pat Guthrie, Trustee of the Guthrie Family Trust dated July 12, 1993 B&G Royalties Penasco Petroleum, LLC Rolla R. Hinkle, III Barbe Development, LLC Chad Barbe Chad Barbe ORRI The Toles Company Mark McClellan and Paula McClellan Pegasus Resources, LLC West Bend Energy Partners, LLC SMP Sidecar Titan Mineral Holdings, LP SMP Titan Mineral Holdings, LP ORRI MSH Family Real Estate Partnership II, LLC ORRI		
Frost Bank, Trustee of the Josephine T. Hudson Testamentary Trust f/b/o J. Terrell Compound Properties ORRI Pat Guthrie, Trustee of the Guthrie Family Trust dated July 12, 1993 B&G Royalties ORRI Penasco Petroleum, LLC ORRI Rolla R. Hinkle, III ORRI Barbe Development, LLC ORRI Chad Barbe ORRI The Toles Company ORRI Mark McClellan and Paula McClellan Pegasus Resources, LLC ORRI West Bend Energy Partners, LLC ORRI SMP Sidecar Titan Mineral Holdings, LP ORRI MSH Family Real Estate Partnership II, LLC ORRI	Javelina Partners	
Testamentary Trust f/b/o J. Terrell Compound Properties ORRI Pat Guthrie, Trustee of the Guthrie Family Trust dated July 12, 1993 B&G Royalties ORRI Penasco Petroleum, LLC ORRI Rolla R. Hinkle, III ORRI Barbe Development, LLC ORRI Chad Barbe ORRI The Toles Company ORRI Mark McClellan and Paula McClellan Pegasus Resources, LLC ORRI West Bend Energy Partners, LLC ORRI SMP Sidecar Titan Mineral Holdings, LP ORRI SMP Titan Mineral Holdings, LP ORRI MSH Family Real Estate Partnership II, LLC ORRI		
Compound Properties Pat Guthrie, Trustee of the Guthrie Family Trust dated July 12, 1993 B&G Royalties ORRI Penasco Petroleum, LLC Rolla R. Hinkle, III ORRI Barbe Development, LLC ORRI Chad Barbe ORRI The Toles Company ORRI Mark McClellan and Paula McClellan Pegasus Resources, LLC ORRI West Bend Energy Partners, LLC ORRI SMP Sidecar Titan Mineral Holdings, LP ORRI MSH Family Real Estate Partnership II, LLC ORRI	I	ORRI
Pat Guthrie, Trustee of the Guthrie Family Trust dated July 12, 1993 B&G Royalties ORRI Penasco Petroleum, LLC ORRI Rolla R. Hinkle, III ORRI Barbe Development, LLC ORRI Chad Barbe ORRI The Toles Company ORRI Mark McClellan and Paula McClellan Pegasus Resources, LLC ORRI West Bend Energy Partners, LLC ORRI SMP Sidecar Titan Mineral Holdings, LP ORRI MSH Family Real Estate Partnership II, LLC ORRI		
B&G Royalties ORRI Penasco Petroleum, LLC ORRI Rolla R. Hinkle, III ORRI Barbe Development, LLC ORRI Chad Barbe ORRI The Toles Company ORRI Mark McClellan and Paula McClellan ORRI Pegasus Resources, LLC ORRI West Bend Energy Partners, LLC ORRI SMP Sidecar Titan Mineral Holdings, LP ORRI MSH Family Real Estate Partnership II, LLC ORRI		
B&G Royalties ORRI Penasco Petroleum, LLC ORRI Rolla R. Hinkle, III ORRI Barbe Development, LLC ORRI Chad Barbe ORRI The Toles Company ORRI Mark McClellan and Paula McClellan ORRI Pegasus Resources, LLC ORRI West Bend Energy Partners, LLC ORRI SMP Sidecar Titan Mineral Holdings, LP ORRI SMP Titan Mineral Holdings, LP ORRI MSH Family Real Estate Partnership II, LLC ORRI	I	ORRI
Penasco Petroleum, LLC ORRI Rolla R. Hinkle, III ORRI Barbe Development, LLC ORRI Chad Barbe ORRI The Toles Company ORRI Mark McClellan and Paula McClellan ORRI Pegasus Resources, LLC ORRI West Bend Energy Partners, LLC ORRI SMP Sidecar Titan Mineral Holdings, LP ORRI SMP Titan Mineral Holdings, LP ORRI MSH Family Real Estate Partnership II, LLC ORRI		ORRI
Rolla R. Hinkle, III ORRI Barbe Development, LLC ORRI Chad Barbe ORRI The Toles Company ORRI Mark McClellan and Paula McClellan ORRI Pegasus Resources, LLC ORRI West Bend Energy Partners, LLC ORRI SMP Sidecar Titan Mineral Holdings, LP ORRI SMP Titan Mineral Holdings, LP ORRI MSH Family Real Estate Partnership II, LLC ORRI		
Barbe Development, LLC ORRI Chad Barbe ORRI The Toles Company ORRI Mark McClellan and Paula McClellan ORRI Pegasus Resources, LLC ORRI West Bend Energy Partners, LLC ORRI SMP Sidecar Titan Mineral Holdings, LP ORRI SMP Titan Mineral Holdings, LP ORRI MSH Family Real Estate Partnership II, LLC ORRI		
Chad Barbe ORRI The Toles Company ORRI Mark McClellan and Paula McClellan ORRI Pegasus Resources, LLC ORRI West Bend Energy Partners, LLC ORRI SMP Sidecar Titan Mineral Holdings, LP ORRI SMP Titan Mineral Holdings, LP ORRI MSH Family Real Estate Partnership II, LLC ORRI		
The Toles Company Mark McClellan and Paula McClellan Pegasus Resources, LLC West Bend Energy Partners, LLC SMP Sidecar Titan Mineral Holdings, LP SMP Titan Mineral Holdings, LP MSH Family Real Estate Partnership II, LLC ORRI ORRI ORRI		
Mark McClellan and Paula McClellan Pegasus Resources, LLC ORRI West Bend Energy Partners, LLC SMP Sidecar Titan Mineral Holdings, LP SMP Titan Mineral Holdings, LP MSH Family Real Estate Partnership II, LLC ORRI ORRI		
Pegasus Resources, LLC ORRI West Bend Energy Partners, LLC ORRI SMP Sidecar Titan Mineral Holdings, LP ORRI SMP Titan Mineral Holdings, LP ORRI MSH Family Real Estate Partnership II, LLC ORRI		
West Bend Energy Partners, LLC ORRI SMP Sidecar Titan Mineral Holdings, LP ORRI SMP Titan Mineral Holdings, LP ORRI MSH Family Real Estate Partnership II, LLC ORRI		
SMP Sidecar Titan Mineral Holdings, LP SMP Titan Mineral Holdings, LP ORRI MSH Family Real Estate Partnership II, LLC ORRI		
SMP Titan Mineral Holdings, LP ORRI MSH Family Real Estate Partnership II, LLC ORRI		
MSH Family Real Estate Partnership II, LLC ORRI		
	SMP Titan Flex, LP	ORRI

NOTE: All parties listed under "Compulsory Pool Interest Owner" are being pooled.

BEFORE THE OIL CONSERVATION DIVISION
Santa Fe, New Mexico
Exhibit No. C-3
Submitted by: MRC Permian Company
Hearing Date: September 7, 2023
Case No. 23750

XTO Delaware Basin, LLC	ORRI
CTV-SRB II BPEOR NM, LLC	ORRI
CTV-SRB I BPEOR NM, LLC	ORRI
CTV-CTAM BPEOR NM, LLC	ORRI
CTV-LMB II BPEOR NM, LLC	ORRI
CTV-LMB I BPEOR NM, LLC	ORRI
Francis Hill Hudson, Trustee of Lindy's Living	Record Title
Trust u/t/a dated July 8, 1994	
Delmar Hudson Lewis, Trustee of the Delmar	Record Title
Hudson Lewis Living Trust u/t/a dated September	
9, 2002	
Moore & Shelton Company, Ltd.	Record Title
Zorro Partners, Ltd.	Record Title
Javelina Partners	Record Title
Ard Oil, Ltd.	Record Title
Frost Bank, Trustee of the Josephine T. Hudson	Record Title
Testamentary Trust f/b/o J. Terrell	
Trigg Oil & Gas Limited Partnership	Record Title

Exhibit C-4

Matador Production Company

One Lincoln Centre • 5400 LBJ Freeway • Suite 1500 • Dallas, Texas 75240 Cell 806.282.6846 • Office 972.619.4336 • Fax 972-371-5201 hawks.holder@matadorresources.com

Hawks Holder Landman

July 25, 2023

VIA CERTIFIED RETURN RECEIPT MAIL

Colgate Production, LLC 300 N. Marienfeld St., Suite 1000 Midland, TX 79701

Re:

Alyson 3332 Fed Com #121H, #122H, #123H, #124H, #201H, #202H, #203H & #204H (the "Wells") Participation Proposal

Sections 33 & 32, Township 20 South, Range 30 East

Eddy County, New Mexico

Dear Sir/Madam:

MRC Permian Company ("MRC") proposes the drilling of Matador Production Company's Alyson 3332 Fed Com #121H, Alyson 3332 Fed Com #122H, Alyson 3332 Fed Com #123H, Alyson 3332 Fed Com #124H, Alyson 3332 Fed Com #201H, Alyson 3332 Fed Com #202H, Alyson 3332 Fed Com #203H & Alyson 3332 Fed Com #204H wells, located in Sections 33 & 32, Township 20 South, Range 30 East, Eddy County, New Mexico.

In connection with the above, please note the following:

- The estimated cost of drilling, testing, completing, and equipping of each Well is itemized on the eight (8) enclosed Authority for Expenditures ("AFE") dated May 31, 2023.
- Alyson 3332 Fed Com #121H: to be drilled from a legal location with a proposed surface hole location located in the NE/4NE/4 of Section 33-20S-30E, a proposed first take point located at 660' FNL and 100' FEL of Section 33-20S-30E, and a proposed last take point located at 660' FNL and 2,638' FEL of Section 32-20S-30E. The Well will have a targeted interval within the Bone Spring formation and will be drilled horizontally in the Bone Spring (~8,740' TVD) to a Measured Depth of approximately 16,164'.
- Alyson 3332 Fed Com #122H: to be drilled from a legal location with a proposed surface hole location located in the NE/4NE/4 of Section 33-20S-30E, a proposed first take point located at 1,980' FNL and 100' FEL of Section 33-20S-30E, and a proposed last take point located at 1,980' FNL and 2,638' FEL of Section 32-20S-30E. The Well will have a targeted interval within the Bone Spring formation and will be drilled horizontally in the Bone Spring (~8,740' TVD) to a Measured Depth of approximately 16,164'.
- Alyson 3332 Fed Com #123H: to be drilled from a legal location with a proposed surface hole location located in the NE/4NE/4 of Section 33-20S-30E, a proposed first take point located at 1,980' FSL and 100' FEL of Section 33-20S-30E, and a proposed last take point located at 1,980' FNL and 2,638' FEL of Section 32-20S-30E. The Well will have a targeted interval within the Bone Spring formation and will be drilled horizontally in the Bone Spring (~8,740' TVD) to a Measured Depth of approximately 16,164'.

BEFORE THE OIL CONSERVATION DIVISION
Santa Fe, New Mexico
Exhibit No. C-4
Submitted by: MRC Permian Company
Hearing Date: September 7, 2023
Case No. 23750

- Alyson 3332 Fed Com #124H: to be drilled from a legal location with a proposed surface hole location located in the NE/4NE/4 of Section 33-20S-30E, a proposed first take point located at 660' FSL and 100' FEL of Section 33-20S-30E, and a proposed last take point located at 660' FSL and 2,638' FEL of Section 32-20S-30E. The Well will have a targeted interval within the Bone Spring formation and will be drilled horizontally in the Bone Spring (~8,740' TVD) to a Measured Depth of approximately 16,164'.
- Alyson 3332 Fed Com #201H: to be drilled from a legal location with a proposed surface hole location located in the NE/4NE/4 of Section 33-20S-30E, a proposed first take point located at 660' FNL and 100' FEL of Section 33-20S-30E, and a proposed last take point located at 660' FNL and 2,638' FEL of Section 32-20S-30E. The Well will have a targeted interval within the Wolfcamp formation and will be drilled horizontally in the Wolfcamp (~10,070' TVD) to a Measured Depth of approximately 17,512'.
- Alyson 3332 Fed Com #202H: to be drilled from a legal location with a proposed surface hole location located in the NE/4NE/4 of Section 33-20S-30E, a proposed first take point located at 1,980' FNL and 100' FEL of Section 33-20S-30E, and a proposed last take point located at 1,980' FNL and 2,638' FEL of Section 32-20S-30E. The Well will have a targeted interval within the Wolfcamp formation and will be drilled horizontally in the Wolfcamp (~10,070' TVD) to a Measured Depth of approximately 17,512'.
- Alyson 3332 Fed Com #203H: to be drilled from a legal location with a proposed surface hole location located in the NE/4NE/4 of Section 33-20S-30E, a proposed first take point located at 1,980' FSL and 100' FEL of Section 33-20S-30E, and a proposed last take point located at 1,980' FNL and 2,638' FEL of Section 32-20S-30E. The Well will have a targeted interval within the Wolfcamp formation and will be drilled horizontally in the Wolfcamp (~10,070' TVD) to a Measured Depth of approximately 17,512'.
- Alyson 3332 Fed Com #204H: to be drilled from a legal location with a proposed surface hole location located in the NE/4NE/4 of Section 33-20S-30E, a proposed first take point located at 660' FSL and 100' FEL of Section 33-20S-30E, and a proposed last take point located at 660' FSL and 2,638' FEL of Section 32-20S-30E. The Well will have a targeted interval within the Wolfcamp formation and will be drilled horizontally in the Wolfcamp (~10,070' TVD) to a Measured Depth of approximately 17,512'.

MRC reserves the right to modify the locations and drilling plans described above in order to address topography, cultural or environmental concerns, among other reasons. MRC will advise you of any such modifications.

MRC requests that you indicate your election to participate in the drilling and completion of the Wells in the space provided below, sign and return one (1) copy of this letter to the undersigned.

MRC is proposing to drill the Wells under the terms of the modified 1989 AAPL form of Operating Agreement, which will be provided at a later date, and has the following general provisions:

- 100/300/300 Non-consenting penalty
- \$8,000/\$800 Drilling and Producing rate
- Matador Production Company named as Operator

If your election is to participate in the drilling and completion of the Wells, please sign and return a copy of the enclosed AFEs within thirty (30) days of receipt of this notice. Please be aware that the enclosed AFEs are only an estimate of costs to be incurred and by electing to participate in the Wells, each working interest owner shall be responsible for its proportionate share of all costs incurred.

Thank you for your consideration of this proposal. Please contact me if you have any questions.

Sincerely,

MRC PERMIAN COMPANY

Hawks Holder

Colgate Production, LLC hereby elects to:
Participate for its proportionate share of the costs detailed in the enclosed AFE associated with Matador Production Company's Alyson 3332 Fed Com #121H well. Not to participate in the Alyson 3332 Fed Com #121H
Participate for its proportionate share of the costs detailed in the enclosed AFE associated with Matador Production Company's Alyson 3332 Fed Com #122H well. Not to participate in the Alyson 3332 Fed Com #122H
Participate for its proportionate share of the costs detailed in the enclosed AFE associated with Matador Production Company's Alyson 3332 Fed Com #123H well. Not to participate in the Alyson 3332 Fed Com #123H
Participate for its proportionate share of the costs detailed in the enclosed AFE associated with Matador Production Company's Alyson 3332 Fed Com #124H well. Not to participate in the Alyson 3332 Fed Com #124H
Participate for its proportionate share of the costs detailed in the enclosed AFE associated with Matador Production Company's Alyson 3332 Fed Com #201H well. Not to participate in the Alyson 3332 Fed Com #201H
Participate for its proportionate share of the costs detailed in the enclosed AFE associated with Matador Production Company's Alyson 3332 Fed Com #202H well. Not to participate in the Alyson 3332 Fed Com #202H
Participate for its proportionate share of the costs detailed in the enclosed AFE associated with Matador Production Company's Alyson 3332 Fed Com #203H well. Not to participate in the Alyson 3332 Fed Com #203H
Participate for its proportionate share of the costs detailed in the enclosed AFE associated with Matador Production Company's Alyson 3332 Fed Com #204H well. Not to participate in the Alyson 3332 Fed Com #204H
Colgate Production, LLC
By:
Title:
Date:
Contact Number:

MATADOR PRODUCTION COMPANY

	ary via tel	Phone (97)	2) 371-5200 • Fax (972) 371 AND AUTHORIZATION FO	-5201		
DATE:	May 31, 2023	ESTIMATE OF COSTS	AND AUTHURIZATION FO	AFE NO.:		
WELL NAME:	Alyson 3332 Fed Con	n 201H		AFE NO.: FIELD:	0	:
LOCATION:	Sections 33 & 32, T20			MD/TVD:	-	17,512'/10,070'
COUNTY/STATE:	Eddy County, New Me			LATERAL LENGTH:	1 -	7,232'
MRC WI:	v.					
GEOLOGIC TARGET:	Wolfcamp A	ude a hadea (1947)	A wall			
REMARKS:	unii, complète and éc	quip a horizontal Wolfcar	np A well			
		DRILLING	COMPLETION	PRODUCTION		TOTAL
INTANGIBLE Land / Legal / Regulatory	COSTS	COSTS \$ 25,000	COSTS	COSTS \$ 10,000	FACILITY COSTS \$ 10,000	COSTS \$ 45,000
Location, Surveys & Dama	igea ::	132,500	13,000	15,000	20,000	180,500
Drilling		865,559				866,559
Comenting & Float Equip Logging / Formation Evalu	ation	357,500	3,780	3,000		357,500 6,780
Flowback - Lebor				19,160		19,160
Flowback - Surface Rental				126,100		126,100
Flowback - Rental Living Q Mud Logging	erarrany	21,100				21,100
Mud Circulation System		89,000				89,000
Mud & Chemicals Mud / Wastewater Disposa	ı	281,450	53,900	21,500	1,000	356,850 151,000
Freight / Transportation		25,000	37,675		-	62,675
Rig Supervision / Engineer	ring	118,800	83,820	10,000	3,600	216,220
Orill Bits Orill Bit Purchase		102,000				102,000
Fuel & Power		164,340	356,691			521,031
Water Orig & Completion Overhea	ad	92,500	590,625	3,000	1,000	587,125 11,000
Plugging & Abandonment		100				•
Directional Drilling, Survey		264,036	454,000	0.000	·	264,036
Completion Unit, Swab, CT Perforating, Wireline, Slicks			154.000 125,861	9,000	-	163,000 125,861
High Pressure Pump Truck			92,400	6.000		98,400
Stimulation Stimulation Flowback & Di-	t n		1,925,785 17,050	112,500	-	1,925,765 129,550
Insurance	οħ	7,390	17,000	112,500		7,390
Labor		167,000	63,800	15,000	5,000	250,800
Rental - Surface Equipmen Rental - Downhole Equipm		103,820	273,389 94,600	10,000	5,000	392,209 253,600
Rental - Living Quarters		46,680	37,164		5,000	58,644
Contingency Operations Center		95.540 19.000	205,850	36,026	5,060	342,476
Operations Center	TOTAL INTANGIBLES		4,129,390	395,288	55,660	19,000 7,880,552
		2: 12	5 0		55,000	*,000,002
TANGIBLE C	costs	DRILLING COSTS	COMPLETION COSTS	PRODUCTION	FACILITY COSTS	TOTAL
Surface Casing		\$ 103,184	\$	\$	\$	\$ 103,184
Intermediate Casing		160,505				160,505
Drilling Liner Production Casing		276,152 815,675			$\overline{}$	276,152 815,675
Production Liner						-
Tubing Wellhead		151,000	\$	61,750 45,000		61,750 196,000
Packers, Liner Hangers		103,000	54,346	45,000	-	54,346
Tanks					120,000	120,000
Production Vessels Flow Lines				3	189,700 120,000	189,700
Rod string						-
Artificial Lift Equipment Compressor				270,000	20,833	270,000 20,833
Installation Costs		- 16		16.1	104,000	104,000
Surface Pumps				5,000	28,750	33,750
Non-controllable Surface Non-controllable Downhole	6			100	2,000	2,000
Downhole Pumpa						-
Measurement & Mater Insta Gas Conditioning / Dehydri				10,000	113,500	123,500
Interconnecting Facility Pig					137,500	137,500
Gathering / Bulk Lines				16:		7.60
Valves, Dumps, Controllers Tank / Facility Containmen					17,500	17,500
Flare Stack	· -				43,750	43,750
Electrical / Grounding				30,000	97,300 16,250	127,300 22,250
Communications / SCADA Instrumentation / Safety		-	$\overline{}$	6,000	63,300	22,250 63,300
0.	TOTAL TANGIBLES		54,346	427,750	1,074,383	3,062,994
	TOTAL COSTS	> 4,805,731	4,183,736	824,036	1,130,043	10,943,546
EPARED BY MATADOR F	PRODUCTION COMPAN	NY:	4/			
Drilling Enginee	er: FM	Team Lead - WTX/	NM J			
Completions Enginee		ream seas - vv (A)	WM WHITE			
Production Enginee			1555704			
TADOR REPOURCES	OMDANY ADDROVAL					
TADOR RESOURCES CO						
Executive VP, Reservoir/Asso	et				EVP - Operat	ions
Executive VP, Leg	al	SVP Geoscie	nce			
	CA	- 1. 3336G	NF			
Presider	nlBg					
	83					
N OPERATING PARTNER	R APPROVAL:					
Company Name			Working Interest (%):		Tax	ID:
			-		10	
Signed by	у		Date:			

AFE - Version 3

Exhibit C-5

Summary of Communications:

Yates Energy Corporation:

- 6/30/2023: Proposals and operating agreement mailed via Certified Mail.
- 7/17-8/22/2023: Discussed YEC participating in the wells proposed. Awaiting signed elections and operating agreement.

Colgate Operating, LLC:

- 7/27/2023: Proposals sent via Certified Mail and email.
- 7/27-8/22/2023: Discussed Colgate's participation in the unit or a potential deal. Awaiting progression on the deal or signed operating agreement.

STATE OF NEW MEXICO
ENERGY, MINERALS, AND NATURAL RESOURCES DEPARTMENT
OIL CONSERVATION DIVISION

APPLICATIONS OF MRC PERMIAN COMPANY FOR COMPULSORY POOLING, EDDY COUNTY, NEW MEXICO.

CASE NO. 23750, 23752 and 23753

APPLICATION OF MRC PERMIAN
COMPANY FOR APPROVAL OF AN
OVERLAPPING HORIZONTAL WELL SPACING
UNIT AND COMPULSORY POOLING,
EDDY COUNTY, NEW MEXICO.

CASE NO. 23751

Page 27 of 41

SELF-AFFIRMED STATEMENT OF ANDREW PARKER

- 1. My name is Andrew Parker. I work for MRC Energy Company, an affiliate of Matador Production Company ("Matador"), as a Senior Vice President of Geoscience.
- I have previously testified before the New Mexico Oil Conservation Division as an expert witness in petroleum geology. My credentials as a petroleum geologist have been accepted by the Division and made a matter of record.
- 3. I am familiar with the applications filed by Matador in these cases, and I have conducted a geologic study of the lands in the subject area.
- 4. Matador Exhibit D-1 is a locator map outlining the horizontal spacing units with a black box shaded in yellow, with the larger area identified in a red box.
- 5. In these cases, Matador intends to develop the Upper Wolfcamp of the Wolfcamp formation.
- 6. Matador Exhibit D-2 is a subsea structure map prepared off the top of the Wolfcamp formation. The contour interval is 50 feet. The structure map shows the Woflcamp formation gently dipping to the southeast. The structure appears consistent across the proposed

BEFORE THE OIL CONSERVATION DIVISION
Santa Fe, New Mexico
Exhibit No. D
Submitted by: MRC Permian Company
Hearing Date: September 7, 2023
Case Nos. 23750-23753

wellbore paths. I do not observe any faulting, pinchouts, or other geologic impediments to horizontal drilling.

- 7. Also included on Matador Exhibit D-2 is a line of cross section from A to A'.
- 8. Matador Exhibit D-3 is a structural cross-section prepared displaying open-hole logs run over the Wolfcamp formation from the three representative wells denoted from A to A'. For each well in the cross-section, the following logs are included: gamma ray, caliper, porosity, and resistivity, where available. The proposed target intervals for each of the respective proposed wells is labeled and marked with a yellow shaded area. The logs in the cross-section demonstrate that the targeted intervals, within the Wolfcamp formation, are consistent in thickness, across the entirety of the proposed spacing units.
- 9. In my opinion, the lay-down orientation is the preferred orientation for development in this area for Wolfcamp wells because the maximum horizontal stress is north-south in this area.
- 10. Based on my geologic study of the area, I have not identified any geologic impediments to drilling horizontal wells within the Wolfcamp formation in the area of the spacing units proposed in these cases.
- 11. In my opinion, each quarter-quarter section will be productive and contribute moreor-less equally to production from each horizontal spacing unit.
- 12. In my opinion, horizontal drilling will be the most efficient method to develop this acreage, to prevent the drilling of unnecessary wells, and to result in the greatest ultimate recovery.
- 13. Approving Matador's applications will be in the best interest of conservation, the prevention of waste, and protection of correlative rights.
- 14. Matador Exhibits D-1 through D-3 were either prepared by me or compiled under my direction and supervision.

15. I affirm under penalty of perjury under the laws of the State of New Mexico that the foregoing statements are true and correct. I understand that this self-affirmed statement will be used as written testimony in this case. This statement is made on the date next to my signature below.

Andrew Parker

Date

Page 29 of 41

BEFORE THE OIL CONSERVATION 54 A 41 Santa Fe, New Mexico Exhibit No. D-1 Submitted by: MRC Permian Company Hearing Date: September 7, 2023 Case Nos. 23750-23753

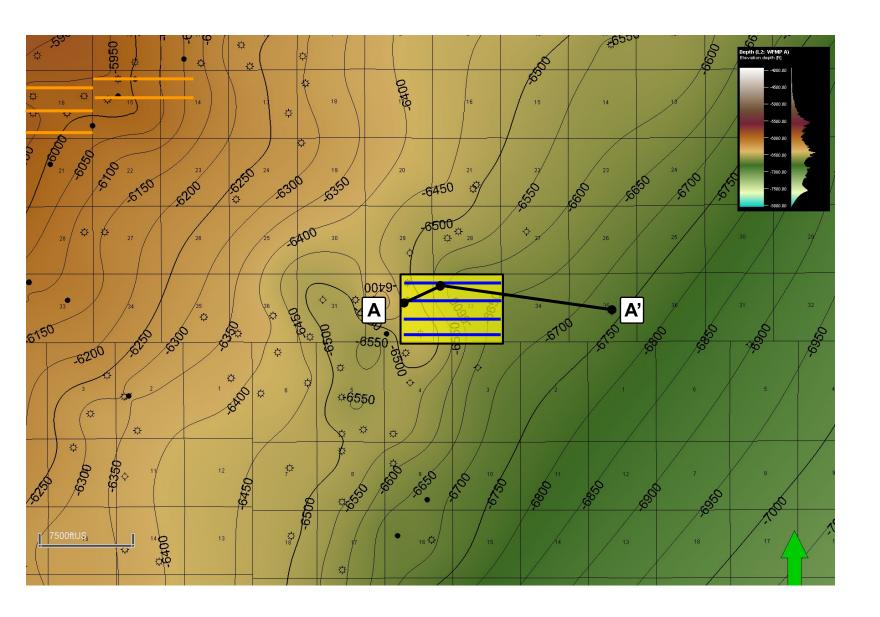
Locator Map

_										Lea								
ar Eddy	175 236	175.24E	175 256	175 266	175.27E	175 28E	175296	175-301	Abo	Reef	175.33€	175 34E	175 3 K	175 363	175 3 TE	17538E	175) 3963	BLK AB
216	185 230	163€	185.250	185 262	185,276	185 286	185 290	185 300	185 316	185 328	165 336	18514	185350	185 365	185 376	185 30E	185) 3963	Gaine
315	195 23E	1952≪	195258	195265	195.276	195 28E	195 296	195 101 Y O	ungest	Goat S	еер	19534E	195.3%E	1%44	195 37E	195 3 RE	195)	BUK A10
				Alyso	on Proj	ect Are	a	(Capitan	Aquife								BLX A12
10	205 236	203.24E	205 258	205 26E	2015 27 E	205 286	205 215	205 306	205 31E	205 325	205 330	205 3-€	205 35E	205 34E	20537E	205 SHE	205) 3963	SUX A28
E.	20155 232 215 221	20:55 23X 215 23E	215 246	215252	215 26E	215 27E	215 28E	YC 215 29E	unges	t Capita	n mm	215338	215-34E	215362	215 366	215-37E	215	A29
	225 226	225 2 W	25 245	225 251	nsed	225 27%	225 202	235-296	225 30E	223.316	225 12E	226.136	725 34E	125195	225 36E	225 37E	225 380	Andr
	118.211	28 28	235246	215 251	235-26E	235 276	235 28E	235.29€	235-305	238 3 tE	235 326	28 3E	235 348	215 35£	23-5341	235 37E	235 385 o	SUK A 40
E	245 22E	245 2DE	245 24E	245 258	245 24E	245 27E	245.28E	245 29E	245 30E	24531E	:245.32E	2-6 335	245 J4E	245.251	245 36 E	245 375	245 TH	BLK A52
	2% 21E	25X23E	255.246	255 256	255 26E	255 270	255 281	255 291	255 30%	255.316	255 326	255 33£	255 346	Z55-35E	255 36E	255 37E	255 3.0E	BLK ASS
1	205/228	265 238	265 24E	265 25E	265 26E	265 27E	265 265	100 New Mexi	000ftUS	101710	125	205 336	265 346	265-356	265 36E	265 37E	265 38E	BLK A55

BEFORE THE OIL CONSERVATION STATE OF 41

Santa Fe, New Mexico Exhibit No. D-2 Submitted by: MRC Permian Company Hearing Date: September 7, 2023 Case Nos. 23750-23753

WC-015 G-07 S203032G; WOLFCAMP, (97963) Structure Map (Top Wolfcamp Subsea) A – A' Reference Line




Map Legend

Alyson Wells

Wolfcamp Wells

Project Area



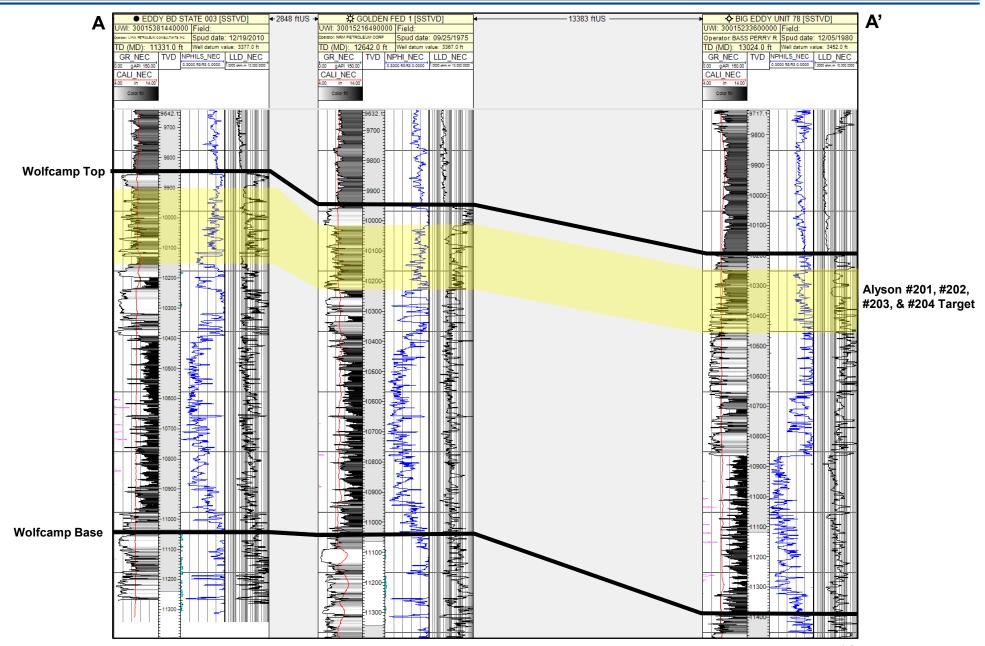
C. I. = 50

BEFORE THE OIL CONSERVATION 500 41

Santa Fe, New Mexico
Exhibit No. D-3

Submitted by: MRC Permian Company Hearing Date: September 7, 2023 Case Nos. 23750-23753

WC-015 G-07 S203032G; WOLFCAMP, (97963) Structural Cross-Section A – A'



STATE OF NEW MEXICO ENERGY, MINERALS AND NATURAL RESOURCES DEPARTMENT OIL CONSERVATION DIVISION

APPLICATION OF MRC PERMIAN COMPANY FOR COMPULSORY POOLING, EDDY COUNTY, NEW MEXICO.

CASE NO. 23772

SELF-AFFIRMED STATEMENT OF PAULA M. VANCE

1. I am attorney in fact and authorized representative of MRC Permian Company

("MRC"), the Applicant herein. I have personal knowledge of the matter addressed herein and am

competent to provide this self-affirmed statement.

2. The above-referenced application and notice of the hearing on this application

was sent by certified mail to the locatable affected parties on the date set forth in the letter attached

hereto.

3. The spreadsheet attached hereto contains the names of the parties to whom notice

was provided.

4. The spreadsheet attached hereto contains the information provided by the United

States Postal Service on the status of the delivery of this notice as of September 1, 2023.

5. I caused a notice to be published to all parties subject to this compulsory pooling

proceeding. An affidavit of publication from the publication's legal clerk with a copy of the notice

publication is attached herein.

6. I affirm under penalty of perjury under the laws of the State of New Mexico that

the foregoing statements are true and correct. I understand that this self-affirmed statement will be

used as written testimony in this case. This statement is made on the date next to my signature

below.

BEFORE THE OIL CONSERVATION DIVISION Santa Fe, New Mexico

Santa Fe, New Mexico Exhibit No. E

Takhir	9/4/23
Paula M. Vance	Date



Michael Feldewert **Partner Phone** (505) 988-4421 Email mhfeldewert@hollandhart.com

August 18, 2023

VIA CERTIFIED MAIL CERTIFIED RECEIPT REQUESTED

TO: ALL INTEREST OWNERS SUBJECT TO POOLING PROCEEDINGS

Re: Application of MRC Permian Company for Compulsory Pooling, Eddy County, New Mexico: Alyson 3332 Fed Com 201H

Ladies & Gentlemen:

This letter is to advise you that MRC Permian Company has filed the enclosed application with the New Mexico Oil Conservation Division. A hearing has been requested before a Division Examiner on September 7, 2023, and the status of the hearing can be monitored through the Division's website at https://www.emnrd.nm.gov/ocd/.

Due to the remodeling of the state building where the New Mexico Oil Conservation Division is located, hearings will be conducted remotely beginning at 8:15 a.m. To participate in the electronic hearing, see the instructions posted on the OCD Hearings website: https://www.emnrd.nm.gov/ocd/hearing-info/.

You are not required to attend this hearing, but as an owner of an interest that may be affected by this application, you may appear and present testimony. Failure to appear at that time and become a party of record will preclude you from challenging the matter at a later date. Parties appearing in cases are required to file a Pre-hearing Statement four business days in advance of a scheduled hearing that complies with the provisions of NMAC 19.15.4.13.B.

If you have any questions about this matter, please contact Hawks Holder at (972) 619-4336 or at hawks.holder@matadorresources.com.

Sincerely,

Michael H. Feldewert

ATTORNEY FOR MRC PERMIAN COMPANY

MRC - Alyson 201H well - Case no. 23750 Postal Delivery Report

TrackingNo	ToName	DeliveryAddress	City	State	Zip	USPS_Status
9414811898765410125903	Jalepeno Corporation	PO Box 1608	Albuquerque	NM	87103-1608	
9414811898765410125996	Yates Energy Corporation	PO Box 2323	Roswell	NM	88202-2323	Your item was picked up at the post office at 10:21 am on August 22, 2023 in ROSWELL, NM 88201.
9414811898765410125941	Colgate Production, LLC	300 N Marienfeld St Ste 1000	Midland	TX	79701-4688	Your item was delivered to an individual at the address at 11:49 am on August 23, 2023 in MIDLAND, TX 79701.
9414811898765410125934	Merrion Oil & Gas Corporation	610 Reilly Ave	Farmington	NM	87401-2634	Your item was delivered to the front desk, reception area, or mail room at 12:06 pm on August 22, 2023 in FARMINGTON, NM 87401.
9414811898765410125972	Lynx Petroleum Consultants, Inc.	PO Box 1708	Hobbs	NM	88241-1708	Your item was picked up at the post office at 12:32 pm on August 24, 2023 in HOBBS, NM 88240.
9414811898765410125613	Alexander Oil and Gas, LLC	2121 S Columbia Ave	Tulsa	ОК	74114-3505	Your item arrived at the SANTA FE, NM 87501 post office at 10:13 am on August 30, 2023 and is ready for pickup.
9414811898765410125651	Hal Brunson	3186 Crestview Dr	Pineville	LA	71360-5803	Your item was delivered to an individual at the address at 4:00 pm on August 22, 2023 in PINEVILLE, LA 71360.
9414811898765410125668	Cope Properties, LLC	4801 E Broadway Blvd	Tucson	AZ	85711-3633	Your item arrived at the SANTA FE, NM 87501 post office at 10:13 am on August 30, 2023 and is ready for pickup.
9414811898765410125620	DASCO Energy Corporation	225 E Bender Blvd unit 150	Hobbs	NM	88240-2331	Your item was picked up at the post office at 4:03 pm on August 30, 2023 in HOBBS, NM 88240.
9414811898765410125606	Fonay Oil & Gas, LLC	5333 N Baggett St	Hobbs	NM	88242-9703	Your item arrived at the SANTA FE, NM 87501 post office at 9:46 am on August 29, 2023 and is ready for pickup.
9414811898765410125699	Powder Horn Investments, LLC	619 E Abo Dr	Hobbs	NM	88240-3405	This is a reminder to arrange for redelivery of your item or your item will be returned to sender.
9414811898765410125682	RR Resources Ltd. Co.	1629 W Bender Blvd	Hobbs	NM	88240-8010	Your item was delivered to the front desk, reception area, or mail room at 9:02 am on August 22, 2023 in HOBBS, NM 88240.
9414811898765410125637	Teaco Energy	320 N Turner St	Hobbs	NM	88240-8302	Your item arrived at the SANTA FE, NM 87501 post office at 11:41 am on August 28, 2023 and is ready for pickup.
9414811898765410125675	Underwood, LLC	2 20th St N Ste A	Birmingham	AL	35203-4019	Your item was returned to the sender on August 23, 2023 at 8:36 am in BIRMINGHAM, AL 35203 because of an incomplete address.
9414811898765410125118	W&C Oil Properties, LLC	1207 W Caprock St	Hobbs	NM	88240-1123	Your package will arrive later than expected, but is still on its way. It is currently in transit to the next facility.

MRC - Alyson 201H well - Case no. 23750 Postal Delivery Report

9414811898765410125156	Watson Oil and Gas II C	PO Box 10	Hobbs	NM	992/1-0010	Your item was picked up at the post office at 2:28 pm on August 24, 2023 in HOBBS, NM 88240.
3414811838703410123130	watson on and das, LLC	FO BOX 10	110003	INIVI	88241-0010	Your item was delivered to an individual at the
	Francis Hill Hudson, Trustee of Lindys Living					address at 9:42 am on August 23, 2023 in
9414811898765410125163	Trust u/t/a dated July 8, 1994	215 W Bandera Rd Ste 114-620	Boerne	TX	78006-2820	BOERNE, TX 78006.
	Delmar Hudson Lewis, Trustee of the					Your item arrived at the SANTA FE, NM 87501
	Delmar Hudson Lewis Living Trust u/t/a					post office at 10:13 am on August 30, 2023 and is
9414811898765410125125	dated September 9, 2002	6300 Ridglea Pl Ste 1005A	Fort Worth	TX	76116-5763	ready for pickup.
						Your item was picked up at the post office at 1:33
9414811898765410125101	Moore & Shelton Company, Ltd.	PO Box 3070	Galveston	TX	77552-0070	pm on August 23, 2023 in GALVESTON, TX 77551.
5414011050705410125101	Wilder & Sherton Company, Etc.	1 O BOX 3070	Gaiveston	17	77332-0070	Your item was delivered to the front desk,
						reception area, or mail room at 1:28 pm on
9414811898765410125194	Zorro Partners, Ltd.	616 Texas St	Fort Worth	TX	76102-4612	August 22, 2023 in FORT WORTH, TX 76102.
						Your item was delivered to the front desk,
						reception area, or mail room at 1:28 pm on
9414811898765410125149	Javelina Partners	616 Texas St	Fort Worth	TX	76102-4612	August 22, 2023 in FORT WORTH, TX 76102.
						Your item was delivered at 10:32 am on August
9414811898765410125187	Ard Oil, Ltd.	PO Box 101027	Fort Worth	TX	76185-1027	22, 2023 in FORT WORTH, TX 76109.
	Front Doub, Tourston of the Josephine T					Your item has been delivered and is available at a
0.41.401.1000765.4101.251.22	Frost Bank, Trustee of the Josephine T. Hudson Testamentary Trust f/b/o J. Terrell	PO Poy 1600	San Antonio	TX	79206 1600	PO Box at 9:31 am on August 23, 2023 in SAN ANTONIO, TX 78205.
9414011090703410123132	Hudson restamentary frust 1/b/03. Terren	PO BOX 1000	San Antonio	1/	78290-1000	Your item was picked up at the post office at
						11:23 am on August 22, 2023 in RUIDOSO, NM
9414811898765410125170	Compound Properties	PO Box 2990	Ruidoso	NM	88355-2990	-
						Your item was picked up at the post office at
	Pat Guthrie, Trustee of the Guthrie Family					10:20 am on August 24, 2023 in BARTLESVILLE, OK
9414811898765410125316	Trust dated July 12, 1993	3105 E 4th St Apt 8D	Bartlesville	ОК	74006-8241	74003.
						V ''
0.44.404.40007.05.44.04.35.35.4	DOC Dovoltios	DO Day 276	At. a a : a	NIN 4	00244 0276	Your item was picked up at the post office at 9:37
9414811898765410125354	B&G ROYAITIES	PO Box 376	Artesia	NM	88211-0376	am on August 22, 2023 in ARTESIA, NM 88210.
						Your item was picked up at the post office at 2:08
9414811898765410125361	Penasco Petroleum, LLC	PO Box 4168	Roswell	NM	88202-4168	pm on August 22, 2023 in ROSWELL, NM 88201.
	·					Your item was picked up at the post office at
						11:34 am on August 22, 2023 in ROSWELL, NM
9414811898765410125323	Rolla R. Hinkle, III	PO Box 2292	Roswell	NM	88202-2292	88201.
						Your item was picked up at the post office at
						11:36 am on August 29, 2023 in ROSWELL, NM
9414811898765410125309	Barbe Development, LLC	121 W 3rd St	Roswell	NM	88201-4707	88201.
						Your item was picked up at the post office at 2:11
9414811898765410125392	Chad Barbe	PO Box 2107	Roswell	NM	88202-2107	pm on August 22, 2023 in ROSWELL, NM 88201.
2 17-011020103-10123332	January Survey	1. O DOX 2107	NOSVVCII	14141	50202-2107	Your item was picked up at the post office at
						10:56 am on August 28, 2023 in ROSWELL, NM
9414811898765410125347	The Toles Company	PO Box 1300	Roswell	NM	88202-1300	

MRC - Alyson 201H well - Case no. 23750 Postal Delivery Report

						Your item was picked up at the post office at 10:05 am on August 22, 2023 in ROSWELL, NM
9414811898765410125385	Mark McClellan and Paula McClellan	PO Box 730	Roswell	NM	88202-0730	,
						Your item was picked up at a postal facility at 6:22
9414811898765410125330	Pegasus Resources, LLC	PO Box 733980	Dallas	TX	75373-3980	pm on August 24, 2023 in DALLAS, TX 75260.
						Your item was delivered to the front desk,
						reception area, or mail room at 2:17 pm on
	West Bend Energy Partners, LLC	1320 S University Dr Ste 701	Fort Worth	TX	76107-8061	August 23, 2023 in FORT WORTH, TX 76107.
						Your item was delivered to an individual at the
						address at 10:03 am on August 24, 2023 in
9414811898765410125057	SMP Sidecar Titan Mineral Holdings, LP	4143 Maple Ave Ste 500	Dallas	TX	75219-3294	DALLAS, TX 75219.
						Your item was delivered to an individual at the
0.44.404.4000765.44.04.25.06.4	CAAD Tite a Adia and Haldings I D	44.42.84 - A - St - 500	Dalla.	TV	75240 2204	address at 10:10 am on August 22, 2023 in
9414811898765410125064	SMP Titan Mineral Holdings, LP	4143 Maple Ave Ste 500	Dallas	TX	75219-3294	DALLAS, TX 75219. Your item was delivered to an individual at the
						address at 10:26 am on August 28, 2023 in
9414811898765410125026	MSH Family Real Estate Partnership II, LLC	4143 Manle Ave Ste 500	Dallas	TX	75219-3294	DALLAS, TX 75219.
	Wish running Real Estate runnership ii, EEe	4143 Maple Ave Ste 300	Dullus	17	73213 3234	Your item was delivered to an individual at the
						address at 10:11 am on August 22, 2023 in
9414811898765410125095	SMP Titan Flex, LP	4143 Maple Ave Ste 500	Dallas	TX	75219-3294	DALLAS, TX 75219.
						Your item was delivered to an individual at the
						address at 8:17 am on August 22, 2023 in SPRING,
9414811898765410125040	XTO Delaware Basin, LLC	22777 Springwoods Village Pkwy	Spring	TX	77389-1425	TX 77389.
						Your item was delivered to an individual at the
						address at 9:55 am on August 22, 2023 in FORT
9414811898765410125088	CTV-SRB II BPEOR NM, LLC	201 Main St Ste 2300	Fort Worth	TX	76102-3137	WORTH, TX 76102.
						Your item was delivered to an individual at the
						address at 9:55 am on August 22, 2023 in FORT
9414811898765410125033	CTV-SRB I BPEOR NM, LLC	201 Main St Ste 2300	Fort Worth	TX	76102-3137	WORTH, TX 76102.
						Your item was delivered to an individual at the
0444044000765440435445	CTV CTANA PREOR NINA LLC	201 Main Ct Ct 2200	C+ \ \ \ \+ -	TV	76102 2127	address at 9:55 am on August 22, 2023 in FORT
9414811898/65410125415	CTV-CTAM BPEOR NM, LLC	201 Main St Ste 2300	Fort Worth	TX	76102-3137	WORTH, TX 76102. Your item was delivered to an individual at the
						address at 9:55 am on August 22, 2023 in FORT
9414811898765410125453	CTV-LMB II BPEOR NM, LLC	201 Main St Ste 2300	Fort Worth	TX	76102-3137	WORTH, TX 76102.
3414011030703410123433	or the breaking the	202		17.	. 3102 3137	Your item was delivered to an individual at the
						address at 9:55 am on August 22, 2023 in FORT
9414811898765410125460	CTV-LMB I BPEOR NM, LLC	201 Main St Ste 2300	Fort Worth	TX	76102-3137	WORTH, TX 76102.
						Your package will arrive later than expected, but is
						still on its way. It is currently in transit to the next
9414811898765410125422	Trigg Oil & Gas Limited Partnership	PO Box 520	Roswell	NM	88202-0520	facility.
						Your item was picked up at a postal facility at 6:24
9414811898765410125408	New Mexico State Land Office	310 Old Santa Fe Trl	Santa Fe	NM	87501-2708	am on August 23, 2023 in SANTA FE, NM 87501.

Carlsbad Current Argus.

Affidavit of Publication Ad # 0005804084 This is not an invoice

HOLLAND AND HART PO BOX 2208

SANTA FE, NM 87504-2208

I, a legal clerk of the Carlsbad Current Argus, a newspaper published daily at the City of Carlsbad, in said county of Eddy, state of New Mexico and of general paid circulation in said county; that the same is a duly qualified newspaper under the laws of the State wherein legal notices and advertisements may be published; that the printed notice attached hereto was published in the regular and entire edition of said newspaper and not in supplement thereof in editions dated as follows:

08/23/2023

Legal Clerk

Subscribed and sworn before me this August 23,

State of WI, County of Brown

My commission expires

VICKY FELTY Notary Public State of Wisconsin

Ad # 0005804084 PO #: 23750 # of Affidavits1

This is not an invoice

STATE OF NEW MEXICO ENERGY, MINERALS AND NATURAL RESOURCES DEPARTMENT OIL CONSERVATION DIVISION SANTA FE, NEW MEXICO

The State of New Mexico, Energy Minerals and Natural Resources Department, Oil Conservation Division ("Division") hereby gives notice that the Division will hold public hearings before a hearing examiner on the following case. The hearing will be conducted remotely on Thursday, September 7, 2023, beginning at 8:15 a.m. To participate in the electronic hearing, see the instructions posted below. The docket may be viewed at htt ps://www.emnrd.nm.gov/ocd/hearinginfo/ or obtained from Marlene Salvidrez at Marlene Salvidrez@emnrd.nm.gov/Documents filed in the case may be viewed at https://ocdimage.emnrd.nm.gov/lmaging/Default.aspx. If you are an individual with a disability who needs a reader, amplifier, qualified sign language interpreter, or other form of auxiliary aid or service to attend or participate in a hearing, contact Marlene Salvidrez at Marlen e Salvidrez at Harlen e Salvidrez at Marlen e Salvidrez at Ma

Persons may view and participate in the hearings through the following link:

https://nmemnrd.webex.com /nmemnrd/j.php?MTID=m83 c3ecf5b757a93f26a029c5b87 1606d Webinar number: 2484 767 1008

Join by video system: 248476 71008@nmemnrd.webex. com

You can also dial 173.243.2.68 and enter your webinar number

Join by phone: 1-844-992-4726 United States Toll Free +1-408-418-9388 United States Toll Access code: 2484 767 1008

Panelist password: edC57GzhwV8 (33257494 from phones and video systems)

STATE OF NEW MEXICO TO: All named parties and persons having any right, title, interest or claim in the following case and notice to the public.

(NOTE: All land descriptions herein refer to the New Mexico Principal Meridian whether or not so stated.)

To: All affected interest owners, including: Jalepeno Corporation; Yates Energy Corporation; Colgate Production, LLC; Merrion Oil & Gas Corporation; Lynx Petroleum Consultants, Inc.: Alexander Oil and Gas, LLC; Hal Brunson, his heirs and

devisees; cope Properties, LLC; DASCO Energy Corpo-ration; Fonay Oil & Gas, LLC; Powder Horn Investments, LLC; RR Resources Ltd. Co.; Teaco Energy; Underwood, LLC; W&C Oil Properties, LLC; Watson Oil and Gas, LLC; Francis Hill Hudson, Trustee of Lindy's Living Trust u/t/a dated July 8, 1994; Delmar Hudson Lewis, Trustee of the Delmar Hudson Lewis, Living Trustee University Living Trustee Of the Delmar Hudson Lewis, Living Trustee Of the Delmar Hudson Lewis Living Trustee Office Off Trustee of the Delmar
Hudson Lewis Living Trust
u/t/a dated September 9,
2002; Moore & Shelton
Company, Ltd.; Zorro Partners, Ltd.; Javelina Partners;
Ard Oil, Ltd.; Frost Bank,
Trustee of the Josephine T.
Hudson Testamentary Trust Trustee of the Josephine T. Hudson Testamentary Trust Hudson Testamentary Trust Hudson Testamentary Trust Compound Properties; Pat Guthrie, Trustee of the Guthrie Family Trust dated July 12, 1993; B&G Royalties; Penasco Petroleum, LLC; Rolla R. Hinkle, III, his or her heirs and devisees; Barbe Development, LLC; Chad Barbe, his heirs and devisees; The Toles Company; Mark McClellan and Paula McClellan, their heirs and devisees; Pegasus Resources, LLC; Pegasus Resources, LLC; West Bend Energy Partners, LLC; SMP Sidecar Titan Mineral Holdings, LP; SMP Titan Mineral Holdings, LP; MSH Family Real Estate Partnership II, LLC; SMP Titan Flex, LP; XTO Delaware Basin, LLC; CTV-SRB II BPEOR NM, LLC; CTV-SRB II BPEOR NM, LLC; CTV-LMB II BPEOR NM, LLC; Trigg Oil & Gas Limited Partnership; and New Mexico State Land Office. Pegasus Resources, fice. fice.

Case No. 23750: Application of MRC Permian Company for Compulsory Pooling, Eddy County, New Mexico.

Applicant in the above-styled cause seeks an order pooling all uncommitted mineral owners in a standard 240-acre horizonmineral owners in a standard 240-acre horizonstandard 240-acre horizontal well spacing unit in the
Wolfcamp formation underlying the N2N2 of Section 33
and the N2NE4 of Section
32, Township 20 South,
Range 30 East, NMPM, Eddy
County, New Mexico. Said
unit will be initially dedicated to the proposed Alyson
3332 Fed Com 201H well to
be horizontally drilled from
a surface hole location in
the NE4NE4 (Unit A) of Section 33, with a first take
point in the NE4NE4 (Unit A)
and a last take point in the point in the NE4NE4 (Unit A) and a last take point in the NW4NE4 (Unit B) of Section 32. Also, to be considered will be the cost of drilling and completing the well and the allocation of the cost thereof, actual operating costs and charges for supervision, designation of Matador Production Company as operator of the well. ny as operator of the well, and a 200% charge for risk involved in drilling said well. Said area is located approxi-mately 16 miles northeast of Carlsbad, New Mexico. #5804084, Current Argus, August 23, 2023