BEFORE THE OIL CONSERVATION DIVISION EXAMINER HEARING SEPTEMBER 7, 2023

CASE No. 23752

ALYSON 3332 FED COM #203H

EDDY COUNTY, NEW MEXICO



STATE OF NEW MEXICO ENERGY, MINERALS AND NATURAL RESOURCES DEPARTMENT OIL CONSERVATION DIVISION

APPLICATION OF MRC PERMIAN COMPANY FOR COMPULSORY POOLING, EDDY COUNTY, NEW MEXICO.

CASE NO. 23752

TABLE OF CONTENTS

- Matador Exhibit A: Compulsory Pooling Application Checklist
- Matador Exhibit B: Application of MRC Permian Company for Compulsory Pooling
- Matador Exhibit C: Affidavit of Hawks Holder, Landman

o Matador Exhibit C-1: C-102

Matador Exhibit C-2: Land Tract Map
 Matador Exhibit C-3: Uncommitted ORRI

• Matador Exhibit D: Self-Affirmed Statement of Andrew Parker, Geologist

Matador Exhibit D-1: Locator map

o Matador Exhibit D-2: Subsea structure & cross-section map

o Matador Exhibit D-3: Stratigraphic cross-section

- Matador Exhibit E: Self-Affirmed Statement of Notice
- Matador Exhibit F: Affidavit of Publication for the Case

COMPULSORY POOLING APPLICATION CHECKLIST

Page 3 of

ALL INFORMATION IN THE APPLICATION MUST BE SUPPORTED BY SIGNED AFFIDAVITS

Case: 23752	APPLICANT'S RESPONSE
Date	September 7, 2023
Applicant	MRC Permian Company
Designated Operator & OGRID (affiliation if applicable)	Matador Production Company (OGRID No. 228937)
Applicant's Counsel:	Holland & Hart LLP
Case Title:	APPLICATION OF MRC PERMIAN COMPANY FOR COMPULSORY POOLING, EDDY COUNTY, NEW MEXICO.
Entries of Appearance/Intervenors:	Permian Resources, Operating, LLC and Mewbourne Oil Company
Well Family	Alsyon
Formation/Pool	
Formation Name(s) or Vertical Extent:	Wolfcamp Formation
Primary Product (Oil or Gas):	Oil
Pooling this vertical extent:	N/A
Pool Name and Pool Code:	WC-015 G-07 S203032G; WOLFCAMP [97963]
Well Location Setback Rules:	Statewide oil rules
Spacing Unit	
Type (Horizontal/Vertical)	Horizontal
Size (Acres)	240
Building Blocks:	40 acres
Orientation:	East-West
Description: TRS/County	N/2 S/2 of Section 33 and the N/2 SE/4 of Section 32, Township 20 South, Range 30 East, NMPM, Eddy County, New Mexico
Standard Horizontal Well Spacing Unit (Y/N), If No, describe and is approval of non-standard unit requested in this application?	Yes
Other Situations	
Depth Severance: Y/N. If yes, description	No BEFORE THE OIL CONSERVATION DIVISION Santa Fe, New Mexico
Proximity Tracts: If yes, description	No Exhibit No. A Submitted by: MRC Permian Company
Proximity Defining Well: if yes, description	N/A Hearing Date: September 7, 2023 Case No. 23752
Applicant's Ownership in Each Tract	Exhibit C-3
Well(s)	
Name & API (if assigned), surface and bottom hole location, footages, completion target, orientation, completion status (standard or non-standard)	Add wells as needed

Released to Imaging: 9/5/2023 11:25:43 AM

Welletteived by OCD: 9/5/2023 10:30:57 AM	Alyson 3332 Fed Com #203H well SHL: 854' FSL, 1,017' FEL (Unit P) of Section 33 BHL: 1,980' FSL, 2,532' FEL (Unit J) of Section 32 Target: Wolfcamp Orientation: East-West Completion: Standard Location
Horizontal Well First and Last Take Points	Exhibit C-1
Completion Target (Formation, TVD and MD)	Exhibit D-3
AFE Capex and Operating Costs	
Drilling Supervision/Month \$	N/A
Production Supervision/Month \$	N/A
Justification for Supervision Costs	N/A
Requested Risk Charge	N/A
	IVA
Notice of Hearing	Exhibit B
Proposed Notice of Hearing	
Proof of Mailed Notice of Hearing (20 days before hearing)	Exhibit E
Proof of Published Notice of Hearing (10 days before hearing)	Exhibit F
Ownership Determination	
Land Ownership Schematic of the Spacing Unit	Exhibit C-2
Tract List (including lease numbers and owners)	Exhibit C-2
If approval of Non-Standard Spacing Unit is requested, Tract List (including lease numbers and owners) of Tracts subject to notice requirements.	N/A
Pooled Parties (including ownership type)	Exhibit C-3
Unlocatable Parties to be Pooled	N/A
Ownership Depth Severance (including percentage above & below)	N/A
Joinder	
Sample Copy of Proposal Letter	N/A
List of Interest Owners (ie Exhibit A of JOA)	Exhibit C-3
Chronology of Contact with Non-Joined Working Interests	N/A
Overhead Rates In Proposal Letter	N/A
Cost Estimate to Drill and Complete	N/A
Cost Estimate to Equip Well	N/A
Cost Estimate for Production Facilities	N/A
Geology	
Summary (including special considerations)	Exhibit D
Spacing Unit Schematic	Exhibit D-1
Gunbarrel/Lateral Trajectory Schematic	N/A
Januarien Lateral Trajectory Schematic	IN C

Released to Imaging: 9/5/2023 11:25:43 AM

weir chentation Pints /2013 19:39:57 AM	Exhibit D Page 5
Target Formation	Exhibit D, D-3
HSU Cross Section	Exhibit D-3
Depth Severance Discussion	N/A
Forms, Figures and Tables	
C-102	Exhibit C-1
Tracts	Exhibit C-2
Summary of Interests, Unit Recapitulation (Tracts)	Exhibit C-3
General Location Map (including basin)	Exhibit D-1
Well Bore Location Map	Exhibit D-1
Structure Contour Map - Subsea Depth	Exhibit D-2
Cross Section Location Map (including wells)	Exhibit D-3
Cross Section (including Landing Zone)	Exhibit D-3
Additional Information	
Special Provisions/Stipulations	N/A
CERTIFICATION: I hereby certify that the information pro	ovided in this checklist is complete and accurate.
Printed Name (Attorney or Party Representative):	Paula M. Vance
Signed Name (Attorney or Party Representative):	Pho h
Date:	9/5/2023

STATE OF NEW MEXICO ENERGY, MINERALS AND NATURAL RESOURCES DEPARTMENT OIL CONSERVATION DIVISION

APPLICATION OF MRC PERMIAN COMPANY FOR COMPULSORY POOLING, EDDY COUNTY, NEW MEXICO.

CASE NO. 23752

APPLICATION

MRC Permian Company ("MRC" or "Applicant"), through undersigned attorneys, files this application with the Oil Conservation Division pursuant to the provisions of NMSA 1978, § 70-2-17, for an order pooling all uncommitted mineral owners in a standard 240-acre, more or less, horizontal well spacing unit in the Wolfcamp formation underlying the N2S2 of Section 33 and the N2SE4 of Section 32, Township 20 South, Range 30 East, NMPM, Eddy County, New Mexico. In support of its application, MRC states:

- 1. Applicant is a working interest owner in the proposed horizontal well spacing unit and has the right to drill thereon.
- 2. Applicant seeks to designate Matador Production Company (OGRID No. 228937) as the operator of the proposed horizontal spacing unit.
- 3. Applicant seeks to initially dedicate the above-referenced horizontal well spacing unit to the proposed **Alyson 3332 Fed Com 203H** well to be horizontally drilled from a surface hole location in the SE4SE4 (Unit P) of Section 33, with a first take point in the NE4SE4 (Unit I) and a last take point in the NW4SE4 (Unit J) of Section 32.
- 4. Applicant has sought and been unable to obtain voluntary agreement for the development of these lands from all interest owners in the subject spacing unit.

BEFORE THE OIL CONSERVATION DIVISION
Santa Fe, New Mexico
Exhibit No. B
Submitted by: MRC Permian Company
Hearing Date: September 7, 2023
Case No. 23752

5. The pooling of interests will allow Applicant to obtain a just and fair share of the oil and gas underlying the subject lands, avoid the drilling of unnecessary wells, will prevent waste, and will protect correlative rights.

WHEREFORE, Applicant requests that this application be set for hearing before an Examiner of the Oil Conservation Division on September 7, 2023, and, after notice and hearing as required by law, the Division enter an order:

- A. Pooling all uncommitted interest owners in the proposed horizontal well spacing unit;
- B. Designating Matador Production Company as operator of this horizontal well spacing unit and the wells to be drilled thereon;
- C. Authorizing Applicant to recover its costs of drilling, completing, and equipping the well;
- D. Approving the actual operating charges and costs of supervision while drilling and after completion, together with a provision adjusting the rates pursuant to the COPAS accounting procedures; and
- E. Imposing a 200% penalty for the risk assumed by Applicant in drilling and completing the well against any working interest owner who does not voluntarily participate in the drilling of the well.

Respectfully submitted,

HOLLAND & HART LLP

Michael H. Feldewert

Adam G. Rankin

Julia Broggi

Paula M. Vance

Post Office Box 2208

Santa Fe, NM 87504

505-988-4421

505-983-6043 Facsimile

mfeldewert@hollandhart.com

agrankin@hollandhart.com

jbroggi@hollandhart.com

pmvance@hollandhart.com

ATTORNEYS FOR MRC PERMIAN COMPANY

CASE :

Application of MRC Permian Company for Compulsory Pooling, Eddy County, New Mexico. Applicant in the above-styled cause seeks an order pooling all uncommitted mineral owners in a standard 240-acre horizontal well spacing unit in the Wolfcamp formation underlying the N2S2 of Section 33 and the N2SE4 of Section 32, Township 20 South, Range 30 East, NMPM, Eddy County, New Mexico. Said unit will be initially dedicated to the proposed Alyson 3332 Fed Com 203H well to be horizontally drilled from a surface hole location in the SE4SE4 (Unit P) of Section 33, with a first take point in the NE4SE4 (Unit I) and a last take point in the NW4SE4 (Unit J) of Section 32. Also, to be considered will be the cost of drilling and completing the well and the allocation of the cost thereof, actual operating costs and charges for supervision, designation of Matador Production Company as operator of the well, and a 200% charge for risk involved in drilling said well. Said area is located approximately 16 miles northeast of Carlsbad, New Mexico.

STATE OF NEW MEXICO ENERGY, MINERALS AND NATURAL RESOURCES DEPARTMENT OIL CONSERVATION DIVISION

APPLICATION OF MRC PERMIAN COMPANY FOR COMPULSORY POOLING, EDDY COUNTY, NEW MEXICO.

CASE NO. 23752

AFFIDAVIT OF HAWKS HOLDER

Hawks Holder, of lawful age and being first duly sworn, states the following:

1. My name is Hawks Holder and I am employed by MRC Energy Company, an

affiliate of Matador Production Company ("Matador"), as a Landman.

2. I have previously testified before the New Mexico Oil Conservation Division as an

expert witness in petroleum land matters. My credentials as a petroleum landman have been

accepted by the Division and made a matter of record.

3. I am familiar with the application filed by Matador in this case and the status of the

lands in the subject area.

Released to Imaging: 9/5/2023 11:25:43 AM

4. In this case, Matador seeks an order pooling all uncommitted mineral owners in a

standard 240-acre, more or less, horizontal well spacing unit in the Bone Spring formation

underlying the N/2 S/2 of Section 33 and the N/2 SE/4 of Section 32, Township 20 South, Range

30 East, NMPM, Eddy County, New Mexico. Matador proposes to dedicate the above-referenced

spacing unit to the proposed initial Alyson 3332 Fed Com 203H well, to be horizontally drilled

from a surface hole location in the SE/4 SE/4 (Unit P) of Section 33, with a first take point in the

NE/4 SE/4 (Unit I) of Section 33 and a last take point in the NW/4 SE/4 (Unit J) of Section 32.

- 5. **Matador Exhibit C-1** contains a draft Form C-102 for the initial well in the horizontal spacing unit. This form demonstrates that the completed internal for the well will meet the standard setback requirements for horizontal oil wells.
- Matador understands that this Wolfcamp well will be placed in the WC-015 G-07
 S203032G; WOLFCAMP [97963] pool.
- 7. **Matador Exhibit C-2** identifies the tracts of land comprising the proposed horizontal spacing unit. The subject acreage is comprised of state and federal acreage.
- 8. There are no depth severances within the Wolfcamp formation underlying this acreage.
- 9. **Matador Exhibit C-3** identifies the overriding royalty interest owners that Matador is seeking to pool in the proposed horizontal spacing unit.
- 10. Matador is only seeking to pool overriding royalty interest owners. Because these are non-cost bearing interests, Matador has not included a sample well proposal, AFE, or a chronology of contacts, and is not requesting overhead and administrative penalty costs. Matador owns 100% of the working interest in the proposed spacing unit.
- 11. Matador has provided the law firm of Holland & Hart LLP with the names and addresses of the parties that Matador seeks to pool and instructed that they be notified of this hearing.
- 12. **Matador Exhibits C-1 through C-3** were either prepared by me or compiled under my direction and supervision.

FURTHER AFFIANT SAYETH NAUGHT.

1	1. Hells
/	HAWKS HOLDER

STATE OF TEXAS)
COUNTY OF DALLAS)

SUBSCRIBED and SWORN to before me this 31 day of August 2023 by Hawks Holder.

NOTARY PUBLIC

My Commission Expires:

3/23/2025

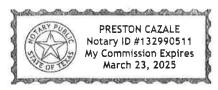


Exhibit C-1

Page 14 of 33

District I 1625 N, French Dr., Hobbs, NM 88240 Phone: (575) 393-6161 Fax: (575) 393-0720 District IJ 81.1 S. First St., Artesia, NM 88210 Phone: (575) 748-1283 Fax: (575) 748-9720 District III 1000 Rio Brazos Road, Aztec, NM 87410 Phone: (505) 334-6178 Fax: (505) 334-6170 District IV 1220 S. St. Francis Dr., Santa Fe, NM 87505 Phone: (505) 476-3460 Fax: (505) 476-3462

State of New Mexico Energy, Minerals & Natural Resources Case No. 23752

Hearing Date: September 7, 2023
Revised August 1, 2011

Submitted by: MRC Permian Company

Submit one copy to appropriate

District Office

FORM C-102

OIL CONSERVATION DIVISION 1220 South St. Francis Dr. Santa Fe, NM 87505

Department

AMENDED REPORT

WELL LOCATION AND ACREAGE DEDICATION PLAT API Number 97963 WC-015 5203032 Woltcam Property Code 203H ALYSON 3332 FED COM OGRID No. *Operator Name Elevation MATADOR PRODUCTION COMPANY 3394 228937 ¹⁰Surface Location UL or let no. Range Feet from th East/West IIn County Lot Ide Feet from th P 33 20-S 30-E 854 SOUTH 1017 EAST **EDDY** 11 Bottom Hole Location If Different From Surface East/West III UL or let no. Feet from th North/South li Feet from th County 32 20-S 30-E 1980' SOUTH 2532' EAST **EDDY** Dedicated Acres Joint or Infill Order No 240

No allowable will be assigned to this completion until all interests have been consolidated or a non-standard unit has been approved by the division.

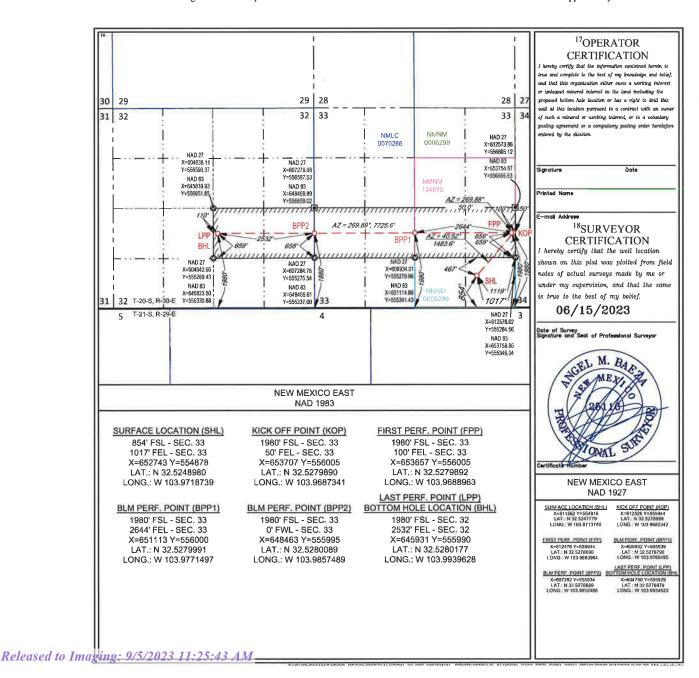


Exhibit C-2

Alyson 3332 Fed Com Tract Map

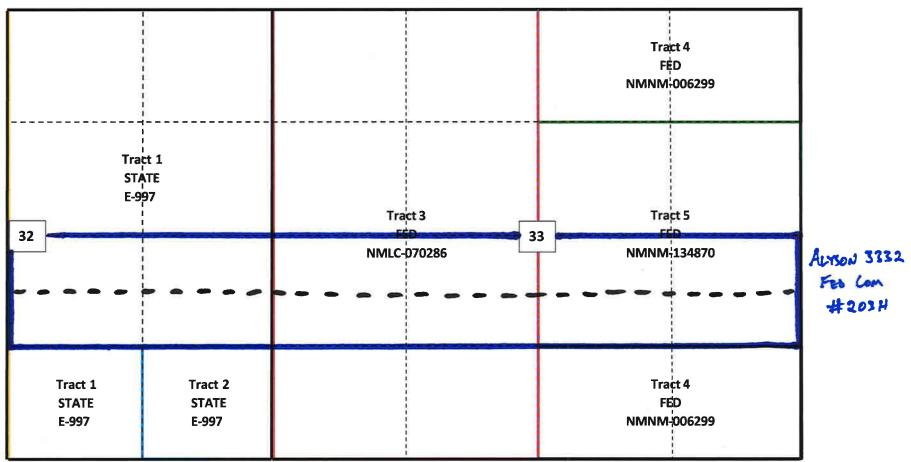


Exhibit C-3

Alvson	3332	Fed	Com	#203H	Notice	List

Alyson 3332 Fed Com #203H Not	ice List
MRC Permian	100.000000%
Voluntary Joinder	0.000000%
Compulsory Pool	0.000000%
Compulsary Pool Interest Owner:	Description:
Merrion Oil & Gas Corporation	ORRI
Lynx Petroleum Consultants, Inc.	ORRI
Alexander Oil and Gas, LLC	ORRI
Hal Brunson	ORRI
	ORRI
Cope Properties, LLC	
DASCO Energy Corporation	ORRI
Fonay Oil & Gas, LLC	ORRI
Powder Horn Investments, LLC	ORRI
RR Resources Ltd. Co.	ORRI
Teaco Energy	ORRI
Underwood, LLC	ORRI
W&C Oil Properties, LLC	ORRI
Watson Oil and Gas, LLC	ORRI
Francis Hill Hudson, Trustee of Lindy's	ORRI
Living Trust u/t/a dated July 8, 1994	
Delmar Hudson Lewis, Trustee of the	ORRI
Delmar Hudson Lewis Living Trust u/t/a	Ç. W. V.
dated September 9, 2002	
Moore & Shelton Company, Ltd.	ORRI
Zorro Partners, Ltd.	ORRI
Javelina Partners	ORRI
Ard Oil, Ltd.	ORRI
Frost Bank, Trustee of the Josephine T.	ORRI
Hudson Testamentary Trust f/b/o J.	
Terrell	
Compound Properties	ORRI
Pat Guthrie, Trustee of the Guthrie	ORRI
Family Trust dated July 12, 1993	
B&G Royalties	ORRI
Penasco Petroleum, LLC	ORRI
Rolla R. Hinkle, III	ORRI
Barbe Development, LLC	ORRI
Chad Barbe	ORRI
The Toles Company	ORRI
Mark McClellan and Paula McClellan	ORRI
Pegasus Resources, LLC	ORRI
West Bend Energy Partners, LLC	ORRI
SMP Sidecar Titan Mineral Holdings, LP	ORRI
SWF Sidecal Titali Willieral Holdings, LF	OKKI
SMD Titan Minoral Haldings I D	OPPI
SMP Titan Mineral Holdings, LP	ORRI
MSH Family Real Estate Partnership II,	ORRI
LLC CAR Titos Floy LB	OPPI
SMP Titan Flex, LP	ORRI
XTO Delaware Basin, LLC	ORRI
CTV-SRB II BPEOR NM, LLC	ORRI
CTV-SRB I BPEOR NM, LLC	ORRI
CTV-CTAM BPEOR NM, LLC	ORRI
CTV-LMB II BPEOR NM, LLC	ORRI
CTV-LMB I BPEOR NM, LLC	ORRI
Francis Hill Hudson, Trustee of Lindy's Living Trust u/t/a dated July 8, 1994	Record Title
Delman Hudana Lauda Turata a 20	Deced Tit
Delmar Hudson Lewis, Trustee of the	Record Title
Delmar Hudson Lewis Living Trust u/t/a	
dated September 9, 2002	
Moore & Shelton Company, Ltd.	Record Title
Zorro Partners, Ltd.	Record Title
Javelina Partners	Record Title
Ard Oil Ltd	Record Title

NOTE: All parties listed under "Compulsory Pool Interest Owner" are being pooled.

Record Title

Record Title

Record Title

BEFORE THE OIL CONSERVATION DIVISION
Santa Fe, New Mexico
Exhibit No. C-3
Submitted by: MRC Permian Company
Hearing Date: September 7, 2023
Case No. 23752

Ard Oil, Ltd.

Frost Bank, Trustee of the Josephine T.

Hudson Testamentary Trust f/b/o J.
Terrell
XTO Delaware Basin LLC

STATE OF NEW MEXICO
ENERGY, MINERALS, AND NATURAL RESOURCES DEPARTMENT
OIL CONSERVATION DIVISION

APPLICATIONS OF MRC PERMIAN COMPANY FOR COMPULSORY POOLING, EDDY COUNTY, NEW MEXICO.

CASE NO. 23750, 23752 and 23753

APPLICATION OF MRC PERMIAN
COMPANY FOR APPROVAL OF AN
OVERLAPPING HORIZONTAL WELL SPACING
UNIT AND COMPULSORY POOLING,
EDDY COUNTY, NEW MEXICO.

CASE NO. 23751

Page 19 of 33

SELF-AFFIRMED STATEMENT OF ANDREW PARKER

- 1. My name is Andrew Parker. I work for MRC Energy Company, an affiliate of Matador Production Company ("Matador"), as a Senior Vice President of Geoscience.
- I have previously testified before the New Mexico Oil Conservation Division as an expert witness in petroleum geology. My credentials as a petroleum geologist have been accepted by the Division and made a matter of record.
- 3. I am familiar with the applications filed by Matador in these cases, and I have conducted a geologic study of the lands in the subject area.
- 4. Matador Exhibit D-1 is a locator map outlining the horizontal spacing units with a black box shaded in yellow, with the larger area identified in a red box.
- 5. In these cases, Matador intends to develop the Upper Wolfcamp of the Wolfcamp formation.
- 6. Matador Exhibit D-2 is a subsea structure map prepared off the top of the Wolfcamp formation. The contour interval is 50 feet. The structure map shows the Woflcamp formation gently dipping to the southeast. The structure appears consistent across the proposed

BEFORE THE OIL CONSERVATION DIVISION
Santa Fe, New Mexico
Exhibit No. D
Submitted by: MRC Permian Company
Hearing Date: September 7, 2023
Case Nos. 23750-23753

wellbore paths. I do not observe any faulting, pinchouts, or other geologic impediments to horizontal drilling.

- 7. Also included on Matador Exhibit D-2 is a line of cross section from A to A'.
- 8. Matador Exhibit D-3 is a structural cross-section prepared displaying open-hole logs run over the Wolfcamp formation from the three representative wells denoted from A to A'. For each well in the cross-section, the following logs are included: gamma ray, caliper, porosity, and resistivity, where available. The proposed target intervals for each of the respective proposed wells is labeled and marked with a yellow shaded area. The logs in the cross-section demonstrate that the targeted intervals, within the Wolfcamp formation, are consistent in thickness, across the entirety of the proposed spacing units.
- 9. In my opinion, the lay-down orientation is the preferred orientation for development in this area for Wolfcamp wells because the maximum horizontal stress is north-south in this area.
- 10. Based on my geologic study of the area, I have not identified any geologic impediments to drilling horizontal wells within the Wolfcamp formation in the area of the spacing units proposed in these cases.
- 11. In my opinion, each quarter-quarter section will be productive and contribute moreor-less equally to production from each horizontal spacing unit.
- 12. In my opinion, horizontal drilling will be the most efficient method to develop this acreage, to prevent the drilling of unnecessary wells, and to result in the greatest ultimate recovery.
- 13. Approving Matador's applications will be in the best interest of conservation, the prevention of waste, and protection of correlative rights.
- 14. Matador Exhibits D-1 through D-3 were either prepared by me or compiled under my direction and supervision.

15. I affirm under penalty of perjury under the laws of the State of New Mexico that the foregoing statements are true and correct. I understand that this self-affirmed statement will be used as written testimony in this case. This statement is made on the date next to my signature below.

Andrew Parker

Date

Page 21 of 33

BEFORE THE OIL CONSERVATION 54 A CM 33 Santa Fe, New Mexico Exhibit No. D-1 Submitted by: MRC Permian Company Hearing Date: September 7, 2023 Case Nos. 23750-23753

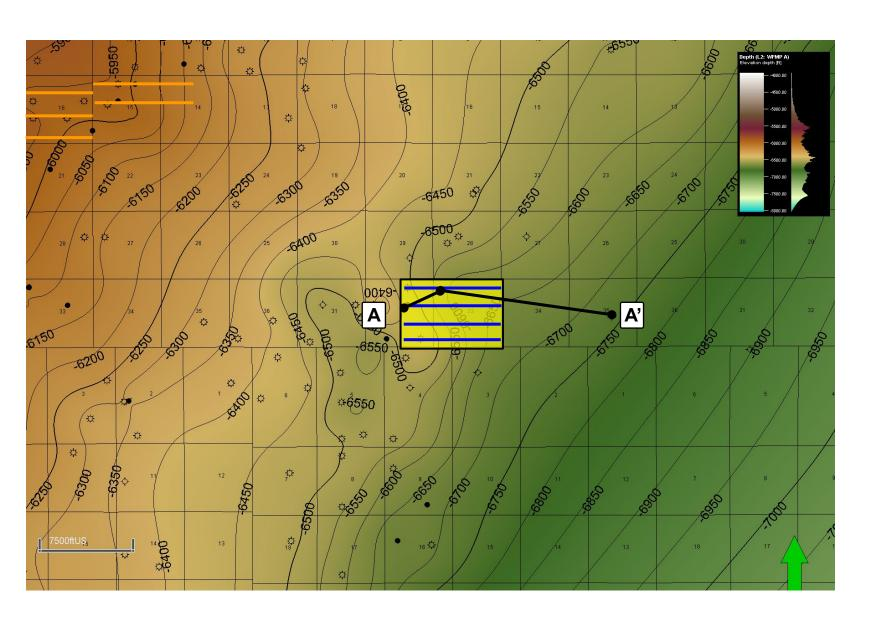
Locator Map

_										Lea				- 48				
at Eddy	175 23E	175.24E	175.250	175 266	175.276	175 28E	175296	175 306	Abo	Reef	175.33€	175 34E	175 3 K	175 363	175 3 TE	17538E	175) 3963	BLK AB
216	185 23E	163€	185.250	185 245	185 27E	185 286	185 290	185 300	185 3 16	185 32E	165 336	1851€	185350	185 365	185 376	185 30E	185) 3963	Gaine
315	195 23E	1952≪	195258	195268	195.276	195 28E	19529€	195 30 3 YO	ungest	Goat S	еер	19534E	195.3%E	1%44	195 37E	195 3 RE	195)	BUX A10
				Alyso	n Proj	ect Are	a	(Capitan	Aquife								BLX A12
10	205 236	205 24E	205 258	205 266	2015 27 E	205 286	205 215	205 306	205 31E	205 325	205 330	205 3-€	205 35E	205 34E	20537E	205 SHE	205) 3963	SUK A28
E.	20155 23t 215 22t	20:55 232 215 23E	215 246	215252	215 26E	215 27E	215 28 E	YC 215 29E	unges	t Capita	n mm	215338	215-34E	215382	215 366	215-37E	215	A29
	225 226	225 2 %	25 245	225 251	nsul	225 27%	225 202	235-296	225 30E	225 316	225 12E	226.18	725 34E	125195	225 36E	225 37E	225 380	Andr
	235.271	28 21	235246	215 251	235-26E	235 276	235 28E	235 296	235-30E	235 3 16	235 326	28 3H	235 348	215 35£	23-5341	235 37E	235 385 o	SUK A 40
E	245 22E	245 2HE	245 24E	245 25ξ	245 24E	245 27E	245.28E	245 29E	245 30E	245316	:245.32E	2-6 33E	245 345	245.251	245 36 E	245 375	245 TH	BLK A51
E	25. 216	25X,23E	255.246	255 250	255 26E	255 270	255 281	255 29E	255 306	255 316	255 326	255 33£	255 346	Z55-35E	255 36E	255 37E	255 3.0E	BLK ASS
1	205/228	265-238	265 24E	265 25E	265 26E	265 27E	265 26E	100 New Mexi	000ftUS	10.57%	125	205 336	265 346	265-356	265 36E	265 37E	265 38E	BLK A55

BEFORE THE OIL CONSERVATION 5443 CM 33

Santa Fe, New Mexico
Exhibit No. D-2
Submitted by: MRC Permian Company
Hearing Date: September 7, 2023
Case Nos. 23750-23753

WC-015 G-07 S203032G; WOLFCAMP, (97963) Structure Map (Top Wolfcamp Subsea) A – A' Reference Line



Map Legend

Alyson Wells

Wolfcamp Wells

Project Area




C. I. = 50

BEFORE THE OIL CONSERVATION 53

Santa Fe, New Mexico
Exhibit No. D-3
Submitted by: MRC Permian Company

Submitted by: MRC Permian Company Hearing Date: September 7, 2023 Case Nos. 23750-23753

WC-015 G-07 S203032G; WOLFCAMP, (97963) Structural Cross-Section A – A'



STATE OF NEW MEXICO ENERGY, MINERALS AND NATURAL RESOURCES DEPARTMENT OIL CONSERVATION DIVISION

APPLICATION OF MRC PERMIAN COMPANY FOR COMPULSORY POOLING, EDDY COUNTY, NEW MEXICO.

CASE NO. 23752

SELF-AFFIRMED STATEMENT OF PAULA M. VANCE

- 1. I am attorney in fact and authorized representative of MRC Permian Company ("MRC"), the Applicant herein. I have personal knowledge of the matter addressed herein and am competent to provide this self-affirmed statement.
- 2. The above-referenced application and notice of the hearing on this application was sent by certified mail to the locatable affected parties on the date set forth in the letter attached hereto.
- 3. The spreadsheet attached hereto contains the names of the parties to whom notice was provided.
- 4. The spreadsheet attached hereto contains the information provided by the United States Postal Service on the status of the delivery of this notice as of September 1, 2023.
- 5. I caused a notice to be published to all parties subject to this compulsory pooling proceeding. An affidavit of publication from the publication's legal clerk with a copy of the notice publication is attached herein.
- 6. I affirm under penalty of perjury under the laws of the State of New Mexico that the foregoing statements are true and correct. I understand that this self-affirmed statement will be used as written testimony in this case. This statement is made on the date next to my signature below.

BEFORE THE OIL CONSERVATION DIVISION
Santa Fe, New Mexico
Exhibit No. E
Submitted by: MRC Permian Company
Hearing Date: September 7, 2023
Case No. 2375&

Father	9/4/23
Paula M. Vance	Date



Michael Feldewert **Partner Phone** (505) 988-4421 Email mhfeldewert@hollandhart.com

August 18, 2023

VIA CERTIFIED MAIL CERTIFIED RECEIPT REQUESTED

TO: ALL INTEREST OWNERS SUBJECT TO POOLING PROCEEDINGS

Re: Application of MRC Permian Company for Compulsory Pooling, Eddy County, New Mexico: Alyson 3332 Fed Com 203H

Ladies & Gentlemen:

This letter is to advise you that MRC Permian Company has filed the enclosed application with the New Mexico Oil Conservation Division. A hearing has been requested before a Division Examiner on September 7, 2023, and the status of the hearing can be monitored through the Division's website at https://www.emnrd.nm.gov/ocd/.

Due to the remodeling of the state building where the New Mexico Oil Conservation Division is located, hearings will be conducted remotely beginning at 8:15 a.m. To participate in the electronic hearing, see the instructions posted on the OCD Hearings website: https://www.emnrd.nm.gov/ocd/hearing-info/.

You are not required to attend this hearing, but as an owner of an interest that may be affected by this application, you may appear and present testimony. Failure to appear at that time and become a party of record will preclude you from challenging the matter at a later date. Parties appearing in cases are required to file a Pre-hearing Statement four business days in advance of a scheduled hearing that complies with the provisions of NMAC 19.15.4.13.B.

If you have any questions about this matter, please contact Hawks Holder at (972) 619-4336 or at hawks.holder@matadorresources.com.

Sincerely,

Michael H. Feldewert

ATTORNEY FOR MRC PERMIAN COMPANY

MRC - Alyson 203H Well - Case no. 23752 Postal Delivery Report

						Your item was delivered to the front desk, reception area, or
0414011000765410125446	Manuica Oil 9 Cos Componentian	C10 Deilly Ave	F	NIN 4	07401 2624	mail room at 12:06 pm on August 22, 2023 in FARMINGTON,
9414811898765410125446	Merrion Oil & Gas Corporation	610 Reilly Ave	Farmington	NM	87401-2634	Your item was picked up at the post office at 12:32 pm on
0414011000765410125420	Lynx Petroleum Consultants, Inc.	PO Box 1708	Hobbs	NM	00241 1700	August 24, 2023 in HOBBS, NM 88240.
9414611696765410125459	Lynx Petroleum Consultants, mc.	PO BOX 1706	поррг	INIVI	86241-1706	Your item departed our USPS facility in ALBUQUERQUE, NM
						87101 on August 30, 2023 at 6:41 pm. The item is currently in
9414811898765410125477	Aloxandor Oil and Gas. LLC	2121 S Columbia Ave	Tulsa	ОК	74114 2505	transit to the destination.
9414011090703410123477	Alexander On and Gas, LLC	2121 3 Columbia Ave	Tuisa	UK	74114-3303	Your item was delivered to an individual at the address at 4:00
9414811898765410125514	Hal Brunson	3186 Crestview Dr	Pineville	LA	71260-5802	pm on August 22, 2023 in PINEVILLE, LA 71360.
3414011030703410123314	Trai bi urisori	3100 Clestview Di	Filleville	LA	71300-3803	Your item arrived at the SANTA FE, NM 87501 post office at
9414811898765410125552	Cono Broportios II.C	4801 E Broadway Blvd	Tucson	AZ	05711 2622	10:13 am on August 30, 2023 and is ready for pickup.
9414811898703410123332	cope Properties, LLC	4801 E Bi Oauway Bivu	Tucson	AL	83/11-3033	Your item was picked up at the post office at 4:03 pm on
9414811898765410125569	DASCO Energy Corneration	225 E Bender Blvd Unit 150	Habbs	NM	00240 2221	August 30, 2023 in HOBBS, NM 88240.
9414811898703410123309	DASCO Energy Corporation	223 E Bender Biva Offic 130	поррз	INIVI	00240-2331	Your item arrived at the SANTA FE, NM 87501 post office at
9414811898765410125521	Fonay Oil & Gas LLC	5333 N Baggett St	Hobbs	NM	00242 0702	11:41 am on August 28, 2023 and is ready for pickup.
9414811898703410123321	Tollay Oli & das, ELC	3333 N Baggett 3t	поррз	INIVI	86242-9703	This is a reminder to arrange for redelivery of your item or your
0414011000766410126607	Powder Horn Investments, LLC	619 E Abo Dr	Hobbs	NM	99240 2405	item will be returned to sender.
9414811898703410123307	rowder from investments, LLC	019 E ADO DI	HODDS	INIVI	86240-3403	item will be returned to sender.
						Your item was delivered to the front desk, reception area, or
0414911909765410135500	DD Descurees Itd. Co.	1629 W Bender Blvd	Hobbs	NM	99240 9010	mail room at 9:02 am on August 22, 2023 in HOBBS, NM 88240.
9414811898765410125590	RR Resources Ltd. Co.	1629 W Belluer Bivu	поррг	INIVI	86240-8010	Your package will arrive later than expected, but is still on its
0414011000765410125545	Topico Enorgy	320 N Turner St	Habbs	NM	99240 9202	way. It is currently in transit to the next facility.
9414811898765410125545	reaco Energy	320 N Turrier St	Hobbs	INIVI	88240-8302	Your item was returned to the sender on August 23, 2023 at
						8:36 am in BIRMINGHAM, AL 35203 because of an incomplete
9414811898765410125583	Hadanyaad II.C	2 20th St N Ste A	Birmingham	AL	35203-4019	
9414811898703410123383	Onderwood, LLC	2 ZOUTSUN SIE A	Diffilligitatii	AL	33203-4019	Your package will arrive later than expected, but is still on its
0414011000766410126620	W&C Oil Broportios LLC	1207 W Caprock St	Hobbs	NM	00240 1122	way. It is currently in transit to the next facility.
9414811898765410125538	wac on Properties, LLC	1207 W Caprock St	поррг	INIVI	86240-1123	Your item was picked up at the post office at 2:28 pm on
0414011000765410125576	Watson Oil and Gas IIIC	PO Box 10	Hobbs	NM	99241 0010	August 24, 2023 in HOBBS, NM 88240.
9414811898765410125576	Francis Hill Hudson, Trustee of Lindys	215 W Bandera Rd Ste 114-	поррг	INIVI	88241-0010	Your item was delivered to an individual at the address at 9:42
0414011000765410122216	Living Trust u/t/a dated July 8, 1994	620	Doorno	TX	79006 2920	
9414811898765410122216		020	Boerne	17	78000-2820	am on August 23, 2023 in BOERNE, TX 78006.
	Delmar Hudson Lewis, Trustee of the					Vous item arrived at the CANTA SE NIM 97501 past office at
0414011000765410122254	Delmar Hudson Lewis Living Trust u/t/a		Faut Manth	TV	76116 5762	Your item arrived at the SANTA FE, NM 87501 post office at
9414811898765410122254	dated September 9, 2002	6300 Ridglea Pl Ste 1005A	Fort Worth	TX	76116-5763	10:13 am on August 30, 2023 and is ready for pickup.
0444044000765440422264	Manua Q Chaltan Cananani Ital	DO D 2070	C-1t	т./	77552 0070	Your item was picked up at the post office at 1:33 pm on
9414811898765410122261	Moore & Shelton Company, Ltd.	PO Box 3070	Galveston	TX	77552-0070	August 23, 2023 in GALVESTON, TX 77551.
						Your item was delivered to the front desk, reception area, or
0414011000765410133333	Zaura Dauta aug. Ltd.	C1C Tayon Ch	Faut Mant	TV	76102 4612	mail room at 1:28 pm on August 22, 2023 in FORT WORTH, TX
9414811898765410122223	ZOITO Partners, Ltd.	616 Texas St	Fort Worth	TX	76102-4612	
						Your item was delivered to the front desk, reception area, or
0.44.404.40007557.404.005	Leveline Beatware	CAC Towns Ch	F		76400 1617	mail room at 1:28 pm on August 22, 2023 in FORT WORTH, TX
9414811898765410122209	Javelina Partners	616 Texas St	Fort Worth	TX	76102-4612	
						Your item was delivered at 10:32 am on August 22, 2023 in
9414811898765410122292	Ard Oil, Ltd.	PO Box 101027	Fort Worth	TX	/6185-1027	FORT WORTH, TX 76109.

Received by OCD: 9/5/2023 10:30:57 AM

MRC - Alyson 203H Well - Case no. 23752 Postal Delivery Report

				_		
	Frost Bank, Trustee of the Josephine T.					Your item has been delivered and is available at a PO Box at
9414811898765410122247	Hudson Testamentary Trust f/b/o J.	PO Box 1600	San Antonio	TX	/8296-1600	9:31 am on August 23, 2023 in SAN ANTONIO, TX 78205.
						Your item was picked up at the post office at 11:23 am on
9414811898765410122285	•	PO Box 2990	Ruidoso	NM	88355-2990	August 22, 2023 in RUIDOSO, NM 88345.
	Pat Guthrie, Trustee of the Guthrie					Your item was picked up at the post office at 10:20 am on
9414811898765410122278	Family Trust dated July 12, 1993	3105 E 4th St Apt 8D	Bartlesville	OK	74006-8241	August 24, 2023 in BARTLESVILLE, OK 74003.
						Your item was picked up at the post office at 9:37 am on August
9414811898765410122810	B&G Royalties	PO Box 376	Artesia	NM	88211-0376	22, 2023 in ARTESIA, NM 88210.
						Your item was picked up at the post office at 2:08 pm on
9414811898765410122858	Penasco Petroleum, LLC	PO Box 4168	Roswell	NM	88202-4168	August 22, 2023 in ROSWELL, NM 88201.
						Your item was picked up at the post office at 11:34 am on
9414811898765410122827	Rolla R. Hinkle, III	PO Box 2292	Roswell	NM	88202-2292	August 22, 2023 in ROSWELL, NM 88201.
	-					Your item was picked up at the post office at 11:36 am on
9414811898765410122896	Barbe Development, LLC	121 W 3rd St	Roswell	NM	88201-4707	August 29, 2023 in ROSWELL, NM 88201.
						Your item was picked up at the post office at 2:11 pm on
9414811898765410122841	Chad Barbe	PO Box 2107	Roswell	NM	88202-2107	August 22, 2023 in ROSWELL, NM 88201.
3 12 1022030703 1202220 12					00202 2207	Your item was picked up at the post office at 11:00 am on
9414811898765410122889	The Toles Company	PO Box 1300	Roswell	NM	88202-1300	August 22, 2023 in ROSWELL, NM 88201.
3414811838703410122083	The Toles company	1 G BOX 1300	ROSWEII	INIVI	88202 1300	Your item was picked up at the post office at 10:05 am on
0414911909765410122924	Mark McClellan and Paula McClellan	PO Box 730	Roswell	NM	99202 0720	August 22, 2023 in ROSWELL, NM 88201.
9414811898703410122834	Ividik ivicciellali allu Faula ivicciellali	FO BOX 730	Roswell	INIVI	88202-0730	
044 404 4000765 44 04 22744	Danasa Basasana II C	DO D 722000	D-II	TX	75272 2000	Your item was picked up at a postal facility at 6:22 pm on
9414811898765410122711	Pegasus Resources, LLC	PO Box 733980	Dallas	IX	75373-3980	August 24, 2023 in DALLAS, TX 75260.
						Your item was delivered to the front desk, reception area, or
						mail room at 2:11 pm on August 22, 2023 in FORT WORTH, TX
9414811898765410122759	West Bend Energy Partners, LLC	1320 S University Dr Ste 701	Fort Worth	TX	76107-8061	
						Your item was delivered to an individual at the address at 10:11
9414811898765410122766	SMP Sidecar Titan Mineral Holdings, LP	4143 Maple Ave Ste 500	Dallas	TX	75219-3294	am on August 22, 2023 in DALLAS, TX 75219.
						Your item was delivered to an individual at the address at 10:11
	SMP Titan Mineral Holdings, LP	4143 Maple Ave Ste 500	Dallas	TX	75219-3294	am on August 22, 2023 in DALLAS, TX 75219.
	MSH Family Real Estate Partnership II,					Your item was delivered to an individual at the address at 10:03
9414811898765410122704	LLC	4143 Maple Ave Ste 500	Dallas	TX	75219-3294	am on August 24, 2023 in DALLAS, TX 75219.
						Your item was delivered to an individual at the address at 10:11
9414811898765410122797	SMP Titan Flex, LP	4143 Maple Ave Ste 500	Dallas	TX	75219-3294	am on August 22, 2023 in DALLAS, TX 75219.
		22777 Springwoods Village				Your item was delivered to an individual at the address at 8:17
9414811898765410122742	XTO Delaware Basin, LLC	Pkwy	Spring	TX	77389-1425	am on August 22, 2023 in SPRING, TX 77389.
	-					Your item was delivered to an individual at the address at 9:55
9414811898765410122780	CTV-SRB II BPEOR NM, LLC	201 Main St Ste 2300	Fort Worth	TX	76102-3137	am on August 22, 2023 in FORT WORTH, TX 76102.
	, -					Your item was delivered to an individual at the address at 9:55
9414811898765410122735	CTV-SRB LBPFOR NM. LLC	201 Main St Ste 2300	Fort Worth	TX	76102-3137	am on August 22, 2023 in FORT WORTH, TX 76102.
3.1.311330703110122733	211 2112 1 21 2011 1111 22		. 576 7757611	1.7.	7 3102 3137	Your item was delivered to an individual at the address at 9:39
9414811898765410122773	CTV-CTAM RPFOR NM LLC	201 Main St Ste 2300	Fort Worth	TX	76102-3127	am on August 28, 2023 in FORT WORTH, TX 76102.
7414011030/03410122//3	CI V CIMIVI DI LOICIVIVI, LLC	ZOT IVIAIII St Ste ZSOO	TOTE WOTEH	11/	/0102-313/	Your item was delivered to an individual at the address at 9:55
0414011000765410122010	CTV-LIMB II BDEOD NIM LLC	201 Main St Ste 2300	Fort Worth	TX	76102 2127	am on August 22, 2023 in FORT WORTH, TX 76102.
9414811898765410122919	CTV-LIVID II DECON IVIVI, LLC	ZOT MIGHT OF OFF SOM	Fort Worth	17	/0102-313/	
0444044000765440433355	CTV I MAD I DDECOD NINA I I C	201 Main Ct Ct - 2200	Fout M/	TV	76102 2427	Your item was delivered to an individual at the address at 9:55
9414811898765410122957	CTV-LIVIB I BPEOR NM, LLC	201 Main St Ste 2300	Fort Worth	TX	/6102-313/	am on August 22, 2023 in FORT WORTH, TX 76102.

Received by OCD: 9/5/2023 10:30:57 AM

MRC - Alyson 203H Well - Case no. 23752 Postal Delivery Report

				Your item was picked up at a postal facility at 6:24 am on
9414811898765410122964 New Mexico State Lan	d Office 310 Old Santa Fe Trl	Santa Fe N	IM	87501-2708 August 23, 2023 in SANTA FE, NM 87501.

Carlsbad Current Argus.

Affidavit of Publication Ad # 0005804097 This is not an invoice

HOLLAND AND HART PO BOX 2208

SANTA FE, NM 87504-2208

I, a legal clerk of the Carlsbad Current Argus, a newspaper published daily at the City of Carlsbad, in said county of Eddy, state of New Mexico and of general paid circulation in said county; that the same is a duly qualified newspaper under the laws of the State wherein legal notices and advertisements may be published; that the printed notice attached hereto was published in the regular and entire edition of said newspaper and not in supplement thereof in editions dated as follows:

08/23/2023

State of WIL County of Brown

Subscribed and sworn before me this August 23,

NOTARY PUBLY

My commission expires

VICKY FELTY Notary Public State of Wisconsin

Ad # 0005804097 PO #: 23752 # of Affidavits 1

This is not an invoice

69: CF9 'H<9 'C=@7 CBG9 FJ5 H±CB'8 =J=G±CB' GUbHJ: YžBYk 'A YI]W: 9I\]V]hBc": GiVa]hhYX'Vm'A F7 'DYfa]Ub'7 cadUbm' < YUf]b['8 UhY.'GYdhYaVYf'+ž&\$&' 7 UgY'Bc"&'+) & STATE OF NEW MEXICO ENERGY, MINERALS AND NATURAL RESOURCES DEPARTMENT OIL CONSERVATION DIVISION SANTA FE, NEW MEXICO

The State of New Mexico, Energy Minerals and Natural Resources Department, Oil Conservation Division ("Division") hereby gives notice that the Division will hold public hearings before a hearing examiner on the following case. The hearing will be conducted remotely on Thursday, September 7, 2023, beginning at 8:15 a.m. To participate in the electronic hearing, see the instructions posted below. The docket may be viewed at https://www.emnrd.nm.gov/ocd/hearinginfo/ or obtained from Marlene Salvidrez, at Marlene.Salvidrez@emnrd.nm.gov. Documents filed in the case may be viewed at https://ocdimage.emnrd.nm.gov/maging/Default.aspx. If you are an individual with a disability who needs a reader, amplifier, qualified signanguage interpreter, or other form of auxiliary aid or service to attend or participate in a hearing, contact Marlene Salvidrez@emnrd.nm.gov, or the New Mexico Relay Network at 1-800-6591779, no later than August 27, 2023.

Persons may view and participate in the hearings through the following link:

https://nmemnrd.webex.com /nmemnrd/j.php?MTID=m83 c3ecf5b757a93f26a029c5b87 1606d Webinar number: 2484 767 1008

Join by video system: 248476 71008@nmemnrd.webex.

com You can also dial 173.243.2.68 and enter your webinar number

Join by phone: 1-844-992-4726 United States Toll Free +1-408-418-9388 United States Toll Access code: 2484 767 1008

Panelist password: edC57GzhwV8 (33257494 from phones and video systems)

STATE OF NEW MEXICO TO: All named parties and persons having any right, title, interest or claim in the following case and notice to the public.

(NOTE: All land descriptions herein refer to the New Mexico Principal Meridian whether or not so stated.)

To: All affected interest owners, including: Merrion Oil & Gas Corporation; Lynx Petroleum Consultants, Inc.; Alexander Oil and Gas, LLC; Hal Brunson, his heirs and devisees: Cope Properties, LLC; DASCO Energy Corporation; Fonay Oil & Gas, LLC;

rowner mont investments, LLC; RR Resources Ltd. Co.; rowuer non investments, LLC; RR Resources Ltd. Co.; Teaco Energy; Underwood, LLC; W&C Oil Properties, LLC; Watson Oil and Gas, LLC; Francis Hill Hudson, Trustee of Lindy's Living Trust u/t/a dated July 8, 1994; Delmar Hudson Lewis, Trustee of the Delmar Hudson Lewis Living Trust u/t/a dated September 9, 2002; Moore & Shelton Company, Ltd.; Zorro Partners, Ltd.; Javelina Partners; Ard Oil, Ltd.; Frost Bank, Trustee of the Josephine T. Hudson Testamentary Trust (b/o J. Terrell; Compound Properties; Pat Guthrie, Trustee of the Guthrie Family Trust dated July 12, 1993; B&G Royalties; Penasco Petroleum, LLC; Rolla R. Hinkle, III, his or her heirs and devisees; Barbe Development LLC; Chad Barbe, his devisees; Barbe Develop-ment, LLC; Chad Barbe, his heirs and devisees; The Toles Company; Mark heirs and devisees; The Toles Company; Mark McClellan and Paula McClellan, their heirs and devisees; Pegasus Resources, LLC; West Bend Energy Partners, LLC; SMP Sidecar Titan Mineral Holdings, LP; SMP Titan Mineral Holdings, LP; SMP Titan Flex, LP; XTO Delaware Partnership II, LLC; SMP Titan Flex, LP; XTO Delaware Basin, LLC; CTV-SRB II BPEOR NM, LLC; CTV-SRB II BPEOR NM, LLC; CTV-LMB II BPEOR NM, LLC; and New Mexico State Land Office. State Land Office.
Case No. 23752: Application
of MRC Permian Company
for Compulsory Pooling, Eddy County, New Mexico.
Applicant in the abovestyled cause seeks an order
pooling all uncommitted
mineral owners in a
standard 240-acre horizontal well specing unit in the standard 240-acre norizonital well spacing unit in the Wolfcamp formation underlying the N252 of Section 33 and the N25E4 of Section 32. Township 20 South, Range 30 East, NMPM, Eddy County, New Mexico. Said unit will be initially dedicated to the proposed Alyson 3332 Fed Com 203H well to be horizontally drilled from a surface hole location in the SE4SE4 (Unit P) of Section 33, with a first take point in the NE4SE4 (Unit I) and a last take point in the NW4SE4 (Unit I) of Section 32. Also, to be considered will be the cost of drilling and completing the well and the allocation of the cost thereof, actual operating costs and charges for supervision, designation of Matadox Production Compatal well spacing unit in the ing costs and charges for supervision, designation of Matador Production Company as operator of the well, and a 200% charge for risk involved in drilling said well. Said area is located approximately 16 miles northeast of Carlsbad, New Mexico. #5804097, Current Argus, August 23, 2023