BEFORE THE OIL CONSERVATION DIVISION EXAMINER HEARING SEPTEMBER 7, 2023

CASE NO. 23753

Alyson 3332 Fed Com #204H

EDDY COUNTY, NEW MEXICO



STATE OF NEW MEXICO ENERGY, MINERALS AND NATURAL RESOURCES DEPARTMENT OIL CONSERVATION DIVISION

APPLICATION OF MRC PERMIAN COMPANY FOR COMPULSORY POOLING, EDDY COUNTY, NEW MEXICO.

CASE NO. 23753

TABLE OF CONTENTS

- Matador Exhibit A: Compulsory Pooling Application Checklist
- Matador Exhibit B: Application of MRC Permian Company for Compulsory Pooling
- Matador Exhibit C: Self-Affirmed Statement of Hawks Holder, Landman
 - Matador Exhibit C-1: C-102
 Matador Exhibit C-2: Land Tract Map
 Matador Exhibit C-3: Uncommitted Working Interest Owners & ORRI
 Matador Exhibit C-4: Sample Well Proposal Letter with AFEs
 Matador Exhibit C-5: Chronology of Contacts
- Matador Exhibit D: Self-Affirmed Statement of Andrew Parker, Geologist

0	Matador Exhibit D-1:	Locator map
0	Matador Exhibit D-2:	Subsea structure & cross-section map
0	Matador Exhibit D-3:	Stratigraphic cross-section

- Matador Exhibit E: Self-Affirmed Statement of Notice
- Matador Exhibit F: Affidavit of Publication for the Case

COMPULSORY POOLING APPLICATION CHECKLIST

ALL INFORMATION IN THE APPLICATION MUST BE SUPPORTED BY SIGNED AFFIDAVITS

Case: 23753	APPLICANT'S RESPONSE
Date	September 7, 2023
Applicant	MRC Permian Company
Designated Operator & OGRID (affiliation if applicable)	Matador Production Company (OGRID No. 228937)
Applicant's Counsel:	Holland & Hart LLP
Case Title:	APPLICATION OF MRC PERMIAN COMPANY FOR COMPULSORY POOLING, EDDY COUNTY, NEW MEXICO.
Entries of Appearance/Intervenors:	Permian Resources, Operating, LLC and Mewbourne Oil Company
Well Family	Alsyon
Formation/Pool	
Formation Name(s) or Vertical Extent:	Wolfcamp Formation
Primary Product (Oil or Gas):	Oil
Pooling this vertical extent:	N/A
Pool Name and Pool Code:	WC-015 G-07 S203032G; WOLFCAMP [97963]
Well Location Setback Rules:	Statewide oil rules
Spacing Unit	
Type (Horizontal/Vertical)	Horizontal
Size (Acres)	240
Building Blocks:	40 acres
Orientation:	East-West
Description: TRS/County	S/2 S/2 of Section 33 and the S/2 SE/4 of Section 32, Township 20 South, Range 30 East, NMPM, Eddy County, New Mexico
Standard Horizontal Well Spacing Unit (Y/N), If No, describe <u>and</u> is approval of non-standard unit requested in this application?	Yes
Other Situations	
Depth Severance: Y/N. If yes, description	No BEFORE THE OIL CONSERVATION DIVISION Santa Fe, New Mexico
Proximity Tracts: If yes, description	No Exhibit No. A Submitted by: MRC Permian Company
Proximity Defining Well: if yes, description	N/A Hearing Date: September 7, 2023 Case No. 23753
Applicant's Ownership in Each Tract	Exhibit C-3
Well(s)	
Name & API (if assigned), surface and bottom hole location, footages, completion target, orientation, completion status (standard or non-standard)	Add wells as needed

Released to Imaging: 9/5/2023 11:26:37 AM

W	Alyson 3332 Fed Com #204H wellPageSHL: 854' FSL, 1,047' FEL (Unit P) of Section 33BHL: 660' FSL, 2,533' FEL (Unit O) of Section 32Target: WolfcampOrientation: East-WestCompletion: Standard Location
Horizontal Well First and Last Take Points	Exhibit C-1
Completion Target (Formation, TVD and MD)	Exhibit C-4
AFE Capex and Operating Costs	
Drilling Supervision/Month \$	\$8,000
Production Supervision/Month \$	\$800
Justification for Supervision Costs	Exhibit C
Requested Risk Charge	200%
Notice of Hearing	
Proposed Notice of Hearing	Exhibit B
Proof of Mailed Notice of Hearing (20 days before hearing)	Exhibit E
Proof of Published Notice of Hearing (10 days before hearing)	Exhibit F
Ownership Determination	
Land Ownership Schematic of the Spacing Unit	Exhibit C-2
Tract List (including lease numbers and owners)	Exhibit C-2
If approval of Non-Standard Spacing Unit is requested, Tract List (including lease numbers and owners) of Tracts subject to notice requirements.	N/A
Pooled Parties (including ownership type)	Exhibit C-3
Unlocatable Parties to be Pooled	N/A
Ownership Depth Severance (including percentage above &	
below)	N/A
Joinder	
Sample Copy of Proposal Letter	Exhibit C-4
List of Interest Owners (ie Exhibit A of JOA)	Exhibit C-3
Chronology of Contact with Non-Joined Working Interests	Exhibit C-5
Overhead Rates In Proposal Letter	Exhibit C-4
Cost Estimate to Drill and Complete	Exhibit C-4
Cost Estimate to Equip Well	Exhibit C-4
Cost Estimate for Production Facilities	Exhibit C-4
Geology	
Summary (including special considerations)	Exhibit D
Spacing Unit Schematic	Exhibit D-1
Gunbarrel/Lateral Trajectory Schematic	N/A

Released to Imaging: 9/5/2023 11:26:37 AM

Well Orientation (with rationale)	Exhibit D Page 5 a
Target Formation	Exhibit D, D-3
HSU Cross Section	Exhibit D-3
Depth Severance Discussion	N/A
Forms, Figures and Tables	
C-102	Exhibit C-1
Tracts	Exhibit C-2
Summary of Interests, Unit Recapitulation (Tracts)	Exhibit C-3
General Location Map (including basin)	Exhibit D-1
Well Bore Location Map	Exhibit D-1
Structure Contour Map - Subsea Depth	Exhibit D-2
Cross Section Location Map (including wells)	Exhibit D-3
Cross Section (including Landing Zone)	Exhibit D-3
Additional Information	
Special Provisions/Stipulations	N/A
CERTIFICATION: I hereby certify that the information pro	ovided in this checklist is complete and accurate.
Printed Name (Attorney or Party Representative):	Paula M. Vance
Signed Name (Attorney or Party Representative):	Philip
Date:	7 al 10/2023

STATE OF NEW MEXICO ENERGY, MINERALS AND NATURAL RESOURCES DEPARTMENT OIL CONSERVATION DIVISION

APPLICATION OF MRC PERMIAN COMPANY FOR COMPULSORY POOLING, EDDY COUNTY, NEW MEXICO.

CASE NO. 23753

APPLICATION

MRC Permian Company ("MRC" or "Applicant"), through undersigned attorneys, files this application with the Oil Conservation Division pursuant to the provisions of NMSA 1978, § 70-2-17, for an order pooling all uncommitted interest owners in a standard 240-acre, more or less, horizontal well spacing unit in the Wolfcamp formation underlying the S2S2 of Section 33 and the S2SE4 of Section 32, Township 20 South, Range 30 East, NMPM, Eddy County, New Mexico. In support of its application, MRC states:

1. Applicant is a working interest owner in the proposed horizontal well spacing unit and has the right to drill thereon.

2. Applicant seeks to designate Matador Production Company (OGRID No. 228937) as the operator of the proposed horizontal spacing unit.

3. Applicant seeks to initially dedicate the above-referenced horizontal well spacing unit to the proposed **Alyson 3332 Fed Com 204H** well to be horizontally drilled from a surface hole location in the SE4SE4 (Unit P) of Section 33, with a first take point in the SE4SE4 (Unit P) and a last take point in the SW4SE4 (Unit O) of Section 32.

4. Applicant has sought and been unable to obtain voluntary agreement for the development of these lands from all interest owners in the subject spacing unit.

69: CF9'H<9'C=@7CBG9FJ5H=CB'8=J=G=CB' GUbHJ: YžBYk 'A YI]WC 9I\]V]hBC"6 GiVa]HhYX'Vm'AF7'DYfa]Ub'7cadUbm <YUf]b['8UhY.`GYdhYaVYf'+ž&\$&' 7UgY'Bc"&'+)' 5. The pooling of interests in this horizontal well spacing unit will allow Applicant to obtain a just and fair share of the oil and gas underlying the subject lands, avoid the drilling of unnecessary wells, will prevent waste, and will protect correlative rights.

WHEREFORE, Applicant requests that this application be set for hearing before an Examiner of the Oil Conservation Division on September 7, 2023, and, after notice and hearing as required by law, the Division enter an order:

- A. Pooling all uncommitted interest owners in this proposed horizontal well spacing unit;
- B. Designating Matador Production Company as operator of this horizontal well spacing unit and the wells to be drilled thereon;
- C. Authorizing Applicant to recover its costs of drilling, completing, and equipping the well;
- D. Approving the actual operating charges and costs of supervision while drilling and after completion, together with a provision adjusting the rates pursuant to the COPAS accounting procedures; and
- E. Imposing a 200% penalty for the risk assumed by Applicant in drilling and completing the well against any working interest owner who does not voluntarily participate in the drilling of the well.

Respectfully submitted,

HOLLAND & HART LLP

Tichal Fillevers By:

Michael H. Feldewert Adam G. Rankin Julia Broggi Paula M. Vance Post Office Box 2208 Santa Fe, NM 87504 505-988-4421 505-983-6043 Facsimile mfeldewert@hollandhart.com jbroggi@hollandhart.com pmvance@hollandhart.com

ATTORNEYS FOR MRC PERMIAN COMPANY

CASE ____:

Application of MRC Permian Company for Compulsory Pooling, Eddy County, New Mexico. Applicant in the above-styled cause seeks an order pooling all uncommitted interest owners in a 240-acre standard horizontal well spacing unit in the Wolfcamp formation underlying the S2S2 of Section 33 and the S2SE4 of Section 32, Township 20 South, Range 30 East, NMPM, Eddy County, New Mexico. Said unit will be initially dedicated to the proposed Alyson 3332 Fed Com 204H well to be horizontally drilled from a surface hole location in the SE4SE4 (Unit P) of Section 33, with a first take point in the SE4SE4 (Unit P) and a last take point in the SW4SE4 (Unit O) of Section 32. Also, to be considered will be the cost of drilling and completing the well and the allocation of the cost thereof, actual operating costs and charges for supervision, designation of Matador Production Company as operator of the well, and a 200% charge for risk involved in drilling said well. Said area is located approximately 16 miles northeast of Carlsbad, New Mexico.

STATE OF NEW MEXICO ENERGY, MINERALS AND NATURAL RESOURCES DEPARTMENT OIL CONSERVATION DIVISION

APPLICATION OF MRC PERMIAN COMPANY FOR COMPULSORY POOLING, EDDY COUNTY, NEW MEXICO.

CASE NO. 23753

SELF-AFFIRMED STATEMENT OF HAWKS HOLDER

Hawks Holder, of lawful age and being first duly sworn, declares as follows:

1. My name is Hawks Holder. I work for MRC Energy Company, an affiliate of Matador Production Company ("Matador"), as a Landman.

2. I have previously testified before the New Mexico Oil Conservation Division as an expert witness in petroleum land matters. My credentials as a petroleum landman have been accepted by the Division and made a matter of public record.

3. I am familiar with the application filed by Matador in this case, and I am familiar with the status of the lands in the subject area.

4. In this case, Matador is seeking an order pooling all uncommitted interests in the Wolfcamp formation in the standard 240-acre, more or less, horizontal well spacing unit comprised of the S/2 S/2 of Section 33 and the S/2 SE/4 of Section 32, Township 20 South, Range 30 East, NMPM, Eddy County, New Mexico. MRC seeks to initially dedicate the above-referenced horizontal well spacing unit to the proposed **Alyson 3332 Fed Com 204H** well to be horizontally drilled from a surface hole location in the SE/4 SE/4 (Unit P) of Section 33, with first take point in the SE/4 SE/4 (Unit P) of Section 33 and a last take point SW/4 SE/4 (Unit O) of Section 32.

Received by OCD: 9/5/2023 10:32:27 AM

5. Matador understands this well will be placed in the WC-015 G-07 S203032G;WOLFCAMP (97963) pool.

6. **Matador Exhibit C-1** contains the Form C-102 for the proposed well.

7. The completed intervals for the proposed well will remain within the standard setbacks required by the statewide rules set forth in 19.15.16.15 NMAC.

8. **Matador Exhibit C-2** identifies the tracts of land comprising the proposed horizontal spacing units. The land in the proposed spacing unit is comprised of federal and state lands.

9. **Matador Exhibit C-3** identifies for the working interest owners that Matador is seeking to pool along with their respective ownership interest in the proposed horizontal spacing unit. **Matador Exhibit C-3** also identifies the overriding royalty interest owners and record title owners that Matador seeks to pool in this case.

10. There are no depth severances within the Wolfcamp formation for this acreage.

11. While Matador was working to put this unit together, Matador proposed the above well to each of the working interest parties it seeks to pool. **Matador Exhibit C-4** contains a sample well proposal letter that was sent to those parties, along with the AFE sent to working interest owners for each well. The costs reflected in the AFE are consistent with what other operators have incurred for drilling similar horizontal wells in the area.

12. In addition to sending well proposal letters and AFEs, I have called or emailed each of the working interest owners Matador seeks to pool. As indicated in **Matador Exhibit C-5**, we have been able to contact and have discussions with all of the working interest owners we seek to pool.

2

13. **Matador Exhibit C-5** contains a summary chronology of Matador's contacts and attempted contacts with the uncommitted working interest owners. In my opinion, Matador has undertaken good faith efforts to reach an agreement with the uncommitted mineral owners that Matador seeks to pool in this case.

14. Matador has made an estimate of overhead and administrative costs for drilling and producing the proposed well. It is \$8,000/month while drilling, and \$800/month while producing. These costs are consistent with what other operators are charging in this area for these types of wells. Matador respectfully requests that these administrative and overhead costs be incorporated into any order entered by the Division in this case.

15. I provided Matador's outside counsel, Holland & Hart, a list of names and addresses for the parties that Matador is seeking to pool. In compiling this notice list, Matador conducted a diligent search of all public records in the county where the proposed wells are located and of phone directories, including computer searches.

16. **Matador Exhibits C-1 through C-5** were either prepared by me or compiled under my direction and supervision.

17. I affirm under penalty of perjury under the laws of the State of New Mexico that the foregoing statements are true and correct. I understand that this self-affirmed statement will be used as written testimony in this case. This statement is made on the date next to my signature below.

Jars Holls

Hawks Holder

8/31/2023

Date

Received by OCD: 9/5/2023 10:32:27 AM

Page 13 of 41

Exhibit C-1

B - se B

Released to Imaging: 9/5/2023 11:26:37 AM

BEFORE THE	OIL CONSERVATION DIVISION	
Sa	nta Fe, New Mexico	Page 14 of 41
	Exhibit No. C-1	- 180 - 1 0 1 1
State of New Mexico Submitted		
Hearing	Date: September 7, 2023 Case No. 23753 Revised August 1, 2011	
Department	Submit one copy to appropriate	
OIL CONSERVATION DIVISION	District Office	
1220 South St. Francis Dr. Santa Fe, NM 87505	AMENDED REPORT	
	Sa State of New Mexico Hearing Energy, Minerals & Natural Resources Department OIL CONSERVATION DIVISION 1220 South St. Francis Dr.	State of New Mexico Submitted by: MRC Permian Company Hearing Date: September 7, 2023 FORM C-102 Energy, Minerals & Natural Resources Case No. 23753 Revised August 1, 2011 Department Submit one copy to appropriate OIL CONSERVATION DIVISION District Office 1220 South St. Francis Dr. Image: Company Company

		W	ELL LO	CATION	AND ACR	EAGE DEDIC	ATION PLA	Т			
	API Number		1	² Pool Code			³ Pool Na				
			97	963	wo	-015 G-	07 520	3032	G; (Notteam	
⁴ Property C	ode				⁵ Property N	lame			61	Well Number	
				ALY	SON 3332	FED COM				204H	
OGRID N	lo.				*Operator N	lame				Elevation	
22893	7		N	IATADOF	R PRODUC	ODUCTION COMPANY				3394'	
					¹⁰ Surface Lo	ocation					
UL or lot no.	Section	Township	Range	Lot Idn	Feet from the	North/South line	Feet from the	E	st/West line	County	
Р	33	20-S	30-E	-	854'	SOUTH	1047'	EA	ST	EDDY	
			11B	ottom Hole	e Location If E)ifferent From Su	face				
UL or lot no.	Section	Township	Range	Lot Idn	Feet from the	North/South line	Feet from the	Е	ast/West line	County	
0	32	20-S	30-E		660'	SOUTH	2533'	EA	ST	EDDY	
Dedicated Acres	¹³ Joint or I	nfill ¹⁴ Con	solidation Cod	e ¹⁵ Order	No.						

No allowable will be assigned to this completion until all interests have been consolidated or a non-standard unit has been approved by the division.

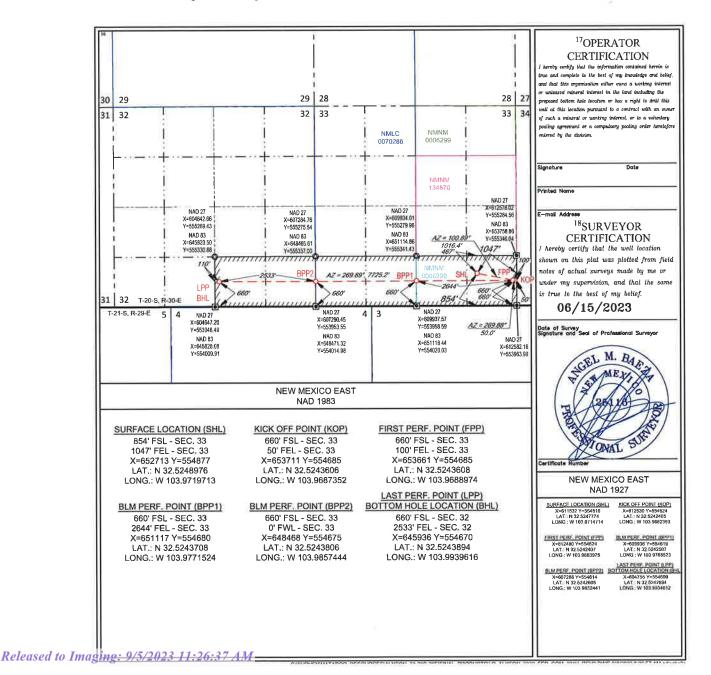
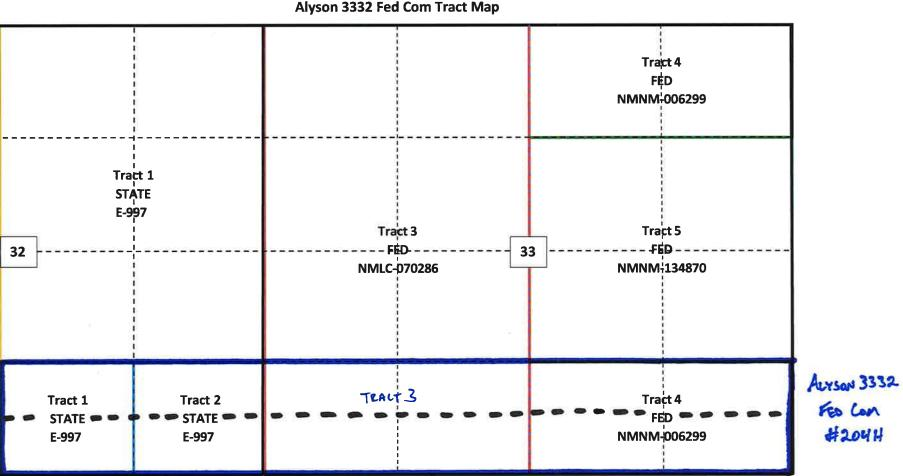


Exhibit C-2

Released to Imaging: 9/5/2023 11:26:37 AM



Alyson 3332 Fed Com Tract Map

BEFORE THE OIL CONSERVATION DIVISION Santa Fe, New Mexico Exhibit No. C-2 Submitted by: MRC Permian Company Hearing Date: September 7, 2023 Case No. 23753 41

Received by OCD: 9/5/2023 10:32:27 AM

Page 17 of 41

.

Exhibit C-3

Released to Imaging: 9/5/2023 11:26:37 AM

MRC Permian 76.180846% Voluntary Joinder 3.999022% Compulsary Pool 19.820132% Compulsary Pool Interest Owner: Description: Tract: Interest: Yates Energy Corporation WI 4 3.153465% Colgate Production, LLC WI 4 16.666667% Merrion Oil & Gas Corporation ORRI 4 16.666667% Lynx Petroleum Consultants, Inc. ORRI Alexander Oil and Gas, LLC ORRI Cope Properties, LLC ORRI DASCO Energy Corporation ORRI DASCO Energy Corporation ORRI Francis Rasources Ltd. Co. ORRI Powder Horn Investments, LLC ORRI Teaco Energy ORRI Underwood, LLC ORRI ORRI Watson Oil and Gas, LLC ORRI Watson Oil and Gas, LLC ORRI ORRI Underwood, LLC ORRI Underwood, LLC ORRI ORRI Orenters, Trustee of the ORRI Usage Dilmar Hudson Lewis, Trustee of the ORRI ORRI Delmar Hudson Lewis Living Trust ut/ta Orted Shelton Company, Ltd. ORRI Javelina Partners ORRI	Alyson 3332 Fed Com #204H Sumn			
Compulsary Pool 19.820132% Compulsary Pool Interest Owner: Description: Tract: Interest: Yates Energy Corporation WI 4 3.153465% Colgate Production, LLC WI 4 16.666667% Merrion Oil & Gas Corporation ORRI 16.666667% Lynx Petroleum Consultants, Inc. ORRI 16.666667% Alexander Oil and Gas, LLC ORRI ORRI Cope Properties, LLC ORRI DASCO Energy Corporation ORRI Powder Horn Investments, LLC ORRI ORRI Underwood, LLC Underwood, LLC ORRI Wason Oil and Gas, LLC ORRI Watson Oil and Gas, LLC ORRI Watson Oil and Gas, LLC ORRI Watson Oil and Gas, LLC ORRI ORRI Underwood, LLC ORRI Vaston Oil and Gas, LLC ORRI ORRI ORRI Delmar Hudson Lewis, Trustee of the ORRI Delmar Hudson Lewis, Trustee of the ORRI ORRI ORRI ORRI Javelina Pathers ORRI ORRI ORRI Javelina Pathores				
Compulsary Pool Interest Owner: Description: Tract: Interest: Yates Energy Corporation WI 4 3.153465% Colgate Production, LLC WI 4 16.666667% Merrion Oil & Gas Corporation ORRI 1 16.666667% Merrion Oil & Gas Corporation ORRI 1 16.666667% Alexander Oil and Gas, LLC ORRI ORRI 1 DASCO Energy Corporation ORRI ORRI DASCO Energy Corporation ORRI ORRI Powder Horn Investments, LLC ORRI ORRI Watson Oil and Gas, LLC ORRI ORRI Underwood, LLC ORRI ORRI Watson Oil and Gas, LLC ORRI ORRI Underwood, LLC ORRI ORRI Delmar Hudson Lewis, Trustee of the ORRI ORRI Delmar Hudson Lewis, Living Trust ul/ta ORRI ORRI Javelina Partners ORRI ORRI Javelina Partners ORRI ORRI Ard Oil, Ltd. ORRI ORRI				
Yates Energy Corporation WI 4 3.153465% Colgate Production, LLC WI 4 16.666667% Merrion Oil & Gas Corporation ORRI 16.666667% Lynx Petroleum Consultants, Inc. ORRI Alexander Oil and Gas, LLC ORRI Alexander Oil and Gas, LLC ORRI ORRI Ocpe Properties, LLC ORRI DASCO Energy Corporation ORRI ORRI ORRI Powder Horn Investments, LLC ORRI ORRI Powder Horn Investments, LLC ORRI ORRI Underwood, LLC ORRI Underwood, LLC ORRI W&C Oil Properties, LLC ORRI ORRI Underwood, LLC ORRI Underwood, LLC ORRI ORRI Ourse Song Song Song Song Song Song Song Song				1
Colgate Production, LLC WI 4 16.666667% Merrion Oil & Gas Corporation ORRI Lynx Petroleum Consultants, Inc. ORRI Alexander Oil and Gas, LLC ORRI Hal Brunson ORRI DASCO Energy Corporation ORRI Powder Horn Investments, LLC ORRI Powder Horn Investments, LLC ORRI Underwood, LLC ORRI W&C Oil Properties, LLC ORRI Watson Oil and Gas, LLC ORRI Watson Oil and Gas, LLC ORRI Watson Oil and Gas, LLC ORRI Underwood, LLC ORRI Watson Oil and Gas, LLC ORRI Delmar Hudson Lewis, Trustee of the ORRI Delmar Hudson Lewis, Trustee of the ORRI Delmar Hudson Lewis, Trustee of the ORRI Zorro Partners, Ltd. ORRI Ard Oil, Ltd. ORRI Ard Oil, Ltd. ORRI Frost Bank, Trustee of the Josephine T. ORRI Hudson Testamentary Trust f/b/o J. Terrell Compound Properties ORRI Para Guthrie, Truste of the Guthrie Family ORRI Para Bac Poyalties ORRI Penasco Petroleum, LLC ORRI Barbe Development, LLC ORRI Barbe Development, LLC <t< th=""><th></th><th></th><th></th><th></th></t<>				
Merrion Oil & Gas Corporation ORRI Lynx Petroleum Consultants, Inc. ORRI Alexander Oil and Gas, LLC ORRI Hal Brunson ORRI DASCO Energy Corporation ORRI DASCO Energy Corporation ORRI Powder Horn Investments, LLC ORRI Powder Horn Investments, LLC ORRI Image: Corporation ORRI Watson Oil and Gas, LLC ORRI Underwood, LLC ORRI Watson Oil and Gas, LLC ORRI Watson Oil and Gas, LLC ORRI Watson Oil and Gas, LLC ORRI Underwood, LLC ORRI Watson Oil and Gas, LLC ORRI Delmar Hudson Lewis, Trustee of Lindy's ORRI Living Trust ut/a dated July 8, 1994 ORRI Delmar Hudson Lewis, Trustee of the ORRI Delmar Hudson Lewis, Struste of ORRI ORRI Zorro Partners, Ltd. ORRI Javelina Partners ORRI Hudson Testamentary Trust (<i>tholo</i>). Terrell ORRI Compound Properties ORRI Pat Guthrie, Trustee of the Guthrie Family ORRI				
Lynx Petroleum Consultants, Inc. ORRI Alexander Oil and Gas, LLC ORRI Hal Brunson ORRI Cope Properties, LLC ORRI DASCO Energy Corporation ORRI Fonay Oil & Gas, LLC ORRI Powder Horn Investments, LLC ORRI Powder Horn Investments, LLC ORRI Underwood, LLC ORRI Underwood, LLC ORRI W&C Oil Properties, LLC ORRI Watson Oil and Gas, LLC ORRI Watson Oil and Gas, LLC ORRI Elving Trust u//a dated July 8, 1994 ORRI Delmar Hudson Lewis, Trustee of the ORRI Delmar Hudson Lewis, Trustee of the ORRI Javelina Partners ORRI Javelina Partners ORRI Javelina Partners ORRI Ard Oil, Ltd. ORRI Pat Guthrie, Trustee of the Josephine T. ORRI Hudson Truste of the Guthrie Family ORRI Pat Guthrie, Trustee of the Guthrie Family ORRI Panage Corpopund Properties ORRI Penasco Petroleum, LLC ORRI Roila R. Hinkle, I	· · · · · · · · · · · · · · · · · · ·		4	16.666667%
Alexander Oil and Gas, LLC ORRI Hal Brunson ORRI Cope Properties, LLC ORRI DASCO Energy Corporation ORRI Powder Horn Investments, LLC ORRI Powder Horn Investments, LLC ORRI Watson Oil as Gas, LLC ORRI Underwood, LLC ORRI Watson Oil and Gas, LLC ORRI Watson Oil and Gas, LLC ORRI Watson Oil and Gas, LLC ORRI Delmar Hudson, Trustee of Lindy's ORRI Living Trust ut/ta dated July 8, 1994 ORRI Delmar Hudson Lewis, Trustee of the ORRI Delmar Hudson Lewis Living Trust ut/ta ORRI dated September 9, 2002 Moore & Shelton Company, Ltd. ORRI Javelina Partners ORRI Javelina Partners ORRI Ard Oil, Ltd. ORRI Pat Guthrie, Trustee of the Guthrie Family ORRI Penasco Petroleum, LLC ORRI Penasco Petroleum, LLC ORRI Rola R. Hinkle, III ORRI Barbe Development, LLC ORRI Rola R. Hinkle, III ORRI				
Hal Brunson ORRI Cope Properties, LLC ORRI DASCO Energy Corporation ORRI Fonay Oil & Gas, LLC ORRI Powder Horn Investments, LLC ORRI RR Resources Ltd. Co. ORRI Underwood, LLC ORRI W&C Oil Properties, LLC ORRI Watson Oil and Gas, LLC ORRI Watson Oil and Gas, LLC ORRI Francis Hill Hudson, Trustee of Lindy's ORRI Living Trust u/t/a dated July 8, 1994 Oelmar Hudson Lewis, Trustee of the Delmar Hudson Lewis, Trustee of the ORRI Delmar Hudson Lewis, Iving Trust u/t/a dated September 9, 2002 ORRI Moore & Shelton Company, Ltd. ORRI Javelina Partners ORRI Javelina Partners ORRI Ard Oil, Ltd. ORRI Pat Guthrie, Trustee of the Josephine T. ORRI Pat Guthrie, Trustee of the Guthrie Family ORRI Pat Guthrie, Trustee of the Guthrie Family ORRI Penasco Petroleum, LLC ORRI Rola R. Hinkle, III ORRI Barbe Development, LLC ORRI Roha Rabe				
Cope Properties, LLC ORRI DASCO Energy Corporation ORRI Fonay Oil & Gas, LLC ORRI Powder Horn Investments, LLC ORRI RR Resources Ltd. Co. ORRI Underwood, LLC ORRI W&C Oil Properties, LLC ORRI Watson Oil and Gas, LLC ORRI Watson Oil and Gas, LLC ORRI Francis Hill Hudson, Trustee of Lindy's ORRI Delmar Hudson Lewis, Trustee of the ORRI Delmar Hudson Lewis, Trustee of the ORRI Delmar Hudson Lewis, Ltd. ORRI Zorro Partners, Ltd. ORRI Javelina Partners ORRI Javelina Partners ORRI Ard Oil, Ltd. ORRI Frost Bank, Trustee of the Guthrie Family ORRI Pat Guthrie, Trustee of the Guthrie Family ORRI Patage Royalties ORRI Penasco Petroleum, LLC ORRI Penasco Petroleum, LLC ORRI Rolla R. Hinkle, III ORRI Barbe Development, LLC ORRI Chad Barbe ORRI The Toles Company ORRI <				
DASCO Energy Corporation ORRI Fonay Oil & Gas, LLC ORRI Powder Horn Investments, LLC ORRI R Resources Ltd. Co. ORRI Underwood, LLC ORRI W&C Oil Properties, LLC ORRI Watson Oil and Gas, LLC ORRI Watson Oil and Gas, LLC ORRI Iving Trust ut/a dated July 8, 1994 ORRI Delmar Hudson Lewis, Trustee of the ORRI Javelina Partners ORRI Javelina Partners ORRI Javelina Partners ORRI Hudson Testamentary Trust f/b/o J. Terrell ORRI Compound Properties ORRI Pat Guthrie, Trustee of the Guthrie Family ORRI Penasco Petroleum, LLC ORRI Penasco Petroleum, LLC ORRI Rolla R. Hinkle, III ORRI Barbe Development, LLC ORRI Chad Barbe ORRI The T				
Fonay Oil & Gas, LLC ORRI Powder Horn Investments, LLC ORRI RR Resources Ltd. Co. ORRI Underwood, LLC ORRI W&C Oil Properties, LLC ORRI Watson Oil and Gas, LLC ORRI Watson Oil and Gas, LLC ORRI Francis Hill Hudson, Trustee of Lindy's ORRI Living Trust u/t/a dated July 8, 1994 Oelmar Hudson Lewis, Trustee of the Delmar Hudson Lewis, Trustee of the ORRI Delmar Hudson Lewis, Trustee of the ORRI Javelina Partners ORRI Zorro Partners, Ltd. ORRI Javelina Partners ORRI Ard Oil, Ltd. ORRI Frost Bank, Trustee of the Josephine T. ORRI Hudson Testamentary Trust f/b/o J. Terrell Ormpound Properties Compound Properties ORRI Pat Guthrie, Trustee of the Guthrie Family ORRI Penasco Petroleum, LLC ORRI Rolla R. Hinkle, III ORRI Barbe Development, LLC ORRI Chad Barbe ORRI The Toles Company ORRI Mark McClellan and Paula McClellan O				
Powder Horn Investments, LLC ORRI RR Resources Ltd. Co. ORRI Teaco Energy ORRI Underwood, LLC ORRI W&C Oil Properties, LLC ORRI Watson Oil and Gas, LLC ORRI Francis Hill Hudson, Trustee of Lindy's ORRI Living Trust u/t/a dated July 8, 1994 ORRI Delmar Hudson Lewis, Trustee of the ORRI Delmar Hudson Lewis, Trustee of the ORRI Delmar Hudson Lewis, Trustee of the ORRI Zorro Partners, Ltd. ORRI Zorro Partners, Ltd. ORRI Javelina Partners ORRI Hudson Testamentary Trust f/b/o J. Terrell ORRI Compound Properties ORRI Pat Guthrie, Trustee of the Guthrie Family ORRI Pat Guthrie, Trustee of the Guthrie Family ORRI Penasco Petroleum, LLC ORRI Rolla R. Hinkle, III ORRI Barbe Development, LLC ORRI Chad Barbe ORRI The Toles Company ORRI Mark McClellan and Paula McClellan ORRI Mark McClellan and Paula McClellan ORRI </td <td></td> <td>ORRI</td> <td></td> <td></td>		ORRI		
RR Resources Ltd. Co. ORRI Teaco Energy ORRI Underwood, LLC ORRI W&C Oil Properties, LLC ORRI Watson Oil and Gas, LLC ORRI Francis Hill Hudson, Trustee of Lindy's ORRI Living Trust u/t/a dated July 8, 1994 ORRI Delmar Hudson Lewis, Trustee of the ORRI Delmar Hudson Lewis, Trustee of the ORRI Delmar Hudson Lewis, Iving Trust u/t/a dated September 9, 2002 Moore & Shelton Company, Ltd. ORRI Zorro Partners, Ltd. ORRI Javelina Partners ORRI Ard Oil, Ltd. ORRI Frost Bank, Trustee of the Josephine T. ORRI Hudson Testamentary Trust f/b/o J. Terrell ORRI Compound Properties ORRI Pat Guthrie, Trustee of the Guthrie Family ORRI Penasco Petroleum, LLC ORRI Rolla R. Hinkle, III ORRI Barbe Development, LLC ORRI Chad Barbe ORRI The Toles Company ORRI Mark McClellan and Paula McClellan ORRI Mark McClellan and Paula McClellan ORR		ORRI		
Teaco EnergyORRIUnderwood, LLCORRIW&C Oil Properties, LLCORRIWatson Oil and Gas, LLCORRIFrancis Hill Hudson, Trustee of Lindy'sORRILiving Trust u/t/a dated July 8, 1994Oelmar Hudson Lewis, Trustee of theDelmar Hudson Lewis, Trustee of theORRIDelmar Hudson Lewis, Trustee of theORRIDelmar Hudson Lewis, Trustee of theORRIJavelina PattnersORRIZorro Partners, Ltd.ORRIJavelina PartnersORRIArd Oil, Ltd.ORRIFrost Bank, Trustee of the Josephine T.ORRIHudson Testamentary Trust f/b/o J. TerrellORRIPat Guthrie, Trustee of the Guthrie FamilyORRIPat Guthrie, Trustee of the Guthrie FamilyORRIPat Guthrie, Trustee of the Guthrie FamilyORRIRolla R. Hinkle, IIIORRIRolla R. Hinkle, IIIORRIChad BarbeORRIMark McClellan and Paula McClellanORRIPegasus Resources, LLCORRIWest Bend Energy Partners, LLCORRISMP Sidecar Titan Mineral Holdings, LPORRI	Powder Horn Investments, LLC	ORRI		
Underwood, LLCORRIW&C Oil Properties, LLCORRIWatson Oil and Gas, LLCORRIFrancis Hill Hudson, Trustee of Lindy'sORRILiving Trust ut/ta dated July 8, 1994ORRIDelmar Hudson Lewis, Trustee of the Delmar Hudson Lewis, Truste of the dated September 9, 2002ORRIMoore & Shelton Company, Ltd.ORRIZorro Partners, Ltd.ORRIJavelina PartnersORRIArd Oil, Ltd.ORRIFrost Bank, Trustee of the Josephine T. Hudson Testamentary Trust f/b/o J. TerrellCompound PropertiesORRIPat Guthrie, Trustee of the Guthrie Family Trust dated July 12, 1993ORRIB&G RoyaltiesORRIPenasco Petroleum, LLCORRIRolla R. Hinkle, IIIORRIChad BarbeORRIMark McClellan and Paula McClellanORRIPegasus Resources, LLCORRIWest Bend Energy Partners, LLCORRISMP Sidecar Titan Mineral Holdings, LPORRI	RR Resources Ltd. Co.	ORRI		
W&C Oil Properties, LLC ORRI Watson Oil and Gas, LLC ORRI Francis Hill Hudson, Trustee of Lindy's ORRI Living Trust u/t/a dated July 8, 1994 ORRI Delmar Hudson Lewis, Trustee of the ORRI Delmar Hudson Lewis, Trustee of the ORRI Delmar Hudson Lewis, Trustee of the ORRI dated September 9, 2002 Moore & Shelton Company, Ltd. ORRI Zorro Partners, Ltd. ORRI Javelina Partners ORRI Ard Oil, Ltd. ORRI Frost Bank, Trustee of the Josephine T. ORRI Hudson Testamentary Trust f/b/o J. Terrell ORRI Compound Properties ORRI Pat Guthrie, Trustee of the Guthrie Family ORRI Trust dated July 12, 1993 ORRI Penasco Petroleum, LLC ORRI Rolla R. Hinkle, III ORRI Rolla R. Hinkle, III ORRI Chad Barbe ORRI The Toles Company ORRI Mark McClellan and Paula McClellan ORRI Pegasus Resources, LLC ORRI West Bend Energy Partners, LLC ORRI West Ben	Teaco Energy	ORRI		
Watson Oil and Gas, LLC ORRI Francis Hill Hudson, Trustee of Lindy's ORRI Living Trust u/t/a dated July 8, 1994 ORRI Delmar Hudson Lewis, Trustee of the ORRI Delmar Hudson Lewis Living Trust u/t/a dated September 9, 2002 Moore & Shelton Company, Ltd. ORRI Zorro Partners, Ltd. ORRI Javelina Partners ORRI Ard Oil, Ltd. ORRI Frost Bank, Trustee of the Josephine T. ORRI Hudson Testamentary Trust f/b/o J. Terrell ORRI Compound Properties ORRI Pat Guthrie, Trustee of the Guthrie Family ORRI Trust dated July 12, 1993 B&G Royalties B&G Royalties ORRI Penasco Petroleum, LLC ORRI Rolla R. Hinkle, III ORRI Chad Barbe ORRI The Toles Company ORRI Mark McClellan and Paula McClellan ORRI Pegasus Resources, LLC ORRI West Bend Energy Partners, LLC ORRI SMP Sidecar Titan Mineral Holdings, LP ORRI	Underwood, LLC	ORRI		
Francis Hill Hudson, Trustee of Lindy's Living Trust u/t/a dated July 8, 1994ORRIDelmar Hudson Lewis, Trustee of the Delmar Hudson Lewis Living Trust u/t/a dated September 9, 2002ORRIMoore & Shelton Company, Ltd.ORRIZorro Partners, Ltd.ORRIJavelina PartnersORRIArd Oil, Ltd.ORRIFrost Bank, Trustee of the Josephine T. Hudson Testamentary Trust f/b/o J. TerrellORRICompound PropertiesORRIPat Guthrie, Trustee of the Guthrie Family Trust dated July 12, 1993ORRIPenasco Petroleum, LLCORRIRolla R. Hinkle, IIIORRIBarbe Development, LLCORRIChad BarbeORRIMark McClellan and Paula McClellanORRIMark McClellan and Paula McClellanORRIWest Bend Energy Partners, LLCORRIWest Bend Energy Partners, LLCORRISMP Sidecar Titan Mineral Holdings, LPORRI	W&C Oil Properties, LLC	ORRI		
Living Trust u/t/a dated July 8, 1994Delmar Hudson Lewis, Trustee of the Delmar Hudson Lewis Living Trust u/t/a dated September 9, 2002ORRIMoore & Shelton Company, Ltd.ORRIZorro Partners, Ltd.ORRIJavelina PartnersORRIArd Oil, Ltd.ORRIFrost Bank, Trustee of the Josephine T. Hudson Testamentary Trust f/b/o J. TerrellCompound PropertiesORRIPat Guthrie, Trustee of the Guthrie Family Trust dated July 12, 1993B&G RoyaltiesORRIPenasco Petroleum, LLCORRIRolla R. Hinkle, IIIORRIChad BarbeORRIThe Toles CompanyORRIMark McClellan and Paula McClellanORRIPegasus Resources, LLCORRIWest Bend Energy Partners, LLCORRISMP Sidecar Titan Mineral Holdings, LPORRI	Watson Oil and Gas, LLC	ORRI		
Delmar Hudson Lewis, Trustee of the Delmar Hudson Lewis Living Trust u/t/a dated September 9, 2002ORRIMoore & Shelton Company, Ltd.ORRIZorro Partners, Ltd.ORRIJavelina PartnersORRIArd Oil, Ltd.ORRIFrost Bank, Trustee of the Josephine T. Hudson Testamentary Trust f/b/o J. TerrellORRICompound PropertiesORRIPat Guthrie, Trustee of the Guthrie Family Trust dated July 12, 1993ORRIPat Guthrie, Trustee of the Guthrie Family Trust dated July 12, 1993ORRIB&G RoyaltiesORRIPenasco Petroleum, LLCORRIBarbe Development, LLCORRIChad BarbeORRIThe Toles CompanyORRIMark McClellan and Paula McClellanORRIPeagaus Resources, LLCORRIWest Bend Energy Partners, LLCORRISMP Sidecar Titan Mineral Holdings, LPORRI	Francis Hill Hudson, Trustee of Lindy's	ORRI		
Delmar Hudson Lewis Living Trust u/t/a dated September 9, 2002Moore & Shelton Company, Ltd.ORRIZorro Partners, Ltd.ORRIJavelina PartnersORRIArd Oil, Ltd.ORRIFrost Bank, Trustee of the Josephine T. Hudson Testamentary Trust f/b/o J. TerrellORRICompound PropertiesORRIPat Guthrie, Trustee of the Guthrie Family Trust dated July 12, 1993ORRIB&G RoyaltiesORRIPenasco Petroleum, LLCORRIRolla R. Hinkle, IIIORRIBarbe Development, LLCORRIChad BarbeORRIThe Toles CompanyORRIMark McClellan and Paula McClellanORRIPegasus Resources, LLCORRIWest Bend Energy Partners, LLCORRISMP Sidecar Titan Mineral Holdings, LPORRI	Living Trust u/t/a dated July 8, 1994			
dated September 9, 2002Moore & Shelton Company, Ltd.ORRIZorro Partners, Ltd.ORRIJavelina PartnersORRIArd Oil, Ltd.ORRIFrost Bank, Trustee of the Josephine T. Hudson Testamentary Trust f/b/o J. TerrellORRICompound PropertiesORRIPat Guthrie, Trustee of the Guthrie Family Trust dated July 12, 1993ORRIB&G RoyaltiesORRIPenasco Petroleum, LLCORRIRolla R. Hinkle, IIIORRIBarbe Development, LLCORRIChad BarbeORRIThe Toles CompanyORRIMark McClellan and Paula McClellanORRIPegasus Resources, LLCORRIWest Bend Energy Partners, LLCORRISMP Sidecar Titan Mineral Holdings, LPORRI	Delmar Hudson Lewis, Trustee of the	ORRI		
Moore & Shelton Company, Ltd.ORRIZorro Partners, Ltd.ORRIJavelina PartnersORRIArd Oil, Ltd.ORRIFrost Bank, Trustee of the Josephine T.ORRIHudson Testamentary Trust f/b/o J. TerrellORRICompound PropertiesORRIPat Guthrie, Trustee of the Guthrie Family Trust dated July 12, 1993ORRIB&G RoyaltiesORRIPenasco Petroleum, LLCORRIRolla R. Hinkle, IIIORRIBarbe Development, LLCORRIChad BarbeORRIThe Toles CompanyORRIMark McClellan and Paula McClellanORRIPegasus Resources, LLCORRIWest Bend Energy Partners, LLCORRISMP Sidecar Titan Mineral Holdings, LPORRI	Delmar Hudson Lewis Living Trust u/t/a			
Zorro Partners, Ltd.ORRIJavelina PartnersORRIArd Oil, Ltd.ORRIFrost Bank, Trustee of the Josephine T. Hudson Testamentary Trust f/b/o J. TerrellORRICompound PropertiesORRIPat Guthrie, Trustee of the Guthrie Family Trust dated July 12, 1993ORRIB&G RoyaltiesORRIPenasco Petroleum, LLCORRIRolla R. Hinkle, IIIORRIBarbe Development, LLCORRIChad BarbeORRIThe Toles CompanyORRIMark McClellan and Paula McClellanORRIPegasus Resources, LLCORRIWest Bend Energy Partners, LLCORRISMP Sidecar Titan Mineral Holdings, LPORRI	dated September 9, 2002			
Javelina PartnersORRIArd Oil, Ltd.ORRIFrost Bank, Trustee of the Josephine T. Hudson Testamentary Trust f/b/o J. TerrellORRICompound PropertiesORRIPat Guthrie, Trustee of the Guthrie Family Trust dated July 12, 1993ORRIB&G RoyaltiesORRIPenasco Petroleum, LLCORRIRolla R. Hinkle, IIIORRIBarbe Development, LLCORRIChad BarbeORRIThe Toles CompanyORRIMark McClellan and Paula McClellanORRIPegasus Resources, LLCORRIWest Bend Energy Partners, LLCORRISMP Sidecar Titan Mineral Holdings, LPORRI	Moore & Shelton Company, Ltd.	ORRI		
Ard Oil, Ltd.ORRIFrost Bank, Trustee of the Josephine T. Hudson Testamentary Trust f/b/o J. TerrellORRICompound PropertiesORRIPat Guthrie, Trustee of the Guthrie Family Trust dated July 12, 1993ORRIB&G RoyaltiesORRIPenasco Petroleum, LLCORRIRolla R. Hinkle, IIIORRIBarbe Development, LLCORRIChad BarbeORRIThe Toles CompanyORRIMark McClellan and Paula McClellanORRIPegasus Resources, LLCORRIWest Bend Energy Partners, LLCORRISMP Sidecar Titan Mineral Holdings, LPORRI	Zorro Partners, Ltd.	ORRI		
Frost Bank, Trustee of the Josephine T. Hudson Testamentary Trust f/b/o J. TerrellORRICompound PropertiesORRIPat Guthrie, Trustee of the Guthrie Family Trust dated July 12, 1993ORRIB&G RoyaltiesORRIPenasco Petroleum, LLCORRIRolla R. Hinkle, IIIORRIBarbe Development, LLCORRIChad BarbeORRIThe Toles CompanyORRIMark McClellan and Paula McClellanORRIPegasus Resources, LLCORRIWest Bend Energy Partners, LLCORRISMP Sidecar Titan Mineral Holdings, LPORRI	Javelina Partners	ORRI		
Hudson Testamentary Trust f/b/o J. TerrellCompound PropertiesORRIPat Guthrie, Trustee of the Guthrie Family Trust dated July 12, 1993ORRIB&G RoyaltiesORRIPenasco Petroleum, LLCORRIRolla R. Hinkle, IIIORRIBarbe Development, LLCORRIChad BarbeORRIThe Toles CompanyORRIMark McClellan and Paula McClellanORRIPegasus Resources, LLCORRIWest Bend Energy Partners, LLCORRISMP Sidecar Titan Mineral Holdings, LPORRI	Ard Oil, Ltd.	ORRI		
Compound PropertiesORRIPat Guthrie, Trustee of the Guthrie Family Trust dated July 12, 1993ORRIB&G RoyaltiesORRIPenasco Petroleum, LLCORRIRolla R. Hinkle, IIIORRIBarbe Development, LLCORRIChad BarbeORRIThe Toles CompanyORRIMark McClellan and Paula McClellanORRIPegasus Resources, LLCORRIWest Bend Energy Partners, LLCORRISMP Sidecar Titan Mineral Holdings, LPORRI	Frost Bank, Trustee of the Josephine T.	ORRI		
Pat Guthrie, Trustee of the Guthrie Family Trust dated July 12, 1993ORRIB&G RoyaltiesORRIPenasco Petroleum, LLCORRIRolla R. Hinkle, IIIORRIBarbe Development, LLCORRIChad BarbeORRIThe Toles CompanyORRIMark McClellan and Paula McClellanORRIPegasus Resources, LLCORRIWest Bend Energy Partners, LLCORRISMP Sidecar Titan Mineral Holdings, LPORRI	Hudson Testamentary Trust f/b/o J. Terrell			
Pat Guthrie, Trustee of the Guthrie Family Trust dated July 12, 1993ORRIB&G RoyaltiesORRIPenasco Petroleum, LLCORRIRolla R. Hinkle, IIIORRIBarbe Development, LLCORRIChad BarbeORRIThe Toles CompanyORRIMark McClellan and Paula McClellanORRIPegasus Resources, LLCORRIWest Bend Energy Partners, LLCORRISMP Sidecar Titan Mineral Holdings, LPORRI	Compound Properties	ORRI		
Trust dated July 12, 1993B&G RoyaltiesORRIPenasco Petroleum, LLCORRIRolla R. Hinkle, IIIORRIBarbe Development, LLCORRIChad BarbeORRIThe Toles CompanyORRIMark McClellan and Paula McClellanORRIPegasus Resources, LLCORRIWest Bend Energy Partners, LLCORRISMP Sidecar Titan Mineral Holdings, LPORRI		ORRI		
B&G RoyaltiesORRIPenasco Petroleum, LLCORRIRolla R. Hinkle, IIIORRIBarbe Development, LLCORRIChad BarbeORRIThe Toles CompanyORRIMark McClellan and Paula McClellanORRIPegasus Resources, LLCORRIWest Bend Energy Partners, LLCORRISMP Sidecar Titan Mineral Holdings, LPORRI				
Rolla R. Hinkle, IIIORRIBarbe Development, LLCORRIChad BarbeORRIThe Toles CompanyORRIMark McClellan and Paula McClellanORRIPegasus Resources, LLCORRIWest Bend Energy Partners, LLCORRISMP Sidecar Titan Mineral Holdings, LPORRI		ORRI		
Barbe Development, LLCORRIChad BarbeORRIThe Toles CompanyORRIMark McClellan and Paula McClellanORRIPegasus Resources, LLCORRIWest Bend Energy Partners, LLCORRISMP Sidecar Titan Mineral Holdings, LPORRI	Penasco Petroleum, LLC	ORRI		
Chad BarbeORRIThe Toles CompanyORRIMark McClellan and Paula McClellanORRIPegasus Resources, LLCORRIWest Bend Energy Partners, LLCORRISMP Sidecar Titan Mineral Holdings, LPORRI	Rolla R. Hinkle, III	ORRI		
Chad BarbeORRIThe Toles CompanyORRIMark McClellan and Paula McClellanORRIPegasus Resources, LLCORRIWest Bend Energy Partners, LLCORRISMP Sidecar Titan Mineral Holdings, LPORRI	Barbe Development, LLC	ORRI		
Mark McClellan and Paula McClellanORRIPegasus Resources, LLCORRIWest Bend Energy Partners, LLCORRISMP Sidecar Titan Mineral Holdings, LPORRI	Chad Barbe	ORRI		
Mark McClellan and Paula McClellanORRIPegasus Resources, LLCORRIWest Bend Energy Partners, LLCORRISMP Sidecar Titan Mineral Holdings, LPORRI	The Toles Company	ORRI		
West Bend Energy Partners, LLCORRISMP Sidecar Titan Mineral Holdings, LPORRI		ORRI		
West Bend Energy Partners, LLCORRISMP Sidecar Titan Mineral Holdings, LPORRI	Pegasus Resources, LLC	ORRI		
SMP Sidecar Titan Mineral Holdings, LP ORRI				
	SMP Titan Mineral Holdings, LP	ORRI		

NOTE: All parties listed under "Compulsory Pool Interest Owner" are being pooled.

BEFORE THE OIL CONSERVATION DIVISION Santa Fe, New Mexico Exhibit No. C-3 Submitted by: MRC Permian Company Hearing Date: September 7, 2023 Case No. 23753

.

MSH Family Real Estate Partnership II, LLC	ORRI
······	_
SMP Titan Flex, LP	ORRI
XTO Delaware Basin, LLC	ORRI
CTV-SRB II BPEOR NM, LLC	ORRI
CTV-SRB I BPEOR NM, LLC	ORRI
CTV-CTAM BPEOR NM, LLC	ORRI
CTV-LMB II BPEOR NM, LLC	ORRI
CTV-LMB I BPEOR NM, LLC	ORRI
Francis Hill Hudson, Trustee of Lindy's	Record Title
Living Trust u/t/a dated July 8, 1994	
Delmar Hudson Lewis, Trustee of the	Record Title
Delmar Hudson Lewis Living Trust u/t/a	
dated September 9, 2002	
Moore & Shelton Company, Ltd.	Record Title
Zorro Partners, Ltd.	Record Title
Javelina Partners	Record Title
Ard Oil, Ltd.	Record Title
Frost Bank, Trustee of the Josephine T.	Record Title
Hudson Testamentary Trust f/b/o J. Terrell	
Trigg Oil & Gas Limited Partnership	Record Title

Received by OCD: 9/5/2023 10:32:27 AM

Page 20 of 41

•

Exhibit C-4

Released to Imaging: 9/5/2023 11:26:37 AM

Matador Production Company

One Lincoln Centre • 5400 LBJ Freeway • Suite 1500 • Dallas, Texas 75240 Cell 806.282.6846 • Office 972.619.4336 • Fax 972-371-5201 hawks.holder@matadorresources.com

Hawks Holder Landman

July 25, 2023

VIA CERTIFIED RETURN RECEIPT MAIL

Colgate Production, LLC 300 N. Marienfeld St., Suite 1000 Midland, TX 79701

Re: Alyson 3332 Fed Com #121H, #122H, #123H, #124H, #201H, #202H, #203H & #204H (the "Wells") Participation Proposal Sections 33 & 32, Township 20 South, Range 30 East Eddy County, New Mexico

Dear Sir/Madam:

MRC Permian Company ("MRC") proposes the drilling of Matador Production Company's Alyson 3332 Fed Com #121H, Alyson 3332 Fed Com #122H, Alyson 3332 Fed Com #123H, Alyson 3332 Fed Com #124H, Alyson 3332 Fed Com #201H, Alyson 3332 Fed Com #202H, Alyson 3332 Fed Com #203H & Alyson 3332 Fed Com #204H wells, located in Sections 33 & 32, Township 20 South, Range 30 East, Eddy County, New Mexico.

In connection with the above, please note the following:

- The estimated cost of drilling, testing, completing, and equipping of each Well is itemized on the eight (8) enclosed Authority for Expenditures ("AFE") dated May 31, 2023.
- Alyson 3332 Fed Com #121H: to be drilled from a legal location with a proposed surface hole location located in the NE/4NE/4 of Section 33-20S-30E, a proposed first take point located at 660' FNL and 100' FEL of Section 33-20S-30E, and a proposed last take point located at 660' FNL and 2,638' FEL of Section 32-20S-30E. The Well will have a targeted interval within the Bone Spring formation and will be drilled horizontally in the Bone Spring (~8,740' TVD) to a Measured Depth of approximately 16,164'.
- Alyson 3332 Fed Com #122H: to be drilled from a legal location with a proposed surface hole location located in the NE/4NE/4 of Section 33-20S-30E, a proposed first take point located at 1,980' FNL and 100' FEL of Section 33-20S-30E, and a proposed last take point located at 1,980' FNL and 2,638' FEL of Section 32-20S-30E. The Well will have a targeted interval within the Bone Spring formation and will be drilled horizontally in the Bone Spring (~8,740' TVD) to a Measured Depth of approximately 16,164'.
- Alyson 3332 Fed Com #123H: to be drilled from a legal location with a proposed surface hole location located in the NE/4NE/4 of Section 33-20S-30E, a proposed first take point located at 1,980' FSL and 100' FEL of Section 33-20S-30E, and a proposed last take point located at 1,980' FNL and 2,638' FEL of Section 32-20S-30E. The Well will have a targeted interval within the Bone Spring formation and will be drilled horizontally in the Bone Spring (~8,740' TVD) to a Measured Depth of approximately 16,164'.

- Alyson 3332 Fed Com #124H: to be drilled from a legal location with a proposed surface hole location located in the NE/4NE/4 of Section 33-20S-30E, a proposed first take point located at 660' FSL and 100' FEL of Section 33-20S-30E, and a proposed last take point located at 660' FSL and 2,638' FEL of Section 32-20S-30E. The Well will have a targeted interval within the Bone Spring formation and will be drilled horizontally in the Bone Spring (~8,740' TVD) to a Measured Depth of approximately 16,164'.
- Alyson 3332 Fed Com #201H: to be drilled from a legal location with a proposed surface hole location located in the NE/4NE/4 of Section 33-20S-30E, a proposed first take point located at 660' FNL and 100' FEL of Section 33-20S-30E, and a proposed last take point located at 660' FNL and 2,638' FEL of Section 32-20S-30E. The Well will have a targeted interval within the Wolfcamp formation and will be drilled horizontally in the Wolfcamp (~10,070' TVD) to a Measured Depth of approximately 17,512'.
- Alyson 3332 Fed Com #202H: to be drilled from a legal location with a proposed surface hole location located in the NE/4NE/4 of Section 33-20S-30E, a proposed first take point located at 1,980' FNL and 100' FEL of Section 33-20S-30E, and a proposed last take point located at 1,980' FNL and 2,638' FEL of Section 32-20S-30E. The Well will have a targeted interval within the Wolfcamp formation and will be drilled horizontally in the Wolfcamp (~10,070' TVD) to a Measured Depth of approximately 17,512'.
- Alyson 3332 Fed Com #203H: to be drilled from a legal location with a proposed surface hole location located in the NE/4NE/4 of Section 33-20S-30E, a proposed first take point located at 1,980' FSL and 100' FEL of Section 33-20S-30E, and a proposed last take point located at 1,980' FNL and 2,638' FEL of Section 32-20S-30E. The Well will have a targeted interval within the Wolfcamp formation and will be drilled horizontally in the Wolfcamp (~10,070' TVD) to a Measured Depth of approximately 17,512'.
- Alyson 3332 Fed Com #204H: to be drilled from a legal location with a proposed surface hole location located in the NE/4NE/4 of Section 33-20S-30E, a proposed first take point located at 660' FSL and 100' FEL of Section 33-20S-30E, and a proposed last take point located at 660' FSL and 2,638' FEL of Section 32-20S-30E. The Well will have a targeted interval within the Wolfcamp formation and will be drilled horizontally in the Wolfcamp (~10,070' TVD) to a Measured Depth of approximately 17,512'.

MRC reserves the right to modify the locations and drilling plans described above in order to address topography, cultural or environmental concerns, among other reasons. MRC will advise you of any such modifications.

MRC requests that you indicate your election to participate in the drilling and completion of the Wells in the space provided below, sign and return one (1) copy of this letter to the undersigned.

MRC is proposing to drill the Wells under the terms of the modified 1989 AAPL form of Operating Agreement, which will be provided at a later date, and has the following general provisions:

- 100/300/300 Non-consenting penalty
- \$8,000/\$800 Drilling and Producing rate
- Matador Production Company named as Operator

If your election is to participate in the drilling and completion of the Wells, please sign and return a copy of the enclosed AFEs within thirty (30) days of receipt of this notice. Please be aware that the enclosed AFEs are only an estimate of costs to be incurred and by electing to participate in the Wells, each working interest owner shall be responsible for its proportionate share of all costs incurred.

Received by OCD: 9/5/2023 10:32:27 AM

.

Thank you for your consideration of this proposal. Please contact me if you have any questions.

Sincerely,

MRC PERMIAN COMPANY

let,

Hawks Holder

Colgate Production, LLC hereby elects to:

Participate for its proportionate share of the costs detailed in the enclosed AFE associated with Matador Production Company's Alyson 3332 Fed Com #121H well. Not to participate in the Alyson 3332 Fed Com #121H
Participate for its proportionate share of the costs detailed in the enclosed AFE associated with Matador Production Company's Alyson 3332 Fed Com #122H well. Not to participate in the Alyson 3332 Fed Com #122H
Participate for its proportionate share of the costs detailed in the enclosed AFE associated with Matador Production Company's Alyson 3332 Fed Com #123H well. Not to participate in the Alyson 3332 Fed Com #123H
Participate for its proportionate share of the costs detailed in the enclosed AFE associated with Matador Production Company's Alyson 3332 Fed Com #124H well. Not to participate in the Alyson 3332 Fed Com #124H
Participate for its proportionate share of the costs detailed in the enclosed AFE associated with Matador Production Company's Alyson 3332 Fed Com #201H well. Not to participate in the Alyson 3332 Fed Com #201H
Participate for its proportionate share of the costs detailed in the enclosed AFE associated with Matador Production Company's Alyson 3332 Fed Com #202H well. Not to participate in the Alyson 3332 Fed Com #202H
Participate for its proportionate share of the costs detailed in the enclosed AFE associated with Matador Production Company's Alyson 3332 Fed Com #203H well. Not to participate in the Alyson 3332 Fed Com #203H
Participate for its proportionate share of the costs detailed in the enclosed AFE associated with Matador Production Company's Alyson 3332 Fed Com #204H well. Not to participate in the Alyson 3332 Fed Com #204H
Colgate Production, LLC
By:
Title:
Date:
Contact Number:

MATADOR PRODUCTION COMPANY

ONE LINCOLN CENTRE • 5400 LBJ FREEWAY • SUITE 1500 • DALLAS, TEXAS 75240 Phone (972) 371-5200 • Fax (972) 371-5201

ESTIMATE OF COSTS AND AUTHORIZATION FOR EXPENDITURE					
DATE:	May 31, 2023	AFE NO.:			
WELL NAME:	Alyson 3332 Fed Com 204H	FIELD:			
LOCATION:	Sections 33 & 32, T20S-R30E	MD/TVD:	17,512/10,070		
COUNTY/STATE:	Eddy County, New Mexico	LATERAL LENGTH:	7,232'		
MRC WI:			-		
GEOLOGIC TARGET:	Wolfcamp A				
REMARKS:	Drill, complete and equip a horizontal Wolfcamp A well				

	DRILLING	COMPLETION	PRODUCTION		TOTAL
INTANGIBLE COSTS	COSTS	COSTS	COSTS	FACILITY COSTS	COSTS
Land / Legal / Regulatory \$\$	25,000	\$	\$ 10,000	5 10,000	\$ 45,000
Location, Surveys & Damages	132,500	13,000	15,000	20,000	180,500
Drilling	866,559				866,559
Cementing & Float Equip	357,500			1	357,500
ogging / Formation Evaluation	5e	3,760	3,000		6,780
Flowback - Labor			19,160		19,160
Flowback - Surface Rentals			128,100	S	126,100
Flowback - Rental Living Quarters					
Mud Logging	21,100				21,100
Mud Circulation System	\$9,000				89,000
Mud & Chemicals	281,450	53,900	21,500		356,850
Mud / Wastewater Disposal	150,000			1,000	151,000
Freight / Transportation	25,000	37,675		-	62,675
Rig Supervision / Engineering	118,800	B3.820	10,000	3,600	216,220
Drill Bits	102,000				102.000
Drill Bit Purchase	a second second			· · · · ·	
Fuel & Pawer	164,340	356.691		-	521,031
Water	92,500	590,625	3,000	1,000	687,125
Drig & Completion Overhead	11,000			-	11,000
Plugging & Abandonment					
Directional Drilling, Surveys	264,036				264,036
Completion Unit, Swab, CTU	5 4	154,000	9,000		163,000
Perforating, Wireline, Slickline		125.851		÷	125,861
High Pressure Pump Truck		92,400	5,000		98,400
Stimulation		1,925,785		-	1,925,785
Stimulation Flowback & Disp		17,050	112,500		129,550
nsurance	7,390				7,390
abor	167,000	63,800	15,000	5,000	250,800
Rental - Surface Equipment	103.620	273,389	10,000	5,000	392,209
Rental - Downhole Equipment	159,000	94,600		*	253,600
Rental - Living Quarters	46,680	37,164	· · ·	5,000	88,844
Contingency	95,540	205.850	36,025	5,060	342,476
Operations Center	19,000				19,000
TOTAL INTANGIBLES >	3,299,216	4,129,390	396,285	55,650	7,880,562

TANGIBLE COSTS		DRILLING COSTS	COMPLETION	PRODUC COS		FACILITY COSTS	TOTAL COSTS
Surface Casing	5	103,184	\$	\$		\$	\$ 103,184
Intermediate Casing	-	160,505	-	-			160,505
Drilling Liner	1	276,152	-				276,152
Production Casing	-	815,675					815,675
Production Liner	1		-				
Tubing	_			_	61,750		61,750
Wellhead	-	151,000	•	_	45,000		195,000
Packers, Liner Hangers			54,3	15	· · · · · · · · · · · · · · · · · · ·		54,346
Tanks						120,030	120,000
Production Vessels			-			189,700	189,700
Flow Lines						120,000	120,000
Rod string			-	_			
Artificial Lift Equipment	1				70.000	-	270,000
Compressor	-	<u> </u>	-		and the second second	20,833	20,833
Installation Costs	-					104,000	104,000
Surface Pumps				-	5,000	26,750	33,750
Non-controllable Surface	-	14				2,000	2,000
Non-controllable Downhole	-		-	-			
Downhole Pumps	5		-				
Measurement & Meter Installation	-)¥	-		10,000	113,500	123,500
Gas Conditioning / Dehydration							
Interconnecting Facility Piping	-		-			137,500	137,500
Gathering / Bulk Lines	-		-				
Valves, Dumps, Controllers	-		-	- 10 - 10		· · · · · · · · · · · · · · · · · · ·	
Tank / Facility Containment	-				24.0	17,500	17,500
Flare Stack			-			43,750	43,750
Electrical / Grounding	-		-	-	30,000	97,300	127,300
Communications / SCADA	-				6,000	16,250	22,250
Instrumentation / Safety						63,300	63,300
	AL TANGIBLES >	1,506,515	54,3	46	427,750	1,074,383	3,062,994
	TOTAL COSTS >	4,805,731	4,183,1	36	824,036	1,130,043	10,943,545

PREPARED BY MATADOR PRODUCTION COMPANY:

Drilling Engineer: FM Team Completions Engineer DM

-

4

Production Engineer: JB

Lead - WTX/NM	il M	
-	V WB	

MATADOR RESOURCES COMPANY APPROVAL:

Kecutive VP, Reservor/Asset		EVP - Operations
Executive VP, Legal	SVP Geoscience	
PresidentBG	-	
OPERATING PARTNER APPROVAL:		
OPERATING PARTNER APPROVAL: Company Name:	Working Interest (%):	Tax ID:
OPERATING PARTNER APPROVAL: Company Name: Signed by:	Working Interest (%): Date:	Tex ID:

et. Tuberg including expression your the NET may be default up to a part after the out has been sampled. In country, Pro NET, the Participant Is you to pay to provide a start out a start count entered, after a side is present as any pay to well. Participant and the pay after the pay that provide a start pay at the part of the pay to pay the pay of the part of the part of the pay of the pay of the pay of the part of the pay the pay of the pay o The scales are this APD are editioned to be and they not be considered as reflected on any one indicates, build, months, long-Araby processing and walk content outer the server of the apple and content on the processing of an arms, in an arms of the transfer of the Derivation of the displet

.

Received by OCD: 9/5/2023 10:32:27 AM

Page 25 of 41

.

Exhibit C-5

Released to Imaging: 9/5/2023 11:26:37 AM

Summary of Communications:

Yates Energy Corporation:

- 9 6/30/2023: Proposals and operating agreement mailed via Certified Mail.
- 7/17-8/22/2023: Discussed YEC participating in the wells proposed. Awaiting signed elections and operating agreement.

Colgate Operating, LLC:

- 7/27/2023: Proposals sent via Certified Mail and email.
- 7/27-8/22/2023: Discussed Colgate's participation in the unit or a potential deal. Awaiting progression on the deal or signed operating agreement.

STATE OF NEW MEXICO ENERGY, MINERALS, AND NATURAL RESOURCES DEPARTMENT OIL CONSERVATION DIVISION

APPLICATIONS OF MRC PERMIAN COMPANY FOR COMPULSORY POOLING, EDDY COUNTY, NEW MEXICO.

CASE NO. 23750, 23752 and 23753

APPLICATION OF MRC PERMIAN COMPANY FOR APPROVAL OF AN OVERLAPPING HORIZONTAL WELL SPACING UNIT AND COMPULSORY POOLING, EDDY COUNTY, NEW MEXICO.

CASE NO. 23751

SELF-AFFIRMED STATEMENT OF ANDREW PARKER

 My name is Andrew Parker. I work for MRC Energy Company, an affiliate of Matador Production Company ("Matador"), as a Senior Vice President of Geoscience.

 I have previously testified before the New Mexico Oil Conservation Division as an expert witness in petroleum geology. My credentials as a petroleum geologist have been accepted by the Division and made a matter of record.

3. I am familiar with the applications filed by Matador in these cases, and I have conducted a geologic study of the lands in the subject area.

4. Matador Exhibit D-1 is a locator map outlining the horizontal spacing units with a black box shaded in yellow, with the larger area identified in a red box.

- In these cases, Matador intends to develop the Upper Wolfcamp of the Wolfcamp formation.
- 6. Matador Exhibit D-2 is a subsea structure map prepared off the top of the Wolfcamp formation. The contour interval is 50 feet. The structure map shows the Woflcamp formation gently dipping to the southeast. The structure appears consistent across the proposed

BEFORE THE OIL CONSERVATION DIVISION Santa Fe, New Mexico Exhibit No. D Submitted by: MRC Permian Company Hearing Date: September 7, 2023 Case Nos. 23750-23753 wellbore paths. I do not observe any faulting, pinchouts, or other geologic impediments to horizontal drilling.

- 7. Also included on Matador Exhibit D-2 is a line of cross section from A to A'.
- 8. Matador Exhibit D-3 is a structural cross-section prepared displaying open-hole

logs run over the Wolfcamp formation from the three representative wells denoted from A to A'. For each well in the cross-section, the following logs are included: gamma ray, caliper, porosity, and resistivity, where available. The proposed target intervals for each of the respective proposed wells is labeled and marked with a yellow shaded area. The logs in the cross-section demonstrate that the targeted intervals, within the Wolfcamp formation, are consistent in thickness, across the

entirety of the proposed spacing units.

9. In my opinion, the lay-down orientation is the preferred orientation for development in this area for Wolfcamp wells because the maximum horizontal stress is north-south in this area.

10. Based on my geologic study of the area, I have not identified any geologic impediments to drilling horizontal wells within the Wolfcamp formation in the area of the spacing units proposed in these cases.

11. In my opinion, each quarter-quarter section will be productive and contribute moreor-less equally to production from each horizontal spacing unit.

12. In my opinion, horizontal drilling will be the most efficient method to develop this acreage, to prevent the drilling of unnecessary wells, and to result in the greatest ultimate recovery.

13. Approving Matador's applications will be in the best interest of conservation, the prevention of waste, and protection of correlative rights.

14. Matador Exhibits D-1 through D-3 were either prepared by me or compiled under my direction and supervision.


2

Page 29 of 41

15. I affirm under penalty of perjury under the laws of the State of New Mexico that the foregoing statements are true and correct. I understand that this self-affirmed statement will be used as written testimony in this case. This statement is made on the date next to my signature below.

Andrew Parker

Date



BEFORE THE OIL CONSERVATI Constant of the second state of the seco

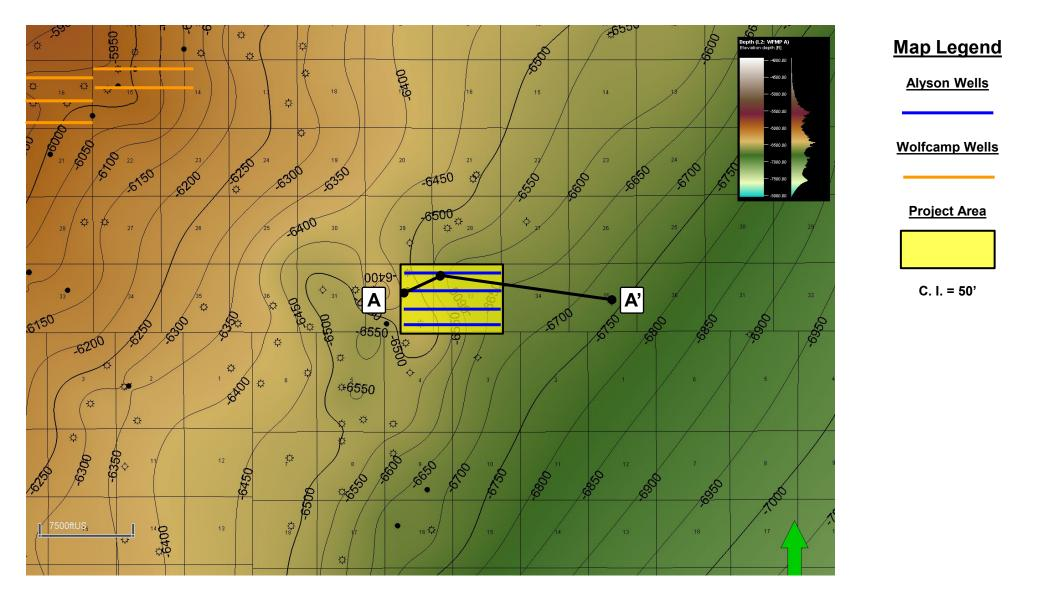
Locator Map

										Lea								
Eddy	175.236	175.245	175 258	175 266	175.275	175.285	175 296	175-30E	Abo	Reef	175 33E	175 34E -	175.3%	175.342	175 37E	175 386	175 3763	
185.216	185 232	16.24	185.252	105.245	185.276	185 286	185 295	185-302	185.3.1E	185 J2E	185 3 36	185.346	185350	115.342	145 175	305,207	1-85] 3961	Gaines
195.216	195 235	195 Z-4E	195232	195268	195.276	195 28E	195.29E	195.30240	ungest	Goat S	eep	195345	19539E	18.44	19537E	195.38E	195 3961	BUKA10
205 218	205 238	105.24E	205 256	Alys(on Proj	205 246	205 2	201 305	Capitan 285 315	Aquife 205 32E	205.3%	205 3 46	205 33£	205 346	205.37E	205.346	205 3913	BLK A12
0.55 21E 15 21E	20155 272 215222	20:50 235 215 238	215 246	215.252	215 265	215.27E	215.285	215246	ounges	t Capita	in m.m	215338	215 34E	215356	215 36E	215-37E		107.723 125 BLA
25 21E	115114	225.2%	225.245	225 251	11524	225 276	115 IN	225-296	225 305	223 I TE	225 328	225 3.8	225 34E	125.192	225.36E	12537E	225	
15 21E	115.222	28.22	235.248	215 251	235. 26E	235.272	215.288	-235.296	235308	225.316	235 328	-235 3.M	235345	235 356	нен	215 171	235 382	BLKA45 AS
45.21E	245 22E	345 231	245 24E	245 251	245 24E	245.27E	245.288	245.29E	245 30E	24531E	-245.328	245 331	245 J4E	245 531	245 30E	245 37E	246 346	BLK A51 BLK A52
55 21E	256.22	255,235	255.246	255 256	255.245	255 275	255.2.81	255 291	.255.30E	255.316	255 325	235 JJE	255 345	255-355	255 365	255 375	2.55 3.02	BLK A55
521E	212.228	26523E	265 24E	265 25E	265 26E	245 27E	265 28E	New Mexi	000ftUS	DOTIC	125	265.338	265 346	245 355	26536E	265 37E	265 385	R.K.A50
ASTIN A	BLKHTIS	BL NG ST 15	BLK62T1S	I BIXANTIS	BLK60T15	BLKS2TISC	ulberson	Texas	X 51,8.50	BLK 55	BLK 54	B.K7LO	ving ukcas	BUK C24	JLK C23	ILK I	cn	BUX 77 Wink



Alvson 3332 Fed Com #201 #202 #203, & #204 Released to Imaging: 9/5/2023 11:20:37 AM


WC-015 G-07 S203032G; WOLFCAMP, (97963) Structure Map (Top Wolfcamp Subsea) A – A' Reference Line





Alvson 3332 Fed Com #201 #202 #203, & #204 Released to Imaging: 9/5/2023 11:26:37 AM

WC-015 G-07 S203032G; WOLFCAMP, (97963) Structural Cross-Section A – A'



STATE OF NEW MEXICO ENERGY, MINERALS AND NATURAL RESOURCES DEPARTMENT OIL CONSERVATION DIVISION

APPLICATION OF MRC PERMIAN COMPANY FOR COMPULSORY POOLING, EDDY COUNTY, NEW MEXICO.

CASE NO. 23753

SELF-AFFIRMED STATEMENT OF PAULA M. VANCE

1. I am attorney in fact and authorized representative of MRC Permian Company ("MRC"), the Applicant herein. I have personal knowledge of the matter addressed herein and am competent to provide this self-affirmed statement.

2. The above-referenced application and notice of the hearing on this application

was sent by certified mail to the locatable affected parties on the date set forth in the letter attached hereto.

3. The spreadsheet attached hereto contains the names of the parties to whom notice was provided.

4. The spreadsheet attached hereto contains the information provided by the United States Postal Service on the status of the delivery of this notice as of September 1, 2023.

5. I caused a notice to be published to all parties subject to this compulsory pooling proceeding. An affidavit of publication from the publication's legal clerk with a copy of the notice publication is attached herein.

6. I affirm under penalty of perjury under the laws of the State of New Mexico that the foregoing statements are true and correct. I understand that this self-affirmed statement will be used as written testimony in this case. This statement is made on the date next to my signature below.

> BEFORE THE OIL CONSERVATION DIVISION Santa Fe, New Mexico Exhibit No. E Submitted by: MRC Permian Company Hearing Date: September 7, 2023 Case No. 23753

•

Pathin

Paula M. Vance

<u>9/4/23</u> Date



August 18, 2023

VIA CERTIFIED MAIL CERTIFIED RECEIPT REQUESTED

TO: ALL INTEREST OWNERS SUBJECT TO POOLING PROCEEDINGS

Re: Application of MRC Permian Company for Compulsory Pooling, Eddy County, New Mexico: *Alyson 3332 Fed Com 204H*

Ladies & Gentlemen:

This letter is to advise you that MRC Permian Company has filed the enclosed application with the New Mexico Oil Conservation Division. A hearing has been requested before a Division Examiner on September 7, 2023, and the status of the hearing can be monitored through the Division's website at <u>https://www.emnrd.nm.gov/ocd/</u>.

Due to the remodeling of the state building where the New Mexico Oil Conservation Division is located, hearings will be conducted remotely beginning at 8:15 a.m. To participate in the electronic hearing, see the instructions posted on the OCD Hearings website: <u>https://www.emnrd.nm.gov/ocd/hearing-info/</u>.

You are not required to attend this hearing, but as an owner of an interest that may be affected by this application, you may appear and present testimony. Failure to appear at that time and become a party of record will preclude you from challenging the matter at a later date. Parties appearing in cases are required to file a Pre-hearing Statement four business days in advance of a scheduled hearing that complies with the provisions of NMAC 19.15.4.13.B.

If you have any questions about this matter, please contact Hawks Holder at (972) 619-4336 or at hawks.holder@matadorresources.com.

Sincerely,

Michael H. Feldewert ATTORNEY FOR MRC PERMIAN COMPANY

T 505.988.4421 F 505.983.6043 110 North Guadalupe, Suite 1, Santa Fe, NM 87501-1849 Mail to: P.O. Box 2208, Santa Fe, NM 87504-2208 www.hollandhart.com

Alaska Montana Colorado Nevada Idaho New Mexic

Montana Utah Nevada Washington, D.C. New Mexico Wyoming

TrackingNo	ToName	DeliveryAddress	City	State	Zip	USPS_Status
						Your item was picked up at the post office at
						10:14 am on August 23, 2023 in ALBUQUERQUE,
9414811898765410125903	Jalepeno Corporation	PO Box 1608	Albuquerque	NM	87103-1608	NM 87102.
						Your item was picked up at the post office at
						10:21 am on August 22, 2023 in ROSWELL, NM
9414811898765410125996	Yates Energy Corporation	PO Box 2323	Roswell	NM	88202-2323	88201.
						Your item was delivered to an individual at the
						address at 11:49 am on August 23, 2023 in
9414811898765410125941	Colgate Production, LLC	300 N Marienfeld St Ste 1000	Midland	ТХ	79701-4688	MIDLAND, TX 79701.
						Your item was delivered to the front desk,
						reception area, or mail room at 12:06 pm on
9414811898765410125934	Merrion Oil & Gas Corporation	610 Reilly Ave	Farmington	NM	87401-2634	August 22, 2023 in FARMINGTON, NM 87401.
						Your item was picked up at the post office at
0444044000765440405070		DO D. 1700	Lish ha		00044 4700	12:32 pm on August 24, 2023 in HOBBS, NM
9414811898765410125972	Lynx Petroleum Consultants, Inc.	PO Box 1708	Hobbs	NM	88241-1708	
						Your item arrived at the SANTA FE, NM 87501
0414011000705410125612	Alexander Oil and Cas. U.C.	2121 C. Calumbia Aug	Tules	01	74114 2505	post office at 10:13 am on August 30, 2023 and is
9414811898765410125613		2121 S Columbia Ave	Tulsa	ОК	74114-3505	ready for pickup. Your item was delivered to an individual at the
						address at 4:00 pm on August 22, 2023 in
9414811898765410125651	Hal Brunson	3186 Crestview Dr	Pineville	LA	71260 5902	PINEVILLE, LA 71360.
9414811898709410129091		S180 Clestview Di	Filleville	LA	71300-3803	Your item arrived at the SANTA FE, NM 87501
						post office at 10:13 am on August 30, 2023 and is
9414811898765410125668	Cone Properties LLC	4801 E Broadway Blvd	Tucson	AZ	85711-3633	ready for pickup.
3414011030703410123000			Tueson		05711 5055	
						Your item was picked up at the post office at 4:03
9414811898765410125620	DASCO Energy Corporation	225 E Bender Blvd unit 150	Hobbs	NM	88240-2331	pm on August 30, 2023 in HOBBS, NM 88240.
						Your item arrived at the SANTA FE, NM 87501
						post office at 9:46 am on August 29, 2023 and is
9414811898765410125606	Fonay Oil & Gas, LLC	5333 N Baggett St	Hobbs	NM	88242-9703	ready for pickup.
						This is a reminder to arrange for redelivery of your
9414811898765410125699	Powder Horn Investments, LLC	619 E Abo Dr	Hobbs	NM	88240-3405	item or your item will be returned to sender.
						Your item was delivered to the front desk,
						reception area, or mail room at 9:02 am on
9414811898765410125682	RR Resources Ltd. Co.	1629 W Bender Blvd	Hobbs	NM	88240-8010	August 22, 2023 in HOBBS, NM 88240.
						Your item arrived at the SANTA FE, NM 87501
						post office at 11:41 am on August 28, 2023 and is
9414811898765410125637	Teaco Energy	320 N Turner St	Hobbs	NM	88240-8302	ready for pickup.
						Your item was returned to the sender on August
						23, 2023 at 8:36 am in BIRMINGHAM, AL 35203
9414811898765410125675	Underwood, LLC	2 20th St N Ste A	Birmingham	AL	35203-4019	because of an incomplete address.
						Your package will arrive later than expected, but is
						still on its way. It is currently in transit to the next
9414811898765410125118	W&C Oil Properties, LLC	1207 W Caprock St	Hobbs	NM	88240-1123	facility.

9414811898765410125156	Watson Oil and Gas, LLC	PO Box 10	Hobbs	NM	88241-0010	Your item was picked up at the post office at 2:28 pm on August 24, 2023 in HOBBS, NM 88240.
9414811898765410125163	Francis Hill Hudson, Trustee of Lindys Living Trust u/t/a dated July 8, 1994	215 W Bandera Rd Ste 114-620	Boerne	тх	78006-2820	Your item was delivered to an individual at the address at 9:42 am on August 23, 2023 in BOERNE, TX 78006.
	Delmar Hudson Lewis, Trustee of the					Your item arrived at the SANTA FE, NM 87501
9414811898765410125125	Delmar Hudson Lewis Living Trust u/t/a dated September 9, 2002	6300 Ridglea Pl Ste 1005A	Fort Worth	тх	76116-5763	post office at 10:13 am on August 30, 2023 and is ready for pickup.
9414811898765410125101	Moore & Shelton Company, Ltd.	PO Box 3070	Galveston	тх	77552-0070	Your item was picked up at the post office at 1:33 pm on August 23, 2023 in GALVESTON, TX 77551.
9414811898765410125194	Zorro Partners, Ltd.	616 Texas St	Fort Worth	тх	76102-4612	Your item was delivered to the front desk, reception area, or mail room at 1:28 pm on August 22, 2023 in FORT WORTH, TX 76102.
9414811898765410125149	Javelina Partners	616 Texas St	Fort Worth	тх	76102-4612	Your item was delivered to the front desk, reception area, or mail room at 1:28 pm on August 22, 2023 in FORT WORTH, TX 76102.
9414811898765410125187	Ard Oil, Ltd.	PO Box 101027	Fort Worth	тх	76185-1027	Your item was delivered at 10:32 am on August 22, 2023 in FORT WORTH, TX 76109.
9414811898765410125132	Frost Bank, Trustee of the Josephine T. Hudson Testamentary Trust f/b/o J. Terrell	PO Box 1600	San Antonio	тх	78296-1600	Your item has been delivered and is available at a PO Box at 9:31 am on August 23, 2023 in SAN ANTONIO, TX 78205.
9414811898765410125170	Compound Properties	PO Box 2990	Ruidoso	NM	88355-2990	Your item was picked up at the post office at 11:23 am on August 22, 2023 in RUIDOSO, NM 88345.
9414811898765410125316	Pat Guthrie, Trustee of the Guthrie Family	3105 E 4th St Apt 8D	Bartlesville	ОК	74006-8241	Your item was picked up at the post office at 10:20 am on August 24, 2023 in BARTLESVILLE, OK 74003.
9414811898765410125354	B&G Royalties	PO Box 376	Artesia	NM	88211-0376	Your item was picked up at the post office at 9:37 am on August 22, 2023 in ARTESIA, NM 88210.
9414811898765410125361	Penasco Petroleum, LLC	PO Box 4168	Roswell	NM	88202-4168	Your item was picked up at the post office at 2:08 pm on August 22, 2023 in ROSWELL, NM 88201.
9414811898765410125323	Rolla R. Hinkle, III	PO Box 2292	Roswell	NM	88202-2292	
9414811898765410125309	Barbe Development, LLC	121 W 3rd St	Roswell	NM	88201-4707	Your item was picked up at the post office at 11:36 am on August 29, 2023 in ROSWELL, NM 88201.
9414811898765410125392	Chad Barbe	PO Box 2107	Roswell	NM	88202-2107	Your item was picked up at the post office at 2:11 pm on August 22, 2023 in ROSWELL, NM 88201.
9414811898765410125347	The Toles Company	PO Box 1300	Roswell	NM	88202-1300	Your item was picked up at the post office at 10:56 am on August 28, 2023 in ROSWELL, NM 88201.

Received by OCD: 9/5/2023 10:32:27 AM

MRC - Alyson 204H well - Case no. 23753 Postal Delivery Report

						Your item was picked up at the post office at
						10:05 am on August 22, 2023 in ROSWELL, NM
9414811898765410125385	Mark McClellan and Paula McClellan	PO Box 730	Roswell	NM	88202-0730	
5 12 1022000 00 12022000					00202 0700	
						Your item was picked up at a postal facility at 6:22
9414811898765410125330	Pegasus Resources, LLC	PO Box 733980	Dallas	тх	75373-3980	pm on August 24, 2023 in DALLAS, TX 75260.
						Your item was delivered to the front desk,
						reception area, or mail room at 2:17 pm on
9414811898765410125378	West Bend Energy Partners, LLC	1320 S University Dr Ste 701	Fort Worth	тх	76107-8061	August 23, 2023 in FORT WORTH, TX 76107.
						Your item was delivered to an individual at the
						address at 10:03 am on August 24, 2023 in
9414811898765410125057	SMP Sidecar Titan Mineral Holdings, LP	4143 Maple Ave Ste 500	Dallas	тх	75219-3294	DALLAS, TX 75219.
		· · · · · · · · · · · · · · · · · · ·				Your item was delivered to an individual at the
						address at 10:10 am on August 22, 2023 in
9414811898765410125064	SMP Titan Mineral Holdings, LP	4143 Maple Ave Ste 500	Dallas	тх	75219-3294	DALLAS, TX 75219.
5 12 1022000 00 12022000 1					10220 0201	Your item was delivered to an individual at the
						address at 10:26 am on August 28, 2023 in
9414811898765410125026	MSH Family Real Estate Partnership II, LLC	4143 Maple Ave Ste 500	Dallas	тх	75219-3294	DALLAS, TX 75219.
5 11 10110507 05 110125020			Dunus		75215 5251	Your item was delivered to an individual at the
						address at 10:11 am on August 22, 2023 in
9414811898765410125095	SMP Titan Flex I P	4143 Maple Ave Ste 500	Dallas	тх	75219-3294	DALLAS, TX 75219.
5414011050705410125055			Dullus		75215 5254	Your item was delivered to an individual at the
						address at 8:17 am on August 22, 2023 in SPRING,
9414811898765410125040	XTO Delaware Basin, LLC	22777 Springwoods Village Pkwy	Spring	тх	77389-1425	_
5414011050705410125040			Spring		77505 1425	Your item was delivered to an individual at the
						address at 9:55 am on August 22, 2023 in FORT
9414811898765410125088		201 Main St Ste 2300	Fort Worth	тх	76102-3137	WORTH, TX 76102.
5414611858705410125088		201 Main St Ste 2500			70102-5157	Your item was delivered to an individual at the
						address at 9:55 am on August 22, 2023 in FORT
9414811898765410125033		201 Main St Ste 2300	Fort Worth	тх	76102-3137	WORTH, TX 76102.
9414811898709410125033		201 Main St Ste 2300			70102-3137	Your item was delivered to an individual at the
						address at 9:55 am on August 22, 2023 in FORT
0414911909765410125415	CTV-CTAM BPEOR NM, LLC	201 Main St Ste 2300	Fort Worth	тх	76102 2127	WORTH, TX 76102.
9414811898703410123413		201 Main St Ste 2300		17	70102-5157	Your item was delivered to an individual at the
0414811808765410135452		201 Main St Sta 2200	Fort Worth	TV	76102 2127	address at 9:55 am on August 22, 2023 in FORT WORTH, TX 76102.
3414011030/03410123453	CTV-LMB II BPEOR NM, LLC	201 Main St Ste 2300	Fort Worth	TX	/0102-513/	Your item was delivered to an individual at the
						address at 9:55 am on August 22, 2023 in FORT
9414811898765410125460		201 Main St Ste 2300	Fort Worth	тх	76102 2127	WORTH, TX 76102.
3414011030/03410123400				1.4	/0102-313/	Your package will arrive later than expected, but is
						still on its way. It is currently in transit to the next
0414011000766410125422	Trigg Oil & Cas Limited Partnership	PO Box 520	Boswall	NINA	88202-0520	
5414011030/05410125422	Trigg Oil & Gas Limited Partnership		Roswell	NM	00202-0520	
						Your item was picked up at a postal facility at 6:24
0414011000766410135400	New Mexico State Land Office	310 Old Santa Fe Trl	Santa Fe	NM	97501 2709	am on August 23, 2023 in SANTA FE, NM 87501.
3414011030/03410123408		STO OIU Salita Fe III	Santa Fe	INIVI	0/301-2/08	ani on August 23, 2023 ili SANTA FE, NIVI 87501.

Carlsbad Current Argus.

Affidavit of Publication Ad # 0005804108 This is not an invoice

HOLLAND AND HART PO BOX 2208

SANTA FE, NM 87504-2208

I, a legal clerk of the Carlsbad Current Argus, a newspaper published daily at the City of Carlsbad, in said county of Eddy, state of New Mexico and of general paid circulation in said county; that the same is a duly qualified newspaper under the laws of the State wherein legal notices and advertisements may be published; that the printed notice attached hereto was published in the regular and entire edition of said newspaper and not in supplement thereof in editions dated as follows:

08/23/2023

Legal Clerk

Subscribed and sworn before me this August 23,

2023 State of WI, County of BI

NOTARY PUBLIC

My commission expires

VICKY FELTY Notary Public State of Wisconsin

Ad # 0005804108 PO #: 23753 # of Affidavits1

This is not an invoice

STATE OF NEW MEXICO ENERGY, MINERALS AND NATURAL RESOURCES DEPARTMENT OIL CONSERVATION DIVISION SANTA FE, NEW MEXICO

The State of New Mexico, Energy Minerals and Natural Resources Department, Oil Conservation Division ("Division") hereby gives notice that the Division will hold public hearings before a hearing examiner on the following case. The hearing will be conducted remotely on Thursday, September 7, 2023, beginning at 8:15 a.m. To participate in the electronic hearing, see the instructions posted below. The docket may be viewed at htt ps://www.emnrd.nm.gov/ocd /hearinginfo/ or obtained from Marlene Salvidrez, at Marlene.Salvidrez@emnrd.nm.go ov/Imaging/Default.aspx. If you are an individual with a disability who needs a reader, amplifier, qualified sign language interpreter, or other form of auxiliary aid or service to attend or participate in a hearing, contact Marlene Salvidrez at Marlen e.Salvidrez@emnrd.nm.gov, or the New Mexico Relay Network at 1-800-6591779, no later than August 27, 2023.

Persons may view and participate in the hearings through the following link:

https://nmemnrd.webex.com /nmemnrd/j.php?MTID=m83 c3ecf5b757a93f26a029c5b87 1606d Webinar number: 2484 767 1008

Join by video system: 248476 71008@nmemnrd.webex. com

You can also dial 173.243.2.68 and enter your webinar number

Join by phone: 1-844-992-4726 United States Toll Free +1-408-418-9388 United States Toll

Access code: 2484 767 1008

Panelist password: edC57GzhwV8 (33257494 from phones and video systems)

STATE OF NEW MEXICO TO: All named parties and persons having any right, title, interest or claim in the following case and notice to the public.

(NOTE: All land descriptions herein refer to the New Mexico Principal Meridian whether or not so stated.)

To: All affected interest owners, including: Jalepeno Corporation; Yates Energy Corporation; Colgate Production, LLC; Merrion Oil & Gas Corporation; Lynx Petroleum Consultants. Inc.: Alexander Oil and Gas, LLC; Hai Brunson, his beirs and uevisees; cope properties, LLC; DASCO Energy Corporation; Fonay Oil & Gas, LLC; Powder Horn Investments, LLC; RR Resources Ltd. Co.; Teaco Energy; Underwood, LLC; W&C Oil Properties, LLC; W&Scon Oil and Gas, LLC; W&scon Oil and Gas, LLC; Watson Oil and Gas, LLC; Francis Hill Hudson, Trustee of Lindy's Living Trustue of the Delmar Hudson Lewis Living Trust u/t/a dated September 9, 2002; Moore & Shelton Company, Ltd.; Zorro Partners, Ltd.; Javelina Partners; Ard Oil, Ltd.; Frost Bank, Trustee of the Josephine T. Hudson Testamentary Trust f/b/o J. Terrell; Compound Properties; Pat Guthrie, Trustee of the Guthrie Family Trust dated July 12, 1993; B&G Royalties; Penasco Petroleum, LLC; Rolla R. Hinkle, III, his or her heirs and devisees; Barbe Development, LLC; Chad Barbe, his heirs and devisees; The Toles Company; Mark McClellan and Paula McClei-

Petroleum, LLC; Rolla R. Hinkle, III, his or her heirs and devisees; Barbe Development, LLC; Chad Barbe, his heirs and devisees; The Toles Company; Mark McClellan and Paula McClellan, their heirs and devisees; Pegasus Resources, LLC; West Bend Energy Partners, LLC; SMP Sidecar Titan Mineral Holdings, LP; SMP Titan Mineral Holdings, LP; MSH Family Real Estate Partnership II, LLC; SMP Titan Flex, LP; XTO Delaware Basin, LLC; CTV-SRB II BPEOR NM, LLC; CTV-SRB I BPEOR NM, LLC; CTV-LMB I BPEOR

tice. Case No. 23753: Application of MRC Permian Company for Compulsory Pooling, Eddy County, New Mexico. Applicant in the abovestyled cause seeks an order pooling all uncommitted interest owners in a 240-acre standard horizontal well spacing unit in the Wolfcamp formation underlying the S2S2 of Section 32, Township 20 South, Range 30 East, NMPM, Eddy County, New Mexico. Said unit will be initially dedicated to the proposed Alyson 3332 Fed Com 204H well to be horizontally drilled from a surface hole location in the SE4SE4 (Unit P) of Section 33, with a first take point in the SE4SE4 (Unit P) and a last take point in the SW4SE4 (Unit O) of Section 32. Also, to be considered will be the cost of drilling and completing the well and the allocation of the cost thereof, actual operating costs and charges for supervision, designation of Matador Production Company as operator of the well, and a 200% charge for risk involved in drilling said well. Said area is located approximately 15 miles northeast of Carlsbad, New Mexico. #S804108, Current Argus, August 23, 2023