APPLICATION OF SPUR ENERGY PARTNERS LLC TO EXTEND TIME TO COMMENCE DRILLING OPERATIONS, EDDY COUNTY, NEW MEXICO.

CASE NO. 23716 ORDER NO. R-21859-A

EXHIBIT INDEX

Exhibit A	Self-Affirmed Statement of Rett Dalton
A-1	Application & Proposed Notice of Hearing
A-2	Order No. R-21859
Exhibit B	Self-Affirmed Statement of Dana S. Hardy
C-1	Sample Notice Letters to All Interested Parties
C-2	Chart of Notice to All Interested Parties
C-3	Copies of Certified Mail Green Cards and White Slips
C-4	Affidavit of Publication from August 18, 2023

APPLICATION OF SPUR ENERGY PARTNERS LLC TO EXTEND TIME TO COMMENCE DRILLING OPERATIONS, EDDY COUNTY, NEW MEXICO.

Case No. 23716 Order No. R-21859-A

SELF-AFFIRMED STATEMENT OF RETT DALTON

1. I am a Senior Landman with Spur Energy Partners, LLC ("Spur") and am over 18 years of age. I have personal knowledge of the matters addressed herein and am competent to provide this Self-Affirmed Statement. I have previously testified before the New Mexico Oil Conservation Division ("Division") and my qualifications as an expert in petroleum land matters were accepted and made a matter of record.

2. I am familiar with the land matters involved in the above-reference case. Copies of Spur's application and proposed hearing notice are attached as **Exhibit A-1**.

3. The Division issued Order No. R-21859 ("Order") in Case No. 21676 on October 7, 2021, approving a 315-acre, more or less, standard (proximity tract) horizontal spacing unit comprised of the S/2 of Section 7, Township 17 South, Range 30 East in Eddy County, New Mexico ("Unit") and designating Spur as operator of the Unit. The Order further pooled all uncommitted interests within the Yeso formation at a depth of 4,225' to 5,000' in the Loco Hills; Glorieta-Yeso Pool (96718) underlying the Unit and dedicated the Unit to the following wells: Merak 7 Federal 10H; Merak 7 Federal 11H; Merak 7 Federal 22H; Merak 7 Federal 51H; and Merak 7 Federal 52H (collectively the "Wells"). A copy of the Order is attached as **Exhibit A-2**.

4. The Order required Spur to commence drilling the Wells within one (1) year of the

Spur Energy Partners LLC Case No. 23716 Exhibit A date of the Order unless Spur obtained a time extension from the Division Director for good cause shown.

5. The Division entered Order No. R-21859-A on October 28, 2022, extending the deadline to commence drilling the Wells until October 7, 2023 as a result of delays associated with market disruption and Covid-19.

6. Paragraph 8 of Order No. R-21859-A provides that the Order shall terminate automatically if Spur fails to commence drilling the Wells by October 7, 2023 unless good cause is shown.

7. Good cause for an extension exists because Spur's ability to commence drilling the Wells has been delayed as a result of offset development. Specifically, another operator planned and executed a six-well development immediately offsetting the Unit, and Spur postponed its drilling activity to avoid any potential conflicts with simultaneous operations (i.e drilling when the offset operator was fracing).

8. Spur requests that the Division extend the deadline to commence drilling the Wells to October 7, 2024.

9. Spur further requests the other provisions of the Order remain in force and effect.

10. Spur is in good standing under the statewide rules and regulations.

11. In my opinion, the granting of Spur's application would best serve the interests of conservation, the protection of correlative rights, and the prevention of waste.

12. I understand this Self-Affirmed Statement will be used as written testimony in this case. I affirm that my testimony above is true and correct and is made under penalty of perjury

2

.

.

under the laws of the State of New Mexico. My testimony is made as of the date handwritten next

to my signature below.

Rett Dalton

9-21-2023

Date

APPLICATION OF SPUR ENERGY PARTNERS LLC TO EXTEND TIME TO COMMENCE DRILLING OPERATIONS, EDDY COUNTY, NEW MEXICO.

Case No. 23716 Order No. R-21859-A

APPLICATION

Spur Energy Partners LLC ("Spur") (OGRID No. 328947) files this application with the Oil Conservation Division ("Division") requesting a one-year extension of time to commence drilling the wells authorized by Order No. R-21859-A until October 7, 2024. In support of its application, Spur states the following.

1. The Division issued Order No. R-21859 in Case No. 21676 on October 7, 2021, approving a 315-acre, more or less, standard (proximity tract) horizontal spacing unit comprised of the S/2 of Section 7, Township 17 South, Range 30 East in Eddy County, New Mexico ("Unit"), and designating Spur as operator of the Unit.

2. The Order further pooled all uncommitted interests within the Yeso formation at a depth of 4,225' to 5,000' in the Loco Hills; Glorieta-Yeso Pool (96718) underlying the Unit and dedicated the Unit to the Merak 7 Federal 10H well; Merak 7 Federal 11H well; Merak 7 Federal 22H well; Merak 7 Federal 51H well; and the Merak 7 Federal 52H well (collectively "Wells").

3. The Order required Spur to commence drilling the Wells within one (1) year of the date of the Order unless Spur obtained a time extension from the Division Director for good cause shown.

4. The Division entered Order No. R-21859-A on October 28, 2022, extending the deadline to commence drilling the Wells until October 7, 2023.

Spur Energy Partners LLC Case No. 23716 Exhibit A-1 5. Paragraph 8 of Order No. R-21859-A provides that the Order shall terminate automatically if Operator fails to commence drilling the Wells by October 7, 2023 unless good cause is shown.

6. Spur's ability to commence drilling the Wells has been delayed by offset development and Spur's need to avoid potential conflicts with simultaneous drilling operations.

7. Good cause exists for the requested extension.

8. Accordingly, Applicant requests that the Division extend the deadline to commence drilling the Wells to October 7, 2024.

WHEREFORE, Spur requests that this application be set for hearing on September 7, 2023, and after notice and hearing, the Division extend the deadline for Spur to commence drilling the Wells until October 7, 2024.

Respectfully submitted,

HINKLE SHANOR LLP

/s/ Dana S. Hardy Dana S. Hardy Jaclyn McLean Yarithza Peña P.O. Box 2068 Santa Fe, NM 87504-2068 Phone: (505) 982-4554 Facsimile: (505) 982-8623 dhardy@hinklelawfirm.com jmclean@hinklelawfirm.com

Counsel for Spur Energy Partners LLC

Application of Spur Energy Partners LLC to Extend Time to Commence Drilling Operations, Eddy County, New Mexico. Spur Energy Partners, LLC ("Spur") requests a one-year extension of time to commence drilling the wells authorized by Order No. R-21859-A. Order No. R-21859 was issued on October 7, 2021 and approved a 315-acre, more or less, standard horizontal spacing unit comprised of the S/2 of Section 7, Township 17 South, Range 30 East in Eddy County, New Mexico ("Unit"), and designated Spur as operator of the Unit. The Order further pooled all uncommitted interests within the Yeso formation at a depth of 4,225' to 5,000' underlying the Unit and dedicated the Unit to the following wells ("Wells"): Merak 7 Federal 10H; Merak 7 Federal 11H; Merak 7 Federal 22H; Merak 7 Federal 51H; and Merak 7 Federal 52H. The Order required Spur to commence drilling the Wells within one year of the date of the Order. The Division subsequently entered Order No. R-21859-A, extending the deadline to commence drilling the Wells until October 7, 2023. Applicant's ability to commence drilling the Wells has been delayed by offset development and the need to avoid potential conflicts with simultaneous drilling operations. Accordingly, Spur requests that the Division extend the deadline to commence drilling the Wells to October 7, 2024. The Wells are located approximately 3 miles northwest of Loco Hills, New Mexico.

STATE OF NEW MEXICO ENERGY, MINERALS AND NATURAL RESOURCES DEPARTMENT OIL CONSERVATION DIVISION

IN THE MATTER OF APPLICATION FOR COMPULSORY POOLING SUBMITTED BY SPUR ENERGY PARTNERS, LLC

CASE NO. 21676 ORDER NO. R-21859

ORDER

The Director of the New Mexico Oil Conservation Division ("OCD"), having heard these matters through a Hearing Examiner on September 23, 2021, and after considering the testimony, evidence, and recommendation of the Hearing Examiner, issues the following Orders:

FINDINGS OF FACT

- 1. Spur Energy Partners, LLC ("Operator"), submitted an application ("Application") to compulsorily pool the uncommitted oil and gas interests within the spacing unit ("Unit") described in Exhibit A. The Unit is expected to be a standard horizontal spacing unit. 19.15.16.15(B) NMAC. Operator seeks to be designated the operator of the Unit.
- 2. Operator will dedicate the well(s) described in Exhibit A ("Well(s)") to the Unit.
- 3. Operator proposes the supervision and risk charges for the Well(s) described in Exhibit A.
- 4. Operator identified the owners of uncommitted interests in oil and gas minerals in the Unit and provided evidence that notice was given.
- 5. The Application was heard by the Hearing Examiner on the date specified above, during which Operator presented evidence through affidavits in support of the Application. No other party presented evidence at the hearing.

CONCLUSIONS OF LAW

- 6. OCD has jurisdiction to issue this Order pursuant to NMSA 1978, Section 70-2-17.
- 7. Operator is the owner of an oil and gas working interest within the Unit.
- 8. Operator satisfied the notice requirements for the Application and the hearing as required by 19.15.4.12 NMAC.
- 9. OCD satisfied the notice requirements for the hearing as required by 19.15.4.9 NMAC.

Spur Energy Partners LLC Case No. 23716 Exhibit A-2

- 10. Operator has the right to drill the Well(s) to a common source of supply at the depth(s) and location(s) in the Unit described in Exhibit A.
- 11. The Unit contains separately owned uncommitted interests in oil and gas minerals.
- 12. Some of the owners of the uncommitted interests have not agreed to commit their interests to the Unit.
- 13. The pooling of uncommitted interests in the Unit will prevent waste and protect correlative rights, including the drilling of unnecessary wells.
- 14. This Order affords to the owner of an uncommitted interest the opportunity to produce his just and equitable share of the oil or gas in the pool.

ORDER

- 15. The uncommitted interests in the Unit are pooled as set forth in Exhibit A.
- 16. The Unit shall be dedicated to the Well(s) set forth in Exhibit A.
- 17. Operator is designated as operator of the Unit and the Well(s).
- 18. If the location of a well will be unorthodox under the spacing rules in effect at the time of completion, Operator shall obtain the OCD's approval for a non-standard location in accordance with 19.15.16.15(C) NMAC.
- 19. The Operator shall commence drilling the Well(s) within one year after the date of this Order, and complete each Well no later than one (1) year after the commencement of drilling the Well.
- 20. This Order shall terminate automatically if Operator fails to comply with Paragraph 19 unless Operator obtains an extension by amending this Order for good cause shown.
- 21. The infill well requirements in 19.15.13.9 NMAC through 19.15.13.12 NMAC shall be applicable.
- 22. Operator shall submit each owner of an uncommitted working interest in the pool ("Pooled Working Interest") an itemized schedule of estimated costs to drill, complete, and equip the well ("Estimated Well Costs").
- 23. No later than thirty (30) days after Operator submits the Estimated Well Costs, the owner of a Pooled Working Interest shall elect whether to pay its share of the Estimated Well Costs or its share of the actual costs to drill, complete and equip the

well ("Actual Well Costs") out of production from the well. An owner of a Pooled Working Interest who elects to pay its share of the Estimated Well Costs shall render payment to Operator no later than thirty (30) days after the expiration of the election period, and shall be liable for operating costs, but not risk charges, for the well. An owner of a Pooled Working Interest who fails to pay its share of the Estimated Well Costs or who elects to pay its share of the Actual Well Costs out of production from the well shall be considered to be a "Non-Consenting Pooled Working Interest."

- 24. No later than one hundred eighty (180) days after Operator submits a Form C-105 for a well, Operator shall submit to each owner of a Pooled Working Interest an itemized schedule of the Actual Well Costs. The Actual Well Costs shall be considered to be the Reasonable Well Costs unless an owner of a Pooled Working Interest files a written objection no later than forty-five (45) days after receipt of the schedule. If an owner of a Pooled Working Interest files a timely written objection, OCD shall determine the Reasonable Well Costs after public notice and hearing.
- 25. No later than sixty (60) days after the expiration of the period to file a written objection to the Actual Well Costs or OCD's order determining the Reasonable Well Costs, whichever is later, each owner of a Pooled Working Interest who paid its share of the Estimated Well Costs shall pay to Operator its share of the Reasonable Well Costs that exceed the Estimated Well Costs, or Operator shall pay to each owner of a Pooled Working Interest who paid its share of the Estimated Well Costs that exceed the Estimated Well Costs its share of the Estimated Well Costs that exceed the Reasonable Well Costs its share of the Estimated Well Costs that exceed the Reasonable Well Costs.
- 26. The reasonable charges for supervision to drill and produce a well ("Supervision Charges") shall not exceed the rates specified in Exhibit A, provided however that the rates shall be adjusted annually pursuant to the COPAS form entitled "Accounting Procedure-Joint Operations."
- 27. No later than within ninety (90) days after Operator submits a Form C-105 for a well, Operator shall submit to each owner of a Pooled Working Interest an itemized schedule of the reasonable charges for operating and maintaining the well ("Operating Charges"), provided however that Operating Charges shall not include the Reasonable Well Costs or Supervision Charges. The Operating Charges shall be considered final unless an owner of a Pooled Working Interest files a written objection no later than forty-five (45) days after receipt of the schedule. If an owner of a Pooled Working Interest files a timely written objection, OCD shall determine the Operating Charges after public notice and hearing.
- 28. Operator may withhold the following costs and charges from the share of production due to each owner of a Pooled Working Interest who paid its share of

the Estimated Well Costs: (a) the proportionate share of the Supervision Charges; and (b) the proportionate share of the Operating Charges.

- 29. Operator may withhold the following costs and charges from the share of production due to each owner of a Non-Consenting Pooled Working Interest: (a) the proportionate share of the Reasonable Well Costs; (b) the proportionate share of the Supervision and Operating Charges; and (c) the percentage of the Reasonable Well Costs specified as the charge for risk described in Exhibit A.
- 30. Operator shall distribute a proportionate share of the costs and charges withheld pursuant to paragraph 29 to each Pooled Working Interest that paid its share of the Estimated Well Costs.
- 31. Each year on the anniversary of this Order, and no later than ninety (90) days after each payout, Operator shall provide to each owner of a Non-Consenting Pooled Working Interest a schedule of the revenue attributable to a well and the Supervision and Operating Costs charged against that revenue.
- 32. Any cost or charge that is paid out of production shall be withheld only from the share due to an owner of a Pooled Working Interest. No cost or charge shall be withheld from the share due to an owner of a royalty interests. For the purpose of this Order, an unleased mineral interest shall consist of a seven-eighths (7/8) working interest and a one-eighth (1/8) royalty interest.
- 33. Except as provided above, Operator shall hold the revenue attributable to a well that is not disbursed for any reason for the account of the person(s) entitled to the revenue as provided in the Oil and Gas Proceeds Payment Act, NMSA 1978, Sections 70-10-1 *et seq.*, and relinquish such revenue as provided in the Uniform Unclaimed Property Act, NMSA 1978, Sections 7-8A-1 *et seq.*
- 34. The Unit shall terminate if (a) the owners of all Pooled Working Interests reach a voluntary agreement; or (b) the well(s) drilled on the Unit are plugged and abandoned in accordance with the applicable rules. Operator shall inform OCD no later than thirty (30) days after such occurrence.
- 35. OCD retains jurisdiction of this matter for the entry of such orders as may be deemed necessary.



Date: _____7/2021

CASE NO. 21676 ORDER NO. R-21859

.

Exhibit "A"

ALL INFORMATION IN T	HE APPLICATION MUST BE SUPPORTED BY SIGNED
Case: 21676	APPLICANT'S RESPONSE
Date	
Applicant	May 20, 2021 Spur Energy Partners, LLC
Designated Operator & OGRID (affiliation if applicable)	
	OGRID # 328947
Applicant's Counsel:	Hinkle Shanor LLP
Case Title:	Application of Spur Energy Partners, LLC for Compulsory Pooling, Eddy County, New Mexico
Entries of Appearance/Intervenors:	N/A
Well Family	Merak
Formation/Pool	
Formation Name(s) or Vertical Extent:	Yeso
Primary Product (Oil or Gas):	Oil
Pooling this vertical extent:	Yeso, 4225' MD to 5000' MD.
Pool Name and Pool Code:	Loco Hills; Glorieta-Yeso Pool (Pool Code 96718)
Well Location Setback Rules:	Statewide
Spacing Unit Size:	~315 acres
Spacing Unit	
Type (Horizontal/Vertical)	Horizontal
Size (Acres)	~315 acres
Building Blocks:	Quarter-quarter
Orientation:	Laydown
Description: TRS/County	S/2 of Section 7, Township 17 South, Range 30 East in Eddy County
Standard Horizontal Well Spacing Unit (Y/N), If No, describe	Yes
Other Situations	
Depth Severance: Y/N. If yes,	Yes, at 5,000' MD in the Loco Hills; Glorieta-Yeso Pool within the Yeso
description Proximity Tracts: If yes, description	tormation.
roaminy fracis: if yes, description	Yes, the completed interval for the Merak 7 Federal 22H will be within 330 of the line separating the N/2S/2 and S/2S/2 of Section 7 to allow inclusion of this accesse into a standard 215
Proximity Defining Well: if yes, lescription	of this acreage into a standard 315-acre HSU. Merak 7 Federal 22H
Applicant's Ownership in Each Tract	Exhibit A-3
Well(s)	
Name (API [if assigned]); Surface hole location; Bottom hole ocation; Completion target (TVD); Drientation, Completion status standard or non-standard).	
Vell #1	Merak 7 Federal 10H (API # pending) SHL: 2475' FSL & 1080' FWL, Section 8, T17S-R30E BHL: 2100' FSL & 50' FWL, Section 7, T17S-R30E Completion Target: Yaco formation (Accessed 4500 FUE)

Completion Target: Yeso formation (Approx. 4540' TVD)

	Completion status: Standard
Well #2	Merak 7 Federal 11H (API # pending)
	SHL: 875' FSL & 1060' FWL, Section 8, T17S-R30E
	BHL: 600' FSL & 50' FWL, Section 7, T17S- R30E
	Completion Target: Yeso formation (Approx. 4510' TVD)
	Completion status: Standard
Well #3	Merak 7 Federal 22H (API # pending)
	SHL: 915' FSL & 1060' FWL, Section 8, T17S-R30E
	BHL: 1350' FSL & 50' FWL, Section 7, T17S- R30E
	Completion Target: Yeso formation (Approx. 4625' TVD)
NY 11 11 1	Completion status: Standard
Well #4	Merak 7 Federal 51H (API # pending)
	SHL: 2492' FSL & 1091' FWL, Section 8, T17S-R30E
	BHL: 2175' FSL & 50' FWL, Section 7, T17S-R30E
	Completion Target: Yeso formation (Approx. 4900' TVD)
Well #5	Completion status: Standard
wen #J	Merak 7 Federal 52H (API # pending)
	SHL: 855' FSL & 1060' FWL, Section 8, T17S-R30E
	BHL: 400' FSL & 50' FWL, Section 7, T17S-R30E Completion Target: Yeso formation (Approx. 4865' TVD)
	Completion Target: Yeso formation (Approx. 4865' TVD) Completion status: Standard
Horizontal Well First and Last Take	Exhibit A-2
Points	DAILOR A-2
Completion Target (Formation,	Exhibit A-4
TVD and MD)	Danon ra-4
AFE Capex and Operating Costs	
Drilling Supervision/Month \$	7000
Production Supervision/Month \$	700
Justification for Supervision Costs	Exhibit A
Requested Risk Charge	200%
Notice of Hearing	
Proposed Notice of Hearing	Exhibit A-1
Proof of Mailed Notice of Hearing	
(20 days before hearing)	Exhibit A-6
Proof of Published Notice of	
Hearing (10 days before hearing)	Exhibit A-7
Ownership Determination	
Land Ownership Schematic of the	
Spacing Unit	Exhibit A-3
Tract List (including lease numbers	
and owners)	Exhibit A-3
Pooled Parties (including ownership	
type)	Exhibit A-3
Unlocatable Parties to be Pooled	N/A
Ownership Depth Severance	
(including percentage above &	
below)	Exhibits A and A-3
Joinder	
Sample Copy of Proposal Letter	Exhibit A-4
List of Interest Owners (ie Exhibit A	
of JOA)	Exhibit A-3
Chronology of Contact with Non-	
Joined Working Interests	Exhibit A-5

Overhead Rates in Proposal Letter	N/A
Cost Estimate to Drill and Complete	Exhibit A-4
Cost Estimate to Equip Well	Exhibit A-4
Cost Estimate for Production Facilities	Exhibit A-4
Geology	
Summary (including special considerations)	Exhibit B
Spacing Unit Schematic	Exhibit B-1
Gunbarrel/Lateral Trajectory Schematic	Exhibit B-4
Well Orientation (with rationale)	Exhibit B
Target Formation	Yeso
HSU Cross Section	Exhibit B-3
Depth Severance Discussion	N/A
Forms, Figures and Tables	
C-102	Exhibit A-2
Tracts	Exhibit A-3
Summary of Interests, Unit Recapitulation (Tracts)	Exhibit A-3
General Location Map (including basin)	Exhibit B-1
Well Bore Location Map	Exhibit B-1
Structure Contour Map - Subsea Depth	Exhibit B-2
Cross Section Location Map (including wells)	Exhibit B-1
Cross Section (including Landing Zone)	Exhibit B-3
Additional Information	
CERTIFICATION: I hereby certify that the information provided in this checklist is complete and accurate.	
Printed Name (Attorney or Party Representative):	Dana S. Hardy
Signed Name (Attorney or Party Representative):	Paria A. Heardel
Date:	05/07/2021

APPLICATION OF SPUR ENERGY PARTNERS LLC TO EXTEND TIME TO COMMENCE DRILLING OPERATIONS, EDDY COUNTY, NEW MEXICO.

CASE NO. 23716 ORDER NO. R-21859-A

SELF-AFFIRMED STATEMENT OF DANA S. HARDY

1. I am attorney in fact and authorized representative of Spur Energy Partners, LLC, the Applicant herein.

2. I am familiar with the Notice Letters attached as **Exhibit B-1** and caused each Notice Letter, along with the Application in this case, to be sent to the parties set out in the chart attached as **Exhibit B-2**.

3. Exhibit B-2 also provides the date each Notice Letter was sent and the date each return was received.

4. Copies of the certified mail green cards and white slips are attached as Exhibit B-3 as supporting documentation for proof of mailing and the information provided on Exhibit B-2.

5. On August 18, 2023, I caused a notice to be published to all interested parties in the Carlsbad Current Argus. An Affidavit of Publication from the Legal Clerk of the Carlsbad Current Argus, along with a copy of the notice publication, is attached as **Exhibit B-4**.

6. I understand this Self-Affirmed Statement will be used as written testimony in the subject cases. I affirm that my testimony above is true and correct and it made under penalty of perjury under the laws of the State of New Mexico. My testimony is made as of the date handwritten next to my signature below.

/s/ Dana S. Hardy Dana S. Hardy September 28, 2023 Date

> Spur Energy Partners LLC Case No. 23716 Exhibit C



HINKLE SHANOR LLP

ATTORNEYS AT LAW P.O. BOX 2068 SANTA FE, NEW MEXICO 87504 505-982-4554 (FAX) 505-982-8623

WRITER: Dana S. Hardy, Partner dhardy@hinklelawfirm.com

hinklelawfirm.com

August 7, 2023

VIA CERTIFIED MAIL RETURN RECEIPT REQUESTED

TO ALL PARTIES ENTITLED TO NOTICE

Re: Case No. 23716 – Application of Spur Energy Partners LLC to Extend Time to Commence Drilling Operations, Eddy County, New Mexico.

To whom it may concern:

This letter is to advise you that the enclosed application was filed with the New Mexico Oil Conservation Division. The hearing will be conducted on **September 7, 2023** beginning at 8:15a.m.

Hearings are currently conducted remotely. To participate in the electronic hearing, see the instructions posted on the OCD Hearings website: <u>https://www.emnrd.nm.gov/ocd/hearing-info/</u>. You are not required to attend this hearing, but as an owner of an interest that may be affected by this application, you may appear and present testimony. Failure to appear at that time and become a party of record will preclude you from challenging the matter at a later date.

Pursuant to Division Rule 19.15.4.13.B, a party who intends to present evidence at the hearing shall file a pre-hearing statement and serve copies on other parties, or the attorneys of parties who are represented by counsel, at least four business days in advance of a scheduled hearing, but in no event later than 5:00 p.m. Mountain Time, on the Thursday preceding the scheduled hearing date. The statement must be submitted through the OCD E-Permitting system (https://wwwapps.emnrd.nm.gov/ocd/ocdpermitting/) or via e-mail to ocd.hearing@emnrd.nm.gov and should include: the names of the parties and their attorneys, a concise statement of the case, the names of all witnesses the party will call to testify at the hearing, the approximate time the party will need to present its case, and identification of any procedural matters that are to be resolved prior to the hearing.

Please contact Rett Dalton, Senior Landman, Spur Energy Partners LLC, via email at <u>rdalton@spurenergy.com</u>, if you have questions regarding this matter.

Sincerely,

<u>/s/ Dana S. Hardy</u> Dana S. Hardy

> Spur Energy Partners LLC Case No. 23716 Exhibit C-1

PO BOX 10 ROSWELL, NEW MEXICO 88202 (575) 622-6510 FAX (575) 623-9332 7601 JEFFERSON ST NE · SUITE 180 ALBUQUERQUE, NEW MEXICO 87109 505-858-8320 (FAX) 505-858-8321 PO BOX 2068 SANTA FE, NEW MEXICO 87504 (505) 982-4554 FAX (505) 982-8623

Enclosure



HINKLE SHANOR LLP

ATTORNEYS AT LAW P.O. BOX 2068 SANTA FE, NEW MEXICO 87504 505-982-4554 (FAX) 505-982-8623

WRITER: Dana S. Hardy, Partner dhardy@hinklelawfirm.com

hinklelawfirm.com

August 3, 2023

VIA CERTIFIED MAIL RETURN RECEIPT REQUESTED

TO ALL PARTIES ENTITLED TO NOTICE

Re: Case No. 23716 – Application of Spur Energy Partners LLC to Extend Time to Commence Drilling Operations, Eddy County, New Mexico.

To whom it may concern:

This letter is to advise you that the enclosed application was filed with the New Mexico Oil Conservation Division. The hearing will be conducted on **September 7, 2023** beginning at 8:15a.m.

Hearings are currently conducted remotely. To participate in the electronic hearing, see the instructions posted on the OCD Hearings website: <u>https://www.emnrd.nm.gov/ocd/hearing-info/</u>. You are not required to attend this hearing, but as an owner of an interest that may be affected by this application, you may appear and present testimony. Failure to appear at that time and become a party of record will preclude you from challenging the matter at a later date.

Pursuant to Division Rule 19.15.4.13.B, a party who intends to present evidence at the hearing shall file a pre-hearing statement and serve copies on other parties, or the attorneys of parties who are represented by counsel, at least four business days in advance of a scheduled hearing, but in no event later than 5:00 p.m. Mountain Time, on the Thursday preceding the scheduled hearing date. The statement must be submitted through the OCD E-Permitting system (https://wwwapps.emnrd.nm.gov/ocd/ocdpermitting/) or via e-mail to ocd.hearings@emnrd.nm.gov and should include: the names of the parties and their attorneys, a concise statement of the case, the names of all witnesses the party will call to testify at the hearing, the approximate time the party will need to present its case, and identification of any procedural matters that are to be resolved prior to the hearing.

Please contact Rett Dalton, Senior Landman, Spur Energy Partners LLC, via email at <u>rdalton@spurenergy.com</u>, if you have questions regarding this matter.

Sincerely,

/s/ Dana S. Hardy Dana S. Hardy

Enclosure

PO BOX 10 ROSWELL, NEW MEXICO 88202 (575) 622-6510 FAX (575) 623-9332 7601 JEFFERSON ST NE · SUITE 180 ALBUQUERQUE, NEW MEXICO 87109 505-858-8320 (FAX) 505-858-8321

APPLICATION OF SPUR ENERGY PARTNERS LLC TO EXTEND TIME TO COMMENCE DRILLING OPERATIONS, EDDY COUNTY, NEW MEXICO.

CASE NO. 23716 ORDER NO. R-21859-A

NOTICE LETTER CHART

PARTY	NOTICE LETTER SENT	RETURN RECEIVED
Aaron Anderson, SSP	08/03/23	08/16/23
30777 Rancho Cal Road, Unit 892391		
Temecula, California 92591		Return to sender
Aaron Anderson, SSP	08/07/23	08/16/23
3401 Wessynton Way		
Alexandria, VA 22309		
Leslie Lee Bayouth	08/07/23	08/15/23
Po Box 781		
Cleveland, OK 74020		
Della Dawn Bedingfield	08/07/23	08/17/23
1002 W. Dallas Ave		
Artesia, New Mexico 88210		
Breck Minerals, LP	08/07/23	08/10/23
300 N Breckenridge Ave		
Breckenridge, TX 76424		
Breck Minerals, LP	08/03/23	08/24/23
P.O. Box 911		
Breckenridge, Texas 76424		
COG Operating LLC	08/03/23	08/15/23
600 W. Illinois Avenue		
Midland, Texas 79701		
David Rhea Carson and Karen J. Douglas,	08/07/23	08/16/23
Trustees of the Nashoba Revocable Trust		
dated November 25, 2019		Return to sender
222 Hinde Place, Apt 4		
Taos, New Mexico 87571-6729		
David Rhea Carson and Karen J. Douglas,	08/07/23	08/16/23
Trustees of the Nashoba Revocable Trust		
dated November 25, 2019		
P.O. Box 3068		
Taos, New Mexico 87571-3068		
Gayle Angela Carson f/k/a Gayle Angela	08/03/23	08/10/23
Carson Carpenter, SSP		
619 Rolling Mill Drive		
Sugar Land, Texas 77498-3075		
Concho Oil & Gas LLC	08/03/23	08/15/23
600 W. Illinois Avenue		
Midland, Texas 79701		

Spur Energy Partners LLC Case No. 23716 Exhibit C-2

Released to Imaging: 10/3/2023 10:18:19 AM

APPLICATION OF SPUR ENERGY PARTNERS LLC TO EXTEND TIME TO COMMENCE DRILLING OPERATIONS, EDDY COUNTY, NEW MEXICO.

CASE NO. 23716 ORDER NO. R-21859-A

Jessica L Douglas Curley	08/07/23	08/21/23
16 W Simpson Street, Apt B		
Mechanicsburg, PA 17055		
David L. Maxwell, SSP	08/03/23	09/26/23
2912 Grampian Drive		
Gastonia, North Carolina 28054		Return to sender.
David Rhea Carson, SSP	08/03/23	08/10/23
P.O. Box 3068		
Taos, New Mexico 87571-3068		
Diana Louise Carson Kostka, SSP	08/03/23	08/23/23
14320 Edmond Lake Road		
Jones, Oklahoma 73049-3438		Return to sender.
Justin Edward Douglas	08/07/23	09/12/23
125 Cumberland Street		
Mechanicsburg, PA 17020		Return to sender.
Robert Sabin Douglas	08/07/23	08/23/23
1 Locust Circle		
Mechanicsburg, PA 17050-3131		Return to sender.
Edward Louis Carson, Jr., SSP	08/03/23	08/10/23
7411 Sapphire Lane		
Oklahoma City, OK 73150-8028		
EnPlat III, LLC	08/07/23	08/15/23
PO Box 2078		
Abliene, TX 79401		
Estate of Dianne Louise Carson Kostka	08/07/23	08/18/23
dec.,		
c/o Candice Renee Kostka		Return to sender.
14320 Edmond Lake Road		
Jones, OK 73049		
Estate of Edward Louis Carson, dec.,	08/07/23	08/18/23
c/o Candice Renee Kostka		
14320 Edmond Lake Road		Return to sender.
Jones, OK 73049		
Estate of Edward Louis Carson, dec.,	08/07/23	08/23/23
c/o Candice Renee Kostka		
3009 W Fairfield Ave		Return to sender.
Oklahoma City, OK 73116		

APPLICATION OF SPUR ENERGY PARTNERS LLC TO EXTEND TIME TO COMMENCE DRILLING OPERATIONS, EDDY COUNTY, NEW MEXICO.

CASE NO. 23716 ORDER NO. R-21859-A

Estate of Helen Gates Maxwell, dec., c/o Kathleen M. Maxwell, SSP 309 Frances Thacker	08/07/23	08/16/23
Williamsburg, Virginia 23185-8238		
Estate of Mary Carolyn Johnston, dec.,	08/07/23	08/16/23
c/o James Tracy Johnston		
320 Oak Brooke Lane		
Greenwood, IN 46142		
The Estate of Peter Maxwell	08/07/23	08/16/23
c/o Kathleen M. Maxwell, SSP		
309 Frances Thacker		
Williamsburg, Virginia 23185-8238		
Estate of Richard M Lowery, dec.,	08/07/23	08/21/23
c/o Sharlott M Campbell		
727 N West Street		
Burnet, TX 78611		
First National Bank of Artesia, NM,	08/03/23	08/16/23
Agent for Abbe Kanner, SSP		
2001 West Main Street		Return to sender.
Artesia, New Mexico 88210		
First National Bank of Artesia, NM,	08/03/23	08/16/23
Agent for Barbara Bentwood McCahen,		
SSP		Return to sender.
2001 West Main Street		
Artesia, New Mexico 88210		
First National Bank of Artesia, NM,	08/03/23	08/16/23
Agent for Richard W. Bentwood and Jean		
T. Bentwood, Co-Trustees of The		Return to sender.
Bentwood Revocable Living Trusts		
2001 West Main Street		
Artesia, New Mexico 88210		
First National Bank of Artesia, NM,	08/03/23	08/16/23
Agent for Claire J. Carter, SSP		
2001 West Main Street		Return to sender.
Artesia, New Mexico 88210		
First National Bank of Artesia, NM,	08/03/23	08/16/23
Agent for Dr. John N. Brentwood, SSP		
2001 West Main Street		Return to sender.
Artesia, New Mexico 88210		

APPLICATION OF SPUR ENERGY PARTNERS LLC TO EXTEND TIME TO COMMENCE DRILLING OPERATIONS, EDDY COUNTY, NEW MEXICO.

CASE NO. 23716 ORDER NO. R-21859-A

First National Bank of Artesia, NM,	08/03/23	08/15/23
Agent for Fred O. McDowell and		
Platform Energy III, LLC		
P.O. Box 2078		
Abilene, Texas 79604		
First National Bank of Artesia, NM,	08/03/23	08/16/23
Agent for Richard W. Wheatley and		
Sarah E. Wheatley, Co-Trustees of The		Return to sender.
Wheatley Family Trust u/t/a dated		
2/12/1990		
2001 West Main Street		
Artesia, New Mexico 88210		
Gates Properties, Ltd.	08/07/23	08/17/23
c/o Lawrence C. Gates		
P.O. Box 81119		
Midland, Texas 79708		
Gates Properties, Ltd.	08/07/23	08/18/23
c/o Lawrence C. Gates		
4943 Rustic Trial		Return to sender.
Midland, Texas 79707-1420		
Gates Properties, Ltd.	08/03/23	08/16/23
c/o Nada Gates		
P.O. Box 81119		
Midland, Texas 79708		
Margaret J. Gates	08/03/23	08/10/23
706 W. Grand Avenue		
Artesia, New Mexico 88210-1935		
D. Lloyd Henderson	08/03/23	08/11/23
and Jean E. Henderson		
332 San Saba Street		
Meadowlakes, Texas 78654-7009		
James Chester Bethel, Jr., SSP	08/03/23	Per USPS Tracking
524 Pittman Street		(Last checked 09/28/23):
Richardson, Texas 75081-4278		
		08/10/23 – Item in transit
		to next facility.
John Bedingfield, SSP	08/03/23	08/17/23
1002 W. Dallas Avenue		
Artesia, New Mexico 88210-1806		

APPLICATION OF SPUR ENERGY PARTNERS LLC TO EXTEND TIME TO COMMENCE DRILLING OPERATIONS, EDDY COUNTY, NEW MEXICO.

CASE NO. 23716 ORDER NO. R-21859-A

John W. Gates, LLC	08/03/23	08/10/23
c/o Margaret J. Gates	00/05/25	00/10/25
706 W. Grand Avenue		
Artesia, New Mexico 88210-1935		
John W. Gates, SSP	08/03/23	08/25/23
c/o Susan M. Shope		
34 Fairview Street		
Asheville, North Carolina 28803		
Mary Carolyn Johnston, dec.,	08/07/23	Per USPS Tracking
c/o James Tracy Johnston		(Last checked 09/28/23):
5527 Northport Drive		()
Indianapolis, IN 46221		08/16/23 – Item in transit
F		to next facility.
Jon Erick Anderson, SSP	08/03/23	08/23/23
2401 Wessynton Way		
Alexandria, Virginia 22309		
Jon Erick Anderson, SSP	08/07/23	08/16/23
3401 Wessynton Way		
Alexandria, Virginia 22309		
Jonathan V. Maxwell, SSP	08/03/23	08/15/23
819 Plummer Drive		
Greensboro, North Carolina 27410		
Jackie Kemp Jones	08/03/23	Per USPS Tracking
5205 New Orleans Dr.		(Last checked 09/28/23):
Odessa, TX 79762		
		08/11/23 – Item in transit
		to next facility.
Kenneth William Irish, SSP	08/03/23	Per USPS Tracking
227 Rheem Boulevard		(Last checked 09/28/23):
Moraga, California 94556		
		08/10/23 – Item in transit
		to next facility.
Leland Price, Inc.	08/03/23	09/01/23
2107 W. Clayton Avenue		
Artesia, New Mexico 88210		Return to sender.
Leland Price, Inc.	08/07/23	09/11/23
c/o Betty A Price		
1511 Northgate Place		Return to sender.
Artesia, New Mexico 88210-2901		

APPLICATION OF SPUR ENERGY PARTNERS LLC TO EXTEND TIME TO COMMENCE DRILLING OPERATIONS, EDDY COUNTY, NEW MEXICO.

CASE NO. 23716 ORDER NO. R-21859-A

I den 1 Deire Inc	08/07/22	09/15/22
Leland Price, Inc.	08/07/23	08/15/23
c/o Betty A Price 2415 Loma Drive		
Artesia, New Mexico 88210	08/02/22	0.00/22/22
Mary Carolyn Johnson, SSP	08/03/23	08/23/23
5208 Hawks Point Road		
Indianapolis, Indiana 46226	0.0 /0.2 /0.2	Return to sender.
Joanna L. McDermott	08/03/23	Per USPS Tracking
4492 Hornet Drive		(Last checked 09/28/23):
Prescott, AZ 86301		
		08/08/23 – Item picked
		up by individual at postal
		facility.
Joanna L. McDermott	08/03/23	09/01/23
6625 E Cypress St		
Scottsdale, Arizona 85257		Return to sender.
Melva Jean Meyers; and Earl Stephen	08/03/23	08/10/23
Meyers, Trustee of the Rex Thomas		
Meyers Exemption Trust u/t/a dated		
8/7/1995		
4337 Driftwood Drive		
Plano, Texas 75074-3543		
Michael McDowell, MSU	08/03/23	08/14/23
c/o Barbara W. McDowell		
1700 N. 18th Loop Rd., Apt. 116		Return to sender.
Shelton, WA 98584-1286		
Nancy Helen Castillo, SSP	08/03/23	08/15/23
1108 Dahlia Court		
Calexico, California 92231		
The New Mexico Baptist Foundation,	08/03/23	08/10/23
Inc., Trustee for the New Mexico Baptist		
Children's Home, Inc.		
2511 Wyoming Boulevard Northeast		
Albuquerque, New Mexico 87112		
Peter N. Maxwell, SSP	08/03/23	08/23/23
309 Frances Thacker		
Williamsburg, Virginia 23185-8238		
······································		

APPLICATION OF SPUR ENERGY PARTNERS LLC TO EXTEND TIME TO COMMENCE DRILLING OPERATIONS, EDDY COUNTY, NEW MEXICO.

CASE NO. 23716 ORDER NO. R-21859-A

RRA Minerals, L.L.C.	08/03/23	Per USPS Tracking
c/o Ann Smith, manager		(Last checked 09/28/23):
2214 Toll Gate Road SE		
Huntsville, Alabama 35801-1833		08/08/23 – Delivered to
		individual at the address.
Rhodes Interests, Ltd.	08/03/23	09/01/23
110 W. Louisiana Avenue, Suite 200		
Midland, Texas 79701		Return to sender.
Robert B. Gates, SSP	08/03/23	08/25/23
c/o Susan M. Shope		
34 Fairview Street		
Asheville, North Carolina 28803		
Robert Morley Irish, SSP	08/03/23	08/15/23
15155 Northwest Valley Road		
Yamhill, Oregon 97148		
Root Family Holdings, LLC	08/07/23	08/21/23
c/o Bryan J. Root		
1209 N Orange Street		
Wilmington, DE 19801-1120		
Root Family Holdings, LLC	08/03/23	08/15/23
c/o Bryan J. Root		
13655 Duluth Drive		
Apple Valley, Minnesota 55124		
Russell Sanford Gates, MSU	08/03/23	08/15/23
23 Stafford Square		
Boyertown, Pennsylvania 19512		
Southwest Royalties, Inc.	08/03/23	08/11/23
P.O. Box 53570		
Midland, TX 79710-3570		
Susan M. Shope, SSP	08/03/23	08/25/23
34 Fairview Street		
Asheville, North Carolina 28803		
Valarie Rose Carson Ryckman, SSP	08/03/23	09/05/23
626 Longview Drive		
Sugar Land, Texas 77478-3729		Return to sender.
Wallace S. Gates, SSP	08/03/23	08/25/23
c/o Susan M. Shope		
34 Fairview Street		
Asheville, North Carolina 28803		

APPLICATION OF SPUR ENERGY PARTNERS LLC TO EXTEND TIME TO COMMENCE DRILLING OPERATIONS, EDDY COUNTY, NEW MEXICO.

CASE NO. 23716 ORDER NO. R-21859-A

William Allen Gates, MSU	08/03/23	08/15/23
208 Wren Drive		
Greensburg, Pennsylvania 15601		

Received by OCD: 10/3/2023 9:59:37 AM

ロアリン	CERTIFIED MAIL [®] RECEIPT Domestic Mail Only
Ľ	For delivery information, visit our website at www.usps.com ^o .
	OFFICIALUSE
רפקיד שחחח	Certified Mail Fee
	Postage \$
	Postage \$ Total Postage and Fees \$ 87501-9999
	Sent To Street and James Chester Bethel, Jr., SSP 524 Pittman Street Richardson, Texas 75081-4278 Zifty, State 23716-Spur Menk

Page 27 of 113

Spur Energy Partners LLC Case No. 23716 Exhibit C-3

FAQs >

Remove X

Feedback

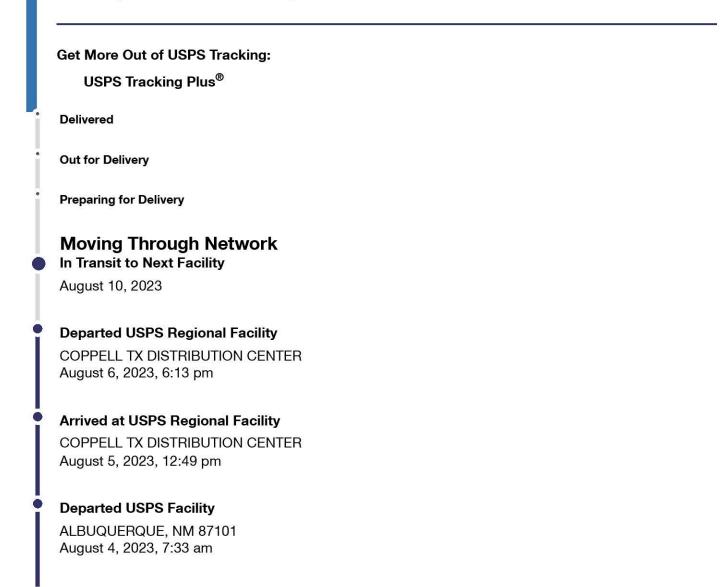
70221670000211897216

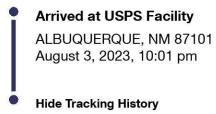
Copy Add to Informed Delivery (https://informeddelivery.usps.com/)



Tracking Number:

Your package is moving within the USPS network and is on track to be delivered to its final destination. It is currently in transit to the next facility.





What Do USPS Tracking Statuses Mean? (https://faq.usps.com/s/article/Where-is-my-package)

Text & Email Updates	\checkmark
USPS Tracking Plus®	\checkmark
Product Information	\checkmark

See Less 🔨

Track Another Package

Enter tracking or barcode numbers

Need More Help?

Contact USPS Tracking support for further assistance.

FAQs

Received by OCD: 10/3/2023 9:59:37 AM

1498 1498	U.S. Postal Service [™] CERTIFIED MAIL [®] RECEIPT Domestic Mail Only
±	For delivery information, visit our website at www.usps.com®.
1189	OFF 29 20 E Certified Mail Fee \$ Extra Services & Fees (check box, add (se as hop-repr(ate))
2000	Return Receipt (nardcopy) Return Receipt (electronic) Cartified Mail Restricted Delivery Adult Signature Required Adult Signature Required
1670	Postage \$ Total Postage and Fees
7022	S Sent To Mary Carolyn Johnston, dec., Clip, State, ZIP+. Indianapolis, IN 46221 23716 - Spur Merak PS Form 3800, April 2015 PSN 7590-02-000-9047 See Reverse for Instructions

USPS Tracking[®]

70221670000211891498

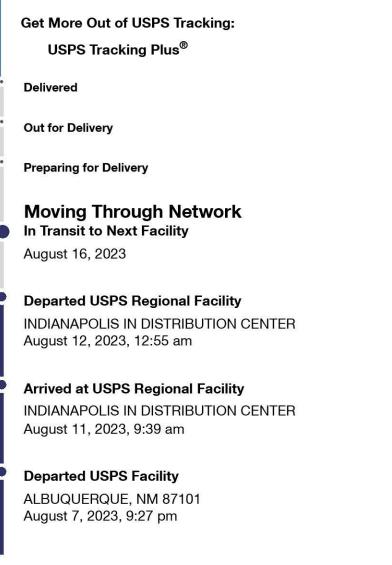
Copy

Tracking Number:

Latest Update

Your package is moving within the USPS network and is on track to be delivered to its final destination. It is currently in transit to the next facility.

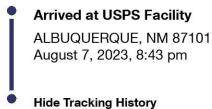
Add to Informed Delivery (https://informeddelivery.usps.com/)



```
Released to Imaging: 10/3/2023 10:18:19 AM
```

Page 31 of 113

Remove X



What Do USPS Tracking Statuses Mean? (https://faq.usps.com/s/article/Where-is-my-package)

Text & Email Updates	\checkmark
USPS Tracking Plus®	\sim
Product Information	\checkmark

See Less 🔨


Track Another Package

Enter tracking or barcode numbers

Need More Help?

Contact USPS Tracking support for further assistance.

FAQs



USPS Tracking[®]

Tracking Number:

9589071052700104198938

Copy Add to Informed Delivery (https://informeddelivery.usps.com/)


Latest Update

Your package is moving within the USPS network and is on track to be delivered to its final destination. It is currently in transit to the next facility.



FAQs >

Remove X



What Do USPS Tracking Statuses Mean? (https://faq.usps.com/s/article/Where-is-my-package)

Text & Email Updates	\checkmark
USPS Tracking Plus®	\checkmark
Product Information	~

See Less 🔨

Track Another Package

Enter tracking or barcode numbers

Need More Help?

Contact USPS Tracking support for further assistance.

FAQs

Received by OCD: 10/3/2023 9:59:37 AM

45	U.S. Postal Service [™] CERTIFIED MAIL [®] RECEIPT
	Domestic Mail Only
Г	
198	For delivery information, visit our website at www.usps.com [®] .
F	OFFICIANDSA
Ŧ	Certified Mail Fee
	s sector in all
HOTO	Extra Services & Fees (check box, edd fee as appropriate)
	Return Receipt (electronic)
	Certified Mail Restricted Delivery \$ Here
5270	Adult Signature Required 'S
ហ	Postage
	s
0770	Total Postage and Fees
	\$
	Sent To
E D	Si Kenneth William Irish, SSP
5	227 Rheem Boulevard
Г	Ci Moraga, California 94556 23716 – Spur Memk
	PS Form 3800, January 2023 PSN 7630-02-000-9047 See Reverse for Instructions

USPS Tracking[®]

Tracking Number:

9589071052700104198945

Copy Add to Informed Delivery (https://informeddelivery.usps.com/)

Latest Update

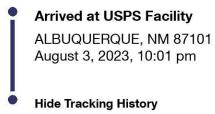
Your package is moving within the USPS network and is on track to be delivered to its final destination. It is currently in transit to the next facility.





FAQs >

Remove X



What Do USPS Tracking Statuses Mean? (https://faq.usps.com/s/article/Where-is-my-package)

Text & Email Updates	\checkmark
USPS Tracking Plus®	\checkmark
Product Information	\checkmark

See Less 🔨

Track Another Package

Enter tracking or barcode numbers

Need More Help?

Contact USPS Tracking support for further assistance.

FAQs

Received by OCD: 10/3/2023 9:59:37 AM



Page 39 of 113

Tracking Number:

9589071052700104198877

Copy Add to Informed Delivery (https://informeddelivery.usps.com/)

Latest Update

Your item was picked up at a postal facility at 4:13 pm on August 8, 2023 in PRESCOTT, AZ 86301.

Get More Out of USPS Tracking:

USPS Tracking Plus[®]

Delivered

Delivered, Individual Picked Up at Postal Facility PRESCOTT, AZ 86301 August 8, 2023, 4:13 pm

Notice Left (No Authorized Recipient Available)

PRESCOTT, AZ 86301 August 5, 2023, 3:14 pm

Departed USPS Regional Facility

PHOENIX AZ DISTRIBUTION CENTER August 4, 2023, 6:08 pm

Arrived at USPS Regional Facility

PHOENIX AZ DISTRIBUTION CENTER August 4, 2023, 12:19 pm

Departed USPS Facility

ALBUQUERQUE, NM 87101 August 4, 2023, 7:33 am

Arrived at USPS Facility

FAQs >

Remove X

ALBUQUERQUE, NM 87101 August 3, 2023, 10:01 pm

Hide Tracking History

What Do USPS Tracking Statuses Mean? (https://faq.usps.com/s/article/Where-is-my-package)

~
~

Need More Help?

Contact USPS Tracking support for further assistance.

FAQs

Received by OCD: 10/3/2023 9:59:37 AM



FAQs >

Remove X

Feedback

70221670000211890903

Сору

Tracking Number:

Add to Informed Delivery (https://informeddelivery.usps.com/)

Latest Update

Your item was delivered to an individual at the address at 3:05 pm on August 8, 2023 in HUNTSVILLE, AL 35801.

Get More Out of USPS Tracking:

USPS Tracking Plus[®]

Delivered Delivered, Left with Individual HUNTSVILLE, AL 35801 August 8, 2023, 3:05 pm

Notice Left (No Authorized Recipient Available) HUNTSVILLE, AL 35801 August 7, 2023, 3:22 pm

Departed USPS Regional Facility

BIRMINGHAM AL DISTRIBUTION CENTER August 6, 2023, 6:01 pm

Arrived at USPS Regional Facility

BIRMINGHAM AL DISTRIBUTION CENTER August 6, 2023, 9:00 am

In Transit to Next Facility

August 5, 2023

Departed USPS Facility

ALBUQUERQUE, NM 87101 August 4, 2023, 7:33 am

Arrived at USPS Facility ALBUQUERQUE, NM 87101 August 3, 2023, 10:01 pm

Enter tracking or barcode numbers

Hide Tracking History

What Do USPS Tracking Statuses Mean? (https://faq.usps.com/s/article/Where-is-my-package)

\sim
~
\checkmark

Need More Help?

Contact USPS Tracking support for further assistance.

FAQs





HINKLE SHANOR LLP ATTORNEYS AT LAW POST OFFICE BOX 2068 SANTA FE, NEW MEXICO 87504




AUG 16 2023

Hinkle Shanor LLP Santa Fe NM 87504

7584>2868





HINKLE SHANOR LLP ATTORNEYS AT LAW POST OFFICE BOX 2068 SANTA FE, NEW MEXICO 87504



Hinkle Shanor LLP Santa Fe NM 87504



Received by OCD: 10/3/2023 9:59:37 AM



202





Page 52 of 113

HINKLE SHANOR LLP ATTORNEYS AT LAW POST OFFICE BOX 2068 SANTA FE, NEW MEXICO 87504

Released to Imaging: 10/3/2023 10:18:19 AM











876204062068

SC: 87504206868 * 0968-00377-03-44 Andream Control of C ill per le cart

HINKLE SHANOR LLP ATTORNEYS AT LAW POST OFFICE BOX 2068 SANTA FE, NEW MEXICO 87504

RECEIVED

AUG 16 2023

Hinkle Shanor LLP Santa Fe NM 87504





HINKLE SHANOR LLP ATTORNEYS AT LAW POST OFFICE BOX 2068 SANTA FE, NEW MEXICO 87504













Page 64 of 113

HINKLE SHANOR LLP ATTORNEYS AT LAW POST OFFICE BOX 2068 SANTA FE, NEW MEXICO 87504

CEIVED

DeP 1 2023

A States Statut CBR.

.....

Received by OCD: 10/3/2023 9:59:37 AM

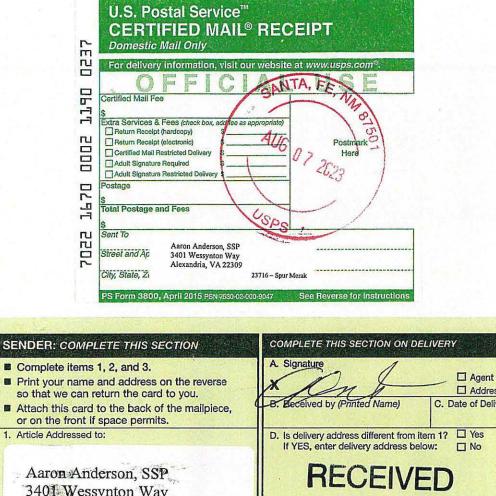






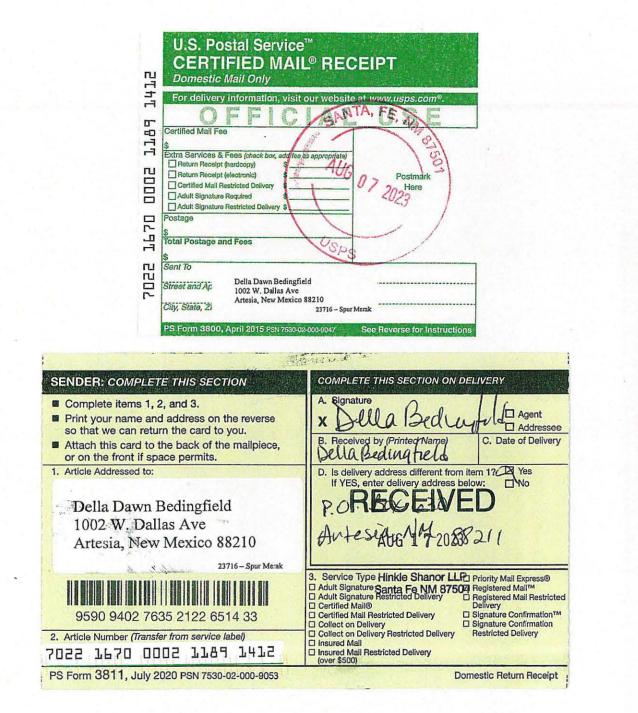



Page 68 of 113



Addressee so that we can return the card to you. C. Date of Delivery Attach this card to the back of the mailpiece, or on the front if space permits. 1. Article Addressed to: Aaron Anderson, SSP 3401 Wessynton Way Alexandria, VA 22309 AUG 1 6 2023 23716 - Spur Merak 3. Service Type C Priority Mail Express® Adult Signature
 Adult Signature Restricted Delivery
 Adult Signature Restricted Delivery
 Certified Mail® Signature Confirmation Certified Mail Restricted Delivery 9590 9402 7635 2122 6508 70 Collect on Delivery
Collect on Delivery Restricted Delivery Signature Confirmation **Restricted Delivery** 2. Article Number (Transfer from service label) Insured Mall
 Insured Mail Restricted Delivery (over \$500) 2025 7620 0005 7740 0532 PS Form 3811, July 2020 PSN 7530-02-000-9053 **Domestic Return Receipt**





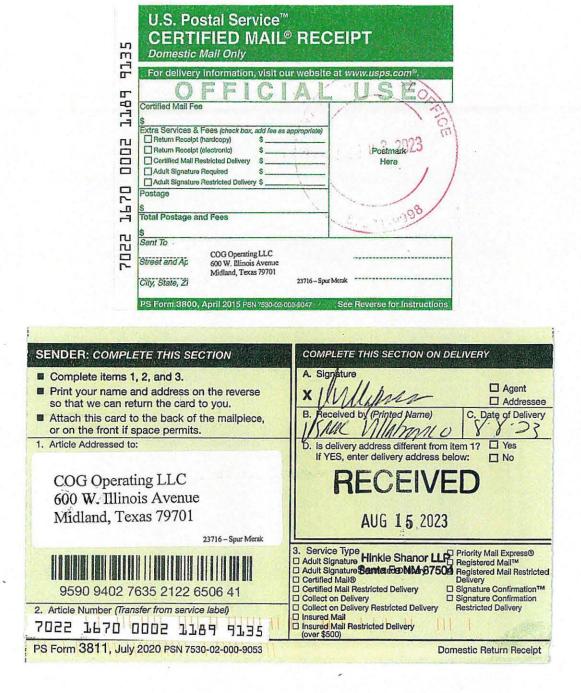




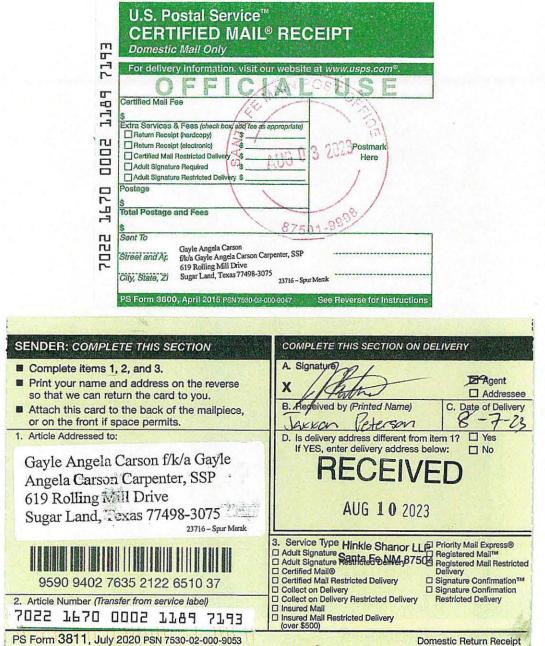
81

1481	U.S. Postal Service [™] CERTIFIED MAIL [®] RECEIPT Domestic Mail Only
Ţ	For delivery information, visit our website at www.usps.com®.
2000 1149	Certified Mail Fee S Extra Services & Fees (check bok, add fee as epiconitate) Return Receipt (hardcopy) Return Receipt (electronic) Certified Mail Restricted Delivery S Adult Signature Required Adult Signature Required
1670	Postage \$ Total Postage and Fees
7022	Sent To Sent To Breck Minerals, LP 300 N Breckenridge Ave Breckenridge, TX 76424 City, State, ZiP 23716 - Spur Merak PS. Form 3800, April 2015 PSN 7550 02000 0052. See Reverse for Instructions

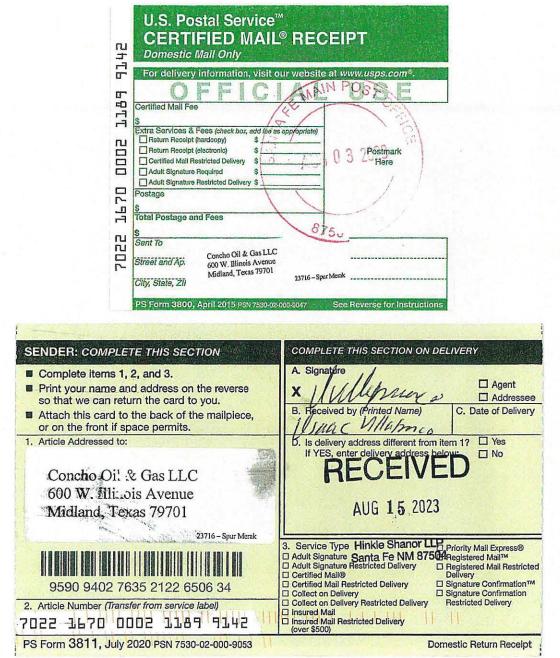
SENDER: COMPLETE THIS SECTION	COMPLETE THIS SECTION ON DELIVERY
 Complete items 1, 2, and 3. Print your name and address on the reverse so that we can return the card to you. Attach this card to the back of the mailpiece, or on the front if space permits. 	A. Signature X Mailene Litto Agent B. Received by (Printed Name) Marlene S.HS 8-10-23
Breck Minerals, LP 300 N Breckenridge Ave Breckenridge, TX 76424	D. Is delivery address different from item 1? Yes If YES, enter delivery address below: No RECEIVED AUG 2 4 2023
9590 9402 7635 2122 6510 99 2. Article Number (Transfer from service label) 7022 1670 0002/10/10/10/10/10/10/10/10/10/10/10/10/10/	Service Type Adult Signature Hinkle Shanor LLP: Registered Mail™ Adult Signature Assistance Delwar 37504 Certified Mail® Santia Performance Certified Mail® Restricted Delivery Certified Mail® Restricted Delivery Collect on Delivery Collect on Delivery Collect Mail Hestricted Delivery Collect on Delivery Collect on Delivery Collect Mail Hestricted Delivery Collect Mail Hestricted Delivery Collect Mail Hestricted Delivery Collect Mail Hestricted Delivery
PS Form 3811, July 2020 PSN 7530-02-000-9053	Domestic Return Receipt

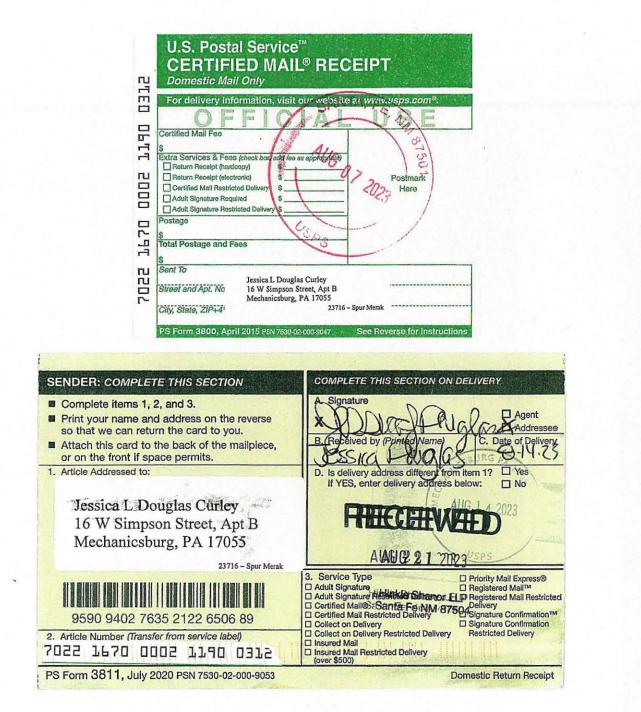


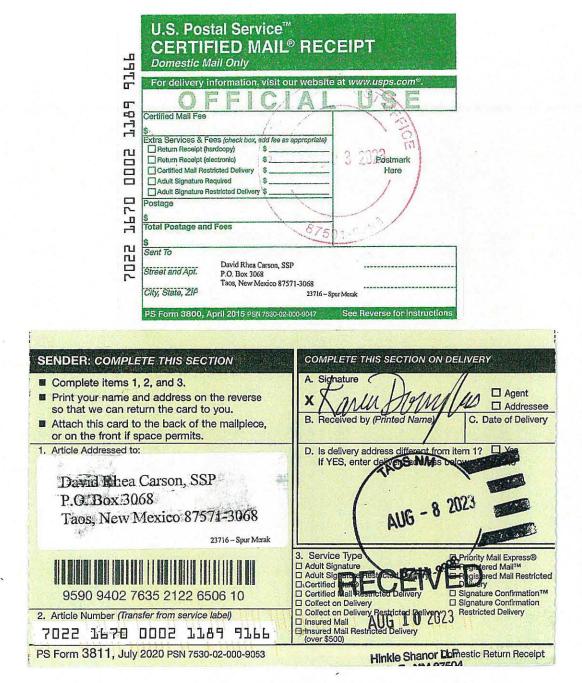


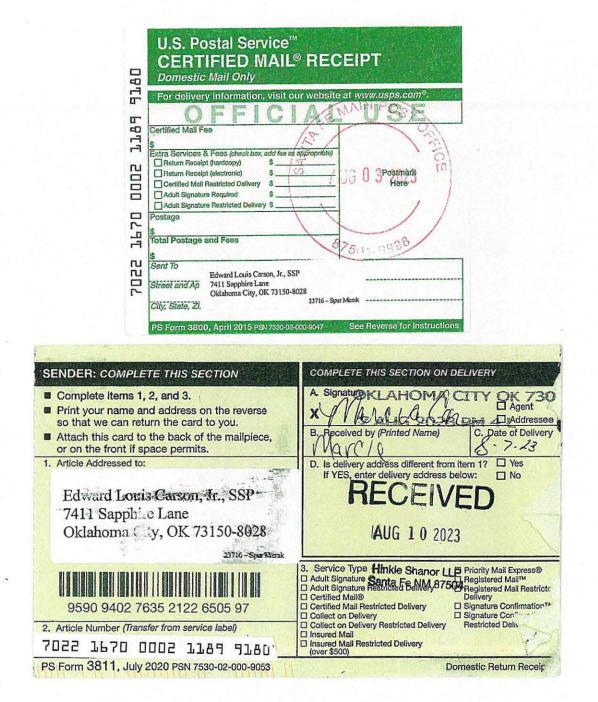


Domestic Return Receipt







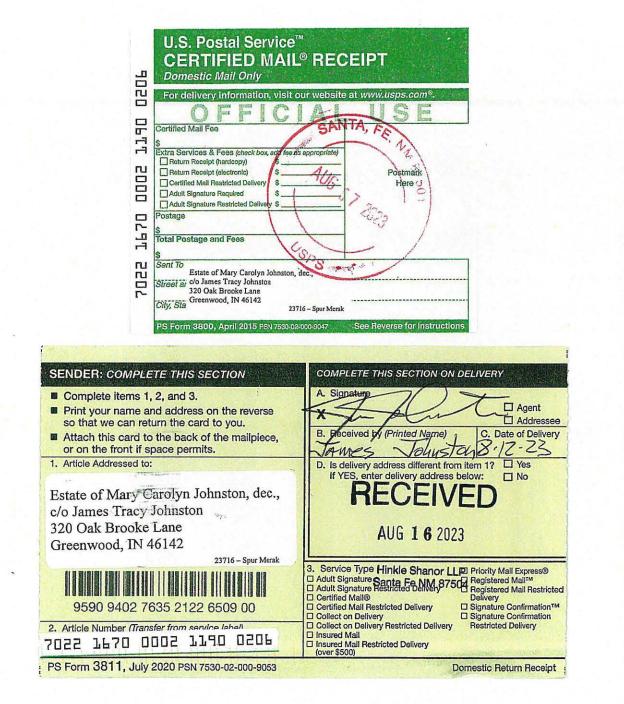






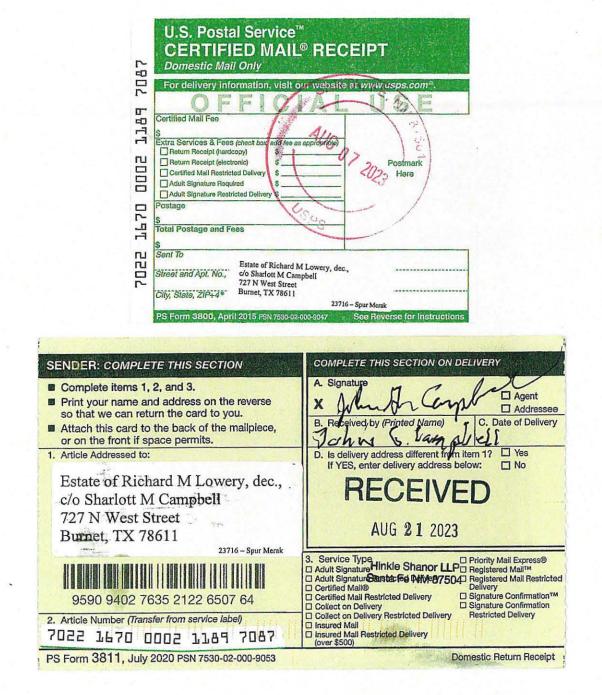




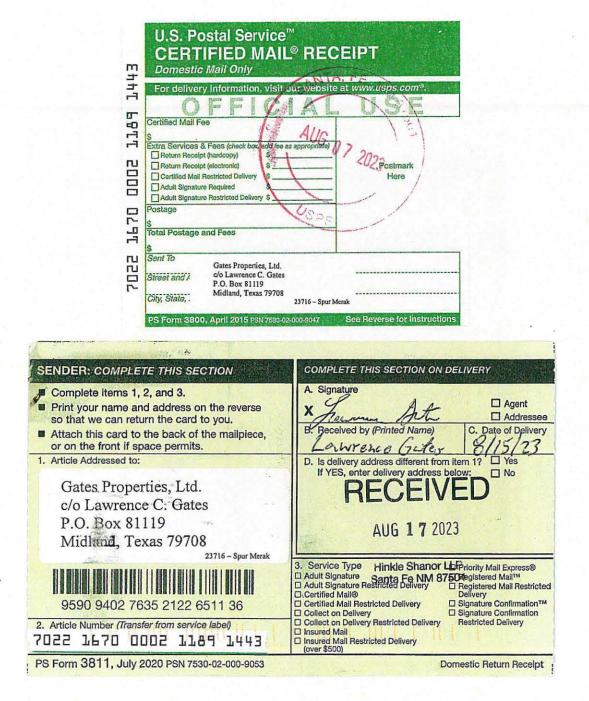




Page 84 of 113







U.S. Postal Servic CERTIFIED MA Domestic Mail Only For delivery Information, vis O F O O Certified Mail Fee \$ Extra Sarvices & Fees (check box, add f Beturn Receipt (lectronic) Beturn Receipt (lectronic) Beturn Receipt (lectronic) Certified Mail Restricted Delivery \$ Daduk Signature Restricted Delivery \$ Aduk Signature Restricted Delivery \$ Postage \$ Total Postage and Fees \$ Sent To Gates Properies, Ltd. Street and A cons P.O. Box 81119 Midland, Texas 79708	AL Postmark Postmark Postmark Hera-
 SENDER: COMPLETE THIS SECTION Complete Items 1, 2, and 3. Print your name and address on the reverse so that we can return the card to you. Attach this card to the back of the mailplece, or on the front if space permits. Article Addressed to: Gates Properties, Ltd. c/o Nada Gates P.O. Box 81119 Midland, Texas 79708 	COMPLETE THIS SECTION ON DELIVERY A. Signature X
9590 9402 7635 2122 6483 65 2. Article Number (Transfer from service label) 7022 1670 0002 1187 9586 PS Form 3811, July 2020 PSN 7530-02-000-9053	Service Type Hinkle Shanor LLP: Priority Mail Express® Adult Signature Same For NM 87506 Registered Mail™ Adult Signature Same For NM 87506 Registered Mail™ Adult Signature Same For NM 87506 Registered Mail™ Cartified Mail® Collect on Delivery Collect on Delivery Signature Confirmation Collect on Delivery Restricted Delivery Insured Mail Insured Mail Insured Mail Collect Mail Restricted Delivery (over \$500)

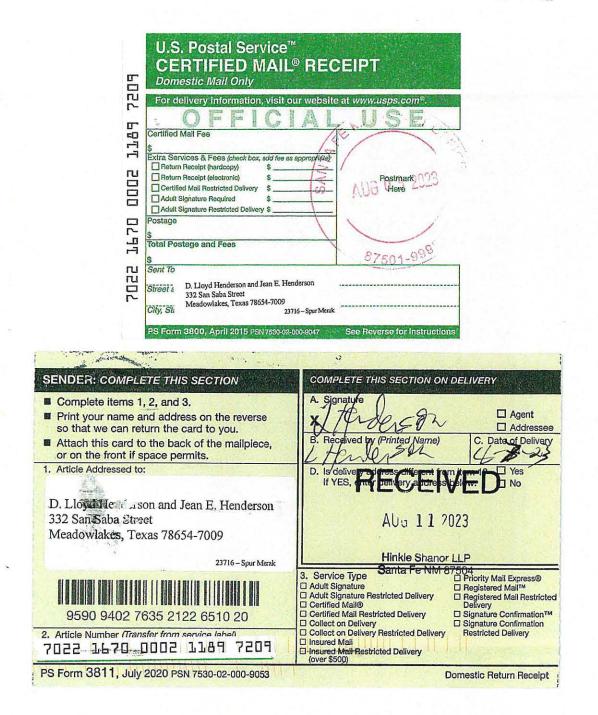
÷

r

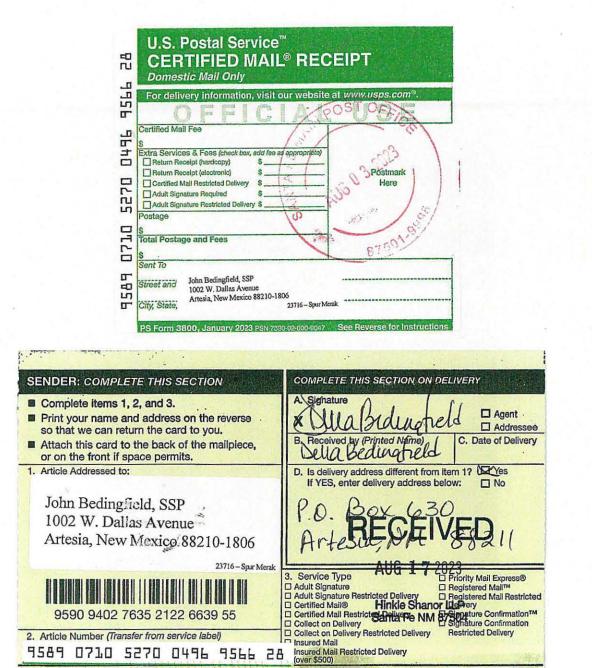
U.S. Postal Service [™] CERTIFIED MAIL [®] Domestic Mail Only	RECEIPT
For delivery information, visit our OFFICI Certified Mail Fee \$ Extra Services & Fees (check box, add fee as a Return Receipt (hardcopy) Return Receipt (hardcopy) Return Receipt (hardcopy) Return Receipt (hardcopy) Certified Mail Restricted Delivery \$ Adult Signature Required Adult Signature Required Postage \$ Total Postage and Fees \$ Sent To Street and You Margaret J. Gates You Margaret J. Gates You Margaret J. Gates You Margaret J. Gates Certified Mail Restricted Delivery \$ Sent To Certified Mail Restricted Delivery \$ Control Street and Control Street	9070prilite) UG U 3 2023 Postmark Here 87501-9998
PS Form 3800, April 2015 PEN7590-02-00 SENDER: COMPLETE THIS SECTION Complete items 1, 2, and 3. Print your name and address on the reverse so that we can return the card to you. Attach this card to the back of the mailpiece, or on the front if space permits.	COMPLETE THIS SECTION ON DELIVERY A. Signature Magazert S. Latte Agent Addressee B. Received by (Printed Name) MARGARET TCATES S/07/23
1. Article Addressed to: Margaret J. Gates 70. V. Grand Avenue Artesia, New Mexico 88210-1935 23716-Spur Merak	D. Is delivery address different from item 1?/ I Yes If YES, enter delivery address below: No RECEIVED AUG 10 2023
9590 9402 7635 2122 6510 44 2. Article Number (Transfer from service label) 7022 1670 0002 1169 7166	Service Type Hinkle Shanor LLE Priority Mail Express® Adult Signature Santa For May 87560 Registered Mail™ Adult Signature Restricted Delivery Certified Mail® Collect on Delivery Restricted Delivery Collect on Delivery Restricted Delivery Insured Mail Insured Mail Restricted Delivery (over \$500)

7022 1670 0002 1189 7186 PS Form 3811, July 2020 PSN 7530-02-000-9053

Domestic Return Receipt

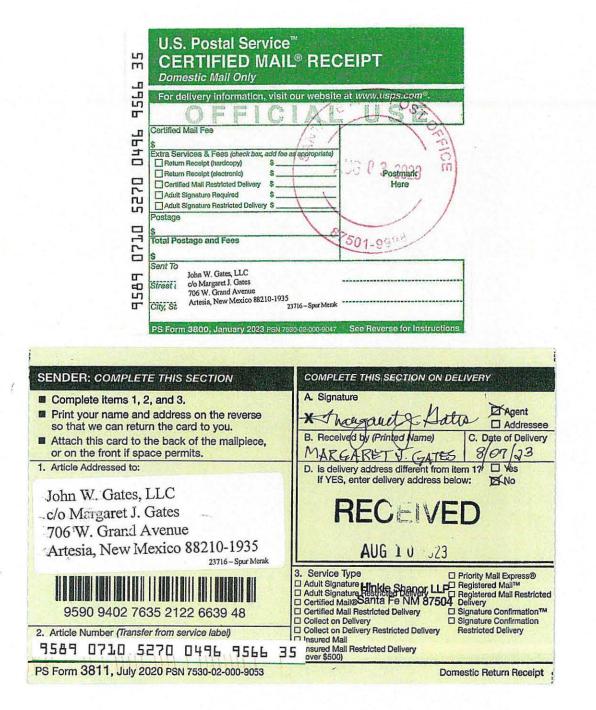


Domestic Return Receipt




Released to Imaging: 10/3/2023 10:18:19 AM

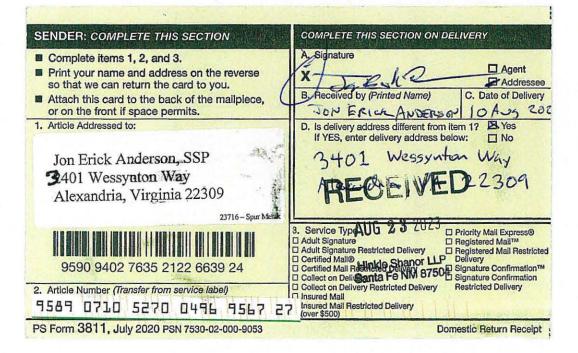
PS Form 3811, July 2020 PSN 7530-02-000-9053



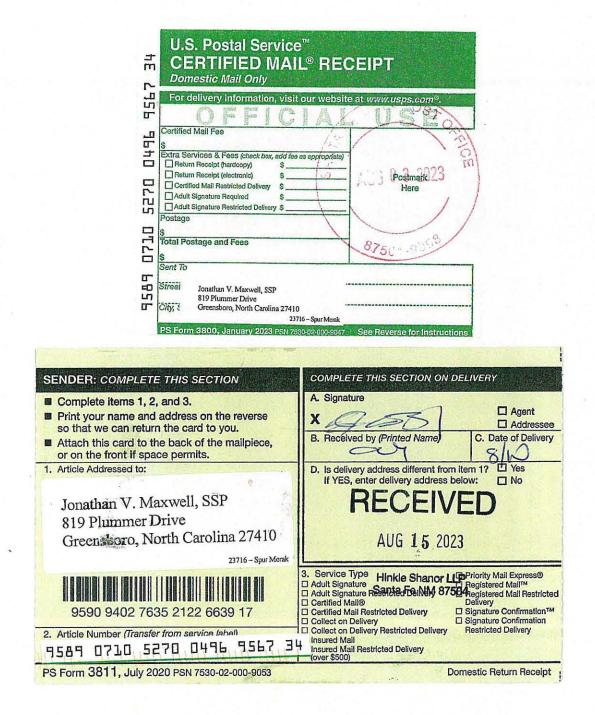
10	U.S. Postal Service [™] CERTIFIED MAIL [®] RECEIPT Domestic Mail Only
9567	For delivery information, visit our website at www.usps.com [®] .
5	OFFICIALOS
5270 0496	Certified Mall Fee
0710 52	Adult Signature Restricted Delivery \$
589	Sent TC Sent TC John W. Gates, SSP Streef i 34 Fairview Street Asheville, North Carolina 28803 23716–Spur Menak
36	Asheville, North Carolina 28803 23716-Spur Menk PS Form 3800, January 2023 PSN 7580-02-000-9047 See Reverse for Instruction





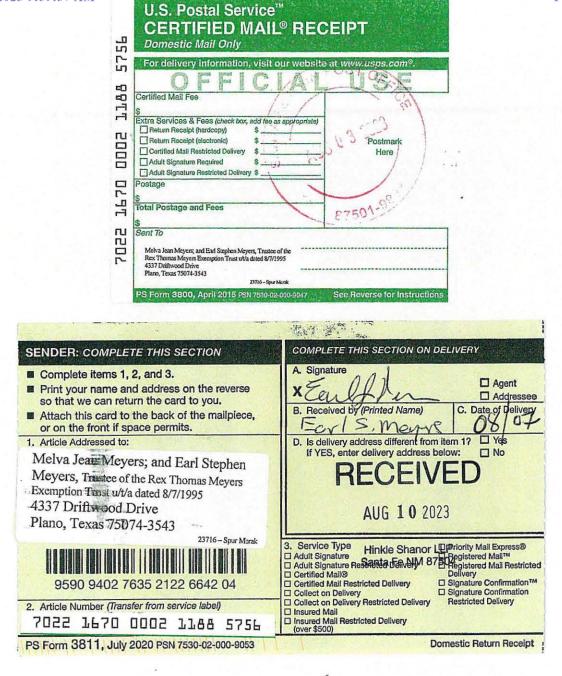


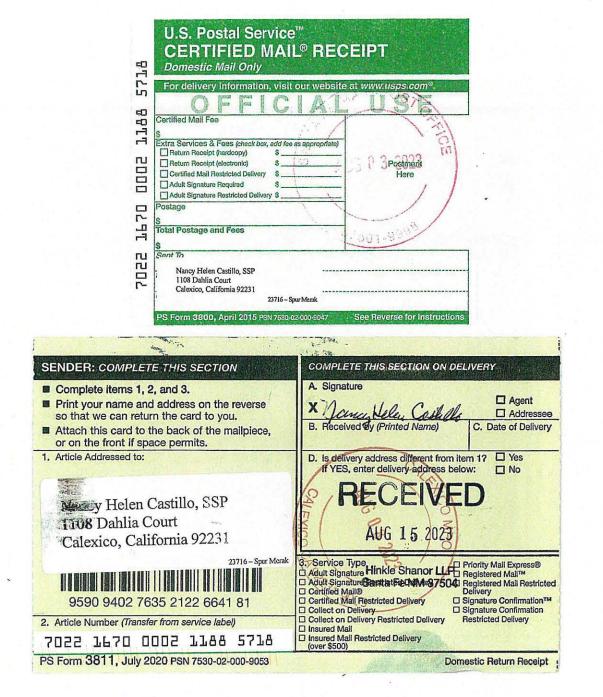


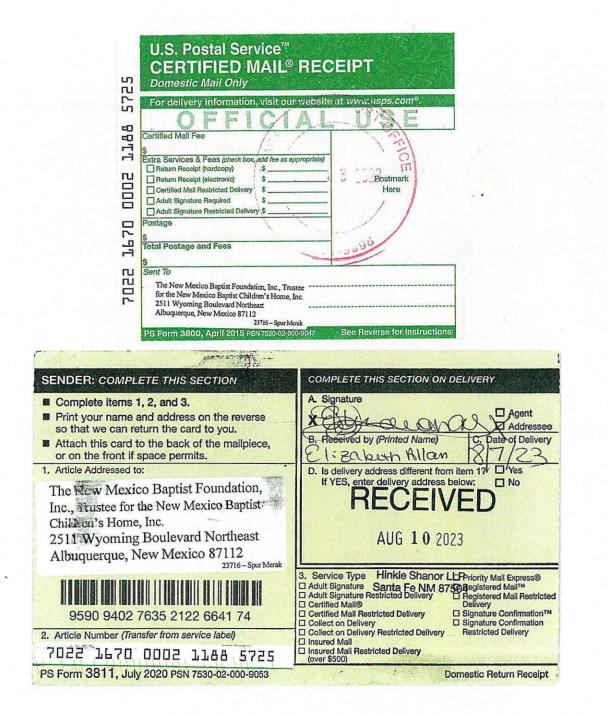






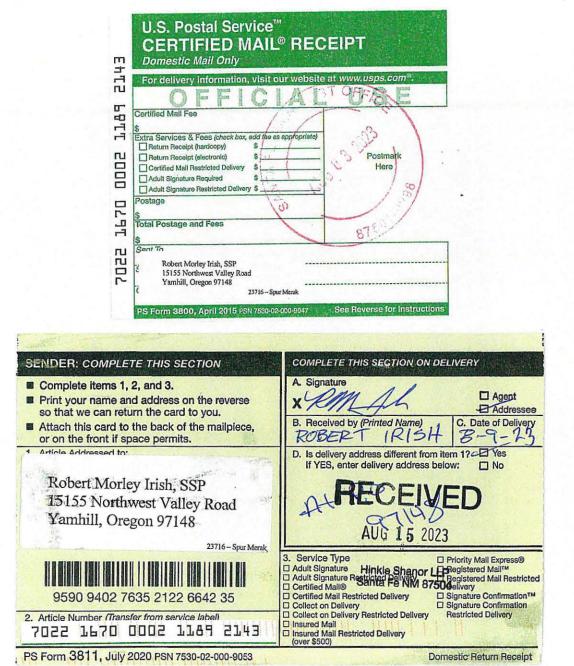




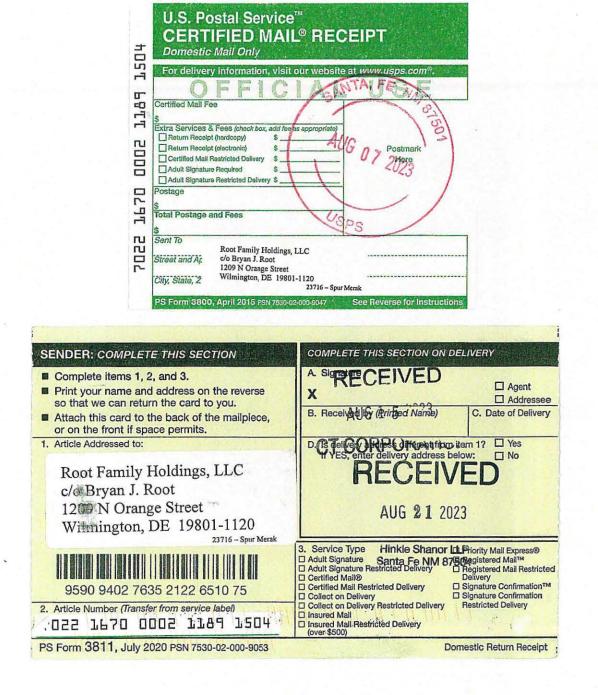


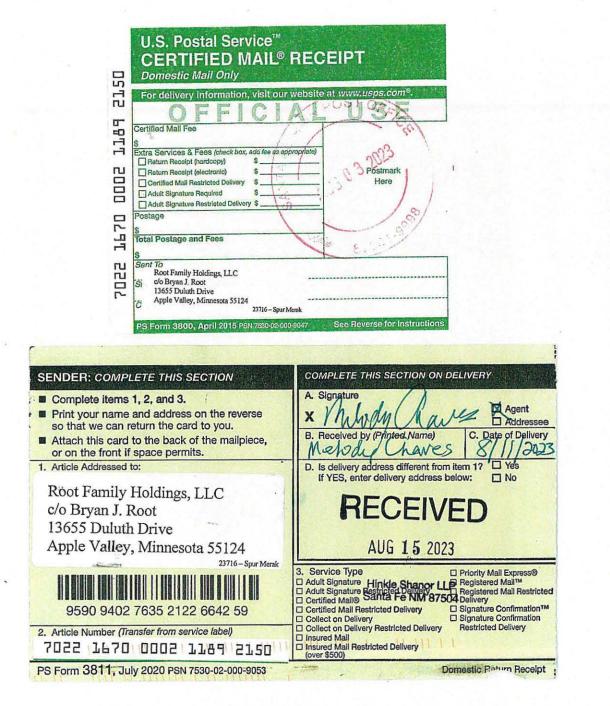


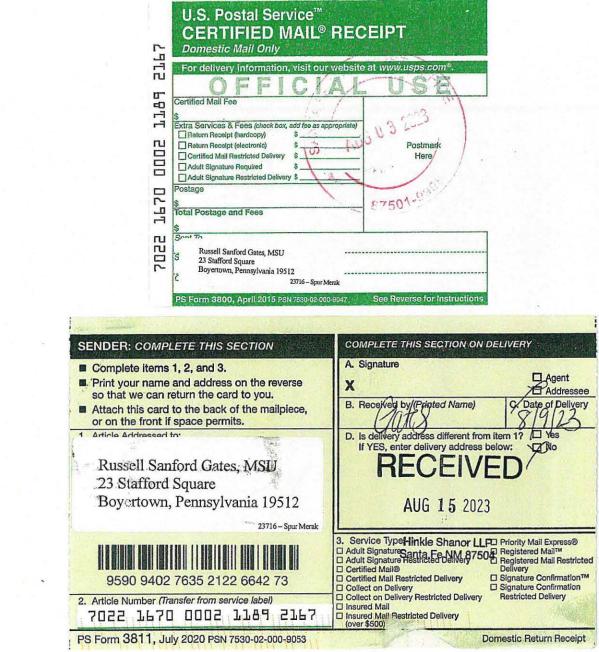




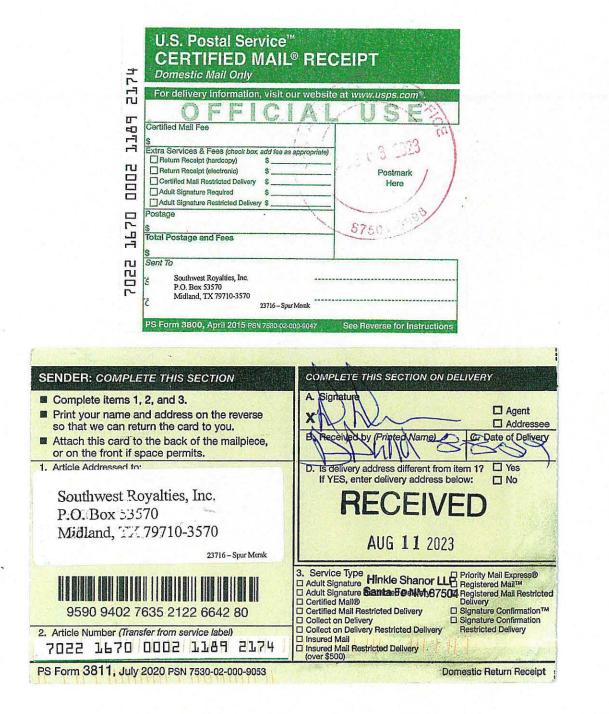
Page 103 of 113

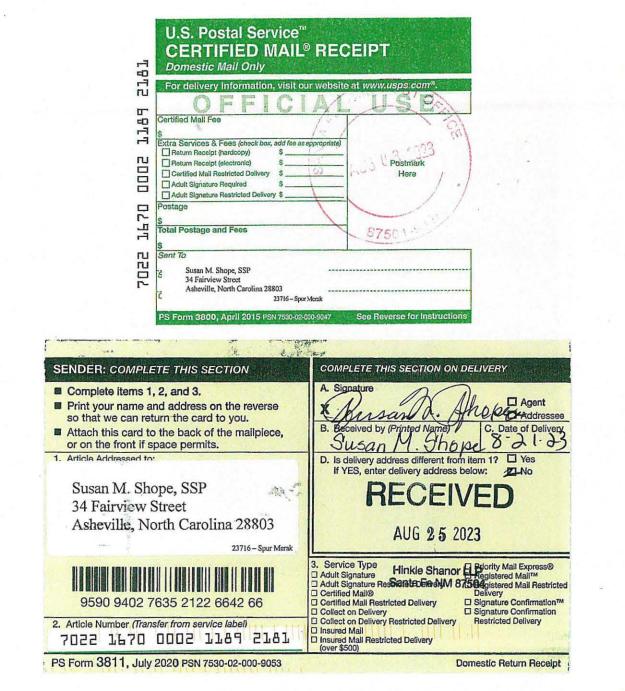


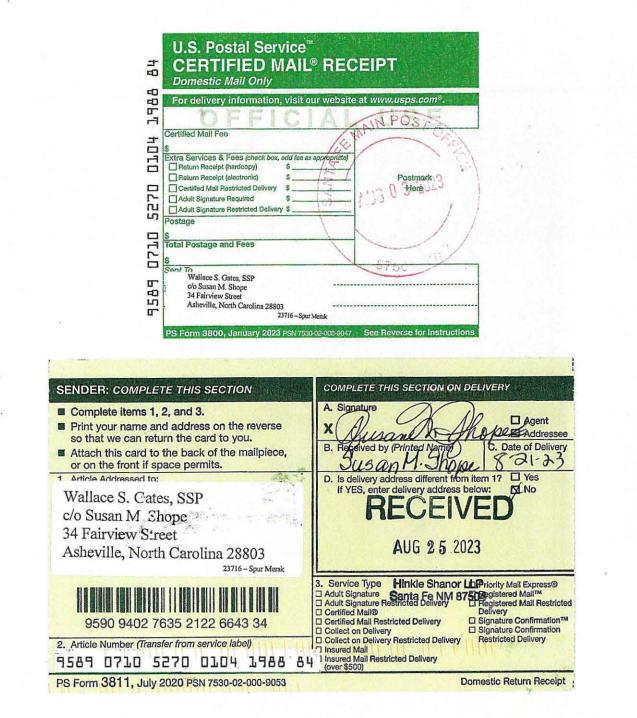


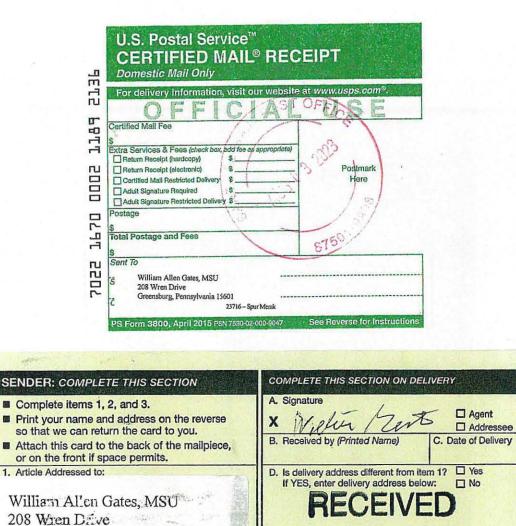


Received by OCD: 10/3/2023 9:59:37 AM









AUG 15 2023

3. Service Type Hinkle Shanor LEP riority Mail Express® Adult Signature R Santa Fei NM 8750 Registered Mail Restricted Certified Mail® Delivery

Certified Mail Restricted Delivery
 Collect on Delivery
 Collect on Delivery Restricted Delivery

 Insured Mail
 Insured Mail Restricted Delivery (over \$500) □ Signature Confirmation™ □ Signature Confirmation

Restricted Delivery

Domestic Return Receipt

Greensburg, Fennsylvania 15601

9590 9402 7635 2122 6642 42

7022 1670 0002 1189 2136 PS Form 3811, July 2020 PSN 7530-02-000-9053

2. Article Number (Transfer from service label)

23716 - Spur Merak

Affidavit of Publication Ad # 0005790969 This is not an invoice

HINKLE SHANOR, LLP POBOX 2068

SANTA FE, NM 87504

I, a legal clerk of the **Carlsbad Current Argus**, a newspaper published daily at the City of Carlsbad, in said county of Eddy, state of New Mexico and of general paid circulation in said county; that the same is a duly qualified newspaper under the laws of the State wherein legal notices and advertisements may be published; that the printed notice attached hereto was published in the regular and entire edition of said newspaper and not in supplement thereof in editions dated as follows:

08/18/2023

Legal Clerk

Subscribed and sworn before me this August 18,

2023:

State of WI, County of Brown NOTARY PUBLIC

My commission expires

KATHLEEN ALLEN Notary Public State of Wisconsin

Ad # 0005790969 PO #: 23716 # of Affidavits1

This is not an invoice

This is to notify all interest-This is to notify all interest-ed parties, including Southwest Royalties, Inc.; Root Family Holdings, LLC c/o Bryan J. Root; Breck Min-erals, LP; Jon Erick Anderson, SSP; Joanna L. McDermott; Mary Carolyn Johnson, SSP; RRA Minerals, L.L.C. c/o Ann Smith; James L.L.C. c/o Ann Smith; James Chester Bethel, Jr., SSP; David Rhea Carson, SSP; Melva Jean Myers and Earl Stephen Myers, Trustee of the Rex Thomas Meyers Exthe Rex Thomas Meyers Ex-emption Trust u/t/a dated 8/7/1995; Estate of Edward Louis Carson, dec., c/o Gayle Angela Carson dec., c/o Gayle Angela Carson Carpenter, SSP; Estate of Edward Louis Carson, dec., c/o Edward Louis Carson, Jr., SSP; Estate of Edward Louis Carson, dec., c/o Valarie Rose Carson dec., c/o Valarie Rose Carson Ryckman, SSP; Diana Louise Carson Kostka, SSP; The New Mexico Baptist Foundation, Mexico Baptist Foundation, Inc., Trustee for the New Mexico Baptist Children's Home, Inc.; COG Operating LLC; Leland Price, Inc.; First National Bank of Artesia, NM, Agent for Richard W. Whoatley, and Sarah E Wheatley and Sarah E. Wheatley, Co-Trustees of The Wheatley Family Trust u/t/a dated 2/12/1990; First u/t/a dated 2/12/1990; First National Bank of Artesia, NM, Agent for Abbe Kanner, SSP; First National Bank of Artesia, NM, Agent for Fred O. McDowell and Platform Energy III, LLC; First National Bank of Artesia, NM, Agent for Claire J. Carter, SSP; First National Bank of Artesia, NM, Agent for Dr. John N. Brentwood, SSP; First National Bank of Bank of Artesia, NM, Agent for Dr. John N. Brentwood, SSP; First National Bank of Artesia, NM, Agent for Bar-bara Bentwood McCahen, SSP; First National Bank of Artesia, NM, Agent for Ri-chard W. Bentwood and Jean T. Bentwood, Co-Trustees of The Bentwood Revocable Living Trusts; John Bedingfield, SSP; John W. Gates, SSP c/o Susan M. Shope; Robert B. Gates, SSP c/o Susan M. Shope; Wallace S. Gates, SSP c/o Susan M. Shope; Peter N. Maxwell, SSP; Jonathan V. Maxwell, SSP; David L. Maxwell, SSP; Susan M. Shope, SSP; Con-cho Oil & Gas LLC; Michael McDowell, MSU c/o Barbara W. McDowell; John W. W. McDowell; John W. Gates, LLC c/o Margaret J.

Gates; Margaret J. Gates; Gates Properties, Ltd. c/o Nada Gates; Russell Stanford Gates, MSU; William Allen gates, MSU; Rhodes Inter-ests, Ltd.; D. Lloyd Henderson and Jean E. Henderson; Leslie Lee Bayouth: Bichard M. Lowery. Henderson; Leslie Lee Bayouth; Richard M. Lowery; Jackie Kemp Jones; Estate of Mary Carolyn Johnston, dec., c/o James Tracy Johnston; Jon Erick Anderson, SSP; Estate of Ed-ward Louis Caroon dec. c/o ward Louis Carson, dec., c/o Candice Renee Kostka; Es-tate of Dianne Louise Carson Kostka dec., c/o Can-dice Renee Kostka; David Rhea Carson and Karen J. Douglas, Trustees of the Nashoba Revocable Trust dated Shoba Revocable Trust dated November 25, 2019; Estate of Richard M Lowery, dec., c/o Sharlott M Campbell; EnPlat III, LLC; Della Dawn Bedingfield; Leland Price, Mar-core, c/o Betty A Price; Mar-Bedingfield; Leland Price, Inc., c/o Betty A Price; Mar-garet Jean Gates, Trustee of the John W. Gates and Jean M. Gates Revocable Trust dated January 8, 1985; Gates Properties, Ltd., c/o Law-rence C. Gates; Estate of Helen Gates Maxwell, dec., c/o Kathleen M. Maxwell, SSP; Wallace and Vergine Gates Family Trust dated April 29, 1987, c/o Susan M. Shope; Estate of Helen Gates Maxwell, dec., c/o Sus-an Maxwell Shope, SSP; Es-tate of Helen Gates Max-well, dec., c/o David L. Max-well, SSP; Estate of Helen Gates Maxwell, dec., c/o Jonathan V. Maxwell, SSP; Estate of Helen Gates Max-well, SSP; Estate of Helen Gates Maxwell, dec., c/o Jonathan V. Maxwell, SSP; Estate of Virginia Gates Irish, dec., c/o Nancy Helen Castillo, SSP; Estate of Virginia Gates Irish, dec., c/o Kenneth William Irish, SSP; Estate of Virginia Gates Irish, dec., c/o Robert Morley Irish, SSP; The Estate of Pe-ter Maxwell, SSP; Jessica L Douglas Curley; Justin Ed-ward Douglas; Robert Sabin Douglas; and their succes-sors and assigns, that the New Mexico Oil Conserva-tion Division will conduct a hearing on an application submitted by Spur Energy tion Division will conduct a hearing on an application submitted by Spur Energy Partners, LLC (Case No. 23716). The hearing will be conducted remotely on Sep-tember 7, 2023, beginning at 8:15 a.m. To participate in the electronic hearing, reactive instructions parted see the instructions posted

OCD on the Hearings website for that date: https: //www.emnrd.nm.gov/ocd/h earing-info/. Applicant requests a one-year extension of time to commence drill-ing the wells authorized by Order No. R-21859-A. Order Order No. R-21859-A. Order No. R-21859 was issued on October 7, 2021 and ap-proved a 315-acre, more or less, standard horizontal spacing unit comprised of the S/2 of Section 7, Township 17 South, Range 30 East in Eddy County, New Mexico ("Unit"), and desig-nated Spur as operator of Mexico ("Unit"), and desig-nated Spur as operator of the Unit. The Order further pooled all uncommitted in-terests within the Yeso for-mation at a depth of 4,225' to 5,000' underlying the Unit and dedicated the Unit to the following wells unit and dedicated the Unit to the following wells ("Wells"): Merak 7 Federal 10H; Merak 7 Federal 11H; Merak 7 Federal 22H; Merak 7 Federal 51H; and Merak 7 Federal 52H. The Order re-quired Spur to commence drilling the Wells within one year of the date of the Oryear of the date of the Or-der. The Division subsequently entered Order No. R-21859-A, extending the deadline to commence drilling the Wells until October 7, 2023. Applicant's ability to commence drilling the Wells has been delayed by offset development and the need to avoid potential con-flicts with simultaneous drilling operations. Accord-ingly, Spur requests that the Division extend the deadline to commence drilling the Wells to October 7, 2024. The Wells are located ap-proximately 3 miles north-west of Loco Hills, New Mavico

Mexico. Current Argus #5790969 August 18, 2023

> Spur Energy Partners LLC Case No. 23716 Exhibit C-4