

Before the Oil Conservation Division Examiner Hearing October 5th, 2023

**Compulsory Pooling** 

Case No. 23831: Satellite State Com 703H

**Satellite State Com 803H** 

## STATE OF NEW MEXICO ENERGY, MINERALS AND NATURAL RESOURCES DEPARTMENT OIL CONSERVATION DIVISION

#### IN THE MATTER OF THE APPLICATION OF

FRANKLIN MOUNTAIN ENERGY 3, LLC FOR COMPUSLORY POOLING AND NOTICE OF OVERLAPPING SPACING UNIT, LEA COUNTY, NEW MEXICO.

**CASE NO. 23831** 

#### TABLE OF CONTENTS

**Tab A**: Compulsory Pooling Checklist

**Tab B**: Self Affirmed Declaration of Don Johnson, Land Professional

- Exhibit B.1 : Application for Case No. 23831
- Exhibit B.2: Comprehensive Development Plan
- Exhibit B.3: Satellite Wellbore Schematic
- Exhibit B.4: C-102s
- Exhibit B.5 : Lease Tract Maps/Parties to Be Pooled
- Exhibit B.6 : Summary of Contacts
- Exhibit B.7: Proposal Letters
- Exhibit B.8: AFEs
- Exhibit B.9: Pooled Parties List
- Exhibit B.10: Notice Affidavit

### **Tab C**: Self Affirmed Declaration of Ben Kessel, Geologist

- Exhibit C.1: Locator Map
- Exhibit C.2: WellBore Schematic
- Exhibit C.3: Wolfcamp A Structure Map
- Exhibit C.4: Wolfcamp A Cross Section Reference Map
- Exhibit C.5: Wolfcamp A Stratigraphic Cross Section
- Exhibit C.6: Wolfcamp A Isopach Map
- Exhibit C.7: Wolfcamp B Structure Map
- Exhibit C.8: Wolfcamp B Cross Section Reference Map
- Exhibit C.9: Wolfcamp B Stratigraphic Cross Section
- Exhibit C.10: Wolfcamp B Isopach Map
- Exhibit C.11: Regional Stress Orientation Overview

## **COMPULSORY POOLING APPLICATION CHECKLIST**

ALL INFORMATION IN THE APPLICATION MUST BE S	ALL INFORMATION IN THE APPLICATION MUST BE SUPPORTED BY SIGNED AFFIDAVITS					
Case: 23831 APPLICANT'S RESPONSE						
Date	October 5, 2023					
Applicant	Franklin Mountain Energy 3, LLC					
Designated Operator & OGRID (affiliation if applicable)	Franklin Mountain Energy 3, LLC OGRID No. 331595					
Applicant's Counsel:	Modrall, Sperling, Roehl, Harris, & Sisk, P.A.					
Case Title:	Application of Franklin Mountain Energy 3, LLC for Compulsory Pooling and Notice of Overlapping Spacing Unit, Lea County, New Mexico.					
Entries of Appearance/Intervenors:	Armstrong Energy Corporation					
Well Family	Satellite State					
Formation/Pool						
Formation Name(s) or Vertical Extent:	Wolfcamp					
Primary Product (Oil or Gas):	Oil					
Pooling this vertical extent:	Wolfcamp					
Pool Name and Pool Code:	Airstrip; Wolfcamp Pool (Code 970)					
Well Location Setback Rules:	State-Wide Rules Apply to Each Pool					
Spacing Unit	Physical Phy					
Type (Horizontal/Vertical)	Horizontal					
Size (Acres)	360-acres					
Building Blocks:	40-Acres					
Orientation:	North/South					
Description: TRS/County	W/2E/2 of Sections 24 and 25 and the NW/NE of Section 36, Township 18 South, Range 34 East, N.M.P.M., Lea County, New Mexico.					
Standard Horizontal Well Spacing Unit (Y/N), If No, describe and is approval of non-standard unit requested in this application?	Yes.					
Other Situations						
Depth Severance: Y/N. If yes, description	N/A					
Proximity Tracts: If yes, description	N/A					
Proximity Defining Well: if yes, description	N/A					
Applicant's Ownership in Each Tract	See Exhibit B.5					
Well(s)						
Name & API (if assigned), surface and bottom hole location, footages, completion target, orientation, completion status (standard or non-standard)	Add wells as needed					
Well #1: Satellite State Com 703H	API (Not yet assigned) SHL: 1065' FNL & 2060' FEL, Section 36, T18S, R34E BHL: 130' FNL & 1680' FEL, Section 24, T18S, R34E Completion Target: Wolfcamp A (Approx. 10,911' TVD)					



Received by OCD: 10/3/2023 4:06:37 PM	Page 4 of
Well #2: Satellite State Com 803H	API (Not yet assigned) SHL: 1065' FNL & 2110' FEL, Section 36, T18S, R34E BHL: 130' FNL & 2305' FEL, Section 24, T18S, R34E Completion Target: Wolfcamp B (Approx. 11,568' TVD)
Horizontal Well First and Last Take Points	See Exhibit B.4
Completion Target (Formation, TVD and MD)	See Exhibit B.7
AFE Capex and Operating Costs	
Drilling Supervision/Month \$	\$9,000.00
Production Supervision/Month \$	\$900.00
Justification for Supervision Costs	See Exhibit B Pargraph 31
Requested Risk Charge	200%
Notice of Hearing	
Proposed Notice of Hearing	Exhibit B.10
Proof of Mailed Notice of Hearing (20 days before hearing)	Exhibit B.10
Proof of Published Notice of Hearing (10 days before hearing)	Exhibit B.10
Ownership Determination	
Land Ownership Schematic of the Spacing Unit	Exhibit B.5
Tract List (including lease numbers and owners)	Exhibit B.5
If approval of Non-Standard Spacing Unit is requested, Tract List (including lease numbers and owners) of Tracts subject to notice requirements.	N/A
Pooled Parties (including ownership type)	See Exhibit B.5 & Exhibit B.9
Unlocatable Parties to be Pooled	See Exhibit B.5 & Exhibit B.9
Ownership Depth Severance (including percentage above & below)	N/A
Joinder	
Sample Copy of Proposal Letter	Exhibit B.7
List of Interest Owners (ie Exhibit A of JOA)	Exhibit B.5
Chronology of Contact with Non-Joined Working Interests	Exhibit B.6
Overhead Rates In Proposal Letter	Exhibit B.7
Cost Estimate to Drill and Complete	Exhibit B.8
Cost Estimate to Equip Well	Exhibit B.8
Cost Estimate for Production Facilities	Exhibit B.8
Geology	
Summary (including special considerations)	Exhibit C
Spacing Unit Schematic	Exhibit C.1
Gunbarrel/Lateral Trajectory Schematic	Exhibit C.1
Well Orientation (with rationale)	Exhibit C.11
Target Formation	Exhibit C.3 to C.6 & Exhibit C.7 to C.9
HSU Cross Section	Exhibit C.5 & Exhibit C.9
Depth Severance Discussion	N/A
Forms, Figures and Tables	Having 10 F 32
Felensed to Imaging: 10/3/2023 4:43:30 PM No.	el Hearing 10-5-23 . շ <b>ջջ</b> նկ supplement when finalized.

Tracts	Exhibit B.5		
Summary of Interests, Unit Recapitulation (Tracts)	Exhibit B.5		
General Location Map (including basin)	Exhibit C.1		
Well Bore Location Map	Exhibit C.2		
Structure Contour Map - Subsea Depth	Exhibit C.3 & Exhibit C.7		
Cross Section Location Map (including wells)	Exhibit C.4 & Exhibit C.8		
Cross Section (including Landing Zone)	Exhibit C.5 & Exhibit C.9		
Additional Information			
Special Provisions/Stipulations	N/A		
CERTIFICATION: I hereby certify that the information provi	ded in this checklist is complete and accurate.		
Printed Name (Attorney or Party Representative):	Deana M. Bennett		
Signed Name (Attorney or Party Representative):	/s/ Deana M. Bennett		
Date:	10/3/202		

## STATE OF NEW MEXICO ENERGY, MINERALS AND NATURAL RESOURCES DEPARTMENT OIL CONSERVATION DIVISION

APPLICATIONS OF FRANKLIN MOUNTAIN ENERGY 3, LLC FOR COMPULSORY POOLING AND NOTICEOF OVERLAPPING SPACING UNIT, LEA COUNTY, NEW MEXICO.

CASE NOS. 23831 & 23832 (Satellite E/2 Wolfcamp)

### SELF AFFIRMED DECLARATION OF DON JOHNSON

Don Johnson hereby states and declares as follows:

- 1. I am over the age of 18, I am a landman for Franklin Mountain Energy 3, LLC ("Franklin"), and I have personal knowledge of the matters stated herein. I have previously testified before the Oil Conservation Division ("Division") and my credentials as an expert petroleum landman were accepted by the Division as a matter of record.
- 2. My area of responsibility at Franklin includes the area of Lea County in New Mexico.
- 3. I am familiar with the applications filed by Franklin in these cases, which are attached as **Exhibit B.1**.
  - 4. I am familiar with the status of the lands that are subject to the applications.
- 5. I submit the following information pursuant to NMAC 19.15.4.12.A(1) in support of the above referenced applications.
- 6. The purpose of the applications is to force pool all uncommitted interests into the horizontal spacing units described below, and in the wells to be drilled in the units.

Received by OCD: 10/3/2023 4:06:37 PM

Page 7 of 58

7. No opposition is expected because the interest owners being pooled have been

contacted regarding the proposed wells, but have failed or refused to voluntarily commit their

interests in the wells.

8. The spacing units and wells that Franklin is proposing in these cases are part of a

comprehensive development plan, covering portions of multiple sections. Franklin's Development

Overview is attached as **Exhibit B.2.** It is Franklin's intent to fully and efficiently develop all of

the acreage included in its comprehensive development plan.

9. Exhibit B.2 identifies Franklin's plans to develop four well groups, the Gold wells,

Satellite wells, Parallel wells, and the Cross wells. Exhibit B.2 also shows the overlapping areas

between the four development areas. Franklin's acreage across these sections is identified by

yellow shading.

10. As shown on Exhibit B.2, the Satellite wells and the Cross wells overlap in the N/2

of Section 36, Township 18 South, Range 34 East. Franklin's applications for the Satellite wells

and the Cross wells identified on Exhibit B.2 included notice regarding the overlap of the units.

There are no existing wells in Section 36 or existing units that encompass Section 36. However,

to the extent notice to operators and working interest owners is required, Franklin satisfied the

notice requirements of Rule 19.15.16.15(B)(9), which requires notice to "all operators and

working interest owners of record or known to the applicant in the existing and new well's spacing

units." Franklin's applications were sent to the working interest owners in each of the proposed

Satellite and Cross units identified on Exhibit B.2. There are no operators of any wells in the N/2

of Section 36.

11. Franklin's overlapping development plans are intentionally designed to maximize

the efficient production of hydrocarbons, prevent waste, and protect correlative rights. The plan

Received by OCD: 10/3/2023 4:06:37 PM

Page 8 of 58

will allow oil and gas reserves located in the N/2 of Section 35 that could otherwise be

unrecoverable due to drilling constraints and set-back requirements to be developed. Additionally,

the proposed development will allow for consolidated well pads, facilities, and infrastructure,

significantly minimizing surface disturbances and impacts to rangeland and habitat. Franklin has

analyzed this concept internally, from both the drilling engineer perspective and reservoir engineer

perspective, and Franklin's team has concluded that this layout will not result in waste or

negatively impact correlative rights.

12. **Exhibit B.3** is a wellbore schematic showing Franklin's development plan for the

Satellite wells, which involve Sections 24, 25 and 36, Township 18 South, Range 34 East. Franklin

has submitted a total of four applications to cover these sections as follows: Case Nos. 23829 and

23830 (W/2 Wolfcamp wells) and Case Nos. 23831 and 23832 (E/2 Wolfcamp wells).

13. In these two cases, Franklin is proposing four Wolfcamp wells as follows: Case No.

23831—Satellite State Com 703H and Satellite State Com 803H (W/2/E/2) and Case No. 23832—

Satellite State Com 704H and Satellite State Com 804H (E/2E/2).

14. In Case No. 23831, Franklin seeks an order from the Division pooling all

uncommitted mineral interests within a 360-acre, more or less, Wolfcamp horizontal spacing unit

comprising the W/2E/2 of Sections 24 and 25, and the NW/NE of Section 36, Township 18 South,

Range 34 East, N.M.P.M., Lea County, New Mexico.

15. This spacing unit will be dedicated to the Satellite State Com 703H and Satellite

State Com 803H wells, to be horizontally drilled.

16. In Case No. 23832, Franklin seeks an order from the Division pooling all

uncommitted mineral interests within a 360-acre, more or less, Wolfcamp horizontal spacing unit

6

comprising the E/2E/2 of Sections 24 and 25, and the NE/NW of Section 36, Township 18 South, Range 34 East, N.M.P.M., Lea County, New Mexico

- 17. This spacing unit will be dedicated to the Satellite State Com 704H and Satellite State Com 804H wells, to be horizontally drilled.
  - 18. Attached as **Exhibit B.4** are the proposed C-102s for the wells.
- 19. The C-102s identify the proposed surface hole locations and the bottom hole locations, as well as the first and last take points. The C-102s also identify the pool and pool code.
  - 20. The wells will develop the AIRSTRIP; WOLFCAMP POOL [CODE 970].
  - 21. This is an oil pool with 40-acre building blocks.
  - 22. This pool is governed by the state-wide horizontal well rules.
  - 23. The producing areas for the wells are expected to be orthodox.
  - 24. There are no depth severances within the proposed spacing units.
- 25. **Exhibit B.5** includes a lease tract map outlining the units being pooled. Exhibit B.5 also includes a unit recapitulation for each unit.
- 26. I have conducted a diligent search of the public records in the county where the wells are located, and conducted phone directory and computer searches to locate contact information for parties entitled to notification, and mailed the unleased mineral interest owners well proposals, including an Authorization for Expenditure.
- 27. In my opinion, Franklin has made a good faith effort to obtain voluntary joinder of the unleased mineral interest owners in the proposed well.
  - 28. **Exhibit B.6** is a summary of my contacts with the working interest owners.

Received by OCD: 10/3/2023 4:06:37 PM

Page 10 of 58

29. **Exhibit B.7** are sample well proposal letters that were sent to all working interest owners. The proposal letters identify the proposed surface hole and bottom hole locations and

approximate TVD/MD for the wells.

30. **Exhibit B.8** contains the Authorization for Expenditure for the proposed wells. The

estimated costs of the wells set forth therein is fair and reasonable, and is comparable to the costs

of other wells of similar depths and length drilled in this area of New Mexico.

31. Franklin requests overhead and administrative rates of \$9,000 month for drilling a

well and \$900 month for a producing well. These rates are fair, and comparable to the rates

charged by other operators for wells of this type in this area of Southeastern, New Mexico. Franklin

requests that these rates be adjusted periodically as provided in the COPAS Accounting Procedure.

32. Franklin requests the maximum cost plus 200% risk charge be assessed against non-

consenting unleased mineral interest owners.

- 33. Franklin requests that it be designated operator of the well.
- 34. The parties Franklin is seeking to pool were notified of this hearing.
- 35. Franklin seeks to pool overriding royalty interest owners, and they were also

provided notice of this hearing.

- 36. **Exhibit B.9** is a list of the parties being pooled, for each case.
- 37. **Exhibit B.10** is an affidavit of notice prepared by counsel for Franklin that shows

the parties who were notified of this hearing, the status of whether they received notice, and an

affidavit of publication from the Hobbs News-Sun newspaper, showing that notice of this hearing

was published on August 20, 2023.

38. The attachments to this declaration were prepared by me, or compiled from

company business records, or were prepared at my direction.

R

39. In my opinion, the granting of this application is in the interests of conservation and the prevention of waste.

[Signature page follows]

I attest under penalty of perjury under the laws of the State of New Mexico that the information provided herein is correct and complete to the best of my knowledge and belief.

Dated: September 27, 2023

Don Johnson

Released to Imaging: 10/3/2023 4:43:30 PM

Received by OCD: 10/3/2023/4006137PPM

Page 13 bf 58

STATE OF NEW MEXICO ENERGY, MINERALS AND NATURAL RESOURCES DEPARTMENT OIL CONSERVATION DIVISION

APPLICATION OF FRANKLIN MOUNTAIN ENERGY 3, LLC FOR COMPULSORY POOLING AND NOTICE OF OVERLAPPING SPACING UNIT, LEA COUNTY, NEW MEXICO

CASE NO. <u>23831</u>

**APPLICATION** 

Franklin Mountain Energy 3, LLC ("Franklin"), OGRID Number 331595, through its undersigned attorneys, hereby files this application with the Oil Conservation Division ("Division") pursuant to the provisions of NMSA 1978, § 70-2-17, for an order pooling all uncommitted mineral interests within a 360-acre, more or less, Wolfcamp horizontal spacing unit comprising the W/2E/2 of Sections 24 and 25 and the NW/NE of Section 36, Township 18 South, Range 34 East, N.M.P.M., Lea County, New Mexico. Franklin also hereby provides notice that the spacing unit proposed in this application will partially overlap a spacing unit in Section 36, Township 18 South, Range 34 East, N.M.P.M. Lea County, New Mexico. In support of this application, Franklin states as follows:

1. Franklin has an interest in the subject lands and has a right to drill and operate a well thereon.

2. Franklin seeks to dedicate W/2E/2 of Sections 24 and 25 and the NW/NE of Section 36, Township 18 South, Range 34 East, N.M.P.M., Lea County, New Mexico to form a standard 360-acre, more or less, Wolfcamp horizontal spacing unit.

Exhibit B-1

11

- 3. Franklin plans to drill the **Satellite State Com 703H and Satellite State Com 803H wells** to a depth sufficient to test the Wolfcamp formation. The wells will be horizontally drilled, and the producing area for the wells is expected to be orthodox.
- 4. Franklin also hereby provides notice that the spacing unit proposed in this application will partially overlap a spacing unit in Section 36, Township 18 South, Range 34 East, N.M.P.M. Lea County, New Mexico.
- 5. Franklin sought, but has been unable to obtain, a voluntary agreement from all interest owners in the Wolfcamp formation underlying the proposed spacing unit to participate in the drilling of the wells or to otherwise commit their interests to the wells.
- 6. The pooling of all interests in the Wolfcamp formation underlying the proposed unit will prevent the drilling of unnecessary wells, prevent waste and protect correlative rights.

WHEREFORE, Franklin requests this application be set for hearing before an Examiner of the Oil Conservation Division on October 5, 2023 and after notice and hearing as required by law, the Division enter its order:

- A. Pooling all uncommitted interests in the Wolfcamp formation underlying a horizontal spacing unit within the W/2E/2 of Sections 24 and 25 and the NW/NE of Section 36, Township 18 South, Range 34 East, N.M.P.M., Lea County, New Mexico;
  - B. Approving, to the extent necessary, the proposed overlapping spacing unit;
  - C. Designating Franklin as operator of this unit and the wells to be drilled thereon;
- D. Authorizing Franklin to recover its costs of drilling, equipping and completing the wells;
- E. Approving actual operating charges and costs charged for supervision, together with a provision adjusting the rates pursuant to the COPAS accounting procedure; and

F. Setting a 200% charge for the risk involved in drilling and completing the wells in the event a working interest owner elects not to participate in the wells.

Respectfully submitted,

MODRALL, SPERLING, ROEHL, HARRIS & SISK, P.A.

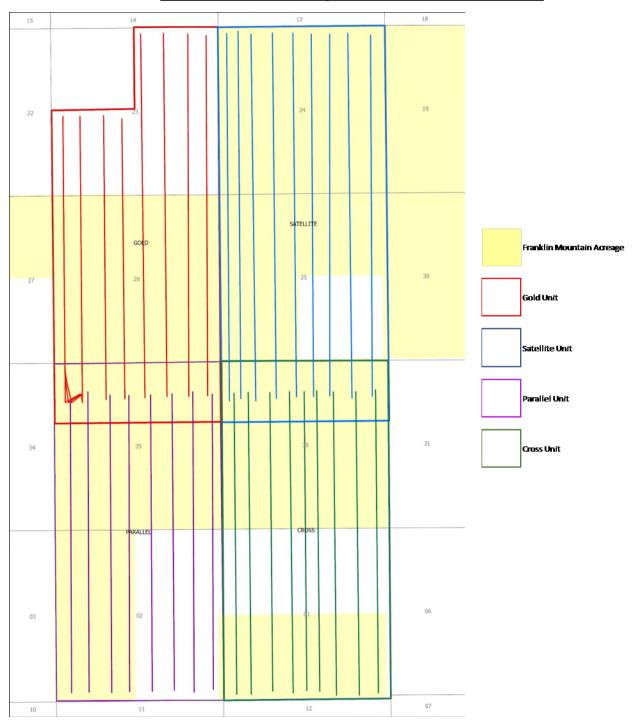
By:/s/ Deana M. Bennett

Earl E. DeBrine, Jr.
Deana M. Bennett
Post Office Box 2168
500 Fourth Street NW, Suite 1000
Albuquerque, New Mexico 87103-2168

Telephone: 505.848.1800 *Attorneys for Applicant* 

CASE NO. <u>23831</u>: Application of Franklin Mountain Energy 3, LLC for compulsory pooling and notice of overlapping unit, Lea County, New Mexico. Applicant seeks an order from the Division pooling all uncommitted mineral interests within a 360-acre, more or less, Wolfcamp horizontal spacing unit comprising the W/2E/2 of Sections 24 and 25 and the NW/NE of Section 36, Township 18 South, Range 34 East, N.M.P.M., Lea County, New Mexico. This spacing unit will be dedicated to the **Satellite State Com 703H and Satellite State Com 803H wells**, to be horizontally drilled. The producing area for the wells is expected to be orthodox. The spacing unit proposed in this application will partially overlap a spacing unit in Section 36, Township 18 South, Range 34 East, N.M.P.M. Lea County, New Mexico. Also to be considered will be the cost of drilling and completing said wells, the allocation of these costs as well as the actual operating costs and charges for supervision, designation of Franklin Mountain Energy 3, LLC as operator of the wells, and a 200% charge for risk involved in drilling said wells. Said area is located approximately 24 miles west of Hobbs, New Mexico.

## **Field Development Overview**

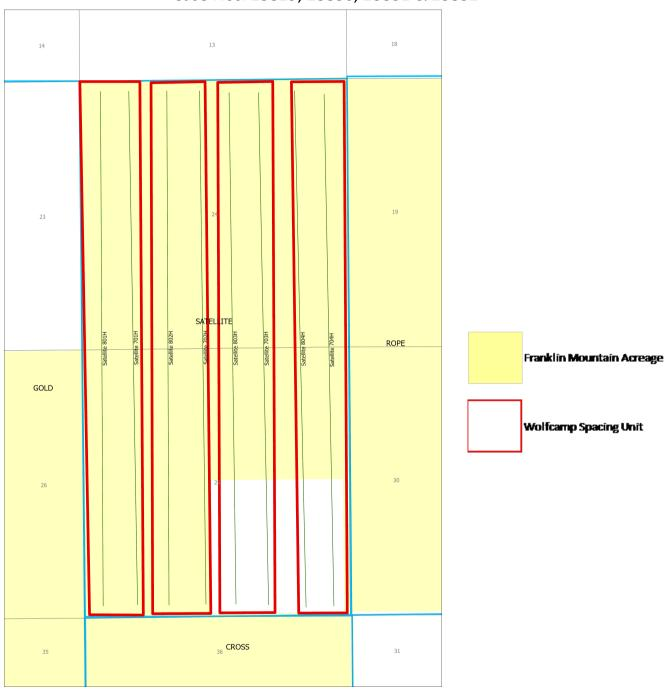


1 Mile



## **Development Overview**

Case Nos. 23829, 23830, 23831 & 23832



1 Mile

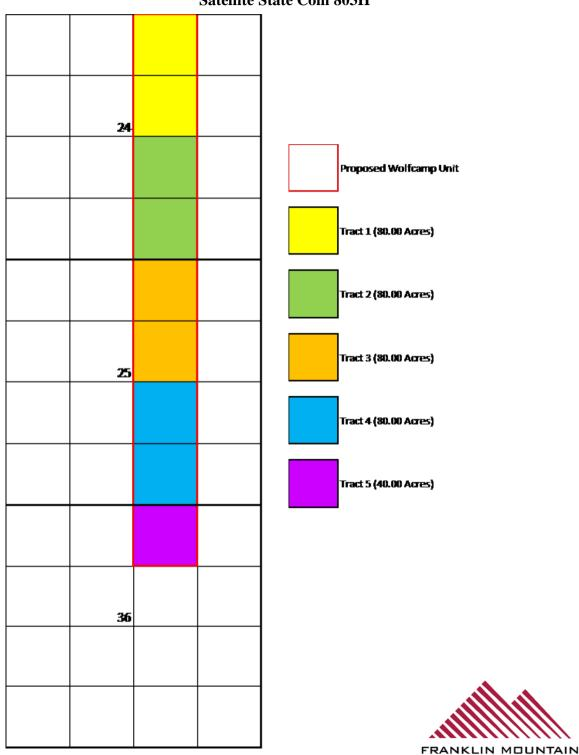


## Lease Tract Map Case No. 23831

## W/2E/2 of Sections 24 & 25 NW/4NE/4 of Section 36 - T18S-R34E

**360.00** Acres

Satellite State Com 703H Satellite State Com 803H



**ENERGY** 

Summary of Interests
Case No. 23831
W/2E/2 of Sections 24 & 25 NW/4NE/4 of Section 36 T18S-R34E 360.00 Acres
Satellite State Com 703H
Satellite State Com 803H

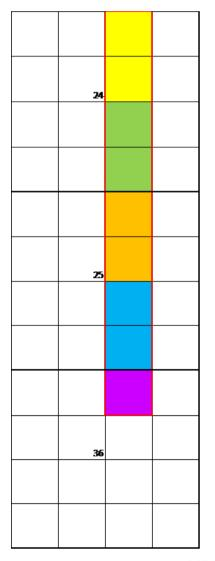
Commited Working Interest				
Franklin Mountain Energy 3, LLC	56.369022%			
Uncommited Working Interest				
T.H. McElvain Oil & Gas, LLLP	11.382266%			
Slash Exploration, LP	10.026490%			
Open	22.22222%			
Total:	100.000000%			



## Unit Recapitulation Case No. 23831

## W/2E/2 of Sections 24 & 25 NW/4NE/4 of Section 36 -T18S-R34E 360.00 Acres Satellite State Com 703H Satellite State Com 803H

Commited Working Interest			
Franklin Mountain Energy 3, LLC	56.369022%		
Uncommited Working Inte	rest		
T.H. McElvain Oil & Gas, LLLP	11.382266%		
Slash Exploration, LP	10.026490%		
Open	22.22222%		
Total:	100.000000%		



Tract	Lease	%
1	VB-1876	22.2222%
2	VB-1877	22.2222%
3	VB-1049	22.2222%
4	OPEN	22.2222%
5	LO-4883	11.1112%



# **Summary of Contacts** (W/2E/2: Case Nos. 23831)

- Franklin retained a broker who conducted extensive title work to determine the working interest owners and other interest owners.
- Franklin searched public records, phone directory, and various different types of internet searches.
- Franklin sent well proposal letters to the working int4erest owners on or around July 18, 2023.
- Franklin proposed general terms of a Joint Operating Agreements (JOA) within the well proposal letters sent to working interest owners.
- Franklin had multiple communications with the uncommitted working interest owners, which I have outlined in the chart below.
- Franklin filed the application to force pool uncommitted working interest owners who had not entered in to an agreement.
- Franklin's counsel sent notices of the force pooling applications to the addresses of record for the uncommitted interest owners and also for overriding royalty interest owners.
- Franklin also published notice in a newspaper of general circulation in the county where the wells will be located.

Name	Ownership	Date	Proposal Letter	Follow Up
	Type	Proposal Letter Sent	Received	
T.H. McElvain Oil and Gas LLLP	WI	7/18/2023	7/20/2023	Communicating with TH McElvain, negotiating JOA
Slash Exploration LP	WI	7/18/2023	7/24/2023	Received email Sept 6 <sup>th</sup> acknowledging proposals, asking about pooling plans, continued communications with FME's Director of Land



Sent via USPS: 9400109205568758357811

July 18, 2023

T.H. McElvain Oil & Gas LLLP 1819 Denver West Drive, Suite 260 Lakewood, CO 80401 Attn: Land Dept, Permian Basin

### **RE:** Well Proposals

Township 18 South, Range 34 East Section 24: W2E2, Section 25: W2E2, Section 36: NWNE Lea County, New Mexico 360.00 acres, more or less

Dear Working Interest Owner:

Franklin Mountain Energy 3, LLC ("FME3"), as Operator, hereby proposes the drilling and completion of the following wells:

Well Name	Target Formation	Total Vertical Depth	Measure d Depth	SHL	BHL	Total AFE	Order
Satellite State Com 703H	WCA	10911	20,911'	Sec 36- T18S-R34E 1065 FNL 2060 FEL	Sec 24- T18S- R34E 130 FNL 1680 FEL	\$11,650,592.43	N/A
Satellite State Com 803H	WCB	10568	20,568'	Sec 36- T18S-R34E 1065 FNL 2110 FEL	Sec 24- T18S- R34E 130 FNL 2305 FEL	\$11,783,083.07	N/A

FME3 reserves the right to modify the locations and drilling plans described above in order to comply with any requirements from a governing regulatory agency or to address any topography, environmental and/or cultural concerns.

FME3 is proposing to drill and complete the aforementioned wells under the terms of a modified, wellbore specific 1989 AAPL form Operating Agreement with the following general provisions:

- 100/300% Non-Consenting Penalty
- \$9,000/\$900 Drilling and Producing Rate
- Franklin Mountain Energy 3, LLC designated as Operator



Should you be interested in participating under an Operating Agreement, with your working interest, FME3 will send you our proposed form.

Please indicate your election in the space provided on the following page, sign and return this letter, along with a signed copy of the enclosed AFE. If you do not wish to participate, FME3 proposes a term assignment or lease at the following terms:

The foregoing offer is non-binding in nature until a definitive agreement and/or conveyance documents are negotiated and agreed to by each party. FME3 is under no obligation to negotiate, lease or purchase your interest.

Please return your signed documents to Don Johnson at <u>djohnson@fmellc.com</u> or to the address provided below at your earliest convenience.

FME3 looks forward to working with you or your company on this proposed development and encourages you to call with any questions pertaining to these plans. However, please be advised that, in the near term, FME3 will file an application for compulsory pooling to pool any uncommitted owners.

Should you have any questions, please do not hesitate to contact the undersigned at (720) 414-7863.

Respectfully,

Franklin Mountain Energy 3, LLC

Don Johnson

Sr. Land Analyst



Satemite	e State Com 703H:	
	_ I/We hereby elect to participate in the <b>Satellite State Com 703H</b> well I/We hereby elect <b>NOT</b> to participate in the <b>Satellite State Com 703H</b>	
Satellite	e State Com 803H:	
	_ I/We hereby elect to participate in the <b>Satellite State Com 803H</b> well I/We hereby elect <b>NOT</b> to participate in the <b>Satellite State Com 803H</b>	l well.
Owner: '	T.H. McElvain Oil and Gas LLLP	
Ву:		
Printed I	Name:	
Title:		
Date:		



Franklin Mountain Energy 3, LLC 44 Cook Street, Suite 1000 Denver, CO 80206 Phone: 720-414-7868 franklinmountainenergy.com

		Intangible Drilling Costs	
Major	Minor	Description	Amount
225	5	ADMINISTRATIVE OVERHEAD	\$4,500
225	10	CASING CREW & EQPT	\$50,000
225	15	CEMENTING INTERMEDIATE CASING	\$40,000
225	16	CEMENTING PRODUCTION CASING	\$80,000
225	20	CEMENTING SUFACE CASING	\$36,000
225	25	COMMUNICATIONS	\$21,000
225	30	COMPLETION FLUIDS	\$6,000
225	34	CONSTRUCTION/LOCATION & ROAD	\$45,000
225	40	CONTRACT LABOR	\$55,000
225	45	DAMAGES	\$15,000
225	50	DAYWORK CONTRACT	\$585,000
225	55	DRILLING - DIRECTIONAL	\$220,000
225	60	DRILLING - FOOTAGE	\$90,000
225	65	DRILLING BITS	\$100,000
225	70	ELECTRICAL POWER\GENERATION	\$0
225	75	ENGINEERING	\$21,000
225	80	ENVIRONMENTAL SERVICES	\$210,000
225	84	EQUIPMENT RENTAL DOWNHOLE	\$50,000
225	85	EQUIPMENT RENTAL	\$50,000
225	90	FISHING TOOLS/SERVICES	\$0
225	95	HEALTH & SAFETY	\$9,000
225	100	HOUSING AND SUPPORT SERVICES	\$19,000
225	105	INSURANCE	\$1,900
225	106	INSPECTIONS	\$17,000
225	110	LEGAL, TITLE SERVICES	\$6,000
225	115	MATERIALS & SUPPLIES	\$5,000
225	120	MISCELLANEOUS	\$5,000
225	125	MOUSE/RATHOLE/CONDUCT PIPE	\$31,000
225	130	MUD & CHEMICALS	\$190,000
225	140	OPENHOLE LOGGING	\$0
225	141	CASED HOLE LOGGING	\$0
225	145	PERMITS, LICENSES, ETC	\$20,000
225	150	POWER FUEL & WATER HAULING	\$170,000
225	155	RIG MOVE & RACKING COSTS	\$130,000
225	160	RIG UP TEAR OUT & STANDBY	\$0
225	163	SITE RESTORATION	\$10,000
225	165	STAKING & SURVEYING	\$6,000
225	170	SUPERVISION	\$75,600
225	175	SUPERVISION - GEOLOGICAL	\$41,400
225	180	TRANSPORTATION/TRUCKING	\$22,000
225	178	TAXES	\$134,057
225	35	CONTINGENCY COSTS 5%	\$121,870
		Total Intangible Drilling Costs:	\$2,693,327

Tangible Drilling Costs					
Major	Minor	Description	Amount		
230	10	INTERMEDIATE CASING & ATTACHMENTS	\$173,758		
230	20	PACKERS/SLEEVES/PLUGS	\$66,000		
230	25	PRODUCTION CASING & ATTACHMENTS	\$1,144,050		
230	35	SURFACE CASING & ATTACHMENTS	\$169,740		
230	45	WELLHEAD EQUIPMENT/CASING BOWL	\$70,000		
230	40	TAXES	\$89,295		
ı		Total Tangible Drilling Costs:	\$1.712.843		

Tangible Facility Costs				
Major	Minor	Description	Amount	
270	10	FACILITY PIPE/VALVES/FITTINGS	\$180,000	
270	15	CONTAINMENT	\$0	
270	25	DEHYDRATION	\$0	
270	30	PRIMARY POWER MATERIALS	\$56,000	
270	50	FLOWLINES / PIPELINE / HOOKUP	\$47,000	
270	60	H2S TREATING EQUIPMENT	\$0	
270	65	SEPARATION EQUIPMENT	\$125,000	
270	66	ROAD/LOCATION/FENCING/REPAIRS	\$0	
270	75	PRE-FABRICATED SKIDS	\$0	
270	86	FACILITY SURFACE EQUIPMENT	\$137,000	
270	90	H2S SAFETY SYSTEM	\$4,000	
270	100	CONTROL / INSTRUMENT / METERS / SCADA	\$86,000	
270	110	TANKS & WALKWAYS	\$90,000	
270	130	MECHANICAL BATTERY BUILD	\$154,000	
270	132	EI&C BATTERY BUILD	\$45,000	
270	134	CONTROLS AND SCADA BATTERY BUILD	\$5,000	
270	136	PRIMARY POWER BUILD	\$56,000	
270	138	FLOWLINE INSTALLATION	\$27,000	
270	140	SIGNAGE	\$250	
270	125	TAXES	\$55,674	
		Total Tangible Facility Costs:	\$1,067,924	

Total Drill:	\$4,406,170.14
Total Completion:	\$6,045,445.54
Total Facility:	\$1,198,976.75
Total DC Intangible:	\$8,190,172.54
Total DC Tangible:	\$2,261,443.14

Intangible Completion Costs			
Major	Minor	Description	Amount
240	5	ADMINISTRATIVE OVERHEAD	\$8,200
240	10	CASED HOLE LOGS & SURVEYS	\$6,635
240	15	CASING CREW & EQPT	\$0
240	20	COILED TUBING/SNUBBING UNIT	\$194,313
240	25	COMMUNICATIONS	\$1,896
240	30	COMPANY DIRECT LABOR	\$0
240	35	COMPLETION/WORKOVER RIG	\$75,000
240	45	CONTRACT LABOR/ROUSTABOUTS	\$23,697
240	50	DAMAGES/RECLAMATION	\$1,896
240	55	DISPOSAL SOLIDS	\$2,844
240	60	ELECTRICAL POWER\GENERATION	\$0
240	62	ENGINEERING	\$5,687
240	65	ENVIRONMENTAL/CLEANUP	\$0
240	70	FISHING TOOLS / SERVICES	\$0
240	71	FLUIDS/HAULING/DISPOSAL	\$180,000
240	72	FRAC WATER/COMPLETION FLUID	\$470,000
240	75	FUEL, POWER/DIESEL	\$550,000
240	80	HEALTH & SAFETY	\$4,700
240	85	HOUSING AND SUPPORT SERVICES	\$14,000
240	90	MATERIALS & SUPPLIES	\$0
240	95	MISCELLANEOUS	\$0
240	100	MUD & CHEMICALS	\$10,000
240	110	P&A/TA COSTS	\$0
240	115	PERFORATING/WIRELINE SERVICE	\$265,403
240	120	PIPE INSPECTION	\$0
240	125	ROAD, LOCATIONS REPAIRS	\$2,000
240	130	STIMULATION	\$2,616,000
240	135	SUBSURFACE EQUIPMENTAL RENTAL	\$37,915
240	140	SUPERVISION	\$90,047
240	145	SURFACE EQUIP RENTAL	\$189,573
240	150	TRANSPORTATION/TRUCKING	\$2,844
240	155	WATER TRANSFER	\$56,872
240	160	WELDING SERVICES	\$0
240	165	WELL TESTING/FLOWBACK	\$165,000
240	148	TAXES	\$273,599
240	40	CONTINGENCY COSTS 5%	\$248,726
		Total Intangible Completion Costs:	\$5,496,846

		Tangible Completion Costs	
Major	Minor	Description	Amount
245	5	ARTIFICIAL LIFT	\$175,000
245	15	FLOWLINES	\$20,000
245	25	FRAC STRING	\$0
245	40	PACKERS/SLEEVES/PLUGS/GL MANDRELS	\$0
245	45	PRODUCTION LINER	\$0
245	50	PRODUCTION PROCESSING FACILITY	\$0
245	55	PRODUCTION TUBING	\$150,000
245	60	RODS/PUMPS	\$0
245	65	SUBSURFACE EQUIPMENT	\$50,000
245	75	WELLHEAD EQUIPMENT	\$125,000
245	70	TAXES	\$28,600
		Total Tangible Completion Costs:	\$548,600

Intangible Facility Costs				
Major	Minor	Description	Amount	
265	5	CONSULTING	\$18,100	
265	12	COMPANY DIRECT LABOR	\$0	
265	20	DAMAGES/ROW/PERMITS, ETC	\$24,000	
265	22	PAD/ROAD CONSTRUCTION	\$50,000	
265	25	ENGINEERING / SCIENCE	\$22,000	
265	40	HEALTH/SAFETY/ENVIRONMENTAL	\$0	
265	45	CONTRACT LABOR & SERVICES	\$0	
265	60	OVERHEAD	\$3,000	
265	80	SURVEY / PLATS / STAKINGS	\$1,500	
265	85	TRANSPORTATION / TRUCKING	\$0	
265	83	TAXES	\$6,523	
265	10	CONTINGENCY COSTS 5%	\$5,930	
		Total Intangible Facility Costs:	\$131,053	

	Office 0s	e omy.	
1			
1			
1			
1			
1			
1			
1			
1			
1			
1			
1			
1			
1			
1			
1			
I			
I			
1			

THIS A	THIS AUTHORITY FOR EXPENDITURE IS BASED ON COST ESTIMATES. BILLING WILL REFLECT YOUR PROPORTINATE SHARE OF THE ACTUAL INVOICE COSTS.						
Operator: Approved By:	Franklin Mouvenin Energy 3, LLC	- Date:	6/21/2023				
	Craig Walters Chief Executive Officer						
WI Owner:							
Approved By:		Date:					
Printed Name:		Title:					

\$11,650,592.43

ALL PARTICIPANTS MUST CARRY THEIR OWN CONTROL OF WELL INSURANCE AND ATTACH A CERTIFICATE OF INSURANCE TO THIS ELECTION OR INSURE WITH FME3



Franklin Mountain Energy 3, LLC 44 Cook Street, Suite 1000 Denver, CO 80206 Phone: 720-414-7868 franklinmountainenergy.com

37.	24"	Intangible Drilling Costs	A
Major		Description	Amount
225	5	ADMINISTRATIVE OVERHEAD	\$5,200
225	10	CASING CREW & EQPT	\$55,000 \$40,000
225	15	CEMENTING INTERMEDIATE CASING	
225	16	CEMENTING PRODUCTION CASING	\$85,000
225	20	CEMENTING SUFACE CASING	\$36,000
225	25	COMMUNICATIONS	\$22,000
225	30	COMPLETION FLUIDS	\$6,000
225	34	CONSTRUCTION/LOCATION & ROAD	\$45,000
225	40	CONTRACT LABOR	\$60,000
225	45	DAMAGES	\$15,000
225	50	DAYWORK CONTRACT	\$650,000
225	55	DRILLING - DIRECTIONAL	\$230,000
225	60	DRILLING - FOOTAGE	\$90,000
225	65	DRILLING BITS	\$110,000
225	70	ELECTRICAL POWER\GENERATION	\$0
225	75	ENGINEERING	\$25,200
225	80	ENVIRONMENTAL SERVICES	\$220,000
225	84	EQUIPMENT RENTAL DOWNHOLE	\$60,000
225	85	EQUIPMENT RENTAL	\$60,000
225	90	FISHING TOOLS/SERVICES	\$0
225	95	HEALTH & SAFETY	\$11,000
225	100	HOUSING AND SUPPORT SERVICES	\$21,000
225	105	INSURANCE	\$2,200
225	106	INSPECTIONS	\$20,000
225	110	LEGAL, TITLE SERVICES	\$6,000
225	115	MATERIALS & SUPPLIES	\$5,000
225	120	MISCELLANEOUS	\$5,000
225	125	MOUSE/RATHOLE/CONDUCT PIPE	\$31,000
225	130	MUD & CHEMICALS	\$200,000
225	140	OPENHOLE LOGGING	\$0
225	141	CASED HOLE LOGGING	\$0
225	145	PERMITS, LICENSES, ETC	\$20,000
225	150	POWER FUEL & WATER HAULING	\$180,000
225	155	RIG MOVE & RACKING COSTS	\$130,000
225	160	RIG UP TEAR OUT & STANDBY	\$0
225	163	SITE RESTORATION	\$0
225	165	STAKING & SURVEYING	\$6,000
225	170	SUPERVISION	\$88,200
225	175	SUPERVISION - GEOLOGICAL	\$48,300
225	180	TRANSPORTATION/TRUCKING	\$25,000
225	178	TAXES	\$143,721
225	35	CONTINGENCY COSTS 5%	\$130,655
		Total Intangible Drilling Costs:	\$2,887,476

Tangible Drilling Costs				
Major	Minor	Description	Amount	
230	10	INTERMEDIATE CASING & ATTACHMENTS	\$173,548	
230	20	PACKERS/SLEEVES/PLUGS	\$66,000	
230	25	PRODUCTION CASING & ATTACHMENTS	\$1,165,590	
230	35	SURFACE CASING & ATTACHMENTS	\$173,758	
230	45	WELLHEAD EQUIPMENT/CASING BOWL	\$70,000	
230	40	TAXES	\$90,689	
		Total Tangible Drilling Costs:	\$1,739,585	

Major	Minor	Description	Amount
270	10	FACILITY PIPE/VALVES/FITTINGS	\$180,000
270	15	CONTAINMENT	\$0
270	25	DEHYDRATION	\$0
270	30	PRIMARY POWER MATERIALS	\$56,000
270	50	FLOWLINES / PIPELINE / HOOKUP	\$47,000
270	60	H2S TREATING EQUIPMENT	\$0
270	65	SEPARATION EQUIPMENT	\$125,000
270	66	ROAD/LOCATION/FENCING/REPAIRS	\$0
270	75	PRE-FABRICATED SKIDS	\$0
270	86	FACILITY SURFACE EQUIPMENT	\$137,000
270	90	H2S SAFETY SYSTEM	\$4,000
270	100	CONTROL / INSTRUMENT / METERS / SCADA	\$86,000
270	110	TANKS & WALKWAYS	\$90,000
270	130	MECHANICAL BATTERY BUILD	\$154,000
270	132	EI&C BATTERY BUILD	\$45,000
270	134	CONTROLS AND SCADA BATTERY BUILD	\$5,000
270	136	PRIMARY POWER BUILD	\$56,000
270	138	FLOWLINE INSTALLATION	\$27,000
270	140	SIGNAGE	\$250
270	125	TAXES	\$55,674
		Total Tangible Facility Costs:	\$1,067,924

\$4,627,060.78
\$5,957,045.54
\$1,198,976.75
\$8,295,921.04
\$2,288,185.28
\$11,783,083.07

Intangible Completion Costs			
Major	Minor	Description	Amount
240	5	ADMINISTRATIVE OVERHEAD	\$8,200
240	10	CASED HOLE LOGS & SURVEYS	\$6,635
240	15	CASING CREW & EQPT	\$0
240	20	COILED TUBING/SNUBBING UNIT	\$194,313
240	25	COMMUNICATIONS	\$1,896
240	30	COMPANY DIRECT LABOR	\$0
240	35	COMPLETION/WORKOVER RIG	\$75,000
240	45	CONTRACT LABOR/ROUSTABOUTS	\$23,697
240	50	DAMAGES/RECLAMATION	\$1,896
240	55	DISPOSAL SOLIDS	\$2,844
240	60	ELECTRICAL POWER\GENERATION	\$0
240	62	ENGINEERING	\$5,687
240	65	ENVIRONMENTAL/CLEANUP	\$0
240	70	FISHING TOOLS / SERVICES	\$0
240	71	FLUIDS/HAULING/DISPOSAL	\$180,000
240	72	FRAC WATER/COMPLETION FLUID	\$470,000
240	75	FUEL, POWER/DIESEL	\$550,000
240	80	HEALTH & SAFETY	\$4,700
240	85	HOUSING AND SUPPORT SERVICES	\$14,000
240	90	MATERIALS & SUPPLIES	\$0
240	95	MISCELLANEOUS	\$0
240	100	MUD & CHEMICALS	\$10,000
240	110	P&A/TA COSTS	\$0
240	115	PERFORATING/WIRELINE SERVICE	\$265,403
240	120	PIPE INSPECTION	\$0
240	125	ROAD, LOCATIONS REPAIRS	\$2,000
240	130	STIMULATION	\$2,616,000
240	135	SUBSURFACE EQUIPMENTAL RENTAL	\$37,915
240	140	SUPERVISION	\$90,047
240	145	SURFACE EQUIP RENTAL	\$189,573
240	150	TRANSPORTATION/TRUCKING	\$2,844
240	155	WATER TRANSFER	\$56,872
240	160	WELDING SERVICES	\$0
240	165	WELL TESTING/FLOWBACK	\$165,000
240	148	TAXES	\$269,199
240	40	CONTINGENCY COSTS 5%	\$244,726
		Total Intangible Completion Costs:	\$5,408,446

Tangible Completion Costs			
Major	Minor	Description	Amount
245	5	ARTIFICIAL LIFT	\$175,000
245	15	FLOWLINES	\$20,000
245	25	FRAC STRING	\$0
245	40	PACKERS/SLEEVES/PLUGS/GL MANDRELS	\$0
245	45	PRODUCTION LINER	\$0
245	50	PRODUCTION PROCESSING FACILITY	\$0
245	55	PRODUCTION TUBING	\$150,000
245	60	RODS/PUMPS	\$0
245	65	SUBSURFACE EQUIPMENT	\$50,000
245	75	WELLHEAD EQUIPMENT	\$125,000
245	70	TAXES	\$28,600
		Total Tangible Completion Costs:	\$548,600

Intangible Facility Costs					
Major	Minor	Description	Amount		
265	5	CONSULTING	\$18,100		
265	12	COMPANY DIRECT LABOR	\$0		
265	20	DAMAGES/ROW/PERMITS, ETC	\$24,000		
265	22	PAD/ROAD CONSTRUCTION	\$50,000		
265	25	ENGINEERING / SCIENCE	\$22,000		
265	40	HEALTH/SAFETY/ENVIRONMENTAL	\$0		
265	45	CONTRACT LABOR & SERVICES	\$0		
265	60	OVERHEAD	\$3,000		
265	80	SURVEY / PLATS / STAKINGS	\$1,500		
265	85	TRANSPORTATION / TRUCKING	\$0		
265	83	TAXES	\$6,523		
265	10	CONTINGENCY COSTS 5%	\$5,930		
		Total Intangible Facility Costs:	\$131,053		

Office Use Only:

THIS AUTHORITY FOR EXPENDITURE IS BASED ON COST ESTIMATES. BILLING WILL REFLECT YOUR PROPORTINATE SHARE OF THE ACTUAL INVOICE COSTS.							
Operator:	Franklin Mountain Energy 3, LLC						
Approved By:	_CVC. An	Date:	6/21/2023				
	Craig Walters						
	Chief Executive Officer						
WI Owner:							
WI OWNEI.							
Approved By:		Date:					
2		Tial					
Printed Name:		Title:					

ALL PARTICIPANTS MUST CARRY THEIR OWN CONTROL OF WELL INSURANCE AND ATTACH A CERTIFICATE OF INSURANCE TO THIS ELECTION OR INSURE WITH FME3

## Parties to Be Pooled Case No. 23831

TH McElvain Oil & Gas, LLLP	WIO
Slash Exploration LP	WIO
Featherstone Development Corporation	ORRI
Maroon Creek LLC	ORRI
The Taurus Corporation	ORRI
Broken Arrow Royalties LLC	ORRI
Blue Ridge Royalties, LLC	ORRI
Rocking H. Holdings, Ltd.	ORRI
Armstrong Energy Corporation	ORRI
Chimney Rock Oil & Gas, LLC	ORRI
JKV Corporation	ORRI

## Exhibit B-9

STATE OF NEW MEXICO ENERGY, MINERALS AND NATURAL RESOURCES DEPARTMENT OIL CONSERVATION DIVISION

APPLICATION OF FRANKLIN MOUNTAIN ENERGY3, LLC FOR COMPULSORY POOLING, AND NOTICE OF OVERLAPPING SPACING UNIT, LEA COUNTY, NEW MEXICO

**CASE NO. 23831** 

APPLICATION OF FRANKLIN MOUNTAIN ENERGY3, LLC FOR COMPULSORY POOLING, AND NOTICE OF OVERLAPPING SPACING UNIT, LEA COUNTY, NEW MEXICO

**CASE NO. 23832** 

SELF-AFFIRMED DECLARATION OF DEANA M. BENNETT

Deana M. Bennett, attorney in fact and authorized representative of Franklin Mountain Energy 3, LLC, the Applicant herein, declares as follows:

- 1) The above-referenced Applications were provided under notice letter, dated September 14, 2023, and attached hereto, as Exhibit A.
- 2) Exhibit B is the mailing list, which show the notice letters were delivered to the USPS for mailing on September 14, 2023.
- 3) Exhibit C is the certified mailing tracking information, which is automatically complied by CertifiedPro, the software Modrall uses to track the mailings. This shows the names and addresses of the parties to whom notice was sent and proof of delivery.
- 4) Exhibit D is the Affidavit of Publication from the Hobbs News-Sun, confirming that notice of the October 5, 2023 hearing was published on September 20, 2023.
- 5) I attest under penalty of perjury under the laws of the State of New Mexico that the information provided herein is correct and complete to the best of my knowledge and belief.

Dated: October 2, 2023

Deana M. Bennett

Exhibit B-10

OCD Examiner Hearing 10-5-23

No. 23831 27



September 14, 2023

Deana M. Bennett 505.848.1834 dmb@modrail.com

### <u>VIA CERTIFIED MAIL</u> RETURN RECEIPT REQUESTED

Re: APPLICATION OF FRANKLIN MOUNTAIN ENERGY 3, LLC FOR COMPULSORY POOLING AND NOTICE OF OVERLAPPING SPACING UNIT, LEA COUNTY, NEW MEXICO

**CASE NO. 23831** 

APPLICATION OF FRANKLIN MOUNTAIN ENERGY 3, LLC FOR COMPULSORY POOLING AND NOTICE OF OVERLAPPING SPACING UNIT, LEA COUNTY, NEW MEXICO

**CASE NO. 23832** 

TO: AFFECTED PARTIES

This letter is to advise you that Franklin Mountain Energy 3, LLC ("Franklin Mountain Energy 3") has filed the enclosed applications.


In Case No. 23831, Franklin Mountain Energy 3 seeks an order from the Division pooling all uncommitted mineral interests within a 360-acre, more or less, Wolfcamp horizontal spacing unit comprising the W/2E/2 of Sections 24 and 25 and the NW/NE of Section 36, Township 18 South, Range 34 East, N.M.P.M., Lea County, New Mexico. This spacing unit will be dedicated to the Satellite State Com 703H and Satellite State Com 803H wells, to be horizontally drilled. The producing area for the wells is expected to be orthodox. The spacing unit proposed in this application will partially overlap a spacing unit in Section 36, Township 18 South, Range 34 East, N.M.P.M. Lea County, New Mexico. Also to be considered will be the cost of drilling and completing said wells, the allocation of these costs as well as the actual operating costs and charges for supervision, designation of Franklin Mountain Energy 3, LLC as operator of the wells, and a 200% charge for risk involved in drilling said wells. Said area is located approximately 24 miles west of Hobbs, New Mexico.

Modrall Sperling Roehl Harris & Sisk P.A.

500 Fourth Street NW Suite 1000 Albuquerque, New Mexico 87102

PO Box 2168 Albuquerque, New Mexico 87103-2168

Tel: 505.848.1800 www.modrall.com



Page 2

In Case No. 23832, Franklin Mountain Energy 3 seeks an order from the Division pooling all uncommitted mineral interests within a 360-acre, more or less, Wolfcamp horizontal spacing unit comprising the E/2E/2 of Sections 24 and 25 and the NE/NE of Section 36, Township 18 South, Range 34 East, N.M.P.M., Lea County, New Mexico. This spacing unit will be dedicated to the **Satellite State Com 704H and Satellite State Com 804H wells**, to be horizontally drilled. The producing area for the wells is expected to be orthodox. The spacing unit proposed in this application will partially overlap a spacing unit in Section 36, Township 18 South, Range 34 East, N.M.P.M., Lea County, New Mexico. Also to be considered will be the cost of drilling and completing said wells, the allocation of these costs as well as the actual operating costs and charges for supervision, designation of Franklin Mountain Energy 3, LLC as operator of the wells, and a 200% charge for risk involved in drilling said wells. Said area is located approximately 24 miles west of Hobbs, New Mexico.

The hearing will be conducted remotely on October 5, 2023 beginning at 8:15 a.m. To participate in the electronic hearing, see the posted on the docket for the hearing date: <a href="https://www.emnrd.nm.gov/ocd/hearing-info/">https://www.emnrd.nm.gov/ocd/hearing-info/</a>. This hearing is subject to continuance by the Division to a subsequent docket date.

As a party who may be affected by these applications, we are notifying you of your right to appear at the hearing and participate in these cases to the application. Failure to appear at the hearing may preclude you from any involvement in these cases at a later date.

You are further notified that if you desire to appear in these cases, then you are requested to file a Pre-Hearing Statement with the Division at least four business days in advance of a scheduled hearing before the Division or the Commission, but in no event later than 5:00 p.m. mountain time, on the Thursday preceding the scheduled hearing date, with a copy delivered to the undersigned.

Sincerely,

Deana M. Bennett

Attorney for Applicant

Received by OCD: 9/5/2023 6:00:11 PM

STATE OF NEW MEXICO
ENERGY, MINERALS AND NATURAL RESOURCES DEPARTMENT
OIL CONSERVATION DIVISION

APPLICATION OF FRANKLIN MOUNTAIN ENERGY 3, LLC FOR COMPULSORY POOLING AND NOTICE OF OVERLAPPING SPACING UNIT, LEA COUNTY, NEW MEXICO

CASE NO. 23831\_\_

<u>APPLICATION</u>

Franklin Mountain Energy 3, LLC ("Franklin"), OGRID Number 331595, through its undersigned attorneys, hereby files this application with the Oil Conservation Division ("Division") pursuant to the provisions of NMSA 1978, § 70-2-17, for an order pooling all uncommitted mineral interests within a 360-acre, more or less, Wolfcamp horizontal spacing unit comprising the W/2E/2 of Sections 24 and 25 and the NW/NE of Section 36, Township 18 South, Range 34 East, N.M.P.M., Lea County, New Mexico. Franklin also hereby provides notice that the spacing unit proposed in this application will partially overlap a spacing unit in Section 36, Township 18 South, Range 34 East, N.M.P.M. Lea County, New Mexico. In support of this application, Franklin states as follows:

- 1. Franklin has an interest in the subject lands and has a right to drill and operate a well thereon.
- 2. Franklin seeks to dedicate W/2E/2 of Sections 24 and 25 and the NW/NE of Section 36, Township 18 South, Range 34 East, N.M.P.M., Lea County, New Mexico to form a standard 360-acre, more or less, Wolfcamp horizontal spacing unit.

Released to Imaging: 9/6/2023 11:17:55 AM

Received by OCD: 9/5/2023 6:00:11 PM

3. Franklin plans to drill the Satellite State Com 703H and Satellite State Com

803H wells to a depth sufficient to test the Wolfcamp formation. The wells will be horizontally

drilled, and the producing area for the wells is expected to be orthodox.

4. Franklin also hereby provides notice that the spacing unit proposed in this

application will partially overlap a spacing unit in Section 36, Township 18 South, Range 34 East,

N.M.P.M. Lea County, New Mexico.

5. Franklin sought, but has been unable to obtain, a voluntary agreement from all

interest owners in the Wolfcamp formation underlying the proposed spacing unit to participate in

the drilling of the wells or to otherwise commit their interests to the wells.

6. The pooling of all interests in the Wolfcamp formation underlying the proposed

unit will prevent the drilling of unnecessary wells, prevent waste and protect correlative rights.

WHEREFORE, Franklin requests this application be set for hearing before an Examiner of

the Oil Conservation Division on October 5, 2023 and after notice and hearing as required by law,

the Division enter its order:

A. Pooling all uncommitted interests in the Wolfcamp formation underlying a

horizontal spacing unit within the W/2E/2 of Sections 24 and 25 and the NW/NE of Section 36,

Township 18 South, Range 34 East, N.M.P.M., Lea County, New Mexico;

B. Approving, to the extent necessary, the proposed overlapping spacing unit;

C. Designating Franklin as operator of this unit and the wells to be drilled thereon;

D. Authorizing Franklin to recover its costs of drilling, equipping and completing the

wells;

E. Approving actual operating charges and costs charged for supervision, together

with a provision adjusting the rates pursuant to the COPAS accounting procedure; and

F. Setting a 200% charge for the risk involved in drilling and completing the wells in the event a working interest owner elects not to participate in the wells.

Respectfully submitted,

MODRALL, SPERLING, ROEHL, HARRIS & SISK, P.A.

By:/s/ Deana M. Bennett

Earl E. DeBrine, Jr.
Deana M. Bennett
Post Office Box 2168
500 Fourth Street NW, Suite 1000
Albuquerque, New Mexico 87103-2168
Telephone: 505.848.1800
Attorneys for Applicant

32

CASE NO. 23831: Application of Franklin Mountain Energy 3, LLC for compulsory pooling and notice of overlapping unit, Lea County, New Mexico. Applicant seeks an order from the Division pooling all uncommitted mineral interests within a 360-acre, more or less, Wolfcamp horizontal spacing unit comprising the W/2E/2 of Sections 24 and 25 and the NW/NE of Section 36, Township 18 South, Range 34 East, N.M.P.M., Lea County, New Mexico. This spacing unit will be dedicated to the Satellite State Com 703H and Satellite State Com 803H wells, to be horizontally drilled. The producing area for the wells is expected to be orthodox. The spacing unit proposed in this application will partially overlap a spacing unit in Section 36, Township 18 South, Range 34 East, N.M.P.M. Lea County, New Mexico. Also to be considered will be the cost of drilling and completing said wells, the allocation of these costs as well as the actual operating costs and charges for supervision, designation of Franklin Mountain Energy 3, LLC as operator of the wells, and a 200% charge for risk involved in drilling said wells. Said area is located approximately 24 miles west of Hobbs, New Mexico.

33

Received by OCD: 9/5/2023 6:02:34 PM

# STATE OF NEW MEXICO ENERGY, MINERALS AND NATURAL RESOURCES DEPARTMENT OIL CONSERVATION DIVISION

APPLICATION OF FRANKLIN MOUNTAIN ENERGY 3, LLC FOR COMPULSORY POOLING AND NOTICE OF OVERLAPPING SPACING UNIT, LEA COUNTY, NEW MEXICO

CASE NO. 23832

#### **APPLICATION**

Franklin Mountain Energy 3, LLC ("Franklin"), OGRID Number 331595, through its undersigned attorneys, hereby files this application with the Oil Conservation Division ("Division") pursuant to the provisions of NMSA 1978, § 70-2-17, for an order pooling all uncommitted mineral interests within a 360-acre, more or less, Wolfcamp horizontal spacing unit comprising the E/2E/2 of Sections 24 and 25 and the NE/NE of Section 36, Township 18 South, Range 34 East, N.M.P.M., Lea County, New Mexico. Franklin also hereby provides notice that the spacing unit proposed in this application will partially overlap a spacing unit in Section 36, Township 18 South, Range 34 East, N.M.P.M., Lea County, New Mexico. In support of this application, Franklin states as follows:

- 1. Franklin has an interest in the subject lands and has a right to drill and operate a well thereon.
- 2. Franklin seeks to dedicate E/2E/2 of Sections 24 and 25 and the NE/NE of Section 36, Township 18 South, Range 34 East, N.M.P.M., Lea County, New Mexico to form a standard 360-acre, more or less, Wolfcamp horizontal spacing unit.

Released to Imaging: 9/6/2023 11:25:08 AM

Received by OCD: 9/5/2023 6:02:34 PM

3. Franklin plans to drill the Satellite State Com 704H and Satellite State Com

804H wells to a depth sufficient to test the Wolfcamp formation. The wells will be horizontally

drilled, and the producing area for the wells is expected to be orthodox.

4. Franklin also hereby provides notice that the spacing unit proposed in this

application will partially overlap a spacing unit in Section 36, Township 18 South, Range 34 East,

N.M.P.M., Lea County, New Mexico.

5. Franklin sought, but has been unable to obtain, a voluntary agreement from all

interest owners in the Wolfcamp formation underlying the proposed spacing unit to participate in

the drilling of the wells or to otherwise commit their interests to the wells.

6. The pooling of all interests in the Wolfcamp formation underlying the proposed

unit will prevent the drilling of unnecessary wells, prevent waste and protect correlative rights.

WHEREFORE, Franklin requests this application be set for hearing before an Examiner of

the Oil Conservation Division on October 5, 2023 and after notice and hearing as required by law,

the Division enter its order:

A. Pooling all uncommitted interests in the Wolfcamp formation underlying a

horizontal spacing unit within the E/2E/2 of Sections 24 and 25 and the NE/NE of Section 36,

Township 18 South, Range 34 East, N.M.P.M., Lea County, New Mexico;

B. Designating Franklin as operator of this unit and the wells to be drilled thereon;

C. Approving, to the extent necessary, the proposed overlapping spacing unit;

D. Authorizing Franklin to recover its costs of drilling, equipping and completing the

wells;

E. Approving actual operating charges and costs charged for supervision, together

with a provision adjusting the rates pursuant to the COPAS accounting procedure; and

Received by OCD: 9/5/2023 6:02:34 PM

F. Setting a 200% charge for the risk involved in drilling and completing the wells in the event a working interest owner elects not to participate in the wells.

Respectfully submitted,

MODRALL, SPERLING, ROEHL, HARRIS & SISK, P.A.

By:/s/ Deana M. Bennett

Earl E. DeBrine, Jr.
Deana M. Bennett
Post Office Box 2168
500 Fourth Street NW, Suite 1000
Albuquerque, New Mexico 87103-2168
Telephone: 505.848.1800
Attorneys for Applicant

Released to Imaging: 10/3/2023 4:43:30 PM

CASE NO. 23832: Application of Franklin Mountain Energy 3, LLC for compulsory pooling and notice of overlapping unit, Lea County, New Mexico. Applicant seeks an order from the Division pooling all uncommitted mineral interests within a 360-acre, more or less, Wolfcamp horizontal spacing unit comprising the E/2E/2 of Sections 24 and 25 and the NE/NE of Section 36, Township 18 South, Range 34 East, N.M.P.M., Lea County, New Mexico. This spacing unit will be dedicated to the Satellite State Com 704H and Satellite State Com 804H wells, to be horizontally drilled. The producing area for the wells is expected to be orthodox. The spacing unit proposed in this application will partially overlap a spacing unit in Section 36, Township 18 South, Range 34 East, N.M.P.M., Lea County, New Mexico. Also to be considered will be the cost of drilling and completing said wells, the allocation of these costs as well as the actual operating costs and charges for supervision, designation of Franklin Mountain Energy 3, LLC as operator of the wells, and a 200% charge for risk involved in drilling said wells. Said area is located approximately 24 miles west of Hobbs, New Mexico.

37

#### **PS Form 3877**

# Type of Mailing: CERTIFIED MAIL 09/14/2023

Firm Mailing Book ID: 252328

Line	USPS Article Number	Name, Street, City, State, Zip		Postage	Service Fee	RR Fee	Rest.Del.Fee	Reference Contents
1	9314 8699 0430 0112 1149 72	TH McElvain Oil & Gas, LLLP 1819 Denver West Dr, Ste 260 Lakewood CO 80401		\$1.59	\$4.35	\$2.20	SO.OOIN OFFICE US	10154.23831&32. Notice
2	9314 8699 0430 0112 1149 89	Slash Exploration LP 500 North Main Street, Suite 200 Roswell NM 88201		\$1.59	\$4.35	\$2.20	\$0.00	10154.23831&32. Notice
3	9314 8699 0430 0112 1149 96	Featherstone Development Corporation PO BOX 429 ROSWELL NM 88201		\$1.59	\$4.35	\$2.20	\$0.00	10154.23831&32. Notice
4	9314 8699 0430 0112 1150 09	Maroon Creek LLC PO BOX 6759 SNOWMASS VILLAGE CO 81615		\$1.59	\$4.35	\$2.20	\$0.00	10154.23831&32. Notice
5	9314 8699 0430 0112 1150 16	The Taurus Corporation PO BOX 1477 LITTLE ELM TX 75068		\$1.59	\$4.35	\$2.20	\$0.00	10154.23831&32. Notice
6	9314 8699 0430 0112 1150 23	Broken Arrow Royalties LLC 11344 LOVINGTON HIGHWAY ARTESIA NM 88210		\$1.59	\$4.35	\$2.20	\$0.00	10154.23831&32. Notice
7	9314 8699 0430 0112 1150 30	Blue Ridge Royalties, LLC PO BOX 1973 ROSWELL NM 88202		\$1.59	\$4.35	\$2.20	\$0.00	10154.23831&32. Notice
8	9314 8699 0430 0112 1150 47	Rocking H. Holdings, Ltd. 3571 FAR WEST BOULEVARD, PMB 100 AUSTIN TX 78731		\$1.59	\$4.35	\$2.20	\$0.00	10154.23831&32. Notice
9	9314 8699 0430 0112 1150 54	Armstrong Energy Corporation PO BOX 1973 ROSWELL NM 88202		\$1.59	\$4.35	\$2.20	\$0.00	10154.23831&32. Notice
10	9314 8699 0430 0112 1150 61	Chimney Rock Oil & Gas, LLC PO BOX 1973 ROSWELL NM 88202		\$1.59	\$4.35	\$2.20	\$0.00	10154.23831&32. Notice
11	9314 8699 0430 0112 1150 78			\$1.59	\$4.35	\$2.20	\$0.00	10154.23831&32. Notice
12	9314 8699 0430 0112 1150 85	State of New Mexico Commissioner of Public Lands PO BOX 1148 SANTA FE NM 87504		\$1.59	\$4.35	\$2.20	\$0.00	10154.23831&32. Notice
			Totals:	\$19.08	\$52.20	\$26.40	\$0.00	
					Grand Total:		\$97.68	

**List Number of Pieces** Listed by Sender

**Total Number of Pieces** Received at Post Office

Postmaster: Name of receiving employee

Dated:

**EXHIBIT** 

12

9314869904300112114989 2023-09-14 12:54 PM 10154.23831&32. Slash Exploration LP

9314869904300112114972 2023-09-14 12:54 PM 10154.23831&32. TH McElvain Oil & Gas, LLLP

9314869904300112114996 2023-09-14 12:54 PM 10154.23831&32. Featherstone Development Corporation

	2
	9
	9.
	9
3	d b
3	Ĕ
(	0
	0
,	Ģ
	$\overline{}$
ì	₹
	5
- 1	2
	4
	Ċ
	<del>ب</del>
	Z

2023-09-19 10:41 AM

				Firm Mail Book ID= 2523	28					
S Article Number	Date Created		Name 1	Name 2	City	State	Zin	Mailing Status	Sanda Carles	
	2023-09-14 12:54 PM	10154.23831&32.	State of New Mexico	Commissioner of Public Lands			87504			Mail Delivery Date
904300112115078	2023-09-14 12:54 PM	10154.23831&32.	JKV Corporation							2023-09-18 10:34 A
904300112115061	2023-09-14 12:54 PM	10154.23831&32.	Chimney Rock Oil & Gas 110							
904300112115054	2023-09-14 12:54 PM									2023-09-19 10:12
904300112115047	2023-09-14 12:54 PM								Return Receipt - Electronic, Certified Mail	2023-09-19 10:12 /
904300112115030		at maded add a					78731	Delivered	Return Receipt - Electronic, Certified Mail	2023-09-18 10:43 4
		TORE HEODOLOGE.			ROSWELL	NM	88202	Delivered	Return Receipt - Electronic, Certified Mail	2023-09-19 10:12 4
					ARTESIA	NM	88210	Delivered	Return Receipt - Electronic, Certified Mail	2023-09-19 11:28 /
			······································		LITTLE ELM	TX	75068	Undelivered		2023 03-13 11.20)
904300112115009	2023-09-14 12:54 PM	10154.23831&32.	Maroon Creek LLC		SNOWMASS VILLAGE	CO	81615	Undelivered	Return Receipt - Electronic, Certified Mail	
	04300112115085 104300112115078 104300112115061 104300112115054 104300112115030 104300112115030 104300112115023 104300112115029 104300112115016	04300112115085         2023-09-14 12:54 PM           04300112115078         2023-09-14 12:54 PM           04300112115061         2023-09-14 12:54 PM           04300112115054         2023-09-14 12:54 PM           04300112115047         2023-09-14 12:54 PM           04300112115030         2023-09-14 12:54 PM           04300112115023         2023-09-14 12:54 PM           064300112115016         2023-09-14 12:54 PM           064300112115019         2023-09-14 12:54 PM	04300112115085         2023-09-1412:54 PM         10154,23831832.           04300112115078         2023-09-1412:54 PM         10154,23831832.           04300112115061         2023-09-1412:54 PM         10154,23831832.           04300112115054         2023-09-1412:54 PM         10154,23831832.           04300112115047         2023-09-1412:54 PM         10154,23831832.           04300112115030         2023-09-1412:54 PM         10154,23831832.           04300112115023         2023-09-1412:54 PM         10154,23831832.           064300112115026         2023-09-1412:54 PM         10154,23831832.           064300112115009         2023-09-1412:54 PM         10154,23831833.           064300112115009         2023-09-1412:54 PM         10154,23831833.	04300112115085         2023-09-14 12:54 PM         10154,23831832.         State of New Mexico           04300112115078         2023-09-14 12:54 PM         10154,23831832.         JKV Corporation           04300112115061         2023-09-14 12:54 PM         10154,23831832.         Chimney Rock Oil & Gas, LLC           04300112115054         2023-09-14 12:54 PM         10154,23831832.         Armstrong Energy Corporation           04300112115037         2023-09-14 12:54 PM         10154,23831832.         Blue Ridge Royalties, LtC           04300112115030         2023-09-14 12:54 PM         10154,23831832.         Blue Ridge Royalties, LtC           04300112115016         2023-09-14 12:54 PM         10154,23831832.         The Taurus Corporation           04300112115009         2023-09-14 12:54 PM         10154,23831832.         The Taurus Corporation           04300112115009         2023-09-14 12:54 PM         10154,23831832.         The Taurus Corporation	SARTICLE Number   Date Created   Reference Number   Name 1   Name 2	04300112115085   2023-09-1412:54 PM   10154,23831&32.   State of New Mexico   Commissioner of Public Lands   SANTA FE   1015400112115078   2023-09-1412:54 PM   10154,23831&32.   JKV Corporation   U105400112115061   2023-09-1412:54 PM   10154.23831&32.   Chimney Rock Oil & Gas, LIC   ROSWELL   ROSWELL	SATICLE Number   Date Created   Reference Number   Name 1   Name 2   City   State	SATICIE Number   Date Created   Reference Number   Name 1   Name 2   City   State   2/p	SATICIE Number   Date Created   Reference Number   Name 1   Name 2   City   State   Zip   Mailing Status	SARTICLE Number   Date Created   Reference Number   Name 1   Name 2   City   State   Zip   Mailing Status   Service Options

NM

NM

CO

81615

88201

88201

80401

Undelivered - To Be Returned

Delivered

Delivered

Return Receipt - Electronic, Certified Mail

ROSWELL

Roswell

Lakewood



### **Affidavit of Publicatio**

STATE OF NEW MEXICO COUNTY OF LEA

I, Daniel Russell, Publisher of the Hobbs News-Sun, a newspaper published at Hobbs, New Mexico, solemnly swear that the clipping attached hereto was publishe in the regular and entire issue of said newspaper, and not a supplement thereo for a period of 1 issue(s).

September 20, 2023 and ending with the issue dated September 20, 2023.

Publisher

Sworn and subscribed to before me this 20th day of September 2023.

Business Manager

My commission expires

January 29, 2027
(Seal) STATE OF NEW MEXICO
NOTARY PUBLIC
GUSSIE RUTH BLACK
COMMISSION # 1087528
COMMISSION EXPIRES 01/29/2027

This newspaper is duly qualified to public legal notices or advertisements within the meaning of Section 3, Chapter 167, Law-1937 and payment of fees for said public has been made.

#### LEGAL NOTICE September 20, 2023

CASE NO. 23829: Notice to all affected parties, as well as heirs and devisees of: TH McElvain Oll & Gas, LLLP; Featherstone Development Corporation; Broken Arrow Royalties; State of New Mexico by and through its Commissioner of Public Lands of theApplication of Franklin Mountain Energy 3, LLC for:compulsory pooling and notice of overlapping unit, Lea County, New Mexico. The State of New Mexico through its Oil Conservation Division hereby gives notice that the Division will conduct a public hearing at 8:15 a.m. on October 5, 2023 to consider this application. Information about accessing the electronic hearing is posted at "OCD NOTICES" at <a href="https://www.emnrd.nm.gov/ocd/hearing-info/">https://www.emnrd.nm.gov/ocd/hearing-info/</a>. This hearing is subject to continuance by the Division to a subsequent docket date. Applicant seeks an order from the Division pooling all uncommitted mineral interests within a 360-acre, more or less, Wolfcamp horizontal spacing unit comprising the W/2W/2 of Sections 24 and 25 and the NW/NW of Section 36, Township 18 South, Range 34 East, N.M.P.M., Lea County, New Mexico. This spacing unit will be dedicated to the Satellite State Com 701H and Satellite State Com 801H wells, to be horizontally drilled. The producing area for the wells is expected to be orthodox. The spacing unit proposed in this application will partially overlap a spacing unit in Section 36, Township 18 South, Range 34 East, N.M.P.M. Lea County, New Mexico. Also to be considered will be the cost of drilling and completing said wells, the allocation of these costs as well as the actual operating costs and charges for supervision, designation of Franklin Mountain Energy 3, LLC as operator of the wells, and a 200% charge for risk involved in drilling said wells. Said area is logated approximately 24 miles west of Hobbs, New Mexico.

CASE NO. 23830: Notice to all affected parties, as well as heirs and devisees of: TH McEivain Oll & Gas, LLLP; The Taurus Corporation; Featherstone Development Corporation; Broken Arrow Royalties LLC; Brazos Limited Partnership; Penroc Oll Corporation; Rocking H. Holdings, Ltd.; JKV Corporation; State of New Mexico by and through its Commissioner of Public Lands of the Application of Franklin Mountain Energy 3, LLC for compulsory pooling and notice of overlapping unit, Lea County, New Mexico. The State of New Mexico through its Oil Conservation Division hereby gives notice that the Division will conduct a public hearing at 8:15 a.m. on October 5, 2023 to consider this application. Information about accessing the electronic hearing is posted at "OCD NOTICES" at <a href="https://www.emnrd.nm.gov/ocd/hearing-info/">https://www.emnrd.nm.gov/ocd/hearing-info/</a>. This hearing is subject to continuance by the Division to a subsequent docket date. Applicant seeks an order from the Division pooling all uncommitted mineral interests within a 360-acre, more or less, Wolfcamp horizontal spacing unit comprising the E/ZW/2 of Sections 24 and 25 and the NE/NW of Section 36, Township 18 South, Range 34 East, N.M.P.M., Lea County, New Mexico. This spacing unit will be dedicated to the Satellite State Com 702H and Satellite State Com 802H wells, to be horizontally drilled. The producing area for the wells is expected to be orthodox. The spacing unit proposed in this application will partially overlap a spacing unit in Section 36, Township 18 South, Range 34 East, N.M.P.M., Lea County, New Mexico. Also to be considered will be the cost of drilling and completing sald wells, the allocation of these costs as well as the actual operating costs and charges for supervision, designation of Franklin Mountain Energy 3, LLC as operator of the wells, and a 200% charge for risk involved in drilling said wells. Said area is located approximately 24 miles west of Hobbs, New Mexico.

CASE NO. 23831: Notice to all affected parties, as well as heirs and devisees of: TH McElvain Oll & Gas, LLLP; Slash Exploration LP; Featherstone Development Corporation; Marcon Creek LLC; The Taurus Corporation; Broken Arrow Royalties LLC; Blue Ridge Royalties, LLC; Rocking H. Holdings, Ltd.; Armstrong Energy Corporation; Chimney Rock Oll & Gas, LLC; JKV Corporation; State of New Mexico, by and through its Commissioner of Public Lands of the Application of Franklin Mountain Energy 3, LLC for compulsory pooling and notice of overlapping unit, Lea County, New Mexico. The State of New Mexico through its Oil Conservation Division hereby gives notice that the Division will conduct a public hearing at 8:15 a.m. on October 5, 2023 to consider this application. Information about accessing the electronic hearing is posted at "OCD NOTICES" at https://www.emrrd.nm.gov/ocd/hearing-info/. This hearing is subject to continuance by the Division to a subsequent docket date. Applicant seeks an order from the Division pooling all uncommitted mineral interests within a 360-acre, more or less, Wolfcamp horizontal spacing unit comprising the W/2E/2 of Sections 24 and 25 and the NW/NE of Section 36, Township 18 South, Range 34 East, N.M.P.M., Lea County, New Mexico. This spacing unit will be dedicated to the Satellite State Com 703H and Satellite State Com 803H wells, to be horizontally drilled. The producing area for the wells is expected to be orthodox. The spacing unit proposed in this application will partially overlap a spacing unit in Section 36, Township 18 South, Range 34 East, N.M.P.M. Lea County, New Mexico. Also to be considered will be the cost of drilling and completing said wells, the allocation of these costs as well as the actual operating costs and charges for supervision, designation of Franklin Mountain Energy 3, LLC as operator of the wells, and a 200% charge for risk involved in drilling said wells. Said area is located approximately 24 miles west of Hobbs, New Mexico.

CASE NO. 23832: Notice to all affected parties, as well as helrs and devisees of: TH McElvain Oil & Gas, LLLP; Slash Exploration LP; Faatherstone Development Corporation; Maroon Creek LLC; The Taurus Corporation; Broken Arrow Royalties LLC; Blue Ridge Royalties, LLC; Rocking H. Holdings, Ltd.; Armstrong Energy Corporation; Chimney Rock Oil & Gas, LLC; JKV Corporation; State of New Mexico, by and through its Commissioner of Public Lands of the Application of Franklin Mountain Energy 3, LLC for compulsory pooling and notice of overlapping unit, Lea County, New Mexico. The State of New Mexico through its Oil Conservation Division hereby gives notice that the Division will conduct a public hearing at 8:15 a.m. on October 5, 2023 to consider this application. Information about accessing the electronic hearing is subject to continuance by the Division to a subsequent docket date. The State of New Mexico through its Oil Conservation Division hereby gives notice that the Division will conduct a public hearing at 8:15 a.m. on October 5, 2023 to consider this application. Information about accessing the electronic hearing is posted at "OCD NOTICES" at <a href="https://www.emnrd.nm.gov/ocd/hearing-info/">https://www.emnrd.nm.gov/ocd/hearing-info/</a>. This hearing is subject to continuance by the Division to a subsequent docket date. Applicant seeks an order from the Division pooling all uncommitted mineral interests within a 360-acre, more or less, Wolfcamp horizontal spacing unit comprising the E/2E/2 of Sections 24 and 25 and the NE/NE of Section 36, Township 18 South, Range 34 East, N.M.P.M., Lea County, New Mexico. This spacing unit will be dedicated to the Satellite State Com 904H wells, to be horizontally drilled. The producing area for the wells is expected to be orthodox. The spacing unit proposed in this application will partially overlap a spacing unit in be electron 36, Township 18 South, Range 34 East, N.M.P.M., Lea County, New Mexico. Also to be considered wells, and a 200% charge for risk involved in drilli

D

STATE OF NEW MEXICO ENERGY, MINERALS AND NATURAL RESOURCES DEPARTMENT OIL CONSERVATION DIVISION

APPLICATIONS OF FRANKLIN MOUNTAIN ENERGY 3, LLC FOR COMPULSORY POOLING AND NOTICE OF OVERLAPPING SPACING UNIT, LEA COUNTY, NEW MEXICO.

CASE NOS. 23831 & 23832 (Satellite E/2 Wolfcamp)

#### SELF AFFIRMED DECLARATION OF BEN KESSEL

Ben Kessel hereby states and declares as follows:

1. I am over the age of 18, I am a geologist for Franklin Mountain Energy 3, LLC ("Franklin"), and have personal knowledge of the matters stated herein. I have previously testified before the Oil Conservation Division ("Division") and my credentials as an expert petroleum geologist were accepted by the Division as a matter of record.

2. My area of responsibility at Franklin includes the area of Lea County in New Mexico.

3. I am familiar with the applications filed by Franklin in these cases.

4. **Exhibit C.1** is a locator map showing the approximate location of the proposed units in relation to the Capitan Reef.

5. **Exhibit C.2** is a wellbore schematic showing Franklin's development plan for Sections 24, 25 and 36, Township 18 South, Range 34 East. Franklin has submitted a total of four applications to cover these sections as follows: Case Nos. 23829 and 23830 (W/2 Wolfcamp wells) and Case Nos. 23831 and 23832 (E/2 Wolfcamp wells).

- 6. In these two cases, Franklin is proposing four Wolfcamp wells as follows: Case No. 23831—Satellite State Com 703H and Satellite State Com 803H (W/2/E/2) and Case No. 23832— Satellite State Com 704H and Satellite State Com 804H (E/2E/2).
- 7. Exhibit C.3 through Exhibit C.6 are the geology study I prepared of the Wolfcamp A formation. The Satellite State Com 703H and Satellite State Com 704H wells are Wolfcamp A wells.
- 8. Exhibit C.3 is a structure map of the Wolfcamp A formation. The proposed W/2E/2 unit is identified by a blue box and the proposed E/2E/2 unit is identified by a red box. The two Wolfcamp A wells proposed in these cases are the black-dashed lines. The contour interval used in this exhibit is 25 feet. This exhibit shows that the structure dips to the south.
- 9. **Exhibit C.4** is a cross-section reference map that identifies five wells in the vicinity of the proposed Wolfcamp A wells, shown by a line of cross-section running from A to A'.
- 10. **Exhibit C.5** is a stratigraphic cross-section, and the well logs shown on the crosssection give a representative sample of the Wolfcamp A formation in the area. The target zone is identified by a bracket and the words "Producing Interval". I have also identified where the proposed wells fall within the wells I used for the cross-section.
- 11. In my opinion, the gross interval thickness for the Wolfcamp A formation decreases slightly to the south.
- **Exhibit C.6** is an Isopach map of the Wolfcamp A formation. The gross interval 12. decreases slightly to the south.
- 13. Exhibit C.7 through Exhibit C.10 are the geology study I prepared of the Wolfcamp B formation. The Satellite State Com 803H and Satellite State Com 804H wells are Wolfcamp B wells.

- 14. **Exhibit C.7** is structure map of the Wolfcamp B formation. The proposed W/2E/2 unit is identified by a blue box and the proposed E/2E/2 unit is identified by a red box. The two Wolfcamp B wells proposed in these two case are the black-dashed lines. The contour interval used in this exhibit is 25 feet. This exhibit shows that the structure dips to the south.
- 15. **Exhibit C.8** is a cross-section reference map that identifies five wells in the vicinity of the proposed Wolfcamp B wells, shown by a line of cross-section running from A to A'.
- 16. **Exhibit C.9** is a stratigraphic cross-section, and the well logs on the cross-section give a representative sample of the Wolfcamp B formation in the area. The target zone is identified by a bracket and the words "Producing Interval". I have also identified where the proposed wells fall within the wells I used for the cross-section.
- 17. In my opinion, the gross interval thickness for the Wolfcamp B formation decreases slightly to the south.
- 18. **Exhibit C.10** is an Isopach map of the Wolfcamp B formation. The gross interval thickness decreases to the south.
  - 19. I conclude from the geology studies referenced above that:
    - a. The horizontal spacing unit is justified from a geologic standpoint.
    - b. There are no structural impediments or faulting that will interfere with horizontal development.
    - c. Each quarter-quarter section in the proposed unit will contribute more or less equally to production.
- 20. **Exhibit C.11** provides an overview of the stress orientation in the area based on the 2018 Snee-Zoback paper.

- 21. The preferred well orientation in this area is either north/south or south/north, nearly orthogonal to  $S_{Hmax}$ , optimal for inducted fracture propagation. This is because the  $S_{Hmax}$  is at approximately 255 degrees ENE in this area of Lea County.
- 22. I attest that the information provided herein is correct and complete to the best of my knowledge and belief.
- 23. In my opinion, the granting of Franklin's application is in the interests of conservation and the prevention of waste.
- 24. The attachments to this declaration were prepared by me, or compiled from company business records, or were prepared at my direction.

[Signature page follows]

I attest under penalty of perjury under the laws of the State of New Mexico that the information provided herein is correct and complete to the best of my knowledge and belief.

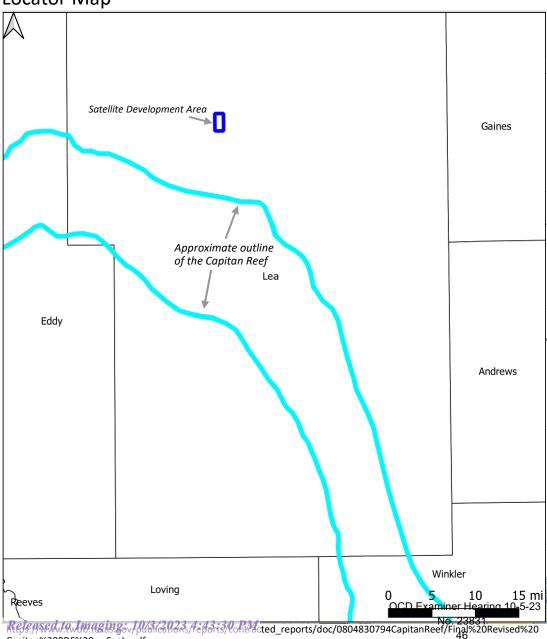
Dated: September 29th, 2023

Ben Kessel

# Received by OCD: 10/3/2023 4:06:37 PM Satellite Development



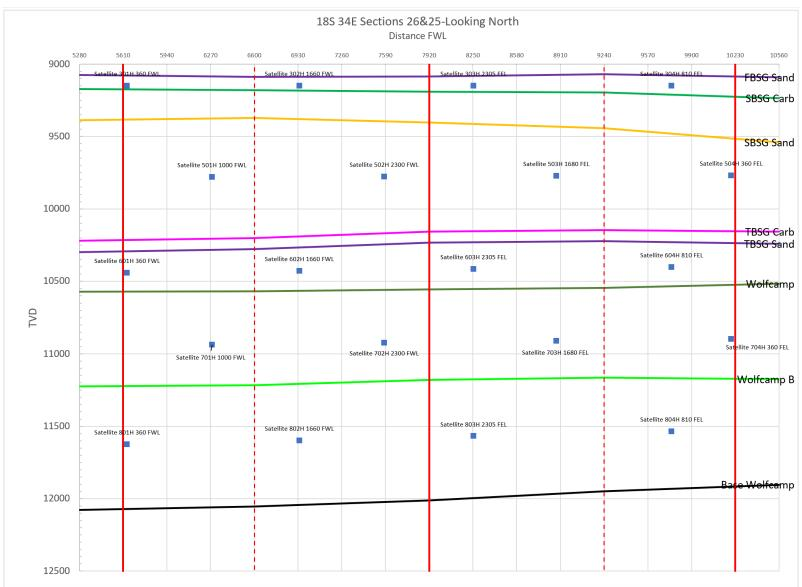
## **Locator Map**



- Black box shows the location of Satellite development area
- Planned wells are located outside of the eastern edge of the Capitan Reef

# Received by OCD: 10/3/2023 4:06:37 PM Wellbore Schematic







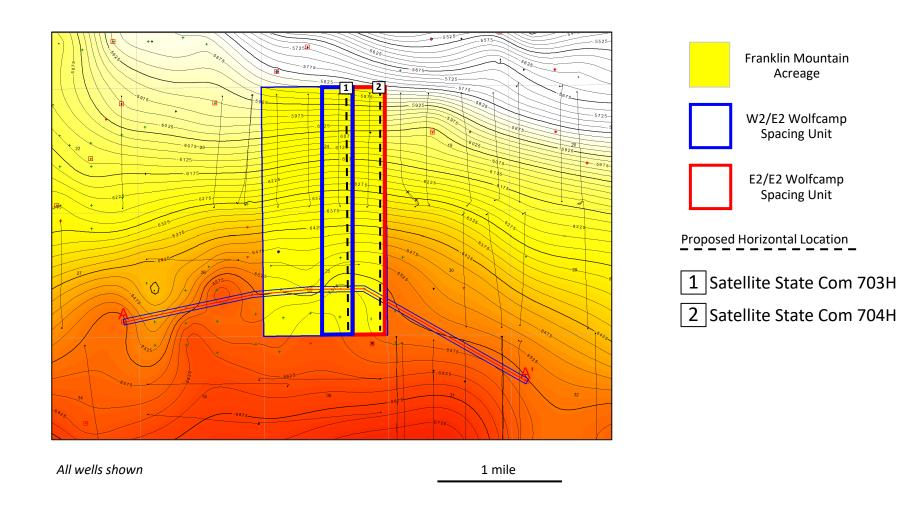
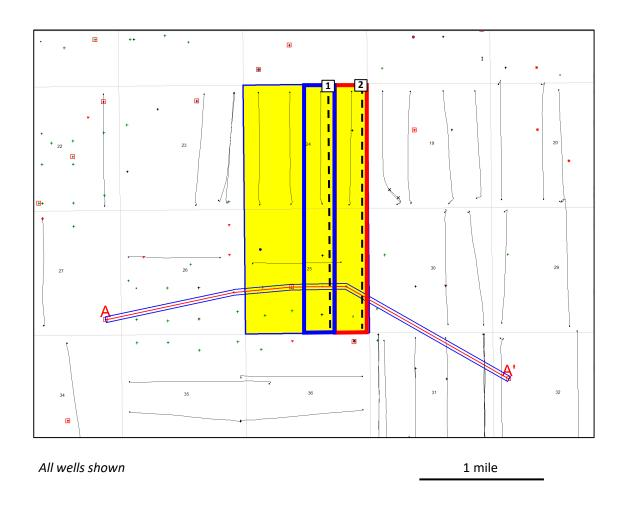


Exhibit C-3







# Wolfoamporosso Section




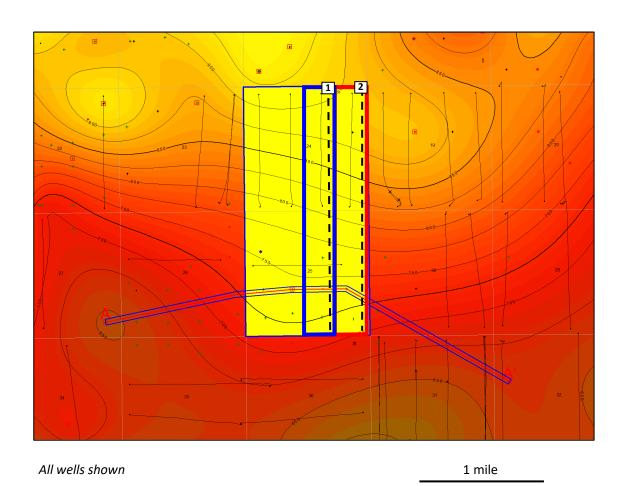






Exhibit C-5





Franklin Mountain
Acreage

W2/E2 Wolfcamp
Spacing Unit

E2/E2 Wolfcamp
Spacing Unit

Proposed Horizontal Location

- 1 Satellite State Com 703H
- 2 Satellite State Com 704H



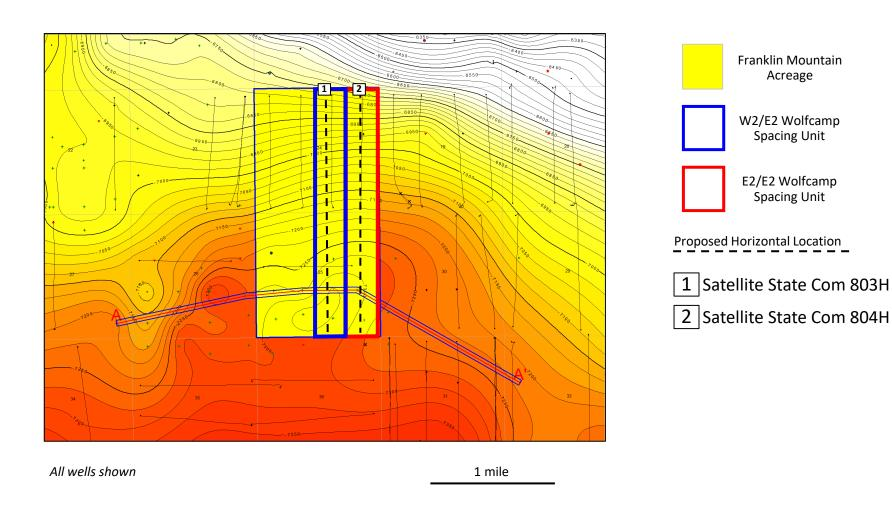
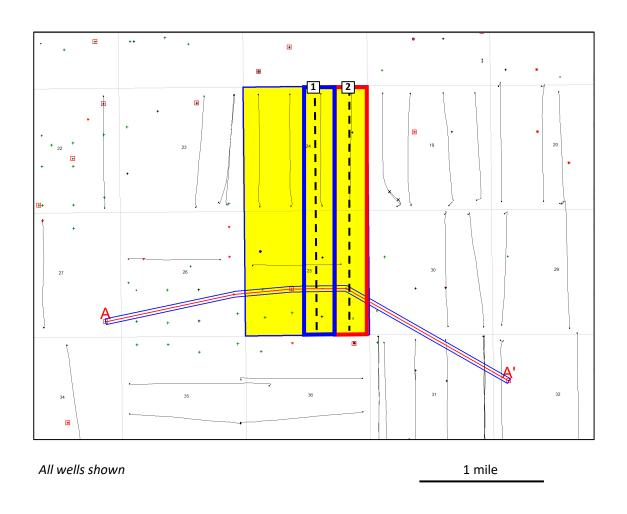



Exhibit C-7







# Wolfoamp B2@ross Section



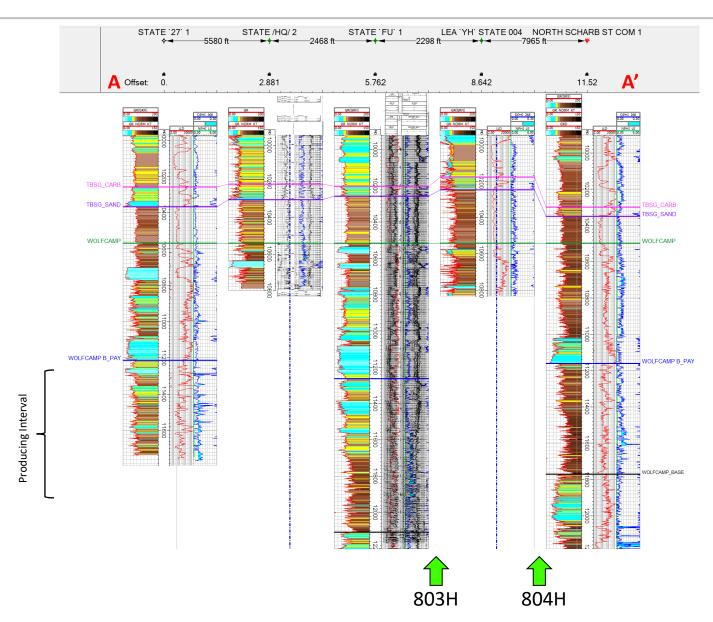
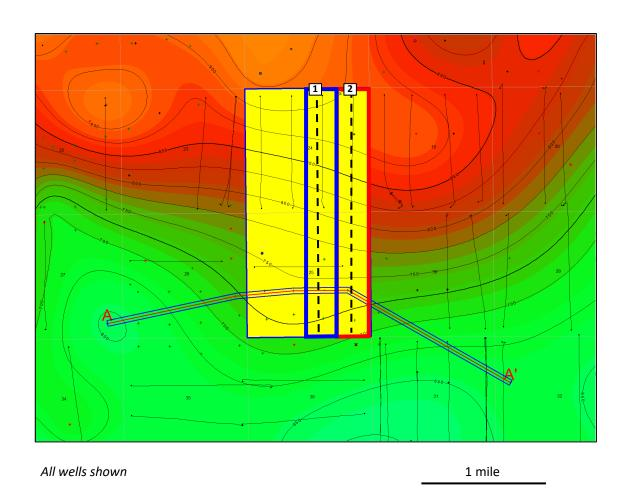


Exhibit C-9

OCD Examiner Hearing 10-5-23





Franklin Mountain
Acreage

W2/E2 Wolfcamp
Spacing Unit

E2/E2 Wolfcamp
Spacing Unit

Proposed Horizontal Location

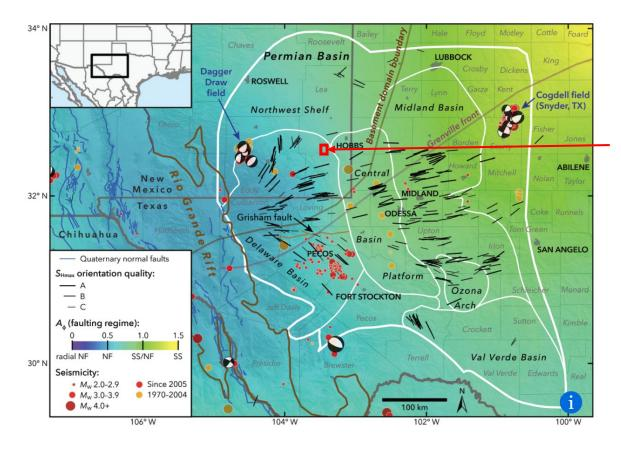
1 Satellite State Com 803H

2 Satellite State Com 804H

OCD Examiner Hearing 10-5-23

### **Regional Stress**





 Red box shows the approximate location of the Satellite development

- Reported local S<sub>Hmax</sub> (Snee and Zoback, 2018) direction is ENE, around 255°
- Wells in the Satellite development are planned to drill N-S, nearly orthogonal to S<sub>hmax</sub>, optimal for induced fracture propagation

Snee, J.L. and Zoback, M.D., 2018, State of stress in the Permian Basin, Texas and New Mexico: Implications for induced seismicity: The Leading Edge, 37, no. 2

http://www.tleonline.org/theleadingedge/february 2018/MobilePagedArtic le.action?articleId=1331603#articleId1331603