

CASE NO. 23890

**APPLICATION OF MEWBOURNE OIL COMPANY
FOR COMPULSORY POOLING, EDDY COUNTY, NEW MEXICO**


EXHIBIT LIST

1. Pooling Checklist
2. Landman's Affidavit
 - 2-A: Land Plat and C-102
 - 2-B: Tract Maps and Ownership Lists
 - 2-C: Summary of Contacts and Proposal Letter
 - 2-D: AFE
3. Geologist's Affidavit
 - 3-A: Structure Map
 - 3-B: Cross-Section
 - 3-C: Horizontal Drilling Plan
4. Affidavit of Mailing
 - 4-A: Notice Letter
5. Certified Notice Spreadsheet
6. Affidavit of Publication
7. Application and Proposed Notice

COMPULSORY POOLING APPLICATION CHECKLIST	
ALL INFORMATION IN THE APPLICATION MUST BE SUPPORTED BY SIGNED AFFIDAVITS	
Case: 23890	APPLICANT'S RESPONSE
Date: November 2, 2023	
Applicant	Mewbourne Oil Company
Designated Operator & OGRID (affiliation if applicable)	Mewbourne Oil Company/OGRID 14744
Applicant's Counsel:	James Bruce
Case Title:	Application of Mewbourne Oil Company for Compulsory Pooling, Eddy County, New Mexico
Entries of Appearance/Intervenors:	
Well Family	Screaming Eagles Wolfcamp wells
Formation/Pool	
Formation Name(s) or Vertical Extent:	Wolfcamp
Primary Product (Oil or Gas):	Oil
Pooling this vertical extent:	Entire Wolfcamp formation
Pool Name and Pool Code:	Alacran Hills; Wolfcamp (Oil)/Pool Code 98314
Well Location Setback Rules:	Statewide Rule
Spacing Unit	
Type (Horizontal/Vertical)	Horizontal
Size (Acres)	400 acres
Building Blocks:	40 acres
Orientation:	East-West
Description: TRS/County	S/2NW/4 §9, S/2N/2 §8, and S/2N/2 §7, Township 21 South, Range 27 East, NMPM, Eddy County
Standard Horizontal Well Spacing Unit (Y/N), If No, describe <u>and is approval of non-standard unit requested in this application?</u>	Yes EXHIBIT 1
Other Situations	
Depth Severance: Y/N. If yes, description	N
Proximity Tracts: If yes, description	N

Proximity Defining Well: if yes, description	
Applicant's Ownership in Each Tract	Exhibit 2-B
Well(s)	
Name & API (if assigned), surface and bottom hole location, footages, completion target, orientation, completion status (standard or non-standard)	Add wells as needed
Well #1	Screaming Eagles 9/7 Fed. Com. Well No. 713H API No. 30-015-Pending SHL: 530 FNL & 2585 FEL §9 BHL: 1980 FNL & 100 FWL §7 FTP: 1980 FNL & 2540 FWL §9 LTP: 1980 FNL & 100 FWL §7 Wolfcamp/TVD 8910 feet/MD 21900 feet
Well #2	
Horizontal Well First and Last Take Points	See above
Completion Target (Formation, TVD and MD)	See above
AFE Capex and Operating Costs	
Drilling Supervision/Month \$	\$8000
Production Supervision/Month \$	\$800
Justification for Supervision Costs	Exhibit 2, page 2
Requested Risk Charge	Cost plus 200%
Notice of Hearing	
Proposed Notice of Hearing	Exhibit 7
Proof of Mailed Notice of Hearing (20 days before hearing)	Exhibit 4
Proof of Published Notice of Hearing (10 days before hearing)	Exhibit 6
Ownership Determination	
Land Ownership Schematic of the Spacing Unit	Exhibit 2-B
Tract List (including lease numbers and owners)	Exhibit 2-B
If approval of Non-Standard Spacing Unit is requested, Tract	

List (including lease numbers and owners) of Tracts subject to notice requirements.	
Pooled Parties (including ownership type)	Exhibit 2-B; Working Interest Owners
Unlocatable Parties to be Pooled	Yes
Ownership Depth Severance (including percentage above & below)	No Depth Severance
Joinder	
Sample Copy of Proposal Letter	Exhibit 2-C
List of Interest Owners (i.e. Exhibit A of JOA)	Exhibit 2-B
Chronology of Contact with Non-Joined Working Interests	Exhibit 2-C
Overhead Rates In Proposal Letter	
Cost Estimate to Drill and Complete	Exhibit 2-D
Cost Estimate to Equip Well	Exhibit 2-D
Cost Estimate for Production Facilities	Exhibit 2-D
Geology	
Summary (including special considerations)	Exhibit 3
Spacing Unit Schematic	Exhibits 2-A and 3-A
Gunbarrel/Lateral Trajectory Schematic	Exhibit 3-B
Well Orientation (with rationale)	East-West; Exhibits 3 and 3-A
Target Formation	Wolfcamp
HSU Cross Section	Exhibit 3-B
Depth Severance Discussion	N/A
Forms, Figures and Tables	
C-102	Exhibit 2-A
Tracts	Exhibit 2-B
Summary of Interests, Unit Recapitulation (Tracts)	Exhibits 2-B
General Location Map (including basin)	Exhibit 3-A
Well Bore Location Map	Exhibit 2-A
Structure Contour Map - Subsea	Exhibit 3-A

Depth	
Cross Section Location Map (including wells)	Exhibits 3-A and 3-B
Cross Section (including Landing Zone)	Exhibit 3-B
Additional Information	
Special Provisions/Stipulations	
CERTIFICATION: I hereby certify that the information provided in this checklist is complete and accurate.	
Printed Name (Attorney or Party Representative):	James Bruce
Signed Name (Attorney or Party Representative):	
Date:	October 31, 2023

**STATE OF NEW MEXICO
ENERGY, MINERALS AND NATURAL RESOURCES DEPARTMENT
OIL CONSERVATION DIVISION**

**IN THE MATTER OF THE HEARING CALLED
BY THE OIL CONSERVATION DIVISION FOR
THE PURPOSE OF CONSIDERING:**

**APPLICATION OF MEWBOURNE OIL COMPANY
FOR COMPULSORY POOLING, EDDY COUNTY,
NEW MEXICO.**

Case No. 23890

VERIFIED STATEMENT OF MITCH ROBB

Mitch Robb, being duly sworn upon his oath, deposes and states:

1. I am a landman for Mewbourne Oil Company (“Mewbourne”), and have personal knowledge of the matters stated herein. I have been qualified by the Division as an expert petroleum landman.
2. Pursuant to NMAC 19.15.4.12.A(1), the following information is submitted in support of the compulsory pooling application filed herein:
 - (a) The purpose of this application is to force pool working interest owners into the Wolfcamp horizontal spacing unit described below, and in wells to be drilled in the unit.
 - (b) No opposition is expected because the interest owners being pooled have been contacted regarding the proposed well, but have failed or refused to voluntarily commit their interests to the well. Some interest owners may be unlocatable.
 - (c) A plat outlining the unit being pooled is attached hereto as Attachment A. Mewbourne seeks an order pooling all mineral interests in the Wolfcamp formation underlying the S/2N/2 of Section 7, S/2N/2 of Section 8 and S/2NW/4 of Section 9, Township 21 South, Range 27 East, NMPM. The unit will be dedicated to:
 - (i) the Screaming Eagles 9/7 Fed Com #713H, a horizontal well with a first take point in the SE/4 NW/4 of 9 and a final take point in the SW/4 NW/4 of Section 7;
 - (d) The parties being pooled and their interests are set forth in Attachment B. Their current and correct addresses, or last known addresses, are also set forth.
 - (e) In order to locate the interest owners Mewbourne examined the county records, performed internet searches, checked telephone records, made calls to family members, and searched Accurint and Whitepages.

EXHIBIT

2

- (f) Attachment C contains a summary of contacts or attempted contacts with the interest owners, together with copies of the proposal letters sent to the interest owners.
- (g) Mewbourne has made a good faith effort to obtain the voluntary joinder of the working interest owners in the proposed well, or to locate the owners.
- (h) Mewbourne has the right to pool the overriding royalty owners in the well unit.
- (i) Attachment D contains the Authorizations for Expenditure for the proposed wells. The estimated costs of the wells set forth therein are fair and reasonable, and comparable to the costs of other wells of similar depth and length drilled in this area of Eddy County.
- (j) Mewbourne requests overhead and administrative rates of \$8000/month for a drilling well and \$800/month for a producing well. These rates are fair, and comparable to the rates charged by other operators for wells of this type in this portion of Eddy County. They are also the rates set forth in the Joint Operating Agreement for the well unit. Mewbourne requests that these rates be adjusted periodically as provided in the COPAS Accounting Procedure.
- (k) Mewbourne requests that the maximum cost plus 200% risk charge be assessed against non-consenting working interest owners.
- (l) Mewbourne requests that it be designated operator of the wells.
- (m) The attachments to this affidavit were prepared by me, or compiled from Company business records.
- (n) The granting of this application is in the interests of conservation and the prevention of waste.

VERIFICATION

STATE OF TEXAS)
) ss.
COUNTY OF MIDLAND)


Mitch Robb, being duly sworn upon his oath, deposes and states that: He is a landman for Mewbourne Oil Company; he is authorized to make this verification on its behalf; he has read the foregoing statement, and knows the contents thereof; and the same is true and correct to the best of his knowledge, information, and belief.




Mitch Robb

SUBSCRIBED AND SWORN TO before me this 26 day of October, 2023 by Mitch Robb.

My Commission Expires: 08/30/2026



Notary Public



District I
1625 N French Dr., Hobbs, NM 88240
Phone: (575) 393-6161 Fax: (575) 393-0720
District II
811 S First St., Artesia, NM 88210
Phone: (575) 748-1283 Fax: (575) 748-9720
District III
1000 Rio Brazos Road, Aztec, NM 87410
Phone: (505) 334-6178 Fax: (505) 334-6170
District IV
1220 S St. Francis Dr., Santa Fe, NM 87505
Phone: (505) 476-3460 Fax: (505) 476-3462

State of New Mexico
Energy, Minerals & Natural Resources Department
OIL CONSERVATION DIVISION
1220 South St. Francis Dr.
Santa Fe, NM 87505

Form C-102
Revised August 1, 2011
Submit one copy to appropriate
District Office

AMENDED REPORT

WELL LOCATION AND ACREAGE DEDICATION PLAT

1 API Number		2 Pool Code 98314		3 Pool Name ALACRAN HILLS UPPER WOLFCAMP OIL	
4 Property Code		5 Property Name SCREAMING EAGLES 9/7 FED COM			6 Well Number 713H
7 OGRID NO. 14744		8 Operator Name MEWBOURNE OIL COMPANY			9 Elevation 3210'

10 Surface Location									
UL or lot no. B	Section 9	Township 21S	Range 27E	Lot Idn	Feet from the 530	North/South line NORTH	Feet From the 2585	East/West line EAST	County EDDY

11 Bottom Hole Location If Different From Surface									
UL or lot no. 2	Section 7	Township 21S	Range 27E	Lot Idn	Feet from the 1980	North/South line NORTH	Feet from the 100	East/West line WEST	County EDDY

12 Dedicated Acres 400	13 Joint or Infill	14 Consolidation Code	15 Order No
----------------------------------	--------------------	-----------------------	-------------

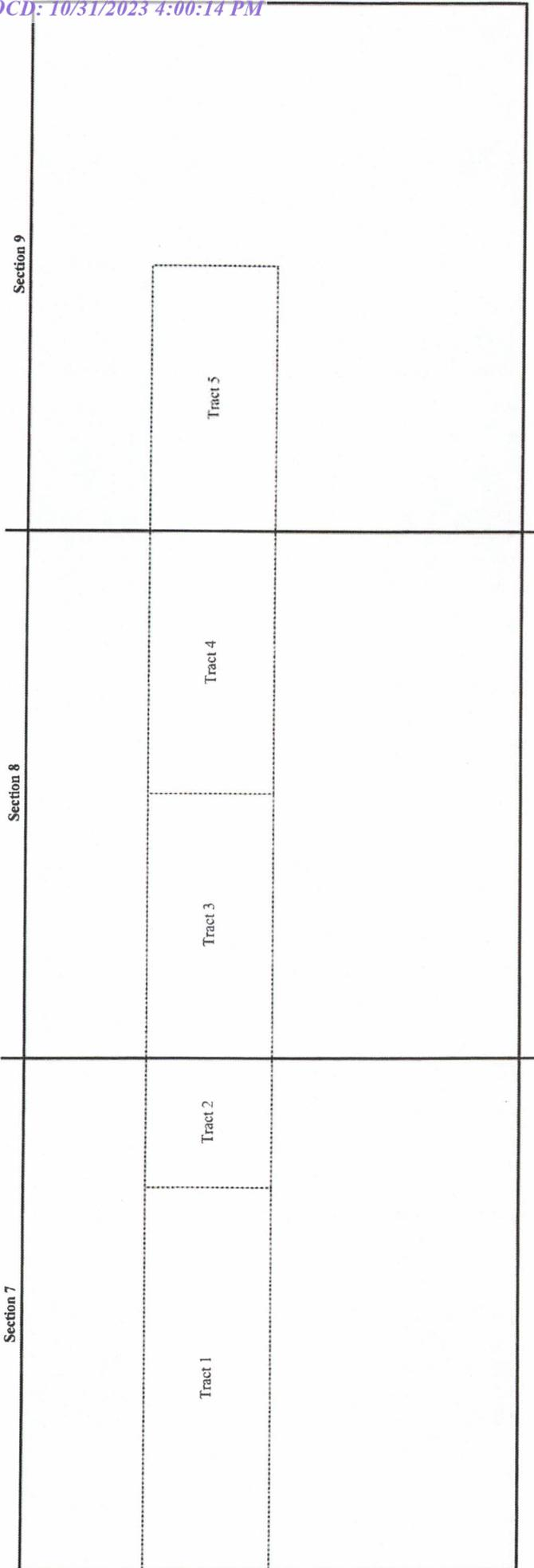
No allowable will be assigned to this completion until all information has been approved by the division.

EXHIBIT **2-A**

<p>16</p> <p>GEODETIC DATA NAD 83 GRID - NM EAST</p> <p>SURFACE LOCATION N: 545889.5 - E: 584095.7 LAT: 32.5006348° N LONG: 104.1946394° W</p> <p>KICK OFF POINT (KOP) 1980' FNL & 2190' FEL (SEC 9) N: 544430.4 - E: 584478.6 LAT: 32.4966226° N LONG: 104.1934037° W</p> <p>FIRST TAKE POINT (FTP) 1980' FNL & 2533' FWL (SEC 9) N: 544440.4 - E: 583923.0 LAT: 32.4966521° N LONG: 104.1952056° W</p> <p>PROPOSED PENETRATION POINT 2 (PPP2) 1989' FNL & 0' FEL (SEC 8) N: 544397.2 - E: 581390.9 LAT: 32.4965420° N LONG: 104.2034190° W</p>	<p>PROPOSED PENETRATION POINT 3 (PPP3) 2011' FNL & 2644' FEL (SEC 8) N: 544352.1 - E: 578747.9 LAT: 32.4964267° N LONG: 104.2119916° W</p> <p>PROPOSED PENETRATION POINT 4 (PPP4) 2034' FNL & 0' FEL (SEC 7) N: 544306.4 - E: 576073.1 LAT: 32.4963093° N LONG: 104.2206677° W</p> <p>PROPOSED PENETRATION POINT 5 (PPP5) 2020' FNL & 1306' FEL (SEC 7) N: 544284.1 - E: 574766.6 LAT: 32.4962517° N LONG: 104.2249052° W</p> <p>BOTTOM HOLE N: 544220.1 - E: 571010.6 LAT: 32.4960855° N LONG: 104.2370881° W</p>	<p>OPERATOR CERTIFICATION The information contained herein is true and complete to the best of my knowledge and belief, and that this organization either owns a working interest or unleased mineral interest in the land including the proposed bottom hole location or has a right to drill this well at this location pursuant to a contract with an owner of such a mineral or working interest, or to a voluntary pooling agreement or a compulsory pooling order heretofore entered by the division</p> <p><i>Ryan McDaniel</i> 7/25/23 Signature Date Ryan McDaniel Printed Name RyanMcDaniel@mewbourne.com E-mail Address</p>
		<p>18 SURVEYOR CERTIFICATION I hereby certify that the well location shown on this plat was plotted from field notes of actual surveys made by me or under my supervision, and that the same is true and correct to the best of my belief.</p> <p>08/31/2021 Date of Survey</p> <p>Signature and Seal of Professional Surveyor ROBERT M. HOWETT NEW MEXICO 19680 PROFESSIONAL SURVEYOR</p> <p>19680 Certificate Number</p> <p>REV: BH & NAME CHANGE 6/22/23</p>

Job No.: LS21040319R1

Section Plat
Screaming Eagles 9/7 Fed Com #713H
S/2N/2 of Section 7 & S/2N/2 of Section 8 and S/2NW/4 of Section 9-T21S-R27E
Eddy County, NM



Tract 1: Lot 2 (SW/4NW/4), SE/4NW/4 and SW/4NE/4 of Section 7 - Federal Lease NMNM 0501759
Mewbourne Oil Company, et al.

Tract 2: SE/4NE/4 of Section 7 - Federal Lease NMNM 0375257-A
Mewbourne Oil Company, et al.

Tract 3: S/2NW/4 of Section 8 - Federal Lease NMNM 38458
Mewbourne Oil Company, et al.
Viking Oil & Gas Exploration Company

Tract 4: S/2NE/4 of Section 8 - Federal Lease NMNM 0141403
Mewbourne Oil Company, et al.

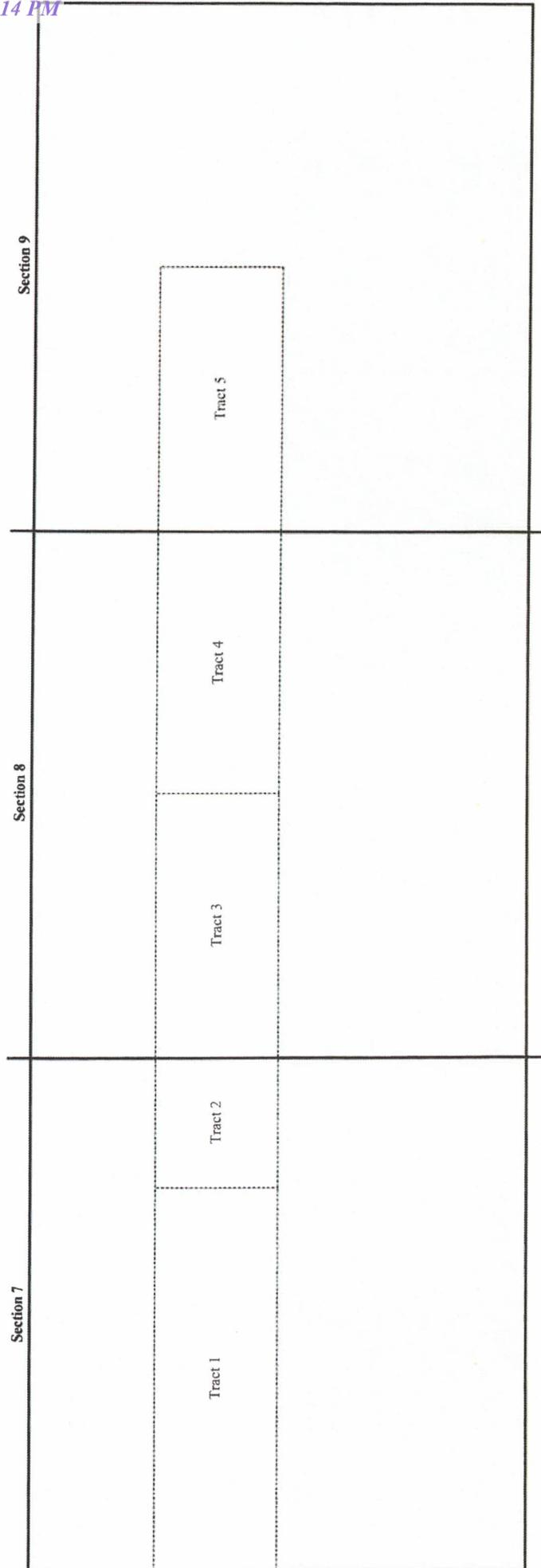
Tract 6: S/2NW/4 of Section 9 - Federal Lease NMNM 98124
Mewbourne Oil Company, et al.
JOMIR, Ltd.
Mary Linda McCall
TR Oil Corporation

EXHIBIT 2.B

RECAPITULATION FOR SCREAMING EAGLES 9/7 Fed Com #713H

Tract Number	Number of Acres Committed	Percentage of Interest in Communitized Area
1	117.06	29.481690%
2	40.00	10.074044%
3	80.00	20.148088%
4	80.00	20.148088%
5	80.00	20.148088%
TOTAL	397.06	100.000000%

T21S-R27E, Eddy County, NM



TRACT OWNERSHIP

Screaming Eagles 9/7 Fed Com #713H

S/2N/2 of Section 7 & S/2N/2 of Section 8 and S/2NW/4 of Section 9-T21S-R27E

Eddy County, NM

S/2N/2 of Section 7 & S/2N/2 of Section 8 and S/2NW/4 of Section 9-T21S-R27E**Wolfcamp Formation:**

Owner	% of Leasehold Interest
Mewbourne Oil Company, et al.	99.276960%
*Viking Oil & Gas Exploration Company	0.503702%
*TR Oil Corporation	0.210564%
*Mary Linda McCall	0.004387%
*JOMJR, Ltd.	0.004387%
TOTAL	100.000000%

Total Interest Being Pooled:	0.723040%
-------------------------------------	------------------

OWNERSHIP BY TRACT**Lot 2 (SW/4NW/4), SE/4NW/4 and SW/4NE/4 of Section 7**

Owner	% of Leasehold Interest
Mewbourne Oil Company, et al.	100.000000%
TOTAL	100.000000%

SE/4NE/4 Section 7

Owner	% of Leasehold Interest
Mewbourne Oil Company, et al.	100.000000%
TOTAL	100.000000%

S/2NW/4 of Section 8

Owner	% of Leasehold Interest
Mewbourne Oil Company, et al.	97.500000%
Viking Oil & Gas Exploration Company	2.500000%
TOTAL	100.000000%

S/2NE/4 of Section 8

Owner	% of Leasehold Interest
Mewbourne Oil Company, et al.	100.000000%
TOTAL	100.000000%

S/2NW/4 of Section 9

Owner	% of Leasehold Interest
Mewbourne Oil Company, et al.	98.911374%
TR Oil Corporation	1.045080%
JOMJR, Ltd.	0.021773%
Mary Linda McCall	0.021773%
TOTAL	100.000000%

Summary of Communications
Screaming Eagles 9/7 Fed Com #713H
S/2N/2 of Section 7 & S/2N/2 of Section 8 and S/2NW/4 of Section 9
T21S-R27E, Eddy County, NM

Viking Oil & Gas Exploration Company:

08/07/2023: Mailed Working Interest Unit, Well Proposal and JOA to the above listed party – Address 1
08/07/2023: Mailed Working Interest Unit, Well Proposal and JOA to the above listed party – Address 2
09/27/2023: One well proposal sent back to sender
10/18/2023: Made multiple phone calls trying to get ahold of a representative of the above listed party. Left voicemails.
10/18/2023: Mailed Working Interest Unit, Well Proposal and JOA to the above listed party – Address 3

TR Oil Corporation:

12/22/2020: Mailed Working Interest Unit, Well Proposal and JOA to the above listed party.
03/15/2021: Correspondence with above listed party regarding Working Interest Unit and Well Proposal.
02/01/2022: Mailed Revised Working Interest Unit, Well Proposal and JOA to the above listed party.
06/13/2023: Mailed Revised Working Interest Unit, Well Proposal and JOA to the above listed party.
08/14/2023: Correspondence with above listed party regarding Working Interest Unit and Well Proposal.
10/18/2023: Correspondence with above listed party regarding Working Interest Unit and Well Proposal.

Mary Linda McCall

12/22/2020: Mailed Working Interest Unit, Well Proposal and JOA to the above listed party.
01/18/2021: Correspondence with above listed party regarding Working Interest Unit and Well Proposal.
02/01/2022: Mailed Revised Working Interest Unit, Well Proposal and JOA to the above listed party.
06/13/2023: Mailed Revised Working Interest Unit, Well Proposal and JOA to the above listed party.
06/27/2023: Correspondence with above listed party regarding Working Interest Unit and Well Proposal.
08/14/2023: Correspondence with above listed party regarding Working Interest Unit and Well Proposal.
09/05/2023: Correspondence with above listed party regarding Working Interest Unit and Well Proposal.
10/18/2023: Correspondence with above listed party regarding Working Interest Unit and Well Proposal.

JOMJR, Ltd.:

12/22/2020: Mailed Working Interest Unit, Well Proposal and JOA to the above listed party.
01/18/2021: Correspondence with above listed party regarding Working Interest Unit and Well Proposal.
02/08/2021: Correspondence with above listed party regarding Working Interest Unit and Well Proposal.
02/01/2022: Mailed Revised Working Interest Unit, Well Proposal and JOA to the above listed party.
06/13/2023: Mailed Revised Working Interest Unit, Well Proposal and JOA to the above listed party.
06/27/2023: Correspondence with above listed party regarding Working Interest Unit and Well Proposal.
08/14/2023: Correspondence with above listed party regarding Working Interest Unit and Well Proposal.
09/05/2023: Correspondence with above listed party regarding Working Interest Unit and Well Proposal.
10/18/2023: Correspondence with above listed party regarding Working Interest Unit and Well Proposal.
10/25/2023: Correspondence with above listed party regarding Working Interest Unit and Well Proposal.

EXHIBIT

3

MEWBOURNE OIL COMPANY

FASKEN CENTER
500 WEST TEXAS, SUITE 1020
MIDLAND, TX 79701

TELEPHONE (432) 682-3715

Working Interest Owners

Re: Screaming Eagles 9/7 Fed Com #711H
SL: 500' FNL & 2585' FEL (Section 9);
BHL: 660' FNL & 100' FWL (Section 7)

Screaming Eagles 9/7 Fed Com #713H
SL: 530' FNL & 2585' FEL (Section 9);
BHL: 1980' FNL & 100' FWL (Section 7)

Sections 7, 8 & 9, T21S, R27E
Eddy County, New Mexico

Ladies and Gentlemen:

Mewbourne Oil Company ("Mewbourne") as Operator hereby proposes to form a 1428.16 acre Working Interest Unit ("WIU") covering all of the captioned Sections 7 & 8 and the NW/4 of Section 9 for oil and gas production.

Mewbourne as Operator hereby proposes to drill the captioned Screaming Eagles 9/7 Fed Com #711H well at the above referenced surface location (SL) to the referenced bottom hole location (BHL). The proposed well will be drilled to an approximate true vertical depth (TVD) of 8,838 feet subsurface to evaluate the Wolfcamp Formation. The proposed well will have a measured depth (MD) of approximately 21,775 feet. The N/2NW/4 of Section 9 and the N/2N/2 of the captioned Sections 8 & 7 and will be dedicated to the well as the proration unit.

In addition, Mewbourne as Operator hereby proposes to drill the captioned Screaming Eagles 9/7 Fed Com #713H well at the above referenced surface location (SL) to the referenced bottom hole location (BHL). The proposed well will be drilled to an approximate true vertical depth (TVD) of 8,910 feet subsurface to evaluate the Wolfcamp Formation. The proposed well will have a measured depth (MD) of approximately 21,900 feet. The S/2NW/4 of Section 9 and the S/2N/2 of the captioned Sections 8 & 7 and will be dedicated to the well as the proration unit.

Regarding the above, enclosed for your further handling is a copy of our Operating Agreement dated August 15, 2021, along with an extra set of signature pages, and our AFEs dated April 26, 2023.

Please sign and return said AFEs and extra set of JOA signature pages at your earliest convenience if you elect to participate in the captioned wells and WIU and return to me within thirty (30) days.

Should you have any questions regarding the above, please email me at mrobb@mewbourne.com or call me at (432) 682-3715.

Sincerely,

MEWBOURNE OIL COMPANY

Mitch Robb
Landman



February 8, 2022

Dear Simple Certified:

The following is in response to your request for proof of delivery on your item with the tracking number: **9402 8368 9784 6922 7751 65.**

Item Details

Status: Delivered, Front Desk/Reception/Mail Room
Status Date / Time: February 8, 2022, 12:22 pm
Location: ENGLEWOOD, CO 80112
Postal Product: Priority Mail®
Extra Services: Certified Mail™
 Return Receipt Electronic
 Up to \$100 insurance included

Recipient Name: C o Next Millennium Property Co

Shipment Details

Weight: 1.0oz

Recipient Signature

<p>Signature of Recipient:</p> <p>Address of Recipient:</p>	 <p>7500 E ARAPAHOE RD STE 333 CENTENNIAL, CO 80112</p>
--	---

Note: Scanned image may reflect a different destination address due to Intended Recipient's delivery instructions on file.

Thank you for selecting the United States Postal Service® for your mailing needs. If you require additional assistance, please contact your local Post Office™ or a Postal representative at 1-800-222-1811.

Sincerely,
United States Postal Service®
475 L'Enfant Plaza SW
Washington, D.C. 20260-0004

<p>C/o Next Millennium Property Co. TR Oil Corp. 7500 E. Arapahoe Rd, Ste 333 Centennial, CO 80112 Reference #: Screaming Eagles 9/7</p>
--



December 26, 2020

Dear Simple Certified:

The following is in response to your request for proof of delivery on your item with the tracking number: **9402 8368 9784 6475 2771 54.**

Item Details

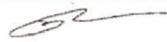
Status: Delivered, Front Desk/Reception/Mail Room
Status Date / Time: December 26, 2020, 1:00 pm
Location: ENGLEWOOD, CO 80112
Postal Product: Priority Mail®
Extra Services: Certified Mail™
 Return Receipt Electronic
 Up to \$100 insurance included

Recipient Name: TR Oil Corp

Shipment Details

Weight: 1.0oz

Recipient Signature

<p>Signature of Recipient:</p> <p>Address of Recipient:</p>	  <p>7500 E ARAPAHOE RD STE 380 CENTENNIAL, CO 80112</p>
--	--

Note: Scanned image may reflect a different destination address due to Intended Recipient's delivery instructions on file.

Thank you for selecting the United States Postal Service® for your mailing needs. If you require additional assistance, please contact your local Post Office™ or a Postal representative at 1-800-222-1811.

Sincerely,
United States Postal Service®
475 L'Enfant Plaza SW
Washington, D.C. 20260-0004

<p>TR Oil Corp. 7500 East Arapahoe Road, suite 380 Centennial , CO 80112 Reference #: Screaming Eagles 8/9</p>
--



December 28, 2020

Dear Simple Certified:

The following is in response to your request for proof of delivery on your item with the tracking number: **9402 8368 9784 6475 2546 67.**

Item Details


Status: Delivered, Left with Individual
Status Date / Time: December 28, 2020, 4:54 pm
Location: AUSTIN, TX 78738
Postal Product: Priority Mail®
Extra Services: Certified Mail™
 Return Receipt Electronic
 Up to \$100 insurance included

Recipient Name: JOMJR Ltd

Shipment Details

Weight: 1.0oz

Recipient Signature

Signature of Recipient: 

Address of Recipient: 

Note: Scanned image may reflect a different destination address due to Intended Recipient's delivery instructions on file.

Thank you for selecting the United States Postal Service® for your mailing needs. If you require additional assistance, please contact your local Post Office™ or a Postal representative at 1-800-222-1811.

Sincerely,
United States Postal Service®
475 L'Enfant Plaza SW
Washington, D.C. 20260-0004

JOMJR, Ltd
 12105 Musket Rim Street
 Austin, TX 79738
 Reference #: Screaming Eagles 8/9



February 7, 2022

Dear Simple Certified:

The following is in response to your request for proof of delivery on your item with the tracking number: **9402 8368 9784 6922 7543 13.**

Item Details

Status: Delivered, Front Desk/Reception/Mail Room
Status Date / Time: February 7, 2022, 3:26 pm
Location: AUSTIN, TX 78738
Postal Product: Priority Mail®
Extra Services: Certified Mail™
 Return Receipt Electronic
 Up to \$100 insurance included

Recipient Name: JOMJR Ltd

Shipment Details

Weight: 1.0oz

Recipient Signature

Signature of Recipient: _____

Address of Recipient: 12105 MUSKET RIM ST
 AUSTIN, TX 78738

Note: Scanned image may reflect a different destination address due to Intended Recipient's delivery instructions on file.

Thank you for selecting the United States Postal Service® for your mailing needs. If you require additional assistance, please contact your local Post Office™ or a Postal representative at 1-800-222-1811.

Sincerely,
United States Postal Service®
475 L'Enfant Plaza SW
Washington, D.C. 20260-0004

JOMJR, Ltd.
 12105 Musket Rim Street
 Austin, TX 79738
 Reference #: Screaming Eagles 9/7



June 17, 2023

Dear Simple Certified:


The following is in response to your request for proof of delivery on your item with the tracking number: **9402 8361 0426 2957 1378 58**.

Item Details

Status: Delivered, Left with Individual
Status Date / Time: June 17, 2023, 11:14 am
Location: AUSTIN, TX 78738
Postal Product: Priority Mail®
Extra Services: Certified Mail™
 Return Receipt Electronic
 Up to \$100 insurance included

Recipient Name: JOMJR Ltd

Recipient Signature



Note: Scanned image may reflect a different destination address due to Intended Recipient's delivery instructions on file.

Thank you for selecting the United States Postal Service® for your mailing needs. If you require additional assistance, please contact your local Post Office™ or a Postal representative at 1-800-222-1811.

Sincerely,
United States Postal Service®
475 L'Enfant Plaza SW
Washington, D.C. 20260-0004

JOMJR Ltd
 12105 Musket Rim Street
 Austin, TX 79738
 Reference #: Screaming Eagles



December 28, 2020

Dear Simple Certified:

The following is in response to your request for proof of delivery on your item with the tracking number: **9402 8368 9784 6475 2587 64.**

Item Details

Status:	Delivered
Status Date / Time:	December 28, 2020, 11:26 am
Location:	HOUSTON, TX 77063
Postal Product:	Priority Mail®
Extra Services:	Certified Mail™ Return Receipt Electronic Up to \$100 insurance included
Recipient Name:	Mary Linda McCall

Shipment Details

Weight: 1.0oz

Recipient Signature

<p>Signature of Recipient:</p> <p>Address of Recipient:</p>	 <small>PO BOX 630585 HOUSTON TX 77263-0585</small>
--	--

Note: Scanned image may reflect a different destination address due to Intended Recipient's delivery instructions on file.

Thank you for selecting the United States Postal Service® for your mailing needs. If you require additional assistance, please contact your local Post Office™ or a Postal representative at 1-800-222-1811.

Sincerely,
United States Postal Service®
475 L'Enfant Plaza SW
Washington, D.C. 20260-0004

<p>Mary Linda McCall P.O. Box 630585 Houston, TX 77263 Reference #: Screaming Eagles 8/9</p>
--



February 7, 2022

Dear Simple Certified:

The following is in response to your request for proof of delivery on your item with the tracking number: **9402 8368 9784 6922 7480 46.**

Item Details

Status: Delivered, PO Box
Status Date / Time: February 7, 2022, 8:35 am
Location: HOUSTON, TX 77063
Postal Product: Priority Mail®
Extra Services: Certified Mail™
 Return Receipt Electronic
 Up to \$100 insurance included

Recipient Name: Mary Linda McCall

Shipment Details

Weight: 1.0oz

Recipient Signature

Signature of Recipient:	<table border="1"> <tr><td>Signature</td><td>X </td></tr> <tr><td>Printed Name</td><td>Fra Vasquez</td></tr> </table>	Signature	X	Printed Name	Fra Vasquez
Signature	X				
Printed Name	Fra Vasquez				
Address of Recipient:	<table border="1"> <tr><td>Delivery Address</td><td>PO Box 630601</td></tr> </table>	Delivery Address	PO Box 630601		
Delivery Address	PO Box 630601				

Note: Scanned image may reflect a different destination address due to Intended Recipient's delivery instructions on file.

Thank you for selecting the United States Postal Service® for your mailing needs. If you require additional assistance, please contact your local Post Office™ or a Postal representative at 1-800-222-1811.

Sincerely,
United States Postal Service®
475 L'Enfant Plaza SW
Washington, D.C. 20260-0004

Mary Linda McCall
P. O. Box 630585
Houston, TX 77263
Reference #: Screaming Eagles 9/7



June 22, 2023

Dear Simple Certified:

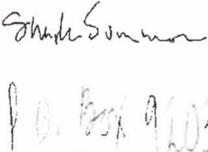
The following is in response to your request for proof of delivery on your item with the tracking number: **9402 8361 0426 2957 1330 34.**

Item Details

Status: Delivered, Individual Picked Up at Post Office
Status Date / Time: June 22, 2023, 12:25 pm
Location: MIDLAND, TX 79707
Postal Product: Priority Mail®
Extra Services: Certified Mail™
 Return Receipt Electronic
 Up to \$100 insurance included

Recipient Name: C O Patric s duffy P C

Recipient Signature

Signature of Recipient: 
 Address of Recipient: 

Note: Scanned image may reflect a different destination address due to Intended Recipient's delivery instructions on file.

Thank you for selecting the United States Postal Service® for your mailing needs. If you require additional assistance, please contact your local Post Office™ or a Postal representative at 1-800-222-1811.

Sincerely,
United States Postal Service®
475 L'Enfant Plaza SW
Washington, D.C. 20260-0004

C/O Patric s. duffy P.C.
 Mary Linda McCall
 600 N. Marienfeld Street, Suite 310
 Midland, TX 79701
 Reference #: Screaming Eagles

First Class Mail

Part# SL-200

Label sheet contains 2 labels. Before printing, set top margin in Page Setup to no more than .25" or 1/4".
After first label is printed and removed, rotate sheet so remaining label/labels printer first.

CERTIFIED MAIL

Adriana Saigado
500 WEST TEXAS AVE SUITE 1020
MIDLAND TX 79701

US POSTAGE AND FEES PAID

2023-08-08

75701

C6000004

Commercial

2.0 LB ZONE 6FLAT



0901000038030

USPS CERTIFIED MAIL™



9402 8361 0544 0188 7562 70

VIKING OIL & EXPLORATION COMPANY
10000 HIGHWAY 55
MINNEAPOLIS MN 55441-6300

-R-T-S- 554413050-1N 09/27/23

RETURN TO SENDER
INSUFFICIENT ADDRESS
UNABLE TO FORWARD
RETURN TO SENDER





**Proof of Delivery
(Electronic)**

Date: 10/25/2023

Client Name:

Certified with RR(E) item number 9402836105440188756270, addressed to Viking Oil & Exploration Company was designated Departed USPS Regional Origin Facility at 7:48 PM on October 01, 2023.

The item number, time, date, city, state, and zip code is a true extract of information provided by the United States Postal Service to SimpleCertifiedMail.com.

Viking Oil & Exploration Company
10000 Highway 55
Minneapolis, MN 55441
Reference #: Screaming Eagles Proposals
Item ID: Screaming Eagles Proposals

The above information is for the sole use of SimpleCertifiedMail.com clients and represents information provided by the United States Postal Service.



Proof of Delivery (Electronic)

Date: 10/25/2023

Client Name:

Certified with RR(E) item number 9402836105440188736197, addressed to Viking Oil & Gas Exploration Company was designated In Transit to Next Facility, Arriving Late at 12:00 AM on August 12, 2023.

The item number, time, date, city, state, and zip code is a true extract of information provided by the United States Postal Service to SimpleCertifiedMail.com.

Viking Oil & Gas Exploration Company
P.O. Box 1267
Minneapolis, MN 55440
Reference #: Screaming Eagles Proposals
Item ID: Screaming Eagles Proposals

The above information is for the sole use of SimpleCertifiedMail.com clients and represents information provided by the United States Postal Service.



**Proof of Delivery
(Electronic)**

Date: 10/25/2023

Client Name:

Certified with RR(E) item number 9402836105440521904344, addressed to Viking Oil & Gas Exploration was designated Notice Left (No Authorized Recipient Available) at 3:15 PM on October 23, 2023.

The item number, time, date, city, state, and zip code is a true extract of information provided by the United States Postal Service to SimpleCertifiedMail.com.

Viking Oil & Gas Exploration
3580 Hazel Trail, Unit E
Saint Paul, MN 55129
Reference #: Screaming Eagles

The above information is for the sole use of SimpleCertifiedMail.com clients and represents information provided by the United States Postal Service.

NEWBOURNE OIL COMPANY

AUTHORIZATION FOR EXPENDITURE

Well Name: **SCREAMING EAGLES 9/7 FED COM #713H (W0FE)** Prospect: **ROSCOE 6**
 Location: **SL: 530 FNL & 2585 FEL (9); BHL: 1980 FNL & 100 FWL (7)** County: **Eddy** ST: **NM**
 Sec: **9** Blk: Survey: TWP: **21S** RNG: **27E** Prop. TVD: **8910** TMD: **21900**

INTANGIBLE COSTS 0180		CODE	TCP	CODE	CC
Regulatory Permits & Surveys		0180-0100	\$25,000	0180-0200	
Location / Road / Site / Preparation		0180-0105	\$100,000	0180-0205	\$35,000
Location / Restoration		0180-0106	\$200,000	0180-0206	\$40,000
Daywork / Turnkey / Footage Drilling	25 days drtg / 3 days comp @ \$30000/d	0180-0110	\$801,000	0180-0210	\$96,100
Fuel	1700 gal/day @ \$3.9/gal	0180-0114	\$177,000	0180-0214	\$401,500
Alternate Fuels		0180-0115		0180-0215	\$121,500
Mud, Chemical & Additives		0180-0120	\$50,000	0180-0220	
Mud - Specialized		0180-0121	\$270,000	0180-0221	
Horizontal Driflout Services				0180-0222	\$250,000
Stimulation Toe Preparation				0180-0223	\$40,000
Cementing		0180-0125	\$190,000	0180-0225	\$65,000
Logging & Wireline Services		0180-0130	\$30,900	0180-0230	\$472,500
Casing / Tubing / Snubbing Services		0180-0134	\$35,000	0180-0234	\$18,000
Mud Logging		0180-0137	\$15,000		
Stimulation	64 Stg 25.5 MM gal / 31.9 MM lb			0180-0241	\$3,629,600
Stimulation Rentals & Other				0180-0242	\$321,000
Water & Other	60% PW @ \$0.25/bbl / PWMS & 40% FW @ \$	0180-0145	\$35,000	0180-0245	\$354,800
Bits		0180-0148	\$94,000	0180-0248	
Inspection & Repair Services		0180-0150	\$50,000	0180-0250	\$5,000
Misc. Air & Pumping Services		0180-0154		0180-0254	\$10,000
Testing & Flowback Services		0180-0158	\$12,000	0180-0258	\$24,000
Completion / Workover Rig				0180-0260	\$10,500
Rig Mobilization		0180-0164	\$154,000		
Transportation		0180-0165	\$30,000	0180-0265	\$27,000
Welding, Construction & Maint. Services		0180-0168	\$4,000	0180-0268	\$15,000
Contract Services & Supervision		0180-0170	\$189,000	0180-0270	\$75,500
Directional Services	Includes Vertical Control	0180-0175	\$374,000		
Equipment Rental		0180-0180	\$185,000	0180-0280	\$20,000
Well / Lease Legal		0180-0184	\$5,000	0180-0284	
Well / Lease Insurance		0180-0185	\$5,700	0180-0285	
Intangible Supplies		0180-0188	\$7,000	0180-0288	\$1,000
Damages		0180-0190		0180-0290	
Pipeline Interconnect, ROW Easements		0180-0192		0180-0292	\$5,000
Company Supervision		0180-0195	\$108,000	0180-0295	\$39,600
Overhead Fixed Rate		0180-0196	\$10,000	0180-0296	\$20,000
Contingencies	5% (TCP) 5% (CC)	0180-0199	\$157,800	0180-0299	\$304,900
TOTAL			\$3,314,400		\$6,402,500

TANGIBLE COSTS 0181		CODE	TCP	CODE	CC
Casing (19.1" - 30")	240' - 20" 94# J-55 BTC @ \$135.08/ft	0181-0793	\$34,600		
Casing (10.1" - 19.0")	775' - 13 3/8" 54.5# J-55 ST&C @ \$76.3/ft	0181-0794	\$63,200		
Casing (8.1" - 10.0")	2445' - 9 5/8" 40# HCL80 LT&C @ \$60.83/ft	0181-0795	\$158,800		
Casing (6.1" - 8.0")	8500' - 7" 29# HPP110 BT&C @ \$59.83/ft	0181-0796	\$543,100		
Casing (4.1" - 6.0")	13650' - 4 1/2" 13.5# HCP-110 CDC-HTQ @ \$33.47/ft			0181-0797	\$487,900
Tubing	8275' - 2 7/8" 6.5# L-80 IPC Tbg @ \$17/ft			0181-0798	\$150,200
Drilling Head		0181-0860	\$50,000		
Tubing Head & Upper Section				0181-0870	\$30,000
Horizontal Completion Tools	Completion Liner Hanger			0181-0871	\$70,000
Subsurface Equip. & Artificial Lift				0181-0880	\$25,000
Service Pumps	(1/4) TP/CP/CIRC PUMP			0181-0886	\$9,000
Storage Tanks	(1/4) (6)OT/(5)WT/(1)GB			0181-0890	\$115,000
Emissions Control Equipment	(1/4) (3)VRT/(1)VRU/(1)FLARE/(3)KO/(1)AIR			0181-0892	\$93,000
Separation / Treating Equipment	(1/4) (4)H SEP/(1)V SEP/(2)VHT/(1)HHT			0181-0895	\$88,000
Automation Metering Equipment				0181-0898	\$121,000
Oil/Gas Pipeline-Pipe/Valves&Misc	(1/4) Gas Line & GL Injection			0181-0900	\$54,000
Water Pipeline-Pipe/Valves & Misc				0181-0901	\$5,000
On-site Valves/Fittings/Lines&Misc				0181-0906	\$146,000
Wellhead Flowlines - Construction				0181-0907	\$136,000
Cathodic Protection				0181-0908	
Electrical Installation				0181-0909	\$121,000
Equipment Installation				0181-0910	\$86,000
Oil/Gas Pipeline - Construction				0181-0920	\$96,000
Water Pipeline - Construction				0181-0921	\$7,000
TOTAL			\$849,700		\$1,840,100
SUBTOTAL			\$4,164,100		\$8,242,600

TOTAL WELL COST \$12,406,700

Extra Expense Insurance
 I elect to be covered by Operator's Extra Expense Insurance and pay my proportionate share of the premium.
 Operator has secured Extra Expense Insurance covering costs of well control, clean up and redrilling as estimated in Line Item 0180-0185.
 I elect to purchase my own well control insurance policy.
 If neither box is checked above, non-operating working interest owner elects to be covered by Operator's well control insurance.

Joint owner agrees that item 0180-0245 will be provided by operator, if available, at the specified rate. Operator reserves the right to adjust the rate due to a change in market conditions.

Prepared by: Ryan McDaniel Date: 4/26/2023
 Company Approval: M. Whittall Date: 4/26/2023
 Joint Owner Interest: _____ Amount: _____
 Joint Owner Name: _____ Signature: _____

EXHIBIT 2-D

STATE OF NEW MEXICO
ENERGY, MINERALS AND NATURAL RESOURCES DEPARTMENT
OIL CONSERVATION DIVISION

APPLICATIONS OF MEWBOURNE OIL COMPANY
FOR COMPULSORY POOLING, EDDY COUNTY,
NEW MEXICO.

Case Nos. 23889 - 23890

SELF-AFFIRMED STATEMENT OF CHARLES CROSBY

COUNTY OF MIDLAND)
) ss.
STATE OF TEXAS)

Charles Crosby deposes and states:

1. I am over the age of 18, and have personal knowledge of the matters stated herein.
2. I am a geologist for Mewbourne Oil Company ("Mewbourne"), and I am familiar with the geological matters involved in these cases. I have been qualified by the Division as an expert petroleum geologist.
3. The following geological plats pertain to the Wolfcamp formation in the area around the NW/4 of Section 9, the N/2 of Section 8, and the N/2 of Section 7, Township 21 South, Range 27 East, N.M.P.M.:
 - (a) Exhibit 3-A is a structure map on the top of the Wolfcamp formation. It shows that structure dips to the east. It also shows existing Wolfcamp wells in the area, and a line of cross-section used on Exhibit 3-B.
 - (c) Exhibit 3-B is a cross section showing the top of the Wolfcamp, the target zone for the proposed Screaming Eagle wells. The well logs on the cross-section give a representative sample of the Wolfcamp formation in this area. The Wolfcamp is continuous and uniformly thick across the well units.
4. I conclude from the maps that:
 - (a) The horizontal spacing units are justified from a geologic standpoint.
 - (b) The target zone is continuous and of uniform thickness across the well units.
 - (c) Each quarter-quarter section in the well units will contribute more or less equally to production.

EXHIBIT 3

(d) There is no faulting or other geologic impediment in the area which will affect the drilling of the subject wells.

5. Referring to Exhibit 3-A, there are only two nearby Wolfcamp wells drilled in this area, and they are laydown wells. A review of the geology, and production from the offsets, indicates that laydown wells are a reasonable way to develop the reservoir in this area.

6. Exhibit 3-C contains Horizontal Drilling Plans for the two proposed wells. The producing intervals of the wells will be orthodox.

I understand that this Self-Affirmed Statement will be used as written testimony in these cases. I affirm that my testimony in paragraphs 1 through 6 above is true and correct and is made under penalty of perjury under the laws of the State of New Mexico. My testimony is made as of the date handwritten next to my signature below.

Date: 10/31/23



Charles Crosby

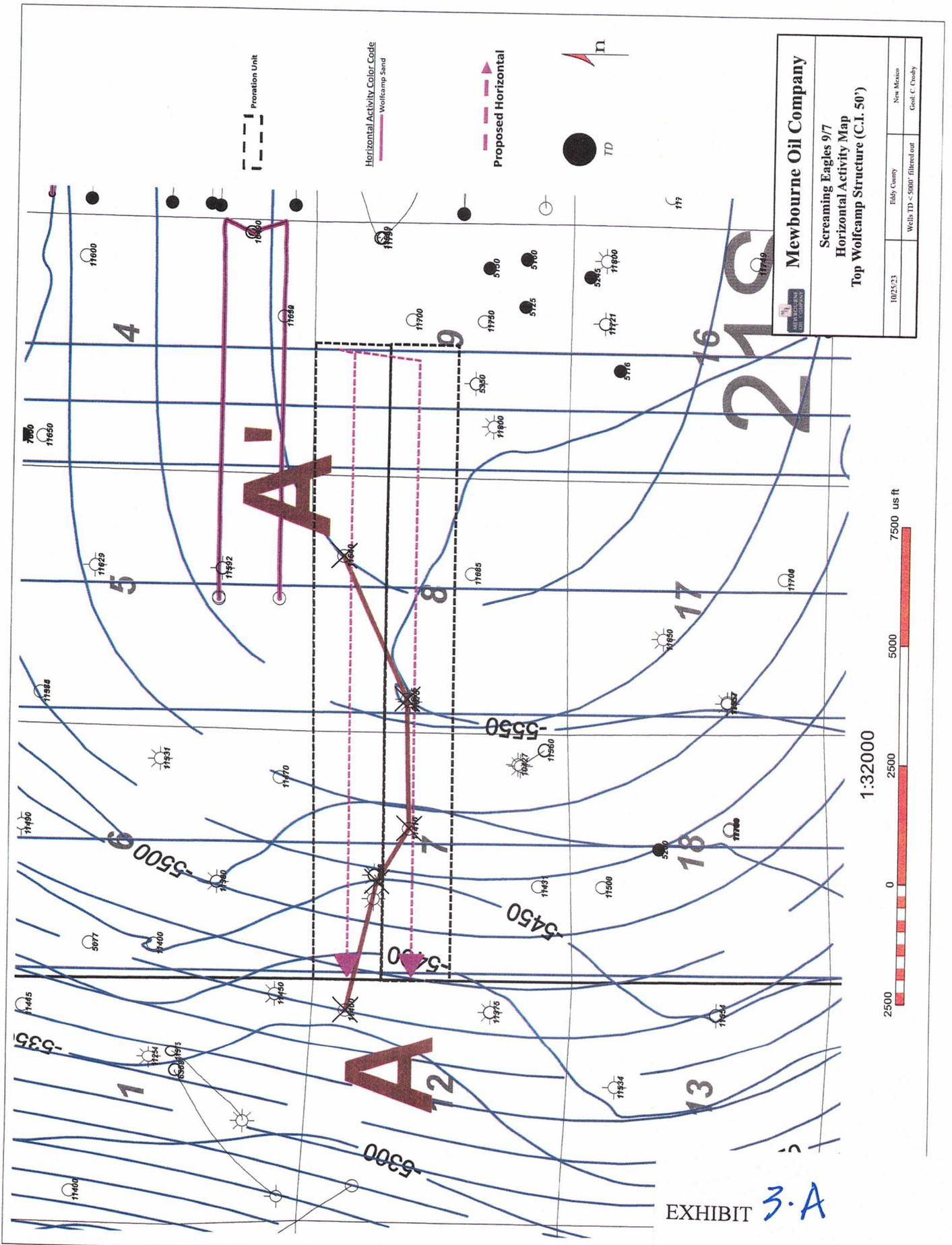


EXHIBIT 3-A

A' E

30015212000000
MOBILE OIL CORP
FEDERAL 1
Damen-0207.00
TWP 21 S - Range 28 E - Sec 12

2762 R
30015212000000
MIDWATER OIL CO
COLUMBIA FEDERAL 1
1297 PNL 2710 PNL
TWP 21 S - Range 28 E - Sec 7

1301 E
30015212000000
MIDWATER OIL CO
ALCON HILLS
10360-0200.00
TWP 21 S - Range 27 E - Sec 7

2662 R
30015212000000
MOBILE OIL CORP
FEDERAL 1
1880 PNL00 PNL
Damen-0207.00
TWP 21 S - Range 27 E - Sec 6

30015212000000
MOBILE OIL CORP
FEDERAL 1
Damen-0207.00
TWP 21 S - Range 27 E - Sec 6

30015212000000
MOBILE OIL CORP
FEDERAL 1
Damen-0207.00
TWP 21 S - Range 27 E - Sec 6

30015212000000
MOBILE OIL CORP
FEDERAL 1
Damen-0207.00
TWP 21 S - Range 27 E - Sec 6

30015212000000
MOBILE OIL CORP
FEDERAL 1
Damen-0207.00
TWP 21 S - Range 27 E - Sec 6

30015212000000
MOBILE OIL CORP
FEDERAL 1
Damen-0207.00
TWP 21 S - Range 27 E - Sec 6

A N

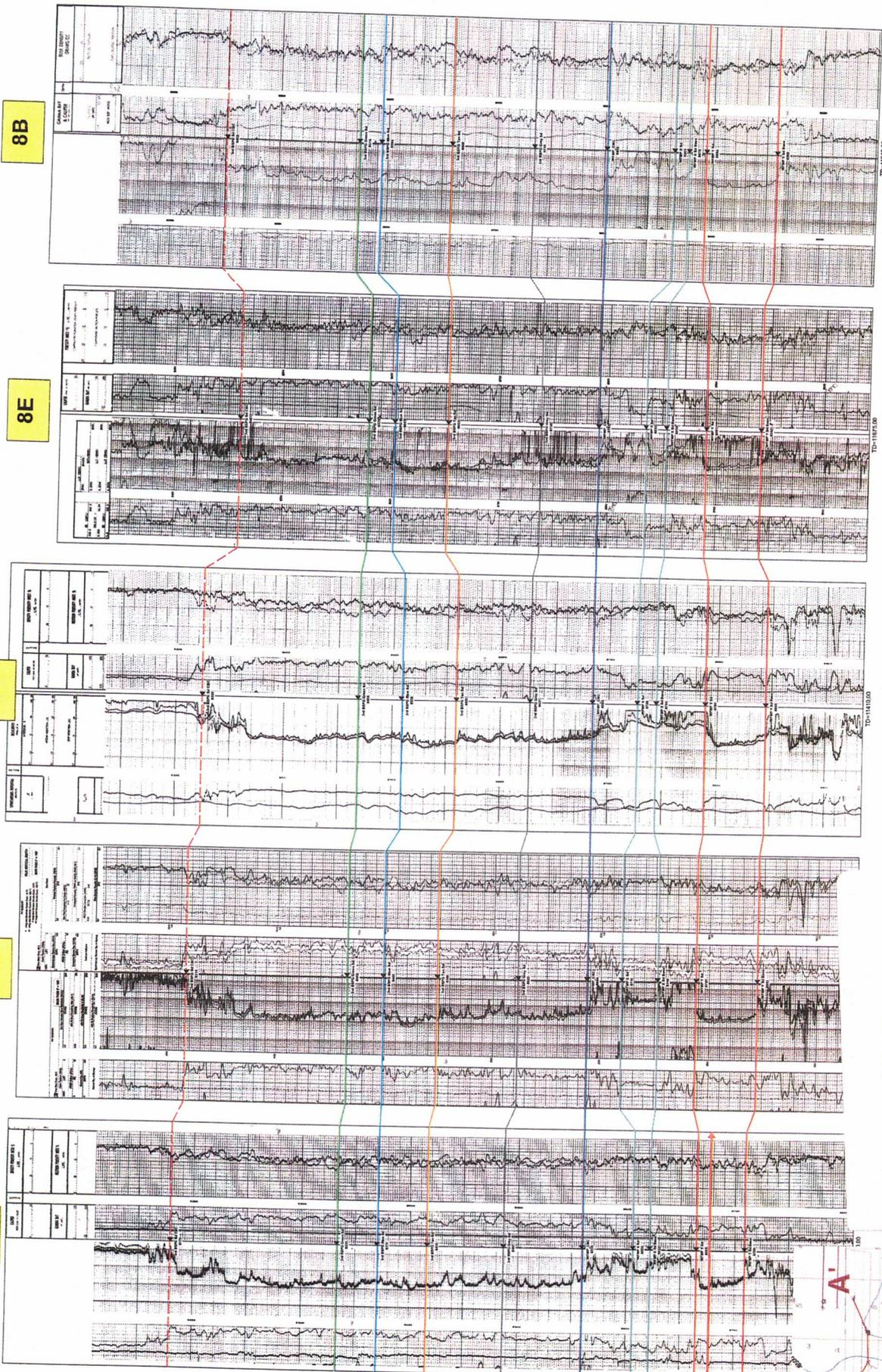
12A

7F

7G

8E

8B



Singing Eagles 977 Exhibit Cross Section (A-A')

3-B

EXHIBIT

ANNOTATIONS										
MD	Inc	Azi	TVD	+N/S	+E/W	VSect	Departure	Annotation		
850.00	0.00	0.00	850.00	0.00	0.00	0.00	0.00	Begin 2.00°/100' Build		
921.00	1.42	207.74	920.99	-0.78	-0.41	0.43	0.88	Begin 1.42° Tangent		
8075.31	0.00	207.74	8073.11	-157.70	-82.92	87.46	178.17	Begin 2.00°/100' Drop		
8146.31	0.00	0.00	8144.10	-158.48	-83.33	87.89	179.05	Begin Vertical Hold		
8346.31	0.00	0.00	8344.10	-158.48	-83.33	87.89	179.05	KOP, Begin 10.00°/100' Build		
9254.29	90.80	269.02	8917.00	-168.36	-64.18	688.79	759.99	Begin 90.80° Lateral		
21677.01	90.80	269.02	8744.00	-379.78	-13083.90	13088.41	13181.50	PBHL		

Azimuths to Grid North
 True North: -0.07°
 Magnetic North: 6.50°

Magnetic Field
 Strength: 47348.6nT
 Dip Angle: 59.98°
 Date: 10/28/2023
 Model: IGRF2020

US State Plane 1983
 New Mexico Eastern Zone

Created By: JAB
 Date: 9/11, October 03 2023
 Plan: Design #1

Grid North is 0.07° East of True North (Grid Convergence)
 To convert a Magnetic Direction to a Grid Direction, Add 6.50°
 To convert a Magnetic Direction to a True Direction, Add 6.58° East

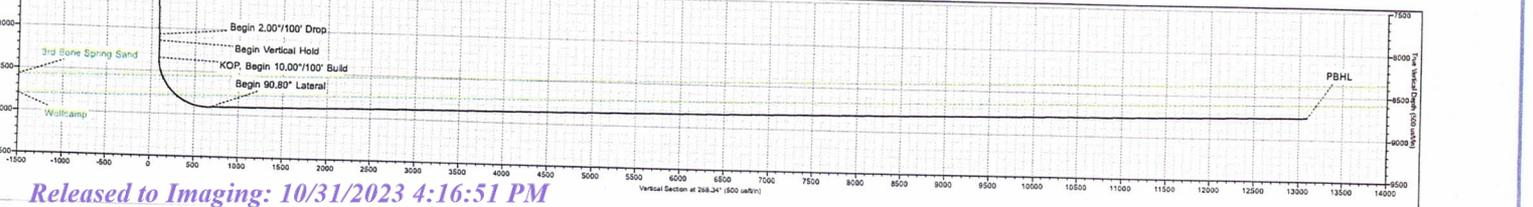
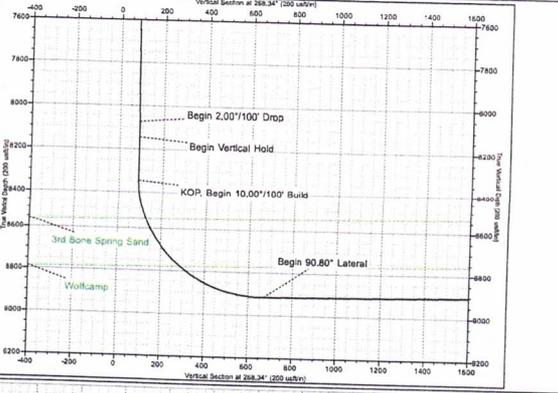
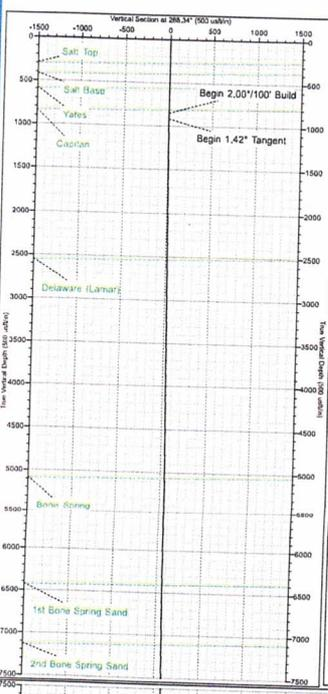
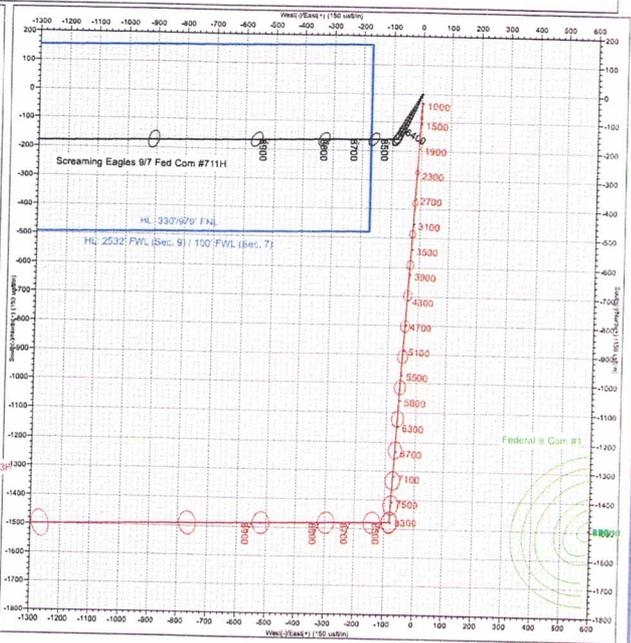
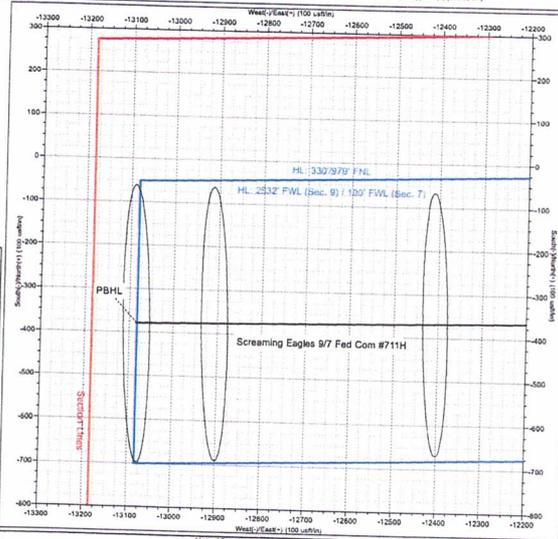
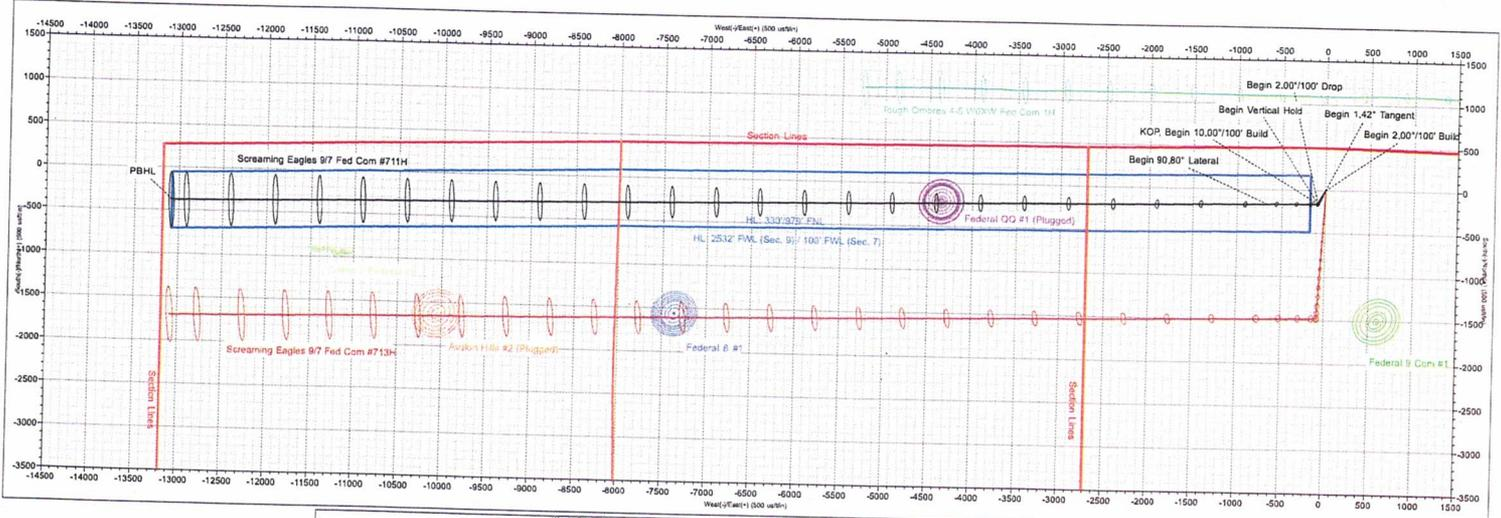


EXHIBIT 3-C

ANNOTATIONS										
MD	Inc	Azi	TVD	+N/S	+E/W	V/Sect	Departure	Annotation		
850.00	0.00	0.00	850.00	0.00	0.00	0.00	0.00	Begin 2.00°/100' Build		
1463.55	12.27	183.28	1458.87	-65.34	-3.74	11.96	65.45	Begin 12.27° Tangent		
7674.79	12.27	183.28	7526.21	-1383.30	-79.17	253.60	1385.57	Begin 2.00°/100' Drop		
8488.35	0.00	0.00	8137.08	-1448.65	-82.91	265.58	1451.02	Begin Vertical Hold		
9395.31	90.70	269.03	8910.00	-1458.49	-662.75	842.00	2030.94	KOP Begin 10.00°/100' Build		
21620.40	90.70	269.03	8759.00	-1669.41	-13085.13	13191.19	14455.12	Begin 90.70° Lateral		
								PBHL		

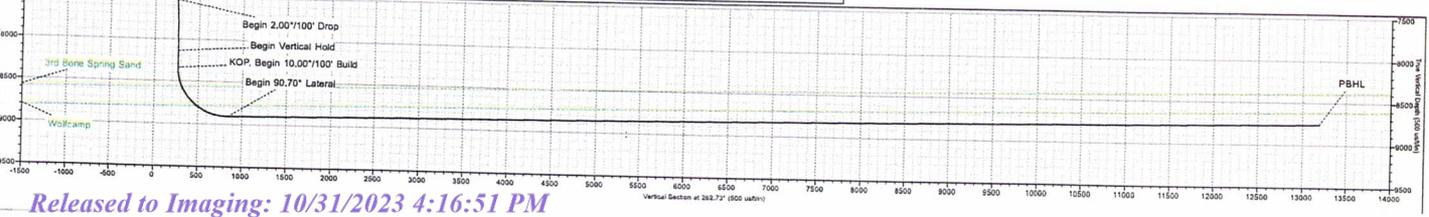
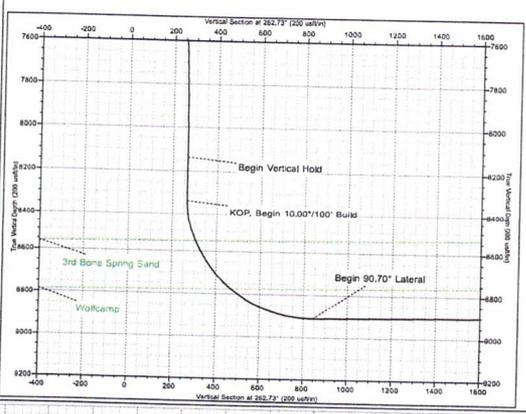
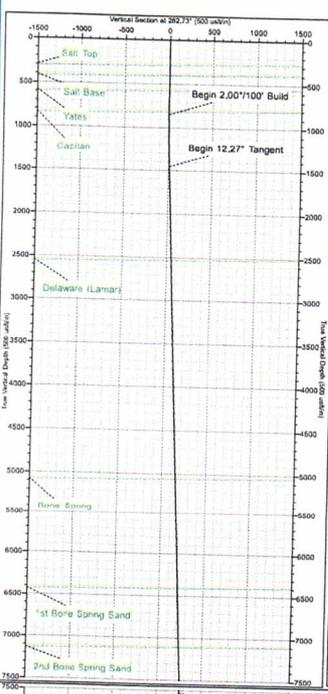
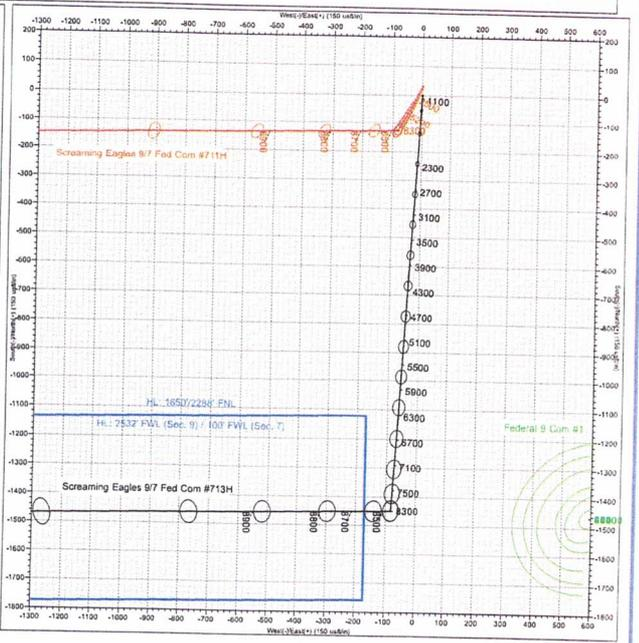
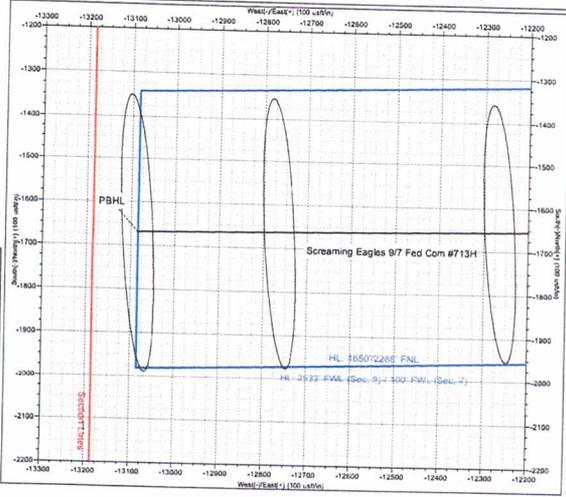
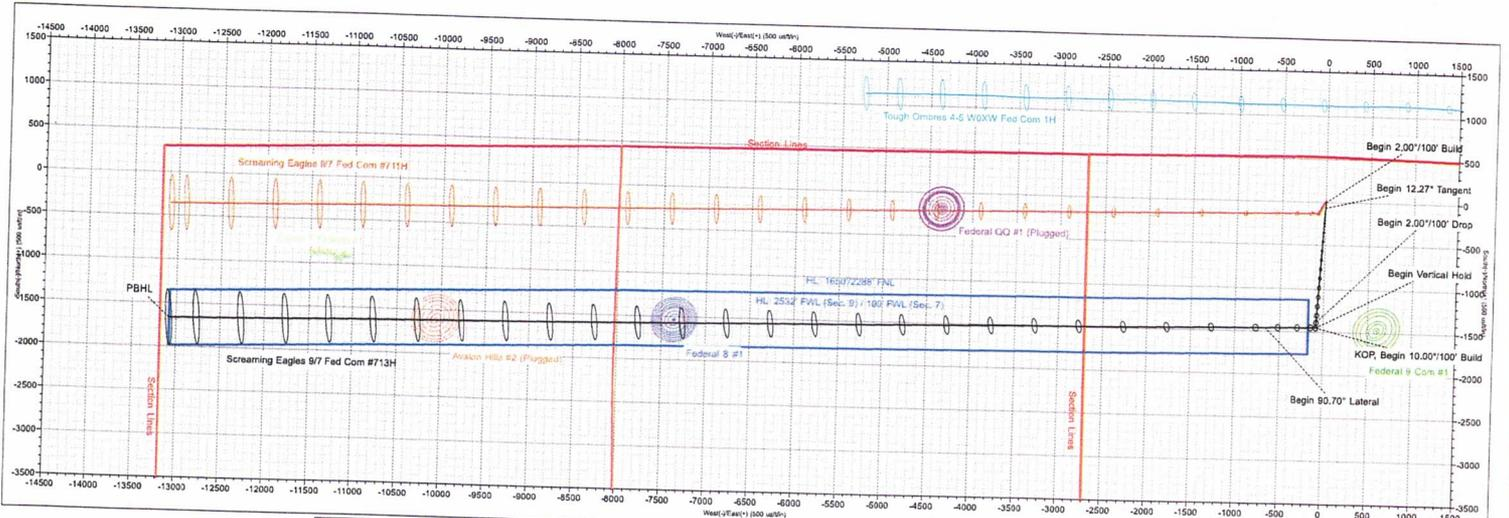
Azimuths to Grid North
 True North: -0.07°
 Magnetic North: 6.50°

Magnetic Field
 Strength: 47346.5nT
 Dip Angle: 58.88°
 Date: 10/28/2023
 Model: IGRF2020

US State Plane 1983
 New Mexico Eastern Zone

Created By: JAB
 Date: 9/18, October 03 2023
 Plan: Design #1

Grid North is 0.07° East of True North (Grid Convergence)
 To convert a Magnetic Direction to a Grid Direction, Add 6.50°
 To convert a Magnetic Direction to a True Direction, Add 6.58° East



STATE OF NEW MEXICO
ENERGY, MINERALS AND NATURAL RESOURCES DEPARTMENT
OIL CONSERVATION DIVISION

APPLICATIONS OF MEWBOURNE OIL COMPANY
TO AMEND ORDER FOR COMPULSORY POOLING,
EDDY COUNTY, NEW MEXICO.

Case No. 23889 & 23890

SELF-AFFIRMED STATEMENT OF NOTICE

COUNTY OF SANTA FE)
) ss.
STATE OF NEW MEXICO)

James Bruce deposes and states:

1. I am over the age of 18, and have personal knowledge of the matters stated herein.
2. I am an attorney for Mewbourne Oil Company.
3. Mewbourne Oil Company has conducted a good faith, diligent effort to find the names and correct addresses of the interest owners entitled to receive notice of the applications filed herein.
4. Notice of the applications was provided to the interest owners, at their last known addresses, by certified mail. Copies of the notice letter and certified return receipts are attached hereto as Exhibit 4-A.
5. Applicant has complied with the notice provisions of Division Rules.

I understand that this Self-Affirmed Statement will be used as written testimony in this case. I affirm that my testimony in paragraphs 1 through 5 above is true and correct and is made under penalty of perjury under the laws of the State of New Mexico. My testimony is made as of the date handwritten next to my signature below.

Date: 10/31/23



James Bruce

EXHIBIT 4

JAMES BRUCE
ATTORNEY AT LAW

POST OFFICE BOX 1056
SANTA FE, NEW MEXICO 87504

369 MONTEZUMA, NO. 213
SANTA FE, NEW MEXICO 87501

(505) 982-2043 (Phone)
(505) 660-6612 (Cell)
(505) 982-2151 (Fax)

jamesbruc@aol.com

October 12, 2023

CERTIFIED MAIL - RETURN RECEIPT REQUESTED

EXHIBIT

A.A

To: Persons on Exhibit A

Ladies and gentlemen:

Enclosed are copies of two applications for compulsory pooling, filed with the New Mexico Oil Conservation Division by Mewbourne Oil Company, as follows:

Case No. 23889: Mewbourne Oil Company seeks an order pooling all uncommitted mineral interest owners in the Wolfcamp formation underlying a horizontal spacing unit comprised of the N/2NW/4 of Section 9, the N/2N/2 of Section 8, and the N/2N/2 of Section 7, Township 21 South, Range 27 East, N.M.P.M., Eddy County, New Mexico. The unit will be dedicated to the Screaming Eagles 9/7 Fed. Com. Well No. 711H, with a first take point in the NE/4NW/4 of Section 9 and a last take point in the NW/4NW/4 of Section 7.

Case No. 23890: Mewbourne Oil Company seeks an order pooling all uncommitted mineral interest owners in the Wolfcamp formation underlying a horizontal spacing unit comprised of the S/2NW/4 of Section 9, the S/2N/2 of Section 8, and the S/2N/2 of Section 7, Township 21 South, Range 27 East, N.M.P.M., Eddy County, New Mexico. The unit will be dedicated to the Screaming Eagles 9/7 Fed. Com. Well No. 713H, with a first take point in the SE/4NW/4 of Section 9 and a last take point in the SW/4NW/4 of Section 7.

These matters are scheduled for hearing at 8:15 a.m. on Thursday, November 2, 2023. During the current circumstances, state buildings are closed to the public and the hearing will be conducted remotely. To view the hearing docket and to determine how to participate in an electronic hearing, go to <https://www.emnrd.nm.gov/ocd/hearing-info/>, or contact Marlene Salvidrez at Marlene.Salvidrez@emnrd.nm.gov. You are not required to attend this hearing, but as an owner of an interest who may be affected by the applications, you may appear and present testimony. Failure to appear at that time and become a party of record will preclude you from contesting these matters at a later date. A party appearing in a Division case is required by Division Rules to file a Pre-Hearing Statement no later than five business days before the hearing date. This

statement may be filed online with the Division at ocd.hearings@emnrd.nm.gov, and should include: The name of the party and his or her attorney; a concise statement of the case; the name(s) of the witness(es) the party will call to testify at the hearing; the approximate time the party will need to present his or her case; and identification of any procedural matters that need to be resolved prior to the hearing. The Pre-Hearing Statement must also be provided to the undersigned.

Very truly yours,


James Bruce

Attorney for Mewbourne Oil Company

EXHIBIT A

Magnum Hunter Production, Inc.
600 N Marienfeld St # 600
Midland, TX 79701
Attn: Tristan Walker

Viking Oil & Gas Exploration Company
PO Box 1267
Minneapolis, MN 55440

Viking Oil & Gas Exploration Company
10000 Highway 55
Minneapolis, MN 55441

TR Oil Corporation
c/o Next Millennium Property Co.
7500 E Arapahoe Rd, Ste. 333
Centennial, CO 80112-6114
Attn: Tom Roberts

Mary Linda McCall
c/o Kindra A. Johnson
900 West Avenue
Austin, TX 78701

JOMJR, Ltd.
c/o Patrick S. Duffy, P.C.
600 N. Marienfeld Street, Suite 310
Midland, TX 79701-3351

SENDER: COMPLETE THIS SECTION

- Complete items 1, 2, and 3.
- Print your name and address on the reverse so that we can return the card to you.
- Attach this card to the back of the mailpiece, or on the front if space permits.

1. Article Addressed to:

Mary Linda McCall
c/o Kandra A. Johnson
900 West Avenue
Austin, TX 78701



9590 9402 7635 2122 6739 61

2. Article Addressed to: 7020 0090 0000 0863 3190

TR OIL CORPORATION RESTRICTED DELIVERY (over \$500)

PS Form 3811, July 2020 PSN 7530-02-000-9053

Domestic Return Receipt

M S Eagle

U.S. Postal Service
CERTIFIED MAIL® RECEIPT
Domestic Mail Only

For delivery information, visit our website at www.usps.com®

OFFICIAL USE

Certified Mail Fee

Extra Services & Fees (check box, add fee as appropriate)

Return Receipt (hardcopy) \$

Return Receipt (electronic) \$

Certified Mail Restricted Delivery \$

Adult Signature Required \$

Adult Signature Restricted Delivery \$

Postage

Total Postage and Fees

Sent To
Mary Linda McCall
c/o Kandra A. Johnson
900 West Avenue
Austin, TX 78701

City, State, ZIP+4®

PS Form 3809, April 2015 PSN 7530-02-000-9047

See Reverse for Instructions

COMPLETE THIS SECTION ON DELIVERY

- A. Signature Agent Addressee
- B. Received by (Printed Name) A. M. Brown C. Date of Delivery 10/19/27
- D. Is delivery address different from item 1? Yes No
If YES, enter delivery address below:

3. Service Type
- Priority Mail Express®
- Registered Mail™
- Adult Signature Restricted Delivery
- Certified Mail®
- Collect on Delivery
- Signature Confirmation™
- Signature Confirmation Restricted Delivery

TR OIL CORPORATION RESTRICTED DELIVERY (over \$500)

PS Form 3811, July 2020 PSN 7530-02-000-9053

Domestic Return Receipt

M S Eagle

SENDER: COMPLETE THIS SECTION

- Complete items 1, 2, and 3.
- Print your name and address on the reverse so that we can return the card to you.
- Attach this card to the back of the mailpiece, or on the front if space permits.

1. Article Addressed to:

TR OIL CORPORATION
c/o Next Millennium Property Co.
7500 E Arapahoe Rd, Ste. 333
Centennial, CO 80112-6114



9590 9402 7635 2122 6739 78

2. Article Addressed to: 7020 0090 0000 0863 3206

TR OIL CORPORATION RESTRICTED DELIVERY (over \$500)

PS Form 3811, July 2020 PSN 7530-02-000-9053

Domestic Return Receipt

M S Eagle

U.S. Postal Service
CERTIFIED MAIL® RECEIPT
Domestic Mail Only

For delivery information, visit our website at www.usps.com®

OFFICIAL USE

Certified Mail Fee

Extra Services & Fees (check box, add fee as appropriate)

Return Receipt (hardcopy) \$

Return Receipt (electronic) \$

Certified Mail Restricted Delivery \$

Adult Signature Required \$

Adult Signature Restricted Delivery \$

Postage

Total Postage and Fees

Sent To
TR OIL CORPORATION
c/o Next Millennium Property Co.
7500 E Arapahoe Rd, Ste. 333
Centennial, CO 80112-6114

City, State, ZIP+4®

PS Form 3809, April 2015 PSN 7530-02-000-9047

See Reverse for Instructions

COMPLETE THIS SECTION ON DELIVERY

- A. Signature Agent Addressee
- B. Received by (Printed Name) _____ C. Date of Delivery _____
- D. Is delivery address different from item 1? Yes No
If YES, enter delivery address below:

3. Service Type
- Priority Mail Express®
- Registered Mail™
- Adult Signature Restricted Delivery
- Certified Mail®
- Collect on Delivery
- Signature Confirmation™
- Signature Confirmation Restricted Delivery

TR OIL CORPORATION RESTRICTED DELIVERY (over \$500)

PS Form 3811, July 2020 PSN 7530-02-000-9053

Domestic Return Receipt

M S Eagle

COMPLETE THIS SECTION ON DELIVERY

A. Signature Agent
 Addressee
 B. Received by (Printed Name) C. Date of Delivery
 Alyssa Anguiano
 D. Is delivery address different from item 1? Yes
 If YES, enter delivery address below: No

SENDER: COMPLETE THIS SECTION

- Complete items 1, 2, and 3.
- Print your name and address on the reverse so that we can return the card to you.
- Attach this card to the back of the mailpiece, or on the front if space permits.

1. Article Addressed to:

Magnum Hunter Production, Inc.
 600 N Mainfield St # 600
 Midland, TX 79701



9590 9402 7635 2122 6739 54

2. Article Number (Transfer from previous mail piece)
 7020 0090 0000 0863 3237 (over \$500)

PS Form 3811, July 2020 PSN 7530-02-000-9053

PH S Eagle Domestic Return Receipt

3. Service Type
- Adult Signature
 - Adult Signature Restricted Delivery
 - Certified Mail®
 - Certified Mail Restricted Delivery
 - Collect on Delivery
 - Restricted Delivery
 - Priority Mail Express®
 - Registered Mail™
 - Registered Mail Restricted Delivery
 - Signature Confirmation™
 - Signature Confirmation Restricted Delivery

U.S. Postal Service™
CERTIFIED MAIL® RECEIPT
 Domestic Mail Only

For delivery information, visit our website at www.usps.com®.

OFFICIAL USE

Certified Mail Fee \$ _____

Extra Services & Fees (check box, add fee as appropriate)

- Return Receipt (hardcopy) \$ _____
- Return Receipt (electronic) \$ _____
- Certified Mail Restricted Delivery \$ _____
- Adult Signature Required \$ _____
- Adult Signature Restricted Delivery \$ _____

Postage \$ _____

Total Postage and Fees \$ _____

Sent To _____

Street and Apt. No., d _____

City, State, Zip+4® _____

Posimark Here

Magnum Hunter Production, Inc.
 600 N Mainfield St # 600
 Midland, TX 79701

PS Form 3800, April 2015 PSN 7530-02-000-9047 See Reverse for Instructions

7020 0090 0000 0863 3237

7020 0090 0000 0863 3220

U.S. Postal Service™
CERTIFIED MAIL® RECEIPT
Handwritten: 10/31/2023
 Domestic Mail Only

For delivery information, visit our website at www.usps.com®.

OFFICIAL USE

Certified Mail Fee \$	Postmark Here
Extra Services & Fees (check box, add fee as appropriate)	
<input type="checkbox"/> Return Receipt (hardcopy) \$	
<input type="checkbox"/> Return Receipt (electronic) \$	
<input type="checkbox"/> Certified Mail Restricted Delivery \$	
<input type="checkbox"/> Adult Signature Required \$	
<input type="checkbox"/> Adult Signature Restricted Delivery \$	
Postage \$	
Total Postage and Fees \$	
Sent To Viking Oil & Gas Exploration Company	
PO Box 1267	
Street and Apt. No., or PO Minneapolis, MN 55440	
City, State, ZIP+4®	

PS Form 3800, April 2015 PSN 7530-02-000-9047 See Reverse for Instructions.

7020 0090 0000 0600 0202

U.S. Postal Service™
CERTIFIED MAIL® RECEIPT
Domestic Mail Only

safe

For delivery information, visit our website at www.usps.com®.

OFFICIAL USE

Certified Mail Fee \$ _____

Extra Services & Fees (check box, add fee as appropriate)

Return Receipt (hardcopy) \$ _____

Return Receipt (electronic) \$ _____

Certified Mail Restricted Delivery \$ _____

Adult Signature Required \$ _____

Adult Signature Restricted Delivery \$ _____

Postage \$ _____

Total Postage and Fees \$ _____

Postmark Here

Sent To JOMJR, Ltd.

c/o Patrick S. Duffy, P.C.

600 N. Marientfield Street, Suite 310

Street and Apt. No., or Midland, TX 79701-3351

City, State, ZIP+4® _____

PS Form 3800, April 2015 PSN 7530-02-000-9047 See Reverse for Instructions

PLACE STICKER AT TOP OF ENVELOPE TO THE RIGHT OF THE RETURN ADDRESS, FOLD AT DOTTED LINE

CERTIFIED MAIL®



7020 0090 0000 0863 3183

James Bruce
P.O. Box 1056
Santa Fe, New Mexico 87504

JOMJR, Ltd.
c/o Patrick S. Duffy, P.C.
~~600 N. Marientfield Street, Suite 310~~
Midland, TX ~~79701-3351~~

UTF

87504>1056



James Bruce
P.O. Box 1056
Santa Fe, New Mexico 87504

PLACE STICKER AT TOP OF ENVELOPE TO THE RIGHT
OF THE RETURN ADDRESS, FOLD AT DOTTED LINE
CERTIFIED MAIL®



7020 0090 0000 0863 3213

S90748.180
\$6.77
US POSTAGE
FIRST-CLASS
062513292282
87504 1
000138296

U.S. Postal Service™
CERTIFIED MAIL® RECEIPT
Domestic Mail Only

For delivery information, visit our website at www.usps.com®

OFFICIAL USE

Certified Mail Fee \$
Extra Services & Fees (check box, add fee as appropriate)
 Return Receipt (hardcopy) \$
 Return Receipt (electronic) \$
 Certified Mail Restricted Delivery \$
 Adult Signature Required \$
 Adult Signature Restricted Delivery \$
Postage \$

Postmark
Here

Total Postage and Fees \$

Sent To _____
Viking Oil & Gas Exploration Company
10000 Highway 55
Street and Apt. No., or PO Box Minneapolis, MN 55441
City, State, ZIP+4®

PS Form 3800, April 2015 PSN 7530-02-000-9047 See Reverse for Instructions

7020 0090 0000 0863 3213

Viking Oil & Gas Exploration Company
10000 Highway 55
Minneapolis, MN 55441



CASE NOS. 23889 & 23890

STATUS OF CERTIFIED NOTICE

<u>INTEREST OWNER</u>	<u>MAILING DATE</u>	<u>RECEIPT DATE</u>	<u>CARD RETURNED</u>
Magnum Hunter Production Inc.	10/12/23	Unknown	Yes
Viking Oil & Gas Exploration Company	10/12/23	Returned Undelivered	No
TR Oil Corporation	10/12/23	Unknown	Yes
Mary Linda McCall	10/12/23	10/19/23	Yes
JOMJR, Ltd.	10/12/23	Returned Undelivered	No

EXHIBIT 5

Carlsbad Current Argus.

PART OF THE USA TODAY NETWORK

Affidavit of Publication

Ad # 0005845964


This is not an invoice

JAMES BRUCE ATTORNEY AT LAW
POBOX 1056

SANTA FE, NM 87504

I, a legal clerk of the **Carlsbad Current Argus**, a newspaper published daily at the City of Carlsbad, in said county of Eddy, state of New Mexico and of general paid circulation in said county; that the same is a duly qualified newspaper under the laws of the State wherein legal notices and advertisements may be published; that the printed notice attached hereto was published in the regular and entire edition of said newspaper and not in supplement thereof in editions dated as follows:

10/18/2023



Legal Clerk

Subscribed and sworn before me this October 18, 2023:



State of WI, County of Brown
NOTARY PUBLIC

1-2-25

My commission expires

KATHLEEN ALLEN
Notary Public
State of Wisconsin

EXHIBIT 6

Ad # 0005845964
PO #:
of Affidavits 1

This is not an invoice

NOTICE

To: Magnum Hunter Production, Inc., Viking Oil & Gas Exploration Company, TR Oil Corporation (c/o Next Millennium Property Co.), Mary Linda McCall (c/o Kindra A. Johnson), and JOMJR, Ltd., or your heirs, devisees, successors, or assigns: Mewbourne Oil Company ("Mewbourne") has filed two applications with the New Mexico Oil Conservation Division requesting the following:

Case No. 23889: Mewbourne seeks an order pooling all uncommitted mineral interest owners in the Wolfcamp formation underlying a horizontal spacing unit comprised of the N/2NW/4 of Section 9, the N/2N/2 of Section 8, and the N/2N/2 of Section 7, Township 21 South, Range 27 East, N.M.P.M., Eddy County, New Mexico. The unit will be dedicated to the Screaming Eagles 9/7 Fed. Com. Well No. 711H, with a first take point in the NE/4NW/4 of Section 9 and a last take point in the NW/4NW/4 of Section 7; and

Case No. 23890: Mewbourne seeks an order pooling all uncommitted mineral interest owners in the Wolfcamp formation underlying a horizontal spacing unit comprised of the S/2NW/4 of Section 9, the S/2N/2 of Section 8, and the S/2N/2 of Section 7, Township 21 South, Range 27 East, N.M.P.M., Eddy County, New Mexico. The unit will be dedicated to the Screaming Eagles 9/7 Fed. Com. Well No. 713H, with a first take point in the SE/4NW/4 of Section 9 and a last take point in the SW/4NW/4 of Section 7.

Also to be considered will be the cost of drilling, completing, equipping, and testing the wells and the allocation of the cost thereof, as well as actual operating costs and charges for supervision, designation of applicant as operator of the wells, and a 200% charge for the risk involved in drilling, completing, equipping, and testing the wells. The matters are scheduled for hearing at 8:15 a.m. on Thursday, November 2, 2023. During the current circumstances, state buildings are closed to the public and the hearing will be conducted remotely. To view the hearing docket and to determine how to participate in an electronic hearing, go to <https://www.emnrd.nm.gov/ocd/hearing-info/>, or contact Marlene Salvidrez at Marlene.Salvidrez@emnrd.nm.gov. You are not required to attend this hearing, but as an owner of an interest who may be affected by the applications, you may appear and present testimony. Failure to appear at that time and become a party of re-

cord will preclude you from contesting these matters at a later date. A party appearing in a Division case is required by Division Rules to file a Pre-Hearing Statement no later than five business days before the hearing date. This statement may be filed online with the Division at ocd.hearings@emnrd.nm.gov, and should include: The name of the party and his or her attorney; a concise statement of the case; the name(s) of the witness(es) the party will call to testify at the hearing; the approximate time the party will need to present his or her case; and identification of any procedural matters that need to be resolved prior to the hearing. The attorney for applicant is James Bruce, P.O. Box 1056, Santa Fe, New Mexico 87504, (505) 982-2043, jamesbruc@aol.com. The units are located approximately 6 miles north-northeast of Carlsbad, New Mexico. #0005845964, Current Argus, October 18, 2023

BEFORE THE NEW MEXICO OIL CONSERVATION DIVISION

**APPLICATION OF MEWBOURNE OIL COMPANY
FOR COMPULSORY POOLING, EDDY COUNTY,
NEW MEXICO.**

Case No. 23890

APPLICATION

Mewbourne Oil Company applies for an order pooling all uncommitted mineral interest owners in the Wolfcamp formation underlying a horizontal spacing unit comprised of the S/2NW/4 of Section 9, the S/2N/2 of Section 8, and the S/2N/2 of Section 7, Township 21 South, Range 27 East, N.M.P.M., Eddy County, New Mexico, and in support thereof, states:

1. Applicant is an interest owner in the S/2NW/4 of Section 9, the S/2N/2 of Section 8, and the S/2N/2 of Section 7 (containing 400 acres), and has the right to drill a well thereon.
2. Applicant proposes to drill the Screaming Eagles 9/7 Fed. Com. Well No. 713H, with a first take point in the SE/4NW/4 of Section 9 and a last take point in the SW/4NW/4 of Section 7, to a depth sufficient to test the Wolfcamp formation. The S/2NW/4 of Section 9, the S/2N/2 of Section 8, and the S/2N/2 of Section 7 will be dedicated to the well.
3. Applicant has in good faith sought to obtain the voluntary joinder of all other mineral interest owners in the S/2NW/4 of Section 9, the S/2N/2 of Section 8, and the S/2N/2 of Section 7 for the purposes set forth herein.
4. Although applicant attempted to obtain voluntary agreements from all mineral interest owners to participate in the drilling of the well or to otherwise commit their interests to the well, certain interest owners have failed or refused to join in dedicating their interests. Therefore, applicant seeks an order pooling all uncommitted mineral interest owners in the

EXHIBIT 7


Wolfcamp formation underlying the S/2NW/4 of Section 9, the S/2N/2 of Section 8, and the S/2N/2 of Section 7, pursuant to NMSA 1978 §70-2-17.

5. The pooling of all uncommitted mineral interest owners in the Wolfcamp formation underlying the S/2NW/4 of Section 9, the S/2N/2 of Section 8, and the S/2N/2 of Section 7 will prevent the drilling of unnecessary wells, prevent waste, and protect correlative rights.

WHEREFORE, applicant requests that, after notice and hearing, the Division enter its order:

- A. Pooling all uncommitted mineral interest owners in the Wolfcamp formation (Alacran Hills; Upper Wolfcamp Pool/Pool Code 98314) underlying the S/2NW/4 of Section 9, the S/2N/2 of Section 8, and the S/2N/2 of Section 7;
- B. Designating applicant as operator of the well;
- C. Considering the cost of drilling, completing, testing, and equipping the well, and allocating the cost among the well's working interest owners;
- D. Approving actual operating charges and costs charged for supervision, together with a provision adjusting the rates pursuant to the COPAS accounting procedure; and
- E. Setting a 200% charge for the risk involved in drilling, completing, testing, and equipping the well in the event a working interest owner elects not to participate in the well.

Respectfully submitted,


James Bruce
Post Office Box 1056
Santa Fe, New Mexico 87504
(505) 982-2043

Attorney for Mewbourne Oil Company

Application of Mewbourne Oil Company for compulsory pooling, Eddy County, New Mexico.

Mewbourne Oil Company seeks an order pooling all uncommitted mineral interest owners in the Wolfcamp formation underlying a horizontal spacing unit comprised of the S/2NW/4 of Section 9, the S/2N/2 of Section 8, and the S/2N/2 of Section 7, Township 21 South, Range 27 East, N.M.P.M., Eddy County, New Mexico. The unit will be dedicated to the Screaming Eagles 9/7 Fed. Com. Well No. 713H, with a first take point in the SE/4NW/4 of Section 9 and a last take point in the SW/4NW/4 of Section 7. Also to be considered will be the cost of drilling, completing, testing, and equipping the well and the allocation of the cost thereof, as well as actual operating costs and charges for supervision, designation of applicant as operator of the well, and a 200% charge for the risk involved in drilling, completing, testing, and equipping the well. The unit is located approximately 6 miles north-northeast of Carlsbad, New Mexico.