# FRANKLIN MOUNTAIN ENERGY 3, LLC SAT/CROSS PAD 1 SECTION 36, T18S, R34E, N.M.P.M. LEA COUNTY, NEW MEXICO

DATE:	DESCRIPTION:
10/30/2023	SATELLITE WELLS C-102's ONLY



District I 1625 N. French Dr., Hobbs, NM 88240 Phone: (575) 393-6161 Fax: (575) 393-0720 District II 811 S. First St., Artesia, NM 88210 Phone: (575) 748-1283 Fax: (575) 748-9720

Phone: (575) 748-1283 Fax: (575) 748-9720 <u>District III</u> 1000 Rio Brazos Road, Aztec, NM 87410 Phone: (505) 334-6178 Fax: (505) 334-6170

District IV 1220 S. St. Francis Dr., Santa Fe, NM 87505 Phone: (505) 476-3460 Fax: (505) 476-3462 State of New Mexico
Energy, Minerals & Natural Resources Department
OIL CONSERVATION DIVISION
1220 South St. Francis Dr.
Santa Fe, NM 87505

Form C-102 Revised August 1, 2011 Submit one copy to appropriate District Office

☐ AMENDED REPORT

## WELL LOCATION AND ACREAGE DEDICATION PLAT


	<sup>1</sup> API Number	<sup>2</sup> Pool Code	<sup>3</sup> Pool Name				
4 Proper	rty Code		operty Name ITE STATE COM	<sup>6</sup> Well Number 301H			
•	RID No. 1595		perator Name JNTAIN ENERGY 3, LLC	<sup>9</sup> Elevation 3970.5			

#### <sup>10</sup> Surface Location

ſ	UL or lot no. E	Section 36	Township 18S	Range 34E	Lot Idn	Feet from the 1450	North/South line NORTH	Feet from the 305	East/West line WEST	County LEA
L	-					2.00				22.1

#### "Bottom Hole Location If Different From Surface

١	UL or lot no. D	Section 24	n	Township 18S	Range 34E	Lot Idn	F	eet from the 130	North/South line NORTH	Feet from the 360	East/West line WEST	County LEA
	12 Dedicated Acro	es	<sup>13</sup> Jo	int or Infill	14 Conso	lidation Code		15 Order No.				



District I 1625 N. French Dr., Hobbs, NM 88240 Phone: (575) 393-6161 Fax: (575) 393-0720 District II

Phone: (575) 748-1283 Fax: (575) 748-9720 District III 1000 Rio Brazos Road, Aztec, NM 87410 Phone: (505) 334-6178 Fax: (505) 334-6170

District IV 1220 S. St. Francis Dr., Santa Fe, NM 87505 Phone: (505) 476-3460 Fax: (505) 476-3462 State of New Mexico
Energy, Minerals & Natural Resources Department
OIL CONSERVATION DIVISION
1220 South St. Francis Dr.
Santa Fe, NM 87505

Form C-102 Revised August 1, 2011 Submit one copy to appropriate District Office

AMENDED REPORT

## WELL LOCATION AND ACREAGE DEDICATION PLAT


_			WEED BOOKING THE	B TIGHTEL BEBIGITION TELL	
ſ	<sup>1</sup> API Number	•	<sup>2</sup> Pool Code	<sup>3</sup> Pool Name	
Ì	<sup>4</sup> Property Code			operty Name ITE STATE COM	<sup>6</sup> Well Number 501H
ſ	<sup>7</sup> OGRID No. 331595			perator Name JNTAIN ENERGY 3, LLC	<sup>9</sup> Elevation 3970.3'

#### <sup>10</sup> Surface Location

UL or lot no.	Section	Township	Range	Lot Idn	Feet from the	North/South line	Feet from the	East/West line	County
Е	36	18S	34E		1450	NORTH	395	WEST	LEA

#### "Bottom Hole Location If Different From Surface

UL or lot no. D	Section 24	n	Township 18S	Range 34E	Lot Idn	F	eet from the 130	North/South line NORTH	Feet from the 1000	East/West line WEST	County LEA
12 Dedicated Acre 360	es	<sup>13</sup> Jo	int or Infill	14 Conso	lidation Code		15 Order No.				



<u>District I</u> 1625 N. French Dr., Hobbs, NM 88240 Phone: (575) 393-6161 Fax: (575) 393-0720

District II 811 S. First St., Artesia, NM 88210 Phone: (575) 748-1283 Fax: (575) 748-9720 District III 1000 Rio Brazos Road, Aztec, NM 87410 Phone: (505) 334-6178 Fax: (505) 334-6170

District IV 1220 S. St. Francis Dr., Santa Fe, NM 87505 Phone: (505) 476-3460 Fax: (505) 476-3462

State of New Mexico Energy, Minerals & Natural Resources Department OIL CONSERVATION DIVISION 1220 South St. Francis Dr. Santa Fe, NM 87505

Form C-102 Revised August 1, 2011 Submit one copy to appropriate District Office

AMENDED REPORT

#### WELL LOCATION AND ACREAGE DEDICATION PLAT


<sup>1</sup> API Numb	er	<sup>2</sup> Pool Code	<sup>3</sup> Pool Name				
<sup>4</sup> Property Code			operty Name ITE STATE COM	<sup>6</sup> Well Number 601H			
<sup>7</sup> OGRID No. 331595			perator Name JNTAIN ENERGY 3, LLC	<sup>9</sup> Elevation 3970.4			

#### <sup>10</sup> Surface Location

UL or lot no.	Section	Township	Range	Lot Idn	Feet from the	North/South line	Feet from the	East/West line	County
Е	36	18S	34E		1450	NORTH	335	WEST	LEA

#### "Bottom Hole Location If Different From Surface

١	UL or lot no. D	Section 24	n	Township 18S	Range 34E	Lot Idn	F	eet from the 130	North/South line NORTH	Feet from the 360	East/West line WEST	County LEA
	12 Dedicated Acro	es	<sup>13</sup> Jo	int or Infill	14 Conso	lidation Code		15 Order No.				



Released to Imaging: 11/1/2023 8:01:22 AM

<u>District I</u>
1625 N. French Dr., Hobbs, NM 88240
Phone: (575) 393-6161 Fax: (575) 393-0720
<u>District II</u>

Phone: (575) 748-1283 Fax: (575) 748-9720 District III 1000 Rio Brazos Road, Aztec, NM 87410 Phone: (505) 334-6178 Fax: (505) 334-6170

District IV 1220 S. St. Francis Dr., Santa Fe, NM 87505 Phone: (505) 476-3460 Fax: (505) 476-3462 State of New Mexico
Energy, Minerals & Natural Resources Department
OIL CONSERVATION DIVISION
1220 South St. Francis Dr.
Santa Fe, NM 87505

Form C-102 Revised August 1, 2011 Submit one copy to appropriate District Office

☐ AMENDED REPORT

### WELL LOCATION AND ACREAGE DEDICATION PLAT


<sup>1</sup> API Numbe	r	<sup>2</sup> Pool Code	<sup>3</sup> Pool Name	
<sup>4</sup> Property Code			operty Name ITE STATE COM	<sup>6</sup> Well Number 701H
<sup>7</sup> OGRID No. 331595			perator Name JNTAIN ENERGY 3, LLC	<sup>9</sup> Elevation 3970.2'

#### <sup>10</sup> Surface Location

UL or lot no.	Section	Township	Range	Lot Idn	Feet from the	North/South line	Feet from the	East/West line	County
Е	36	18S	34Ē		1450	NORTH	425	WEST	LEA

#### "Bottom Hole Location If Different From Surface

UL or lot no. D	Secti 24	ion 4	Township 18S	Range 34E	Lot Idn	F	eet from the 130	North/South line NORTH	Feet from the 1000	East/West line WEST	County LEA	
12 Dedicated Acres 360		13 Jo	oint or Infill	14 Conso	olidation Code		15 Order No.					1



Released to Imaging: 11/1/2023 8:01:22 AM

District I 1625 N. French Dr., Hobbs, NM 88240 Phone: (575) 393-6161 Fax: (575) 393-0720 District II 811 S. First St., Artesia, NM 88210 Phone: (575) 748-1283 Fax: (575) 748-9720

Phone: (575) 748-1283 Fax: (575) 748-9720 <u>District III</u> 1000 Rio Brazos Road, Aztec, NM 87410 Phone: (505) 334-6178 Fax: (505) 334-6170

District IV 1220 S. St. Francis Dr., Santa Fe, NM 87505 Phone: (505) 476-3460 Fax: (505) 476-3462 State of New Mexico
Energy, Minerals & Natural Resources Department
OIL CONSERVATION DIVISION
1220 South St. Francis Dr.
Santa Fe, NM 87505

Form C-102 Revised August 1, 2011 Submit one copy to appropriate District Office

☐ AMENDED REPORT

#### WELL LOCATION AND ACREAGE DEDICATION PLAT

¹ API Numb	er	<sup>2</sup> Pool Code		
<sup>4</sup> Property Code		<sup>5</sup> Pr SATELL	<sup>6</sup> Well Number 801H	
<sup>7</sup> OGRID No. 331595			perator Name JNTAIN ENERGY 3, LLC	<sup>9</sup> Elevation 3970.4

#### <sup>10</sup> Surface Location

	UL or lot no.	Section	Township	Range	Lot Idn	Feet from the	North/South line	Feet from the	East/West line	County
	E	36	18S	34E		1450	NORTH	365	WEST	LEA
•										

#### "Bottom Hole Location If Different From Surface

١	UL or lot no. See		n	Township 18S	Range 34E	Lot Idn	F	eet from the 130	North/South line NORTH	Feet from the 360	East/West line WEST	County LEA
	12 Dedicated Acro	s <sup>13</sup> Join		int or Infill	14 Conso	lidation Code		15 Order No.				

