# BEFORE THE OIL CONSERVATION DIVISION EXAMINER HEARING JANUARY 4, 2024

# APPLICATION OF DEVON ENERGY PRODUCTION COMPANY, L.P., FOR COMPULSORY POOLING, EDDY COUNTY, NEW MEXICO

Case No. 24078:

Atlatl 11-10 Fed Com 621H Well Atlatl 11-10 Fed Com 622H Well

DEVON ENERGY PRODUCTION COMPANY, L.P.

#### TABLE OF CONTENTS

TAB 1 Reference for Case No. 24078

Application Case No. 24078: Atlatl 11-10 Fed Com 621H Well
Atlatl 11-10 Fed Com 622H Well

NMOCD Checklist Case No. 24078

TAB 2 Exhibit A: Self-Affirmed Statement of Jake Nourse, Landman

Exhibit A-1: C-102 Forms

Exhibit A-2: Ownership and Sectional Map Exhibit A-3: Well Proposal Letters and AFEs

Exhibit A-4: Chronology of Contact with Uncommitted Owners

TAB 3 Exhibit B: Self-Affirmed Statement of Joseph Dixon, Geologist

Exhibit B-1: Structure Map
Exhibit B-2: Gross Isochore
Exhibit B-3: Cross-Section
Exhibit B-4: Gun Barrel View

Exhibit B-5: Generalized Cross-Section

TAB 4 Exhibit C: Self-Affirmed Statement of Notice, Darin C. Savage

Exhibit C-1: Notice Letters Exhibit C-2: Mailing List

Exhibit C-3: Affidavit of Publication

# **TAB 1**

Reference for Case No. 24078 Application Case No. 24078:

NMOCD Checklist Case No. 24078

Atlatl 11-10 Fed Com 621H Well Atlatl 11-10 Fed Com 622H Well

# STATE OF NEW MEXICO ENERGY, MINERALS AND NATURAL RESOURCES DEPARTMENT OIL CONSERVATION DIVISION

APPLICATION OF DEVON ENERGY PRODUCTION COMPANY, L.P., FOR COMPULSORY POOLING, EDDY COUNTY, NEW MEXICO.

**Case No.** 24078

#### **APPLICATION**

Devon Energy Production Company, L.P., ("Devon"), OGRID No. 6137, through its undersigned attorneys, hereby files this Application with the Oil Conservation Division ("Division") pursuant to the provisions of NMSA 1978, Section 70-2-17, seeking an order pooling all uncommitted mineral interests in the Wolfcamp formation, designated as a gas pool, underlying a standard 640-acre, more or less, spacing and proration unit comprised of the N/2 of Sections 11 and 10, Township 22 South, Range 27 East, NMPM, Eddy County, New Mexico.

In support of its Application, Devon states the following:

- 1. Devon is a working interest owner in the proposed horizontal spacing unit ("HSU") and has a right to drill a well thereon.
- 2. Devon proposes and dedicates to the HSU the Atlatl 11-10 Fed Com 621H Well, and the Atlatl 11-10 Fed Com 622H Well, as the initial wells, to be drilled to a sufficient depth to test the Wolfcamp formation.
- 3. Devon proposes the **Atlatl 11-10 Fed Com 621H Well,** a gas well, to be horizontally drilled from a surface location in NE/4 NE/4 (Unit A) of Section 11, Township 22 South, Range 27 East to a bottom hole location in NW/4 NW/4 (Unit D) of Section 10, Township 22 South, Range 27 East.
- 4. Devon proposes **Atlatl 11-10 Fed Com 622H Well,** a gas well, to be horizontally drilled from a surface location in NE/4 NE/4 (Unit A) of Section 11, Township 22 South, Range

- 27 East to a bottom hole location in SW/4 NW/4 (Unit E) of Section 10, Township 22 South, Range 27 East.
- 5. The Atlatl 11-10 Fed Com 621H Well and Atlatl 11-10 Fed Com 622H Well are unorthodox in their locations, as their take points do not comply with setback requirements under special Division rules for the Purple Sage; Wolfcamp Pool, which are set out in Order No. R-14262. Thus, Devon will be applying to the Division for administrative approval of the nonstandard well locations.
- 6. A review of records shows certain overlapping units. First, Devon references Order No. R-8761 which pooled owners in all or part of the Wolfcamp underlying a spacing unit that covers the W/2 of Section 11, involving gas well Chase 11 Federal Com #001 (API No. 30-015-25998) and Communization Agreement ("CA") NMNM 82109 also covering the W/2 of Section 11 for said well. Secondly, there is CA NMNM 109712 which covers the E/2 of Section 10 involving COG Oil & Gas LP as operator that also may involve part of the Wolfcamp formation. Devon seeks approval for these overlapping units to the extent that they impact Devon's proposed unit herein.
- 7. Devon has sought in good faith, but has been unable to obtain, voluntary agreement from all interest owners to participate in the drilling of the wells or in the commitment of their interests to the wells for their development within the proposed HSU.
- 8. The pooling of all interests in the Wolfcamp formation within the proposed HSU will avoid the drilling of unnecessary wells, prevent waste, and protect correlative rights.
- 9. In order to provide for its just and fair share of the oil and gas underlying the subject lands, Devon requests that all uncommitted interests in this HSU be pooled and that Devon be designated the operator of the proposed horizontal wells and HSU.

WHEREFORE, Devon requests that this Application be set for hearing on January 4, 2024, before an Examiner of the Oil Conservation Division, and after notice and hearing as required by law, the Division enter an order:

- A. Pooling all uncommitted mineral interests in the Wolfcamp formation, designated as a gas pool, underlying a standard 640-acre, more or less, spacing and proration unit comprised of the N/2 of Sections 11 and 10, Township 22 South, Range 27 East, NMPM, Eddy County, New Mexico;
- B. Approving the Atlatl 11-10 Fed Com 621H Well and the Atlatl 11-10 Fed Com622H Well as the wells for the HSU.
- C. Designating Devon as operator of this HSU and the horizontal wells to be drilled thereon;
- D. Authorizing Devon to recover its costs of drilling, equipping, and completing the wells;
- E. Approving actual operating charges and costs of supervision, to the maximum extent allowable, while drilling and after completion, together with a provision adjusting the rates pursuant to the COPAS accounting procedures; and
- F. Setting a 200% charge for the risk assumed by Devon in drilling and completing the wells in the event a working interest owner elects not to participate in the wells.

Respectfully submitted,

ABADIE & SCHILL, PC

/s/ Darin C. Savage
Darin C. Savage

Andrew D. Schill William E. Zimsky 214 McKenzie Street Santa Fe, New Mexico 87501 Telephone: 970.385.4401 Facsimile: 970.385.4901 darin@abadieschill.com andrew@abadieschill.com bill@abadieschill.com

Attorneys for Devon Energy Production Company, L.P.

Application of Devon Energy Production Company, L.P., for Compulsory Pooling, Eddy County, New Mexico. Applicant in the above-styled cause seeks an order from the Division pooling all uncommitted mineral interests in the Wolfcamp formation, designated as a gas pool, underlying a standard 640-acre, more or less, spacing and proration unit comprised of the N/2 of Sections 11 and 10, Township 22 South, Range 27 East, NMPM, Eddy County, New Mexico. The proposed wells to be dedicated to the horizontal spacing unit are the Atlatl 11-10 Fed Com 621H Well a gas well, to be horizontally drilled from a surface location in NE/4 NE/4 (Unit A) of Section 11 to a bottom hole location in NW/4 NW/4 (Unit D) of Section 10; and the Atlatl 11-10 Fed Com 622H Well, a gas well, to be horizontally drilled from a surface location in NE/4 NE/4 (Unit A) of Section 11 to a bottom hole location in SW/4 NW/4 (Unit E) of Section 10. The 621H Well and 622H Well will be unorthodox in their locations since their take points do not comply with setback requirements under special Division rules for the Wolfcamp Pool, as described in Order No. R-14262; therefore, Devon will be applying for administrative approval of the nonstandard locations. Furthermore, Devon seeks approval for overlapping units in the E/2 of Section 10 and the W/2 of Section 11. Also to be considered will be approval for the cost of drilling and completing the wells and the allocation of the costs thereof; actual operating costs and charges for supervision; the designation of the Applicant as Operator of the wells and unit; and a 200% charge for the risk involved in drilling and completing the wells. The wells and lands are located approximately 2.5 miles East of Carlsbad, New Mexico.

# **COMPULSORY POOLING APPLICATION CHECKLIST**

# ALL INFORMATION IN THE APPLICATION MUST BE SUPPORTED BY SIGNED AFFIDAVITS

Case: 24078	APPLICANT'S RESPONSE
Date	January 4, 2024
Applicant	Devon Energy Production Company, L.P.
Designated Operator & OGRID (affiliation if applicable)	6137
Applicant's Counsel: Case Title:	Darin C. Savage, Abadie & Schill, P.C.  APPLICATION OF DEVON ENERGY PRODUCTION COMPANY, L.P., FOR COMPULSORY POOLING, EDDY COUNTY, NEW MEXICO
Entries of Appearance/Intervenors:	Magnum Hunter Production LLC; COG Operating, LLC/Concho Oil & Gas LLC
Well Family	Atlatl 11-10 Fed Com
Formation/Pool	
Formation Name(s) or Vertical Extent:	Wolfcamp formation
Primary Product (Oil or Gas):	Gas
Pooling this vertical extent:	Wolfcamp formation
Pool Name and Pool Code:	Purple Sage; Wolfcamp (Gas); Pool Code: 98220
Well Location Setback Rules:	Special rules for the Purple Sage; Wolfcamp Pool (Order No. R-14262)
Spacing Unit	
Type (Horizontal/Vertical)	Horizontal
Size (Acres)	640
Building Blocks:	160-acre
Orientation:	East to West
Description: TRS/County	N/2 of Sections 11 and 10, Township 22 South, Range 27 East, NMPM, Eddy County, New Mexico
Standard Horizontal Well Spacing Unit (Y/N), If No, describe and is approval of non-standard unit requested in this application?	Yes
Other Situations	
Depth Severance: Y/N. If yes, description	No
Proximity Tracts: If yes, description	No
Proximity Defining Well: if yes, description	No
Applicant's Ownership in Each Tract	See exhibit A-2
Well(s)	
Name & API (if assigned), surface and bottom hole location, footages, completion target, orientation, completion status (standard imagingstard 2024) 11:41:34 AM	Add wells as needed

RECEIVED BY OCD. 1/2/2024 S.21.37 FM	Fage II of I
List of Interest Owners (ie Exhibit A of JOA)	Exhibit A-2
Chronology of Contact with Non-Joined Working Interests	Exhibit A-4
Overhead Rates In Proposal Letter	Exhibit A-3
Cost Estimate to Drill and Complete	Exhibit A-3
Cost Estimate to Equip Well	Exhibit A-3
Cost Estimate for Production Facilities	Exhibit A-3
Geology	
Summary (including special considerations)	Exhibit B
Spacing Unit Schematic	Exhbits B-1, B-2
Gunbarrel/Lateral Trajectory Schematic	Exhibit B-4
Well Orientation (with rationale)	Exhibit B, B-1, B-2
Target Formation	Exhibit B-3, B-4
HSU Cross Section	Exhibits B-3, B-4, B-5
Depth Severance Discussion	N/A
Forms, Figures and Tables	
C-102	Exhibit A-1
Tracts	Exhibit A-2
Summary of Interests, Unit Recapitulation (Tracts)	Exhibit A-2
General Location Map (including basin)	Exhibit A-2
Well Bore Location Map	Exhibit A-1, B-1
Structure Contour Map - Subsea Depth	Exhbiit B-1
Cross Section Location Map (including wells)	Exhibit B-3, B-4
Cross Section (including Landing Zone)	Exhbits B-3, B-4, B-5
Additional Information	
Special Provisions/Stipulations	
CERTIFICATION: I hereby certify that the information pro	ovided in this checklist is complete and accurate.
Printed Name (Attorney or Party Representative):	Darin C. Savage
Signed Name (Attorney or Party Representative):	Darín C. Savage
Date:	1/2/24

# **TAB 2**

Exhibit A: Self-Affirmed Statement of Jake Nourse, Landman

Exhibit A-1: C-102 Forms

Exhibit A-2: Ownership and Sectional Map Exhibit A-3: Well Proposal Letters and AFEs

Exhibit A-4: Chronology of Contacts with Uncommitted Owners

# STATE OF NEW MEXICO DEPARTMENT OF ENERGY, MINERALS AND NATURAL RESOURCES OIL CONSERVATION DIVISION

APPLICATION OF DEVON ENERGY PRODUCTION COMPANY, L.P., FOR COMPULSORY POOLING, EDDY COUNTY, NEW MEXICO

Case No. 24078

## SELF-AFFIRMED STATEMENT OF JAKE NOURSE

- I, being duly sworn on oath, state the following:
- 1. I am over the age of eighteen years and have the capacity to execute this Statement, which is based on my personal knowledge.
- 2. I am employed as a Landman with Devon Energy Production Company, L.P. ("Devon"), and I am familiar with the subject application and the lands involved.
- 3. I graduated in 2018 from the University of Tulsa with a bachelor's degree in Energy Management and Finance. I have worked at Devon for approximately 3 years, and I have been working in New Mexico for 2 years. My credentials as a petroleum landman have been accepted by the New Mexico Oil Conservation Division ("Division") and made a matter of record.
- 4. This Statement is submitted in connection with the filing by Devon of the above-referenced spacing and compulsory pooling applications pursuant to 19.15.4.12.A(1).
- 5. Devon seeks an order pooling all uncommitted mineral interests in the Wolfcamp formation, designated as a gas pool, underlying a standard 640-acre, more or less, spacing and proration unit comprised of the N/2 of Sections 11 and 10, Township 22 South, Range 27 East, NMPM, Eddy County, New Mexico.



- 6. Under <u>Case No. 24078</u>, Devon seeks to dedicate to the HSU the **Atlatl 11-10 Fed Com 621H Well**, and the **Atlatl 11-10 Fed Com 622H Well**, as the initial wells, to be drilled to a sufficient depth to test the Wolfcamp formation, PURPLE SAGE; WOLFCAMP (GAS) Pool [Code 98220].
- 7. The **Atlatl 11-10 Fed Com 621H Well,** a gas well, to be horizontally drilled from a surface location in NE/4 NE/4 (Unit A) of Section 11, Township 22 South, Range 27 East to a bottom hole location in NW/4 NW/4 (Unit D) of Section 10, Township 22 South, Range 27 East; approximate landing TVD of 9,082', bottom hole TVD of 8,831'; approximate TMD of 18,631'; FTP in Section 11: 660' FNL, 100' FEL; LTP in Section 10: 660' FNL, 100' FWL.
- 8. The **Atlatl 11-10 Fed Com 622H Well,** a gas well, to be horizontally drilled from a surface location in NE/4 NE/4 (Unit A) of Section 11, Township 22 South, Range 27 East to a bottom hole location in SW/4 NW/4 (Unit E) of Section 10, Township 22 South, Range 27 East; approximate landing TVD of 9,082', bottom hole TVD of 8,835'; approximate TMD of 18,635'; FTP in Section 11: 1980' FNL, 100' FEL; LTP in Section 10: 1980' FNL, 100' FWL.
- 9. The Atlatl 11-10 Fed Com 621H Well and Atlatl 11-10 Fed Com 622H Well are unorthodox in their locations, as their take points do not comply with setback requirements under the special Division rules for the Purple Sage; Wolfcamp Pool, which are set out in Order No. R-14262. Accordingly, Devon will seek administrative approval for the non-standard locations ("NSL") of the Atlatl 11-10 Fed Com 621H Well and Atlatl 11-10 Fed Com 622H Well.
- 10. A review of records shows certain overlapping units. First, Devon references Order No. R-8761 which pooled owners in all or part of the Wolfcamp underlying a spacing unit that covers the W/2 of Section 11, involving gas well Chase 11 Federal Com #001 (API No. 30-015-25998) and Communization Agreement ("CA") NMNM 82109 also covering the W/2 of Section

involving COG Oil & Gas LP as operator that also may involve part of the Wolfcamp formation.

Devon seeks approval for these overlapping units to the extent that they impact Devon's proposed unit herein.

- 11. The proposed C-102 for each well is attached as **Exhibit A-1**.
- 12. A general location plat and a plat outlining the unit being pooled is attached hereto as **Exhibit A-2**, which show the location of the proposed well within the unit. The well location is orthodox, and it meets the Division's setback requirements.
- 13. The parties being pooled, the nature of their interests, and their last known addresses are listed on **Exhibit A-2** attached hereto. **Exhibit A-2** includes information regarding the working interest owners, the overriding royalty interest owners, and the record title owners to be pooled.
  - 14. There are no depth severances in the Wolfcamp formation in this acreage.
- 15. I provided the law firm of Abadie & Schill P.C. a list of names and addresses for the uncommitted interest owners shown on **Exhibit A-2**. In compiling these addresses, I conducted a diligent search of the public records in Eddy County, New Mexico, where the well is located, and of phone directories and did computer searches to locate the contact information for parties entitled to notification. There are eight (8) Working Interest owners listed as Undelivered, as shown in Exhibit C-2: Successors of the Estate of J.C. Davis Jr., deceased; Jerry Ruth McDonald Stone; Larry N. Arnold and Janet Arnold, husband and wife; Maddox Family Enterprises LLC; Red Bird Ventures Inc.; NM Ventures LLC; Consolidated Energy Group Inc.; and Unknown Trustee of the Jerry M. Stone Revocable Trust dated July 29, 2003. Three (3) ORRI owners are listed as Undelivered or Forwarded: Barbara P. Hilliard, as separate property; Estates of Edwina E. Heiser and A.J. Heiser, deceased; and Teckla Oil Co. LLC, as shown in Exhibit C-2. Devon

thereby views these Interest owners as unlocatable. Devon published notice in the Carlsbad Current-Argus, a newspaper of general circulation in Eddy County, New Mexico, to account for any unlocatable parties and cover any contingencies regarding notice.

- 16. Devon has made a good faith effort to negotiate with the interest owners, but has been unable to obtain, voluntary agreement from all interest owners to participate in the drilling of the well or in the commitment of their interests to the well for its development within the proposed horizontal spacing unit. **Exhibit A-4** provides a chronology and history of contacts with the owners.
- 17. Devon has been in ongoing discussions with some of the interest owners to voluntarily enter into a Joint Operating Agreement. If a mutually agreeable Joint Operating Agreement is reached between Devon and another interest owner or owners, Devon requests that the voluntary agreement become operative and supersede the Division's order for said parties, except to the extent the Division deems it necessary to maintain spacing criteria for the purpose of conservation, the prevention of waste, and protection of correlative rights.
- 18. **Exhibit A-3** is a sample proposal letter and the AFEs for the proposed well. The estimated cost of the well set forth in the AFEs is fair, reasonable, and comparable to the costs of other wells of similar depths and lengths drilled in this area of New Mexico.
- 19. Devon requests overhead and administrative rates of \$10,000/month for drilling each well and \$1,000/month for producing each well. These rates are fair and comparable to the rates charged by other operators for wells of this type in this area of southeastern New Mexico. Devon requests that these rates be adjusted periodically as provided in the COPAS Accounting Procedure.

- 20. Devon requests the maximum cost, plus 200% risk charge be assessed against nonconsenting working interest owners to the extent needed.
  - 21. Devon requests that it be designated operator of the unit and wells.
- 22. The Exhibits to this Statement were prepared by me or compiled from Devon's company business records under my direct supervision.
- 23. The granting of this Application is in the best interests of conservation, the prevention of waste, and the protection of correlative rights, and will avoid the drilling of unnecessary wells.
  - 24. The foregoing is correct and complete to the best of my knowledge and belief.

[Signature page follows]

Signature page of Self-Affirmed Statement of Jake Nourse:

I understand that this Self-Affirmed Statement will be used as written testimony before the Division in Case No. 24078 and affirm that my testimony herein is true and correct, to the best of my knowledge and belief and made under penalty of perjury under the laws of the State of New Mexico.

Jake Nourse

Date Signed

DISTRICT I
1025 N. FRENCH DR., HOBBS, NM 88240
FROM: (373) 393-6181 Fax: (575) 383-0720
DISTRICT II
811 S. FIRST ST., ARTESIA, NM 88210
Phone: (575) 748-1283 Fax: (575) 748-9720

State of New Mexico Energy, Minerals & Natural Resources Department

OIL CONSERVATION DIVISION 1220 SOUTH ST. FRANCIS DR. Santa Fe, New Mexico 87505

DISTRICT III 1000 RIO BRAZOS RD., AZTEC, NM 87410 Phone: (505) 334-8178 Fax: (505) 334-6170

DISTRICT IV 1220 S. ST. FRANCIS DR., SANTA FE, NM 87505 Phone: (505) 476-3480 Fax: (505) 476-3482 Form C-102
Revised August 1, 2011
Submit one copy to appropriate
District Office

☐ AMENDED REPORT

WELL LOCATION AND ACREAGE DEDICATION PLAT

API Number	Pool Code 98220	Pool Name PURPLE SAGE; WOLFCAMP	(Gas)
Property Code		erty Name 10 FED COM	Well Number 621H
OGRID No. 6137		ator Name OUCTION COMPANY, L.P.	Elevation 3082.6


#### Surface Location

UL or lot No.	Section	Township	Range	Lot Idn	Feet from the	North/South line	Feet from the	East/West line	County
Α	11	22-S	27-E	3 1 1	1153	NORTH	23	EAST	EDDY

#### Bottom Hole Location If Different From Surface

UL or lot No.	Section 10	Township 22-S	Range 27—E	Lot Idn	Feet from the	North/South line	Feet from the 20	East/West line WEST	County EDDY
Dedicated Acres	Joint (	or Infill C	onsolidation	Code Or	der No				

# NO ALLOWABLE WILL BE ASSIGNED TO THIS COMPLETION UNTIL ALL INTERESTS HAVE BEEN CONSOLIDATED OR A NON-STANDARD UNIT HAS BEEN APPROVED BY THE DIVISION



Operator Name:						Property Nam	۵.				Well Number
DE'		IERGY F	RODU	CTIO	N	ATLATL 11-		ED COM			621H
(ick (	Off Point	(KOP)							_ 1		
UL	Section	Township	Range	Lot	Feet	From N/S	Fee	t From	n E/W	County	
Α	11	225	27E		661	NORTH	56			EDDY	
Latit					Longitu	Longitude NAD					
3	2.41269636				-104	.15198530				83	
UL	Section	Township 22-S	Range 27-E	Lot	Feet 660	From N/S	Fee H 10	t From	n E/W	County	,
4		22-5	21-0		660	NORTI	110	UEA	01	The second second second	
Latit	.4127	92			Longitude 101	.152068				NAD 83	
ast	Take Poin	t (LTP)									
OL O	Section 10	Township 22-S	Range 27-E	Lot	Feet 660	From N/S Fe NORTH 10		From E/W WEST	Coun		
Latit	.4129	33			104	94.185613 NAD 83				1	
		defining v		ne Hor	izontal S	pacing Unit?	YES				
infi	ng Unit.	lease prov	ide API if	availa	ble, Ope	rator Name and	wellr	number for	Defini	ng well fo	r Horizontal
pac											
Pac API #	rator Na	me:	, Je			Property Nam	e:				Well Numbe

DISTRICT I 1625 N. FRENCH DR., HOBBS, NM 88240 Phone: (575) 393-5161 Fax: (575) 393-0720 DISTRICT II 811 S. FIRST ST., ARTESIA, NM 68210 Phone: (575) 748-1283 Fax: (575) 748-9720

State of New Mexico Energy, Minerals & Natural Resources Department

OIL CONSERVATION DIVISION 1220 SOUTH ST. FRANCIS DR.

Form C-102 Revised August 1, 2011 Submit one copy to appropriate District Office

DISTRICT III 1000 RIO BRAZOS RD., AZTEC, NM 87410 Phone: (505) 334-8178 Fax: (505) 334-6170 DISTRICT IV 1220 S. ST. FRANCIS DR., SANTA FE, NM 87605 Phone: (505) 476-3460 Fax: (505) 476-3462

Santa Fe, New Mexico 87505

□ AMENDED REPORT


(000) 270 1700 FRZ. (000) 270 1700	WELL LOCATION AND	ACREAGE DEDICATION PLAT		
API Number	Pool Code 98220	Pool Name PURPLE SAGE; WOLFCAMP (GAS)		
Property Code		perty Name I 10 FED COM	Well Number 622H	
OGRID No. 61.37		DUCTION COMPANY, L.P.	Elevation 3082.7	

#### Surface Location

UL or lot No.	Section	Township	Range	Lot Idn	Feet from the	North/South line	Feet from the	East/West line	County
A	11	22-S	27-E	e de	1183	NORTH	23	EAST	EDDY

#### Bottom Hole Location If Different From Surface

UL or lot No.	Section	Township	Range	Lot Idn	Feet from the	North/South line	Feet from the	East/West line	County
E	10	22-5	ZI-E		1980	NORTH	20	WEST	EDUT
Dedicated Acres	Joint (	or Infill (	Consolidation	Code Or	der No.				



PPP 4 1968' FNL 2644' FEL SEC. 10 N:512659.07 LEGEND E:589463.07 LAT:32.409271 LON:104.177387 SECTION LINE QUARTER LINE LEASE LINE - WELL PATH

> D = N:514912.73 E:594757.5.06 E = N:511996.70 E:592113.21 F = N:511973.30 E:597372.37 G = N:509339.97 E:589478.53 I = N:509339.97 E:589478.53 I = N:509333.593 E:594770.72 K = N:509333.79 E:59472.82

I hereby certify that the information herein is true and complete to the best of my knowledge and belief, and that this organization either owns a working interest or unleased mineral interest in the land including the proposed bottom hole location or has a right to drill this well at this location pursuant to a contract with an owner of such mineral or working interest, or to a voluntary pooling agreement or a compulsary pooling order heretofore entered by the division.

Arianna (vans 4/24/23 Signature

Arianna Evans Printed Name

arianna,evans@dvn.com E-mail Address

DATE OF SURVEY Signature & Sast of Ryofessional Surveyor 22404 OR OR ESIONAL SUP Certificate No. 22404 B.L. LAMAN

DRAWN BY: C.MAAS

DATE: 03/28/23

One	rator Na	me.	1		-	Droporty Nam	٥.			-	Well Number	
		me. IERGY F	RODU	CTIO	V	Property Name: ATLATL 11-10 FED COM					622H	
	MPANY		11000			AND REIL		-,				
	de a s	nant-you										
ick (	Off Point	(KOP)										
UL H	Section	Township	Range	Lot	Feet	From N/S	Feet	Fron	n E/W	County		
	11	225	27E		1981	NORTH	56	EAS	T	EDDY		
Latit	ude				Longitu	de				NAD		
3	32.4090675	9			-104.1	5195385				83		
irst	Take Poir	nt (FTP)										
UL	Section	Township	Range	Lot	Feet	From N/S	Feet	Fron	n E/W	County		
H	11	22-S	27-E		1980	NORTH	NORTH 100 EAST EDD					
	Latitude Lon									NAD 83		
32.409164					104	104.152080						
UL	Section 10	Township 22-S	Range 27-E	Lot	Feet 1980	From N/S Fe		From E/W WEST	Coun			
Latit	ude				Longitu	de			NAD			
32	.4093	04			104	.185603			83			
					900							
								1				
thi	s well the	defining v	vell for th	e Hori	zontal Sp	pacing Unit?	YES					
s thi	s well the	defining v	vell for th	e Hori	zontal Sp	pacing Unit?	YES					
			vell for th		zontal Sp	pacing Unit?	YES	1				
		defining v	vell for th	NO	zontal Sp	pacing Unit?	YES					
			vell for th		zontal Sp	pacing Unit?	YES	Į.				
s thi	s well an	infill well?		NO	]			Jumber for	Defini	ng well fo	or Horizontal	
s thi	s well an Il is yes p	infill well?		NO	]	pacing Unit?		umber for	Defini	ng well fo	or Horizontal	
s this f infi	s well an Il is yes p ng Unit.	infill well?		NO	]			J umber for	Defini	ng well fo	or Horizontal	
s thi	s well an Il is yes p ng Unit.	infill well?		NO	]			umber for	Defini	ng well fo	or Horizontal	
s this f infi Spaci	s well an Il is yes p ng Unit.	infill well? lease prov		NO	]	rator Name and	well n	umber for	Defini	ng well fo		
s this f infi paci	s well an Il is yes p ng Unit.	infill well? lease prov		NO	]		well n	umber for	Defini	ng well fo		
s this f infi paci	s well an Il is yes p ng Unit.	infill well? lease prov		NO	]	rator Name and	well n	umber for	Defini	ng well fo		
s this f infi Spaci	s well an Il is yes p ng Unit.	infill well? lease prov		NO	]	rator Name and	well n	umber for	Defini	ng well fo	Well Number	

Exhibit "A-2"

N/2 of Sections 11 and 10 of T22S-R27E, Eddy County, New Mexico, Limited to the Wolfcamp Formation

10		11		

Tract 1: Fee 22S-27E-10: NW/4 Tract 2: NMNM-473303-A 22S-27E-10: N/2NE/4 22S-27E-10: S/2NE/4 22S-27E-11: NW/4

Tract 3: NMNM-454018

Tract 4: NMNM-64583

(160 acres)



(80 acres)



(160 acres)



Fee

22S-27E-10: NE/4

(160 acres)



Atlatl 11-10 Fed Com 621H

SHL: Sec. 11-22S-27E; 1,153' FNL & 23' FEL BHL: Sec. 10-22S-27E; 660' FNL & 20' FWL

Atlatl 11-10 Fed Com 622H

SHL: Sec. 11-22S-27E; 1,183' FNL & 23' FEL BHL: Sec. 10-21S-27E; 1,980'FNL & 20' FWL

Exhibit "A-2"

OWNERSHIP BREAKDOWN – Limited to the Wolfcamp formation

# N/2 of Sections 11 and 10 of Township 22 South, Range 27 East of Eddy County, NM

TRACT 1 OWNERSHIP (encompassing the NW/4 of Section 10-T22S-R27E, being 160 acres)

Owner	Net Acres	Tract WI	Status
Devon Energy Production Company, L.P. 333 W. Sheridan Avenue Oklahoma City, OK 73102	18.99713	11.873208%	Committed
COG Operating LLC 600 W Illinois Ave Midland, TX 79701	71.00794	44.379967%	Uncommitted
Concho Oil & Gas LLC 600 W Illinois Ave Midland, TX 79701	3.73726	2.335788%	Uncommitted
Cody Energy Inc. PO Box 3010 Cody, WY 82414-5915	0.84291	0.526820%	Uncommitted
Estate of David J. Sorenson, deceased PO Box 1453 Roswell, NM 88201	2.13387	1.333670%	Uncommitted
Jalee Nicole Hill (Successor of the Estate of J.C. Davis Jr., deceased) 1903 Cedar Ridge Drive, Unit A Austin, TX 78741	0.08895	0.055595%	Uncommitted
Jodi Kristen Hill (Successor of the Estate of J.C. Davis Jr., deceased) 4411 South Congress Ave, Apt 3103 Austin, TX 78745	0.08895	0.055595%	Uncommitted
Maddox Family Enterprises PO Box 171007 San Antonio, TX 78232-1113	0.83025	0.518903%	Uncommitted
Magnum Hunter Production Inc. 6001 Deauville Blvd Midland, TX 79706	27.34541	17.090880%	Uncommitted
Marathon Oil Permian LLC 900 Town & Country Blvd Houston, TX 77024	1.57760	0.985998%	Uncommitted

Ovintiv USA Inc. and/or Foran Oil Company 4 Waterway Square Place The Woodlands, TX 77380 10440 N. Central Expressway, Ste 1010 Dallas, TX 75231	20.67290	12.920560%	Uncommitted
Pozo Rico Partners Ltd. PO Box 2258 Cleburne, TX 76033	1.66049	1.037807%	Uncommitted
Red Bird Ventures Inc. 15814 Champion Forest Dr PMB 250 Spring, TX 77379	1.03166	0.644786%	Uncommitted
Sharbro Energy LLC PO Box 840 Artesia, NM 88211	2.53224	1.582628%	Uncommitted
Tex-OK Energy Ltd. Partnership PO Box 3010 Cody, WY 82414-5915	0.84291	0.526820%	Uncommitted
Unknown Trustee of the Lanita C. Williamson Family Living Trust 6210 Del Norte Lane Dallas, TX 75225-2805	0.56906	0.355660%	Uncommitted
Unknown Trustees of the Jo Ann Sivley Ruppert PO Box 840738 Dallas, TX 75284-0738	1.42118	0.888235%	Uncommitted
Unknown Trustees of the Thomas Ray Sivley Trust PO Box 840738 Dallas, TX 75284-0738	1.42118	0.888235%	Uncommitted
Wadi Petroleum Inc. 13231 Champion Forest Dr, Ste 401 Houston, TX 77069	1.07377	0.671104%	Uncommitted
Williamson Enterprises, Nominee for G. Dee Williamson and Paulette Williamson Revocable Trust dated January 27, 1987 1402 St. Tropez Lane Arlington, TX 76013	1.28032	0.800200%	Uncommitted
Yates Industries LLC and/or EOG Resources Inc. PO Box 1091 Artesia, NM 88211 1111 Bagby Street, Sky Lobby 2 Houston, TX 77002	0.42203	0.263771%	Uncommitted
TRACT 1 TOTAL	160.0000	100.0000%	

TRACT 2 OWNERSHIP (encompassing the N/2NE/4 of Section 10-T22S-R27E, being 80 acres)

Owner	Net Acres	Tract WI	Status
Devon Energy Production Company, L.P. 333 W. Sheridan Avenue Oklahoma City, OK 73102	3.15519	3.943990%	Committed
COG Operating LLC 600 W Illinois Ave Midland, TX 79701	36.90839	46.135488%	Uncommitted
Concho Oil & Gas LLC 600 W Illinois Ave Midland, TX 79701	1.94255	2.428184%	Uncommitted
Cody Energy Inc. PO Box 3010 Cody, WY 82414-5915	0.42146	0.526820%	Uncommitted
Estate of David J. Sorenson, deceased PO Box 1453 Roswell, NM 88201	1.06694	1.333670%	Uncommitted
Jalee Nicole Hill (Successor of the Estate of J.C. Davis Jr., deceased) 1903 Cedar Ridge Drive, Unit A Austin, TX 78741	0.04448	0.055595%	Uncommitted
Jodi Kristen Hill (Successor of the Estate of J.C. Davis Jr., deceased) 4411 South Congress Ave, Apt 3103 Austin, TX 78745	0.04448	0.055595%	Uncommitted
Maddox Family Enterprises LLC PO Box 171007 San Antonio, TX 78232-1113	0.41512	0.518903%	Uncommitted
Magnum Hunter Production Inc. 6001 Deauville Blvd Midland, TX 79706	13.67270	17.090880%	Uncommitted
Mewbourne Oil Company 500 West Texas Avenue Midland, TX 79707	5.65385	7.067309%	Uncommitted
Ovintiv USA Inc. and/or Foran Oil Company 4 Waterway Square Place The Woodlands, TX 77380 10440 N. Central Expressway, Ste 1010 Dallas, TX 75231	10.33645	12.920560%	Uncommitted
Pozo Rico Partners Ltd. PO Box 2258 Cleburne, TX 76033	0.83025	1.037807%	Uncommitted

Red Bird Ventures Inc. 15814 Champion Forest Dr PMB 250 Spring, TX 77379	0.51583	0.644786%	Uncommitted
Sharbro Energy LLC PO Box 840 Artesia, NM 88211	1.26610	1.582628%	Uncommitted
Tex-OK Energy Ltd. Partnership PO Box 3010 Cody, WY 82414-5915	0.42146	0.526820%	Uncommitted
Unknown Trustee of the Lanita Williamson Family Living Trust 6210 Del Norte Lane Dallas, TX 75225-2805	0.28452	0.355650%	Uncommitted
Unknown Trustees of the Jo Ann Sivley Ruppert Trust PO Box 840738 Dallas, TX 75284-0738	0.71059	0.888235%	Uncommitted
Unknown Trustees of the Thomas Ray Sivley Trust PO Box 840738 Dallas, TX 75284-0738	0.71059	0.888235%	Uncommitted
Wadi Petroleum Inc. 13231 Champion Forest Dr, Ste 401 Houston, TX 77069	0.53689	0.671104%	Uncommitted
Williamson Enterprises, Nominee for G. Dee Williamson and Paulette Williamson, Trustees under the G. Dee Williamson and Paulette Williamson Revocable Trust UTA dated			
January 27, 1987 1402 St. Tropez Lane Arlington, TX 76013	0.64016	0.800200%	Uncommitted
Yates Industries LLC and/or EOG Resources Inc. PO Box 1091 Artesia, NM 88211 1111 Bagby Street, Sky Lobby 2 Houston, TX 77002	0.42203	0.527543%	Uncommitted
TRACT 2 TOTAL	80.0000	100.0000%	

# TRACT 3 OWNERSHIP (encompassing the S/2NE/4 of Section 10-T22S-R27E, being 80 acres)

Owner	Net Acres	Tract WI	Status	
Devon Energy Production Company, L.P. 333 W. Sheridan Avenue Oklahoma City, OK 73102	0.00000	0.000000%	Committed	

COG Operating LLC 600 W Illinois Ave Midland, TX 79701	37.52169	46.902115%	Uncommitted
Concho Oil & Gas LLC 600 W Illinois Ave Midland, TX 79701	1.97483	2.468532%	Uncommitted
Boyd Brigham Heighten Trust and/or Consolidated Energy Group Inc. Box 26 Graham, TX 76450	1.57760	1.971995%	Uncommitted
Cody Energy Inc. PO Box 3010 Cody, WY 82414-5915	0.42146	0.526820%	Uncommitted
Estate of David J. Sorenson, deceased PO Box 1453 Roswell, NM 88201	1.06694	1.333670%	Uncommitted
Jalee Nicole Hill (Successor of the Estate of J.C. Davis Jr., deceased) 1903 Cedar Ridge Drive, Unit A Austin, TX 78741	0.04448	0.055595%	Uncommitted
Jodi Kristen Hill (Successor of the Estate of J.C. Davis Jr., deceased) 4411 South Congress Ave, Apt 3103 Austin, TX 78745	0.04448	0.055595%	Uncommitted
Maddox Family Enterprises LLC PO Box 171007 San Antonio, TX 78232-1113	0.41512	0.518903%	Uncommitted
MarJam Energy LLC 10440 N. Central Expressway, Ste 1010 Dallas, TX 75231	7.28170	9.102124%	Uncommitted
Mewbourne Oil Company 500 West Texas Avenue Midland, TX 79707	5.79780	7.247250%	Uncommitted
NM Ventures LLC 400 Buckeye Trail Austin, TX 78746-4424	1.57760	1.971995%	Uncommitted
Pozo Rico Partners Ltd. PO Box 2258 Cleburne, TX 76033	0.83025	1.037807%	Uncommitted
Sharbro Energy LLC PO Box 840 Artesia, NM 88211	1.26610	1.582628%	Uncommitted

Special Exploration LLC PO Box 369 Stillwater, OK 74076-0369	8.49532	10.619144%	Uncommitted
Tex-OK Energy Ltd. Partnership PO Box 3010 Cody, WY 82414-5915	0.42146	0.526820%	Uncommitted
The McDaniel Company Inc. 12900 Preston Road, Ste 415 Dallas, TX 75230	8.49532	10.619144%	Uncommitted
Unknown Trustee of the Lanita C. Williamson Family Living Trust 6210 Del Norte Lane Dallas, TX 75225-2805	0.28452	0.355650%	Uncommitted
Unknown Trustees of the Jo Ann Sivley Ruppert Trust PO Box 840738 Dallas, TX 75284-0738	0.71059	0.888235%	Uncommitted
Unknown Trustees of the Thomas Ray Sivley Trust PO Box 840738 Dallas, TX 75284-0738	0.71059	0.888235%	Uncommitted
Williamson Enterprises, Nominee for G. Dee Williamson and Paulette Williamson, Trustees under the G. Dee Williamson and Paulette Williamson Revocable Trust UTA dated January 27, 1987 1402 St. Tropez Lane Arlington, TX 76013	0.64016	0.800200%	Uncommitted
Yates Industries LLC and/or EOG Resources Inc. PO Box 1091 Artesia, NM 88211 1111 Bagby Street, Sky Lobby 2 Houston, TX 77002	0.42203	0.527543%	Uncommitted
TRACT 3 TOTAL	80.0000	100.0000%	

# TRACT 4 OWNERSHIP (encompassing the NW/4 of Section 11-T22S-R27E, being 160 acres)

 Owner	Net Acres	Tract WI	Status
Devon Energy Production Company, L.P. 333 W. Sheridan Avenue Oklahoma City, OK 73102	160.0000	100.000000%	Committed
TRACT 4 TOTAL	160.0000	100.0000%	

TRACT 5 OWNERSHIP (encompassing the NE/4 of Section 11-T22S-R27E, being 160 acres)

Owner	Net Acres	Tract WI	Status
Devon Energy Production Company, L.P. 333 W. Sheridan Avenue Oklahoma City, OK 73102	139.84000	87.400000%	Committed
Featherstone Development Corporation PO Box 429 Roswell, NM 88202	6.00000	3.750000%	Committed
COG Operating LLC 600 W Illinois Ave Midland, TX 79701	1.92000	1.200000%	Uncommitted
Becky Ann Turner PO Box 421356 Del Rio, TX 78842	0.08000	0.050000%	Uncommitted
Billy L. Johnston, separate property 1714 Neuberry Cliffe Temple TX, 76502-5691	0.48000	0.300000%	Uncommitted
Jerry Ruth McDonald Stone 100 Royal Way Dr, Apt 10A Del Rio, TX 78840	0.08000	0.050000%	Uncommitted
Karen Elise Johnston, separate property 2017 Quail Hollow Run Carlsbad, NM 88220	0.48000	0.300000%	Uncommitted
Larry N. Arnold and Janet Arnold, husband and wife and/or Estate of Larry N. Arnold, deceased PO Box 2253 Hobbs, NM 88241	0.96000	0.600000%	Uncommitted
Mary E. Stone 213 Crimson Peak Ct, Apt 1278 Seeley Lake, MT 59868-8704	0.24000	0.150000%	Uncommitted
Nona Snow d/b/a Gene Snow Operating 6300 Midway Rd Haltom City, TX 76117	0.96000	0.600000%	Uncommitted
Norman Keith Stone 39237 N. Acadia Way Anthem, TX 85086	0.08000	0.050000%	Uncommitted
Peggy Runyan 1950 S A W Grimes Blvd, Apt 102 Round Rock, TX 78664	2.40000	1.500000%	Uncommitted
Prospector LLC and/or Mewbourne Oil Company PO Box 429 Roswell, NM 88202	0.08000	0.050000%	Uncommitted

500 West Texas Avenue Midland, TX 79707

Unknown Trustee of the Jerry M. Stone Revocable Trust dated July 29, 2003 PO Box 421356 Del Rio, TX 78842

0.48000 0.300000%

Uncommitted

11 Pepper Lane Del Rio, TX 78840

TRACT 5 TOTAL 160.0000 100.0000%

**GREEN** = Committed

# **UNIT RECAPITULATION:**

## N/2 of Sections 10 and 11 of T22S-R27E; being 640.00 acres

Devon Energy Production Company, L.P.	50.311301%	WI
Becky Ann Turner	0.012500%	WI
Billy L. Johnston, separate property	0.075000%	WI
Boyd Brigham Heighten Trust and/or Consolidated Energy Group	0.246499%	WI
Cody Energy Inc.	0.263410%	WI
COG Operating LLC	23.024692%	WI
Concho Oil & Gas LLC	1.196036%	WI
Estate of David J. Sorenson, deceased	0.666835%	WI
Featherstone Development Corporation	0.937500%	WI
Jalee Nicole Hill (Successor of the Estate of J.C. Davis Jr., deceased)	0.027798%	WI
Jerry Ruth McDonald Stone	0.012500%	WI
Jodi Kristen Hill (Successor of the Estate of J.C. Davis Jr., deceased)	0.027798%	WI
Karen Elise Johnston, separate property	0.075000%	WI
Larry N. Arnold and Janet Arnold, husband and wife and/or Estate of Larry N. Arnold, deceased	0.150000%	WI
Maddox Family Enterprises LLC	0.259452%	WI
Magnum Hunter Production	6.409080%	WI

MarJam Energy LLC	1.137765%	WI
Mary E. Stone	0.037500%	WI
Mewbourne Oil Company	1.789320%	WI
NM Ventures LLC	0.246499%	WI
Nona Snow d/b/a Gene Snow Operating	0.150000%	WI
Norman Keith Stone	0.012500%	WI
Ovintiv USA Inc. and/or Foran Oil Company	4.845210%	WI
Peggy Runyan	0.375000%	WI
Pozo Rico Partners Ltd.	0.518903%	WI
Prospector LLC and/or Mewbourne Oil Company	0.937500%	WI
Red Bird Ventures Inc.	0.241795%	WI
Sharbro Energy LLC	0.791314%	WI
Special Exploration LLC	1.327393%	WI
Tex-OK Energy Ltd. Partnership	0.263410%	WI
The McDaniel Company	1.327393%	WI
Unknown Trustee of the Jerry M. Stone Revocable Trust dated July 29, 2003	0.075000%	WI
Unknown Trustee of the Lanita C. Williamson Family Living Trust	0.177828%	WI
Unknown Trustees of the Jo Ann Sivley Ruppert Trust	0.444118%	WI
Unknown Trustees of the Thomas Ray Sivley Trust	0.444118%	WI
Wadi Petroleum Inc.	0.251664%	WI
Williamson Enterprises, Nominee for G. Dee Williamson and Paulette Williamson Revocable Trust dated January 27, 1987	0.200050%	WI
Williamson Enterprises, Nominee for G. Dee Williamson and Paulette Williamson, Trustees under G. Dee Williamson and Paulette Williamson Revocable Trust UTA dated January 27, 1987	0.200050%	WI
Yates Industries LLC and/or EOG Resources Inc.	0.263771%	WI
UNIT TOTAL:	100.0000%	WI

UNIT TOTAL: 100.0000% WI

#### **Overriding Royalty Owners**

Owner	Address Line 1	City	State	Zip
Alyson Jan McMinn U/A July 23, 2009	PO BOX 5055	SANTA FE	NM	87502-5055
Barbara P. Hilliard, as separate property	32B Las Tres	Lamy	NM	87540-9663
BK Exploration Corporation	PO BOX 52098	TULSA	OK	74152-0098
BMT I BPEOR NM LLC	201 MAIN ST, STE 2750	FORT WORTH	TX	76102
BMT II BPEOR NM LLC	201 MAIN ST, STE 2750	FORT WORTH	TX	76102
Charmar LLC	4815 VISTA DEL OSO CT NE	ALBUQUERQUE	NM	87109-2558
COG Operating LLC	600 W ILLINOIS AVE	MIDLAND	TX	70701
Estates of Edwina E. Heiser and A.J. Heiser,	12706 E. Exposition Ave, Apt			
deceased	A	Aurora	CO	80012-2334
H.T. Hilliard, as separate property	13426 CHALK HILL RD	HEALDBURG	CA	95448
Keystone (CTAM) BPEOR NM LLC	201 MAIN ST, STE 2750	FORT WORTH	TX	76102
Keystone (RMB) BPEOR NM LLC	201 MAIN ST, STE 2750	FORT WORTH	TX	76102
LMBI I BPEOR NM LLC	201 MAIN ST, STE 2750	FORT WORTH	TX	76102
LMBI II BPEOR NM LLC	201 MAIN ST, STE 2750	FORT WORTH	TX	76102
McElroy Minerals LLC	4210 S BELLAIRE CIR	ENGLEWOOD	CO	80113
SRBI I BPEOR NM LLC	201 MAIN ST, STE 2750	FORT WORTH	TX	76102
SRBI II BPEOR NM LLC	201 MAIN ST, STE 2750	FORT WORTH	TX	76102
Teckla Oil Co. LLC	PO BOX 3066	OCALA	FL	34478
Thru Line BPEOR NM LLC	201 MAIN ST, STE 2750	FORT WORTH	TX	76102
Wallace H. Scott III	2901 OAKHURST AVE	AUSTIN	TX	78703
William Winfield Scott	3000 WILLOWOOD CIRCLE	AUSTIN	TX	78703
Winfield Smith Payne Jr., Trustee of the Payne	Jood WILLS WOOD CIRCLE	1001111	171	70703
Lifetime Trust under Trust Agreement dated				
November 7, 1974	3600 LIME STREET #311	RIVERSIDE	CA	92501

## **Record Title Owners (Lessees of Record)**

Devon Energy Production Company, LP Magnum Hunter Production Inc. The McDaniel Company Inc.

## Recapitulation of Parties to be Pooled:

- 1. All uncommitted Working Interest Owners listed herein (those parties <u>NOT</u> highlighted in <u>green</u>. Devon is applicant and is not being pooled)
- 2. All Overriding Royalty Interest owners listed herein
- 3. All Record Title Owners listed herein (Devon is applicant and is not being pooled)

Devon Energy Corporation 333 W. Sheridan Avenue Oklahoma City, OK 73102 405 235 3611 Phone www.devonenergy.com



October 31, 2023

SHARBRO ENERGY LLC PO BOX 840 ARTESIA, NM 88211 ATTN: LAND DEPT

RE: Atlatl 11-10 Wells

Section 11-T22S-R27E and Section 10-T22S-R27E Eddy County, New Mexico

To Whom It May Concern,

Devon Energy Production Company, L.P. ("Devon"), hereby proposes to drill the following horizontal wells with productive laterals in Sections 11 & 10-T22S-R27E, Eddy County, New Mexico:

Atlatl 11-10 Fed Com 621H – to be drilled to a depth sufficient to test the Wolfcamp formation (TVD of ~9,082'). The surface location for this well is proposed to be approximately 1153' FNL & 23' FEL, Section 11-T22S-R27E, and a bottom hole location at approximately 660' FNL & 20' FWL, Section 10-T22S-R27E (collectively with all proposed wells, the "Wells"). The dedicated horizontal spacing unit will be the N2 of Section 11 and the N2 of Section 10-T22S-R27E, Eddy County, New Mexico. The total estimated cost to drill and complete said well is \$11,472,418.69, as shown on the attached Authority for Expenditure ("AFE").

Atlatl 11-10 Fed Com 622H – to be drilled to a depth sufficient to test the Wolfcamp formation (TVD of ~9,082'). The surface location for this well is proposed to be approximately 1183' FNL & 23' FEL, Section 11-T22S-R27E, and a bottom hole location at approximately 1980' FNL & 20' FWL, Section 10-T22S-R27E (collectively with all proposed wells, the "Wells"). The dedicated horizontal spacing unit will be the N2 of Section 11 and the N2 of Section 10-T22S-R27E, Eddy County, New Mexico. The total estimated cost to drill and complete said well is \$10,967,418.69, as shown on the attached Authority for Expenditure ("AFE").

Atlatl 11-10 Fed Com 623H – to be drilled to a depth sufficient to test the Wolfcamp formation (TVD of ~9,105'). The surface location for this well is proposed to be approximately 1815' FSL & 404' FEL, Section 11-T22S-R27E, and a bottom hole location at approximately 1980' FSL & 20' FWL, Section 10-T22S-R27E ((collectively with all proposed wells, the "Wells"). The dedicated horizontal spacing unit will be the S2 of Section 11 and the S2 of Section 10-T22S-R27E, Eddy County, New Mexico. The total estimated cost to drill and complete said well is \$10,973,653.55, as shown on the attached Authority for Expenditure ("AFE").

Atlatl 11-10 Fed Com 624H – to be drilled to a depth sufficient to test the Wolfcamp formation (TVD of ~9,105'). The surface location for this well is proposed to be approximately 1785' FSL & 405' FEL, Section 11-T22S-R27E, and a bottom hole location at approximately 660' FSL & 20' FWL, Section 10-T22S-R27E (collectively with all proposed wells, the "Wells"). The dedicated horizontal spacing unit will



Atlatl 11-10 Wells October 31, 2023

be the S2 of Section 11 and the S2 of Section 10-T22S-R27E, Eddy County, New Mexico. The total estimated cost to drill and complete said well is \$11,338,653.55, as shown on the attached Authority for Expenditure ("AFE").

Devon reserves the right to modify the locations and drilling plans described above in order to address surface and subsurface concerns. Devon will advise of any such modifications. Also, the enclosed AFEs represent an estimate of the costs that will be incurred to drill and complete these wells, but those electing to participate in the wells are responsible for their share of the actual costs incurred.

Devon is proposing to drill the Wells under the terms of the modified 2015 AAPL form of Operating Agreement ("JOA"). The JOA will be supplied to those parties interested in participating; please respond if you would like to receive a copy of the proposed JOA. The JOA will have the following general provisions:

- Devon Energy Production Company, L.P. named as Operator
- Contract Area: All of Sections 11 and 10, T22S-R27E, Eddy County, NM
- Wolfcamp formation only for the Contract Area
- 100/300% Non-Consenting Penalty
- Overhead rates of \$10,000 DWR/\$1,000 PWR

Please indicate your election to participate in the drilling and completion of the Wells in the spaces provided below, within 30 days of receipt, by signing and returning one (1) copy of this letter and AFE, along with your well data requirements sheet. If you do not wish to participate, please contact the undersigned to discuss a potential trade or farmout of your interest.

If an agreement cannot be reached within 30 days of the date of this letter, Devon will apply to the New Mexico Oil Conservation Division for compulsory pooling of your interest for the proposed wells.

If you have any questions or concerns regarding this proposal, please contact me at (405) 228-2856 or jake.nourse@dvn.com.

Sincerely,

DEVON ENERGY PRODUCTION COMPANY, L.P.

Jake Nourse, RPL Landman

Enclosures

Atlatl 11-10 Wells October 31, 2023

SHARBR	O ENERGY LLC hereby elects to:
	To Participate in the drilling and completion of the Atlatl 11-10 Fed Com 621H.  Not To Participate in the drilling and completion of the Atlatl 11-10 Fed Com 621H.
	To Participate in the drilling and completion of the Atlatl 11-10 Fed Com 622H.  Not To Participate in the drilling and completion of the Atlatl 11-10 Fed Com 622H.
	To Participate in the drilling and completion of the Atlatl 11-10 Fed Com 623H.  Not To Participate in the drilling and completion of the Atlatl 11-10 Fed Com 623H.
	To Participate in the drilling and completion of the Atlatl 11-10 Fed Com 624H.  Not To Participate in the drilling and completion of the Atlatl 11-10 Fed Com 624H.
SHARBI	RO ENERGY LLC
Ву:	
Name: _	
Title:	
Date:	

# Ship Request Form

Ship Request #: 014543



Sender

Name: Buller, Peggy

Account #:

Phone: (405)552-3623

Email: peggy.buller@dvn.com

Mail Stop: Building

Floor:

Later of the second sec

Department: Land

Recipient

Attn To: ATTN: LAND DEPT

Company: SHARBRO ENERGY LLC

Address: PO Box 840

City: Artesia
State: NM

Zip: 88211-0840

Country: US

# **Shipping Instructions**

Items

Units Description Code Origin Unit Value Total Value



AFE # XX-156281.01

Well Name: ATLATL 11-10 FED COM 621H Cost Center Number: 1094775901 Legal Description: SEC 111 & 10-22S-27E

Revision:

AFE Date: State:

County/Parish:

8/1/2023 NM

EDDY

# **Explanation and Justification:**

# **DRILL & COMPLETE WOLFCAMP WELL**

Code	Intangible Description	Drilling Costs	Completion Costs	Dry Hole Costs	Total Costs
	COMPANY LABOR-ADJ	6,281.20	0.00	0.00	6,281.20
	CHEMICALS - OTHER	0.00	143,699.00	0.00	143,699.00
	DYED LIQUID FUELS	219,144.06	316,889.00	0.00	536,033.06
6060130	GASEOUS FUELS	0.00	113,751.00	0.00	113,751.00
6080100	DISPOSAL - SOLIDS	153,540.43	5,365.00	0.00	158,905.43
	DISP-SALTWATER & OTH	0.00	13,675.00	0.00	13,675.00
6080115	DISP VIA PIPELINE SW	0.00	132,840.00	0.00	132,840.00
6090100	FLUIDS - WATER	32,336.54	246,666.00	0.00	279,002.54
6090120	RECYC TREAT&PROC-H20	0.00	153,748.00	0.00	153,748.00
6100100	PERMIT SURVEY&TITLE	10,000.00	0.00	0.00	10,000.00
6100110	RIGHT OF WAY	4,500.00	0.00	0.00	4,500.00
6110120	ROAD&SITE PREP M&S	31,166.67	0.00	0.00	31,166.67
6110130	ROAD&SITE PREP SVC	62,333.33	60,184.00	0.00	122,517.33
6120100	I & C SERVICES	0.00	124,162.50	0.00	124,162.50
6130170	COMM SVCS - WAN	4,652.74	0.00	0.00	4,652.74
6130360	RTOC - ENGINEERING	0.00	4,350.00	0.00	4,350.00
6130370	RTOC - GEOSTEERING	12,795.04	0.00	0.00	12,795.04
6140160	ENV-SERVICES	1,000.00	0.00	0.00	1,000.00
6150100	CH LOG PERFRTG&WL SV	0.00	291,194.00	0.00	291,194.00
6160100	MATERIALS & SUPPLIES	11,399.21	0.00	0.00	11,399.21
6170100	PULLING&SWABBING SVC	0.00	2,250.00	0.00	2,250.00
6170110	SNUBBG&COIL TUBG SVC	0.00	126,606.00	0.00	126,606.00
6190100	TRCKG&HL-SOLID&FLUID	115,620.59	0.00	0.00	115,620.59
6190110	TRUCKING&HAUL OF EQP	56,530.79	58,375.25	0.00	114,906.04
6200130	CONSLT & PROJECT SVC	153,075.15	86,981.00	0.00	240,056.15
6230120	SAFETY SERVICES	47,923.22	3,160.00	0.00	51,083.22
6300270	SOLIDS CONTROL SRVCS	89,797.89	0.00	0.00	89,797.89
6310120	STIMULATION SERVICES	0.00	1,227,401.00	0.00	1,227,401.00
6310190	PROPPANT PURCHASE	0.00	1,031,442.00	0.00	1,031,442.00
6310200	CASING & TUBULAR SVC	137,023.20	0.00	0.00	137,023.20
6310250	CEMENTING SERVICES	185,000.00	0.00	0.00	185,000.00
6310280	DAYWORK COSTS	870,200.00	0.00	0.00	870,200.00
6310300	DIRECTIONAL SERVICES	370,823.39	0.00	0.00	370,823.39
6310310	DRILL BITS	132,370.46	0.00	0.00	132,370.46
6310330	DRILL&COMP FLUID&SVC	340,115.31	16,952.00	0.00	357,067.31
6310370	MOB & DEMOBILIZATION	550,000.00	0.00	0.00	550,000.00
6310380	OPEN HOLE EVALUATION	30,242.81	0.00	0.00	30,242.81
6310480	TSTNG-WELL, PL & OTH	0.00	134,710.00	0.00	134,710.00
6310600	MISC PUMPING SERVICE	0.00	52,469.00	0.00	52,469.00
6320100	EQPMNT SVC-SRF RNTL	196,578.27	218,792.00	0.00	415,370.27
6320110	EQUIP SVC - DOWNHOLE	110,269.94	35,286.00	0.00	145,555.94
6320160	WELDING SERVICES	3,256.92	0.00	0.00	3,256.92
6320190	WATER TRANSFER	0.00	95,616.00	0.00	95,616.00
6350100	CONSTRUCTION SVC	0.00	251,697.44	0.00	251,697.44



AFE # XX-156281.01

Well Name: ATLATL 11-10 FED COM 621H Cost Center Number: 1094775901 Legal Description: SEC 11 & 10-22S-27E

Revision:

AFE Date:

8/1/2023

State: No County/Parish: E

NM EDDY

Code	Intangible Description	Drilling Costs	Completion Costs	Dry Hole Costs	Total Costs
6520100	LEGAL FEES	1,000.00	0.00	0.00	1,000.00
6550100	MISCS COSTS & SERVS	0.00	9,515.10	0.00	9,515.10
6550110	MISCELLANEOUS SVC	48,621.14	0.00	0.00	48,621.14
6550120	OTHER ROUSTABOUT SER	0.00	5,000.00	0.00	5,000.00
6630110	CAPITAL OVERHEAD	13,027.67	50,141.64	0.00	63,169.31
6740340	TAXES OTHER	0.00	33,200.52	0.00	33,200.52
	Total Intangibles	4,000,625.97	5,046,118.45	0.00	9,046,744.42

	Tangible	Drilling	Completion	Dry Hole	Total
Code	Description	Costs	Costs	Costs	Costs
6120110	I&C EQUIPMENT	0.00	135,890.84	0.00	135,890.84
6120120	MEASUREMENT EQUIP	0.00	41,815.45	0.00	41,815.45
6150110	LOG PERFORATG&WL EQP	0.00	11,250.00	0.00	11,250.00
6300150	SEPARATOR EQUIPMENT	0.00	391,228.06	0.00	391,228.06
6300220	STORAGE VESSEL&TANKS	0.00	96,915.00	0.00	96,915.00
6300230	PUMPS - SURFACE	0.00	24,711.51	0.00	24,711.51
6310130	ARTIFICIAL LIFT EQP	0.00	30,000.00	0.00	30,000.00
6310150	CASG-COND&DRIVE PIPE	25,000.00	0.00	0.00	25,000.00
6310420	TUBING & COMPONENTS	0.00	137,521.00	0.00	137,521.00
6310460	WELLHEAD EQUIPMENT	35,000.00	169,752.00	0.00	204,752.00
6310530	SURFACE CASING	22,417.50	0.00	0.00	22,417.50
6310540	INTERMEDIATE CASING	108,123.00	0.00	0.00	108,123.00
6310550	PRODUCTION CASING	755,422.54	0.00	0.00	755,422.54
6310580	CASING COMPONENTS	40,478.84	0.00	0.00	40,478.84
6330100	PIPE,FIT,FLANG,CPLNG	0.00	400,148.53	0.00	400,148.53
	Total Tangibles	986,441.88	1,439,232.39	0.00	2,425,674.27

TOTAL ESTIMATED COST	4,987,067.85	6,485,350.84	0.00	11,472,418.69

# WORKING INTEREST OWNER APPROVAL Company Name: Print Name: Title: Date: Email:

Note: Please include/attach well requirement data with ballot.



AFE # XX-156282.01

Well Name: ATLATL 11-10 FED COM 622H Cost Center Number: 1094776001 Legal Description: SEC 11 & 10-22S-27E

Revision:

AFE Date: State: 8/1/2023 NM

County/Parish: EDDY

# **Explanation and Justification:**

# **DRILL & COMPLETE WOLFCAMP WELL**

Code	Intangible Description	Drilling Costs	Completion Costs	Dry Hole Costs	Total Costs
	COMPANY LABOR-ADJ	6,281.20	0.00	0.00	6,281.20
	CHEMICALS - OTHER	0.00	143,699.00	0.00	143,699.00
	DYED LIQUID FUELS	219,144.06	316,889.00	0.00	536,033.06
	GASEOUS FUELS	0.00	113,751.00	0.00	113,751.00
	DISPOSAL - SOLIDS	153,540.43	5,365.00	0.00	158,905.43
	DISP-SALTWATER & OTH	0.00	13,675.00	0.00	13,675.00
6080115	DISP VIA PIPELINE SW	0.00	132,840.00	0.00	132,840.00
6090100	FLUIDS - WATER	32,336.54	246,666.00	0.00	279,002.54
6090120	RECYC TREAT&PROC-H20	0.00	153,748.00	0.00	153,748.00
6100100	PERMIT SURVEY&TITLE	10,000.00	0.00	0.00	10,000.00
6100110	RIGHT OF WAY	4,500.00	0.00	0.00	4,500.00
6110120	ROAD&SITE PREP M&S	31,166.67	0.00	0.00	31,166.67
6110130	ROAD&SITE PREP SVC	62,333.33	60,184.00	0.00	122,517.33
6120100	I & C SERVICES	0.00	124,162.50	0.00	124,162.50
6130170	COMM SVCS - WAN	4,652.74	0.00	0.00	4,652.74
6130360	RTOC - ENGINEERING	0.00	4,350.00	0.00	4,350.00
6130370	RTOC - GEOSTEERING	12,795.04	0.00	0.00	12,795.04
6140160	ENV-SERVICES	1,000.00	0.00	0.00	1,000.00
6150100	CH LOG PERFRTG&WL SV	0.00	291,194.00	0.00	291,194.00
6160100	MATERIALS & SUPPLIES	11,399.21	0.00	0.00	11,399.21
6170100	PULLING&SWABBING SVC	0.00	2,250.00	0.00	2,250.00
6170110	SNUBBG&COIL TUBG SVC	0.00	126,606.00	0.00	126,606.00
6190100	TRCKG&HL-SOLID&FLUID	115,620.59	0.00	0.00	115,620.59
6190110	TRUCKING&HAUL OF EQP	56,530.79	58,375.25	0.00	114,906.04
6200130	CONSLT & PROJECT SVC	153,075.15	86,981.00	0.00	240,056.15
6230120	SAFETY SERVICES	47,923.22	3,160.00	0.00	51,083.22
6300270	SOLIDS CONTROL SRVCS	89,797.89	0.00	0.00	89,797.89
6310120	STIMULATION SERVICES	0.00	1,227,401.00	0.00	1,227,401.00
6310190	PROPPANT PURCHASE	0.00	1,031,442.00	0.00	1,031,442.00
6310200	CASING & TUBULAR SVC	137,023.20	0.00	0.00	137,023.20
6310250	CEMENTING SERVICES	185,000.00	0.00	0.00	185,000.00
6310280	DAYWORK COSTS	870,200.00	0.00	0.00	870,200.00
6310300	DIRECTIONAL SERVICES	370,823.39	0.00	0.00	370,823.39
6310310	DRILL BITS	132,370.46	0.00	0.00	132,370.46
6310330	DRILL&COMP FLUID&SVC	340,115.31	16,952.00	0.00	357,067.31
6310370	MOB & DEMOBILIZATION	45,000.00	0.00	0.00	45,000.00
6310380	OPEN HOLE EVALUATION	30,242.81	0.00	0.00	30,242.81
6310480	TSTNG-WELL, PL & OTH	0.00	134,710.00	0.00	134,710.00
6310600	MISC PUMPING SERVICE	0.00	52,469.00	0.00	52,469.00
6320100	EQPMNT SVC-SRF RNTL	196,578.27	218,792.00	0.00	415,370.27
6320110	EQUIP SVC - DOWNHOLE	110,269.94	35,286.00	0.00	145,555.94
6320160	WELDING SERVICES	3,256.92	0.00	0.00	3,256.92
6320190	WATER TRANSFER	0.00	95,616.00	0.00	95,616.00
6350100	CONSTRUCTION SVC	0.00	251,697.44	0.00	251,697.44



AFE # XX-158282.01

Well Name: ATLATL 11-10 FED COM 622H Cost Center Number: 1094776001 Legal Description: SEC 11 & 10-22S-27E

AFE Date: 8/1/2023 State: NM

County/Parish: **EDDY** 

Revision	l: []				
	Intangible	Drilling	Completion	Dry Hole	Total
Code	Description	Costs	Costs	Costs	Costs
6520100	LEGAL FEES	1,000.00	0.00	0.00	1,000.00
6550100	MISCS COSTS & SERVS	0.00	9,515.10	0.00	9,515.10
6550110	MISCELLANEOUS SVC	48,621.14	0.00	0.00	48,621.14
6550120	OTHER ROUSTABOUT SER	0.00	5,000.00	0.00	5,000.00
6630110	CAPITAL OVERHEAD	13,027.67	50,141.64	0.00	63,169.31
6740340	TAXES OTHER	0.00	33,200.52	0.00	33,200.52
	Total Intangibles	3,495,625.97	5,046,118.45	0.00	8,541,744.42
	Tangible	Drilling	Completion	Dry Hole	Total
Code	Description	Costs	Costs	Costs	Costs
6120110	I&C EQUIPMENT	0.00	135,890.84	0.00	135,890.84
6120120	MEASUREMENT EQUIP	0.00	41,815.45	0.00	41,815.45
6150110	LOG PERFORATG&WL EQP	0.00	11,250.00	0.00	11,250.00
6300150	SEPARATOR EQUIPMENT	0.00	391,228.06	0.00	391,228.06
6300220	STORAGE VESSEL&TANKS	0.00	96,915.00	0.00	96,915.00
6300230	PUMPS - SURFACE	0.00	24,711.51	0.00	24,711.51
	I				

0120120	WEASUKEWENT EQUIP	0.00	41,015.45	0.00	41,015.45
6150110	LOG PERFORATG&WL EQP	0.00	11,250.00	0.00	11,250.00
6300150	SEPARATOR EQUIPMENT	0.00	391,228.06	0.00	391,228.06
6300220	STORAGE VESSEL&TANKS	0.00	96,915.00	0.00	96,915.00
6300230	PUMPS - SURFACE	0.00	24,711.51	0.00	24,711.51
6310130	ARTIFICIAL LIFT EQP	0.00	30,000.00	0.00	30,000.00
6310150	CASG-COND&DRIVE PIPE	25,000.00	0.00	0.00	25,000.00
6310420	TUBING & COMPONENTS	0.00	137,521.00	0.00	137,521.00
6310460	WELLHEAD EQUIPMENT	35,000.00	169,752.00	0.00	204,752.00
6310530	SURFACE CASING	22,417.50	0.00	0.00	22,417.50
6310540	INTERMEDIATE CASING	108,123.00	0.00	0.00	108,123.00
6310550	PRODUCTION CASING	755,422.54	0.00	0.00	755,422.54
6310580	CASING COMPONENTS	40,478.84	0.00	0.00	40,478.84
6330100	PIPE,FIT,FLANG,CPLNG	0.00	400,148.53	0.00	400,148.53
	Total Tangibles	986,441.88	1,439,232.39	0.00	2,425,674.27
	-		•		

TOTAL ESTIMATED COST	4,482,067.85	6,485,350.84	0.00	10,967,418.69

# WORKING INTEREST OWNER APPROVAL **Company Name:** Signature: **Print Name:** Title: Date: Email:

Note: Please include/attach well requirement data with ballot.

# Exhibit A-4: Chronology of Contacts

Owner	Timeline of Contacts/Discussion
Featherstone Development Corporation	Devon and Featherstone are committed to a JOA form that has written approval from both parties.
COG Operating LLC / Concho Oil & Gas LLC	Devon and COG entities have been in discussions regarding entering into the Devon JOA form; as of 12/27/2023 email correspondence with COG, they are still reviewing the JOA and plan to execute the JOA in the near future. Devon is still open to JOA with COG entities once final feedback is received.
Magnum Hunter Production, Inc.	Devon and Magnum Hunter have been in discussions regarding entering into the Devon JOA form; as of 12/13/2023 phone and email correspondence, Magnum Hunter (Coterra) were discussing as a team and would get back to me soon regarding whether they wanted to commit to JOA or not. Devon is open to JOA, but needs final feedback from Magnum Hunter (Coterra).
Foran Oil Company	Initial well proposals, AFEs and terms to proposed Operating Agreement sent 10/25/2023. Email correspondence discussing Foran's interest and request for JOA 12/19/2023. Devon provided copy of JOA on 12/19/2023. Devon still open to JOA with Foran once final terms have been established.
The McDaniel Company,	Devon and The McDaniel Company, et al have been in discussions via email and call on 11/28/2023 and 12/1/2023. Mr. Gary Bond with Special Exploration LLC (SEC) is representing the three entities. Devon provided
MarJam Energy LLC, and Special Exploration LLC	interest update and offered to send form JOA for execution on 12/5. Have not heard from SEC, et al since as to whether or not they wish to sign. Devon still open to JOA, should parties wish to sign Devon's form.
Pozo Rico Partners I td	Devon and Pozo Rico have been in discussions regarding entering into the Devon JOA form; as of 12/12/2023 email correspondence, Devon provided the JOA for Pozo's execution. Devon still open to JOA should Pozo decide to sign IOA form
Sharbro Energy LLC	Devon and Sharbro Energy have been in discussions via email regarding entering into the Devon JOA form; as of 12/6/2023, Sharbro expressed interest in signing the JOA and plan to execute in the near future. Devon is still open to JOA with Sharbro should they wish to sign JOA form.
Mewbourne Oil Company	Initial well proposals, AFEs and terms to proposed Operating Agreement sent 10/25/2023. Email correspondence discussing MOC's interests on 10/31/2023. As of latest phone conversation on 12/11/2023, Mewbourne has not requested the form JOA. Devon is still open to JOA should MOC wish to sign JOA form.
Cody Energy Inc. and Tex-OK Energy Ltd. Partnership	10/25/2023 - Devon sent initial well proposal letter, AFEs and terms to the proposed Operating Agreement. I had email correspondence with Cody and Tex-OK on 11/27-11/29. As of latest correspondence on 11/29/2023, Tex-OK and Cody Energy did not request the form JOA to execute.
BK Exploration Corporation	10/25/2023 - Devon sent initial well proposal letter, AFEs and terms to the proposed Operating Agreement. I've been in talks with BK Exploration throughout November and December. Devon JOA form provided 12/14/2023 and haven't heard from BK since regarding whether or not they want to sign.
Ovintiv USA Inc.	10/25/2023 - Devon sent initial well proposal letter, AFEs and terms to the proposed Operating Agreement. Devon has been in conversations with Ovintiv via email on 11/2/2023 regarding Ovintiv's interest and ongoing title curative. Haven't heard from Ovintiv whether they want to sign JOA form since last email correspondence on 11/13/2023.
*Additional Owners	*The other owners in these Cases have been largely non-responsive, likely due to the very small nature of their ownership.



# **TAB 3**

Exhibit B: Self-Affirmed Statement of Joseph Dixon, Geologist

Exhibit B-1: Structure Map
Exhibit B-2: Gross Isochore
Exhibit B-3: Cross-Section
Exhibit B-4: Gun Barrel View

Exhibit B-5: Generalized Cross-Section

# STATE OF NEW MEXICO ENERGY, MINERALS AND NATURAL RESOURCES DEPARTMENT OIL CONSERVATION DIVISION

APPLICATION OF DEVON ENERGY PRODUCTION COMPANY, L.P., FOR COMPULSORY POOLING, EDDY COUNTY, NEW MEXICO.

Case Nos. 24078 & 24079

# SELF-AFFIRMED STATEMENT OF JOSEPH DIXON

Joseph Dixon, of lawful age and being first duly sworn, declares as follows:

- 1. My name is Joseph Dixon, and I am employed by Devon Energy Production Company, L.P. ("Devon") as a petroleum geologist.
- 2. I have testified previously by affidavit before the Oil Conservation Division ("Division") as an expert witness in petroleum geology. I hold a Bachelor's degree in Geology from Purdue University and a Master's degree in Geology from Oklahoma State University. I have been employed as a petroleum geologist with Devon since June 2013.
- 3. I am familiar with the application filed by Devon, and I have conducted a geologic study of the Wolfcamp formation underlying the subject area.
- 4. The initial targets for Devon's proposed Atlatl 11-10 wells in the sections of 11 and 10 of 22S-27E are the Wolfcamp XY Sands of the Wolfcamp formation.
- 5. **Devon Exhibit B-1** is structure map at the top of the Wolfcamp Formation, with subsea depths marked by contour intervals every 50 feet. I have outlined the proposed spacing units and identified the orientation of the initial wellbores. This exhibit shows that the top of the Wolfcamp formation is gently dipping to the east in this area. I do not observe any faulting, pinch



outs, or other geologic impediments to developing the targeted Wolfcamp interval with horizontal wells.

- 6. **Devon Exhibit B-2** is a gross isochore thickness map for the Wolfcamp XY formation with 20' contour interval. This exhibit shows that the reservoir interval targeted by Devon's development plan is of consistent thickness across the proposed unit.
- 7. **Devon Exhibit B-3** is a cross section for the Wolfcamp XY formation using the representative wells depicted on Exhibit B-2. Each well log contains gamma ray, resistivity, and porosity logs. The target interval for the initial wells are depicted on the exhibit. The cross-section demonstrates that the targeted interval is continuous across the proposed spacing units.
- 8. **Devon Exhibit B-4** is a gun barrel representation of the unit, and **Exhibit B-5** is a structural cross section built along the wellbore trajectory.
- 9. In my opinion, the West-East orientation of the proposed wells is the preferred orientation for horizontal well development in the targeted intervals in this area. The preferred well orientation in this area is West-East so that the wells run sub-perpendicular to the inferred orientation of the maximum horizontal stress. This lay down orientation will efficiently and effectively develop the subject acreage.
- 10. In my opinion, the granting of Devon's applications is in the best interest of conservation, the prevention of waste, and protection of correlative rights.
- 11. **Devon Exhibits B-1** to **B-5** were either prepared by me or compiled under my direction and supervision.
  - 12. I conclude from the attached exhibits that:
    - a. The horizontal spacing and proration unit is justified from a geologic standpoint.

Signature page of Self-Affirmed Statement of Joseph Dixon:

I understand that this Self-Affirmed Statement will be used as written testimony before the Division in Case Nos. 24078 and 24079 and affirm that my testimony herein is true and correct, to the best of my knowledge and belief and made under penalty of perjury under the laws of the State of New Mexico.

Joseph Dixon

Date Signed

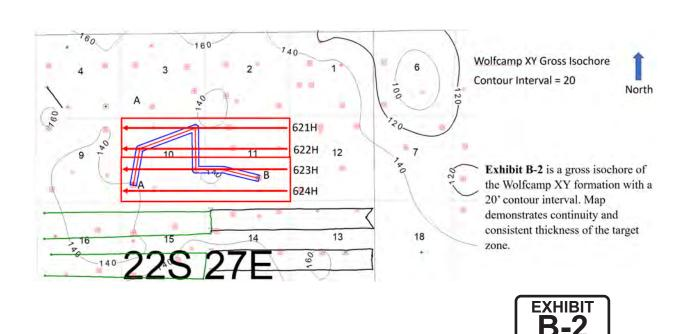
Signature page of Self-Affirmed Statement of Joseph Dixon:

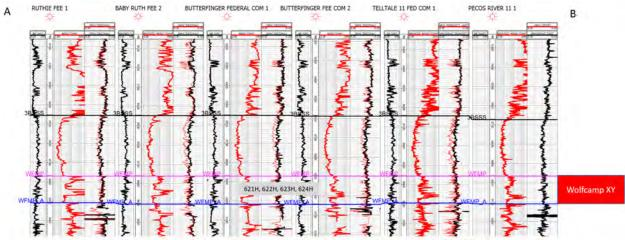
I understand that this Self-Affirmed Statement will be used as written testimony before the Division in Case Nos. 24078 and 24079 and affirm that my testimony herein is true and correct, to the best of my knowledge and belief and made under penalty of perjury under the laws of the State of New Mexico.

Joseph Dixon		
Date Signed		



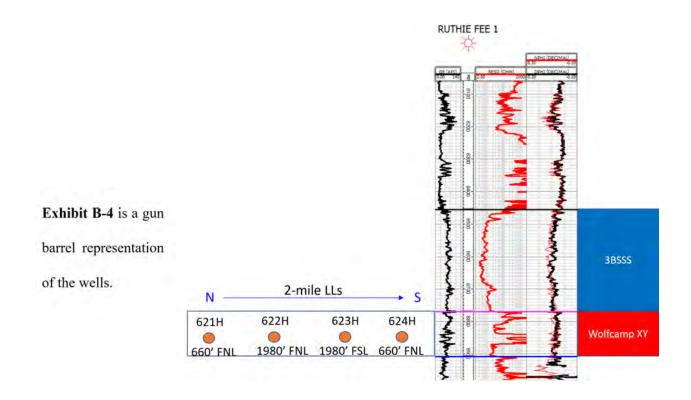
B-1





**Exhibit B-3** Cross-section A to B. Stratigraphic cross-section hung on top of Wolfcamp. Target interval indicated by well numbers.







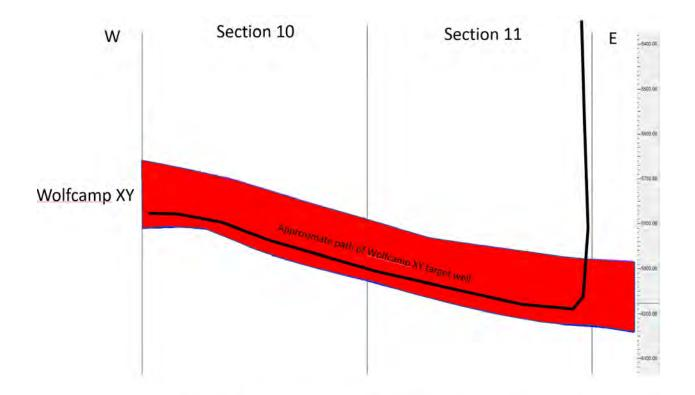


Exhibit B-5 is a cross section with approximate well trajectory.



# **TAB 4**

Exhibit C: Self-Affirmed Statement of Notice, Darin C. Savage

Exhibit C-1: Notice Letters Exhibit C-2: Mailing List Exhibit C-3: Affidavit of Publication

# STATE OF NEW MEXICO ENERGY, MINERALS AND NATURAL RESOURCES DEPARTMENT OIL CONSERVATION DIVISION

APPLICATION OF DEVON ENERGY PRODUCTION COMPANY, L.P. FOR COMPULSORY POOLING, EDDY COUNTY, NEW MEXICO

Case No. 24078

# **SELF-AFFIRMED STATEMENT OF NOTICE**

I, Darin C. Savage, attorney and authorized representative of Devon Energy Production Company, L.P. ("Devon"), the Applicant herein, being first duly sworn, upon oath, states the following:

- 1. Notice of the applications and hearing in the above-reference cases was timely sent by certified mail, return receipt requested, through the United States Postal Service on December 14, 2023, to all uncommitted mineral owners sought to be pooled in this proceeding. *See* Exhibit C-2, attached hereto. Copies of notice letters and evidence of mailing to parties are attached hereto as Exhibits C-1 and C-2.
- 2. Notice was sent to the Carlsbad Current Argus, a newspaper of general circulation in Eddy County, New Mexico, and timely published in said newspaper on December 19, 2023. *See* Exhibit C-3.

[Signature page follows]



Signature page of Self-Affirmed Statement of Darin C. Savage:

I understand that this Self-Affirmed Statement will be used as written testimony before the Division in Case No. 24078 and affirm that my testimony herein is true and correct, to the best of my knowledge and belief and made under penalty of perjury under the laws of the State of New Mexico.

Darin Savage

Date Signed

# ABADIE I SCHILL PC



Colorado New Mexico
Louisiana Texas
Nebraska Kansas
Montana Wyoming
Oklahoma California
North Dakota

December 14, 2023

VIA CERTIFIED MAIL RETURN RECEIPT REQUESTED

TO: ALL INTEREST OWNERS SUBJECT TO POOLING PROCEEDINGS

Re: Application of Devon Energy Production Company, L.P.,

for compulsory pooling, Eddy County, New Mexico

<u>Atlatl 11-10 Fed Com 621H Well</u> (Case No. 24078)

<u>Atlatl 11-10 Fed Com 622H Well</u> (Case No. 24078)

Case No. 24078:

Dear Interest Owner:

This letter is to advise you that Devon Energy Production Company, L.P. ("Devon"), has filed the enclosed application, Case No. 24078, with the New Mexico Oil Conservation Division ("Division") for the compulsory pooling of units in the Wolfcamp formation.

In Case No. 24078, Devon seeks to pool the Wolfcamp formation underlying the N/2 of Sections 11 and 10, Township 22 South, Range 27 East, NMPM, Eddy County, New Mexico, a standard unit encompassing 640.00 acres, more or less, dedicated to the above-referenced 621H and 622H Wells.

A hearing has been requested before a Division Examiner on January 4, 2024, and the status of the hearing can be monitored through the Division's website. Division hearings will commence at 8:15 a.m., in Pecos Hall at the Oil Conservation Division's Santa Fe Offices located at 1220 South Saint Francis Drive, Santa Fe, New Mexico 87505. If so desired, you can attend the hearing in person at Pecos Hall or you can attend virtually through remote online access. For information about attending by remote access and reviewing the status of the case, you can visit the Division's website at:

abadieschill.com

214 McKenzie Street, Santa Fe, New Mexico, 87501

O: 970.385.4401 • F: 970.385.4901



https://www.emnrd.nm.gov/ocd/hearing-info/ or call (505) 476-3441. It is recommended that you check with the Division to determine the best option for attendance.

You are being notified as a working interest owner (subject to title examination) and are not required to attend this hearing, but as an owner of an interest that may be affected by this application, you may appear and present testimony. Failure to appear at that time and become a party of record will preclude you from challenging the matter at a later date.

Parties appearing in cases are required by Division Rule 19.15.4.13.B NMAC to file a Prehearing Statement at least four business days in advance of a scheduled hearing, but in no event later than 5 p.m. mountain time on the Thursday preceding the scheduled hearing date. This statement must be filed at the Division's Santa Fe office at the above specified address and should include: The names of the parties and their attorneys; a concise statement of the case; the names of all witnesses the party will call to testify at the hearing; the approximate time the party will need to present its case; and identification of any procedural matters that are to be resolved prior to the hearing.

If you have any questions about this matter, please contact Jake Nourse at (405) 228-2856 or at Jake.Nourse@dvn.com.

Sincerely,

Darin C. Savage

Attorney for Devon Energy Production Company, L.P.

# ABADIE I SCHILL PC



Colorado New Mexico
Louisiana Texas
Nebraska Kansas
Montana Wyoming
Oklahoma California
North Dakota

December 14, 2023

VIA CERTIFIED MAIL RETURN RECEIPT REQUESTED

TO: ALL INTEREST OWNERS SUBJECT TO POOLING PROCEEDINGS

Re: Application of Devon Energy Production Company, L.P.,

for compulsory pooling, Eddy County, New Mexico
Atlatl 11-10 Fed Com 621H Well (Case No. 24078)
Atlatl 11-10 Fed Com 622H Well (Case No. 24078)

Case No. 24078:

### Dear Interest Owner:

This letter is to advise you that Devon Energy Production Company, L.P. ("Devon"), has filed the enclosed application, Case No. 24078, with the New Mexico Oil Conservation Division ("Division") for the compulsory pooling of units in the Wolfcamp formation.

In Case No. 24078, Devon seeks to pool the Wolfcamp formation underlying the N/2 of Sections 11 and 10, Township 22 South, Range 27 East, NMPM, Eddy County, New Mexico, a standard unit encompassing 640.00 acres, more or less, dedicated to the above-referenced 621H and 622H Wells.

A hearing has been requested before a Division Examiner on January 4, 2024, and the status of the hearing can be monitored through the Division's website. Division hearings will commence at 8:15 a.m., in Pecos Hall at the Oil Conservation Division's Santa Fe Offices located at 1220 South Saint Francis Drive, Santa Fe, New Mexico 87505. If so desired, you can attend the hearing in person at Pecos Hall or you can attend virtually through remote online access. For information about attending by remote access and reviewing the status of the case, you can visit the Division's website at:

abadieschill.com

https://www.emnrd.nm.gov/ocd/hearing-info/ or call (505) 476-3441. It is recommended that you check with the Division to determine the best option for attendance.

You are being notified as an owner of Record Title, not a Working Interest owner with operating rights, and are not required to attend this hearing, but as an owner of an interest that may be affected by this application, you may appear and present testimony. Failure to appear at that time and become a party of record will preclude you from challenging the matter at a later date.

Parties appearing in cases are required by Division Rule 19.15.4.13.B NMAC to file a Prehearing Statement at least four business days in advance of a scheduled hearing, but in no event later than 5 p.m. mountain time on the Thursday preceding the scheduled hearing date. This statement must be filed at the Division's Santa Fe office at the above specified address and should include: The names of the parties and their attorneys; a concise statement of the case; the names of all witnesses the party will call to testify at the hearing; the approximate time the party will need to present its case; and identification of any procedural matters that are to be resolved prior to the hearing.

If you have any questions about this matter, please contact Jake Nourse at (405) 228-2856 or at Jake.Nourse@dvn.com.

Sincerely,

Darin C. Savage

Attorney for Devon Energy Production Company, L.P.

# ABADIE I SCHILL PC



Colorado New Mexico
Louisiana Texas
Nebraska Kansas
Montana Wyoming
Oklahoma California
North Dakota

December 14, 2023

VIA CERTIFIED MAIL RETURN RECEIPT REQUESTED

TO: ALL INTEREST OWNERS SUBJECT TO POOLING PROCEEDINGS

Re: Application of Devon Energy Production Company, L.P.,

for compulsory pooling, Eddy County, New Mexico
Atlatl 11-10 Fed Com 621H Well (Case No. 24078)
Atlatl 11-10 Fed Com 622H Well (Case No. 24078)

Case No. 24078:

Dear Interest Owner:

This letter is to advise you that Devon Energy Production Company, L.P. ("Devon"), has filed the enclosed application, Case No. 24078, with the New Mexico Oil Conservation Division ("Division") for the compulsory pooling of units in the Wolfcamp formation.

In Case No. 24078, Devon seeks to pool the Wolfcamp formation underlying the N/2 of Sections 11 and 10, Township 22 South, Range 27 East, NMPM, Eddy County, New Mexico, a standard unit encompassing 640.00 acres, more or less, dedicated to the above-referenced 621H and 622H Wells.

A hearing has been requested before a Division Examiner on January 4, 2024, and the status of the hearing can be monitored through the Division's website. Division hearings will commence at 8:15 a.m., in Pecos Hall at the Oil Conservation Division's Santa Fe Offices located at 1220 South Saint Francis Drive, Santa Fe, New Mexico 87505. If so desired, you can attend the hearing in person at Pecos Hall or you can attend virtually through remote online access. For information about attending by remote access and reviewing the status of the case, you can visit the Division's website at:

abadieschill.com

https://www.emnrd.nm.gov/ocd/hearing-info/ or call (505) 476-3441. It is recommended that you check with the Division to determine the best option for attendance.

You are being notified as an overriding royalty interest owner and are not required to attend this hearing, but as an owner of an interest that may be affected by this application, you may appear and present testimony. Failure to appear at that time and become a party of record will preclude you from challenging the matter at a later date.

Parties appearing in cases are required by Division Rule 19.15.4.13.B NMAC to file a Prehearing Statement at least four business days in advance of a scheduled hearing, but in no event later than 5 p.m. mountain time on the Thursday preceding the scheduled hearing date. This statement must be filed at the Division's Santa Fe office at the above specified address and should include: The names of the parties and their attorneys; a concise statement of the case; the names of all witnesses the party will call to testify at the hearing; the approximate time the party will need to present its case; and identification of any procedural matters that are to be resolved prior to the hearing.

If you have any questions about this matter, please contact Jake Nourse at (405) 228-2856 or at Jake.Nourse@dvn.com.

Sincerely,

Darin C. Savage

Attorney for Devon Energy Production Company, L.P.

			Mail Activity Report - CertifiedPro.net Mailed from 12/11/2023 to 12/18/2023 User Name: abadieschill Generated: 12/29/2023 5:38:06 AM							
USPS Article Number	Date Mailed RI		Name 2	Address 1	Address 2 Address 3	3 City	State	Zip	Mailing Status	s Service Options
9314869904300115168798	12/14/2023 RI			620 E. GREENEST.		CARLSBAD	Σ	88220	Delivered	Return Receipt - Electronic, Certified Mail
9314869904300115168804	12/14/2023 WI	// Becky Ann Turner		P O BOX 421356		DELRIO	ž i	78842	Delivered	Return Receipt - Electronic, Certified Mail
9314869904300113168811				DO BOX 52098		THISA	≤ ≥	74152-0098		Return Receipt - Electronic, Certified Mail
9314869904300115168835				PO BOX 3010		CODY	×	82414		Return Receipt - Electronic, Certified Mail
9314869904300115168842				600 W ILLINOIS AVE		MIDLAND	¥	79701	Delivered	Return Receipt - Electronic, Certified Mail
9314869904300115168859				600 W ILLINOIS AVE		MIDLAND	¥	79701	Delivered	Return Receipt - Electronic, Certified Mail
9314869904300115168866	12/14/2023 WI		Rep's of the Estate of David J. Sorenson, deceased	POBOX 1453		ROSWELL	Σ×	88201	Delivered	Return Receipt - Electronic, Certified Mail
9314869904300115168880		VI Featherstone Development Corporation	Davis Jr., deceased	P O BOX 429		ROSWELL	Σ	88202	Delivered	Return Receipt - Electronic, Certified Mail
9314869904300115168897				100 ROYAL WAY DR	APT 10A	DELRIO	¥	78840	Undelivered	Return Receipt - Electronic, Certified Mail
9314869904300115168903				2017 QUAIL HOLLOW RUN		CARLSBAD	Σ	88220	Delivered	Return Receipt - Electronic, Certified Mail
9314869904300115168910				P O BOX 2253		HOBBS	Σ,	88241	Undelivered	Return Receipt - Electronic, Certified Mail
9314869904300115168927	12/14/2023 WI 12/14/2023 RT	WI Madaax Family Enterprises LLC RT/WI Maenum Hunter Production Inc	ATTN: LAND DEPT	229 KOBLEDO VERDE 6001 DEAUVILLE BLVD		MIDLAND	<u>×</u> ×	78737	Delivered	Return Receipt - Electronic, Certified Mail Return Receipt - Electronic, Certified Mail
9314869904300115168941				990 TOWN & COUNTRY BLVD		HOUSTON	¥	77024	Delivered	Return Receipt - Electronic, Certified Mail
9314869904300115168958				10440 N. CENTRAL EXPRESSWAY	SUITE 1010	DALLAS	¥	75231	Delivered	Return Receipt - Electronic, Certified Mail
9314869904300115168965				P O BOX 1278	000	STEELEY LAKE	ξi	59868	Delivered	Return Receipt - Electronic, Certified Mail
9314869904300115168972	12/14/2023 WI	VI Mewbourne Oil Company VI Nona Snow d/h/a Gene Snow Operating		500 WEST LEXAS AVENUE 6300 MIDWAY BD	SUILE 1020	MIDLAND	≚ ≱	76117	Delivered	Return Receipt - Electronic, Certified Mail Return Receipt - Electronic Certified Mail
9314869904300115168996				39237 N. ACADIA WAY		ANTHEM	ΑZ	82086	Delivered	Return Receipt - Electronic, Certified Mail
9314869904300115169009			ATTN: LAND DEPT	4 WATERWAY SQUARE PLACE		THEWOODLANDS	¥	77380	Delivered	Return Receipt - Electronic, Certified Mail
9314869904300115169016			ATTN: Chris Carlton	5400 LYNDON B JOHNSON FWY	!	DALLAS	¥	75240	Delivered	Return Receipt - Electronic, Certified Mail
9314869904300115169023	12/14/2023 WI	// Peggy Runyan		1950 S A W GRIMES BLVD	APT 102	ROUND ROCK	¥ }	78664	Delivered	Return Receipt - Electronic, Certified Mail
9314869904300115169030				P O BOX 429		ROSWELL	ξ Σ	88202	Delivered	Return Receipt - Electronic, Certified Mail
9314869904300115169054				15814 CHAMPION FOREST DR PMB 250		SPRING	¥	77379	Undelivered	Return Receipt - Electronic, Certified Mail
9314869904300115169061			ATTN: LAND DEPT	P O BOX 840		ARTESIA	Σ	88211	Delivered	Return Receipt - Electronic, Certified Mail
9314869904300115169078				PO BOX 3 69		STILLWATER	δi	74076-0369	Delivered	Return Receipt - Electronic, Certified Mail
9314869904300115169085	12/14/2023 WI	VI NM Ventures LLC		400 BUCKEYE TRIL POX 36		AUSTIN	¥ }	78746-4424	Undelivered	Return Receipt - Electronic, Certified Mail
9314869904300115169108				POBOX 22		NEWCASTLE	<u> </u>	76372	Undelivered	Return Receipt - Electronic, Certified Mail
9314869904300115169115			ATTN: LAND DEPT	P O BOX 3010		CODY	۸×	82414	Delivered	Return Receipt - Electronic, Certified Mail
9314869904300115169122		Ь		12900 PRESTON ROAD	SUITE 415	DALLAS	¥ i	75230	Delivered	Return Receipt - Electronic, Certified Mail
9314869904300115169139	12/14/2023 WI	// Unknown Trustee of the Jerry M. Stone	Revocable Trust dated July 29, 2003	PO BOX 421356		DELRIO	<u> </u>	78842	Delivered	Return Receipt - Electronic, Certified Mail
9314869904300115169153			revocable if ust dated July 29, 2003 Family Living Trust	II PEPPERLANE 62 10 DEL NORTELANE		DALLAS	<u> </u>	75225-2805	Delivered	Return Receipt - Electronic, Certified Mail
9314869904300115169160			Ruppert Trust	P O BOX 840738		DALLAS	ž	75284	Delivered	Return Receipt - Electronic, Certified Mail
9314869904300115169177				P O BOX 840738		DALLAS	¥	75284	Delivered	Return Receipt - Electronic, Certified Mail
9314869904300115169184	12/14/2023 WI		ATTN: LAND DEPT	13231 CHAMPION FOREST DR	SUITE 401	HOUSTON	¥ }	77069	Forwarded	Return Receipt - Electronic, Certified Mail
9314869904300115169191		VI Williamson Enterprises	Dee Williamson and Paulette Williamson Trust	1402 ST. TROPEZ LANE 1402 ST. TROPEZ LANE	ATTN: LAND E	ARLINGTON	<u> </u>	76013	Delivered	Return Receipt - Electronic, Certified Mail
9314869904300115169214				PO BOX 1091		ARTESIA	Σ	88211	Delivered	Return Receipt - Electronic, Certified Mail
9314869904300115169221				1111 BAGBY STREET	SKY LOBBY 2	HOUSTON	¥.	77002		Return Receipt - Electronic, Certified Mail
9314869904300115169238	12/14/2023 OF	ORRI - Alyson Jan McMinn U/A July 23, 2009		PO BOX 5055		SANTAFE	Σ <u>2</u>	87502-5055	Delivered	Return Receipt - Electronic, Certified Mail
9314869904300115169252				SZBLGS ITES 201 MAIN ST	STE 2750	FORT WORTH	<u> </u>	76102	Delivered	Return Receipt - Electronic, Certified Mail
9314869904300115169269				4815 VISTA DEL OSO CT NE		ALBUQUERQUE	Σ	87109-2558	Delivered	Return Receipt - Electronic, Certified Mail
9314869904300115169276				PO BOX 844857		OKLAHOMA CITY	ŏ	73102	Undelivered	Return Receipt - Electronic, Certified Mail
9314869904300115169283	12/14/2023 OF	ORRI Estates of Edwina E. Heiser and	A.J. Heiser, deceased	12706 E. Exposition Ave, Apt A		Aurora	8 8	80012-2334	Undelivered - Fc	Fc Return Receipt - Electronic, Certified Mail
9314869904300113189290				13428 CHALN FILLING	SUITE 2750	FORT WORTH	5 2	76102	Delivered	Return Receipt - Electronic, Certified Mail
9314869904300115169313				201 MAIN ST	SUITE 2750	FORT WORTH	<u> </u>	76102	Delivered	Return Receipt - Electronic, Certified Mail
9314869904300115169320				201 MAIN ST	SUITE 2750	FORT WORTH	ř	76102	Delivered	Return Receipt - Electronic, Certified Mail
9314869904300115169337				201 MAIN ST	SUITE 2750	FORT WORTH	¥	76102	Delivered	Return Receipt - Electronic, Certified Mail
9314869904300115169344				4210 S BELLAIRE CIR		ENGL EWOOD	0 i	80113	Delivered	Return Receipt - Electronic, Certified Mail
9314869904300115169351		ORRI SRBI I BPEOR NM LLC		201 MAIN ST	SUITE 2750	FORT WORTH	× ;	76102	Delivered	Return Receipt - Electronic, Certified Mail
9314869904300115169355	12/14/2023 OF	ORRI JABBEON MINITEC		ZOI IMAIN SI PO BOX 3066	SUITE 2/50	OCAL A	<u>≺</u>	34478	Undelivered	Return Receipt - Electronic, Certified Mail Return Receipt - Electronic, Certified Mail
9314869904300115169382				201 MAIN ST	SUITE 2750	FORT WORTH		76102	Delivered	Return Receipt - Electronic, Certified Mail
9314869904300115169399				2901 OAKHURSTAVE		AUSTIN	¥	78703	Delivered	Return Receipt - Electronic, Certified Mail
9314869904300115169405		ORRI William Winfield Scott	* F C C C F C C C C C C C C C C C C C C	3000 WILLOWOOD CIRCLE		AUSTIN	¥ ;	78703	Delivered	Return Receipt - Electronic, Certified Mail
301400000000000000000000000000000000000	12/14/2023 OF	WANT WITHER SHILLIF AYRE JI, HUSCEE OF THE	rayne Lifetine it ust Agint uateu 11/7, 1974	2000 EIMESTALL #31.		Niversity	5	TOC76	na lani	הפנטון הפרפוף בו בכנו סוור, כפו נוויכט יזימיו





Dear Covius Document Services:

The following is in response to your request for proof of delivery on your item with the tracking number: 9314 8699 0430 0115 1694 12.

Item Details

Status: Delivered, Front Desk/Reception/Mail Room

Status Date / Time: December 18, 2023, 12:52 p.m.

**Location:** RIVERSIDE, CA 92501

Postal Product: First-Class Mail<sup>®</sup>
Extra Services: Certified Mail<sup>™</sup>

Return Receipt Electronic

Recipient Name: Winfield Smith Payne Jr Trustee of the Payne Li

Shipment Details

Weight: 2.0oz

**Destination Delivery Address** 

Street Address: 3600 LIME ST STE 311
City, State ZIP Code: RIVERSIDE, CA 92501-0914

Recipient Signature

Signature of Recipient:

Address of Recipient:

Note: Scanned image may reflect a different destination address due to Intended Recipient's delivery instructions on file.

Thank you for selecting the United States Postal Service® for your mailing needs. If you require additional assistance, please contact your local Post Office™ or a Postal representative at 1-800-222-1811.

Sincerely, United States Postal Service® 475 L'Enfant Plaza SW Washington, D.C. 20260-0004

Information in this section provided by Covius Document Services, LLC.



**Dear Covius Document Services:** 

The following is in response to your request for proof of delivery on your item with the tracking number: **9314 8699 0430 0115 1694 05**.

Item Details

Status: Delivered, Left with Individual Status Date / Time: December 18, 2023, 12:42 p.m.

Location:AUSTIN, TX 78703Postal Product:First-Class Mail®Extra Services:Certified Mail™

Return Receipt Electronic

Recipient Name: William Winfield Scott

Shipment Details

Weight: 2.0oz

**Destination Delivery Address** 

Street Address: 3000 WILLOWOOD CIR
City, State ZIP Code: AUSTIN, TX 78703-1056

Recipient Signature

Signature of Recipient:

Address of Recipient:

Note: Scanned image may reflect a different destination address due to Intended Recipient's delivery instructions on file.

3050 COS

Thank you for selecting the United States Postal Service® for your mailing needs. If you require additional assistance, please contact your local Post Office™ or a Postal representative at 1-800-222-1811.

50~7

Sincerely, United States Postal Service® 475 L'Enfant Plaza SW Washington, D.C. 20260-0004

Information in this section provided by Covius Document Services, LLC.



**Dear Covius Document Services:** 

The following is in response to your request for proof of delivery on your item with the tracking number: **9314 8699 0430 0115 1693 99**.

Item Details

**Status:** Delivered to Agent for Final Delivery

Status Date / Time: December 18, 2023, 12:13 p.m.

Location:AUSTIN, TX 78703Postal Product:First-Class Mail®Extra Services:Certified Mail™

Return Receipt Electronic

Recipient Name: Wallace H Scott III

Shipment Details

Weight: 2.0oz

Recipient Signature

Signature of Recipient: (Authorized Agent)

Address of Recipient:

Note: Scanned image may reflect a different destination address due to Intended Recipient's delivery instructions on file.

Thank you for selecting the United States Postal Service® for your mailing needs. If you require additional assistance, please contact your local Post Office™ or a Postal representative at 1-800-222-1811.

Sincerely, United States Postal Service® 475 L'Enfant Plaza SW Washington, D.C. 20260-0004

Information in this section provided by Covius Document Services, LLC.



**Dear Covius Document Services:** 

The following is in response to your request for proof of delivery on your item with the tracking number: 9314 8699 0430 0115 1693 82.

Item Details

Status:Delivered, Left with IndividualStatus Date / Time:December 18, 2023, 01:17 p.m.Location:FORT WORTH, TX 76102

Postal Product: First-Class Mail<sup>®</sup>
Extra Services: Certified Mail<sup>™</sup>

Return Receipt Electronic

Recipient Name: Thru Line BPEOR NM LLC

Shipment Details

Weight: 2.0oz

**Destination Delivery Address** 

Street Address: 201 MAIN ST STE 2750

City, State ZIP Code: FORT WORTH, TX 76102-3103

Recipient Signature

Signature of Recipient:

Address of Recipient:

Note: Scanned image may reflect a different destination address due to Intended Recipient's delivery instructions on file.

Thank you for selecting the United States Postal Service® for your mailing needs. If you require additional assistance, please contact your local Post Office™ or a Postal representative at 1-800-222-1811.

Sincerely, United States Postal Service® 475 L'Enfant Plaza SW Washington, D.C. 20260-0004

Information in this section provided by Covius Document Services, LLC.



**Dear Covius Document Services:** 

The following is in response to your request for proof of delivery on your item with the tracking number: 9314 8699 0430 0115 1693 68.

# Item Details

Status:Delivered, Left with IndividualStatus Date / Time:December 18, 2023, 01:17 p.m.Location:FORT WORTH, TX 76102

Postal Product: First-Class Mail<sup>®</sup>
Extra Services: Certified Mail<sup>™</sup>

Return Receipt Electronic

Recipient Name: SRBI II BPEOR NM LLC

Shipment Details

Weight: 2.0oz

**Destination Delivery Address** 

Street Address: 201 MAIN ST STE 2750

City, State ZIP Code: FORT WORTH, TX 76102-3103

# Recipient Signature

Signature of Recipient:

Address of Recipient:

201 Main BAS,

Note: Scanned image may reflect a different destination address due to Intended Recipient's delivery instructions on file.

Thank you for selecting the United States Postal Service® for your mailing needs. If you require additional assistance, please contact your local Post Office™ or a Postal representative at 1-800-222-1811.

Sincerely, United States Postal Service® 475 L'Enfant Plaza SW Washington, D.C. 20260-0004

Information in this section provided by Covius Document Services, LLC.



Dear Covius Document Services:

The following is in response to your request for proof of delivery on your item with the tracking number: 9314 8699 0430 0115 1693 51.

Item Details

Status:Delivered, Left with IndividualStatus Date / Time:December 18, 2023, 01:17 p.m.Location:FORT WORTH, TX 76102

Postal Product: First-Class Mail®
Extra Services: Certified Mail™

Return Receipt Electronic

Recipient Name: SRBI I BPEOR NM LLC

Shipment Details

Weight: 2.0oz

**Destination Delivery Address** 

Street Address: 201 MAIN ST STE 2750

City, State ZIP Code: FORT WORTH, TX 76102-3103

Recipient Signature

Signature of Recipient:

Address of Recipient:

THOMAS, PURKEN

QUI MIN BAS,

Note: Scanned image may reflect a different destination address due to Intended Recipient's delivery instructions on file.

Thank you for selecting the United States Postal Service® for your mailing needs. If you require additional assistance, please contact your local Post Office™ or a Postal representative at 1-800-222-1811.

Sincerely, United States Postal Service® 475 L'Enfant Plaza SW Washington, D.C. 20260-0004

Information in this section provided by Covius Document Services, LLC.



**Dear Covius Document Services:** 

The following is in response to your request for proof of delivery on your item with the tracking number: 9314 8699 0430 0115 1693 44.

Item Details

Status:Delivered, Left with IndividualStatus Date / Time:December 18, 2023, 04:55 p.m.Location:ENGLEWOOD, CO 80113

Postal Product: First-Class Mail®
Extra Services: Certified Mail™

Return Receipt Electronic

Recipient Name: McElroy Minerals LLC

Shipment Details

Weight: 2.0oz

**Destination Delivery Address** 

Street Address: 4210 S BELLAIRE CIR

City, State ZIP Code: ENGLEWOOD, CO 80113-5052

Recipient Signature

Signature of Recipient:

Address of Recipient:

Note: Scanned image may reflect a different destination address due to Intended Recipient's delivery instructions on file.

Thank you for selecting the United States Postal Service® for your mailing needs. If you require additional assistance, please contact your local Post Office™ or a Postal representative at 1-800-222-1811.

Sincerely, United States Postal Service® 475 L'Enfant Plaza SW Washington, D.C. 20260-0004

Information in this section provided by Covius Document Services, LLC.



**Dear Covius Document Services:** 

The following is in response to your request for proof of delivery on your item with the tracking number: 9314 8699 0430 0115 1693 37.

Item Details

Status:Delivered, Left with IndividualStatus Date / Time:December 18, 2023, 01:18 p.m.Location:FORT WORTH, TX 76102

Postal Product: First-Class Mail<sup>®</sup>
Extra Services: Certified Mail<sup>™</sup>

Return Receipt Electronic

Recipient Name: LMBI II BPEOR NM LLC

Shipment Details

Weight: 2.0oz

**Destination Delivery Address** 

Street Address: 201 MAIN ST STE 2750

City, State ZIP Code: FORT WORTH, TX 76102-3103

Recipient Signature

Signature of Recipient:

Address of Recipient:

tion address due to Intended Recipient's delivery instructions on file

Note: Scanned image may reflect a different destination address due to Intended Recipient's delivery instructions on file.

Thank you for selecting the United States Postal Service® for your mailing needs. If you require additional assistance, please contact your local Post Office™ or a Postal representative at 1-800-222-1811.

Sincerely, United States Postal Service® 475 L'Enfant Plaza SW Washington, D.C. 20260-0004

Information in this section provided by Covius Document Services, LLC.



Dear Covius Document Services:

The following is in response to your request for proof of delivery on your item with the tracking number: **9314 8699 0430 0115 1693 20**.

# Item Details

Status:Delivered, Left with IndividualStatus Date / Time:December 18, 2023, 02:26 p.m.Location:FORT WORTH, TX 76102

Postal Product: First-Class Mail<sup>®</sup>
Extra Services: Certified Mail<sup>™</sup>

Return Receipt Electronic

Recipient Name: LMBI I BPEOR NM LLC

Shipment Details

Weight: 2.0oz

**Destination Delivery Address** 

Street Address: 201 MAIN ST STE 2750

City, State ZIP Code: FORT WORTH, TX 76102-3103

# Recipient Signature

Signature of Recipient:

Address of Recipient:

THOMAS, DUCKEN

QUI MIN BAS

Note: Scanned image may reflect a different destination address due to Intended Recipient's delivery instructions on file.

Thank you for selecting the United States Postal Service® for your mailing needs. If you require additional assistance, please contact your local Post Office™ or a Postal representative at 1-800-222-1811.

Sincerely, United States Postal Service® 475 L'Enfant Plaza SW Washington, D.C. 20260-0004

Information in this section provided by Covius Document Services, LLC.



**Dear Covius Document Services:** 

The following is in response to your request for proof of delivery on your item with the tracking number: 9314 8699 0430 0115 1693 13.

Item Details

Status:Delivered, Left with IndividualStatus Date / Time:December 18, 2023, 01:18 p.m.Location:FORT WORTH, TX 76102

Postal Product: First-Class Mail® Extra Services: Certified Mail™

Return Receipt Electronic

Recipient Name: Keystone RMB BPEOR NM LLC

Shipment Details

Weight: 2.0oz

**Destination Delivery Address** 

Street Address: 201 MAIN ST STE 2750

City, State ZIP Code: FORT WORTH, TX 76102-3103

Recipient Signature

Signature of Recipient:

Address of Recipient:

201 Min. BAS

Note: Scanned image may reflect a different destination address due to Intended Recipient's delivery instructions on file.

Thank you for selecting the United States Postal Service® for your mailing needs. If you require additional assistance, please contact your local Post Office™ or a Postal representative at 1-800-222-1811.

Sincerely, United States Postal Service® 475 L'Enfant Plaza SW Washington, D.C. 20260-0004

Information in this section provided by Covius Document Services, LLC.



**Dear Covius Document Services:** 

The following is in response to your request for proof of delivery on your item with the tracking number: **9314 8699 0430 0115 1693 06**.

Item Details

Status:Delivered, Left with IndividualStatus Date / Time:December 18, 2023, 01:17 p.m.Location:FORT WORTH, TX 76102

Postal Product: First-Class Mail®
Extra Services: Certified Mail™

Return Receipt Electronic

Recipient Name: Keystone CTAM BPEOR NM LLC

Shipment Details

Weight: 2.0oz

**Destination Delivery Address** 

Street Address: 201 MAIN ST STE 2750

City, State ZIP Code: FORT WORTH, TX 76102-3103

Recipient Signature

Signature of Recipient:

Address of Recipient:

201 Main BAS,

Note: Scanned image may reflect a different destination address due to Intended Recipient's delivery instructions on file.

Thank you for selecting the United States Postal Service® for your mailing needs. If you require additional assistance, please contact your local Post Office™ or a Postal representative at 1-800-222-1811.

Sincerely, United States Postal Service® 475 L'Enfant Plaza SW Washington, D.C. 20260-0004

Information in this section provided by Covius Document Services, LLC.



**Dear Covius Document Services:** 

The following is in response to your request for proof of delivery on your item with the tracking number: **9314 8699 0430 0115 1692 90**.

Item Details

Status: Delivered, Individual Picked Up at Post Office

Status Date / Time: December 20, 2023, 11:26 a.m.
Location: HEALDSBURG, CA 95448

Postal Product: First-Class Mail<sup>®</sup>
Extra Services: Certified Mail<sup>™</sup>

Return Receipt Electronic

Recipient Name: H T Hilliard as separate property

Shipment Details

Weight: 2.0oz

**Destination Delivery Address** 

Street Address: 13426 CHALK HILL RD

City, State ZIP Code: HEALDSBURG, CA 95448-9043

Recipient Signature

Signature of Recipient:

13426 CHALK HILL RD

Address of Recipient:

Note: Scanned image may reflect a different destination address due to Intended Recipient's delivery instructions on file.

Thank you for selecting the United States Postal Service® for your mailing needs. If you require additional assistance, please contact your local Post Office™ or a Postal representative at 1-800-222-1811.

Sincerely, United States Postal Service® 475 L'Enfant Plaza SW Washington, D.C. 20260-0004

Information in this section provided by Covius Document Services, LLC.



**Dear Covius Document Services:** 

The following is in response to your request for proof of delivery on your item with the tracking number: **9314 8699 0430 0115 1692 69**.

#### Item Details

Status:Delivered, Left with IndividualStatus Date / Time:December 16, 2023, 12:55 p.m.Location:ALBUQUERQUE, NM 87109

Postal Product: First-Class Mail<sup>®</sup>
Extra Services: Certified Mail<sup>™</sup>

Return Receipt Electronic

Recipient Name: Charmar LLC

Shipment Details

Weight: 2.0oz


### **Destination Delivery Address**

**Street Address:** 4815 VISTA DEL OSO CT NE **City, State ZIP Code:** ALBUQUERQUE, NM 87109-2558

#### Recipient Signature

Signature of Recipient:

Address of Recipient:



Note: Scanned image may reflect a different destination address due to Intended Recipient's delivery instructions on file.

Thank you for selecting the United States Postal Service® for your mailing needs. If you require additional assistance, please contact your local Post Office™ or a Postal representative at 1-800-222-1811.

Sincerely, United States Postal Service® 475 L'Enfant Plaza SW Washington, D.C. 20260-0004

Information in this section provided by Covius Document Services, LLC.



Dear Covius Document Services:

The following is in response to your request for proof of delivery on your item with the tracking number: 9314 8699 0430 0115 1692 52.

Item Details

Status:Delivered, Left with IndividualStatus Date / Time:December 18, 2023, 01:17 p.m.Location:FORT WORTH, TX 76102

Postal Product: First-Class Mail<sup>®</sup>
Extra Services: Certified Mail<sup>™</sup>

Return Receipt Electronic

Recipient Name: BMT I BPEOR NM LLC

Shipment Details

Weight: 2.0oz

**Destination Delivery Address** 

Street Address: 201 MAIN ST STE 2750

City, State ZIP Code: FORT WORTH, TX 76102-3103

Recipient Signature

Signature of Recipient:

Address of Recipient:

201 Main BAS,

Note: Scanned image may reflect a different destination address due to Intended Recipient's delivery instructions on file.

Thank you for selecting the United States Postal Service® for your mailing needs. If you require additional assistance, please contact your local Post Office™ or a Postal representative at 1-800-222-1811.

Sincerely, United States Postal Service® 475 L'Enfant Plaza SW Washington, D.C. 20260-0004

Information in this section provided by Covius Document Services, LLC.



**Dear Covius Document Services:** 

The following is in response to your request for proof of delivery on your item with the tracking number: 9314 8699 0430 0115 1692 38.

#### Item Details

Status: Delivered, Individual Picked Up at Postal Facility

Status Date / Time: December 18, 2023, 09:35 a.m.

**Location:** SANTA FE, NM 87505

Postal Product: First-Class Mail<sup>®</sup>
Extra Services: Certified Mail<sup>™</sup>

Return Receipt Electronic

Recipient Name: Alyson Jan McMinn U A July 23 2009

Shipment Details

Weight: 2.0oz

#### Recipient Signature

Signature of Recipient:

Address of Recipient:

Note: Scanned image may reflect a different destination address due to Intended Recipient's delivery instructions on file.

Thank you for selecting the United States Postal Service® for your mailing needs. If you require additional assistance, please contact your local Post Office™ or a Postal representative at 1-800-222-1811.

Sincerely, United States Postal Service® 475 L'Enfant Plaza SW Washington, D.C. 20260-0004

Information in this section provided by Covius Document Services, LLC.



**Dear Covius Document Services:** 

The following is in response to your request for proof of delivery on your item with the tracking number: 9314 8699 0430 0115 1692 21.

#### Item Details

**Status:** Delivered to Agent for Final Delivery

Status Date / Time: December 21, 2023, 12:32 p.m.

**Location:** HOUSTON, TX 77002

Postal Product: First-Class Mail<sup>®</sup>
Extra Services: Certified Mail<sup>™</sup>

Return Receipt Electronic

Recipient Name: EOG Resources Inc


## Shipment Details

Weight: 2.0oz

#### Recipient Signature

Signature of Recipient: (Authorized Agent)

Address of Recipient:



Note: Scanned image may reflect a different destination address due to Intended Recipient's delivery instructions on file.

Thank you for selecting the United States Postal Service® for your mailing needs. If you require additional assistance, please contact your local Post Office™ or a Postal representative at 1-800-222-1811.

Sincerely, United States Postal Service® 475 L'Enfant Plaza SW Washington, D.C. 20260-0004

Information in this section provided by Covius Document Services, LLC.



**Dear Covius Document Services:** 

The following is in response to your request for proof of delivery on your item with the tracking number: 9314 8699 0430 0115 1692 14.

Item Details

Status: Delivered, Individual Picked Up at Post Office

Status Date / Time: December 19, 2023, 03:38 p.m.

Location: ARTESIA, NM 88210

Postal Product: First-Class Mail<sup>®</sup>
Extra Services: Certified Mail<sup>™</sup>

Return Receipt Electronic

Recipient Name: Yates Industries LLC

Shipment Details

Weight: 2.0oz

Recipient Signature

Signature of Recipient:

FRANCES MOREAN

Address of Recipient:

PD Box 1091

Note: Scanned image may reflect a different destination address due to Intended Recipient's delivery instructions on file.

Thank you for selecting the United States Postal Service® for your mailing needs. If you require additional assistance, please contact your local Post Office™ or a Postal representative at 1-800-222-1811.

Sincerely, United States Postal Service® 475 L'Enfant Plaza SW Washington, D.C. 20260-0004

Information in this section provided by Covius Document Services, LLC.



**Dear Covius Document Services:** 

The following is in response to your request for proof of delivery on your item with the tracking number: 9314 8699 0430 0115 1692 07.

Item Details

Status: Delivered, Left with Individual Status Date / Time: December 18, 2023, 04:06 p.m.

**Location:** ARLINGTON, TX 76013

Postal Product: First-Class Mail<sup>®</sup>
Extra Services: Certified Mail<sup>™</sup>

Return Receipt Electronic

Recipient Name: Williamson Enterprises Nominee for G Dee Willi

Shipment Details

Weight: 2.0oz

**Destination Delivery Address** 

Street Address: 1402 ST TROPEZ LN

City, State ZIP Code: ARLINGTON, TX 76013-8344

Recipient Signature

Signature of Recipient:

Hauld, elling

P. Willic INSON

Address of Recipient:

Stropez LA

Note: Scanned image may reflect a different destination address due to Intended Recipient's delivery instructions on file.

Thank you for selecting the United States Postal Service® for your mailing needs. If you require additional assistance, please contact your local Post Office™ or a Postal representative at 1-800-222-1811.

Sincerely, United States Postal Service® 475 L'Enfant Plaza SW Washington, D.C. 20260-0004

Information in this section provided by Covius Document Services, LLC.



**Dear Covius Document Services:** 

The following is in response to your request for proof of delivery on your item with the tracking number: 9314 8699 0430 0115 1691 91.

Item Details

Status: Delivered, Left with Individual Status Date / Time: December 18, 2023, 04:06 p.m.

**Location:** ARLINGTON, TX 76013

Postal Product: First-Class Mail<sup>®</sup>
Extra Services: Certified Mail<sup>™</sup>

Return Receipt Electronic

Recipient Name: Williamson Enterprises ATTN LAND DEPT

Shipment Details

Weight: 2.0oz

**Destination Delivery Address** 

Street Address: 1402 ST TROPEZ LN

City, State ZIP Code: ARLINGTON, TX 76013-8344

Recipient Signature

Signature of Recipient:

Handd, while

P. Willic INSON

Address of Recipient:

140-

St Tropoz LA

Note: Scanned image may reflect a different destination address due to Intended Recipient's delivery instructions on file.

Thank you for selecting the United States Postal Service® for your mailing needs. If you require additional assistance, please contact your local Post Office™ or a Postal representative at 1-800-222-1811.

Sincerely, United States Postal Service® 475 L'Enfant Plaza SW Washington, D.C. 20260-0004

Information in this section provided by Covius Document Services, LLC.



Dear Covius Document Services:

The following is in response to your request for proof of delivery on your item with the tracking number: 9314 8699 0430 0115 1691 77.

#### Item Details

Status: Delivered, PO Box

Status Date / Time: December 21, 2023, 04:50 a.m.

Location:DALLAS, TX 75266Postal Product:First-Class Mail®Extra Services:Certified Mail™

Return Receipt Electronic

Recipient Name: Unknown Trustees of the Thomas Ray Sivley Trust

Shipment Details

Weight: 2.0oz

#### Recipient Signature

Signature of Recipient:

Address of Recipient:

X Carlos Carlos Anno Maria

Note: Scanned image may reflect a different destination address due to Intended Recipient's delivery instructions on file.

Thank you for selecting the United States Postal Service® for your mailing needs. If you require additional assistance, please contact your local Post Office™ or a Postal representative at 1-800-222-1811.

Sincerely, United States Postal Service® 475 L'Enfant Plaza SW Washington, D.C. 20260-0004

Information in this section provided by Covius Document Services, LLC.



**Dear Covius Document Services:** 

The following is in response to your request for proof of delivery on your item with the tracking number: **9314 8699 0430 0115 1691 60**.

#### Item Details

Status: Delivered, PO Box

Status Date / Time: December 21, 2023, 04:50 a.m.

Location:DALLAS, TX 75266Postal Product:First-Class Mail®Extra Services:Certified Mail™

Return Receipt Electronic

Recipient Name: Unknown Trustees of the Jo Ann Sivley Ruppert Tr

Shipment Details

Weight: 2.0oz

#### Recipient Signature

Signature of Recipient:

Address of Recipient:

And Andrew Control of the Control of

Thank you for selecting the United States Postal Service® for your mailing needs. If you require additions

Note: Scanned image may reflect a different destination address due to Intended Recipient's delivery instructions on file.

Thank you for selecting the United States Postal Service® for your mailing needs. If you require additional assistance, please contact your local Post Office™ or a Postal representative at 1-800-222-1811.

Sincerely, United States Postal Service® 475 L'Enfant Plaza SW Washington, D.C. 20260-0004

Information in this section provided by Covius Document Services, LLC.



**Dear Covius Document Services:** 

The following is in response to your request for proof of delivery on your item with the tracking number: **9314 8699 0430 0115 1691 53**.

#### Item Details

Status: Delivered, Left with Individual Status Date / Time: December 21, 2023, 02:41 p.m.

Location:DALLAS, TX 75225Postal Product:First-Class Mail®Extra Services:Certified Mail™

Return Receipt Electronic

Recipient Name: Unknown Trustee of the Lanita C Williamson Fami

Shipment Details

Weight: 2.0oz


**Destination Delivery Address** 

Street Address: 6210 DEL NORTE LN
City, State ZIP Code: DALLAS, TX 75225-2805

#### Recipient Signature

Signature of Recipient:

Address of Recipient:



Note: Scanned image may reflect a different destination address due to Intended Recipient's delivery instructions on file.

Thank you for selecting the United States Postal Service® for your mailing needs. If you require additional assistance, please contact your local Post Office™ or a Postal representative at 1-800-222-1811.

Sincerely, United States Postal Service® 475 L'Enfant Plaza SW Washington, D.C. 20260-0004

Information in this section provided by Covius Document Services, LLC.



**Dear Covius Document Services:** 

The following is in response to your request for proof of delivery on your item with the tracking number: **9314 8699 0430 0115 1691 39**.

Item Details

Status: Delivered, Individual Picked Up at Post Office

Status Date / Time: December 18, 2023, 04:02 p.m.

Location:DEL RIO, TX 78840Postal Product:First-Class Mail®Extra Services:Certified Mail™

Return Receipt Electronic

Recipient Name: Unknown Trustee of the Jerry M Stone Revocable

Shipment Details

Weight: 2.0oz

Recipient Signature

Signature of Recipient:

Beiky & Stone DVA POBOX 421356

Bergh Stone Som

Address of Recipient:

DEL RIO, TX 78842-1356

Note: Scanned image may reflect a different destination address due to Intended Recipient's delivery instructions on file.

Thank you for selecting the United States Postal Service® for your mailing needs. If you require additional assistance, please contact your local Post Office™ or a Postal representative at 1-800-222-1811.

Sincerely, United States Postal Service® 475 L'Enfant Plaza SW Washington, D.C. 20260-0004

Information in this section provided by Covius Document Services, LLC.



Dear Covius Document Services:

The following is in response to your request for proof of delivery on your item with the tracking number: **9314 8699 0430 0115 1691 15**.

Item Details

Status: Delivered, Individual Picked Up at Post Office

Status Date / Time: December 19, 2023, 03:12 p.m.

Location:CODY, WY 82414Postal Product:First-Class Mail®Extra Services:Certified Mail™

Return Receipt Electronic

Recipient Name: Tex OK Energy Ltd Partnership ATTN LAND DEPT

Shipment Details

Weight: 2.0oz

**Destination Delivery Address** 

Street Address: PO BOX 3010

City, State ZIP Code: CODY, WY 82414-5915

Recipient Signature

Signature of Recipient:

Address of Recipient:

10 Box 3010

Note: Scanned image may reflect a different destination address due to Intended Recipient's delivery instructions on file.

Thank you for selecting the United States Postal Service® for your mailing needs. If you require additional assistance, please contact your local Post Office™ or a Postal representative at 1-800-222-1811.

Sincerely, United States Postal Service® 475 L'Enfant Plaza SW Washington, D.C. 20260-0004

Information in this section provided by Covius Document Services, LLC.



**Dear Covius Document Services:** 

The following is in response to your request for proof of delivery on your item with the tracking number: **9314 8699 0430 0115 1690 92**.

Item Details

Status: Delivered, Individual Picked Up at Post Office

Status Date / Time: December 22, 2023, 10:22 a.m.

Location:GRAHAM, TX 76450Postal Product:First-Class Mail®Extra Services:Certified Mail™

Return Receipt Electronic

Recipient Name: Boyd Brigham Heighten Trust

Shipment Details

Weight: 2.0oz

**Destination Delivery Address** 

Street Address: PO BOX 26

City, State ZIP Code: GRAHAM, TX 76450-0026

Recipient Signature

Signature of Recipient:

Diane Shoran

**PO BOX 26** 

Dida com

Address of Recipient:

GRAHAM, TX 76450-0026

Note: Scanned image may reflect a different destination address due to Intended Recipient's delivery instructions on file.

Thank you for selecting the United States Postal Service® for your mailing needs. If you require additional assistance, please contact your local Post Office™ or a Postal representative at 1-800-222-1811.

Sincerely, United States Postal Service® 475 L'Enfant Plaza SW Washington, D.C. 20260-0004

Information in this section provided by Covius Document Services, LLC.



**Dear Covius Document Services:** 

The following is in response to your request for proof of delivery on your item with the tracking number: **9314 8699 0430 0115 1690 30**.

#### Item Details

Status: Delivered, Individual Picked Up at Postal Facility

Status Date / Time: December 18, 2023, 10:22 a.m.

**Location:** CLEBURNE, TX 76031

Postal Product: First-Class Mail<sup>®</sup>
Extra Services: Certified Mail<sup>™</sup>

Return Receipt Electronic

Recipient Name: Pozo Rico Partners Ltd

Shipment Details

Weight: 2.0oz

#### Recipient Signature

Signature of Recipient:

BARNEY MADDOX

Address of Recipient:

Note: Scanned image may reflect a different destination address due to Intended Recipient's delivery instructions on file.

Thank you for selecting the United States Postal Service® for your mailing needs. If you require additional assistance, please contact your local Post Office™ or a Postal representative at 1-800-222-1811.

Sincerely, United States Postal Service® 475 L'Enfant Plaza SW Washington, D.C. 20260-0004

Information in this section provided by Covius Document Services, LLC.



**Dear Covius Document Services:** 

The following is in response to your request for proof of delivery on your item with the tracking number: 9314 8699 0430 0115 1690 23.

Item Details

Status: Delivered, Front Desk/Reception/Mail Room

Status Date / Time: December 18, 2023, 02:54 p.m. Location: **ROUND ROCK, TX 78664** 

**Postal Product:** First-Class Mail® **Extra Services:** Certified Mail™

Return Receipt Electronic

**Recipient Name:** Peggy Runyan

Shipment Details

Weight: 2.0oz

**Destination Delivery Address** 

**Street Address:** 1950 S A W GRIMES BLVD APT 102 City, State ZIP Code: ROUND ROCK, TX 78664-7496

Recipient Signature

Signature of Recipient:

Peggii Murian 1930 AN Griva Address of Recipient:

Note: Scanned image may reflect a different destination address due to Intended Recipient's delivery instructions on file.

Thank you for selecting the United States Postal Service® for your mailing needs. If you require additional assistance, please contact your local Post Office™ or a Postal representative at 1-800-222-1811.

Sincerely, United States Postal Service® 475 L'Enfant Plaza SW Washington, D.C. 20260-0004

Information in this section provided by Covius Document Services, LLC.



**Dear Covius Document Services:** 

The following is in response to your request for proof of delivery on your item with the tracking number: **9314 8699 0430 0115 1690 09**.

Item Details

**Status:** Delivered to Agent for Final Delivery

Status Date / Time: December 20, 2023, 12:22 p.m.

Location:SPRING, TX 77380Postal Product:First-Class Mail®Extra Services:Certified Mail™

Return Receipt Electronic

Recipient Name: Ovintiv USA Inc. ATTN LAND DEPT

Shipment Details

Weight: 2.0oz

Recipient Signature

Signature of Recipient: (Authorized Agent)

Address of Recipient: Hwatele

Note: Scanned image may reflect a different destination address due to Intended Recipient's delivery instructions on file.

Thank you for selecting the United States Postal Service® for your mailing needs. If you require additional assistance, please contact your local Post Office™ or a Postal representative at 1-800-222-1811.

Sincerely, United States Postal Service® 475 L'Enfant Plaza SW Washington, D.C. 20260-0004

Information in this section provided by Covius Document Services, LLC.



**Dear Covius Document Services:** 

The following is in response to your request for proof of delivery on your item with the tracking number: **9314 8699 0430 0115 1689 96**.

Item Details

Status: Delivered, Left with Individual Status Date / Time: December 21, 2023, 11:28 a.m.

**Location:** PHOENIX, AZ 85086 **Postal Product:** First-Class Mail®

Extra Services: Certified Mail™

Return Receipt Electronic

Recipient Name: Norman Keith Stone

Shipment Details

Weight: 2.0oz

**Destination Delivery Address** 

Street Address: 39237 N ACADIA WAY
City, State ZIP Code: PHOENIX, AZ 85086-3772

Recipient Signature

Signature of Recipient:

Address of Recipient:

Note: Scanned image may reflect a different destination address due to Intended Recipient's delivery instructions on file.

Thank you for selecting the United States Postal Service® for your mailing needs. If you require additional assistance, please contact your local Post Office™ or a Postal representative at 1-800-222-1811.

Sincerely, United States Postal Service® 475 L'Enfant Plaza SW Washington, D.C. 20260-0004

Information in this section provided by Covius Document Services, LLC.



**Dear Covius Document Services:** 

The following is in response to your request for proof of delivery on your item with the tracking number: 9314 8699 0430 0115 1689 89.

#### Item Details

Status:Delivered, Left with IndividualStatus Date / Time:December 21, 2023, 12:14 p.m.Location:HALTOM CITY, TX 76117

Postal Product: First-Class Mail<sup>®</sup>
Extra Services: Certified Mail<sup>™</sup>

Return Receipt Electronic

Recipient Name: Nona Snow d b a Gene Snow Operating

Shipment Details

Weight: 2.0oz

**Destination Delivery Address** 

Street Address: 6300 MIDWAY RD

City, State ZIP Code: HALTOM CITY, TX 76117-5344

#### Recipient Signature

Signature of Recipient:

Address of Recipient:

1 Rhodeb

Note: Scanned image may reflect a different destination address due to Intended Recipient's delivery instructions on file.

Thank you for selecting the United States Postal Service® for your mailing needs. If you require additional assistance, please contact your local Post Office™ or a Postal representative at 1-800-222-1811.

Sincerely, United States Postal Service® 475 L'Enfant Plaza SW Washington, D.C. 20260-0004

Information in this section provided by Covius Document Services, LLC.



**Dear Covius Document Services:** 

The following is in response to your request for proof of delivery on your item with the tracking number: 9314 8699 0430 0115 1689 72.

Item Details

Status: Delivered, Left with Individual Status Date / Time: December 18, 2023, 02:02 p.m.

Location:MIDLAND, TX 79701Postal Product:First-Class Mail®Extra Services:Certified Mail™

Return Receipt Electronic

Recipient Name: Mewbourne Oil Company

Shipment Details

Weight: 2.0oz

**Destination Delivery Address** 

Street Address: 500 W TEXAS AVE STE 1020 City, State ZIP Code: MIDLAND, TX 79701-4279

Recipient Signature

Signature of Recipient:

Address of Recipient:

Note: Scanned image may reflect a different destination address due to Intended Recipient's delivery instructions on file.

Thank you for selecting the United States Postal Service® for your mailing needs. If you require additional assistance, please contact your local Post Office™ or a Postal representative at 1-800-222-1811.

Sincerely, United States Postal Service® 475 L'Enfant Plaza SW Washington, D.C. 20260-0004

Information in this section provided by Covius Document Services, LLC.



**Dear Covius Document Services:** 

The following is in response to your request for proof of delivery on your item with the tracking number: 9314 8699 0430 0115 1689 65.

#### Item Details

Status: Delivered, Individual Picked Up at Post Office

Status Date / Time: December 20, 2023, 01:07 p.m.
Location: SEELEY LAKE, MT 59868

Postal Product: First-Class Mail® Extra Services: Certified Mail™

Return Receipt Electronic

Recipient Name: Mary E Stone

Shipment Details

Weight: 2.0oz

**Destination Delivery Address** 

Street Address: PO BOX 1278

City, State ZIP Code: SEELEY LAKE, MT 59868-1278

Recipient Signature

Signature of Recipient:

Mary & Some Mary & Some

P1 Box 1279

Address of Recipient:

Seeling Lephant 59868

Note: Scanned image may reflect a different destination address due to Intended Recipient's delivery instructions on file.

Thank you for selecting the United States Postal Service® for your mailing needs. If you require additional assistance, please contact your local Post Office™ or a Postal representative at 1-800-222-1811.

Sincerely, United States Postal Service® 475 L'Enfant Plaza SW Washington, D.C. 20260-0004

Information in this section provided by Covius Document Services, LLC.



**Dear Covius Document Services:** 

The following is in response to your request for proof of delivery on your item with the tracking number: 9314 8699 0430 0115 1689 41.

Item Details

Status: Delivered, Front Desk/Reception/Mail Room

Status Date / Time: December 20, 2023, 12:26 p.m.

**Location:** HOUSTON, TX 77024

Postal Product: First-Class Mail<sup>®</sup>
Extra Services: Certified Mail<sup>™</sup>

Return Receipt Electronic

Recipient Name: Marathon Oil Permian LLC

Shipment Details

Weight: 2.0oz

**Destination Delivery Address** 

Street Address: 990 TOWN AND COUNTRY BLVD

City, State ZIP Code: HOUSTON, TX 77024-2217

Recipient Signature

Signature of Recipient:

Address of Recipient:

Note: Scanned image may reflect a different destination address due to Intended Recipient's delivery instructions on file.

Thank you for selecting the United States Postal Service® for your mailing needs. If you require additional assistance, please contact your local Post Office™ or a Postal representative at 1-800-222-1811.

Sincerely, United States Postal Service® 475 L'Enfant Plaza SW Washington, D.C. 20260-0004

Information in this section provided by Covius Document Services, LLC.



Dear Covius Document Services:

The following is in response to your request for proof of delivery on your item with the tracking number: 9314 8699 0430 0115 1689 03.

Item Details

Status: Delivered, Left with Individual Status Date / Time: December 19, 2023, 08:14 p.m.

Location: CARLSBAD, NM 88220

Postal Product: First-Class Mail<sup>®</sup>
Extra Services: Certified Mail<sup>™</sup>

Return Receipt Electronic

Recipient Name: Karen Elise Johnston separate property

Shipment Details

Weight: 2.0oz

**Destination Delivery Address** 

Street Address: 2017 QUAIL HOLLOW RUN
City, State ZIP Code: CARLSBAD, NM 88220-4181

Recipient Signature

Signature of Recipient:

Address of Recipient:

Note: Scanned image may reflect a different destination address due to Intended Recipient's delivery instructions on file.

Thank you for selecting the United States Postal Service® for your mailing needs. If you require additional assistance, please contact your local Post Office™ or a Postal representative at 1-800-222-1811.

Sincerely, United States Postal Service® 475 L'Enfant Plaza SW Washington, D.C. 20260-0004

Information in this section provided by Covius Document Services, LLC.



Dear Covius Document Services:

The following is in response to your request for proof of delivery on your item with the tracking number: 9314 8699 0430 0115 1688 35.

Item Details

Status: Delivered, Individual Picked Up at Post Office

Status Date / Time: December 19, 2023, 03:12 p.m.

Location:CODY, WY 82414Postal Product:First-Class Mail®Extra Services:Certified Mail™

Return Receipt Electronic

Recipient Name: Cody Energy Inc

Shipment Details

Weight: 2.0oz

**Destination Delivery Address** 

Street Address: PO BOX 3010

City, State ZIP Code: CODY, WY 82414-5915

Recipient Signature

Signature of Recipient:

Address of Recipient:

10 Pax 3010

Note: Scanned image may reflect a different destination address due to Intended Recipient's delivery instructions on file.

Thank you for selecting the United States Postal Service® for your mailing needs. If you require additional assistance, please contact your local Post Office™ or a Postal representative at 1-800-222-1811.

Sincerely, United States Postal Service® 475 L'Enfant Plaza SW Washington, D.C. 20260-0004

Information in this section provided by Covius Document Services, LLC.



**Dear Covius Document Services:** 

The following is in response to your request for proof of delivery on your item with the tracking number: 9314 8699 0430 0115 1688 28.

Item Details

Status: Delivered, Individual Picked Up at Post Office

Status Date / Time: December 20, 2023, 04:20 p.m.

Location:TULSA, OK 74114Postal Product:First-Class Mail®Extra Services:Certified Mail™

Return Receipt Electronic

Recipient Name: BK Exploration Corporation

Shipment Details

Weight: 2.0oz

Recipient Signature

Signature of Recipient:

B Burks

Address of Recipient:

Box 52097

Note: Scanned image may reflect a different destination address due to Intended Recipient's delivery instructions on file.

Thank you for selecting the United States Postal Service® for your mailing needs. If you require additional assistance, please contact your local Post Office™ or a Postal representative at 1-800-222-1811.

Sincerely, United States Postal Service® 475 L'Enfant Plaza SW Washington, D.C. 20260-0004

Information in this section provided by Covius Document Services, LLC.



**Dear Covius Document Services:** 

The following is in response to your request for proof of delivery on your item with the tracking number: 9314 8699 0430 0115 1688 11.

#### Item Details

Status: Delivered, Left with Individual Status Date / Time: December 18, 2023, 02:04 p.m.

Location:TEMPLE, TX 76502Postal Product:First-Class Mail®Extra Services:Certified Mail™

Return Receipt Electronic

Recipient Name: Billy L Johnston separate property

Shipment Details

Weight: 2.0oz

**Destination Delivery Address** 

Street Address: 1714 NEUBERRY CLIFFE City, State ZIP Code: TEMPLE, TX 76502-5691

#### Recipient Signature

Signature of Recipient:

Address of Recipient:

Note: Scanned image may reflect a different destination address due to Intended Recipient's delivery instructions on file.

Thank you for selecting the United States Postal Service® for your mailing needs. If you require additional assistance, please contact your local Post Office™ or a Postal representative at 1-800-222-1811.

Sincerely, United States Postal Service® 475 L'Enfant Plaza SW Washington, D.C. 20260-0004

Information in this section provided by Covius Document Services, LLC.



**Dear Covius Document Services:** 

The following is in response to your request for proof of delivery on your item with the tracking number: **9314 8699 0430 0115 1688 04**.

#### Item Details

Status: Delivered, Individual Picked Up at Postal Facility

Status Date / Time: December 20, 2023, 11:42 a.m.

Location:DEL RIO, TX 78840Postal Product:First-Class Mail®Extra Services:Certified Mail™

Return Receipt Electronic

Recipient Name: Becky Ann Turner

Shipment Details

Weight: 2.0oz

#### Recipient Signature

Signature of Recipient:

BECKY A STONE DIN

Address of Recipient:

Note: Scanned image may reflect a different destination address due to Intended Recipient's delivery instructions on file.

Thank you for selecting the United States Postal Service® for your mailing needs. If you require additional assistance, please contact your local Post Office™ or a Postal representative at 1-800-222-1811.

Sincerely, United States Postal Service® 475 L'Enfant Plaza SW Washington, D.C. 20260-0004

Information in this section provided by Covius Document Services, LLC.



**Dear Covius Document Services:** 

The following is in response to your request for proof of delivery on your item with the tracking number: 9314 8699 0430 0115 1687 98.

Item Details

Status: Delivered, Left with Individual Status Date / Time: December 18, 2023, 02:33 p.m.

Location: CARLSBAD, NM 88220

Postal Product: First-Class Mail<sup>®</sup>
Extra Services: Certified Mail<sup>™</sup>

Return Receipt Electronic

Recipient Name: Bureau of Land Management

Shipment Details

Weight: 2.0oz

**Destination Delivery Address** 

Street Address: 620 E GREENE ST

City, State ZIP Code: CARLSBAD, NM 88220-6292

Recipient Signature

Signature of Recipient:

Address of Recipient:

Note: Scanned image may reflect a different destination address due to Intended Recipient's delivery instructions on file.

Thank you for selecting the United States Postal Service® for your mailing needs. If you require additional assistance, please contact your local Post Office™ or a Postal representative at 1-800-222-1811.

Sincerely, United States Postal Service® 475 L'Enfant Plaza SW Washington, D.C. 20260-0004

Information in this section provided by Covius Document Services, LLC.

# Carlsbad Current Argus.

# Affidavit of Publication Ad # 0005867478 This is not an invoice

ABADIE SCHILL P.C. 555 RIVERGATE # B 4-180

**DURANGO, CO 81301-7485** 

I, a legal clerk of the Carlsbad Current Argus, a newspaper published daily at the City of Carlsbad, in said county of Eddy, state of New Mexico and of general paid circulation in said county; that the same is a duly qualified newspaper under the laws of the State wherein legal notices and advertisements may be published; that the printed notice attached hereto was published in the regular and entire edition of said newspaper and not in supplement thereof in editions dated as follows:

12/19/2023

Subscribed and sworn before me this December 19,

2023:

VICOLI Jacob Kegal Clerk

State of WI, County of Brown

**NOTARY PUBLIC** 

My commission expires

Notary Public State of Wisconsin

Ad # 0005867478 PO #: 24078 # of Affidavits 1

This is not an invoice

CASE No. 24078: Notice — to all parties and persons having any right, title, interest or claim in this case, including owners of working interest, overriding royalty interest, and record title, among others, whether such parties or persons are listed herein or not, as well as notice to all known and unknown heirs, devisees, assigns and successors of such affected parties and persons, which based on reasonable diligence include BECKY ANN TURNER; BILLY L. JOHNSTON; SEPARATE PROPERTY; BK EXPLORATION CORPORATION; CODY ENREGY INC.; COG OPERATING LIC; CONCHO OIL & GAS LIC; GREGORY J. NIBERT AND CAROLYN S. NIBERT; CO-PERSONAL, REPSENTATIVES OF THE ESTATE OF DAVID J. SORENSON, DECEASED; SUCCESSORS OF THE ESTATE OF DAVID J. SORENSON, DECEASED; SUCCESSORS OF THE ESTATE OF J.C. DAVIS JR., DECEASED; SUCCESSORS OF THE ESTATE OF J.C. DAVIS JR., DECEASED; SUCCESSORS OF THE ESTATE AND CORPORATION; JERRY RUTH MCDONALD STONE; KAREN ELISE JOHNSTON SEPARATE PROPERTY; LARRY N. ARNOLD AND JANET ARROLD, HUSBAND AND WIFE; MADDOX FAMILY ENTERPRISES LIC; MAGNUM HUNTER PRODUCTION INC.; MARATHON OIL PERMIAN LIC; MARIAM ENERGY LLC; MARY E. STONE; MEWBOURNE OIL COMPANY, NONA SNOW DYB, GENE SNOW OPERATING; NORMAN KEITH STONE; OVINITIV USA INC.; FORAN OIL COMPANY; POZO RICCO PARTINERS LIC.; PROSPECTOR LLC; RED BIRD VENTURES INC.; SHARBRO ENERGY LLC; SPECIAL EXPLORATION LLC; NM VENTURES LLC; BOYD BIDHAM HEIGHTEN TRUST; CONSOLIDATED ENERGY GROUP INC.; TEX-OK ENERGY LTD. PARTINERSHIP; THE MCDANIEL COMPANY INC.; UNKNOWN TRUSTEE OF THE JERRY M. STONE REVOCABLE TRUST DATED JULY 29, 2003; UNKNOWN TRUSTEE OF THE JENTY M. STONE REVOCABLE TRUST DATED JULY 29, 2003; UNKNOWN TRUSTEES OF THE JOANN SINLEY RUPPERT TRUST; UNKNOWN TRUSTEE OF THE JOANN SINLEY RUPPERT TRUST; UNKNOWN TRUSTEE OF THE JOANN SI mitted mineral interests in the Wolfcamp formation, designated as a gas pool, underlying a standard 640-acre, more or less, spacing and proration unit comprised of the NZ of Sections 11 and 10, Township 22 South, Range 27 East, NMPM, Eddy County, New Mexico. The proposed wells to be dedicated to the horizontal spacing unit are the Atlatl 11-10 Fed Com 621H Well a gas well, to be horizontally drilled from a surface location in NE/4 NE/4 (Unit A) of Section 11 to a bottom hole location in NW/4 NW/4 (Unit D) of Section 10; and the Atlatl 11-10 Fed Com 622H Well, a gas well, to be horizontally drilled from a surface location in NE/4 NE/4 (Unit A) of Section 11 to a bottom hole location in SW/4 NW/4 (Unit E) of Section 10. The 621H Well and 622H Well will be unorthodox in their locations since their take points do not comply with setback requirements under special Diviand 622H Well will be unorthodox in their locations since their take points do not comply with setback requirements under special Division rules for the Wolfcamp Pool, as described in Order No. R-14262; therefore, Devon will be applying for administrative approval of the nonstandard locations. Furthermore, Devon seeks approval for overlapping units in the E/2 of Section 10 and the W/2 of Section 11. Also, to be considered will be approval for the cost of drilling and completing the wells and the allocation of the costs thereof; actual operating costs and charges for supervision; the designation of the Applicant as Operator of the wells and unit; and a 200% charge for the risk involved in drilling and completing the wells. The wells and lands are located approximately 2.5 miles East of Carlsbad, New Mexico. #5867478, Current Argus, December 19, 2023