Before the Oil Conservation Division Examiner Hearing January 4, 2024

Case No. 24081

Twisted Tea BS Fed Com 301H Twisted Tea BS Fed Com 302H Twisted Tea BS Fed Com 551H Twisted Tea BS Fed Com 552H Twisted Tea BS Fed Com 553H Twisted Tea BS Fed Com 554H Eddy County, NM



STATE OF NEW MEXICO DEPARTMENT OF ENERGY, MINERALS AND NATURAL RESOURCES

APPLICATION OF MARATHON OIL PERMIAN, LLC FOR COMPULSORY POOLING, EDDY COUNTY, NEW MEXICO

CASE NO. 24081

TABLE OF CONTENTS

1.	Tab 1	Pooling Application Checklist
2.	Tab 2	Application & Docket Summary
3.	Tab 3	Exhibit A-1, Affidavit of Ryan Gyllenband, Landman
4.	Tab 4	Exhibit A-2, Application & Notice Summary
5.	Tab 5	Exhibit A-3, Location Map
6.	Tab 6	Exhibit A-4, C102 Plats
7.	Tab 7	Exhibit A-5A, Spacing Unit Plat
8.	Tab 8	Exhibit A-5B, Ownership Information
9.	Tab 9	Exhibit A-5C, Contact Information
10.	Tab 10	Exhibit A-6, Certified Mailing Proof
11.	Tab 11	Exhibit A-7, Publication Notice
12.	Tab 12	Exhibit A-8, Well Proposal Letter
13.	Tab 13	Exhibit A-9, Chronology of Contacts
14.	Tab 14	Exhibit B-1, Affidavit of Greg Buratowski, Geologist
15.	Tab 15	Exhibit B-2, HSU Basemap
16.	Tab 16	Exhibit B-3, Structure Map
17.	Tab 17	Exhibit B-4, Structural Cross Section (A-A')
18.	Tab 18	Exhibit B-5, Gun Barrel Diagram & Preferred Well Orientation

19.	Tab 19	Exhibit C-1, Affidavit of Ben Holliday, Attorney
20.	Tab 20	Exhibit C-2, Certified Mailing Proof
21.	Tab 21	Exhibit C-3, Publication Notice

COMPULSORY POOLING APPLICATION CHECKLIST



ALL INFORMATION IN THE APPLICATION MUST B	E SUPPORTED BY SIGNED AFFIDAVITS
Case:	APPLICANT'S RESPONSE
Date	
Applicant	Marathon Oil Permian LLC
Designated Operator & OGRID (affiliation if applicable)	Marathon Oil Permian LLC (OGRID No. 372098)
Applicant's Counsel: Case Title:	Benjamin Holliday, Holliday Energy Law Group PC Application of Marathon Oil Permian, LLC for Compulsory Pooling creating a standard 793.37-acre, more or less, overlapping horizontal spacing unit comprised of the SW4 Section 31, Township 24 South, Range 29 East, and the W Sections 6 and 7, Township 25 South, Range 29 East, NMPM, Eddy County, New Mexico
Entries of Appearance/Intervenors:	Dana Hardy, Jaclyn McLean, Hinkle Shanor, for ConocoPhillips and COG Operating
Well Family	Twisted Tea BS Fed Com 551H, Twisted Tea BS Fed Com 552H, Twisted Tea BS Fed Com 553H, Twisted Tea BS Fed Com 551H, Twisted Tea BS Fed Com 301H, Twisted Tea BS Fed Com 302H
Formation/Pool	
Formation Name(s) or Vertical Extent:	Bone Spring
Primary Product (Oil or Gas):	Oil
Pooling this vertical extent:	Bone Spring
Pool Name and Pool Code:	Willow Lake; Bone Spring; 64450
Well Location Setback Rules:	330' perp; 100' toe
Spacing Unit	Horizontal
Type (Horizontal/Vertical) Size (Acres)	Horizontal ~793.37 acres
Building Blocks:	40 acres
Orientation:	North-South
Description: TRS/County	SW/4 Section 31, 24S-29E, W/2 Sections 6&7, 25S-29E
Standard Horizontal Well Spacing Unit (Y/N), If No, describe and	
	301H and 522H will be located within 330' of the quarter- quarter section line separating the E/2 W2 and W/2 W/2 of Section 31, 24S-29E, Sections 6&7, 25S-29E
Proximity Defining Well: if yes, description	Twisted Tea BS Fed Com 552H and Twisted Tea BS Fed Co
Applicant's Ownership in Each Tract	
Well(s) Name & API (if assigned), surface and bottom hole location, footages, completion target, orientation, completion status (standard or non-standard)	
Well #1 Well #2	Twisted Tea BS Fed Com 551H, which is an oil well targeting the 3rd Bone Spring Formation that will be horizontally drilled on a North to South orientation from a surface hole location in the SW/4 of Section 31, Townshig 24 South, Range 29 East, 2622' FSL, 1751' FWL, with the first takepoint being approximately 330 feet FWL, and approximately 2540 feet FSL, to a bottom hole/last takepoint location in the SW/4 of Section 7, Township 25 South, Range 29 East, being approximately 330 feet FWL, and approximately 100 feet FSL. This will be a standard completion Twisted Tea BS Fed Com 552H, which is an oil well targeting the 3rd Bone Spring Formation that will be
Well #3	horizontally drilled on a North to South orientation from a surface hole location in the SW/4 of Sectior 31, Township 24 South, Range 29 East, 2622' FSL, 1781' FWLwith the first takepoint being approximately 1000 feet FWL, and approximately 2540 feet FSL, to a bottom hole location/last takepoint in the SW/4 of Section 7, Township 25 South, Range 29 East, being approximately 1,000 feet FWL, and approximately 100 feet FSL. This will Twisted Tea BS Fed Com 301H, which is an oil well targeting the 1st Bone Spring Formation that will be horizontally drilled on a North to South orientation from a surface hole location SW/4 of Section 31, Township 24 South, Range 29 East, 2646' FNL, 178 FWL, with the first takepoint approximately 1000 fe FWL, and approximately 2540 feet FSL, to a bottom hole/last takepoint location in the SW/4 of Section Township 25 South, Range 29 East, being approximately 1,000 feet FWL, and approximately approximately 1,000 feet FWL, and approximately 1,000 feet FWL, and approximately 3,000 feet FWL, and approximately 1,000 feet FWL, and approximately 3,000 feet FW

Received by OCD: 1/2/2024 9:50:58	PM _
Weii #4	Twisted Tea BS Fed Com 553H, which is an oil well targeting the 3rd Bone Spring Formation that will be horizontally drilled on a North to South orientation from a surface hole located in the SW/4 of Section 31, Township 24 South, Range 29 East, 2622' FSL, 1811' FWL, with the first takepoint being approximately 1650 feet FWL, and approximately 2540 feet FSL, to a bottom hole/last takepoint location in the SW/4 of Section 7, Township 25 South, Range 29 East, being approximately 1650 feet FWL, and approximately 100 feet FSL. This will be a
Well #5	Twisted Tea BS Fed Com 554H, which is an oil well targeting the 3rd Bone Spring Formation that will be horizontally drilled on a North to South orientation from a surface hole located in the SW/4 of Section 31, Township 24 South, Range 29 East, 2622' FSL, 1841' FWL, with the first takepoint being approximately 2310 feet FWL, and approximately 2540 feet FSL, to a bottom hole/last takepoint location in the SW/4 of Section 7, Township 25 South, Range 29 East, being approximately 2310 feet FWL, and approximately 100 feet FSL. This will be a
Well #6	Twisted Tea BS Fed Com 302H, which is an oil well targeting the 1st Bone Spring Formation that will be horizontally drilled on a North to South orientation from a surface hole location in the SW/4 of Section 31, Township 24 South, Range 29 East, 2646' FNL, 1812' FWL, with the first takepoint being approximately 2310 feet FWL, and approximately 2540 feet FSL, to a bottom hole/last takepoint location in the SW/4 of Section 7, Township 25 South, Range 29 East, being approximately 2301 feet FWL, and approximately 100 feet FSL. This will be a standard completion
Horizontal Well First and Last Take Points	Twisted Tea BS Fed Com #301H (API Pending) SHL: 2464' FNL, 1782' FWL, Section 31 BHL: 100' FSL, 1000' FWL, Section 7 Target: 1st Bone Spring Orientation: North to South horizontal Completion Status: Standard TMD: TVD: ~7500' LL: 13061.63'
	Twisted Tea BS Fed Com #302H (API Pending)

Twisted Tea BS Fed Com #302H (API Pending)

SHL: 2464' FNL, 1812' FWL, Section 31 BHL: 100' FSL, 2301' FWL, Section 7 Target: 1st Bone Spring

Orientation: North to South horizontal

Completion Status: Standard

TMD: TVD: ~7500' LL: 13035.78'

Twisted Tea BS Fed Com #551H (API Pending)

SHL: 2622' FNL, 1751' FWL, Section 31 BHL: 100' FSL, 330' FWL, Section 7 Target: 3rd Bone Spring

Orientation: North to South horizontal

Completion Status: Standard

TMD: TVD: ~9000' LL: 13074.96'

Twisted Tea BS Fed Com #552H (API Pending) SHL: 2622' FNL, 1781' FWL, Section 31

BHL: 100' FSL, 1000' FWL, Section 7 Target: 3rd Bone Spring Orientation: North to South horizontal Completion Status: Standard

TMD: TVD: ~9000' LL: 13061.63'

Twisted Tea BS Fed Com #553H (API Pending)

SHL: 2622' FNL, 1811' FWL, Section 31 BHL: 100' FSL, 2310' FWL, Section 7 Target: 3rd Bone Spring

Orientation: North to South horizontal Completion Status: Standard

TMD: TVD: ~9000' LL: 13048.71' Twisted Tea BS Fed Com #554H (API Pending) SHL: 2622' FNL, 1841' FWL, Section 31 BHL: 100' FSL, 1650 FWL, Section 7

Target: 3rd Bone Spring

Orientation: North to South horizontal Completion Status: Standard TMD:

TVD: ~9000' LL: 13035.78'

Completion Target (Formation, TVD and MD)	1st Bone Spring, ~7500' TVD, 3rd Bone Spring ~9000' TVD
AFF Con an and On evaluar Conta	
AFE Capex and Operating Costs	\$10,000.00
Drilling Supervision/Month \$	\$1,000.00
Production Supervision/Month \$	\$2,000.00
Justification for Supervision Costs	200%
Requested Risk Charge	200%
Notice of Hearing	- 1 1 1 1 1 1 1 1 1 1 1 1 1 1 1 1 1 1 1
Proposed Notice of Hearing	Exhibit A-2, Received by OCD 12/4/2023
Proof of Mailed Notice of Hearing (20 days before hearing)	Exhibit A-6, C-2, mailed 12/13/23 via certified mail
Proof of Published Notice of Hearing (10 days before hearing)	Exhibit A-7, C-3, published 12/20/23 in Carlsbad Argus
Ownership Determination	
Land Ownership Schematic of the Spacing Unit	Exhibit A-5A
Tract List (including lease numbers and owners) If approval of Non-Standard Spacing Unit is requested, Tract List	Exhibit A-5A
(including lease numbers and owners) of Tracts subject to notice requirements.	n/a
	Exhibit A-5B
Pooled Parties (including ownership type)	n/a
Unlocatable Parties to be Pooled Ownership Depth Severance (including percentage above & below)	None
Joinder	
Sample Copy of Proposal Letter	Exhibit A-8
List of Interest Owners (ie Exhibit A of JOA)	Exhibit A-5B
Chronology of Contact with Non-Joined Working Interests	Exhibit A-9
Overhead Rates In Proposal Letter	Exhibit A-8
Cost Estimate to Drill and Complete	
•	
Cost Estimate to Equip Well Cost Estimate for Production Facilities	
Geology	Exhibit B
Summary (including special considerations)	Exhibi t B
Spacing Unit Schematic	Exhibit B-5
Gunbarrel/Lateral Trajectory Schematic	Exhibit B-5
Well Orientation (with rationale)	
Target Formation	Willow Lake; Bone Spring (1st and 3rd)
HSU Cross Section	Exhibit B-4
Depth Severance Discussion	N/a
Forms, Figures and Tables	
C-102	Exhibit A-4
Tracts	Exhibit A-5A
Summary of Interests, Unit Recapitulation (Tracts)	Exhibit A-5A
General Location Map (including basin)	Exhibit A-3
Well Bore Location Map	Exhibit B-3
Structure Contour Map - Subsea Depth	Exhibit B-3
Cross Section Location Map (including wells)	Exhibit B-4
Cross Section (including Landing Zone) Additional Information	Exhibit B-4
Special Provisions/Stipulations	
Special Provisions/Stipulations CERTIFICATION: I hereby certify that the information provide	d in this checklist is complete and accurate.
	d in this checklist is complete and accurate. Benjamin Holliday 1/2/24

COMPULSORY POOLING APPLICATION & SUMMARY FOR DOCKET



STATE OF NEW MEXICO DEPARTMENT OF ENERGY, MINERALS AND NATURAL RESOURCES

APPLICATION OF MARATHON (JIL PERMIAN LLC
FOR COMPULSORY POOLING,	
EDDY COUNTY, NEW MEXICO	CASE NO.

APPLICATION

Pursuant to NMSA § 70-2-17, Marathon Oil Company ("Applicant") (OGRID No. 372098), through its undersigned attorney, hereby files this Application with the Oil Conservation Division of the State of New Mexico ("Division") for an order (1) creating a 800-acre, more or less, standard horizontal well spacing unit comprised of the SW/4 Section 31, Township 24 South, Range 29 East, and the W/2 Section 6 and W/2 Section 7, located in Township 25 South, Range 29 East, NMPM, Eddy County, New Mexico ("Unit"), and (2) pooling all uncommitted interest within the Willow Lake; Bone Spring Formation, designated as an oil pool (Pool Code 64450), underlying said Unit. In support of its Application, Applicant states the following:

- 1. Applicant is a working interest owner in the Unit and has the right to drill thereon.
- 2. Applicant seeks to dedicate the above-referenced Unit to the following wells, referred to collectively as the Wells:
 - a. **Twisted Tea BS Fed Com 551H**, which is an oil well targeting the 3rd Bone Spring Formation that will be horizontally drilled from a surface hole location in the SW/4 of Section 31, Township 24 South, Range 29 East, targeting the 3rd Bone Spring Formation, with the first takepoint being approximately 330 feet FWL, and approximately 2540 feet FSL, to a bottom hole location in the SW/4 of Section 7, Township 25 South, Range 29 East, being approximately 330 feet FWL, and approximately 100 feet FSL;
 - b. **Twisted Tea BS Fed Com 552H**, which is an oil well targeting the 3rd Bone Spring Formation that will be horizontally drilled from a surface hole location in the SW/4 of Section 31, Township 24 South, Range 29 East, with the first takepoint being approximately 1000 feet FWL, and approximately 2540 feet FSL, to a bottom hole location in the SW/4 of Section 7, Township 25 South, Range 29 East, being approximately 1,000 feet FWL, and approximately 100 feet FSL;

- c. **Twisted Tea BS Fed Com 301H**, which is an oil well targeting the 1st Bone Spring Formation that will be horizontally drilled from a surface hole location SW/4 of Section 31, Township 24 South, Range 29 East, with the first takepoint being approximately 1000 feet FWL, and approximately 2540 feet FSL, to a bottom hole location in the SW/4 of Section 7, Township 25 South, Range 29 East, being approximately 1,000 feet FWL, and approximately 100 feet FSL;
- d. **Twisted Tea BS Fed Com 553H**, which is an oil well targeting the 3rd Bone Spring Formation that will be horizontally drilled from a surface hole located in the SW/4 of Section 31, Township 24 South, Range 29 East, with the first takepoint being approximately 1650 feet FWL, and approximately 2540 feet FSL, to a bottom hole location in the SW/4 of Section 7, Township 25 South, Range 29 East, being approximately 1650 feet FWL, and approximately 100 feet FSL;
- e. **Twisted Tea BS Fed Com 554H**, which is an oil well targeting the 3rd Bone Spring Formation that will be horizontally drilled from a surface hole located in the SW/4 of Section 31, Township 24 South, Range 29 East, with the first takepoint being approximately 2310 feet FWL, and approximately 2540 feet FSL, to a bottom hole location in the SW/4 of Section 7, Township 25 South, Range 29 East, being approximately 2310 feet FWL, and approximately 100 feet FSL; and
- f. **Twisted Tea BS Fed Com 302H**, which is an oil well targeting the 1st Bone Spring Formation that will be horizontally drilled from a surface hole located in the SW/4 of Section 31, Township 24 South, Range 29 East, with the first takepoint being approximately 2310 feet FWL, and approximately 2540 feet FSL, to a bottom hole location in the SW/4 of Section 7, Township 25 South, Range 29 East, being approximately 2310 feet FWL, and approximately 100 feet FSL.
- 3. The completed interval of the Wells will be orthodox and remain within 330-feet of the adjoining quarter-quarter section (or equivalent) tracts to allow inclusion of these proximity tracts within the proposed Unit under NMAC 19.15.16.15(B)(1)(6).
- 4. Applicant has undertaken diligent, good-faith efforts to obtain voluntary agreements from all interest owners to participate in the drilling of the Wells but has been unable to obtain voluntary agreements from all interest owners.

- 5. The approval of this Unit and pooling of uncommitted interests within the Unit will avoid the drilling of unnecessary wells, prevent waste, and protect correlative rights.
- 6. In order to allow Applicant to obtain it's just and fair share of the oil and gas underlying the subject lands, all uncommitted interests in the Unit should be pooled and Applicant should be designated the operator of the Wells and Unit.

WHEREFORE, Applicant requests this Application be set for hearing January 4, 2024, and that after notice and hearing, the Division enter an order

- A. Pooling all uncommitted interests in the Unit;
- B. Approving the Wells in the Unit;
- C. Designating Applicant as operator of the Unit and the Wells;
- D. Authorizing Applicant to recover its costs of drilling, equipping and completing the Wells;
- E. Approving the actual operating charges and costs of supervision while drilling and after completion, together with a provision adjusting the rates pursuant to the COPAS accounting procedures; and
- F. Imposing a 200% penalty for the risk assumed by Applicant in drilling and completing the Wells against any working interest owner who does not voluntarily participate in the drilling of the Wells.

Respectfully submitted,

HOLLIDAY ENERGY LAW GROUP, PC

Counsel for Marathon Oil Permian, LLC

/s/ Benjamin B. Holliday
Benjamin B. Holliday
107 Katherine Court, Suite 100
San Antonio, Texas 78209
Phone: (210) 469-3197
ben@theenergylawgroup.com
ben-svc@theenergylawgroup.com

Application of Marathon Oil Permian LLC for Compulsory Pooling, Eddy County, New Mexico. Applicant seeks an order pooling all uncommitted interests in the Willow Lake; Bone Spring Formation underlying a 800-acre, more or less, standard horizontal spacing unit comprised of the SW/4 Section 31, Township 24 South, Range 29 East, and the W/2 Section 6 and W/2 Section 7, located in Township 25 South, Range 29 East, NMPM, Eddy County, New Mexico ("Unit"). The Unit will be dedicated to the following wells: a) Twisted Tea BS Fed Com 551H, which is an oil well that will be horizontally drilled from a surface hole location in the SW/4 of Section 31, Township 24 South, Range 29 East, to a bottom hole location in the SW/4 of Section 7, Township 25 South, Range 29 East, being approximately 330 feet FWL, and approximately 100 feet FSL ("551H Well"); b) Twisted Tea BS Fed Com 552H, which is an oil well that will be horizontally drilled from a surface hole location in the SW/4 of Section 31, Township 24 South, Range 29 East, to a bottom hole location in the SW/4 of Section 7, Township 25 South, Range 29 East, being approximately 1,000 feet FWL, and approximately 100 feet FSL ("552H Well"); c) Twisted Tea BS Fed Com 301H, which is an oil well that will be horizontally drilled from a surface hole location in the SW/4 of Section 31, Township 24 South, Range 29 East, to a bottom hole location in the SW/4 of Section 7, Township 25 South, Range 29 East, being approximately 1,000 feet FWL, and approximately 100 feet FSL ("301H Well"); d) Twisted Tea BS Fed Com 553H, which is an oil well that will be horizontally drilled from a surface hole located in the SW/4 of Section 31, Township 24 South, Range 29 East, to a bottom hole location in the SW/4 of Section 7, Township 25 South, Range 29 East, being approximately 1650 feet FWL, and approximately 100 feet FSL ("553H Well"); e) Twisted Tea BS Fed Com 554H, which is an oil well that will be horizontally drilled from a surface hole located in the SW/4 of Section 31, Township 24 South, Range 29 East, to a bottom hole location in the SW/4 of Section 7, Township 25 South, Range 29 East, being approximately 2310 feet FWL, and approximately 100 feet FSL ("554H Well"); and f) Twisted Tea BS Fed Com 302H, which is an oil well that will be horizontally drilled from a surface hole located in the SW/4 of Section 31, Township 24 South, Range 29 East, to a bottom hole location in the SW/4 of Section 7, Township 25 South, Range 29 East, being approximately 2310 feet FWL, and approximately 100 feet FSL ("302H Well"). The 551H Well, 552H Well, 301H Well, 553H Well, 554H Well, and 302H Well are referred to collectively herein as the "Wells." The completed interval of the Wells will be orthodox. Also, to be considered will be the cost of drilling and completing the Wells and the allocation of the cost, the designation of Applicant as the operator of the Wells, and a 200% charge for the risk involved in drilling and completing the Wells. The Wells are located 8 miles southwest of the town of Loving, New Mexico.

EXHIBIT A-1 AFFIDAVIT OF RYAN GYLLENBAND, LANDMAN



STATE OF NEW MEXICO ENERGY, MINERALS AND NATURAL RESOURCES DEPARTMENT OIL CONSERVATION DIVISION

APPLICATION OF MARATHON OIL PERMIAN, LLC FOR COMPULSORY POOLING, EDDY COUNTY, NEW MEXICO

CASE NO. 24081

AFFIDAVIT OF RYAN GYLLENBAND

Ryan Gyllenband, being first duly sworn and upon oath, deposes and states as follows:

- 1. My name is Ryan Gyllenband, I am a landman with Marathon Oil Permian, LLC ("Marathon"), and I have personal knowledge of the matters stated herein.
- 2. I have previously testified before the Oil Conservation Division ("Division") and my credentials as an expert petroleum landman were accepted as a matter of record.
- 3. My area of responsibility at Marathon includes the area of Eddy County in New Mexico.
- 4. I am submitting this affidavit in support of Marathon's application in the above-referenced case pursuant to 19.15.14.12(A)(1) NMAC.
- 5. I am familiar with the application filed by Marathon in this case, and I am familiar with the status of the lands in the subject area. Copies of Marathon's Application and the Proposed Hearing Notice are attached as Marathon Exhibit A-2.
- 6. None of the parties to be pooled in this case have indicated opposition to this matter proceeding by affidavit to the Division, and therefore I do not expect any opposition at the hearing.
- 7. In this case, Marathon seeks an order pooling all uncommitted interest owners in the following spacing unit:
 - a. The proposed spacing unit is a 793.37-acre, more or less, standard horizontal well spacing unit comprised of the SW/4 Section 31, Township 24 South, Range 29 East,

and the W/2 Section 6 and W/2 Section 7, located in Township 25 South, Range 29 East, NMPM, Eddy County, New Mexico ("Spacing Unit"). The Spacing Unit includes proximity tracts, and the defining well for proximity tract purposes is the Twisted Tea BS Fed Com 301H. The completed interval of the Twisted Tea BS Fed Com 301H well is within 330 feet of the adjoining quarter-quarter section tracts separating the W/2 SW/4 and E/2 SW/4 Section 31, and the W/2 W/2 and E/2 W/2 of Sections 6 and 7 to allow inclusion of those tracts within the proposed 793.75-acre horizontal spacing unit under NMAC 19.15.16.15B(1)(b).

- b. The Spacing Unit will be initially dedicated to the following wells (collectively the "Wells"):
 - i. **Twisted Tea BS Fed Com 551H**, which is an oil well targeting the 3rd Bone Spring Formation that will be horizontally drilled from a surface hole location in Lot K, in the SW/4 of Section 31, Township 24 South, Range 29 East, approximately 2622 feet FSL, and approximately 1751 feet FWL, to a bottom hole location in Lot 4, in the SW/4 of Section 7, Township 25 South, Range 29 East, being approximately 330 feet FWL, and approximately 100 feet FSL;
 - ii. **Twisted Tea BS Fed Com 552H**, which is an oil well targeting the 3rd Bone Spring Formation that will be horizontally drilled from a surface hole location in Lot K, in the SW/4 of Section 31, Township 24 South, Range 29 East, approximately 2622 feet FSL, and approximately 1781 feet FWL, to a bottom hole location in Lot 4, in the SW/4 of Section 7, Township 25

- South, Range 29 East, being approximately 1000 feet FWL, and approximately 100 feet FSL;
- Bone Spring Formation that will be horizontally drilled from a surface hole location in Lot K, in the SW/4 of Section 31, Township 24 South, Range 29 East, approximately 2622 feet FSL, and approximately 1811 feet FWL, to a bottom hole location in Lot N, in the SE/4 of Section 7, Township 25 South, Range 29 East, being approximately 1650 feet FWL, and approximately 100 feet FSL;
- iv. **Twisted Tea BS Fed Com 554H**, which is an oil well targeting the 3rd Bone Spring Formation that will be horizontally drilled from a surface hole location in Lot K, in the SW/4 of Section 31, Township 24 South, Range 29 East, approximately 2622 feet FSL, and approximately 1841 feet FWL, to a bottom hole location in Lot N, in the SE/4 of Section 7, Township 25 South, Range 29 East, being approximately 2301 feet FWL, and approximately 100 feet FSL;
- v. **Twisted Tea BS Fed Com 301H**, which is an oil well targeting the 1st Bone Spring Formation that will be horizontally drilled from a surface hole location in Lot F, in the NW/4 of Section 31, Township 24 South, Range 29 East, approximately 2464 feet FSL, and approximately 1782 feet FWL, to a bottom hole location in Lot 4, in the SW/4 of Section 7, Township 25 South, Range 29 East, being approximately 1000 feet FWL, and approximately 100 feet FSL; and

- vi. **Twisted Tea BS Fed Com 302H**, which is an oil well targeting the 1st Bone Spring Formation that will be horizontally drilled from a surface hole location in Lot F, in the NW/4 of Section 31, Township 24 South, Range 29 East, approximately 2464 feet FSL, and approximately 1812 feet FWL, to a bottom hole location in Lot N, in the SE/4 of Section 7, Township 25 South, Range 29 East, being approximately 2301 feet FWL, and approximately 100 feet FSL.
- 8. Marathon Exhibit A-3 contains a general location map outlining the Spacing Unit being pooled in Case No. 24081 in relation to the surrounding area in Eddy County. The acreage in the Spacing Unit contains state and federal lands.
- 9. Marathon Exhibit A-4 contains the form C-102s for the Wells. The Oil Conservation Division has placed the Wells in the Willow Lake; Bone Spring Formation, Pool Code 64450. The location of each of the Wells is orthodox and meets the Division's offset requirements.
- 10. There are no depth severances in the Willow Lake; Bone Spring Formation underlying the subject acreage. A portion of the Spacing Unit will overlap the deeper Sweet Tea horizontal spacing unit ("Sweet Tea Unit"), which was approved by the OCD in Order No. R-20325. The Sweet Tea Unit is a 475.65-acre unit limited to the Purple Sage; Wolfcamp Gas Pool (Pool Code 98220), and is comprised of the SW/4 Section 31, Township 24 South, Range 29 East, and the W/2 Section 6, Township 25 South, Range 29 East, NMPM, Eddy County, New Mexico. The Spacing Unit will overlap the Sweet Tea Unit as to the SW/4 Section 31, Township 24 South, Range 29 East, and the W/2 Section 6, Township 25 South, Range 29 East, but not as to the portion

Received by OCD: 1/2/2024 9:50:58 PM

Page 18 of 203

of the Spacing Unit located in Section 7, Township 25 South, Range 29 East. Marathon Exhibit A-5a includes a plat depicting the extent of the overlap.

- Marathon Exhibit A-5 contains a plat outlining the Spacing Unit being pooled in 11. Case No. 24081. This Exhibit also identifies each tract number, tract acreage, and Spacing Unit percentage interest for the interest owners being pooled and their last known addresses. The "uncommitted" working interest and overriding royalty interest owners that remain to be pooled in this case are marked in yellow. In compiling these addresses, I conducted a diligent search of the public records in Eddy County, New Mexico, where the Wells are located, phone directories, internet databases, and performed internet searches to locate the contact information for parties entitled to notification. 98.59% of the parties Marathon seeks to pool were locatable, notice was provided via certified mail and by publication (by publication to 100% of owners), and green cards were returned for the parties listed on Exhibit A-6; see Marathon Exhibit A-6 for proof of mailing. Out of an abundance of caution, Marathon caused notice to be published more than ten (10) business days prior to the compulsory pooling hearing in the Carlsbad Current Argus in accordance with 19.15.4.12(B) NMAC; Marathon Exhibit A-7 contains a copy of the legal advertisement, as well as the affidavit of publication. I provided the law firm of Holliday Energy Law Group, PC, with the name and addresses for all uncommitted interests.
- 12. Marathon sent well proposal letters for the Wells, together with corresponding AFEs, to the working interest owners in this case. Marathon Exhibit A-8 is a sample of the well proposal letter sent to these working interest owners. The estimated costs of the Wells set forth in the AFEs are fair, reasonable, and comparable to the costs of other wells of similar depths and lengths drilled in this area of New Mexico.

- 13. Marathon requests overhead and administrative rates of \$10,000/month for drilling each well and \$100/month for producing each well. These rates are fair and comparable to the rates charged by other operators for wells of this type in this area of New Mexico. Marathon respectfully requests that these administrative and overhead costs be incorporated into any orders entered by the Division in this case.
- 14. Marathon requests the maximum cost, plus 200% risk charge, be assessed against the non-consenting working interest owners.
 - 15. Marathon requests that it be designated operator of the Spacing Unit and Wells.
- 16. Marathon has been able to locate contact information for approximately 98.59% working interest owners that it seeks to pool and has undertaken good faith efforts to reach an agreement with the locatable uncommitted interest owners. Marathon Exhibit A-9 contains a chronology of the contacts with the working interest owners that Marathon seeks to pool. Marathon has made a good faith effort to obtain voluntary joinder of the working interest owners in the Wells.
- 17. The working interest owners being pooled either have been contacted regarding the Wells or have been provided notice by publication as set forth above, but in either case have failed or refused to voluntarily commit their interest in the Wells. If a mutually agreeable Joint Operating Agreement is reached between Marathon and an interest owner, I will inform the Division that Marathon is no longer seeking to pool that party, and Marathon requests that the voluntary agreement become operative and supersede the Division's order for said parties, except to the extent that the Division deems it necessary to maintain spacing criteria for the purpose of conservation, the prevention of waste, and the protection of correlative rights.

- 18. Marathon Exhibits A-1 through A-9 were either prepared by me or compiled under my direction and supervision.
- 19. The granting of this application is in the best interest of conservation, the prevention of waste, and the protection of correlative rights, and will avoid the drilling of unnecessary wells.
- 20. I swear that to the best of my knowledge and belief, all of the matters set forth herein and in the exhibits are true, correct, and accurate.

[Remainder of the page intentionally left blank.]

FURTHER AFFIANT SAYETH NOT.

Dated this 2nd day of January, 2024.

an Gyllenband

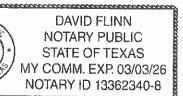
Marathon Oil Permian, LLC

STATE OF TEXAS

COUNTY OF HARRIS

SUBSCRIBED AND SWORN to before me this 2^{nd} day of January, 2024, by Ryan Gyllenband, Landman for Marathon Oil Permian, LLC.

Witness my hand and official seal.



Notary Public, State of Texas

EXHIBIT A-2 CASE NO. 24081 APPLICATION AND NOTICE SUMMARY



STATE OF NEW MEXICO DEPARTMENT OF ENERGY, MINERALS AND NATURAL RESOURCES

APPLICATION OF MARATHON O	OIL PERMIAN LLC
FOR COMPULSORY POOLING,	
EDDY COUNTY, NEW MEXICO	CASE NO.

APPLICATION

Pursuant to NMSA § 70-2-17, Marathon Oil Company ("Applicant") (OGRID No. 372098), through its undersigned attorney, hereby files this Application with the Oil Conservation Division of the State of New Mexico ("Division") for an order (1) creating a 800-acre, more or less, standard horizontal well spacing unit comprised of the SW/4 Section 31, Township 24 South, Range 29 East, and the W/2 Section 6 and W/2 Section 7, located in Township 25 South, Range 29 East, NMPM, Eddy County, New Mexico ("Unit"), and (2) pooling all uncommitted interest within the Willow Lake; Bone Spring Formation, designated as an oil pool (Pool Code 64450), underlying said Unit. In support of its Application, Applicant states the following:

- 1. Applicant is a working interest owner in the Unit and has the right to drill thereon.
- 2. Applicant seeks to dedicate the above-referenced Unit to the following wells, referred to collectively as the Wells:
 - a. **Twisted Tea BS Fed Com 551H**, which is an oil well targeting the 3rd Bone Spring Formation that will be horizontally drilled from a surface hole location in the SW/4 of Section 31, Township 24 South, Range 29 East, targeting the 3rd Bone Spring Formation, with the first takepoint being approximately 330 feet FWL, and approximately 2540 feet FSL, to a bottom hole location in the SW/4 of Section 7, Township 25 South, Range 29 East, being approximately 330 feet FWL, and approximately 100 feet FSL;
 - b. **Twisted Tea BS Fed Com 552H**, which is an oil well targeting the 3rd Bone Spring Formation that will be horizontally drilled from a surface hole location in the SW/4 of Section 31, Township 24 South, Range 29 East, with the first takepoint being approximately 1000 feet FWL, and approximately 2540 feet FSL, to a bottom hole location in the SW/4 of Section 7, Township 25 South, Range 29 East, being approximately 1,000 feet FWL, and approximately 100 feet FSL;

- c. **Twisted Tea BS Fed Com 301H**, which is an oil well targeting the 1st Bone Spring Formation that will be horizontally drilled from a surface hole location SW/4 of Section 31, Township 24 South, Range 29 East, with the first takepoint being approximately 1000 feet FWL, and approximately 2540 feet FSL, to a bottom hole location in the SW/4 of Section 7, Township 25 South, Range 29 East, being approximately 1,000 feet FWL, and approximately 100 feet FSL;
- d. **Twisted Tea BS Fed Com 553H**, which is an oil well targeting the 3rd Bone Spring Formation that will be horizontally drilled from a surface hole located in the SW/4 of Section 31, Township 24 South, Range 29 East, with the first takepoint being approximately 1650 feet FWL, and approximately 2540 feet FSL, to a bottom hole location in the SW/4 of Section 7, Township 25 South, Range 29 East, being approximately 1650 feet FWL, and approximately 100 feet FSL;
- e. **Twisted Tea BS Fed Com 554H**, which is an oil well targeting the 3rd Bone Spring Formation that will be horizontally drilled from a surface hole located in the SW/4 of Section 31, Township 24 South, Range 29 East, with the first takepoint being approximately 2310 feet FWL, and approximately 2540 feet FSL, to a bottom hole location in the SW/4 of Section 7, Township 25 South, Range 29 East, being approximately 2310 feet FWL, and approximately 100 feet FSL; and
- f. **Twisted Tea BS Fed Com 302H**, which is an oil well targeting the 1st Bone Spring Formation that will be horizontally drilled from a surface hole located in the SW/4 of Section 31, Township 24 South, Range 29 East, with the first takepoint being approximately 2310 feet FWL, and approximately 2540 feet FSL, to a bottom hole location in the SW/4 of Section 7, Township 25 South, Range 29 East, being approximately 2310 feet FWL, and approximately 100 feet FSL.
- 3. The completed interval of the Wells will be orthodox and remain within 330-feet of the adjoining quarter-quarter section (or equivalent) tracts to allow inclusion of these proximity tracts within the proposed Unit under NMAC 19.15.16.15(B)(1)(6).
- 4. Applicant has undertaken diligent, good-faith efforts to obtain voluntary agreements from all interest owners to participate in the drilling of the Wells but has been unable to obtain voluntary agreements from all interest owners.

- 5. The approval of this Unit and pooling of uncommitted interests within the Unit will avoid the drilling of unnecessary wells, prevent waste, and protect correlative rights.
- 6. In order to allow Applicant to obtain it's just and fair share of the oil and gas underlying the subject lands, all uncommitted interests in the Unit should be pooled and Applicant should be designated the operator of the Wells and Unit.

WHEREFORE, Applicant requests this Application be set for hearing January 4, 2024, and that after notice and hearing, the Division enter an order

- A. Pooling all uncommitted interests in the Unit;
- B. Approving the Wells in the Unit;
- C. Designating Applicant as operator of the Unit and the Wells;
- D. Authorizing Applicant to recover its costs of drilling, equipping and completing the Wells;
- E. Approving the actual operating charges and costs of supervision while drilling and after completion, together with a provision adjusting the rates pursuant to the COPAS accounting procedures; and
- F. Imposing a 200% penalty for the risk assumed by Applicant in drilling and completing the Wells against any working interest owner who does not voluntarily participate in the drilling of the Wells.

Respectfully submitted,

HOLLIDAY ENERGY LAW GROUP, PC

Counsel for Marathon Oil Permian, LLC

/s/ Benjamin B. Holliday
Benjamin B. Holliday
107 Katherine Court, Suite 100
San Antonio, Texas 78209
Phone: (210) 469-3197
ben@theenergylawgroup.com
ben-svc@theenergylawgroup.com

Released to Imaging: 1/3/2024 31:45:55 (AM)

Application of Marathon Oil Permian LLC for Compulsory Pooling, Eddy County, New Mexico. Applicant seeks an order pooling all uncommitted interests in the Willow Lake; Bone Spring Formation underlying a 800-acre, more or less, standard horizontal spacing unit comprised of the SW/4 Section 31, Township 24 South, Range 29 East, and the W/2 Section 6 and W/2 Section 7, located in Township 25 South, Range 29 East, NMPM, Eddy County, New Mexico ("Unit"). The Unit will be dedicated to the following wells: a) Twisted Tea BS Fed Com 551H, which is an oil well that will be horizontally drilled from a surface hole location in the SW/4 of Section 31, Township 24 South, Range 29 East, to a bottom hole location in the SW/4 of Section 7, Township 25 South, Range 29 East, being approximately 330 feet FWL, and approximately 100 feet FSL ("551H Well"); b) Twisted Tea BS Fed Com 552H, which is an oil well that will be horizontally drilled from a surface hole location in the SW/4 of Section 31, Township 24 South, Range 29 East, to a bottom hole location in the SW/4 of Section 7, Township 25 South, Range 29 East, being approximately 1,000 feet FWL, and approximately 100 feet FSL ("552H Well"); c) Twisted Tea BS Fed Com 301H, which is an oil well that will be horizontally drilled from a surface hole location in the SW/4 of Section 31, Township 24 South, Range 29 East, to a bottom hole location in the SW/4 of Section 7, Township 25 South, Range 29 East, being approximately 1,000 feet FWL, and approximately 100 feet FSL ("301H Well"); d) Twisted Tea BS Fed Com 553H, which is an oil well that will be horizontally drilled from a surface hole located in the SW/4 of Section 31, Township 24 South, Range 29 East, to a bottom hole location in the SW/4 of Section 7, Township 25 South, Range 29 East, being approximately 1650 feet FWL, and approximately 100 feet FSL ("553H Well"); e) Twisted Tea BS Fed Com 554H, which is an oil well that will be horizontally drilled from a surface hole located in the SW/4 of Section 31, Township 24 South, Range 29 East, to a bottom hole location in the SW/4 of Section 7, Township 25 South, Range 29 East, being approximately 2310 feet FWL, and approximately 100 feet FSL ("554H Well"); and f) Twisted Tea BS Fed Com 302H, which is an oil well that will be horizontally drilled from a surface hole located in the SW/4 of Section 31, Township 24 South, Range 29 East, to a bottom hole location in the SW/4 of Section 7, Township 25 South, Range 29 East, being approximately 2310 feet FWL, and approximately 100 feet FSL ("302H Well"). The 551H Well, 552H Well, 301H Well, 553H Well, 554H Well, and 302H Well are referred to collectively herein as the "Wells." The completed interval of the Wells will be orthodox. Also, to be considered will be the cost of drilling and completing the Wells and the allocation of the cost, the designation of Applicant as the operator of the Wells, and a 200% charge for the risk involved in drilling and completing the Wells. The Wells are located 8 miles southwest of the town of Loving, New Mexico.

EXHIBIT A-3
LOCATION MAP
TWISTED TEA BS FED COM
PROPOSED HSU



Twisted Tea BS Fed Com Proposed HSU Location Plat

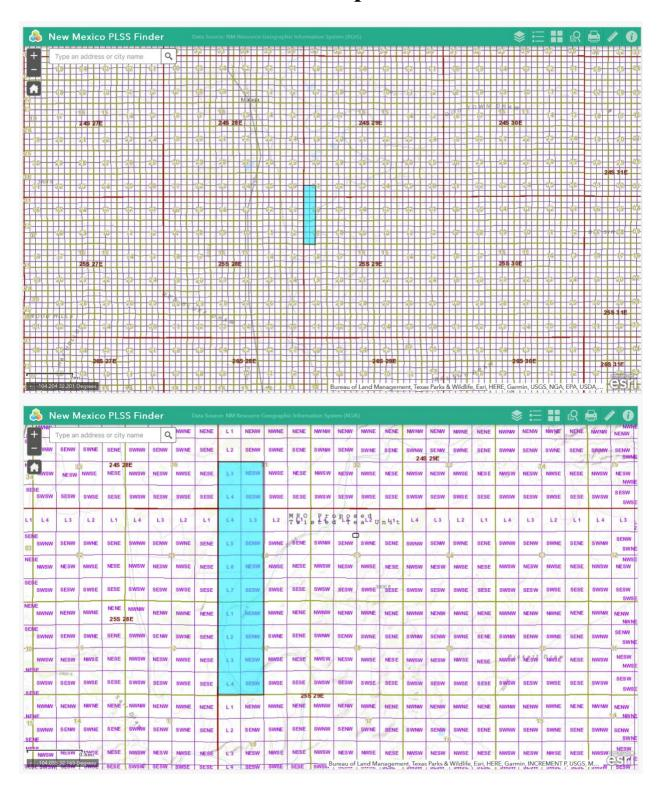


EXHIBIT A-4
TWISTED TEA BS FED COM
C-102 PLATS



<u>District I</u>
1625 N. French Dr., Hobbs, NM 88240
Phone: (575) 393-6161 Fax: (575) 393-0720
<u>District II</u>
811 S. First St., Artesia, NM 88210
Phone: (575) 748-1283 Fax: (575) 748-9720

<u>District III</u> 1000 Rio Brazos Road, Aztec, NM 87410 Phone: (505) 334-6178 Fax: (505) 334-6170 <u>District IV</u> 1220 S. St. Francis Dr., Santa Fe, NM 87505

1220 S. St. Francis Dr., Santa Fe, NM 87505 Phone: (505) 476-3460 Fax: (505) 476-3462

1 API Number

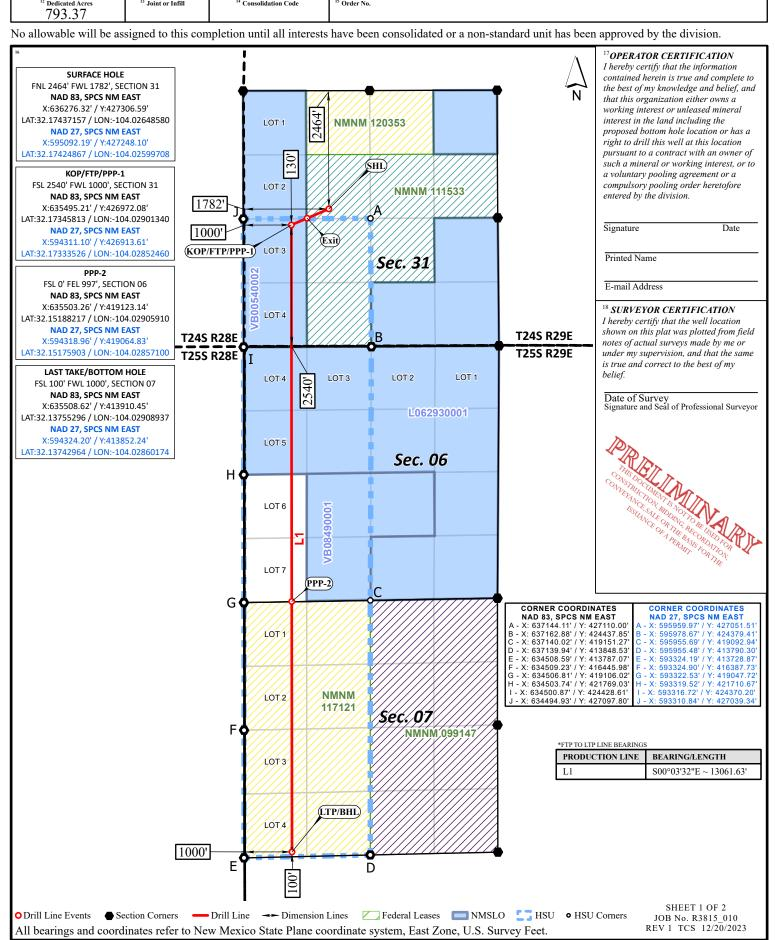
State of New Mexico
Energy, Minerals & Natural Resources Department
OIL CONSERVATION DIVISION
1220 South St. Francis Dr.
Santa Fe, NM 87505

Form C-102 Revised August 1, 2011 Submit one copy to appropriate District Office

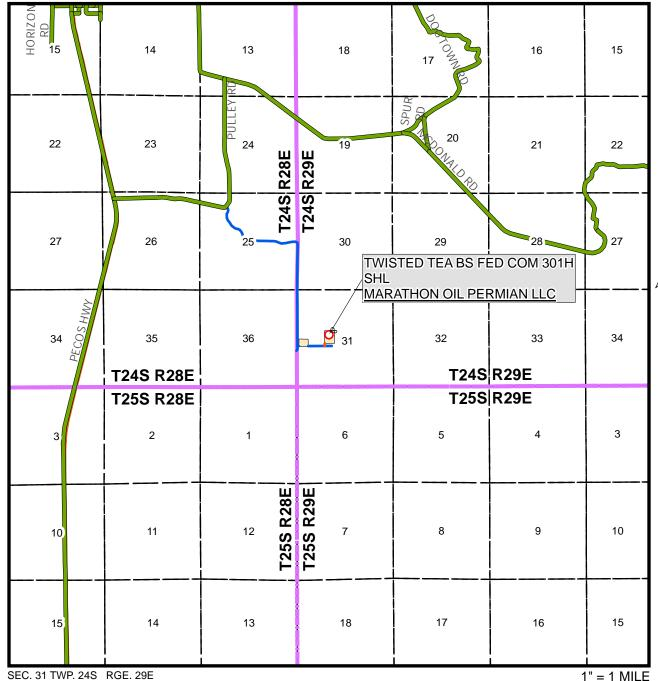
■ AMENDED REPORT

WELL LOCATION AND ACREAGE DEDICATION PLAT

' A	PI Number			Pool Code 64450)	WILLOW LAKE; BONE SPRING					
⁴ Property Co	de		•	TW	ISTED TEA		⁶ Well Number 301H				
⁷ OGRID No 37209				*Operator Name MARATHON OIL PERMIAN LLC					⁹ Elevation 2904'		
¹⁰ Surface Location											
UL or lot no. F	Section 31	Township 24S	Range 29E	Lot Idn	Feet from the 2464'	North/South line NORTH	Feet from the 1782'	East/West line WEST	EDDY		
11 Bottom Hole Location If Different From Surface											
UL or lot no. I /	Section 7	Township 25S	Range 20F	Lot Idn	Feet from the	North/South line	Feet from the	East/West line	County EDDV		



VICINITY MAP



SEC. 31 TWP. 24S RGE. 29E

SURVEY: N.M.P.M. COUNTY: EDDY

OPERATOR: MARATHON OIL PERMIAN LLC DESCRIPTION: 2464' FNL & 1782' FWL

ELEVATION: 2904'

LEASE: TWISTED TEA FED COM

U.S.G.S. TOPOGRAPHIC MAP: MALAGA, NM.

FROM THE MARATHON OFFICE AT 4111 TIDWELL, CARLSBAD, NM HEAD SOUTH ON TIDWELL RD TOWARD US HWY 285 N FOR 0.2 MILES. TURN LEFT ONTO US HWY 285 S, HEADING SOUTH, FOR 14.4 MILES TO PULLEY RD. TURN LEFT ONTO PULLEY RD, HEADING EAST, FOR 1.2 MILES TO A SHARP CURVE TO THE LEFT. TURN RIGHT ONTO A CALICHE ROAD, HEADING SOUTH, FOR 1.0 MILES TO A SHARP CURVE TO THE RIGHT. TURN RIGHT ONTO CALICHE ROAD, HEADING SOUTH, FOR 1.1 MILES TO AN EXISTING LEASE ROAD. TURN LEFT ONTO SAID EXISTING LEASE ROAD, FOR 1.1 MILES TO AN EXISTING LEASE ROAD. TURN LEFT ONTO SAID EXISTING LEASE ROAD,
HEADING EAST, FOR 0.3 MILES CROSSING THE SWEET TEA STATE WELL PAD TO THE PROPOSED 510 TRENTON STREET, WEST MONROE, LA 71291 LEASE ROAD. TURN LEFT ONTO THE PROPOSED LEASE ROAD FOR 150 FEET, ENTERING THE



PREPARED BY: 318-323-6900 OFFICE JOB No. R3815 010

<u>District I</u>
1625 N. French Dr., Hobbs, NM 88240
Phone: (575) 393-6161 Fax: (575) 393-0720
<u>District II</u>
811 S. First St., Artesia, NM 88210

Phone: (575) 748-1283 Fax: (575) 748-9720 <u>District III</u> 1000 Rio Brazos Road, Aztec, NM 87410 Phone: (505) 334-6178 Fax: (505) 334-6170

<u>District IV</u> 1220 S. St. Francis Dr., Santa Fe, NM 87505 Phone: (505) 476-3460 Fax: (505) 476-3462

F

State of New Mexico
Energy, Minerals & Natural Resources Department
OIL CONSERVATION DIVISION
1220 South St. Francis Dr.
Santa Fe, NM 87505

Form C-102 Revised August 1, 2011 Submit one copy to appropriate District Office

■ AMENDED REPORT

EDDY

WELL LOCATION AND ACREAGE DEDICATION PLAT

¹ API Number		² Pool Code	³ Pool Name					
		64450	E SPRING					
⁴ Property Code			operty Name	⁶ Well Number				
		TWISTED T	302H					
⁷ OGRID No.			perator Name	⁹ Elevation				
372098		MARATHON	2904'					
¹⁰ Surface Location								

	¹¹ Bottom Hole Location If Different From Surface											
ſ	UL or lot no.	Section	Township	Range	Lot Idn	Feet from the	North/South line	Feet from the	East/West line	County		
	N	7	25S	29E		100'	SOUTH	2301'	WEST	EDDY		
ı	12 Dedicated Acres	13 Jo	13 Joint or Infill		olidation Code	15 Order No.						
- 1	703 37											

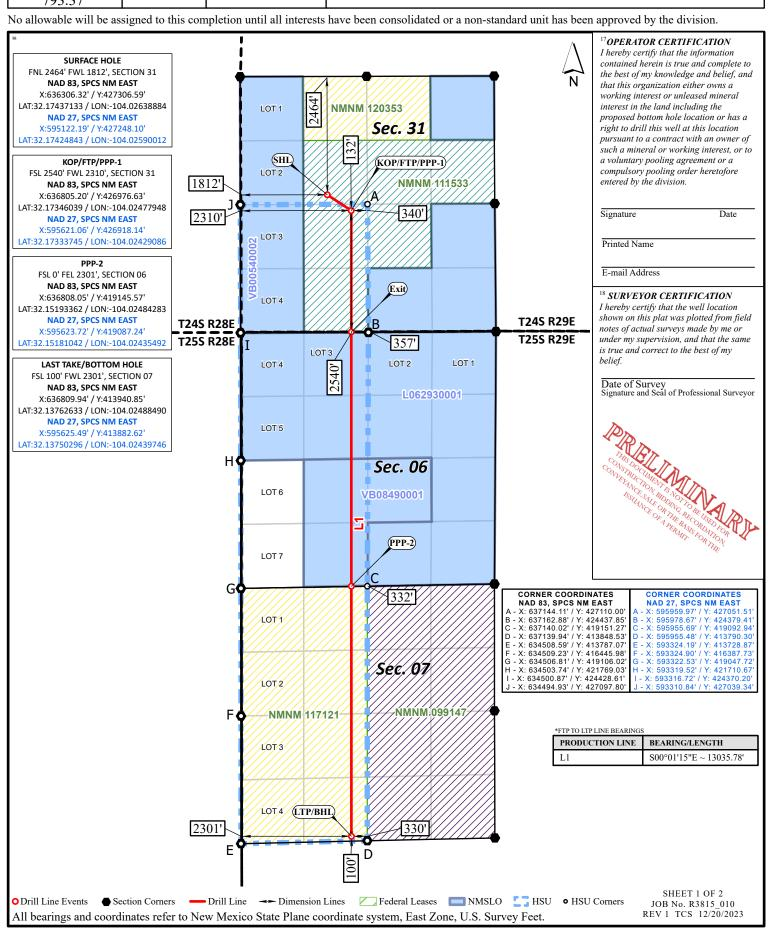
NORTH

1812'

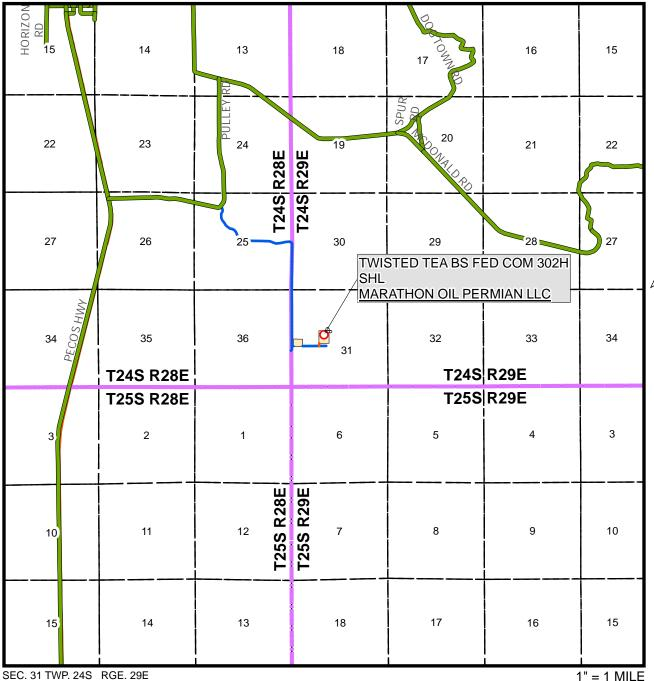
WEST

<u>2464'</u>

29E



VICINITY MAP



SEC. 31 TWP. 24S RGE. 29E

SURVEY: N.M.P.M. COUNTY: EDDY

OPERATOR: MARATHON OIL PERMIAN LLC DESCRIPTION: 2464' FNL & 1812' FWL

ELEVATION: 2904'

LEASE: TWISTED TEA FED COM

U.S.G.S. TOPOGRAPHIC MAP: MALAGA, NM.

FROM THE MARATHON OFFICE AT 4111 TIDWELL, CARLSBAD, NM HEAD SOUTH ON TIDWELL RD TOWARD US HWY 285 N FOR 0.2 MILES. TURN LEFT ONTO US HWY 285 S, HEADING SOUTH, FOR 14.4 MILES TO PULLEY RD. TURN LEFT ONTO PULLEY RD, HEADING EAST, FOR 1.2 MILES TO A SHARP CURVE TO THE LEFT. TURN RIGHT ONTO A CALICHE ROAD, HEADING SOUTH, FOR 1.0 MILES TO A SHARP CURVE TO THE RIGHT. TURN RIGHT ONTO CALICHE ROAD, HEADING SOUTH, FOR 1.1 MILES TO AN EXISTING LEASE ROAD. TURN LEFT ONTO SAID EXISTING LEASE ROAD, FOR 1.1 MILES TO AN EXISTING LEASE ROAD. TURN LEFT ONTO SAID EXISTING LEASE ROAD,
HEADING EAST, FOR 0.3 MILES CROSSING THE SWEET TEA STATE WELL PAD TO THE PROPOSED
LEASE ROAD. TURN LEFT ONTO THE PROPOSED LEASE ROAD FOR 150 FEET, ENTERING THE

318-323-6900 OFFICE



PREPARED BY: JOB No. R3815 010 <u>District I</u> 1625 N. French Dr., Hobbs, NM 88240 Phone: (575) 393-6161 Fax: (575) 393-0720 811 S. First St., Artesia, NM 88210 Phone: (575) 748-1283 Fax: (575) 748-9720

District III 1000 Rio Brazos Road, Aztec, NM 87410 Phone: (505) 334-6178 Fax: (505) 334-6170

<u>District IV</u> 1220 S. St. Francis Dr., Santa Fe, NM 87505 Phone: (505) 476-3460 Fax: (505) 476-3462

1 API Number

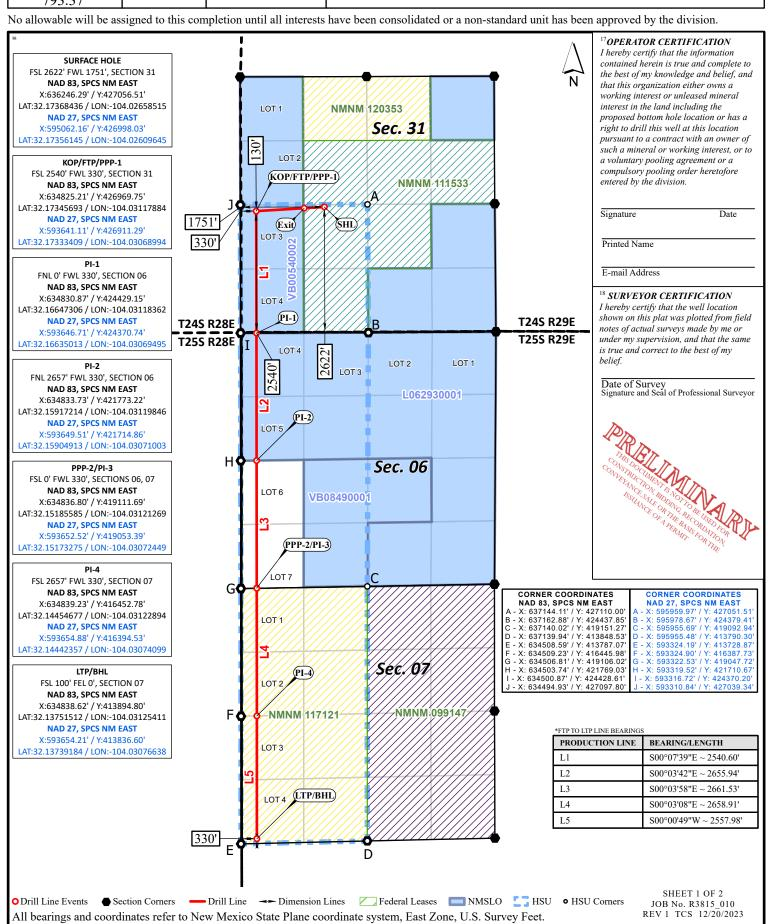
State of New Mexico Energy, Minerals & Natural Resources Department OIL CONSERVATION DIVISION 1220 South St. Francis Dr. Santa Fe, NM 87505

Form C-102 Revised August 1, 2011 Submit one copy to appropriate District Office

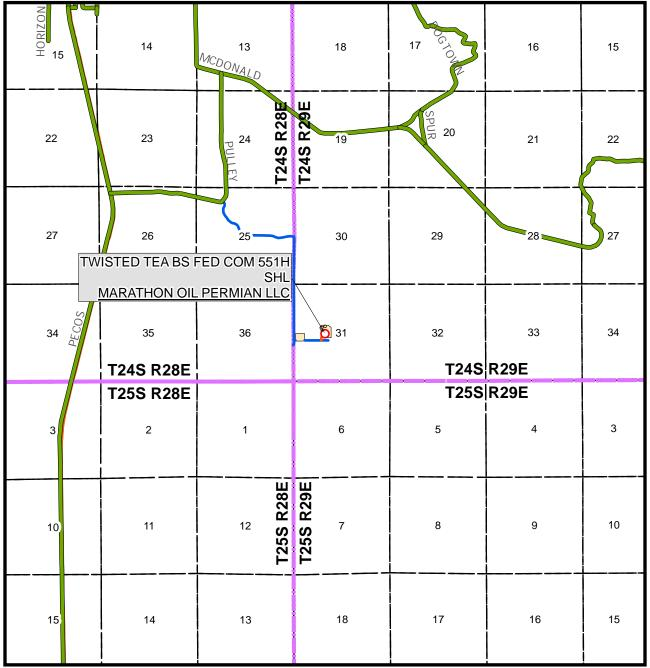
☐ AMENDED REPORT

WELL LOCATION AND ACREAGE DEDICATION PLAT

¹ A	PI Number			² Pool Code		³ Pool Name					
				64450)	WILLOW LAKE; BONE SPRING				1G	
⁴ Property Co	de			T X X		perty Name				6 Well Number	
				TW	ISTED II	EA BS FED COM				551H	
7 OGRID No				MAD		rator Name	<u> </u>			⁹ Elevation	
37209	8			MAR	CATHON C	<u> DIL PERMIAN LL</u>	C			2904'	
	¹⁰ Surface Location										
UL or lot no.	Section	Township	Range	Lot Idn	Feet from the	North/South line	Feet from the		West line	County	
K	31	24S	29E		2622'	SOUTH	1751'	W J	EST	EDDY	
	¹¹ Bottom Hole Location If Different From Surface										
UL or lot no.	Section	Township 25S	Range	Lot Idn	Feet from the	North/South line	Feet from the		West line	County	
L 4	29E		100'	SOUTH	330'	EA	AST	EDDY			
¹² Dedicated Acres 13 Joint or Infill 793.37		¹⁴ Cons	olidation Code	15 Order No.							
No allowable will	To allowable will be assigned to this completion until all interests have been consolidated or a non-standard unit has been approved by the division.										



VICINITY MAP



SEC. 31 TWP. 24S RGE. 29E

SURVEY: N.M.P.M. COUNTY: EDDY

OPERATOR: MARATHON OIL PERMIAN LLC DESCRIPTION: 2622' FSL & 1751' FWL

ELEVATION: 2904'

LEASE: TWISTED TEA FED COM

U.S.G.S. TOPOGRAPHIC MAP: MALAGA, NM.

FROM THE MARATHON OFFICE AT 4111 TIDWELL, CARLSBAD, NM HEAD SOUTH ON TIDWELL RD TOWARD US HWY 285 N FOR 0.2 MILES. TURN LEFT ONTO US HWY 285 S, HEADING SOUTH, FOR 14.4 MILES TO PULLEY RD. TURN LEFT ONTO PULLEY RD, HEADING EAST, FOR 1.2 MILES TO A SHARP CURVE TO THE LEFT. TURN RIGHT ONTO A CALICHE ROAD, HEADING SOUTH, FOR 1.0 MILES TO A SHARP CURVE TO THE RIGHT. TURN RIGHT ONTO CALICHE ROAD, HEADING SOUTH, FOR 1.1 MILES TO AN EXISTING LEASE ROAD, TURN LEFT ONTO SAID EXISTING LEASE ROAD, FOR 1.1 MILES TO AN EXISTING LEASE ROAD. TURN LEFT ONTO SAID EXISTING LEASE ROAD,
HEADING EAST, FOR 0.3 MILES CROSSING THE SWEET TEA STATE WELL PAD TO THE PROPOSED 510 TRENTON STREET, WEST MONROE, LA 71291 LEASE ROAD. TURN LEFT ONTO THE PROPOSED LEASE ROAD FOR 150 FEET, ENTERING THE



1" = 1 MILE

PREPARED BY: 318-323-6900 OFFICE JOB No. R3815 010

Released to SHATE TO SPEED OF THE STOPPAND TWISTED TEAFED COM WELL PAD.

<u>District I</u>
1625 N. French Dr., Hobbs, NM 88240
Phone: (575) 393-6161 Fax: (575) 393-0720
<u>District II</u>
811 S. First St., Artesia, NM 88210

Phone: (575) 748-1283 Fax: (575) 748-9720 <u>District III</u> 1000 Rio Brazos Road, Aztec, NM 87410 Phone: (505) 334-6178 Fax: (505) 334-6170

<u>District IV</u> 1220 S. St. Francis Dr., Santa Fe, NM 87505 Phone: (505) 476-3460 Fax: (505) 476-3462

1 API Number

State of New Mexico Energy, Minerals & Natural Resources Department OIL CONSERVATION DIVISION 1220 South St. Francis Dr. Santa Fe, NM 87505

Form C-102 Revised August 1, 2011 Submit one copy to appropriate District Office

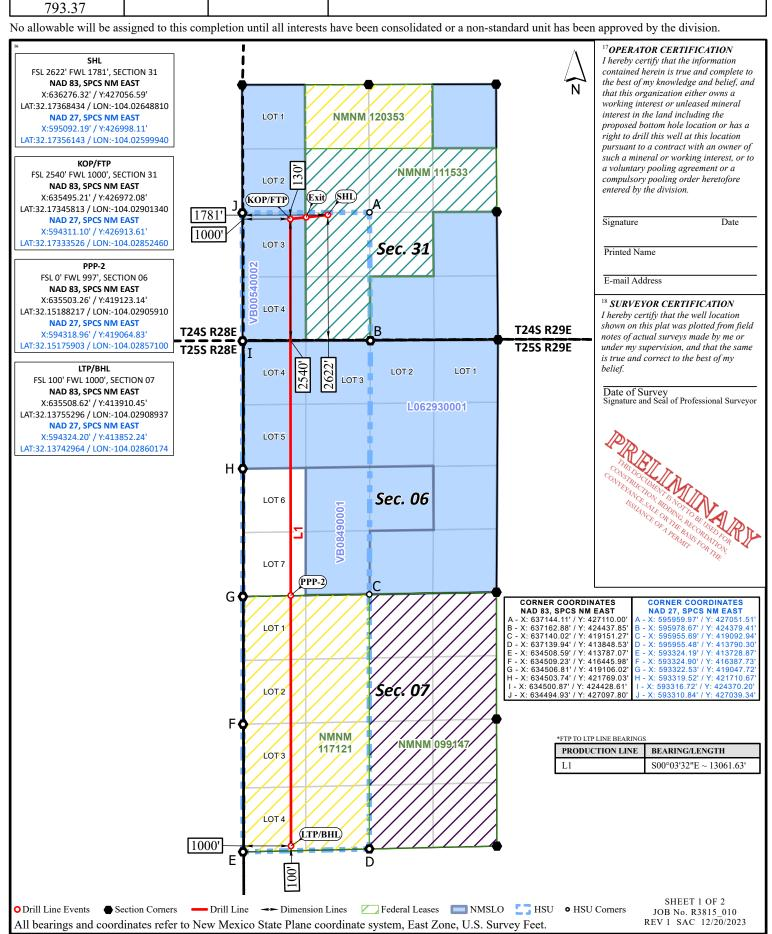
WILLOW LAKE; BONE SPRING

■ AMENDED REPORT

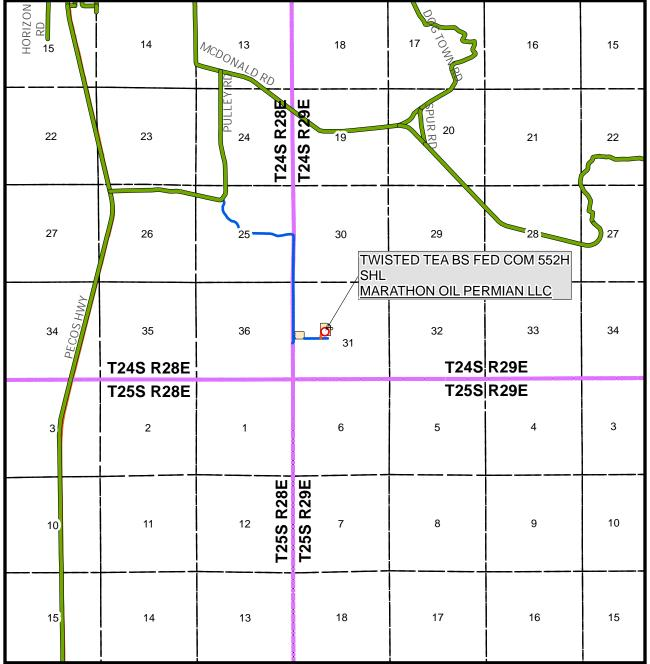
WELL LOCATION AND ACREAGE DEDICATION PLAT

64450

				· · · · · ·	,	1112				
⁴ Property Code				TWISTED TEA BS FED COM					⁶ Well Number 552H	
⁷ OGRID No 372098		* Operator Name MARATHON OIL PERMIAN LLC					⁹ Elevation 2904'			
	¹⁰ Surface Location									
UL or lot no.	Section	Township	Range	Lot Idn	Feet from the	North/South line	Feet from the	East/West line	County	
K	31	24S	29E		2622'	SOUTH	1781'	WEST	EDDY	
11 Bottom Hole Location If Different From Surface										
UL or lot no.	Section	Township	Range	Lot Idn	Feet from the	North/South line	Feet from the	East/West line	County	
L 4	7	25S	29E		100'	SOUTH	1000'	WEST	EDDY	
12 Dedicated Acres	13	Joint or Infill	14 Cons	olidation Code	15 Order No.	•				



VICINITY MAP



SEC. 31 TWP. 24S RGE. 29E

SURVEY: N.M.P.M. COUNTY: EDDY

OPERATOR: MARATHON OIL PERMIAN LLC DESCRIPTION: 2622' FSL & 1781' FWL

ELEVATION: 2904'

LEASE: TWISTED TEA FED COM

U.S.G.S. TOPOGRAPHIC MAP: MALAGA, NM.

FROM THE MARATHON OFFICE AT 4111 TIDWELL, CARLSBAD, NM HEAD SOUTH ON TIDWELL RD TOWARD US HWY 285 N FOR 0.2 MILES. TURN LEFT ONTO US HWY 285 S, HEADING SOUTH, FOR 14.4 MILES TO PULLEY RD. TURN LEFT ONTO PULLEY RD, HEADING EAST, FOR 1.2 MILES TO A SHARP CURVE TO THE LEFT. TURN RIGHT ONTO A CALICHE ROAD, HEADING SOUTH, FOR 1.0 MILES TO A SHARP CURVE TO THE RIGHT. TURN RIGHT ONTO CALICHE ROAD, HEADING SOUTH, FOR 1.1 MILES TO AN EXISTING LEASE ROAD, TURN LEFT ONTO SAID EXISTING LEASE ROAD, FOR 1.1 MILES TO AN EXISTING LEASE ROAD. TURN LEFT ONTO SAID EXISTING LEASE ROAD,
HEADING EAST, FOR 0.3 MILES CROSSING THE SWEET TEA STATE WELL PAD TO THE PROPOSED 510 TRENTON STREET, WEST MONROE, LA 71291 LEASE ROAD. TURN LEFT ONTO THE PROPOSED LEASE ROAD FOR 150 FEET, ENTERING THE



1" = 1 MILE

PREPARED BY: 318-323-6900 OFFICE JOB No. R3815 010

Released to SHATE TO SPEED OF THE STOPPAND TWISTED TEAFED COM WELL PAD.



<u>District I</u> 1625 N. French Dr., Hobbs, NM 88240 Phone: (575) 393-6161 Fax: (575) 393-0720 811 S. First St., Artesia, NM 88210

Phone: (575) 748-1283 Fax: (575) 748-9720 District III 1000 Rio Brazos Road, Aztec, NM 87410 Phone: (505) 334-6178 Fax: (505) 334-6170

<u>District IV</u> 1220 S. St. Francis Dr., Santa Fe, NM 87505 Phone: (505) 476-3460 Fax: (505) 476-3462

State of New Mexico Energy, Minerals & Natural Resources Department OIL CONSERVATION DIVISION 1220 South St. Francis Dr. Santa Fe, NM 87505

Form C-102 Revised August 1, 2011 Submit one copy to appropriate District Office

☐ AMENDED REPORT

EDDY

WELL LOCATION AND ACREAGE DEDICATION PLAT

¹ API Number		² Pool Code ³ Pool Name			
		64450 WILLOW LAKE; BONE		E SPRING	
4 Property Code			operty Name	⁶ Well Number	
		TWISTED T	EA BS FED COM	553H	
7 OGRID No.			perator Name	⁹ Elevation	
372098		MARATHON	OIL PERMIAN LLC	2903'	
		10 Surface	e Location		

2622'

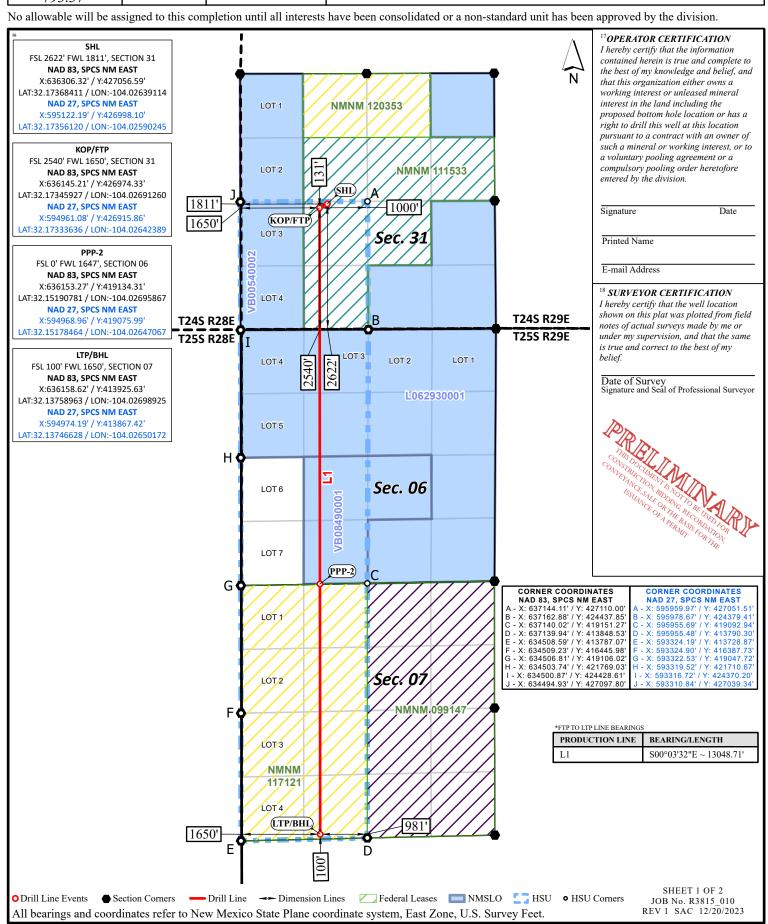
29E

11 Bottom Hole Location If Different From Surface									
UL or lot no.	Section	Township	Range	Lot Idn	Feet from the	North/South line	Feet from the	East/West line	County
N	7	25S	29E		100'	SOUTH	1650'	WEST	EDDY
12 Dedicated Acres 793 37	¹³ Jo	oint or Infill	¹⁴ Cons	solidation Code	15 Order No.				

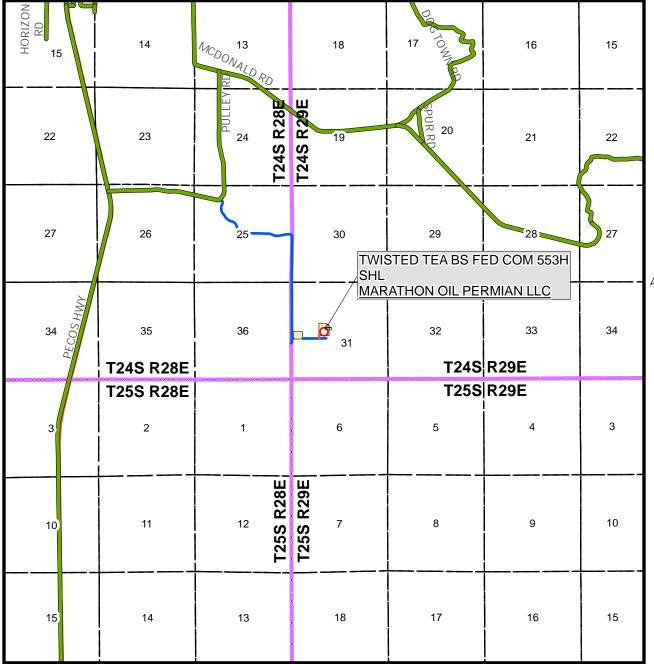
SOUTH

1811'

WEST



VICINITY MAP



SEC. 31 TWP. 24S RGE. 29E

SURVEY: N.M.P.M. COUNTY: EDDY

OPERATOR: MARATHON OIL PERMIAN LLC DESCRIPTION: 2622' FSL & 1811' FWL

ELEVATION: 2903'

LEASE: TWISTED TEA FED COM

U.S.G.S. TOPOGRAPHIC MAP: MALAGA, NM.

FROM THE MARATHON OFFICE AT 4111 TIDWELL, CARLSBAD, NM HEAD SOUTH ON TIDWELL RD TOWARD US HWY 285 N FOR 0.2 MILES. TURN LEFT ONTO US HWY 285 S, HEADING SOUTH, FOR 14.4 MILES TO PULLEY RD. TURN LEFT ONTO PULLEY RD, HEADING EAST, FOR 1.2 MILES TO A SHARP CURVE TO THE LEFT. TURN RIGHT ONTO A CALICHE ROAD, HEADING SOUTH, FOR 1.0 MILES TO A SHARP CURVE TO THE RIGHT. TURN RIGHT ONTO CALICHE ROAD, HEADING SOUTH, FOR 1.1 MILES TO AN EXISTING LEASE ROAD, TURN LEFT ONTO SAID EXISTING LEASE ROAD, FOR 1.1 MILES TO AN EXISTING LEASE ROAD. TURN LEFT ONTO SAID EXISTING LEASE ROAD,
HEADING EAST, FOR 0.3 MILES CROSSING THE SWEET TEA STATE WELL PAD TO THE PROPOSED 510 TRENTON STREET, WEST MONROE, LA 71291 LEASE ROAD. TURN LEFT ONTO THE PROPOSED LEASE ROAD FOR 150 FEET, ENTERING THE



1" = 1 MILE

PREPARED BY: 318-323-6900 OFFICE JOB No. R3815 010

Released to SHATE TO SPEED OF THE STOPPAND TWISTED TEAFED COM WELL PAD.



<u>District I</u>
1625 N. French Dr., Hobbs, NM 88240
Phone: (575) 393-6161 Fax: (575) 393-0720
<u>District II</u>
811 S. First St., Artesia, NM 88210

Phone: (575) 748-1283 Fax: (575) 748-9720 <u>District III</u> 1000 Rio Brazos Road, Aztec, NM 87410 Phone: (505) 334-6178 Fax: (505) 334-6170

<u>District IV</u> 1220 S. St. Francis Dr., Santa Fe, NM 87505 Phone: (505) 476-3460 Fax: (505) 476-3462

1 API Number

State of New Mexico
Energy, Minerals & Natural Resources Department
OIL CONSERVATION DIVISION
1220 South St. Francis Dr.
Santa Fe, NM 87505

Form C-102 Revised August 1, 2011 Submit one copy to appropriate District Office

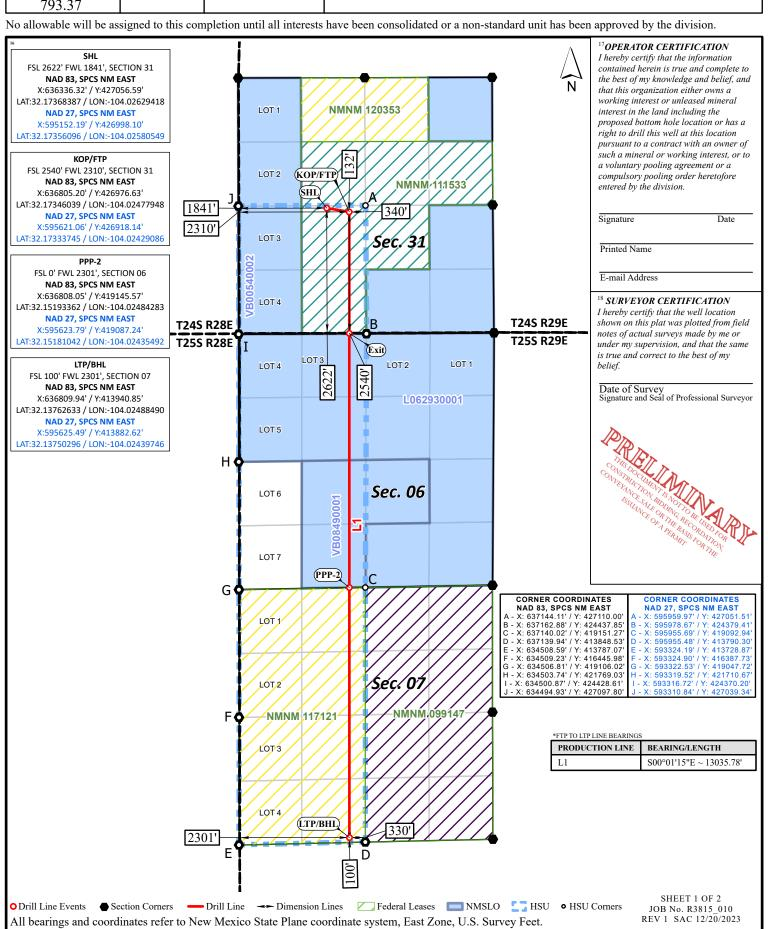
WILLOW LAKE; BONE SPRING

■ AMENDED REPORT

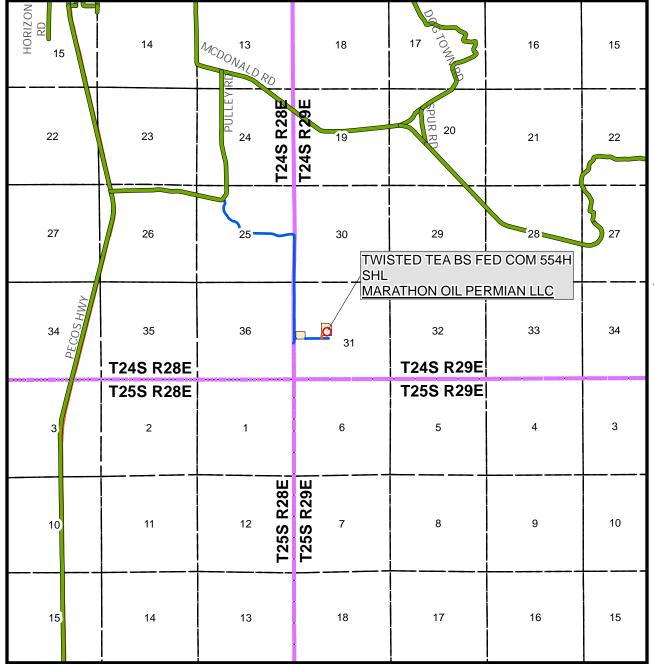
WELL LOCATION AND ACREAGE DEDICATION PLAT

64450

⁴ Property Coo	de						⁶ Well Number 554H		
⁷ OGRID No 372098		*Operator Name Selevation ARATHON OIL PERMIAN LLC 2904'							
					¹⁰ Surface Lo	ocation			
UL or lot no.	Section	Township	Range	Lot Idn	Feet from the	North/South line	Feet from the	East/West line	County
K	31	24S	29E		2622'	SOUTH	1841'	WEST	EDDY
			¹¹ B	ottom I	Hole Location	n If Different F	rom Surface		
UL or lot no.	Section	Township	Range	Lot Idn	Feet from the	North/South line	Feet from the	East/West line	County
N	7	25S	29E		100'	SOUTH	2301'	WEST	EDDY
Dedicated Acres	13 Je	oint or Infill	¹⁴ Cons	olidation Code	15 Order No.				



VICINITY MAP



SEC. 31 TWP. 24S RGE. 29E

SURVEY: N.M.P.M. COUNTY: EDDY

OPERATOR: MARATHON OIL PERMIAN LLC DESCRIPTION: 2622' FSL & 1841' FWL

ELEVATION: 2904'

LEASE: TWISTED TEA FED COM

U.S.G.S. TOPOGRAPHIC MAP: MALAGA, NM.

FROM THE MARATHON OFFICE AT 4111 TIDWELL, CARLSBAD, NM HEAD SOUTH ON TIDWELL RD TOWARD US HWY 285 N FOR 0.2 MILES. TURN LEFT ONTO US HWY 285 S, HEADING SOUTH, FOR 14.4 MILES TO PULLEY RD. TURN LEFT ONTO PULLEY RD, HEADING EAST, FOR 1.2 MILES TO A SHARP CURVE TO THE LEFT. TURN RIGHT ONTO A CALICHE ROAD, HEADING SOUTH, FOR 1.0 MILES TO A SHARP CURVE TO THE RIGHT. TURN RIGHT ONTO CALICHE ROAD, HEADING SOUTH, FOR 1.1 MILES TO AN EXISTING LEASE ROAD, TURN LEFT ONTO SAID EXISTING LEASE ROAD, FOR 1.1 MILES TO AN EXISTING LEASE ROAD. TURN LEFT ONTO SAID EXISTING LEASE ROAD,
HEADING EAST, FOR 0.3 MILES CROSSING THE SWEET TEA STATE WELL PAD TO THE PROPOSED 510 TRENTON STREET, WEST MONROE, LA 71291 LEASE ROAD. TURN LEFT ONTO THE PROPOSED LEASE ROAD FOR 150 FEET, ENTERING THE



1" = 1 MILE

PREPARED BY: 318-323-6900 OFFICE JOB No. R3815 010

Released to SHATE TO SPEED OF THE STOPPAND TWISTED TEAFED COM WELL PAD.



TAB 7

EXHIBIT A-5A TWISTED TEA BS FED COM SPACING UNIT PLAT



Received by OCD: 1/2/2024 9:50:58 PM Exhibit "A-5A" Lease Tract Map

Twisted Tea Fed Com 301H, 302H, 551H, 552H, 553H, 554H

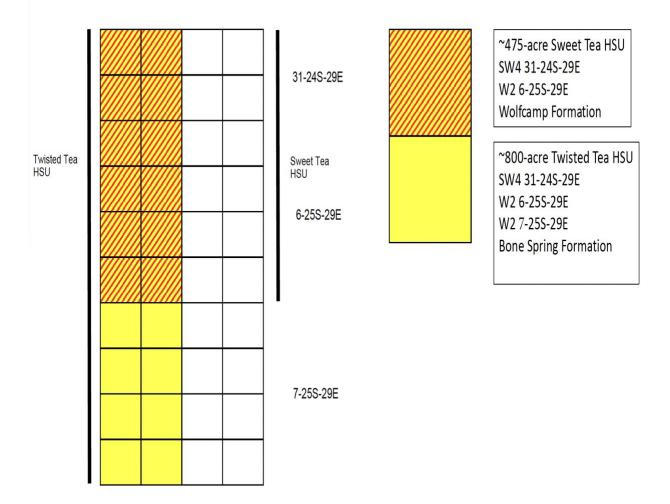
SW/4 of Section 31, - T24S-R29E, & W/2 of Sections 6 & 7 - T25S-R29E: 793.37 acres

Tr. 1		Tr. 2	
	L	K	CY1/4 6C 4' 24 24C 20E
	E	F	SW/4 of Section 31-24S-29E
Tr. 3	D	С	
	E	F	W/2 of Section 6-25S-29E
Tr. 4	L	Tr. 5 K	
	М	Tr. 6 N	
Tr. 7	D	С	
	E	F	W/2 of Section 7-25S-29E
	L	K	
	M	N	

		<u>Tract</u>
<u>Tract</u>	Acreage	<u>Percentage</u>
1	78.52	0.09897022
2	80.00	0.10083568
3	158.27	0.19949077
4	78.88	0.09942398
5	40.00	0.05041784
6	40.00	0.05041784
7	317.70	0.40044367
Total	793.37	1.00000000



Proposed 793.37-acre Twisted Tea BS Fed Com will be limited to Bone Spring Formation and OVERLAP the existing Sweet Tea HSU approved in Order No. R-20325 dated Jan. 29, 2019.



TAB 8

EXHIBIT A-5B TWISTED TEA BS FED COM OWNERSHIP



Exhibit "A-5B" Summary of Interests Twisted Tea Fed Com 301H, 302H, 551H, 552H, 553H, 554H SW/4 of Section 31, - T24S-R29E, & W/2 of Sections 6 & 7 - T25S-R29E: 793.37 acres

Committed Working Interest Owners	28.787185%
Marathon Oil Permian LLC	28.787185%
Uncommitted Working Interest Owners	71.212815%
Chevron USA Inc.	40.080290%
COG Operating LLC	19.021075%
XTO Holdings LLC	3.531869%
Oxy USA Inc.	3.324846%
The Allar Company	1.752614%
CD Ray Exploration LLC	1.223914%
Concho Oil & Gas LLC	1.001109%
Crump Family Partnership	0.422799%
Sonic Oil and Gas LP	0.398987%
SRR Permian LLC	0.179731%
Ernie Grodi	0.102979%
GE Rogers LLC	0.053611%
B F Albritton LLC	0.031445%
T C Energy LLC	0.031445%
TBO Energy LLC	<mark>0.019441%</mark>
Pontem Energy Partners I LP	0.016770%
Chief Capital II LLC	0.014947%
Llano Natural Resources LLC	<mark>0.002471%</mark>
Dorchester Minerals LP	0.002471%



Exhibit "A-5B" Summary of Interests
Twisted Tea Fed Com 301H, 302H, 551H, 552H, 553H, 554H
SW/4 of Section 31, - T24S-R29E, & W/2 of Sections 6 & 7 - T25S-R29E : 793.37 acres

ORRI Owners to be Pooled					
ANDROS MINERALS LLC	MEMORIAL MINERALS INC				
BRECK MINERALS LP	MICHAEL HAYES AND KATHRYN TTEES				
CALMETTO II LTD	OAK VALLEY MINERAL AND LAND LP				
CD RAY EXPLORATION LLC	PENASCO PETROLEUM LLC				
COMMUNITY MINERALS LLC	QUIENTESA ROYALTY LP				
CROWN OIL PARTNERS LP	ROLLA R HINKLE III				
DORCHESTER MINERALS LP	SMP PATRIOT MINERAL HOLDINGS LLC				
H M BETTIS INC	SONIC MINERALS LP				
HOU-TEX EXPLORATION INC	STILLWATER INVESTMENTS				
JAMES ADELSON AND FAMILY	STOVALL ENERGY LTD				
JOHN SALEH CHARITABLE FOUNDATION	TARPON INDUSTRIES CORP				
KENNETH C DICKESON	TERYN DALEY GONZALEZ				
L E OPPERMANN	THOMAS R SMITH				
LANELL JOY HONEYMAN	VALERIE BRANSON AND				
LESLIE ROBERT HONEYMAN TRUST	WT BOYLE AND COMPANY				
LIA CHARITABLE INVESTMENTS LLC	ZUNIS ENERGY LLC				
LLANO NATURAL RESOURCES LLC					



TAB9

EXHIBIT A-5C TWISTED TEA BS FED COM CONTACT INFORMATION



Unit Owner to be Force Pooled						
Name	Address	City				
Marathon Oil Permian LLC	990 Town & Country Boulevard	Houston, TX 77024				
Chevron USA Inc.	1400 Smith Street	Houston, TX 77002				
XTO Holdings LLC	22777 Springwoods Village Pkwy	Spring, TX 77389				
Oxy USA Inc.	5 Greenway Plaza, Suite 110	Houston, Texas 77046				
The Allar Company	PO Box 1567	Graham, TX 76450				
CD Ray Exploration LLC	4 Churchill Way	Midland, TX 79705				
Crump Family Partnership	PO Box 50820	Midland, TX 79710				
Sonic Oil and Gas LP	PO Box 1240	Graham, TX 76450				
SRR Permian LLC	1751 River Run	Fort Worth, TX 76107				
Ernie Grodi	3211 Rosemeade Drive Unit 1312	Fort Worth, TX, TEXAS 76116				
GE Rogers LLC	PO Box 1424	Graham, TX 76450				
B F Albritton LLC	PO Box 266	Graham, TX 76450				
T C Energy LLC	PO Box 1461	Graham, TX 76450				
TBO Energy LLC	PO Box 10502	Midland, TX 79701				
Pontem Energy Partners I LP	9001 Airport Freeway Suite 825	North Richland Hills, TX 76180				
Chief Capital II LLC	8111 Westchester Drive Suite 900	Dallas, TX 75225				
Llano Natural Resources LLC	PO Box 65318	Lubbock, TX 79464				
Dorchester Minerals LP	3838 Oak Lawn Avenue Suite 300	Dallas, TX 75219				
COG Operating LLC	600 W Illinois Ave	Midland TX 79701				
Concho Oil & Gas LLC	600 W Illinois Ave	Midland TX 79701				

ORRI Owners in Unit						
Name	Address	City				
ANDROS MINERALS LLC	1300 POST OAK BLVD STE 1025	HOUSTON, TEXAS 77056				
BRECK MINERALS LP	PO BOX 911	BRECKENRIDGE, TEXAS 76424				
CALMETTO II LTD	PO BOX 11107	MIDLAND, TEXAS 79702				
CD RAY EXPLORATION LLC	PO BOX 51608	MIDLAND, TEXAS 79710				
COMMUNITY MINERALS LLC	2925 RICHMOND AVE SUITE 1200	HOUSTON, TEXAS 77098				
CROWN OIL PARTNERS LP	PO BOX 50820	MIDLAND, TEXAS 79710				
DORCHESTER MINERALS LP	3838 OAK LAWN AVENUE SUITE 300	DALLAS, TEXAS 75219-4541				
H M BETTIS INC	PO BOX 1240	GRAHAM, TEXAS 76450				
HOU-TEX EXPLORATION INC	11060 TIMBERLINE ROAD	HOUSTON, TEXAS 77043				
JAMES ADELSON AND FAMILY	15 EAST 5TH ST STE 3300	TULSA, OKLAHOMA 74103				
JOHN SALEH CHARITABLE						
FOUNDATION	PO BOX 85460	WESTLAND, MICHIGAN 48185				
KENNETH C DICKESON	PO BOX 52470	MIDLAND, TEXAS 79710				
L E OPPERMANN	1505 NEELY	MIDLAND, TEXAS 79705				
LANELL JOY HONEYMAN	406 SKYWOOD CIRCLE	MIDLAND, TEXAS 79705				
LESLIE ROBERT HONEYMAN						
TRUST	406 SKYWOOD CIRCLE	MIDLAND, TEXAS 79705				

LJA CHARITABLE INVESTMENTS		
LLC	1717 WEST LOOP SOUTH STE 1800	HOUSTON, TEXAS 77027
LLANO NATURAL RESOURCES	1717 WEST LOOP SOOTH STE 1800	HOUSTON, TEXAS 77027
LLC	PO BOX 65318	LUBBOCK TEVAS 70464 E219
MEMORIAL MINERALS INC	11060 TIMBERLINE ROAD	LUBBOCK, TEXAS 79464-5318 HOUSTON, TEXAS 77043
MICHAEL HAYES AND KATHRYN		HOUSTON, TEXAS 77045
ITTEES		MIDLAND TEVAC 70707
OAK VALLEY MINERAL AND	3608 MEADOWRIDGE LANE	MIDLAND, TEXAS 79707
	DO DOV 50830	MIDLAND TEVAS 70710
LAND LP	PO BOX 50820	MIDLAND, TEXAS 79710
PENASCO PETROLEUM LLC	PO BOX 4168	ROSWELL, NEW MEXICO 88202-4
QUIENTESA ROYALTY LP	508 W WALL STREET SUITE 1220	MIDLAND, TEXAS 79701
ROLLA R HINKLE III	PO BOX 2292	ROSWELL, NEW MEXICO 88202
SMP PATRIOT MINERAL	4440 4440 5 4440 5 4440 6 6 4440 6 6 4440 6 6 4440 6 6 6 6	DALLAG TEVAG 75040
HOLDINGS LLC	4143 MAPLE AVE STE 500	DALLAS, TEXAS 75219
SONIC MINERALS LP	PO BOX 1240	GRAHAM, TEXAS 76450
STILLWATER INVESTMENTS	PO BOX 8470	MIDLAND, TEXAS 79708
STOVALL ENERGY LTD	PO BOX 10	GRAHAM, TEXAS 76450
TARPON INDUSTRIES CORP	PO BOX 52002	MIDLAND, TEXAS 79710
TERYN DALEY GONZALEZ	11410 TOPEKA AVE	LUBBOCK, TEXAS 79424
THOMAS R SMITH	5705 PINEHURST DR	FARMINGTON, NEW MEXICO 874
VALERIE BRANSON AND	600 ELORA DR	CARLSBAD, NEW MEXICO 88220
WT BOYLE AND COMPANY	P O BOX 1240	GRAHAM, TEXAS 76450
ZUNIS ENERGY LLC	15 E 5TH STREET SUITE 3300	TULSA, OKLAHOMA 74103-4340
		1
	WIOs in wells not already listed above	
Name	Address	City
Name HUNTSMAN RESOURCES LLC		
	Address	City

TAB 10

EXHIBIT A-6 TWISTED TEA BS FED COM CERTIFIED MAILING PROOF



Marathon Oil Permian LLC

Case No. 24081 – Application of Marathon Oil Permian LLC for Compulsory Pooling, Eddy County, NM – Twisted Tea BS Fed Com 551H, 552H, 301H, 553H, 554H and 302H Wells January 4, 2024 Hearing

WORKING INTEREST PARTY(IES)

	Entity	Date Letter Mailed	Certified Mail Number	Status of	Date
	·			Delivery	Received
	Marathon Oil Permian LLC	December 13, 2023	9589 0710 5270 0942 4889 49	Delivered	12/19/2023
	990 Town & Country Boulevard				Green card
1.	Houston, TX 77024				received.
	Chevron USA Inc.	December 13, 2023	9589 0710 5270 0942 4889 71	Delivered	12/20/2023
2.	1400 Smith Street				Green card
	Houston, TX 77002				received.
	XTO Holdings LLC	December 13, 2023	9589 0710 5270 0942 4888 64	Delivered.	12/18/2023
3.	22777 Springwoods Village Pkwy				Green card
	Spring, TX 77389				received.
	Oxy USA Inc.	December 13, 2023	9589 0710 5270 0942 4888 57	Delivered.	12/18/2023
4.	5 Greenway Plaza, Suite 110				Green card
	Houston, TX 77046				received.
	The Allar Company	December 13, 2023	9589 0710 5270 0942 4888 40	Delivered	See USPS
	P.O. Box 1567				delivery
5.	Graham, TX 76450				confirmation
	CD Ray Exploration LLC	December 13, 2023	9589 0710 5270 0942 4888 33	Delivered	12/19/2023
	4 Churchill Way				Green card
6.	Midland, TX 79705				received.
	Crump Family Partnership	December 13, 2023	9589 0710 5270 0942 4888 26	Delivered	See USPS
7.	P.O. Box 50820				delivery
	Midland, TX 79710				confirmation

	Sonic Oil and Gas LP	December 13, 2023	9589 0710 5270 0942 4888 19	Delivered	See USPS
	P.O. Box 1240				delivery
8.	Graham, TX 76450				confirmation
	SRR Permian LLC	December 13, 2023	9589 0710 5270 0942 4888 02	Delivered	12/15/2023
	1751 River Run				Green card
9.	Fort Worth, TX 76107				received
	Ernie Grodi	December 13, 2023	9589 0710 5270 0942 4887 96	Delivered.	12/15/2023
	3211 Rosemeade Dr. Unit 1312				Green card
10.	Fort Worth, TX 76116				received.
	GE Rogers LLC	December 13, 2023	9589 0710 5270 0942 4887 89	Delivered.	12/15/2023
11.	P.O. Box 1424				Green card
	Graham, TX 76450				received.
	B F Albritton LLC	December 13, 2023	9589 0710 5270 0942 4887 72	Delivered.	12/16/2023
12.	P.O. Box 266				Green card
	Graham, TX 76450				received.
	T C Energy LLC	December 13, 2023	9589 0710 5270 0942 4887 58	Delivered.	12/19/2023
13.	P.O. Box 1461				Green card
	Graham, TX 76450				received.
	TBO Energy LLC	December 13, 2023	9589 0710 5270 0942 4887 41	Delivered.	12/15/2023
	P.O. Box 10502				Green card
14.	Midland, TX 79701				received.
	Pontem Energy Partners I LP	December 13, 2023	9589 0710 5270 0942 4887 34	Delivered.	12/15/2023
	9001 Airport Freeway Ste 825				Green card
15.	North Richland Hills, TX 76180				received.
	Chief Capital II LLC	December 13, 2023	9589 0710 5270 0942 4887 27	Delivered.	12/15/2023
16.	8111 Westchester Dr., Ste 900				Green card
	Dallas, TX 75225				received.
	Llano Natural Resources LLC	December 13, 2023	9589 0710 5270 0942 4888 88	Delivered.	12/19/2023
	P.O. Box 65318				Green card
17.	Lubbock, TX 79464				received.
	Dorchester Minerals LP	December 13, 2023	9589 0710 5270 0942 4922 50	Delivered.	12/18/2023
	3838 Oak Lawn Ave., Ste 300				Green card
18.	Dallas, TX 75219				received.

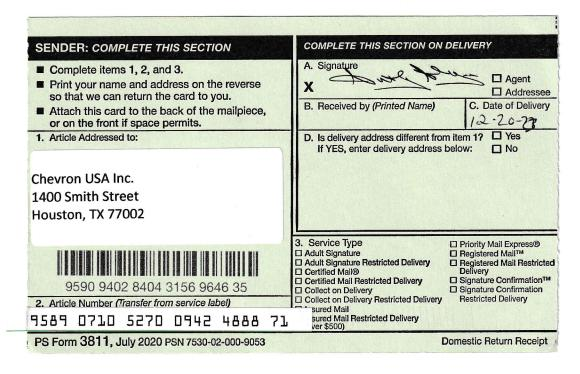
	COG Operating LLC	December 13, 2023	9589 0710 5270 0942 4889 25	Delivered.	12/15/2023
	600 W Illinois Ave				Green card
19.	Midland, TX 79701				received.
	Concho Oil & Gas LLC	December 13, 2023	9589 0710 5270 0942 4961 80	Delivered.	12/15/2023
	600 W Illinois Ave				Green card
20.	Midland, TX 79701				received.
	Huntsman Resources LLC	December 13, 2023	9589 0710 5270 0942 4889 32		See USPS
	1415 S. Voss, Suite 110-105				delivery
21.	Houston, TX 77057				confirmation
	Andros Minerals LLC	December 13, 2023	9589 0710 5270 0764 7399 91		See USPS
	1300 Post Oak Blvd, Ste 1025				delivery
22.	Houston, Texas 77056				confirmation
	Breck Minerals LP	December 13, 2023	9589 0710 5270 0764 7379 11		See USPS
	PO Box 911				delivery
23.	Breckenridge, Texas 76424				confirmation
	Calmetto II Ltd	December 13, 2023	9589 0710 5270 0764 7379 28		See USPS
	PO Box 11107				delivery
24.	Midland, Texas 79702				confirmation
	CD Ray Exploration LLC	December 13, 2023	9589 0710 5270 0764 7379 59		See USPS
	PO Box 51608				delivery
25.	Midland, Texas 79710				confirmation
	Community Minerals LLC	December 13, 2023	9589 0710 5270 0764 7379 42		See USPS
	2925 Richmond Ave, Ste 1200				delivery
26.	Houston, Texas 77098				confirmation
	Crown Oil Partners LP	December 13, 2023	9589 0710 5270 0764 7379 35		See USPS
	PO Box 50820				delivery
27.	Midland, Texas 79710				confirmation
	Dorchester Minerals LP	December 13, 2023	9589 0710 5270 0764 7380 17		See USPS
	3838 Oak Lawn Ave, Ste 300				delivery
28.	Dallas, Texas 75219-4541				confirmation
	H M Bettis Inc	December 13, 2023	9589 0710 5270 0764 7379 73		See USPS
	PO Box 1240				delivery
29.	Graham, Texas 76450				confirmation

	Hou-Tex Exploration Inc	December 13, 2023	9589 0710 5270 0764 7379 66	See USPS
	11060 Timberline Rd			delivery
30.	Houston, Texas 77043			confirmation
	James Adelson and Family	December 13, 2023	9589 0710 5270 0764 7380 48	See USPS
	15 East 5 th St, Ste 3300			delivery
31.	Tulsa, Oklahoma 74103			confirmation
	John Saleh Charitable Foundation	December 13, 2023	9589 0710 5270 0764 7380 31	See USPS
	PO Box 85460			delivery
32.	Westland, Michigan 48185			confirmation
	Kenneth C Dickeson	December 13, 2023	9589 0710 5270 0764 7380 24	See USPS
	PO Box 52470			delivery
33.	Midland, Texas 79710			confirmation
	L E Oppermann	December 13, 2023	9589 0710 5270 0764 7380 55	See USPS
	1505 Neely			delivery
34.	Midland, Texas 79705			confirmation
	Lanell Joy Honeyman	December 13, 2023	9589 0710 5270 0764 7380 79	See USPS
	406 Skywood Circle			delivery
35.	Midland, Texas 79705			confirmation
	Leslie Robert Honeyman Trust	December 13, 2023	9589 0710 5270 0764 7380 86	See USPS
	406 Skywood Circle			delivery
36.	Midland, Texas 79705			confirmation
	LJA Charitable Investments LLC	December 13, 2023	9589 0710 5270 0764 7381 16	See USPS
	1717 West Loop South, Ste 1800			delivery
37.	Houston, Texas 77027			confirmation
	Llano Natural Resources LLC	December 13, 2023	9589 0710 5270 0764 7381 09	See USPS
	PO Box 65318			delivery
38.	Lubbock, Texas 79464-5318			confirmation
	Memorial Minerals Inc	December 13, 2023	9589 0710 5270 0764 7380 93	See USPS
	11060 Timberline Road			delivery
39.	Houston, Texas 77043			confirmation
	Michael Hayes & Katheryn TTEES	December 13, 2023	9589 0710 5270 0764 7381 23	See USPS
	3608 Meadowridge Lane	, ,		delivery
40.	Midland, Texas 79707			confirmation

	Oak Valley Mineral and Land LP	December 13, 2023	9589 0710 5270 0764 7381 30	See USPS
	PO Box 50820			delivery
41.	Midland, Texas 79710			confirmation
	Penasco Petroleum LLC	December 13, 2023	9589 0710 5270 0764 7381 47	See USPS
	PO Box 4168			delivery
42.	Roswell, New Mexico 88202-4168			confirmation
	Quientesa Royalty LP	December 13, 2023	9589 0710 5270 0764 7381 54	See USPS
	508 W Wall Street, Ste 1220			delivery
43.	Midland, Texas 79701			confirmation
	Rolla R Hinkle III	December 13, 2023	9589 0710 5270 0764 7381 61	See USPS
	PO Box 2292			delivery
44.	Roswell, New Mexico 88202			confirmation
	SMP Patriot Mineral Holdings LLC	December 13, 2023	9589 0710 5270 0764 7381 78	See USPS
	143 Maple Ave, Ste 500			delivery
45.	Dallas, Texas 75219			confirmation
	Sonic Minerals LP	December 13, 2023	9589 0710 5270 0764 7378 74	See USPS
	PO Box 1240			delivery
46.	Graham, Texas 76450			confirmation
	Stillwater Investments	December 13, 2023	9589 0710 5270 0764 7381 85	See USPS
	PO Box 8470			delivery
47.	Midland, Texas 79708			confirmation
	Stovall Energy Ltd	December 13, 2023	9589 0710 5270 0764 7378 81	See USPS
	PO Box 10			delivery
48.	Graham, Texas 76450			confirmation
	Tarpon Industries Corp	December 13, 2023	9589 0710 5270 0764 7378 98	See USPS
	PO Box 52002			delivery
49.	Midland, Texas 79710			confirmation
	Teryn Daley Gonzalez	December 13, 2023	9589 0710 5270 0764 7386 80	See USPS
	11410 Topeka Ave			delivery
50.	Lubbock, Texas 79424			confirmation
	Thomas R Smith	December 13, 2023	9589 0710 5270 0764 7386 73	See USPS
	5705 Pinehurst Dr			delivery
51.	Farmington, New Mexico 87402			confirmation

	Valerie Branson	December 13, 2023	9589 0710 5270 0764 7387 03	See USPS
	600 Elora Dr			delivery
52.	Carlsbad, New Mexico 88220			confirmation
	WT Boyle And Company	December 13, 2023	9589 0710 5270 0764 7387 10	See USPS
	PO Box 1240			delivery
53.	Graham, Texas 76450			confirmation
	Zunis Energy LLC	December 13, 2023	9589 0710 5270 0764 7386 97	See USPS
	15 E 5 th St, Ste 3300			delivery
54.	Tulsa, Oklahoma 74103-4340			confirmation

7	
40	Domestic Mail Only
40	For delivery information visit our water's
49	OFFICIAL USE
ru	Certified Mail Fee
14	S
	Extra Services & Fees (check box, add fee as appropriate) Return Receipt (hardcopy)
	Return Receipt (electronic) \$ Postmark
5270	☐ Certifled Mail Restricted Delivery \$ Here ☐ Adult Signature Required \$
ū	Adult Signature Restricted Delivery \$ 0
ц,	Postage 7:65
┌┤	Total Postage and Fees
07.70	Chevron USA Inc.
	Sent To 1400 Smith Street
	The second secon
58	Street and Apt. No., or POB Houston, TX 77002
<u>-</u>	City, State, ZiP+4®
	7,,
	PS Form 3800, January 2023 PSN 7530-02-000-9047 See Reverse for Instructions







COMPLETE THIS SECTION ON DELIVERY

B. Received by (Printed Name)

ed Mail Restricted Delivery

Agent Agent

Delivery

Restricted Delivery

☐ Addressee

Page 60 of 203

C. Date of Delivery

☐ Yes

П No

☐ Priority Mail Express®

□ Registered Mail™

☐ Registered Mail Restricted

☐ Signature Confirmation™

☐ Signature Confirmation

Released to Imaging: 1/3/2024 11:45:55 AM(over \$500) PS Form 3811, July 2020 PSN 7530-02-000-9053 Domestic Return Receipt

ILS Postal Service Received by OCD: 1/2/2024 9:50:58 Page 61 of 203 m Domestic Mail Only 88 For delivery information, visit our website at www.usps.com.9. Certified Mail Fee N 11 Extra Services & Fees (check box, add fee as appropriate) Return Receipt (hardcopy) Return Receipt (electronic) ostmark Certified Mail Restricted Delivery Adult Signature Required Adult Signature Restricted Delivery Postage Total Postage and Fees Sent To CD Ray Exploration LLC 40 Street and Apt. No., or PO Bo S 4 Churchill Way City, State, ZIP+4 Midland, TX 79705 PS Form 3800, January 202 tructions COMPLETE THIS SECTION ON DELIVERY SENDER: COMPLETE THIS SECTION A. Signatu ■ Complete items 1, 2, and 3. ☐ Agent ■ Print your name and address on the reverse ☐ Addressee so that we can return the card to you. C. Date of Delivery (Printed Vame) ■ Attach this card to the back of the mailpiece, or on the front if space permits. D. Is delivery address different from item 1? ☐ Yes 1. Article Addressed to: If YES, enter delivery address below: □ No CD Ray Exploration LLC 4 Churchill Way Midland, TX 79705 3. Service Type □ Priority Mail Express® ☐ Registered Mail™ □ Adult Signature ☐ Adult Signature Restricted Delivery □ Registered Mail Restricted Delivery ☐ Certified Mail® ☐ Signature Confirmation™ □ Certified Mail Restricted Delivery 9590 9402 8404 3156 9650 45 ☐ Signature Confirmation □ Collect on Delivery ☐ Collect on Delivery Restricted Delivery Restricted Delivery Article Number (Transfer from service label) ed Mail Restricted Delivery \$500)

Page 62 of 203

COMPLETE THIS SECTION ON DELIVERY

X

☐ Agent

☐ Addressee

C. Date of Delivery

B. Received by (Printed Name) D. Is delivery address different from item 1? If YES, enter delivery address below:

П No

☐ Priority Mail Express®

☐ Registered Mail Restricted Delivery

☐ Signature Confirmation™

☐ Signature Confirmation

Restricted Delivery

☐ Registered Mail™

so that we can return the card to you.

Attach this card to the back of the mailpiece.

or on the front if space permits.

1. Article Addressed to:

40 88

5

SRR Permian LLC 1751 River Run Fort Worth, TX 76107



2. Article Number (Transfer from service label)

the mar sing 193721024 HO4505 500M

☐ Collect on Delivery ☐ Collect on Delivery Restricted Delivery

Incured Mail red Mail Restricted Delivery

☐ Adult Signature Restricted Delivery

☐ Certified Mail Restricted Delivery

Service Type

☐ Adult Signature

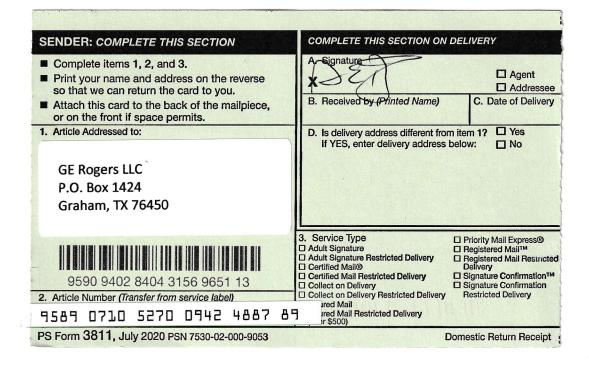
☐ Certified Mail®

PS Form 3811, July 2020 PSN 7530-02-000-9053

Domestic Return Receipt



PM =0	U.S. Postal Service [™] CERTIFIED MAIL [®] RECEIPT
887	Domestic Mail Only For delivery information, visit our website at www.usps.com®.
ⅎ	OFFICIAL USE
0942	Certified Mail Fee \$ Extra Services & Fees (check box, add fee as appropriate)
	Return Receipt (hardcopy) Return Receipt (hardcopy) Postmark
5270	Certified Mail Restricted Delivery \$ Here
51	Adult Signature Restricted Delivery \$
07.70	\$ Total Postage and Fees
70	\$ Sent To GE Rogers LLC
89	Street and Apt. No., or PO Box No. P.O. Box 1424
95	City, State, ZIP+48 Graham, TX 76450
	PS Form 3800, January 2023 PSN structions



Page 65 of 203

☐ Agent ☐ Addressee C. Date of Delivery

☐ Yes

TI No

PS Form 3811, July 2020 PSN 7530-02-000-9053

Domestic Return Receipt

☐ Priority Mail Express®

☐ Registered Mail Restricted

☐ Signature Confirmation™

☐ Signature Confirmation

Restricted Delivery

☐ Registered Mail™

Delivery

SENDER: COMPLETE THIS SECTION	COMPLETE THIS SECTION ON DELIVERY
 Complete items 1, 2, and 3. Print your name and address on the reverse so that we can return the card to you. Attach this card to the back of the mailpiece, or on the front if space permits. Article Addressed to: T C Energy LLC P.O. Box 1461 Graham, TX 76450 	A. Signature X Agent Addressee B. Received by (Printed Name) C. Date of Delivery /2/15/23 D. Is delivery address different from item 17 If YES, enter delivery address below: No
9590 9402 8404 3156 9650 83 2. Article Number (Transfer from service label) 7518 7717 5777 0942 4887	3. Service Type □ Adult Signature □ Adult Signature Restricted Delivery □ Certified Mail Restricted Delivery □ Collect on Delivery □ Collect on Delivery □ Collect on Delivery Restricted Delivery □ red Mail Restricted Delivery □ Restricted Delivery □ Restricted Delivery
9589 0710 5270 0942 4887 PS Form 3811, July 2020 PSN 7530-02-000-9053	Domestic Return Receipt

U.S. Postal Service™ # Domestic Mail Only -488, For delivery information, visit our website at www.usps.com® Certified Mail Fee # 0 Extra Services & Fees (check box, add fee as appropriate) Return Receipt (hardcopy) Return Receipt (electronic) Certified Mail Restricted Delivery Adult Signature Required Adult Signature Restricted Delivery \$ Postage 9.65 Total Postage and Fees Sent To • TBO Energy LLC 40 Street and Apt. No., or PO Box N S P.O. Box 10502 City. State. ZIP+46 Midland, TX 79701 PS Form 3800, January 2023 COMPLETE THIS SECTION ON DELIVERY SENDER: COMPLETE THIS SECTION A. Signatur ■ Complete items 1, 2, and 3. ■ Print your name and address on the reverse so that we can return the card to you. B. Received by (Brinted Name) ■ Attach this card to the back of the mailpiece, or on the front if space permits. D. Is delivery address different from item 1? 1 Article Addressed to: If YES, enter delivery address below: **TBO Energy LLC** P.O. Box 10502 Midland, TX 79701 Service Type ☐ Adult Signature ☐ Adult Signature Restricted Delivery ☐ Certified Mail® ☐ Certified Mail Restricted Delivery 9590 9402 7195 1284 5013 55 ☐ Collect on Delivery

PS Form 3811, July 2020 PSN 7530-02-000-9053

2 Article Number (Transfer from service label)

Domestic Return Receipt

☐ Priority Mail Express® ☐ Registered Mail™

Delivery

☐ Collect on Delivery Restricted Delivery

ured Mail Restricted Delivery

ured Mail

☐ Registered Mail Restricte

☐ Signature Confirmation™

☐ Signature Confirmation

Restricted Delivery

☐ Agent

C. Date of Delivery

□ No

☐ Addressee

Page 67 of 203

1E 2	CERTIFIED MAIL® RECEIPT Domestic Mail Only
488	For delivery information, visit our website at www.usps.com ^o .
9589 0710 5270 0942	Certified Mail Fee \$ Extra Services & Fees (check box, add fee as appropriate) Return Receipt (nardoopy) Return Receipt (nardoopy) Return Receipt (nardoopy) Adult Signature Required Adult Signature Restricted Delivery Postage S Sent To Street and Apt. No., Pontem Energy Partners LP City, State, 2/P+46 9001 Airport Freeway Ste 825
	North Richland Hills, TX 76180 structions

SENDER: COMPLETE THIS SECTION	COMPLETE THIS SECTION ON DELIVERY	
 Complete items 1, 2, and 3. Print your name and address on the reverse so that we can return the card to you. Attach this card to the back of the mailpiece, or on the front if space permits. Article Addressed to: 	A. Signature X	
Pontem Energy Partners I LP 9001 Airport Freeway Ste 825 North Richland Hills, TX 76180	3. Service Type ☐ Priority Mail Express®	
9590 9402 7195 1284 5013 62	3. Service Type □ Adult Signature Restricted Delivery □ Certified Mail® □ Certified Mail® □ Certified Mail Restricted Delivery □ Collect on Delivery □ Collect on Delivery Restricted Delivery □ Collect on Delivery Restricted Delivery	
2. Article Number (Transfer from service label)	sured Mail sured Mail Restricted Delivery	
9589 0710 5270 0942 4887 34	/er \$500)	
PS Form 3811, July 2020 PSN 7530-02-000-9053	Domestic Return Receipt	

4887 27	Domestic Mail Only For delivery information, visit our website at www.usps	s.com°.	Page 69 of 203
9589 0710 5270 0942	\$ Extra Services & Fees (check box, add fee as appropriate) Return Receipt (hardcopy)	900	
9	ENDER: COMPLETE THIS SECTION	COMPLETE THIS SECTION ON L	DELIVERY
	Complete items 1, 2, and 3. Print your name and address on the reverse so that we can return the card to you. Attach this card to the back of the mailpiece, or on the front if space permits. Article Addressed to: Chief Capital II LLC 8111 Westchester Dr., Ste 900 Dallas, TX 75225	A. Signature X B. Deceived by (Pfinted Name) D. Is delivery address different from If YES, enter delivery address	Agent Addressee C. Date of Delivery nitem 17 Yes below: No
	9590 9402 7195 1284 5013 79 2. Article Number (Transfer from service label) 7. Eleased 16 Imaging 1/3/2024 11-45-55 AM	3. Service Type Adult Signature Adult Signature Restricted Delivery Certified Mail® Certified Mail® Collect on Delivery Collect on Delivery ed Mail ded Mail Restricted Delivery set Mail ded Mail Restricted Delivery set Mail	☐ Priority Mail Express®☐ Registered Mail™☐ Registered Mail Restrict Delivery☐ Signature Confirmation Signature Confirmation Restricted Delivery☐ Domestic Return Recoip
	PS Form 3811, July 2020 PSN 7530-02-000-9053		Domostio Hotain Hoosip

PS Form 3811, July 2020 PSN 7530-02-000-9053

Domestic Return Receipt

SENDER: COMPLETE THIS SECTION SERVING	COMPLETE THIS SECTION ON	N DELIVERY
 Complete items 1, 2, and 3. Print your name and address on the reverse so that we can return the card to you. Attach this card to the back of the mailpiece, or on the front if space permits. Article Addressed to: 	B. Received by (Printed Name) D. Is delivery address different from If YES, enter delivery address	om item 1? Yes
Dorchester Minerals LP 3838 Oak Lawn Ave., Ste 300 Dallas, TX 75219		
9590 9402 7195 1284 5013 93	3. Service Type Adult Signature Adult Signature Restricted Delivery Certified Mail® Certified Mail Restricted Delivery	☐ Priority Mail Express® ☐ Registered Mail™ ☐ Registered Mail Restrict ☐ Delivery ☐ Signature Confirmation

589 0710 5270 0942 4922 50

PS Form 3811, July 2020 PSN 7530-02-000-9053

- Collect on Delivery
 Collect on Delivery Restricted Delivery
 Insured Mail
 Insured Mail Restricted Delivery
 (over \$500)
- Restricted Delivery

Domestic Return Receipt

4889 25	U.S. Postal Service CERTIFIED MAIL RECEIPT Domestic Mail Only For delivery information, visit our website at www.us	sps.com°.	Page 72 of 203
9589 0710 5270 0942	\$ Extra Services & Fees (check box, add fee as appropriate) Return Receipt (Inardoopy) Return Return Receipt (Inardoopy) Return		
	Complete items 1, 2, and 3. Print your name and address on the reverse so that we can return the card to you. Attach this card to the back of the mailpiece, or on the front if space permits. Article Addressed to:	B. Received by (Printed Name) MANNY Average D. Is delivery address different from If YES, enter delivery address	Agent Addressee C. Date of Delivery /2-/5-23 mitem 1? Yes
2.	COG Operating LLC 600 W Illinois Ave Midland, TX 79701 9590 9402 7210 1284 8300 02 Article Number (Transfer from service label)	3. Service Type Adult Signature Adult Signature Restricted Delivery Certified Mail® Certified Mail Restricted Delivery Collect on Delivery Collect on Delivery Cellect of Delivery	☐ Priority Mail Express®☐ Registered Mail™☐ Registered Mail Restricted Delivery☐ Signature Confirmation™☐ Signature Confirmation Restricted Delivery
	Released to ? Inlaging: 71/3/21/24 \$1:45.55	Mail All Restricted Delivery	
DC	Form 3811 July 2020 PSN 7530-02-000-9053		Domestic Return Receipt

IIS Postal Service Received by OCD: 1/2/2024 9:50:58 40 Domestic Mail Only H 964 For delivery information, visit our website at www.usps.com®. Certified Mail Fee 4 Extra Services & Fees (check box, add fee as appropriate) Return Receipt (hardcopy) Return Receipt (electronic) Postmark Certified Mail Restricted Delivery Adult Signature Required 25 Adult Signature Restricted Delivery \$ Postage 0770 Total Postage and Fees Sent To Street and Apt. No., or PO Box N Concho Oil & Gas LLC -0 S 600 W Illinois Ave City, State, ZIP+46 Midland, TX 79701 PS Form 3800, January 2023 Instructions SENDER: COMPLETE THIS SECTION A. Signature ■ Complete items 1, 2, and 3. Print your name and address on the reverse so that we can return the card to you. Attach this card to the back of the mailpiece. or on the front if space permits. 1. Article Addressed to: Concho Oil & Gas LLC 600 W Illinois Ave Midland, TX 79701 Service Type ☐ Adult Signature ☐ Adult Signature Restricted Delivery ☐ Certified Mail® □ Certified Mail Restricted Delivery 9590 9402 7195 1284 5014 09 ☐ Collect on Delivery ☐ Collect on Delivery Restricted Delivery 2. Article Number (Transfer from service label) ured Mail Restricted Delivery

COMPLETE THIS SECTION ON DELIVERY

☐ Agent

☐ Addressee B. Received by (Printed Name) C. Date of Delivery

☐ Yes D. Is delivery address different from item 1? If YES, enter delivery address below: П No

> □ Priority Mail Express® □ Registered Mail™ □ Registered Mail Restricted Delivery

☐ Signature Confirmation™ ☐ Signature Confirmation Restricted Delivery

7-15-23

Page 73 of 203

PS Form 3811, July 2020 PSN 7530-02-000-9053

Domestic Return Receipt

Interna

Business

Shop

Receive

Send

O Support

O Locations

● English

Track Packages
Anytime, Anywhere

Get the free Informed Delivery® feature to reautomated notifications on your packages

Tracking Number:

9589071052700942488826

Copy & Add to Informed Delivery

Latest Update

Delivered, Individual Picked Up at Postal Facility

○ Delivered

December 15, 2023, 10:36 am

MIDLAND, TX 79705

See All Tracking History

What Do USPS Tracking Statuses Mean?

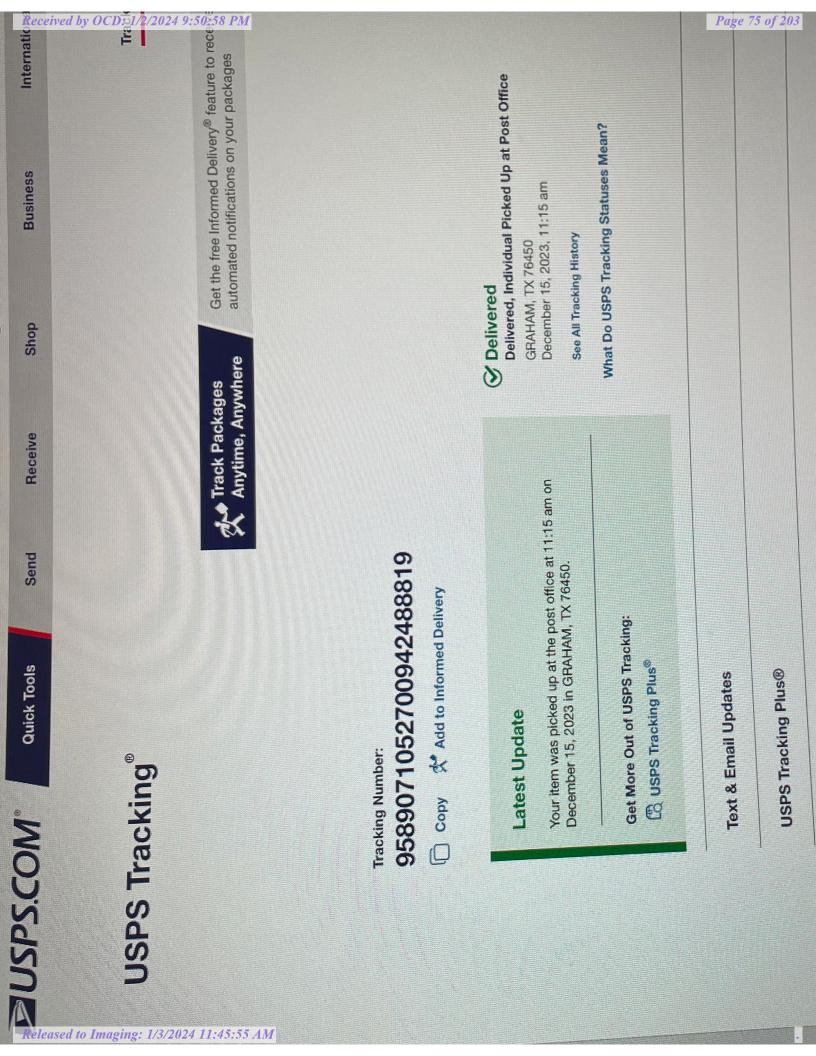
Your Item was picked up at a postal facility at 10:36 am on December 15, 2023 in MIDLAND, TX 79705.

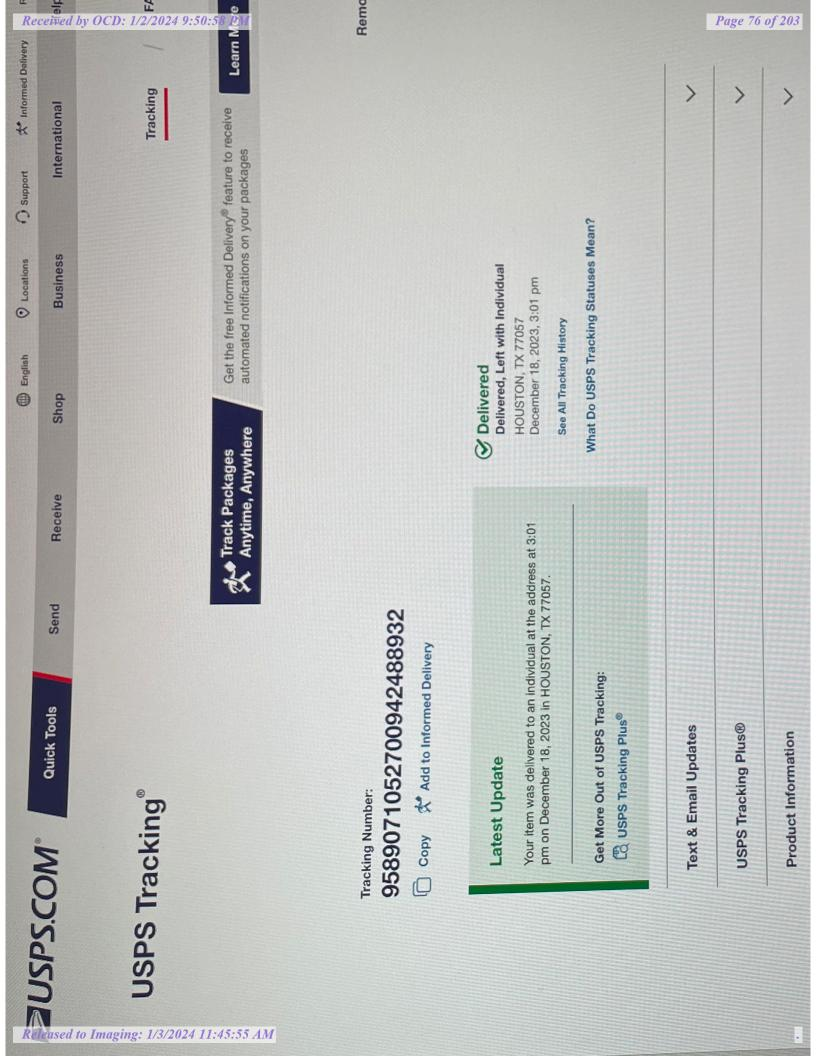
Get More Out of USPS Tracking:

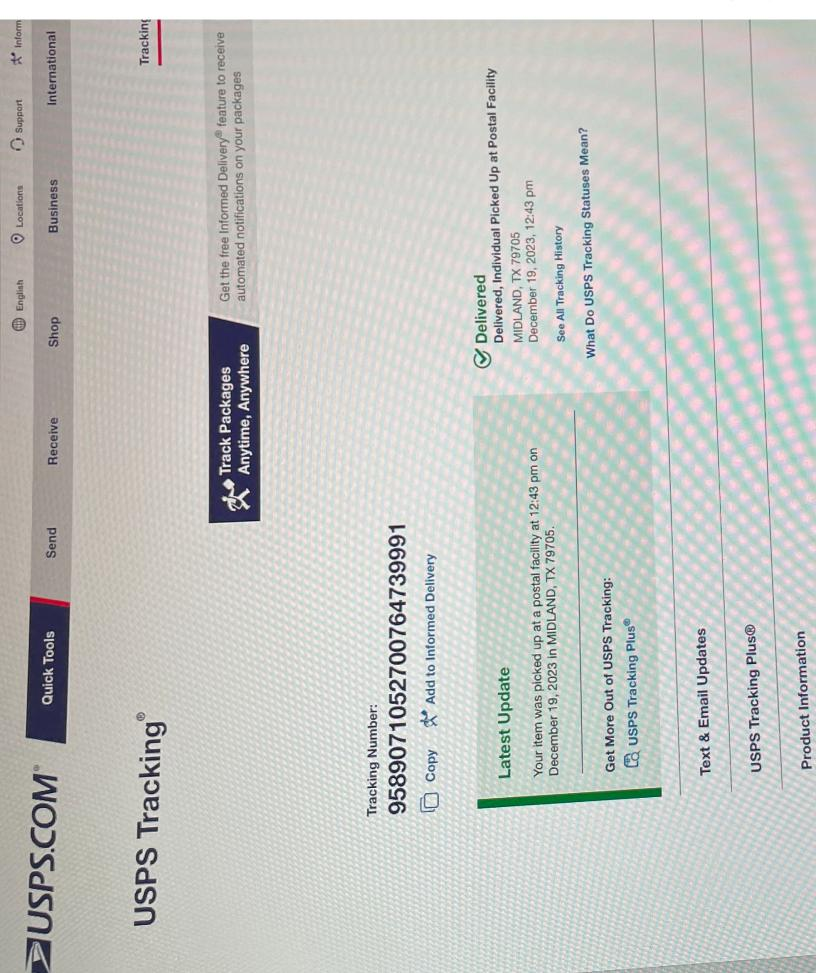
Text & Email Updates

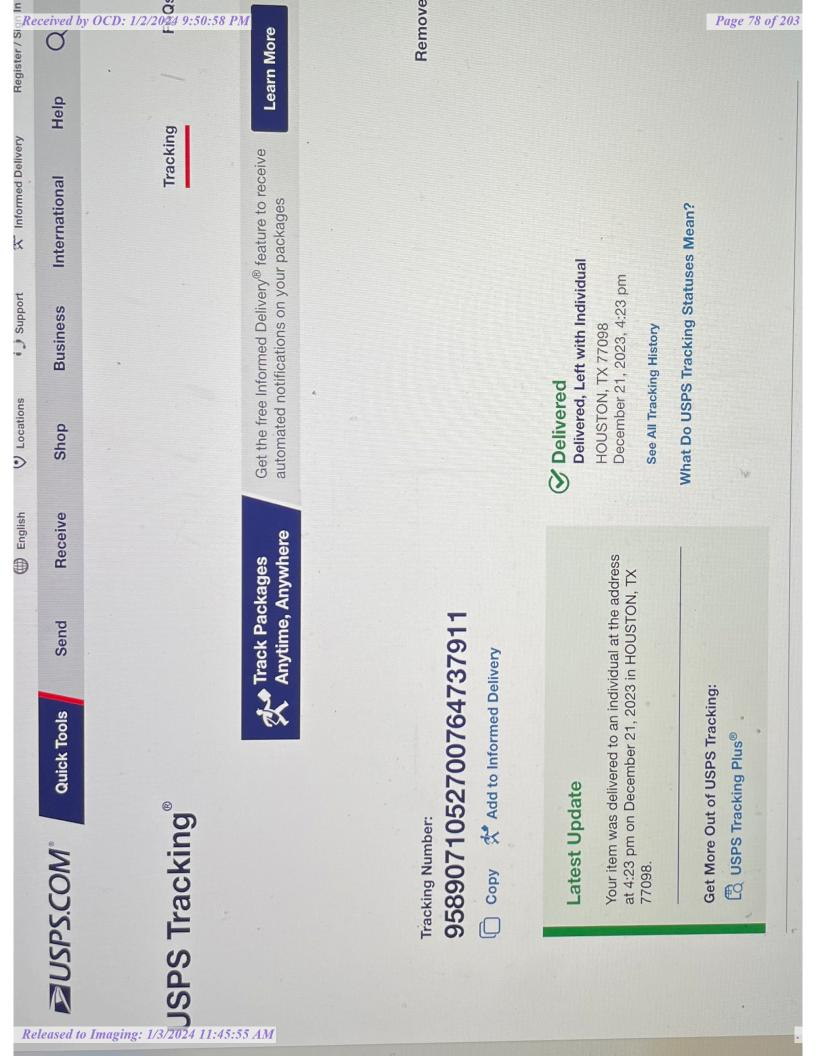
USPS Tracking Plus®

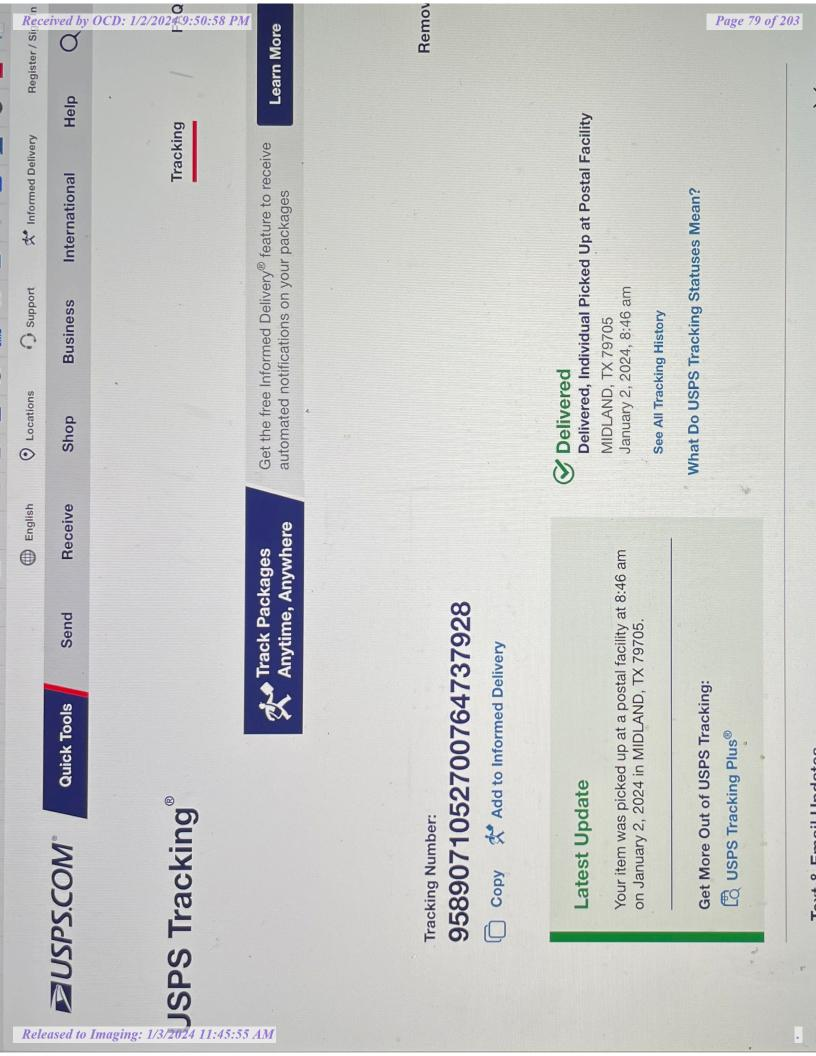
Product Information

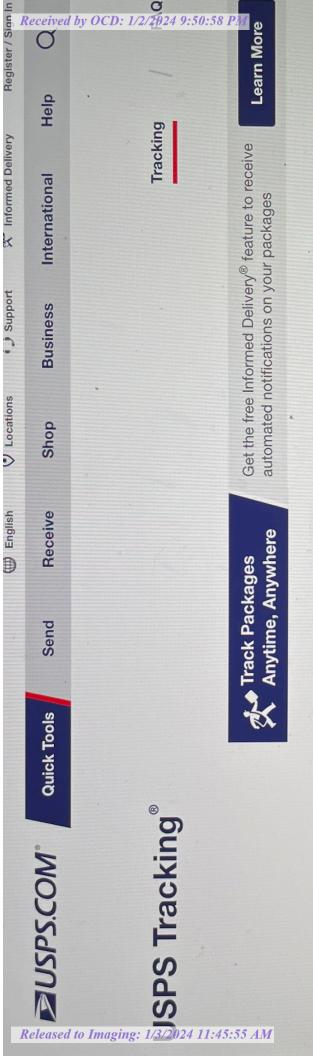












Tracking Number:

Remov

9589071052700764737959

Copy A Add to Informed Delivery

Latest Update

area, or mail room at 1:17 pm on December 20, 2023 in Your item was delivered to the front desk, reception HOUSTON, TX 77056.

Get More Out of USPS Tracking:

USPS Tracking Plus®

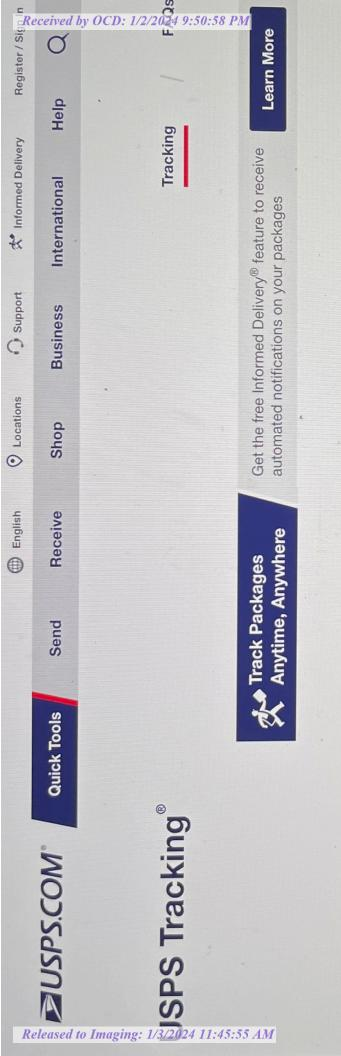
○ Delivered

Delivered, Front Desk/Reception/Mail Room December 20, 2023, 1:17 pm HOUSTON, TX 77056

See All Tracking History

What Do USPS Tracking Statuses Mean?

Page 80 of 203



 ✓ Delivered 9589071052700764737942 Copy A Add to Informed Delivery Latest Update

Tracking Number:

Remove

Delivered, Individual Picked Up at Post Office December 19, 2023, 9:37 am BRECKENRIDGE, TX 76424 on December 19, 2023 in BRECKENRIDGE, TX 76424. Your item was picked up at the post office at 9:37 am

See All Tracking History

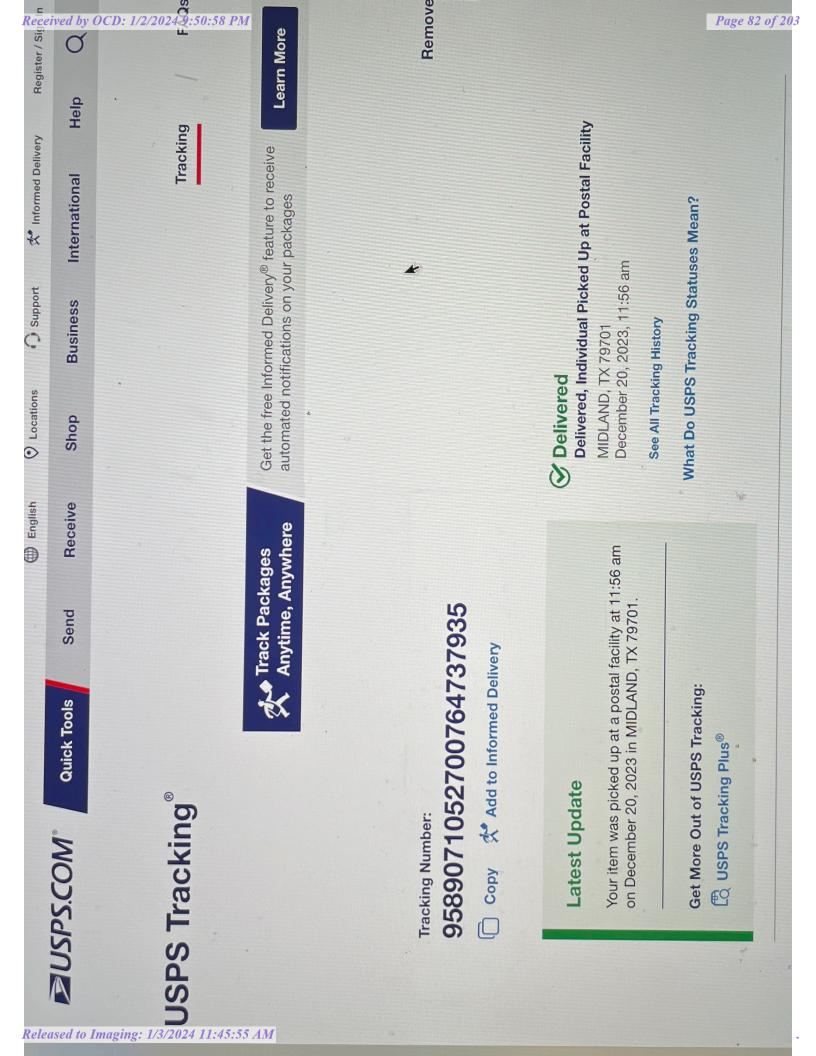
What Do USPS Tracking Statuses Mean?

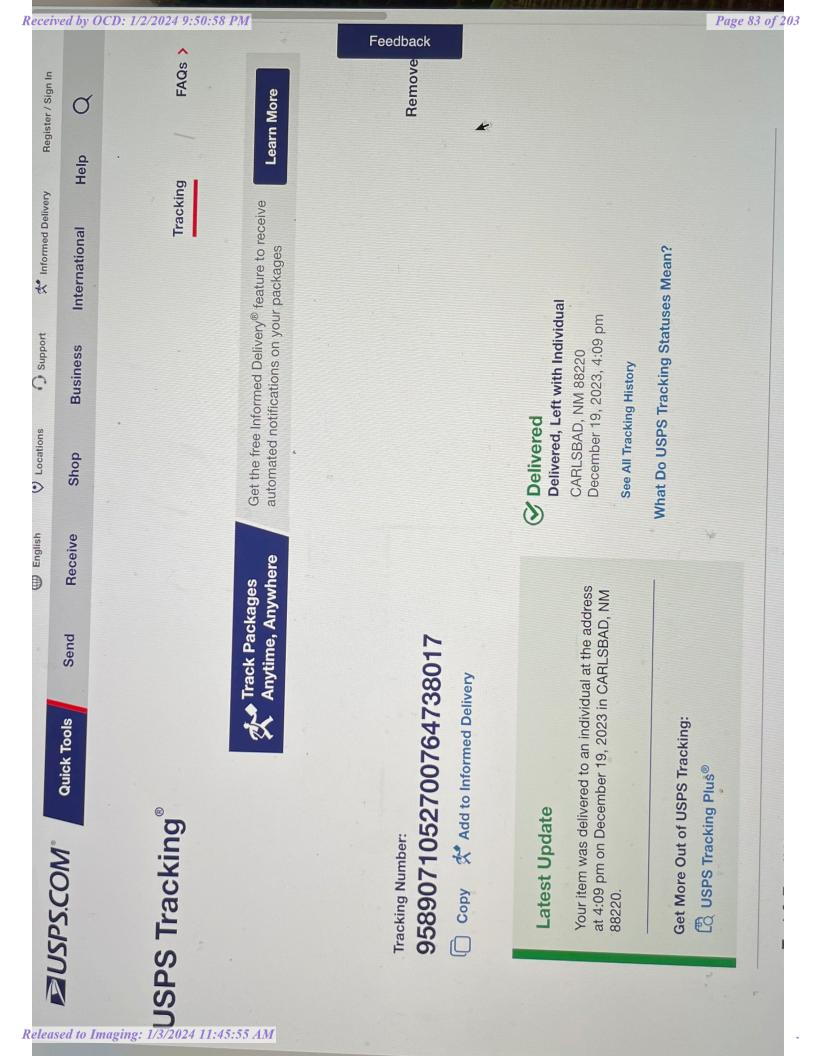
Get More Out of USPS Tracking:

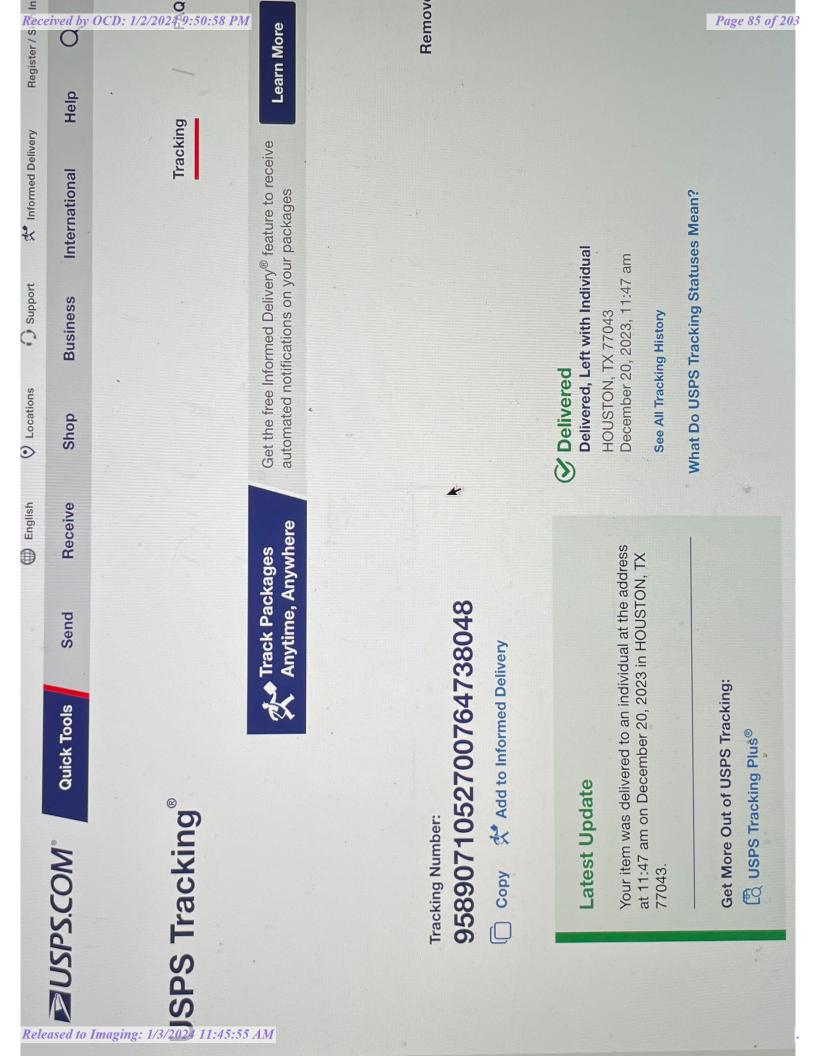
USPS Tracking Plus®

Page 81 of 203

Text & Email Updates







International

Business

Shop

Receive

Send

Quick Tools

MO25-SCOM

Tracking

Anytime, Anywhere Track Packages

Get the free Informed Delivery® feature to receive automated notifications on your packages

Tracking Number:

Remo

9589071052700764737966

Copy A Add to Informed Delivery

Latest Update

Your item was delivered to an individual at the address at 12:56 pm on December 28, 2023 in TULSA, OK 74103.

Get More Out of USPS Tracking:

USPS Tracking Plus®

○ Delivered

Delivered, Left with Individual December 28, 2023, 12:56 pm **TULSA, OK 74103**

See All Tracking History

What Do USPS Tracking Statuses Mean?

Released to Imaging: 1/3/2024 11:45:55 AM

Shop

Receive

Send

Quick Tools

USPS.COM®

Tracking

JSPS Tracking®



Get the free Informed Delivery® feature to receive automated notifications on your packages

Learr

Tracking Number:

9589071052700764738024

Copy A Add to Informed Delivery

Latest Update

area, or mail room at 1:13 pm on December 19, 2023 in Your item was delivered to the front desk, reception DALLAS, TX 75219.

Get More Out of USPS Tracking:

USPS Tracking Plus®

✓ Delivered

Delivered, Front Desk/Reception/Mail Room December 19, 2023, 1:13 pm DALLAS, TX 75219

See All Tracking History

Tracking Number:

Get More Out of USPS Tracking:

Latest Update

TULSA, OK 74103.

USPS Tracking Plus®

Quick Tools

Tracking Number:

9589071052700764738079

Copy A Add to Informed Delivery

Latest Update

This is a reminder to pick up your item before January 2, 2024 or your item will be returned on January 3, 2024. Please pick up the item at the MIDLAND, TX 79710 Post Office.

Get More Out of USPS Tracking:

USPS Tracking Plus®

Delivery Attempt

Reminder to pick up your item before January 2, 2024

MIDLAND, TX 79710 December 24, 2023

Available for Pickup

612 VETERANS AIRPARK LN December 19, 2023, 9:10 am MIDLAND TX 79705-9998 M-F 0800-1700 CLAYDESTA

In Transit to Next Facility

December 18, 2023

Arrived at USPS Regional Facility

MIDLAND TX DISTRIBUTION CENTER December 15, 2023, 7:57 pm

Arrived at USPS Regional Facility

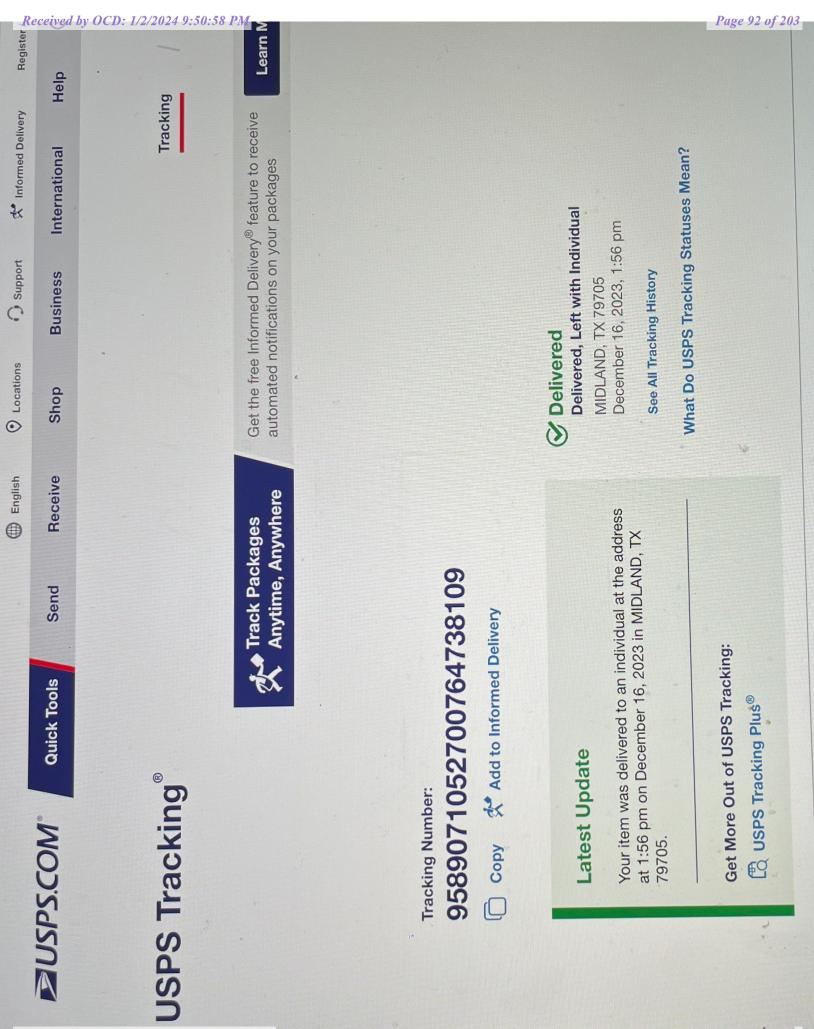
SAN ANTONIO TX DISTRIBUTION CENTER December 14, 2023, 12:06 am

USPS in possession of item

December 13, 2023, 5:32 pm SAN ANTONIO, TX 78246

Hide Tracking History

Released to Imaging: 1/3/2024 11:45:55 AM



Rer

International

Business

Shop

Receive

Send

Quick Tools

Linging 1

Anytime, Anywhere Track Packages

Get the free Informed Delivery® feature to receive automated notifications on your packages

Tracking Number:


9589071052700764738093

Copy A Add to Informed Delivery

Latest Update

This is a reminder to arrange for redelivery of your item or your item will be returned to sender

Get More Out of USPS Tracking:



Delivery Attempt

Reminder to Schedule Redelivery of your item

December 24, 2023

Notice Left (No Authorized Recipient Available)

December 19, 2023, 12:22 pm MIDLAND, TX 79705

Arrived at USPS Regional Facility

MIDLAND TX DISTRIBUTION CENTER December 18, 2023, 7:59 pm Business

Shop

Receive

Send

Quick Tools

Released to Imaging: 1/3/2024 11:45:55 AM



Get the free Informed Delivery® feature to receive automated notifications on your packages

Tracking Number:

9589071052700764738123




Copy A Add to Informed Delivery

Latest Update

area, or mail room at 1:34 pm on December 19, 2023 in Your item was delivered to the front desk, reception LUBBOCK, TX 79464.

Get More Out of USPS Tracking:



Delivered, Front Desk/Reception/Mail Room ○ Delivered

December 19, 2023, 1:34 pm LUBBOCK, TX 79464

See All Tracking History

Register / Sign In

1 Informed Delivery

Support

O Locations

English

Q

Help

International

Business

Shop

Receive

Send

Quick Tools

FAQs

Tracking

Remove

Released to Imaging: 1/3/2024 1:45:55 AM

Anytime, Anywhere Track Packages

Get the free Informed Delivery® feature to receive automated notifications on your packages

Learn More

Tracking Number:

9589071052700764738130

Copy A Add to Informed Delivery

Latest Update

Your item was delivered to the front desk, reception area, or mail room at 5:52 pm on December 18, 2023 in HOUSTON, TX 77027.

Get More Out of USPS Tracking:

USPS Tracking Plus®

Delivered, Front Desk/Reception/Mail Room Delivered

December 18, 2023, 5:52 pm HOUSTON, TX 77027

See All Tracking History

Q

Help

International

Business

Shop

Receive

Send

Quick Tools

FAQs

Tracking

Remove

Released to Imaging: 1/3/2024 1:45:55 AM

Anytime, Anywhere Track Packages

Get the free Informed Delivery® feature to receive automated notifications on your packages

Learn More

Tracking Number:

9589071052700764738147

Copy A Add to Informed Delivery

Latest Update

Your item was delivered to an individual at the address at 4:15 pm on December 16, 2023 in MIDLAND, TX 79707.

Get More Out of USPS Tracking:

USPS Tracking Plus®

Delivered, Left with Individual Delivered

December 16, 2023, 4:15 pm MIDLAND, TX 79707

See All Tracking History

Tracking

Register / Sign In

M Informed Delivery

Support

O Locations

Q

Help

International

Business

Shop

Remove

English Receive Send **Quick Tools** Released to Imaging: 1/3/2024 11:45:55 AM

Get the free Informed Delivery® feature to receive automated notifications on your packages

Anytime, Anywhere

Track Packages

Learn More

Tracking Number:

9589071052700764738154

Copy

Add to Informed Delivery

Latest Update

Your item was picked up at a postal facility at 10:27 am on December 19, 2023 in MIDLAND, TX 79705.

Get More Out of USPS Tracking:

🗒 USPS Tracking Plus®

Delivered

Delivered, Individual Picked Up at Postal Facility

MIDLAND, TX 79705

December 19, 2023, 10:27 am

See All Tracking History

Tracking

Help

International

Business

Shop

Receive

Send

Quick Tools

1 Informed Delivery

Support

O Locations

English

Track Packages
Anytime, Anywhere

Get the free Informed Delivery® feature to receive automated notifications on your packages

Tracking Number:

9589071052700764738161

Copy A Add to Informed Delivery

Latest Update

Your item was picked up at the post office at 10:14 am on December 19, 2023 in ROSWELL, NM 88201

Get More Out of USPS Tracking:

USPS Tracking Plus®

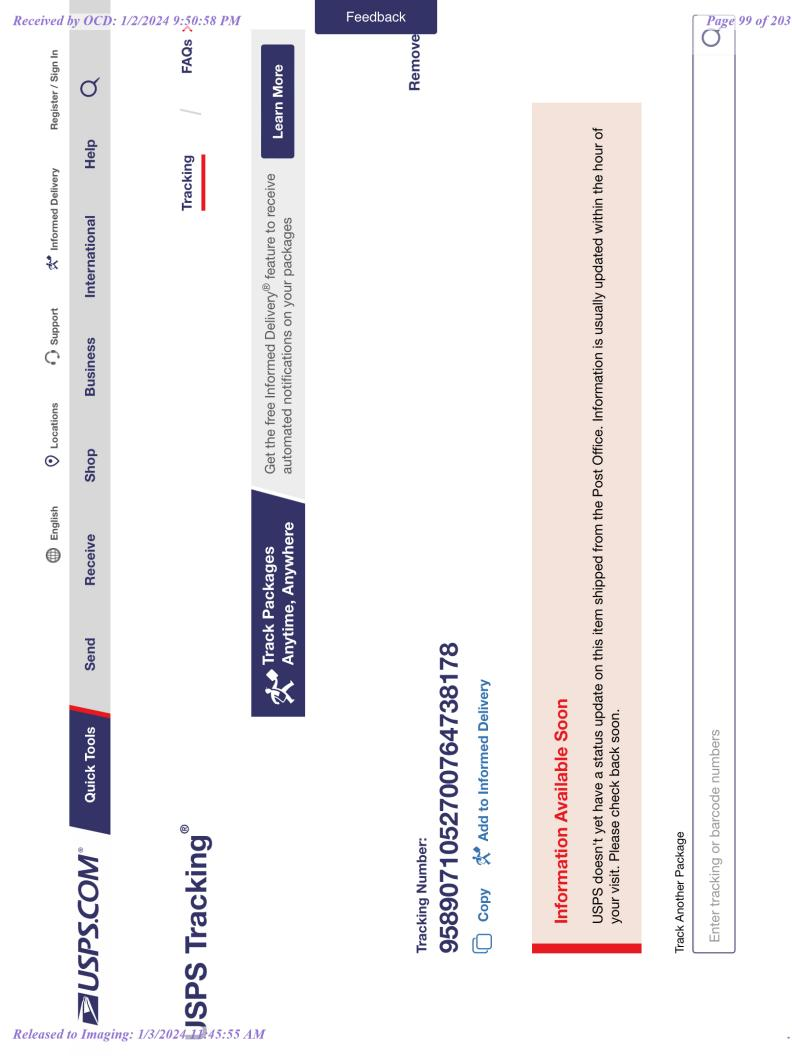
Delivered

Delivered, Individual Picked Up at Post Office

ROSWELL, NM 88201

December 19, 2023, 10:14 am

See All Tracking History



Q

Register / Sign In

Informed Delivery

Support

O Locations

English

Help

International

Business

Shop

Receive

Send

Quick Tools

Tracking

Learn More

Get the free Informed Delivery® feature to receive automated notifications on your packages

Track Packages
Anytime, Anywhere

Tracking Number:

9589071052700764737874

Copy A Add to Informed Delivery

Latest Update

Your item was picked up at the post office at 10:29 am on December 19, 2023 in GRAHAM, TX 76450.

Get More Out of USPS Tracking:

USPS Tracking Plus®

Delivered

Delivered, Individual Picked Up at Post Office

GRAHAM, TX 76450

December 19, 2023, 10:29 am

See All Tracking History

Tracking

Q

Help

International

Business

Shop

Receive

Send

Quick Tools

Remove

Released to Imaging: 1/3/2004 11:45:55 AM

Anytime, Anywhere Track Packages

Get the free Informed Delivery® feature to receive automated notifications on your packages

Learn More

Moving Through Network

In Transit to Next Facility

January 1, 2024

Arrived at USPS Regional Facility

OKLAHOMA CITY OK DISTRIBUTION CENTER December 30, 2023, 12:32 pm

See All Tracking History

What Do USPS Tracking Statuses Mean?

Tracking Number:

9589071052700764738185

Copy A Add to Informed Delivery

Latest Update

Your package is moving within the USPS network and is on track to be delivered to its final destination. It is currently in transit to the next facility.

Get More Out of USPS Tracking:

্রী USPS Tracking Plus®

Q

Help

International

Business

Shop

Receive

Send

Quick Tools

Remove

FAQs

Tracking

Learn More

Get the free Informed Delivery® feature to receive automated notifications on your packages

Anytime, Anywhere

Track Packages

Tracking Number:

9589071052700764737881

Copy A Add to Informed Delivery

Latest Update

Your item was delivered to an individual at the address at 2:59 pm on December 18, 2023 in MIDLAND, TX 79701.

Get More Out of USPS Tracking:

্রী USPS Tracking Plus®

Delivered, Left with Individual Delivered

December 18, 2023, 2:59 pm MIDLAND, TX 79701

See All Tracking History

Remove

Send **Quick Tools** Released to Imaging: 1/3/2024 1:45:55 AM

Receive

Shop

Business

International

Q

Help

Tracking

FAQs

Learn More

Get the free Informed Delivery® feature to receive

automated notifications on your packages

Anytime, Anywhere

Track Packages

Delivered

Delivered, Individual Picked Up at Postal Facility

MIDLAND, TX 79708

December 28, 2023, 12:24 pm

See All Tracking History

What Do USPS Tracking Statuses Mean?

Tracking Number:

9589071052700764737898

Copy A Add to Informed Delivery

Your item was picked up at a postal facility at 12:24 pm on December 28, 2023 in MIDLAND, TX 79708.

Get More Out of USPS Tracking:

্রী USPS Tracking Plus®

Q

1 Informed Delivery

Support

O Locations

English

Business

Shop

Receive

Send

Quick Tools

Remove

Help **Tracking** International

Get the free Informed Delivery® feature to receive automated notifications on your packages

Learn More

Track Packages
Anytime, Anywhere

Delivered, Left with Individual Delivered

December 19, 2023, 11:23 am **GRAHAM, TX 76450**

See All Tracking History

What Do USPS Tracking Statuses Mean?

Tracking Number:

9589071052700764738673

Copy A Add to Informed Delivery

Latest Update

Your item was delivered to an individual at the address at 11:23 am on December 19, 2023 in GRAHAM, TX 76450.

Get More Out of USPS Tracking:

USPS Tracking Plus®

Remove X

Tracking

Learn More

Get the free Informed Delivery® feature to receive automated notifications on your packages

Anytime, Anywhere

Track Packages

Tracking Number:

9589071052700764738680

Copy A Add to Informed Delivery

Latest Update

Your item was picked up at a postal facility at 11:58 am on December 22, 2023 in FARMINGTON, NM 87401.

Get More Out of USPS Tracking:

্রী USPS Tracking Plus®

Delivered

Delivered, Individual Picked Up at Postal Facility FARMINGTON, NM 87401

See All Tracking History

December 22, 2023, 11:58 am

Tracking

Learn More

Get the free Informed Delivery® feature to receive automated notifications on your packages

Track Packages
Anytime, Anywhere

Remove X

Tracking Number:

9589071052700764738703

Copy A Add to Informed Delivery

Latest Update

This is a reminder to arrange for redelivery of your item or your item will be returned to sender.

Get More Out of USPS Tracking:

USPS Tracking Plus®

Reminder to Schedule Redelivery of your item **Delivery Attempt**

December 23, 2023

In Transit to Next Facility

December 18, 2023

See All Tracking History

What Do USPS Tracking Statuses Mean?

Released to Imaging: 3/2024 11:45:55 AM

Tracking

Learn More

Get the free Informed Delivery® feature to receive automated notifications on your packages

Track Packages
Anytime, Anywhere

Remove X

Delivered

December 19, 2023, 11:23 am **GRAHAM, TX 76450**

Delivered, Left with Individual

See All Tracking History

What Do USPS Tracking Statuses Mean?

Tracking Number:

9589071052700764738710

Copy A Add to Informed Delivery

Latest Update

Your item was delivered to an individual at the address at 11:23 am on December 19, 2023 in GRAHAM, TX 76450.

Get More Out of USPS Tracking:

USPS Tracking Plus®

Remove X

Tracking

Learn More

Get the free Informed Delivery® feature to receive automated notifications on your packages

Track Packages
Anytime, Anywhere

Tracking Number:

9589071052700764738697

Copy A Add to Informed Delivery

Latest Update

Your item was delivered to an individual at the address at 4:08 pm on December 26, 2023 in LUBBOCK, TX 79424.

Get More Out of USPS Tracking:

USPS Tracking Plus®


Delivered, Left with Individual Delivered

December 26, 2023, 4:08 pm LUBBOCK, TX 79424

See All Tracking History

Received by OCD: 1/2/2024 9:50:58 PM

USPS Tracking®



Get the free Informed Delivery® feature to automated notifications on your packages

Tracking Number:

9589071052700942488840



Copy Add to Informed Delivery

Latest Update

Your item was picked up at the post office at 10:03 am on December 15, 2023 in GRAHAM, TX 76450.

Get More Out of USPS Tracking:



⊘ Delivered

Delivered, Individual Picked Up at Post Office

GRAHAM, TX 76450 December 15, 2023, 10:03 am

See All Tracking History

What Do USPS Tracking Statuses Mean?

Text & Email Updates

USPS Tracking Plus®

Product Information

See Less ^

Track Another Package

Enter tracking or barcode numbers

EXHIBIT A-7
TWISTED TEA BS FED COM
CARLSBAD CURRENT ARGUS AFFIDAVIT
OF PUBLICATION AND ADVERTISEMENT



Carlsbad Current Argus.

Affidavit of Publication Ad # 0005867940 This is not an invoice

HOLLIDAY ENERGY LAW GROUP 4040 BROADWAY # 350

SAN ANTONIO, TX 78209-6375

I, a legal clerk of the Carlsbad Current Argus, a newspaper published daily at the City of Carlsbad, in said county of Eddy, state of New Mexico and of general paid circulation in said county; that the same is a duly qualified newspaper under the laws of the State wherein legal notices and advertisements may be published; that the printed notice attached hereto was published in the regular and entire edition of said newspaper and not in supplement thereof in editions dated as follows:

12/20/2023

Legal Clerk

Subscribed and sworn before me this December 20,

2023:

State of WI, County of Brown

NOTARY PUBLIC

My commission expires

KATHLEEN ALLEN Notary Public State of Wisconsin

Ad # 0005867940 PO #: 0005867940 # of Affidavits1

This is not an invoice

This is to notify the entities, individuals, their heirs, personal representatives, trustees, successors or assigns, and any other uncommitted mineral, working interest, or royalty owners: Marathon Oil Permian LLC; Chevron USA Inc.; XTO Holdings LLC; Oxy USA Inc.; The Allar Company; CD Ray Exploration LLC; Crump Family Partnership; Sonic Oil and Gas LP; SRR Permian LLC; Ernie Grodi; GE Rogers LLC; B F Albritton LLC; T C Energy LLC; TBO Energy LLC; Pontem Energy Partners I LP; Chief Capital II LLC; Llano Natural Resources LLC; Dorchester Minerals LP; COG Operating LLC; Concho Oil & Gas LLC; Huntsman Resources LLC; Andros Minerals LLC; Breck Minerals LP; Calmetto II LTD; CD Ray Exploration LLC; Community Minerals LLC; Crown Oil Partners LP; H M Bettis Inc; Hou-Tex Exploration Inc; James Adelson and Family; John Saleh Charitable Foundation; Kenneth C Dickeson; L E Oppermann; Lanell Joy Honeyman; Leslie Robert Honeyman Trust; LJA Charitable Investments LLC; Llano Natural Resources LLC; Memorial Minerals Inc; Michael Hayes and Kathryn Trust; LJA Charitable Investments LLC; Llano Natural Resources LLC; Memorial Minerals Inc; Michael Hayes and Kathryn TTEES; Oak Valley Mineral and Land LP; Penasco Petroleum LLC; Quientesa Royalty LP; Rolla R Hinkle Ill; SMP Patriot Mineral Holdings LLC; Sonic Minerals LP; Stillwater Investments; Stovall Energy LTD; Tarpon Industries Corp; Teryn Daley Gonzalez; Thomas R Smith; Valerie Branson And; WT Boyle And Company; and Zunis Energy LLC. Case No. 24081, Application of Marathon Oil Permian LLC for Compulsory Pooling, of the SW/4 Section 31, Township 24 South, Range 29 East, NMPM, Eddy County, New Mexico, as to the Willow Lake; Bone Spring Formation is set for hearing on Thursday, January 4, 2024 at 8:15 a.m. before a Division Examiner at the New Mexico Oil Conservation Division. Hearing may be viewed online by going to before a Division Examiner at the New Mexico Oil Conservation Division. Hearing may be viewed online by going to https://www.emnrd.nm.gov/ocd/hearing-info/. Applicant's attorney is Benjamin Holliday, Holliday Energy Law Group, 107 Katherine Court, Suite 100, San Antonio, TX 78209, ben@theenergylawgroup.com, and the Application is on behalf of Marathon Oil Permian LLC, whose address is 990 Town & Country Blvd., Houston, Texas 77024. Application of Marathon Oil Permian LLC for Compulsory Pooling, Eddy Country New Mexico. Marathon Oil Permian LLC for Compulsory Pooling, Eddy County, New Mexico. Applicant seeks an order pooling all uncommitted interests in the Willow Lake; Bone Spring Formation underlying a 800-acre, more or less, standard horizontal spacing unit comprised of the SW/4 Section 31, Township 24 South, Range 29 East, and the W/2 Section 6 and W/2 Section 7, located in Township 25 South, Range 29 East, NMPM, Eddy County, New Mexico ("Unit"). The Unit will be dedicated to the following wells: a) Twisted Tea BS Fed Com 551H, which is an oil well that will be horizontally drilled from a surface hole location in the SW/4 of Section 31, Township 24 South, Range 29 East, to a bottom hole location in the SW/4 of Section 7, Township 25 South, Range 29 East, being approximately 330 feet FWL, and approximately 100 feet FSL ("551H Well"); b) Twisted Tea BS Fed Com 552H, which is an oil well that will be horizontally drilled from a surface hole location in the SW/4 of Section 31, Township 24 South, Range 29 East, to a bottom hole location in the SW/4 of Section 7, Township 25 South, Range 29 East, being approximately 1,000 feet FWL, and approximately 100 feet FSL ("552H Well"); c) Twisted Tea BS Fed Com 301H, which is an oil well that will be horizontally drilled from a surface hole location in the SW/4 of Section 31, Township 24 South, Range 29 East, to a bottom hole location in the SW/4 of Section 7, Township 25 South, Range 29 East, being approximately 1,000 feet FWL, and approximately 100 feet FSL ("301H Well"); d) Twisted Tea BS Fed Com 553H, which is an oil well that will be horizontally drilled from a surface hole location in the SW/4 of Section 31, Township 24 South, Range 29 East, to a bottom hole location in the SW/4 of Section 7, Township 25 South, Range 29 East, being approximately 1,000 feet FWL, and approximately 100 feet FSL ("301H Well"); d) Twisted Tea BS Fed Com 553H, which is an oil well that will be horizontally drilled from a surface hole located in the SW/4 of Section 31. Township 24 South. County, New Mexico. oil well that will be horizontally drilled from a surface hole located in the SW/4 of Section 31, Township 24 South, Range 29 East, to a bottom hole location in the SW/4 of Secrange 29 East, to a bottom noie location in the SW/4 of Section 7, Township 25 South, Range 29 East, being approximately 1650 feet FWL, and approximately 100 feet FSL ("553H Well"); e) Twisted Tea BS Fed Com 554H, which is an oil well that will be horizontally drilled from a surface hole located in the SW/4 of Section 31, Township 24 South, Range 29 East, to a bottom hole location in the SW/4 of Section 7, Township 25 South Range 29 East, being approximately approximately south Range 29 East, being approximately approximately south Range 29 East, being approximately approximately south Range 29 East, being approximately 100 feet FSL ("553H Well"); e) Twickley south Range 29 East, being approximately 100 feet FSL ("553H Well"); e) Twickley south Range 29 East, being approximately 100 feet FSL ("553H Well"); e) Twisted Tea BS Feet Company south Range 29 East, being approximately 100 feet FSL ("553H Well"); e) Twisted Tea BS Feet Company south Range 29 East, being approximately 100 feet FSL ("553H Well"); e) Twisted Tea BS Feet Company south Range 29 East, being approximately 100 feet FSL ("553H Well"); e) Twisted Tea BS Feet Company south Range 29 East, being approximately 100 feet FSL ("553H Well"); e) Twisted Tea BS Feet Company south Range 29 East, being approximately 100 feet FSL ("553H Well"); e) Twisted Tea BS Feet Company south Range 29 East, being approximately 100 feet FSL ("553H Well"); e) Twisted Tea BS Feet Company south Range 29 East, being approximately 100 feet FSL ("553H Well"); e) Twisted Tea BS Feet Company south Range 29 East, being approximately 100 feet FSL ("553H Well"); e) Twisted Tea BS Feet Company south Range 29 East, being approximately 100 feet FSL ("553H Well"); e) Twisted Tea BS Feet Company south Range 29 East, being approximately 100 feet FSL ("553H Well"); e) Twisted Tea BS Feet tion 7, Township 25 South, Range 29 East, being approximately 2310 feet FWL, and approximately 100 feet FSL ("554H Well"); and f) Twisted Tea BS Fed Com 302H, which is an oil well that will be horizontally drilled from a surface hole located in the SW/4 of Section 31, Township 24 South, Pange 29 East, to a hottom hole location in the SW/4 of Section 31. Range 29 East, to a bottom hole location in the SW/4 of Section 7, Township 25 South, Range 29 East, being approximately 2310 feet FWL, and approximately 100 feet FSL ("302H Well"). The 551H Well, 552H Well, 301H Well, 553H Well, 554H Well, and 302H Well are referred to collectively herein as the "Wells." The completed interval of the Wells will be orthodox. Also, to be considered will be the cost of drilling and completing the Wells and the allocation of the cost, the designation of Applicant as the operator of the Wells, and a 200% charge for the risk involved in drilling and completing the Wells. The Wells are located 8 miles southwest of the town of Loving, New Mexico. #5867940, Current Argus, December 20, 2023

This is to notify the entities, individuals, their heirs, personal

EXHIBIT A-8 TWISTED TEA BS FED COM WELL PROPOSAL LETTER



Marathon Oil

Ryan Gyllenband Staff Land Professional Permian

Marathon Oil Company 990 Town & Country Blvd. Houston, TX 77024 Telephone 713.296.2453 mrgyllenband@marathonoil.com

> DELIVERED VIA CERTIFIED MAIL Tracking #: 9489009000276525489630

October 16, 2023

XTO Holdings LLC 22777 Springwoods Village Pkwy Spring, TX 77389

Re: Twisted Tea Fed Com 551H, 552H, 301H, 553H, 554H, 302H (the "Wells")

Participation Proposal

SW/4 Section 31, 24S-29E & W/2 Sections 6 & 7, T25S-29E

Eddy County, New Mexico

Dear Sir/Madam:

Marathon Oil Permian LLC ("Marathon") proposes the drilling, completion, and equipping of the Wells to test the Bone Spring formation, at a legal location in SW/4 of Section 31, Township 24 South, Range 29 East, & W/2 of Sections 6 & 7, Township 25 South, Range 29 East, Eddy County, New Mexico (the "Subject Lands), as follows:

Well Name	First Take Point		Last Take Point		TVD	MD	Target Interval
Twisted Tea BS Fed Com 551H	330' FWL	2,540' FSL	330' FWL	100' FSL	9,130'	21,880'	3rd Bone
	Section 31	Section 31	Section 7	Section 7			Spring
Twisted Tea BS Fed Com 552H	1,000' FWL	2,540' FSL	1,000' FWL	100' FSL	9,130'	21,880'	3rd Bone
	Section 31	Section 31	Section 7	Section 7			Spring
Twisted Tea BS Fed Com 301H	1,000' FWL	2,540' FSL	1,000' FWL	100' FSL	7,655'	20,405'	1st Bone
	Section 31	Section 31	Section 7	Section 7			Spring
Twisted Tea BS Fed Com 553H	1,650' FWL	2,540' FSL	1,650' FWL	100' FSL	9,130'	21,880'	3rd Bone
	Section 31	Section 31	Section 7	Section 7			Spring
Twisted Tea BS Fed Com 554H	2,310' FWL	2,540' FSL	2,310' FWL	100' FSL	9,130'	21,880'	3rd Bone
	Section 31	Section 31	Section 7	Section 7			Spring
Twisted Tea BS Fed Com 302H	2,310' FWL	2,540' FSL	2,310' FWL	100' FSL	7,655'	20,405'	1st Bone
	Section 31	Section 31	Section 7	Section 7			Spring

Authority for Expenditure (AFEs)

Enclosed with this letter is an Authority for Expenditure ("AFE") for each of the proposed Wells. Please be aware that the enclosed AFEs are only an estimate of costs to be incurred, and by electing to participate, you shall be responsible for your proportionate share of all actual costs incurred.

Voluntary Agreement of Compulsory Pooling

Marathon will provide, upon request, a proposed Joint Operating Agreement ("JOA") for development of the Subject Lands that will include the following basic terms:

- Marathon Oil Permian LLC to be named as Operator
- Contract Area begin the Subject Lands
- As a charge for the risk involved in drilling the well, 300% of the above costs
- \$10,000 per month drilling overhead rates and \$1,000 per month producing overhead rates, adjusted annually pursuant to Section III.1.A.3 of COPAS form titled "Accounting Procedure-Joint Operations."

If you would like to discuss a farmout, an assignment of interest, an acreage trade or other form of agreement for your interests in the Subject Lands, please contact the undersigned. If Marathon is unable to reach a voluntary agreement for the development of the Subject Lands with all the interest owners in the proposed spacing unit, Marathon will file an application with the New Mexico Oil Conservation Division for an order pooling the Subject Lands.

Election Instructions

Please use the attached ballot to indicate your desire to participate in each of the proposed wells and return a signed AFE for each well in which you elect to participate. If we do not receive a response from you within thirty (30) days, we will proceed with the necessary proceedings to pool your interests in the proposed spacing unit for the initial wells.

Should you have any questions regarding the above, please do not hesitate to contact me at the information provided at the top of this letter.

Best Regards,

Marathon Oil Permian LLC

Ryan Gyllenband Staff Land Professional

Ryan Gyllenband

PARTICIPATION BALLOT

XTO Holdings LLC hereby elects to: _____ Participate in the Twisted Tea Fed Com 551H Well by paying its proportionate share of all actual costs. _____ Not to participate in the Twisted Tea Fed Com 551H Well. Participate in the **Twisted Tea Fed Com 552H** Well by paying its proportionate share of all actual costs. _____ Not to participate in the Twisted Tea Fed Com 552H Well. _____ Participate in the Twisted Tea Fed Com 301H Well by paying its proportionate share of all actual costs. _____ Not to participate in the Twisted Tea Fed Com 301H Well. _____ Participate in the **Twisted Tea Fed Com 553H** Well by paying its proportionate share of all actual costs. _____ Not to participate in the **Twisted Tea Fed Com 553H** Well. ___ Participate in the **Twisted Tea Fed Com 554H** Well by paying its proportionate share of all actual costs. _____ Not to participate in the Twisted Tea Fed Com 554H Well. _____ Participate in the **Twisted Tea Fed Com 302H** Well by paying its proportionate share of all actual costs. _____ Not to participate in the Twisted Tea Fed Com 302H Well. By: _____ Title: Print Name: _____

Date: _____

EXHIBIT A-9 TWISTED TEA BS FED COM CHRONOLOGY OF CONTACTS



Exhibit "A-9" Summary of Contacts
Twisted Tea Fed Com 301H, 302H, 551H, 552H, 553H, 554H
SW/4 of Section 31, - T24S-R29E, & W/2 of Sections 6 & 7 - T25S-R29E : 800.00 acres

Summary of Contacts

- Marathon conducted extensive title work to determine the working interest owners and other interest owners.
- Marathon searched public records, phone directory, and various types of internet searches.
- Marathon sent well proposal letters to the working interest owners on or around October 16, 2023.
- Marathon proposed general terms of a Joint Operating Agreements (JOA) within the well proposal letters sent to working interest owners.
 - Marathon has discussed the general terms of the JOA, with the intent of finalizing the JOA prior to spud (subject to final approvals), with those working interest owners wishing to execute JOAs
- Marathon had multiple communications with the uncommitted working interest owners, which I have outlined in the chart below.
- Marathon has acquired several parties' working interest in the spacing through commercial transactions
- Marathon filed applications to force pool parties who had not entered into an agreement.
- Marathon's counsel sent notices of the force pooling applications to the addresses of record for the uncommitted interest owners and also for overriding royalty interest owners.
- Marathon also published notice in a newspaper of general circulation in the county where the wells will be located.



Exhibit "A-9" Summary of Contacts Twisted Tea Fed Com 301H, 302H, 551H, 552H, 553H, 554H SW/4 of Section 31, - T24S-R29E, & W/2 of Sections 6 & 7 - T25S-R29E : 800.00 acres

Summary of Contact with Working Interest Owners						
Name	% Interest	Proposal Letter Sent	Proposal Letter Received	Follow Up		
Chevron USA Inc.	40.108965%	10/16/2023	10/19/2023	Well proposal sent on 10/16/23 and received on 10/19/23.		
COG Operating LLC	19.103397%	11/20/2023	11/27/2023	Well proposal sent on 11/20/23 and received on 11/27/23. Reached out to discuss proposals and negotiate JOA.		
XTO Holdings LLC	3.521660%	10/16/2023	10/18/2023	Well proposal sent on 10/16/23 and received on 10/18/23. Reached out to discuss proposals and held a technical meeting conference.		
Oxy USA Inc.	3.315235%	10/16/2023	10/18/2023	Well proposal sent on 10/16/23 and received on 10/18/23.		
The Allar Company	1.747548%	10/16/2023	11/1/2023	Well proposal sent on 10/16/23 and received on 11/1/23.		
CD Ray Exploration LLC	1.220376%	10/16/2023		Well proposal sent on 10/16/23. Returned undeliverable.		
Concho Oil & Gas LLC	1.005442%	11/20/2023	11/27/2023	Well proposal sent on 11/20/23 and received on 11/27/23. Reached out to discuss proposals and negotiate JOA.		
Crump Family Partnership	0.421577%	10/16/2023	10/20/2023	Well proposal sent on 10/16/23 and received on 11/20/23.		
Sonic Oil and Gas LP	0.397833%	10/16/2023	10/19/2023	Well proposal sent on 10/16/23 and received on 10/19/23. Provided elections into the wells.		
SRR Permian LLC	0.179212%	10/16/2023		Well proposal sent on 10/16/23. Returned undeliverable.		
Ernie Grodi	0.102681%	10/16/2023	10/20/2023	Well proposal sent on 10/16/23 and received on 10/20/23. Provided elections into the wells.		
GE Rogers LLC	0.053456%	10/16/2023	10/20/2023	Well proposal sent on 10/16/23 and received on 10/20/23. Provided elections into the wells.		
B F Albritton LLC	0.031354%	10/16/2023	10/19/2023	Well proposal sent on 10/16/23 and received on 10/19/23. Provided elections into the wells.		
T C Energy LLC	0.031354%	10/16/2023	10/19/2023	Well proposal sent on 10/16/23 and received on 10/19/23. Provided elections into the wells.		
TBO Energy LLC	0.019385%	10/16/2023	10/20/2023	Well proposal sent on 10/16/23 and received on 10/20/23. Provided elections into the wells.		
Pontem Energy Partners LP	0.016722%	10/16/2023	10/20/2023	Well proposal sent on 10/16/23 and received on 10/20/23. Provided elections into the wells.		
Chief Capital II LLC	0.014904%	10/16/2023	10/19/2023	Well proposal sent on 10/16/23 and received on 10/19/23.		
Llano Natural Resources LLC	0.002464%	10/16/2023		Well proposal sent on 10/16/23. Returned undeliverable.		
Dorchester Minerals LP	0.002464%	10/16/2023		Well proposal sent on 10/16/23. Returned undeliverable.		

EXHIBIT B-1
TWISTED TEA BS FED COM
AFFIDAVIT OF GREG BURATOWSKI,
GEOLOGIST



STATE OF NEW MEXICO DEPARTMENT OF ENERGY, MINERALS AND NATURAL RESOURCES

APPLICATION OF MARATHON OIL PERMIAN, LLC FOR COMPULSORY POOLING, EDDY COUNTY, NEW MEXICO

CASE NO. 24081

AFFIDAVIT OF GREG BURATOWSKI

- 1. My name is Greg Buratowski. I work for Marathon Oil Permian, LLC ('Marathon'') as a Geologist. I am familiar with the application filed by Marathon in this case and I have conducted a geologic study of the lands in the subject area.
- 2. I have previously testified before the Oil Conservation Division ("Division") and my credentials as an expert petroleum landman were accepted as a matter of record.
- 3. In this case, Marathon is targeting the Willow Lake; Bone Spring formation, which is designated as an oil pool (Pool Code 64450) ("Bone Spring").
- 4. Marathon Exhibit B-2 is a base map that shows the location of the proposed horizontal well spacing unit.
- 5. Marathon Exhibit B-3 is a subsea structure map of the top of the First Bone Spring Sand with a 25-foot contour interval, the top of the Third Bone Spring sand with a 25-foot contour interval, and the path of the proposed/drilled wellbores on each. Marked on the map is the location of the six proposed wells in both the First Bone Spring and the Third Bone Spring Carbonate. The Bone Spring Formation structure is dipping gently to the east-southeast. The formation appears consistent across the proposed spacing unit. I do not observe any faulting, pinchouts, or other geologic impediments to horizontal drilling within the proposed spacing unit.
- 6. Marathon Exhibit B-4 is a reference map for the wells selected for the cross section. Marked on the map is the location of the three wells in Cross Section A-A'. These wells penetrate the targeted interval, are of good quality, and are representative of the geology in the subject area.

Received by OCD: 1/2/2024 9:50:58 PM

Page 122 of 203

This map also shows line B-B' which is depicted in a gun barrel diagram in Exhibit B-5. Also

included in this exhibit are structural cross-sections and gross interval isochore maps that I

prepared with data from open-hole logs collected over the target formation in the representative

wells denoted from A to A'. For each well in the cross-section, the exhibit shows the following

logs: gamma ray, deep resistivity, neutron porosity and bulk density. The targeted zone for each

well is labeled and marked on the cross-section. The logs in the cross-section demonstrate that the

targeted zones are continuous and consistent through the proposed spacing unit.

7. Marathon Exhibit B-5 is a gun barrel diagram from B to B' illustrating Marathon's

intended development in the Bone Spring formation across the proposed spacing unit. Each

proposed or existing well is identified relative to the different intervals within the Bone Spring

formation.

8. In my opinion, the North-South orientation of the proposed wells in the preferred

orientation for horizontal well development in this area and is appropriate to efficiently and

effectively develop the subject acreage.

9. Based on my geologic study of the area, the targeted interval underlying the

proposed spacing unit is suitable for development by horizontal wells and tracts comprising the

proposed spacing unit with contribute more or less equally to the production of the wells.

10. The granting of this application is in the best interest of conservation, the prevention

of waste and the protection of correlative rights and will avoid the drilling of unnecessary wells.

11. Marathon Exhibits B-1 through B-5were either prepared by me or compiled under

my direction and supervision.

[Remainder of page intentionally left blank.]

FURTHER AFFIANT SAYETH NOT.

Dated this 2 day of January, 2024.

Greg Burakowski

Marathon Oil Permian, LLC

STATE OF TEXAS

COUNTY OF HARRIS

SUBSCRIBED AND SWORN to before me this _____ day of __January__, 202_____, by Greg Buratowski, Geologist for Marathon Oil Permian, LLC.

Witness my hand and official seal.

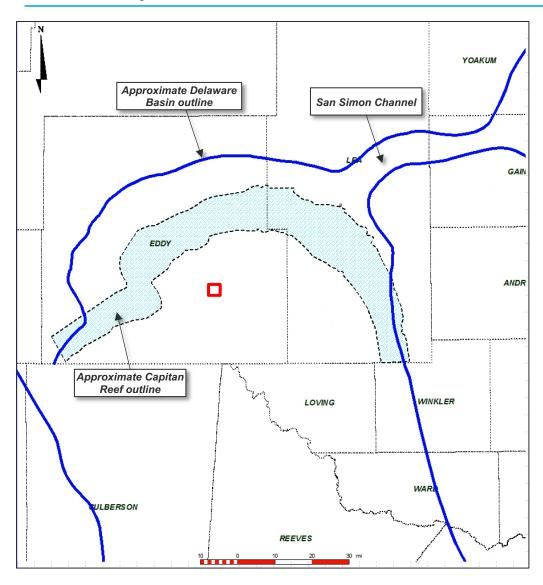
MIA BURATOWSKI
Notary Public, State of Texas
Comm. Expires 04-18-2026
Notary ID 133710983

Notary Public, State of Texas

EXHIBIT B-2 TWISTED TEA BS FED COM HSU BASEMAP



Locator Map



- Approximate location of proposed Twisted Tea Federal Com well locations shown with red box
- Located outside of the Capitan Reef
- Mid-eastern Eddy County



Twisted Tea BS Fed Com Proposed HSU Location Plat

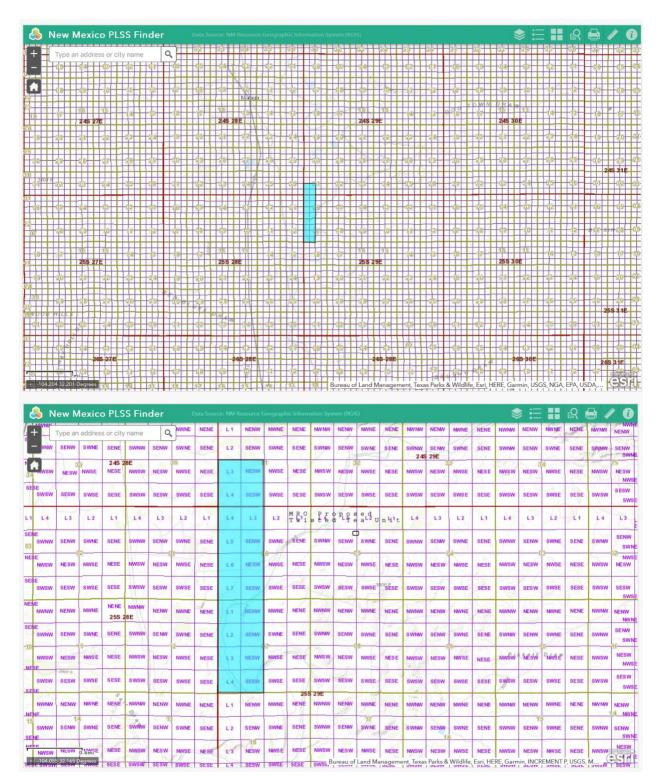
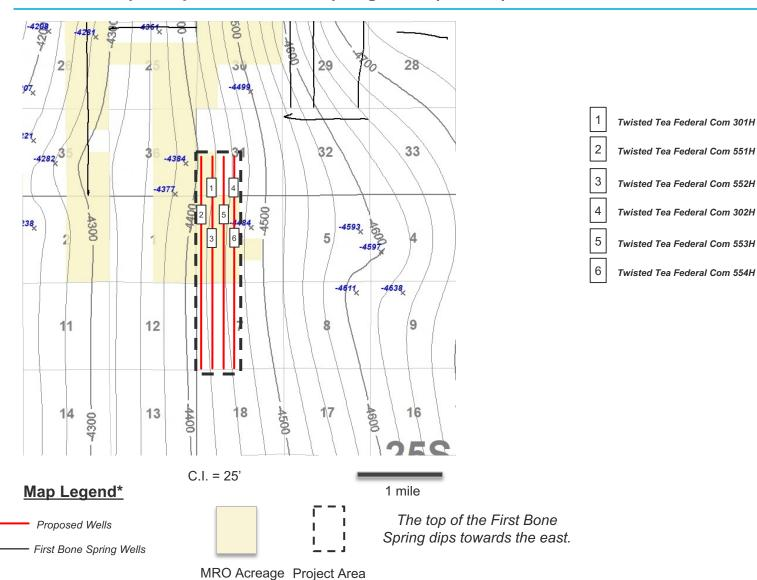


EXHIBIT B-3
TWISTED TEA BS FED COM
STRUCTURE MAP: TOP OF 3RD BONE
SPRING CARBONATE

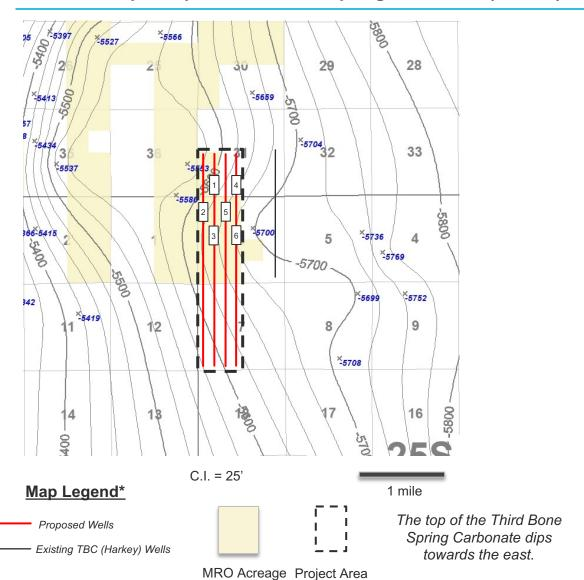


Structure Map – Top of First Bone Spring Sand (TVDSS)





Structure Map – Top of Third Bone Spring Carbonate (TVDSS)



1 Twisted Tea Federal Com 301H
2 Twisted Tea Federal Com 551H
3 Twisted Tea Federal Com 552H
4 Twisted Tea Federal Com 302H
5 Twisted Tea Federal Com 553H

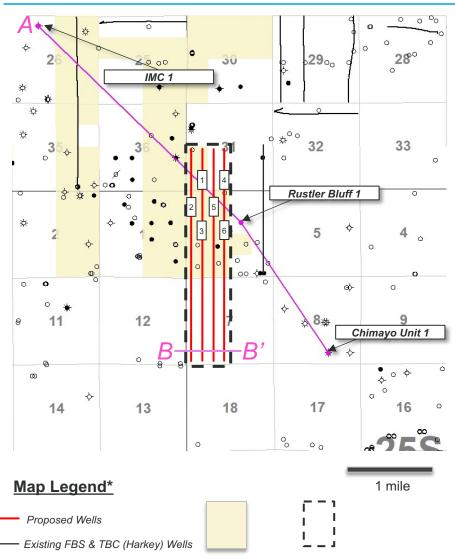
Twisted Tea Federal Com 554H



EXHIBIT B-4
TWISTED TEA BS FED COM
STRUCTURAL CROSS-SECTION A-A'
(TVDSS)



Reference Map for Cross Section



1 Twisted Tea Federal Com 301H

Twisted Tea Federal Com 551H

Twisted Tea Federal Com 552H

4 Twisted Tea Federal Com 302H

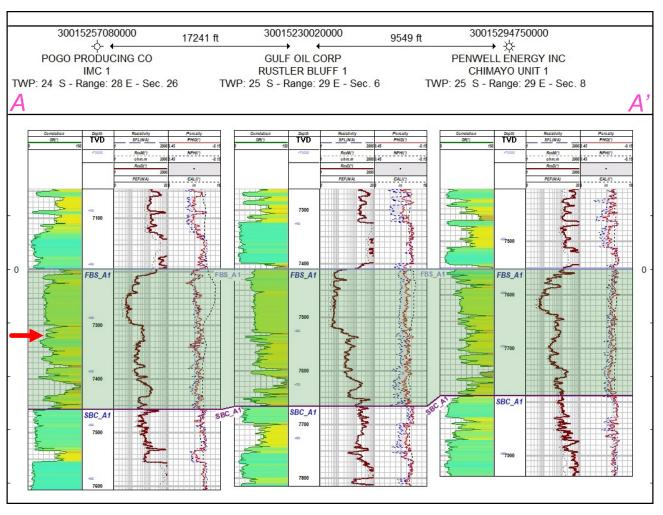
5 Twisted Tea Federal Com 553H

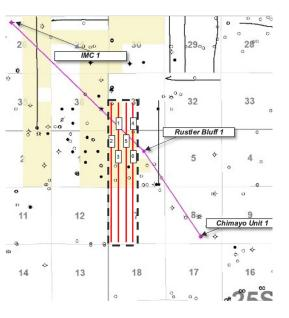
Twisted Tea Federal Com 554H

Marathon Oil

MRO Acreage Project Area

Stratigraphic Cross Section (Top First Bone Spring Datum)

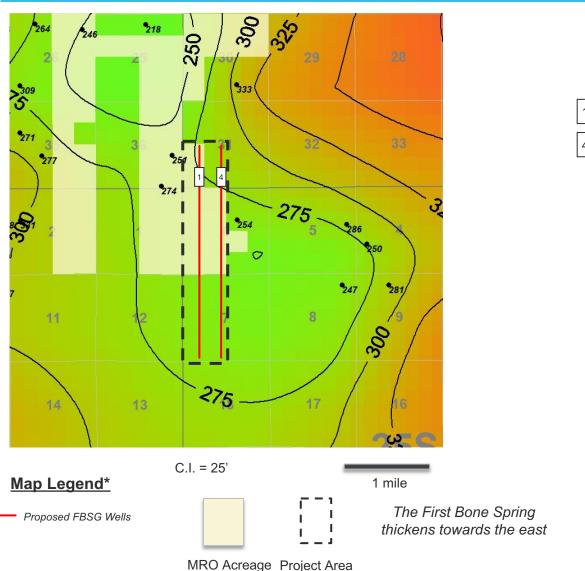




Producing Zone - First Bone Spring



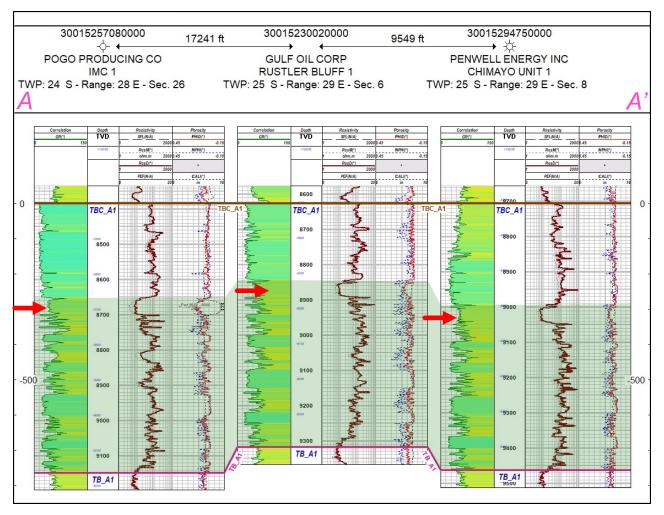
Gross Interval Isochore – Top First Bone Spring to Top Second Bone Spring Carbonate

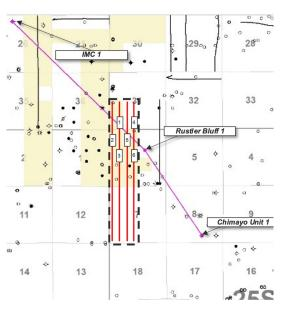


1 Twisted Tea Federal Com 301H

Twisted Tea Federal Com 302H

Stratigraphic Cross Section (Top Third Bone Spring Carbonate Datum)

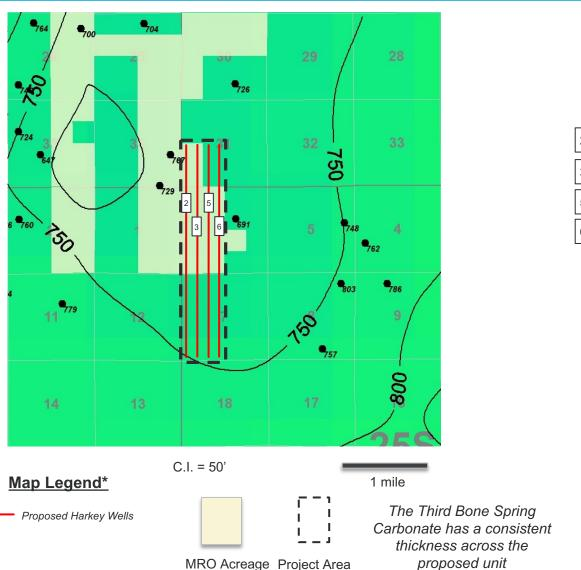




Producing Zone – Harkey (Third Bone Spring Carbonate)



Gross Interval Isochore – Top Third Bone Spring Carbonate to Top Third Bone Spring Sand



2 Twisted Tea Federal Com 551H

Twisted Tea Federal Com 552H

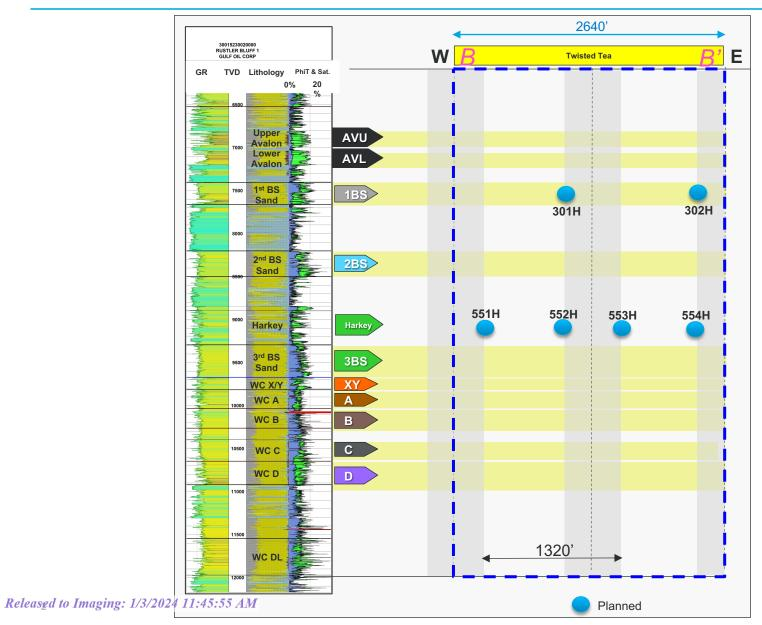
5 Twisted Tea Federal Com 553H

Twisted Tea Federal Com 554H

EXHIBIT B-5
TWISTED TEA BS FED COM
GUN BARREL DIAGRAM B-B' (TVD)



Wellbore Schematic



Preferred Well Orientation - SHmax

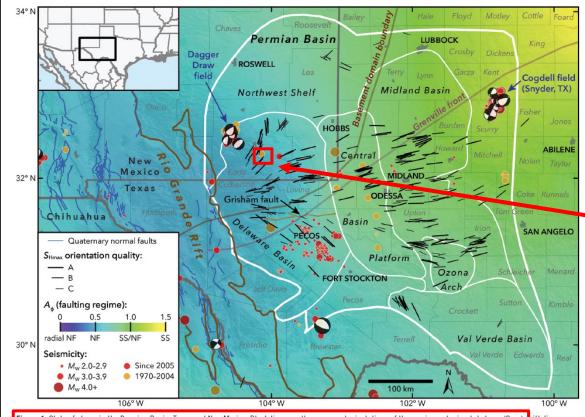


Figure 1. State of stress in the Permian Basin, Texas and New Mexico. Black lines are the measured orientations of the maximum horizontal stress (S_{max}), with line length scaled by data quality. The colored background is an interpolation of measured relative principal stress magnitudes (faulting regime) expressed using the A_{ϕ} parameter (see text for details) of Simpson (1997). Blue lines are fault traces known to have experienced normal-sense offset within the past 1.6 Ma, from the USGS Quaternary Faults and Folds Database (Crone and Wheeler, 2000). The boundary between the Shawnee and Mazatzal basement domains is from Lund et al. (2015), and the Precambrian Grenville Front is from Thomas (2006). The Permian Basin boundary is from the U.S. Energy Information Administration, and the subbasin boundaries are from the Texas Bureau of Economic Geology Permian Basin Geological Synthesis Project. Earthquakes are from the USGS National Earthquake Information Center, the TexNet Seismic Monitoring Program, and Gan and Frohlich (2013). Focal mechanisms are from Saint Louis University (Herrmann et al., 2011).

Source:

Snee, J.L. & M.D. Zoback, 2018, State of stress in the Permian Basin, Texas and New Mexico: Implications for induced seismicity: The Leading Edge, 810-819, https://doi.org/10.1190/tle37020810.1.

Preferred well orientation is either N/S or E/W

As outlined in Snee & Zoback (2018), SHmax is at approximately 45° in this part of Eddy Count. As a result, hydraulic fractures will prefer to propagate outwards at 45° regardless if wells are oriented N/S or E/W.



EXHIBIT C-1 TWISTED TEA BS FED COM BEN HOLLIDAY AFFIDAVIT



STATE OF NEW MEXICO DEPARTMENT OF ENERGY, MINERALS AND NATURAL RESOURCES

APPLICATION OF MARATHON OIL PERMIAN, LLC FOR COMPULSORY POOLING, EDDY COUNTY, NEW MEXICO

CASE NO. 24081

AFFIDAVIT

STATE OF TEXAS §

COUNTY OF BEXAR §

I, Benjamin B. Holliday, attorney for MARATHON OIL PERMIAN, LLC. ("Marathon"), the Applicant in the above-captioned matters, being first duly sworn, states the following:

I caused notice of the applications to be sent by certified mail through the United States Postal Service on December 13, 2023, to all the interest owners sought to be pooled in these proceedings. Evidence of mailing to all such owners is attached hereto as Exhibit "C-2." Out of an abundance of caution, notice was also directed to all such owners by publication in the Carlsbad Current Argus on December 20, 2023, which is reflected in the Affidavit of Publication attached hereto as Exhibit "C-3." Exhibit "C-3" demonstrates to my satisfaction that those owners who did not receive personal notice through the certified mailing were properly served by publication.

Marathon has conducted a good faith, diligent effort to find the names and correct addresses for the interest owners entitled to received notice of the Applications filed herein.

BENLOMIN B. HOLLIDAY
Counsel for Marathon Oil Permian, LLC

SUBSCRIBED AND SWORN to before me this 2nd day of January, 2024.

CHRISTINA MENDEZ Notary Public, State of Texas Notary ID 4238408

EXHIBIT C-2 TWISTED TEA BS FED COM CERTIFIED MAIL RECEIPTS



Marathon Oil Permian LLC

Case No. **24081** – Application of Marathon Oil Permian LLC for Compulsory Pooling, Eddy County, NM – **Twisted Tea BS Fed Com 551H, 552H, 301H, 553H, 554H and 302H Wells January 4, 2024 Hearing**

WORKING INTEREST PARTY(IES)

	DATA MARIA CARRING INCIDENT							
	Entity	Date Letter Mailed	Certified Mail Number	Status of	Date			
		D 1 10 0000	0.500.0510.5050.0012.4000.40	Delivery	Received			
	Marathon Oil Permian LLC	December 13, 2023	9589 0710 5270 0942 4889 49	Delivered	12/19/2023			
	990 Town & Country Boulevard				Green card			
1.	Houston, TX 77024				received.			
	Chevron USA Inc.	December 13, 2023	9589 0710 5270 0942 4889 71	Delivered	12/20/2023			
2.	1400 Smith Street				Green card			
	Houston, TX 77002				received.			
	XTO Holdings LLC	December 13, 2023	9589 0710 5270 0942 4888 64	Delivered.	12/18/2023			
3.	22777 Springwoods Village Pkwy				Green card			
	Spring, TX 77389				received.			
	Oxy USA Inc.	December 13, 2023	9589 0710 5270 0942 4888 57	Delivered.	12/18/2023			
4.	5 Greenway Plaza, Suite 110				Green card			
	Houston, TX 77046				received.			
	The Allar Company	December 13, 2023	9589 0710 5270 0942 4888 40	Delivered	See USPS			
	P.O. Box 1567				delivery			
5.	Graham, TX 76450				confirmation			
	CD Ray Exploration LLC	December 13, 2023	9589 0710 5270 0942 4888 33	Delivered	12/19/2023			
	4 Churchill Way				Green card			
6.	Midland, TX 79705				received.			
	Crump Family Partnership	December 13, 2023	9589 0710 5270 0942 4888 26	Delivered	See USPS			
7.	P.O. Box 50820				delivery			
	Midland, TX 79710				confirmation			

	Sonic Oil and Gas LP	December 13, 2023	9589 0710 5270 0942 4888 19	Delivered	See USPS
	P.O. Box 1240				delivery
8.	Graham, TX 76450				confirmation
	SRR Permian LLC	December 13, 2023	9589 0710 5270 0942 4888 02	Delivered	12/15/2023
	1751 River Run				Green card
9.	Fort Worth, TX 76107				received
	Ernie Grodi	December 13, 2023	9589 0710 5270 0942 4887 96	Delivered.	12/15/2023
	3211 Rosemeade Dr. Unit 1312				Green card
10.	Fort Worth, TX 76116				received.
	GE Rogers LLC	December 13, 2023	9589 0710 5270 0942 4887 89	Delivered.	12/15/2023
11.	P.O. Box 1424				Green card
	Graham, TX 76450				received.
	B F Albritton LLC	December 13, 2023	9589 0710 5270 0942 4887 72	Delivered.	12/16/2023
12.	P.O. Box 266				Green card
	Graham, TX 76450				received.
	T C Energy LLC	December 13, 2023	9589 0710 5270 0942 4887 58	Delivered.	12/19/2023
13.	P.O. Box 1461				Green card
	Graham, TX 76450				received.
	TBO Energy LLC	December 13, 2023	9589 0710 5270 0942 4887 41	Delivered.	12/15/2023
	P.O. Box 10502				Green card
14.	Midland, TX 79701				received.
	Pontem Energy Partners I LP	December 13, 2023	9589 0710 5270 0942 4887 34	Delivered.	12/15/2023
	9001 Airport Freeway Ste 825				Green card
15.	North Richland Hills, TX 76180				received.
	Chief Capital II LLC	December 13, 2023	9589 0710 5270 0942 4887 27	Delivered.	12/15/2023
16.	8111 Westchester Dr., Ste 900				Green card
	Dallas, TX 75225				received.
	Llano Natural Resources LLC	December 13, 2023	9589 0710 5270 0942 4888 88	Delivered.	12/19/2023
	P.O. Box 65318				Green card
17.	Lubbock, TX 79464				received.
	Dorchester Minerals LP	December 13, 2023	9589 0710 5270 0942 4922 50	Delivered.	12/18/2023
	3838 Oak Lawn Ave., Ste 300				Green card
18.	Dallas, TX 75219				received.


	COG Operating LLC	December 13, 2023	9589 0710 5270 0942 4889 25	Delivered.	12/15/2023
	600 W Illinois Ave				Green card
19.	Midland, TX 79701				received.
	Concho Oil & Gas LLC	December 13, 2023	9589 0710 5270 0942 4961 80	Delivered.	12/15/2023
	600 W Illinois Ave				Green card
20.	Midland, TX 79701				received.
	Huntsman Resources LLC	December 13, 2023	9589 0710 5270 0942 4889 32		See USPS
	1415 S. Voss, Suite 110-105				delivery
21.	Houston, TX 77057				confirmation
	Andros Minerals LLC	December 13, 2023	9589 0710 5270 0764 7399 91		See USPS
	1300 Post Oak Blvd, Ste 1025				delivery
22.	Houston, Texas 77056				confirmation
	Breck Minerals LP	December 13, 2023	9589 0710 5270 0764 7379 11		See USPS
	PO Box 911				delivery
23.	Breckenridge, Texas 76424				confirmation
	Calmetto II Ltd	December 13, 2023	9589 0710 5270 0764 7379 28		See USPS
	PO Box 11107				delivery
24.	Midland, Texas 79702				confirmation
	CD Ray Exploration LLC	December 13, 2023	9589 0710 5270 0764 7379 59		See USPS
	PO Box 51608				delivery
25.	Midland, Texas 79710				confirmation
	Community Minerals LLC	December 13, 2023	9589 0710 5270 0764 7379 42		See USPS
	2925 Richmond Ave, Ste 1200				delivery
26.	Houston, Texas 77098				confirmation
	Crown Oil Partners LP	December 13, 2023	9589 0710 5270 0764 7379 35		See USPS
	PO Box 50820				delivery
27.	Midland, Texas 79710				confirmation
	Dorchester Minerals LP	December 13, 2023	9589 0710 5270 0764 7380 17		See USPS
	3838 Oak Lawn Ave, Ste 300				delivery
28.	Dallas, Texas 75219-4541				confirmation
	H M Bettis Inc	December 13, 2023	9589 0710 5270 0764 7379 73		See USPS
	PO Box 1240				delivery
29.	Graham, Texas 76450				confirmation

	Hou-Tex Exploration Inc	December 13, 2023	9589 0710 5270 0764 7379 66	See USPS
	11060 Timberline Rd			delivery
30.	Houston, Texas 77043			confirmation
	James Adelson and Family	December 13, 2023	9589 0710 5270 0764 7380 48	See USPS
	15 East 5 th St, Ste 3300			delivery
31.	Tulsa, Oklahoma 74103			confirmation
	John Saleh Charitable Foundation	December 13, 2023	9589 0710 5270 0764 7380 31	See USPS
	PO Box 85460			delivery
32.	Westland, Michigan 48185			confirmation
	Kenneth C Dickeson	December 13, 2023	9589 0710 5270 0764 7380 24	See USPS
	PO Box 52470			delivery
33.	Midland, Texas 79710			confirmation
	L E Oppermann	December 13, 2023	9589 0710 5270 0764 7380 55	See USPS
	1505 Neely			delivery
34.	Midland, Texas 79705			confirmation
	Lanell Joy Honeyman	December 13, 2023	9589 0710 5270 0764 7380 79	See USPS
	406 Skywood Circle			delivery
35.	Midland, Texas 79705			confirmation
	Leslie Robert Honeyman Trust	December 13, 2023	9589 0710 5270 0764 7380 86	See USPS
	406 Skywood Circle			delivery
36.	Midland, Texas 79705			confirmation
	LJA Charitable Investments LLC	December 13, 2023	9589 0710 5270 0764 7381 16	See USPS
	1717 West Loop South, Ste 1800			delivery
37.	Houston, Texas 77027			confirmation
	Llano Natural Resources LLC	December 13, 2023	9589 0710 5270 0764 7381 09	See USPS
	PO Box 65318			delivery
38.	Lubbock, Texas 79464-5318			confirmation
	Memorial Minerals Inc	December 13, 2023	9589 0710 5270 0764 7380 93	See USPS
	11060 Timberline Road			delivery
39.	Houston, Texas 77043			confirmation
	Michael Hayes & Katheryn TTEES	December 13, 2023	9589 0710 5270 0764 7381 23	See USPS
	3608 Meadowridge Lane	, ,		delivery
40.	Midland, Texas 79707			confirmation

	Oak Valley Mineral and Land LP	December 13, 2023	9589 0710 5270 0764 7381 30	See USPS
	PO Box 50820			delivery
41.	Midland, Texas 79710			confirmation
	Penasco Petroleum LLC	December 13, 2023	9589 0710 5270 0764 7381 47	See USPS
	PO Box 4168			delivery
42.	Roswell, New Mexico 88202-4168			confirmation
	Quientesa Royalty LP	December 13, 2023	9589 0710 5270 0764 7381 54	See USPS
	508 W Wall Street, Ste 1220			delivery
43.	Midland, Texas 79701			confirmation
	Rolla R Hinkle III	December 13, 2023	9589 0710 5270 0764 7381 61	See USPS
	PO Box 2292			delivery
44.	Roswell, New Mexico 88202			confirmation
	SMP Patriot Mineral Holdings LLC	December 13, 2023	9589 0710 5270 0764 7381 78	See USPS
	143 Maple Ave, Ste 500			delivery
45.	Dallas, Texas 75219			confirmation
	Sonic Minerals LP	December 13, 2023	9589 0710 5270 0764 7378 74	See USPS
	PO Box 1240			delivery
46.	Graham, Texas 76450			confirmation
	Stillwater Investments	December 13, 2023	9589 0710 5270 0764 7381 85	See USPS
	PO Box 8470			delivery
47.	Midland, Texas 79708			confirmation
	Stovall Energy Ltd	December 13, 2023	9589 0710 5270 0764 7378 81	See USPS
	PO Box 10			delivery
48.	Graham, Texas 76450			confirmation
	Tarpon Industries Corp	December 13, 2023	9589 0710 5270 0764 7378 98	See USPS
	PO Box 52002			delivery
49.	Midland, Texas 79710			confirmation
	Teryn Daley Gonzalez	December 13, 2023	9589 0710 5270 0764 7386 80	See USPS
	11410 Topeka Ave			delivery
50.	Lubbock, Texas 79424			confirmation
	Thomas R Smith	December 13, 2023	9589 0710 5270 0764 7386 73	See USPS
	5705 Pinehurst Dr			delivery
51.	Farmington, New Mexico 87402			confirmation

	Valerie Branson	December 13, 2023	9589 0710 5270 0764 7387 03	See USPS
	600 Elora Dr			delivery
52.	Carlsbad, New Mexico 88220			confirmation
	WT Boyle And Company	December 13, 2023	9589 0710 5270 0764 7387 10	See USPS
	PO Box 1240			delivery
53.	Graham, Texas 76450			confirmation
	Zunis Energy LLC	December 13, 2023	9589 0710 5270 0764 7386 97	See USPS
	15 E 5 th St, Ste 3300			delivery
54.	Tulsa, Oklahoma 74103-4340			confirmation

77			
	Domestic Mail Only		
88	For delivery information, visit our website at www.usps.com®.		
_	OFFICIAL USE		
Γu	Certified Mail Fee		
1	s MTOWA		
	Extra Services & Fees (check box, add fee as appropriate) Return Receipt (hardcopy) \$		
_	Return Receipt (electronic) \$ Postmark		
5270	Certifled Mail Restricted Delivery \$ Here		
L	Adult Signature Required Adult Signature Restricted Delivery		
П	Postage		
	\$		
07.70	Total Postage and Fees		
	s Chevron USA Inc.		
_	Sent To 1400 Smith Street		
	Street and Apt. No., or POB Houston, TX 77002		
7	Houston, 1x 77 oom		
_	City, State, ZIP+4®		
	PS Form 3800, January 2023 PSN 7530-02-000-9047 See Reverse for Instructions		
	PS Form 3800, January 2023 PSN 7530-02-000-9047 See Reverse for Instructions		





COMPLETE THIS SECTION ON DELIVERY

ed Mail Restricted Delivery

Agent Agent

Page 151 of 203

☐ Addressee

C. Date of Delivery

☐ Priority Mail Express®

Restricted Delivery

□ Registered Mail™

Delivery

☐ Yes

П No

☐ Registered Mail Restricted ☐ Signature Confirmation™

☐ Signature Confirmation

Released to Imaging: 1/3/2024 11:45:55 AM(over \$500) PS Form 3811, July 2020 PSN 7530-02-000-9053 Domestic Return Receipt

ILS Postal Service Received by OCD: 1/2/2024 9:50:58 Page 152 of 203 m Domestic Mail Only 88 For delivery information, visit our website at www.usps.com.9. Certified Mail Fee N 11 Extra Services & Fees (check box, add fee as appropriate) Return Receipt (hardcopy) Return Receipt (electronic) ostmark Certified Mail Restricted Delivery Adult Signature Required Adult Signature Restricted Delivery Postage Total Postage and Fees Sent To CD Ray Exploration LLC 40 Street and Apt. No., or PO Bo S 4 Churchill Way City, State, ZIP+4 Midland, TX 79705 PS Form 3800, January 202 tructions COMPLETE THIS SECTION ON DELIVERY SENDER: COMPLETE THIS SECTION A. Signatu ■ Complete items 1, 2, and 3. ☐ Agent ■ Print your name and address on the reverse ☐ Addressee so that we can return the card to you. C. Date of Delivery (Printed Vame) ■ Attach this card to the back of the mailpiece, or on the front if space permits. D. Is delivery address different from item 1? ☐ Yes 1. Article Addressed to: If YES, enter delivery address below: □ No CD Ray Exploration LLC 4 Churchill Way Midland, TX 79705 3. Service Type □ Priority Mail Express® ☐ Registered Mail™ □ Adult Signature ☐ Adult Signature Restricted Delivery □ Registered Mail Restricted Delivery ☐ Certified Mail® ☐ Signature Confirmation™ □ Certified Mail Restricted Delivery 9590 9402 8404 3156 9650 45 ☐ Signature Confirmation □ Collect on Delivery ☐ Collect on Delivery Restricted Delivery Restricted Delivery Article Number (Transfer from service label) ed Mail Restricted Delivery \$500)

Page 153 of 203

COMPLETE THIS SECTION ON DELIVERY

☐ Agent ☐ Addressee

C. Date of Delivery

If YES, enter delivery address below:

П No

☐ Priority Mail Express®

☐ Registered Mail Restricted Delivery

☐ Signature Confirmation™

☐ Signature Confirmation

Restricted Delivery

Domestic Return Receipt

☐ Registered Mail™

SRR Permian LLC 1751 River Run Fort Worth, TX 76107

40 88

П

5



☐ Collect on Delivery ☐ Collect on Delivery Restricted Delivery 2. Article Number (Transfer from service label)

Incured Mail the mar sing 193721024 HO4505 500M

Service Type

☐ Adult Signature

☐ Certified Mail®

red Mail Restricted Delivery

☐ Adult Signature Restricted Delivery

☐ Certified Mail Restricted Delivery

PS Form 3811, July 2020 PSN 7530-02-000-9053

U.S. Postal Service™ -Received by OCD: 1/2/2024 9:50:58 PM Page 154 of 203 Domestic Mail Only For delivery information, visit our website at www.usps.com® Certified Mail Fee H Extra Services & Fees (check box, add fee as appropriate) Return Receipt (hardcopy) Return Receipt (electronic) Postmark Certified Mail Restricted Delivery Here Adult Signature Required Adult Signature Restricted Delivery \$ Postage Total Postage and Fees Sent To Street and Apt. No., or POI Ernie Grodi 5 3211 Rosemeade Dr. Unit 1312 Fort Worth, TX 76116 PS Form 3800, Januar COMPLETE THIS SECTION ON DELIVERY SENDER: COMPLETE THIS SECTION A. Signature Complete items 1, 2, and 3. ☐ Agent Print your name and address on the reverse Addressee so that we can return the card to you. B. Received by (Printed Name) C. Date of Delivery Attach this card to the back of the mailpiece, or on the front if space permits. 1. Article Addressed to: ☐ Yes D. Is delivery address different from item 1? If YES, enter delivery address below: NO. Ernie Grodi 3211 Rosemeade Dr. Unit 1312 Fort Worth, TX 76116 Service Type □ Priority Mail Express® ☐ Adult Signature □ Registered Mail™ ☐ Adult Signature Restricted Delivery ☐ Registered Mail Restricted Delivery ☐ Certified Mail® ☐ Certified Mail Restricted Delivery □ Signature Confirmation™ 9590 9402 8404 3156 9651 37 ☐ Signature Confirmation ☐ Collect on Delivery ☐ Collect on Delivery Restricted Delivery Restricted Delivery 2. Article Number (Transfer from service label) sured Mail ired Mail Restricted Delivery

Domestic Return Receipt

PS Form 3011, July 2020 PSN 7530-02-000-9053

PM □	U.S. Postal Service [™] CERTIFIED MAIL [®] RECEIPT
4887	For delivery information, visit our website at www.usps.com®. OFFICIAL USE
0942	Certified Mail Fee \$ Extra Services & Fees (check box, add fee as appropriate) Return Receipt (hardcopy)
5270	Return Receipt (electronic) \$ Postmark Certified Mail Restricted Delivery \$ Here Adult Signature Required \$ Postage Adult Signature Restricted Delivery \$ Postage
0770	\$ Total Postage and Fees \$ GE Rogers LLC
9589	Street and Apt. No., or PO Box No. P.O. Box 1424 Graham, TX 76450
	PS Form 3800, January 2023 PSN structions

SENDER: COMPLETE THIS SECTION	COMPLETE THIS SECTION ON DELIVERY
 Complete items 1, 2, and 3. Print your name and address on the reverse so that we can return the card to you. Attach this card to the back of the mailpiece, or on the front if space permits. 	A Signature Agent Addressee B. Received by (Printed Name) C. Date of Delivery
1. Article Addressed to:	D. Is delivery address different from item 1? ☐ Yes If YES, enter delivery address below: ☐ No
GE Rogers LLC P.O. Box 1424 Graham, TX 76450	
	3. Service Type ☐ Priority Mail Express®☐ Adult Signature ☐ Registered Mail™☐ Registered Mail™☐ Registered Mail Restricted
9590 9402 8404 3156 9651 13	☐ Certified Mail® Delivery ☐ Certified Mail Restricted Delivery ☐ Signature Confirmation™ ☐ Signature Confirmation ☐ Signature Confirmation
2. Article Number (Transfer from service label)	☐ Collect on Delivery Restricted Delivery Restricted Delivery
9589 0710 5270 0942 4887 8	Ired Mail Restricted Delivery 17 \$500)
PS Form 3811, July 2020 PSN 7530-02-000-9053	Domestic Return Receipt

Page 156 of 203

COMPLETE THIS SECTION ON DELIVERY

B. Received by (Printed Name)

C. Date of Delivery ☐ Yes

TI No

☐ Agent

☐ Addressee

Mail Restricted Delivery

☐ Registered Mail™ ☐ Registered Mail Restricted Delivery ☐ Signature Confirmation™ ☐ Signature Confirmation Restricted Delivery

☐ Priority Mail Express®

PS Form 3811, July 2020 PSN 7530-02-000-9053

Domestic Return Receipt

SENDER: COMPLETE THIS SECTION	COMPLETE THIS SECTION ON DELIVERY
 Complete items 1, 2, and 3. Print your name and address on the reverse so that we can return the card to you. Attach this card to the back of the mailpiece, or on the front if space permits. Article Addressed to: T C Energy LLC P.O. Box 1461 Graham, TX 76450 	A. Signature X B. Received by (Printed Name) Ty SALEE D. Is delivery address different from item 1? If YES, enter delivery address below:
9590 9402 8404 3156 9650 83 2. Article Number (Transfer from service label)	3. Service Type □ Adult Signature □ Adult Signature Restricted Delivery □ Certified Mail® □ Certified Mail Restricted Delivery □ Collect on Delivery □ Collect on Delivery □ Collect on Delivery Restricted Delivery □ red Mail red Mail Restricted Delivery Signature Confirmation Restricted Delivery Signature Confirmation Restricted Delivery
9589 0710 5270 0 142 1835 PS Form 3811, July 2020 PSN 7530-02-000-9053	Domestic Return Receipt

U.S. Postal Service™ # Domestic Mail Only -488, For delivery information, visit our website at www.usps.com® Certified Mail Fee # 0 Extra Services & Fees (check box, add fee as appropriate) Return Receipt (hardcopy) Return Receipt (electronic) Certified Mail Restricted Delivery Adult Signature Required Adult Signature Restricted Delivery \$ Postage 9.65 Total Postage and Fees Sent To • TBO Energy LLC 40 Street and Apt. No., or PO Box N S P.O. Box 10502 City. State. ZIP+46 Midland, TX 79701 PS Form 3800, January 2023 COMPLETE THIS SECTION ON DELIVERY SENDER: COMPLETE THIS SECTION A. Signatur ■ Complete items 1, 2, and 3. ■ Print your name and address on the reverse so that we can return the card to you. B. Received by (Brinted Name) ■ Attach this card to the back of the mailpiece, or on the front if space permits. D. Is delivery address different from item 1? 1 Article Addressed to: If YES, enter delivery address below: **TBO Energy LLC** P.O. Box 10502 Midland, TX 79701 Service Type ☐ Adult Signature ☐ Adult Signature Restricted Delivery ☐ Certified Mail®

Restricted Delivery ☐ Collect on Delivery Restricted Delivery 2 Article Number (Transfer from service label) ured Mail ured Mail Restricted Delivery

☐ Certified Mail Restricted Delivery

☐ Collect on Delivery

9590 9402 7195 1284 5013 55

☐ Priority Mail Express® ☐ Registered Mail™

Delivery

☐ Registered Mail Restricte

☐ Signature Confirmation™

☐ Signature Confirmation

☐ Agent

C. Date of Delivery

□ No

☐ Addressee

Page 158 of 203

34	เมลง Pratol ก็ครท่าวข้างกระบาง CERTIFIED MAIL® RECEIPT
47	Domestic Mail Only For delivery information, visit our website at www.usps.com®.
中	OFFICIAL USE
ᄪ	Certified Mail Fee \$ Extra Services & Fees (check box, add fee as appropriate) Return Beneint (hardronn) \$
0.9	Extra Services & Fees (check box, add fee as appropriate) Return Receipt (hardcopy) Return Receipt (electronic) Postmark
5270	Certified Mail Restricted Delivery \$ Piere
	Adult Signature Restricted Delivery \$
0770	\$ Total Postage and T
	\$ Sent To
589	Street and Apt. No., Pontem Energy Partners I LP
<u> </u>	9001 Airport Freeway Ste 825 North Richland Hills, TX 76180
	PS Form 3800, January 2020 Formatting Structions

SENDER: COMPLETE THIS SECTION	COMPLETE THIS SECTION ON DELIVERY
 Complete items 1, 2, and 3. Print your name and address on the reverse so that we can return the card to you. Attach this card to the back of the mailpiece, or on the front if space permits. 1. Article Addressed to: 	A. Signature X
Pontem Energy Partners I LP 9001 Airport Freeway Ste 825 North Richland Hills, TX 76180	3. Service Type ☐ Priority Mail Express®
9590 9402 7195 1284 5013 62	□ Adult Signature □ Adult Signature Restricted Delivery □ Certified Mail® □ Certified Mail Restricted Delivery □ Collect on Delivery □ Collect on Delivery □ Collect on Delivery Restricted Delivery □ Registered Mail Restricted Delivery □ Signature Confirmation □ Signature Confirmation □ Restricted Delivery □ Restricted Delivery
2. Article Number (Transfer from service label) 9589 0710 5270 0942 4887 34	sured Mail
DC Form 3811 July 2020 BSN 7530-02-000-9053	Domestic Return Receipt

PS Form 3811, July 2020 PSN 7530-02-000-9053

7 27	U.S. Postal Service [™] CERTIFIED MAIL® RECEIP T Domestic Mail Only		Page 160 of 203
488	For delivery information, visit our website at www.usp	s.com°.	
9589 0710 5270 0942	Return Receipt (electronic) \$ Post Return Restricted Delivery \$ Postage \$ Postage \$ Total Postage and	900	
G	ENDER: COMPLETE THIS SECTION	COMPLETE THIS SECTION ON I	DELIVERY
	Complete items 1, 2, and 3. Print your name and address on the reverse so that we can return the card to you. Attach this card to the back of the mailpiece, or on the front if space permits. Article Addressed to: Chief Capital II LLC 8111 Westchester Dr., Ste 900 Dallas, TX 75225	A. Signature X B. Deceived by (Pfinted Name) D. Is delivery address different from If YES, enter delivery address	Agent Addressee C. Date of Delivery in item 17 Yes below: No
	9590 9402 7195 1284 5013 79 2. Article Number (Transfer from service label)	3. Service Type □ Adult Signature □ Adult Signature Restricted Delivery □ Certified Mail® □ Certified Mail Restricted Delivery □ Collect on Delivery □ Collect on Delivery Restricted Delivery red Mail 1 red Mail Restricted Delivery	□ Priority Mail Express® □ Registered MailTM □ Registered Mail Restricte Delivery □ Signature ConfirmationTM □ Signature Confirmation Restricted Delivery
	Released to Hugging 1/3/2024 11 43 35 43	\$500)	Domestic Return Receipt

COMPLETE THIS SECTION ON DELIVERY

D. Is delivery address different from item 1?

If YES, enter delivery address below:

or on the front if space permits. 1. Article Addressed to:

Llano Natural Resources LLC P.O. Box 65318

Lubbock, TX 79464



2. Article Number (Transfer from service label)

☐ Certified Mail®

Service Type

☐ Certified Mail Restricted Delivery ☐ Collect on Delivery Collect on Delivery Restricted Delivery

red Mail Restricted Delivery

□ Adult Signature ☐ Adult Signature Restricted Delivery

☐ Signature Confirmation™ ☐ Signature Confirmation Restricted Delivery

Domestic Return Receipt

☐ Registered Mail™

☐ Priority Mail Express®

☐ Registered Mail Restricted

☐ Agent

C. Date of Delivery

☐ Yes

□ No

□ Addressee

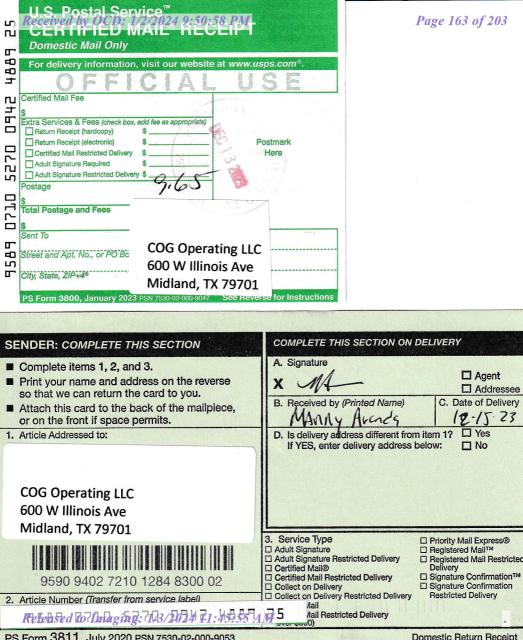
PS Form 3811, July 2020 PSN 7530-02-000-9053

☐ Insured Mail

SENDER: COMPLETE THIS SECTION TO PM	COMPLETE THIS SECTION ON DELIVERY
 Complete items 1, 2, and 3. Print your name and address on the reverse so that we can return the card to you. Attach this card to the back of the mailpiece, or on the front if space permits. 	A Signature Agent Address B. Received by (Printed Name) C. Date of Deliver
1. Article Addressed to:	D. Is delivery address different from item 1?
Dorchester Minerals LP 3838 Oak Lawn Ave., Ste 300 Dallas, TX 75219	
9590 9402 7195 1284 5013 93	3. Service Type □ Adult Signature □ Adult Signature Restricted Delivery □ Certified Mail® □ Certified Mail Restricted Delivery □ Collect on Delivery □ Collect on Delivery
89 0710 5270 0942 4922 50	Collect on Delivery Restricted Delivery Insured Mail Insured Mail Restricted Delivery (over \$500)

PS Form 3811, July 2020 PSN 7530-02-000-9053

Domestic Return Receipt



☐ Agent

Page 164 of 203

☐ Addressee

B. Received by (Printed Name)

C. Date of Delivery 7-15-23

☐ Yes

If YES, enter delivery address below:

П No

□ Priority Mail Express® □ Registered Mail™ ☐ Registered Mail Restricted Delivery ☐ Signature Confirmation™

☐ Signature Confirmation

Restricted Delivery

PS Form 3811, July 2020 PSN 7530-02-000-9053

Interna

Business

Shop

Receive

Send

Quick Tools

WOSPS.COM®

O Support

O Locations

● English

USPS Tracking®

Track Packages
Anytime, Anywhere

Get the free Informed Delivery® feature to reautomated notifications on your packages

Tracking Number:

9589071052700942488826

Copy A Add to Informed Delivery

Latest Update

Delivered, Individual Picked Up at Postal Facility

○ Delivered

December 15, 2023, 10:36 am

MIDLAND, TX 79705

See All Tracking History

What Do USPS Tracking Statuses Mean?

Your Item was picked up at a postal facility at 10:36 am on December 15, 2023 in MIDLAND, TX 79705.

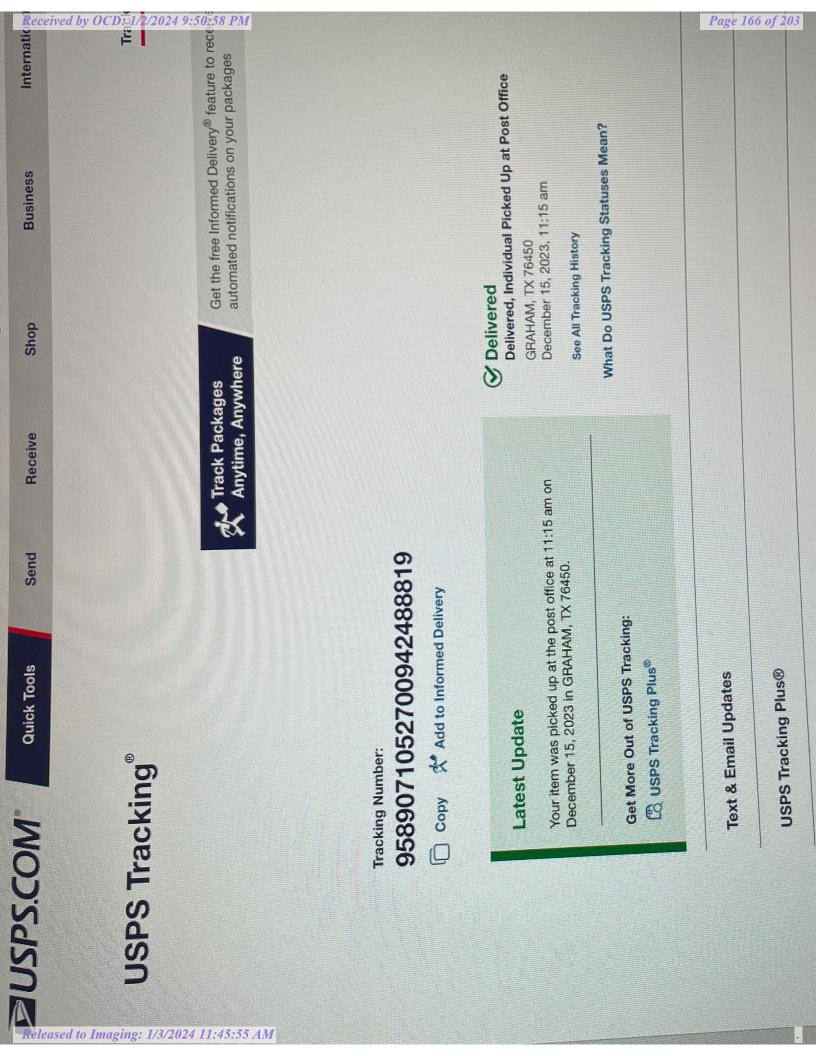
Get More Out of USPS Tracking:

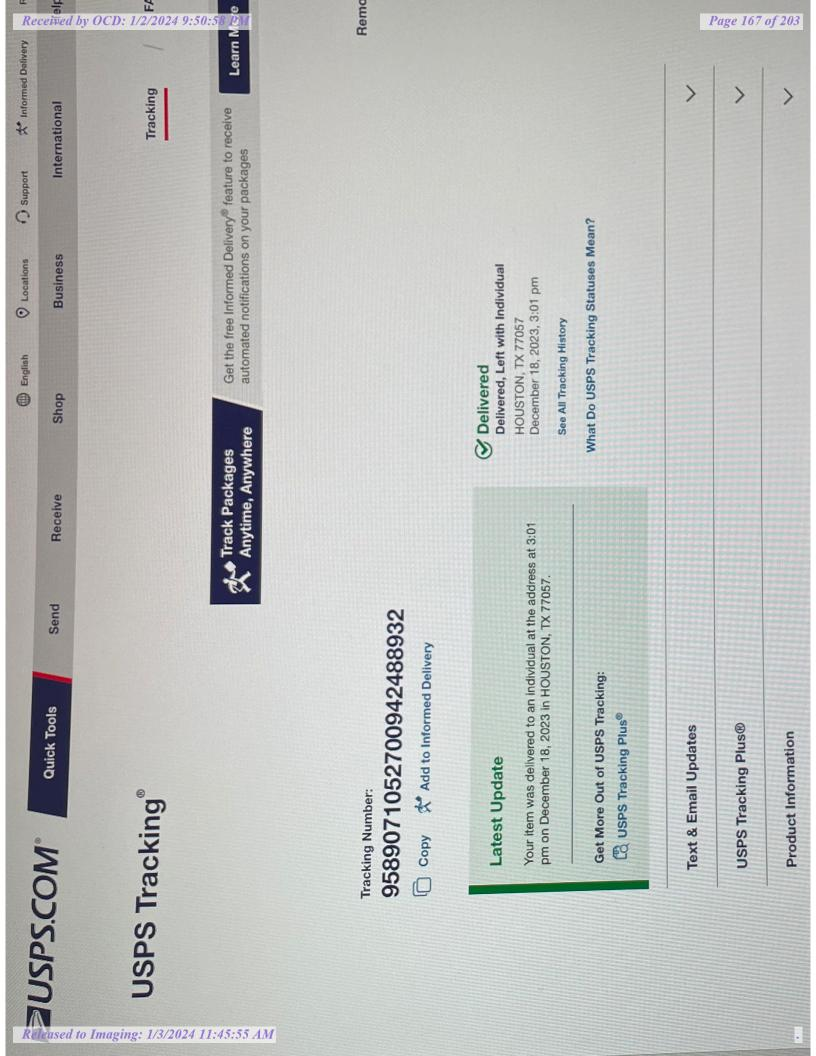
Text & Email Updates

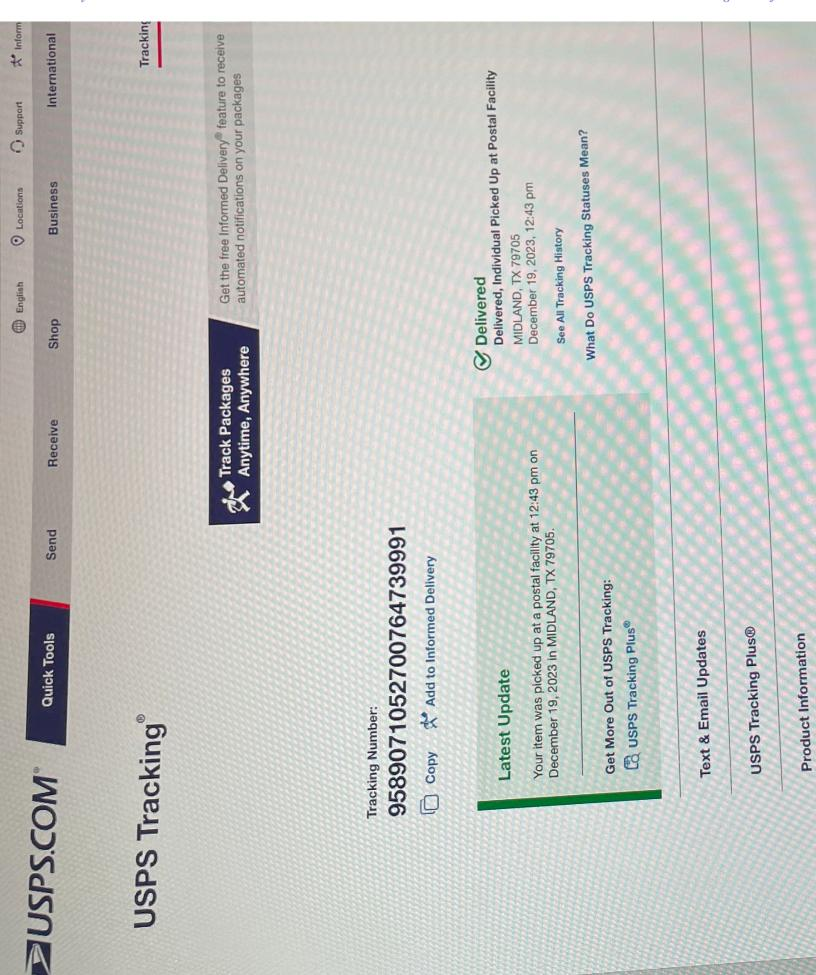
USPS Tracking Plus®

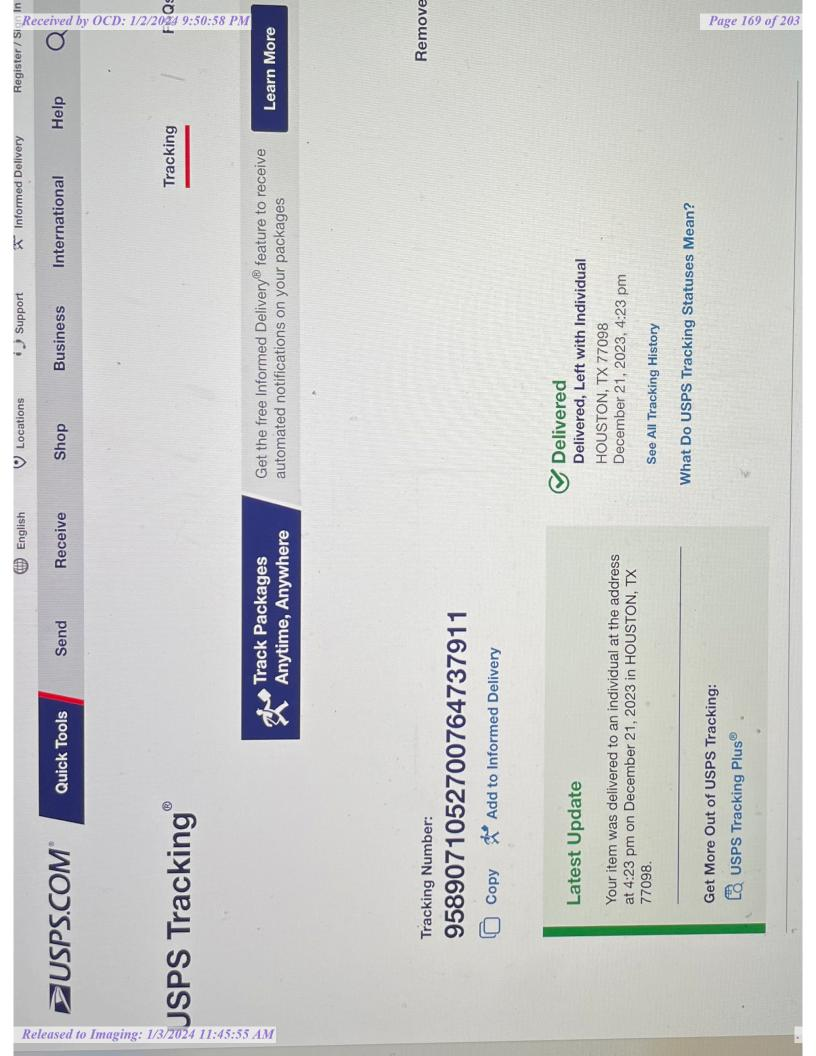
Product Information

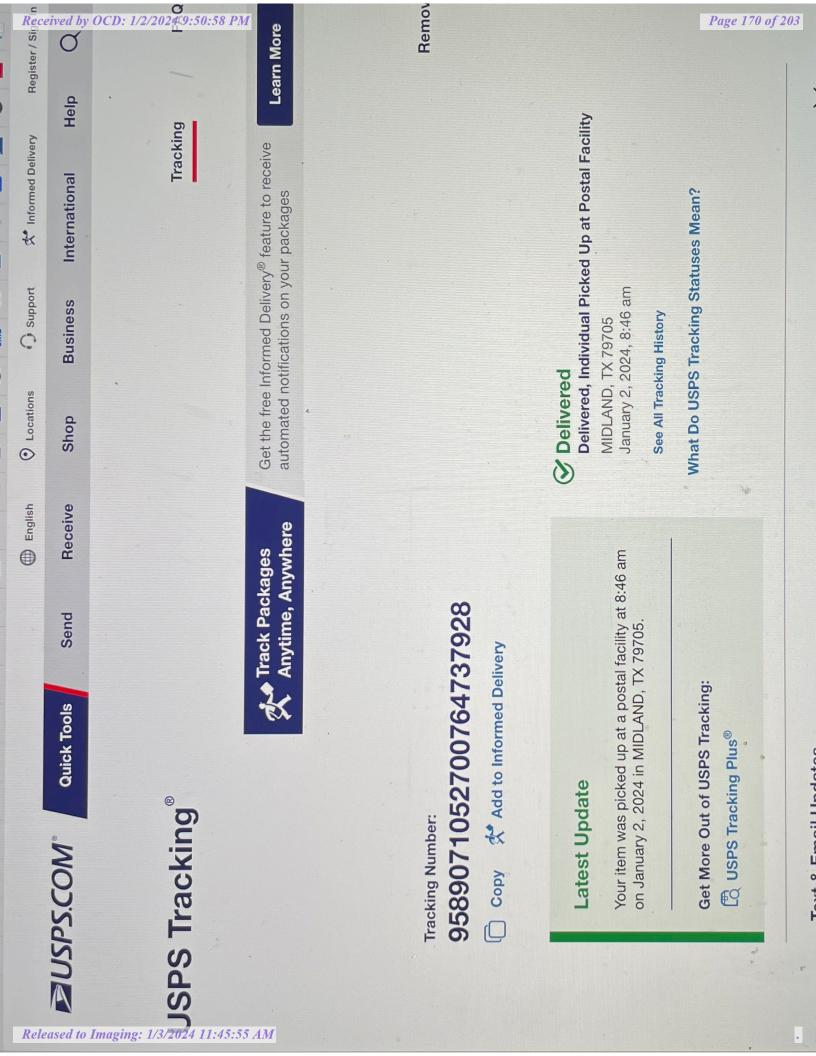
Released to Imaging: 1/3/2024 11:45:55 AM

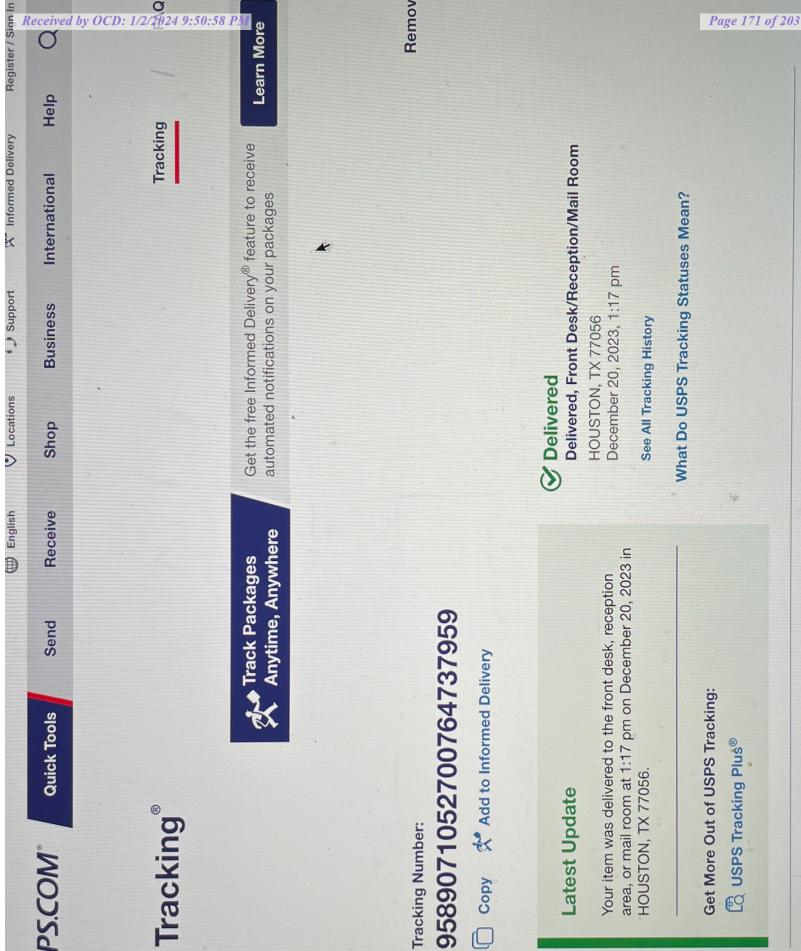










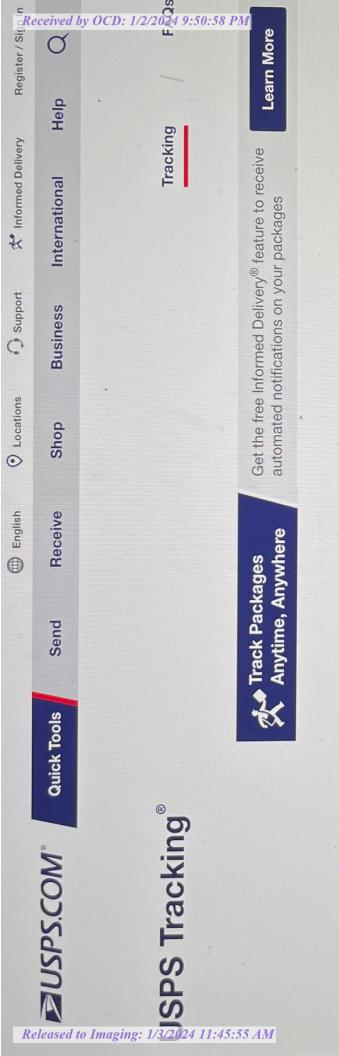


Tracking Number:

HOUSTON, TX 77056.

Latest Update

Released to Imaging: 1/3/2024 11:45:55 AM



Tracking Number:

Remove

9589071052700764737942

Copy A Add to Informed Delivery

Latest Update

on December 19, 2023 in BRECKENRIDGE, TX 76424. Your item was picked up at the post office at 9:37 am

Get More Out of USPS Tracking:

USPS Tracking Plus®

Delivered, Individual Picked Up at Post Office BRECKENRIDGE, TX 76424 ✓ Delivered

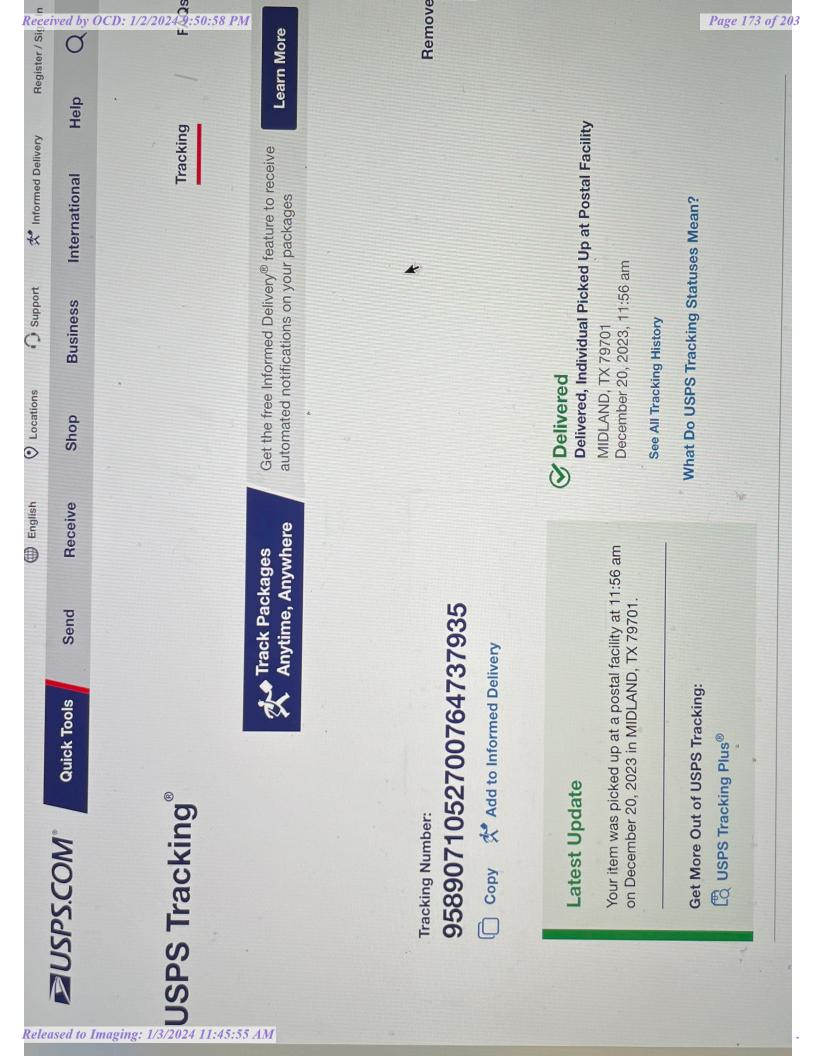
See All Tracking History

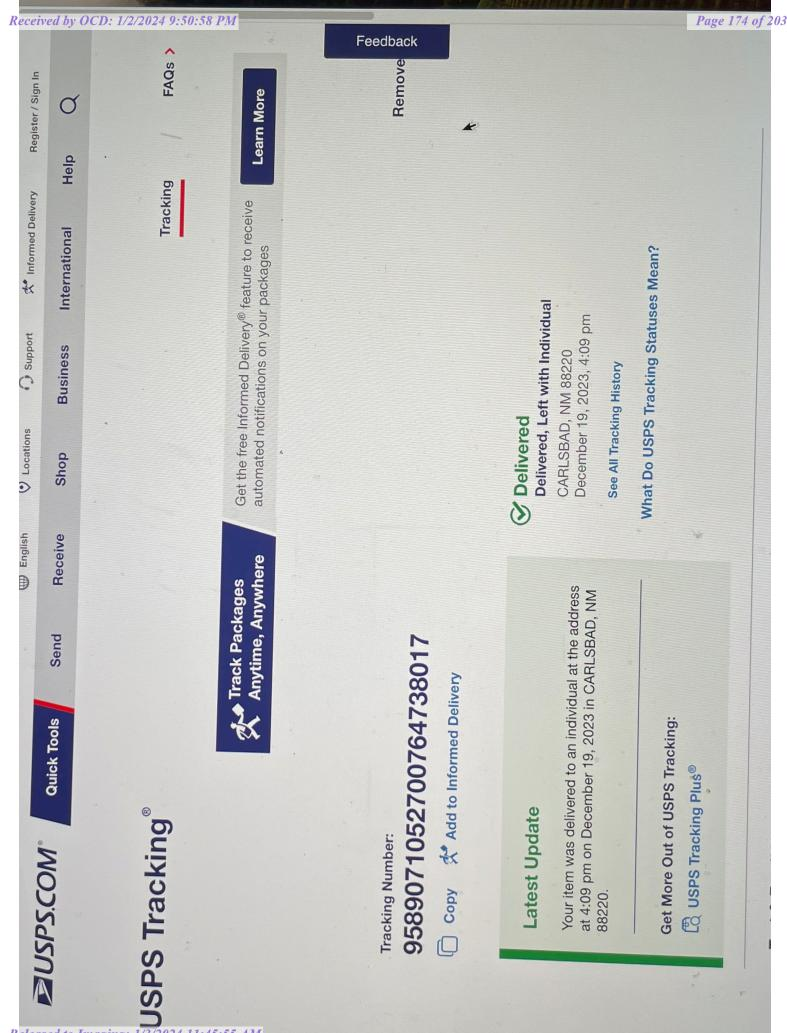
December 19, 2023, 9:37 am

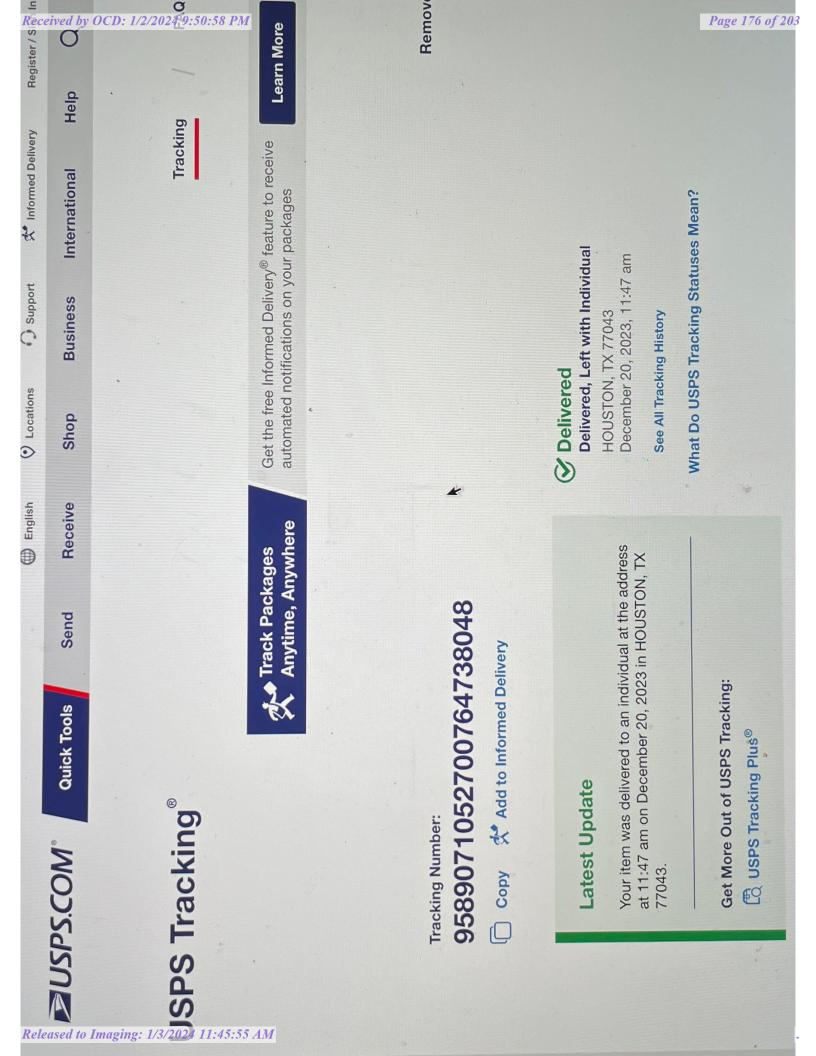
What Do USPS Tracking Statuses Mean?

Page 172 of 203

Text & Email Updates







Remo

Help

International

Business

Shop

Receive

Send

Quick Tools

Anytime, Anywhere Track Packages

Get the free Informed Delivery® feature to receive automated notifications on your packages

Tracking Number:

9589071052700764737966

Copy A Add to Informed Delivery

Latest Update

Your item was delivered to an individual at the address at 12:56 pm on December 28, 2023 in TULSA, OK 74103.

Get More Out of USPS Tracking:

USPS Tracking Plus®

○ Delivered

Delivered, Left with Individual December 28, 2023, 12:56 pm **TULSA, OK 74103**

See All Tracking History

What Do USPS Tracking Statuses Mean?

Released to Imaging: 1/3/2024 11:45:55 AM MOSSISON

International

Business

Shop

Receive

Send

Quick Tools

USPS.COM®

Tracking

Anytime, Anywhere Track Packages

Get the free Informed Delivery® feature to receive automated notifications on your packages

Learr

Tracking Number:

9589071052700764738024

Copy A Add to Informed Delivery

Latest Update

area, or mail room at 1:13 pm on December 19, 2023 in Your item was delivered to the front desk, reception **DALLAS, TX 75219.**

Get More Out of USPS Tracking:

USPS Tracking Plus®

Delivered, Front Desk/Reception/Mail Room ✓ Delivered

December 19, 2023, 1:13 pm DALLAS, TX 75219

See All Tracking History

What Do USPS Tracking Statuses Mean?

JSPS Tracking®

Tracking Number:

9589071052700764738055

Copy A Add to Informed Delivery

Latest Update

area, or mail room at 1:08 pm on December 18, 2023 in Your item was delivered to the front desk, reception TULSA, OK 74103.

Get More Out of USPS Tracking:

USPS Tracking Plus®

Released to Imaging: 1/3/2024 11:45:55 AM

Quick Tools

Tracking Number:

9589071052700764738079

Copy A Add to Informed Delivery

Latest Update

This is a reminder to pick up your item before January 2, 2024 or your item will be returned on January 3, 2024. Please pick up the item at the MIDLAND, TX 79710 Post Office.

Get More Out of USPS Tracking:

USPS Tracking Plus®

Delivery Attempt

Reminder to pick up your item before January 2, 2024

MIDLAND, TX 79710 December 24, 2023

Available for Pickup

612 VETERANS AIRPARK LN December 19, 2023, 9:10 am MIDLAND TX 79705-9998 M-F 0800-1700 CLAYDESTA

In Transit to Next Facility

December 18, 2023

Arrived at USPS Regional Facility

MIDLAND TX DISTRIBUTION CENTER December 15, 2023, 7:57 pm

Arrived at USPS Regional Facility

SAN ANTONIO TX DISTRIBUTION CENTER December 14, 2023, 12:06 am

USPS in possession of item

December 13, 2023, 5:32 pm SAN ANTONIO, TX 78246

Hide Tracking History

Released to Imaging: 1/3/2024 11:45:55 AM

International

Business

Tracking

Anytime, Anywhere Track Packages

Get the free Informed Delivery® feature to receive automated notifications on your packages

Tracking Number:

9589071052700764738093




Copy A Add to Informed Delivery

Latest Update

This is a reminder to arrange for redelivery of your item or your item will be returned to sender

Get More Out of USPS Tracking:



Delivery Attempt

Reminder to Schedule Redelivery of your item

December 24, 2023

Notice Left (No Authorized Recipient Available)

December 19, 2023, 12:22 pm MIDLAND, TX 79705

Arrived at USPS Regional Facility

MIDLAND TX DISTRIBUTION CENTER December 18, 2023, 7:59 pm

Send

Quick Tools

Released to Imaging: 1/3)2024 11:45:55 AM

Lingilian

Shop

Receive

Send

Quick Tools

Released to Imaging: 1/3/2024 11:45:55 AM



Get the free Informed Delivery® feature to receive automated notifications on your packages

Tracking Number:

9589071052700764738123




Copy A Add to Informed Delivery

Latest Update

area, or mail room at 1:34 pm on December 19, 2023 in Your item was delivered to the front desk, reception LUBBOCK, TX 79464.

Get More Out of USPS Tracking:



○ Delivered

Delivered, Front Desk/Reception/Mail Room December 19, 2023, 1:34 pm LUBBOCK, TX 79464

See All Tracking History

Register / Sign In

1 Informed Delivery

Support

O Locations

English

Q

Help

International

Business

Shop

Receive

Send

Quick Tools

Remove

Tracking

FAQs

Learn More

Get the free Informed Delivery® feature to receive automated notifications on your packages

Anytime, Anywhere Track Packages

9589071052700764738130

Tracking Number:

Copy A Add to Informed Delivery

Latest Update

Your item was delivered to the front desk, reception area, or mail room at 5:52 pm on December 18, 2023 in HOUSTON, TX 77027.

Get More Out of USPS Tracking:

USPS Tracking Plus®

Delivered, Front Desk/Reception/Mail Room Delivered

See All Tracking History

December 18, 2023, 5:52 pm

HOUSTON, TX 77027

Q

Help

International

Business

Shop

Receive

Send

Quick Tools

Remove

FAQs

Tracking

Learn More

Get the free Informed Delivery® feature to receive automated notifications on your packages

Anytime, Anywhere

Tracking Number:

9589071052700764738147

Copy A Add to Informed Delivery

Latest Update

Your item was delivered to an individual at the address at 4:15 pm on December 16, 2023 in MIDLAND, TX 79707.

Get More Out of USPS Tracking:

USPS Tracking Plus®

Delivered, Left with Individual Delivered

December 16, 2023, 4:15 pm MIDLAND, TX 79707

See All Tracking History

Register / Sign In

M Informed Delivery

Support

O Locations

English

Q

Help

International

Business

Shop

Receive

Send

Quick Tools

Remove

Learn More

Tracking

Anytime, Anywhere Track Packages

Get the free Informed Delivery® feature to receive automated notifications on your packages

Delivered

Delivered, Individual Picked Up at Postal Facility

December 19, 2023, 10:27 am MIDLAND, TX 79705

See All Tracking History

What Do USPS Tracking Statuses Mean?

Tracking Number:

9589071052700764738154

Copy

Add to Informed Delivery

Latest Update

Your item was picked up at a postal facility at 10:27 am on December 19, 2023 in MIDLAND, TX 79705.

Get More Out of USPS Tracking:

🗒 USPS Tracking Plus®

Released to Imaging: 1/3/2024 11:45:55 AM

Tracking

Q

Help

International

Business

Shop

Receive

Send

Quick Tools

1 Informed Delivery

Support

O Locations

English

Learn More

Get the free Informed Delivery® feature to receive automated notifications on your packages

Track Packages
Anytime, Anywhere

Tracking Number:

9589071052700764738161

Copy A Add to Informed Delivery

Latest Update

Your item was picked up at the post office at 10:14 am on December 19, 2023 in ROSWELL, NM 88201

Get More Out of USPS Tracking:

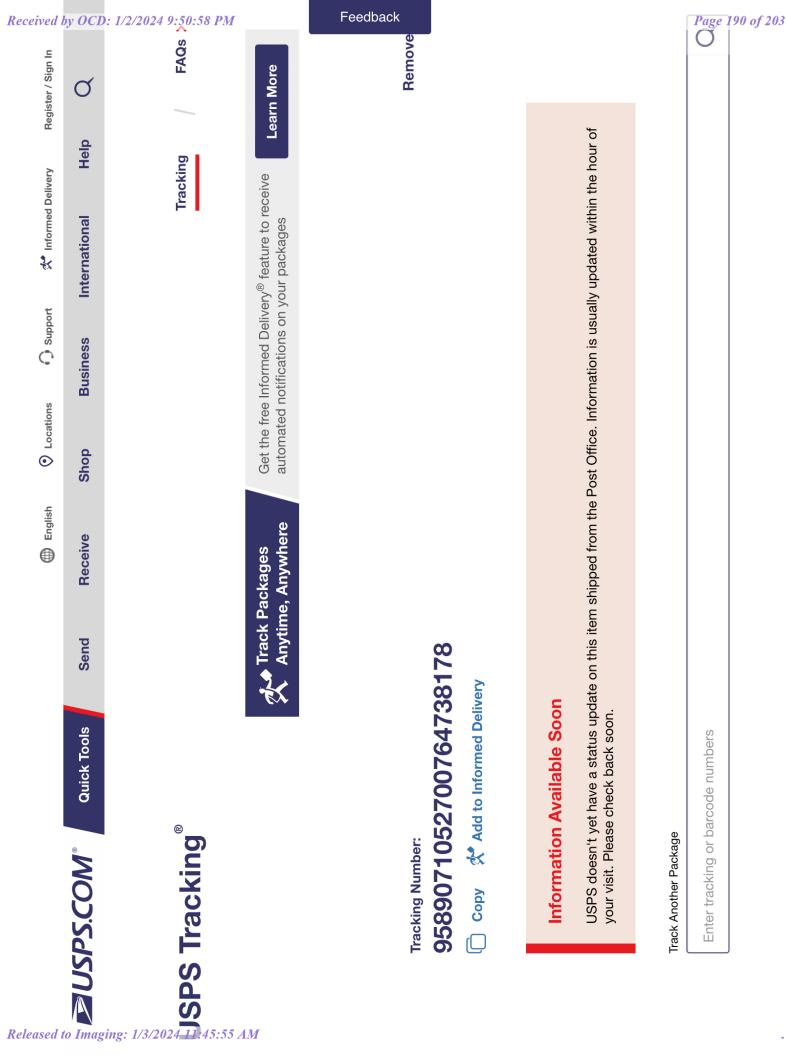
USPS Tracking Plus®

Delivered

Delivered, Individual Picked Up at Post Office

December 19, 2023, 10:14 am ROSWELL, NM 88201

See All Tracking History



Register / Sign In

Informed Delivery

Support

O Locations

English

Q

Help

International

Business

Shop

Receive

Send

Quick Tools

Tracking

FAQs

Learn More

Get the free Informed Delivery® feature to receive automated notifications on your packages Track Packages
Anytime, Anywhere

Tracking Number:

9589071052700764737874

Copy A Add to Informed Delivery

Latest Update

Your item was picked up at the post office at 10:29 am on December 19, 2023 in GRAHAM, TX 76450.

Get More Out of USPS Tracking:

USPS Tracking Plus®

Delivered

Delivered, Individual Picked Up at Post Office

GRAHAM, TX 76450

December 19, 2023, 10:29 am

See All Tracking History

Tracking

Q

Help

International

Business

Shop

Receive

Send

Quick Tools

Released to Imaging: 1/3/2004 11:45:55 AM

Anytime, Anywhere Track Packages

Get the free Informed Delivery® feature to receive automated notifications on your packages

Learn More

Moving Through Network In Transit to Next Facility

January 1, 2024

Your package is moving within the USPS network and is on track to be delivered to its final destination. It is

Latest Update

currently in transit to the next facility.

Get More Out of USPS Tracking:

্রী USPS Tracking Plus®

Arrived at USPS Regional Facility

OKLAHOMA CITY OK DISTRIBUTION CENTER December 30, 2023, 12:32 pm

See All Tracking History

What Do USPS Tracking Statuses Mean?

Tracking Number:

9589071052700764738185

Copy A Add to Informed Delivery

Remove

Q

Help

International

Business

Shop

Receive

Send

Quick Tools

Tracking

FAQs

Learn More

Get the free Informed Delivery® feature to receive automated notifications on your packages

Anytime, Anywhere

Track Packages

Tracking Number:

9589071052700764737881

Copy A Add to Informed Delivery

Latest Update

Your item was delivered to an individual at the address at 2:59 pm on December 18, 2023 in MIDLAND, TX 79701.

Get More Out of USPS Tracking:

্রী USPS Tracking Plus®

Delivered, Left with Individual Delivered

December 18, 2023, 2:59 pm MIDLAND, TX 79701

See All Tracking History

Q

Help

International

Business

Shop

Receive

Send

Quick Tools

FAQs

Tracking

Remove

Released to Imaging: 1/3/2024 1:45:55 AM

Anytime, Anywhere Track Packages

Get the free Informed Delivery® feature to receive automated notifications on your packages

Learn More

Delivered

Delivered, Individual Picked Up at Postal Facility

December 28, 2023, 12:24 pm MIDLAND, TX 79708

See All Tracking History

What Do USPS Tracking Statuses Mean?

Tracking Number:

9589071052700764737898

Copy A Add to Informed Delivery

Latest Update

Your item was picked up at a postal facility at 12:24 pm on December 28, 2023 in MIDLAND, TX 79708.

Get More Out of USPS Tracking:

্রী USPS Tracking Plus®

Help

International

Business

Shop

Receive

Send

Quick Tools

1 Informed Delivery

Support

O Locations

English

Remove

Tracking

Learn More

Track Packages
Anytime, Anywhere

Get the free Informed Delivery® feature to receive automated notifications on your packages

Delivered, Left with Individual Delivered

December 19, 2023, 11:23 am **GRAHAM, TX 76450**

See All Tracking History

What Do USPS Tracking Statuses Mean?

Tracking Number:

9589071052700764738673

Copy A Add to Informed Delivery

Latest Update

Your item was delivered to an individual at the address at 11:23 am on December 19, 2023 in GRAHAM, TX 76450.

Get More Out of USPS Tracking:

USPS Tracking Plus®

Tracking

Get the free Informed Delivery® feature to receive

automated notifications on your packages

Anytime, Anywhere

Track Packages

Learn More

Remove X

Delivered

Delivered, Individual Picked Up at Postal Facility

December 22, 2023, 11:58 am FARMINGTON, NM 87401

See All Tracking History

What Do USPS Tracking Statuses Mean?

Tracking Number:

9589071052700764738680

Copy A Add to Informed Delivery

Latest Update

Your item was picked up at a postal facility at 11:58 am on December 22, 2023 in FARMINGTON, NM 87401.

Get More Out of USPS Tracking:

্রী USPS Tracking Plus®

Released to Imaging: 13/2024 11:45:55 AM

Tracking

Get the free Informed Delivery® feature to receive automated notifications on your packages

Track Packages
Anytime, Anywhere

Learn More

Remove X

Tracking Number:

9589071052700764738703

Copy A Add to Informed Delivery

Latest Update

This is a reminder to arrange for redelivery of your item or your item will be returned to sender.

Get More Out of USPS Tracking:

USPS Tracking Plus®

Reminder to Schedule Redelivery of your item **Delivery Attempt**

December 23, 2023

In Transit to Next Facility

December 18, 2023

See All Tracking History

Remove X

Tracking

Get the free Informed Delivery® feature to receive

Track Packages
Anytime, Anywhere

automated notifications on your packages

Learn More

Tracking Number:

9589071052700764738710

Copy A Add to Informed Delivery

Latest Update

Your item was delivered to an individual at the address at 11:23 am on December 19, 2023 in GRAHAM, TX 76450.

Get More Out of USPS Tracking:

USPS Tracking Plus®

Delivered, Left with Individual Delivered

December 19, 2023, 11:23 am **GRAHAM, TX 76450**

See All Tracking History

Tracking

Learn More

Get the free Informed Delivery® feature to receive automated notifications on your packages

Track Packages
Anytime, Anywhere

Remove X

Tracking Number:

9589071052700764738697

Copy A Add to Informed Delivery

Latest Update

Your item was delivered to an individual at the address at 4:08 pm on December 26, 2023 in LUBBOCK, TX 79424.

Get More Out of USPS Tracking:

USPS Tracking Plus®


Delivered, Left with Individual Delivered

December 26, 2023, 4:08 pm LUBBOCK, TX 79424

See All Tracking History

Received by OCD: 1/2/2024 9:50:58 PM

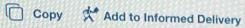
USPS Tracking®



Get the free Informed Delivery® feature to automated notifications on your packages

Tracking Number:

9589071052700942488840



Latest Update

Your item was picked up at the post office at 10:03 am on December 15, 2023 in GRAHAM, TX 76450.

Get More Out of USPS Tracking:

USPS Tracking Plus®

O Delivered

Delivered, Individual Picked Up at Post Office

GRAHAM, TX 76450 December 15, 2023, 10:03 am

See All Tracking History

What Do USPS Tracking Statuses Mean?

Text & Email Updates

USPS Tracking Plus®

Product Information

See Less ^

Track Another Package

Enter tracking or barcode numbers

TAB 21

EXHIBIT C-3 TWISTED TEA BS FED COM PROOF OF PUBLICATION



Carlsbad Current Argus.

Affidavit of Publication Ad # 0005867940 This is not an invoice

HOLLIDAY ENERGY LAW GROUP 4040 BROADWAY # 350

SAN ANTONIO, TX 78209-6375

I, a legal clerk of the Carlsbad Current Argus, a newspaper published daily at the City of Carlsbad, in said county of Eddy, state of New Mexico and of general paid circulation in said county; that the same is a duly qualified newspaper under the laws of the State wherein legal notices and advertisements may be published; that the printed notice attached hereto was published in the regular and entire edition of said newspaper and not in supplement thereof in editions dated as follows:

12/20/2023

Legal Clerk

Subscribed and sworn before me this December 20,

2023:

State of WI, County of Brown

NOTARY PUBLIC

My commission expires

KATHLEEN ALLEN Notary Public State of Wisconsin

Ad # 0005867940 PO #: 0005867940 # of Affidavits1

This is not an invoice

This is to notify the entities, individuals, their heirs, personal representatives, trustees, successors or assigns, and any other uncommitted mineral, working interest, or royalty owners: Marathon Oil Permian LLC; Chevron USA Inc.; XTO Holdings LLC; Oxy USA Inc.; The Allar Company; CD Ray Exploration LLC; Crump Family Partnership; Sonic Oil and Gas LP; SRR Permian LLC; Ernie Grodi; GE Rogers LLC; B F Albritton LLC; T C Energy LLC; TBO Energy LLC; Pontem Energy Partners I LP; Chief Capital II LLC; Llano Natural Resources LLC; Dorchester Minerals LP; COG Operating LLC; Concho Oil & Gas LLC; Huntsman Resources LLC; Andros Minerals LLC; Breck Minerals LP; Calmetto II LTD; CD Ray Exploration LLC; Community Minerals LLC; Crown Oil Partners LP; H M Bettis Inc; Hou-Tex Exploration Inc; James Adelson and Family; John Saleh Charitable Foundation; Kenneth C Dickeson; L E Oppermann; Lanell Joy Honeyman; Leslie Robert Honeyman Trust; LJA Charitable Investments LLC; Llano Natural Resources LLC; Memorial Minerals Inc; Michael Hayes and Kathryn Trust; LJA Charitable Investments LLC; Llano Natural Resources LLC; Memorial Minerals Inc; Michael Hayes and Kathryn TTEES; Oak Valley Mineral and Land LP; Penasco Petroleum LLC; Quientesa Royalty LP; Rolla R Hinkle Ill; SMP Patriot Mineral Holdings LLC; Sonic Minerals LP; Stillwater Investments; Stovall Energy LTD; Tarpon Industries Corp; Teryn Daley Gonzalez; Thomas R Smith; Valerie Branson And; WT Boyle And Company; and Zunis Energy LLC. Case No. 24081, Application of Marathon Oil Permian LLC for Compulsory Pooling, of the SW/4 Section 31, Township 24 South, Range 29 East, NMPM, Eddy County, New Mexico, as to the Willow Lake; Bone Spring Formation is set for hearing on Thursday, January 4, 2024 at 8:15 a.m. before a Division Examiner at the New Mexico Oil Conservation Division. Hearing may be viewed online by going to before a Division Examiner at the New Mexico Oil Conservation Division. Hearing may be viewed online by going to https://www.emnrd.nm.gov/ocd/hearing-info/. Applicant's attorney is Benjamin Holliday, Holliday Energy Law Group, 107 Katherine Court, Suite 100, San Antonio, TX 78209, ben@theenergylawgroup.com, and the Application is on behalf of Marathon Oil Permian LLC, whose address is 990 Town & Country Blvd., Houston, Texas 77024. Application of Marathon Oil Permian LLC for Compulsory Pooling, Eddy Country New Mexico. Marathon Oil Permian LLC for Compulsory Pooling, Eddy County, New Mexico. Applicant seeks an order pooling all uncommitted interests in the Willow Lake; Bone Spring Formation underlying a 800-acre, more or less, standard horizontal spacing unit comprised of the SW/4 Section 31, Township 24 South, Range 29 East, and the W/2 Section 6 and W/2 Section 7, located in Township 25 South, Range 29 East, NMPM, Eddy County, New Mexico ("Unit"). The Unit will be dedicated to the following wells: a) Twisted Tea BS Fed Com 551H, which is an oil well that will be horizontally drilled from a surface hole location in the SW/4 of Section 31, Township 24 South, Range 29 East, to a bottom hole location in the SW/4 of Section 7, Township 25 South, Range 29 East, being approximately 330 feet FWL, and approximately 100 feet FSL ("551H Well"); b) Twisted Tea BS Fed Com 552H, which is an oil well that will be horizontally drilled from a surface hole location in the SW/4 of Section 31, Township 24 South, Range 29 East, to a bottom hole location in the SW/4 of Section 7, Township 25 South, Range 29 East, being approximately 1,000 feet FWL, and approximately 100 feet FSL ("552H Well"); c) Twisted Tea BS Fed Com 301H, which is an oil well that will be horizontally drilled from a surface hole location in the SW/4 of Section 31, Township 24 South, Range 29 East, to a bottom hole location in the SW/4 of Section 7, Township 25 South, Range 29 East, being approximately 1,000 feet FWL, and approximately 100 feet FSL ("301H Well"); d) Twisted Tea BS Fed Com 553H, which is an oil well that will be horizontally drilled from a surface hole location in the SW/4 of Section 31, Township 24 South, Range 29 East, to a bottom hole location in the SW/4 of Section 7, Township 25 South, Range 29 East, being approximately 1,000 feet FWL, and approximately 100 feet FSL ("301H Well"); d) Twisted Tea BS Fed Com 553H, which is an oil well that will be horizontally drilled from a surface hole located in the SW/4 of Section 31. Township 24 South. County, New Mexico. oil well that will be horizontally drilled from a surface hole located in the SW/4 of Section 31, Township 24 South, Range 29 East, to a bottom hole location in the SW/4 of Secrange 29 East, to a bottom noie location in the SW/4 of Section 7, Township 25 South, Range 29 East, being approximately 1650 feet FWL, and approximately 100 feet FSL ("553H Well"); e) Twisted Tea BS Fed Com 554H, which is an oil well that will be horizontally drilled from a surface hole located in the SW/4 of Section 31, Township 24 South, Range 29 East, to a bottom hole location in the SW/4 of Section 7, Township 25 South Range 29 East, being approximately approximately south Range 29 East, being approximately approximately south Range 29 East, being approximately approximately south Range 29 East, being approximately 100 feet FSL ("553H Well"); e) Twisted Tea Figure 100 feet FSL tion 7, Township 25 South, Range 29 East, being approximately 2310 feet FWL, and approximately 100 feet FSL ("554H Well"); and f) Twisted Tea BS Fed Com 302H, which is an oil well that will be horizontally drilled from a surface hole located in the SW/4 of Section 31, Township 24 South, Pange 29 East, to a hottom hole location in the SW/4 of Section 31. Range 29 East, to a bottom hole location in the SW/4 of Section 7, Township 25 South, Range 29 East, being approximately 2310 feet FWL, and approximately 100 feet FSL ("302H Well"). The 551H Well, 552H Well, 301H Well, 553H Well, 554H Well, and 302H Well are referred to collectively herein as the "Wells." The completed interval of the Wells will be orthodox. Also, to be considered will be the cost of drilling and completing the Wells and the allocation of the cost, the designation of Applicant as the operator of the Wells, and a 200% charge for the risk involved in drilling and completing the Wells. The Wells are located 8 miles southwest of the town of Loving, New Mexico. #5867940, Current Argus, December 20, 2023

This is to notify the entities, individuals, their heirs, personal