STATE OF NEW MEXICO ENERGY, MINERALS AND NATURAL RESOURCES DEPARTMENT OIL CONSERVATION DIVISION

APPLICATION OF SILVERBACK OPERATING II, LLC, TO REOPEN CASE NO. 23315 AND AMEND ORDER NO. R-22655 FOR A COMPULSORY POOLING, EDDY COUNTY, NEW MEXICO

Case No. 24082

NOTICE OF FILING: AMENDED HEARING PACKET CONTAINING THE AMENDED SELF-AFFIRMED STATEMENT OF JAKE BEBERMEYER

Silverback Operating II, LLC, ("Silverback") through its undersigned attorneys, hereby respectfully submits the Amended Hearing Packet for Case No. 24082, attached hereto as Exhibit 1.

The Amended Hearing Packet contains the Amended Self-Affirmed Statement of Jake Bebermeyer, labeled therein as Amended Exhibit D, which corrects the references the Statement makes to the land exhibits.

The Amended Self-Affirmed Statement of Jake Bebermeyer, designated as Amended Exhibit D, is the only exhibit within the Amended Hearing Packet that has been revised from the original Hearing Packet. All other exhibits remain the same as presented in the original Hearing Packet.

Respectfully submitted,

ABADIE & SCHILL, PC

/s/ Darin C. Savage

Darin C. Savage

Andrew D. Schill William E. Zimsky

•

.

214 McKenzie Street Santa Fe, New Mexico 87501 Telephone: 970.385.4401 Facsimile: 970.385.4901 darin@abadieschill.com andrew@abadieschill.com bill@abadieschill.com

Attorneys for Silverback Operating II, LLC

BEFORE THE OIL CONSERVATION DIVISION EXAMINER HEARING JANUARY 4, 2024

APPLICATION OF SILVERBACK OPERATING II, LLC, TO REOPEN CASE NO. 23315 AND AMEND ORDER NO. R-22655 FOR A COMPULSORY POOLING, EDDY COUNTY, NEW MEXICO

Amended Hearing Packet for Case No. 24082:

Krauss 22 C #103H Well Krauss 22 C #203H Well Krauss 22 C #102H Well Krauss 22 C #204H Well



SILVERBACK OPERATING II, LLC

.

TABLE OF CONTENTSTABLE OF CONTENTS

TAB 1	Reference for	Case No. 24082						
	Application C	Case No. 24082 – Reopen Case No. 23315						
		Krauss 22 C #103H Well						
		Krauss 22 C #203H Well						
		Krauss 22 C #102H Well						
		Krauss 22 C #204H Well						
	Oil Conservat	tion Division Order No. R-22655						
		ecklist Case No. 23315						
TAB 2	Exhibit D:	Self-Affirmed Statement of Jake Bebermeyer, Landman						
	Exhibit D-1:							
	Exhibit D-2:	Ownership and Sectional Map						
	Exhibit D-3:	Well Proposal Letter and AFEs						
	Exhibit D-4:	Chronology of Contact with Uncommitted Owners						
TAB 3	Exhibit E:	Self-Affirmed Statement of Nathaniel Gilbertson, Geologist						
	Exhibit B:	Self-Affirmed Statement of Nathaniel Gilbertson, Case No. 23315						
	Exhibit B-1:	Base Map						
	Exhibit B-2:	Subsea Structure map						
	Exhibit B-3:	Structural Cross Section Map						
	Exhibit B-4:	1						
	Exhibit B-5:	Lateral Wellbore Trajectory Schematic						
	Exhibit B-Su	oplement for Case No. 23315						
	Exhibit B-6:	Existing Wellbores						
TAB 4	Exhibit F:	Self-Affirmed Statement of Notice, Darin C. Savage						
	Exhibit F-1:	Notice Letter						
	Exhibit F-2:	Mailing List						
	Exhibit F-3:	Affidavit of Publication						

TAB 1

Reference for Case No. 24082 Application Case No. 24082 – Reopen Case No. 23315 Krauss 22 C #103H Well Krauss 22 C #203H Well Krauss 22 C #102H Well Oil Conservation Division Order No. R-22655 NMOCD Checklist Case No. 23315

STATE OF NEW MEXICO ENERGY, MINERALS AND NATURAL RESOURCES DEPARTMENT OIL CONSERVATION DIVISION

APPLICATION OF SILVERBACK OPERATING II, LLC, TO REOPEN CASE NO. 23315 AND AMEND ORDER NO. R-22655 FOR A COMPULSORY POOLING, EDDY COUNTY, NEW MEXICO

Case No. 24082 Reopen Case No. 23315

APPLICATION

Silverback Operating II, LLC ("Silverback" or "Applicant"), OGRID No. 330968, through its undersigned attorneys, hereby files this Application with the Oil Conservation Division ("Division") pursuant to the provisions of NMSA 1978, Section 70-2-17, seeking an order to reopen Case No. 23315 and amend Order No. R-22655 to provide Silverback the opportunity to pool all working interest owners, including additional owner or owners recently discovered, in the Yeso formation (Atoka: Glorieta-Yeso [Pool Code 3250]), an oil pool, underlying the standard 160-acre, more or less, spacing and proration unit comprised of the N/2 S/2 of Section 22, Township 18 South, Range 26 East, NMPM, Eddy County, New Mexico, as originally pooled by Division Order No. R-22655.

In support of its Application, Silverback states the following:

1. Silverback is a working interest owner in the proposed horizontal spacing and proration unit ("HSU") and has a right to drill a well thereon.

2. Silverback proposes and dedicates to the HSU the Krauss 22 C #103H Well,

Krauss 22 C **#203H Well, Krauss 22** C **#102H Well, and the Krauss 22** C **#204H Well,**¹ as initial wells, to be drilled to a sufficient depth to test the Yeso formation.

3. Silverback proposes the **Krauss 22 C #103H Well**, an oil well, to be horizontally drilled from a surface location in the NE/4 SE/4 (Unit I) of Section 22 to a bottom hole location in the NW/4 SW/4 (Unit L) of same Section 22.

4. Silverback proposes the **Krauss 22 C #203H Well**, an oil well, to be horizontally drilled from a surface location in the SE/4 SE/4 (Unit P) of Section 22 to a bottom hole location in the NW/4 SW/4 (Unit L) of same Section 22.

5. Silverback proposes the **Krauss 22 C #102H Well**, an oil well, to be horizontally drilled from a surface location in the SE/4 SE/4 (Unit P) of Section 22 to a bottom hole location in the NW/4 SW/4 (Unit L) of same Section 22.

6. Silverback proposes the **Krauss 22 C #204H Well**, an oil well, to be horizontally drilled from a surface location in the NE/4 SE/4 (Unit I) of Section 22 to a bottom hole location in the NW/4 SW/4 (Unit L) of same Section 22.

7. The proposed 103H Well, 203H Well and 204H Well are orthodox in their locations, and the take points and completed intervals comply with setback requirements under the statewide rules. However, the proposed 102H Well is unorthodox in its location under applicable statewide rules. Consequently, Silverback will be applying to the Division for administrative approval of the nonstandard location.

¹ The wells originally in Case No. 23315 were proposed under the well names of Krauss 22 #103H, #203H, #102H and #204H; however, after the hearing, Silverback applied for and received approval for name changes (pursuant to Sundry Form 103) to Krauss 22 C #103H, #203H, #102H, and #204H, hence the addition of the "C" to the names.

8. Silverback's review of the Division records and the subject lands did not reveal any overlapping units, and Silverback believes there are none; should an overlapping unit be discovered, the Applicant will provide notice to affected persons during the permitting process pursuant to Rule 19.15.15.12B(1).

9. Silverback has sought in good faith, but has been unable to obtain, voluntary agreement from all interest owners to participate in the drilling of the wells or the commitment of their interests to the wells for their development within the proposed HSU.

10. The pooling of all interests in the Yeso formation within the proposed HSU will avoid the drilling of unnecessary wells, prevent waste, and protect correlative rights.

11. In order to provide for its just and fair share of the oil and gas underlying the subject lands, Silverback requests that all uncommitted interests in this HSU be pooled and that Silverback be designated the operator of the proposed horizontal wells and HSU.

WHEREFORE, Silverback requests that this Application be set for hearing on January 4, 2024, before an Examiner of the Oil Conservation Division, and after notice and hearing as required by law, the Division enter an order:

A. Reopening Case No. 23315 and amending Order No. R-22655 to provide Silverback the opportunity to pool all working interest owners, including additional owner or owners recently discovered, in the Yeso formation (Atoka: Glorieta-Yeso [Pool Code 3250]), an oil pool, underlying the standard 160-acre, more or less, spacing and proration unit comprised of the N/2 S/2 of Section 22, Township 18 South, Range 26 East, NMPM, Eddy County, New Mexico;

B. Pooling all uncommitted mineral interests in the Yeso formation underlying the proposed HSU;

C. Approving the Krauss 22 C #103H Well, Krauss 22 C #203H Well, Krauss 22 C #102H Well, and the Krauss 22 C #204H Well as the wells for the HSU;

D. Designating Silverback as operator of this HSU and the horizontal wells to be drilled thereon;

E. Authorizing Silverback to recover its costs of drilling, equipping, and completing the wells;

F. Approving actual operating charges and costs of supervision, to the maximum extent allowable, while drilling and after completion, together with a provision adjusting the rates pursuant to the COPAS accounting procedures; and

G. Setting a 200% charge for the risk assumed by Silverback in drilling and completing the wells in the event a working interest owner elects not to participate in the wells.

Respectfully submitted,

ABADIE & SCHILL, PC

/s/ Darin C. Savage

Darin C. Savage

William E. Zimsky Andrew D. Schill 214 McKenzie Street Santa Fe, New Mexico 87501 Telephone: 970.385.4401 Facsimile: 970.385.4901 darin@abadieschill.com bill@abadieschill.com andrew@abadieschill.com

Attorneys for Silverback Operating II, LLC

Application of Silverback Operating II, LLC, to Reopen Case No. 23315 and Amend Order No. R-22655 Compulsory Pooling, Eddy County, New Mexico. Applicant in the above-styled cause seeks an order from the New Mexico Oil Conservation Division ("Division") to reopen Case No. 23315 and to amend Order No. R-22655 to provide Silverback the opportunity to pool all working interest owners, including additional owner or owners recently discovered, in the Yeso formation (Atoka: Glorieta-Yeso [Pool Code 3250]), an oil pool, underlying the standard 160-acre, more or less, spacing and proration unit comprised of the N/2 S/2 of Section 22, Township 18 South, Range 26 East, NMPM, Eddy County, New Mexico. The proposed wells to be dedicated to the horizontal spacing unit are the Krauss 22 C #103H Well, an oil well, to be horizontally drilled from a surface location in the NE/4 SE/4 (Unit I) of Section 22 to a bottom hole location in the NW/4 SW/4 (Unit L) of same Section 22; the Krauss 22 C #203H Well, an oil well, to be horizontally drilled from a surface location in the SE/4 SE/4 (Unit P) of Section 22 to a bottom hole location in the NW/4 SW/4 (Unit L) of same Section 22; the Krauss 22 C #102H Well, an oil well, to be horizontally drilled from a surface location in the SE/4 SE/4 (Unit P) of Section 22 to a bottom hole location in the NW/4 SW/4 (Unit L) of same Section 22; and the Krauss 22 C #204H Well, an oil well, to be horizontally drilled from a surface location in the NE/4 SE/4 (Unit I) of Section 22 to a bottom hole location in the NW/4 SW/4 (Unit L) of same Section 22. The Krauss 22 C #103H, 203H and 204H Wells will be orthodox in their locations, as the take points and completed interval will comply with the setback requirements under the statewide Rules; however, the Krauss 22 C #102H Well will be unorthodox in its location, and Applicant will apply to the Division for administrative approval of the nonstandard location. Also to be considered will be the cost of drilling and completing the wells and the allocation of the costs thereof; actual operating costs and charges for supervision; the designation of the Applicant as Operator of the wells and unit; and a 200% charge for the risk involved in drilling and completing the wells. The wells and lands are located approximately 7.8 miles south, southeast, of Artesia, New Mexico.

STATE OF NEW MEXICO ENERGY, MINERALS AND NATURAL RESOURCES DEPARTMENT OIL CONSERVATION DIVISION

IN THE MATTER OF APPLICATION FOR COMPULSORY POOLING SUBMITTED BY SILVERBACK OPERATING II, LLC

CASE NO. 23315 ORDER NO. R-22655

ORDER

The Director of the New Mexico Oil Conservation Division ("OCD"), having heard this matter through a Hearing Examiner on March 02, 2023, and after considering the testimony, evidence, and recommendation of the Hearing Examiner, issues the following Order.

FINDINGS OF FACT

- 1. Silverback Operating II, LLC ("Operator") submitted an application ("Application") to compulsory pool the uncommitted oil and gas interests within the spacing unit ("Unit") described in Exhibit A. Operator seeks to be designated the operator of the Unit.
- 2. Operator will dedicate the well(s) described in Exhibit A ("Well(s)") to the Unit.
- 3. Operator proposes the supervision and risk charges for the Well(s) described in Exhibit A.
- 4. Operator identified the owners of uncommitted interests in oil and gas minerals in the Unit and provided evidence that notice was given.
- 5. The Application was heard by the Hearing Examiner on the date specified above, during which Operator presented evidence through affidavits in support of the Application. No other party presented evidence at the hearing.

CONCLUSIONS OF LAW

- 6. OCD has jurisdiction to issue this Order pursuant to NMSA 1978, Section 70-2-17.
- 7. Operator is the owner of an oil and gas working interest within the Unit.
- 8. Operator satisfied the notice requirements for the Application and the hearing as required by 19.15.4.12 NMAC.
- 9. OCD satisfied the notice requirements for the hearing as required by 19.15.4.9 NMAC.
- 10. Operator has the right to drill the Well(s) to a common source of supply at the depth(s) and location(s) in the Unit described in Exhibit A.

- 11. The Unit contains separately owned uncommitted interests in oil and gas minerals.
- 12. Some of the owners of the uncommitted interests have not agreed to commit their interests to the Unit.
- 13. The pooling of uncommitted interests in the Unit will prevent waste and protect correlative rights, including the drilling of unnecessary wells.
- 14. This Order affords to the owner of an uncommitted interest the opportunity to produce his just and equitable share of the oil or gas in the pool.

ORDER

- 15. The uncommitted interests in the Unit are pooled as set forth in Exhibit A.
- 16. The Unit shall be dedicated to the Well(s) set forth in Exhibit A.
- 17. Operator is designated as operator of the Unit and the Well(s).
- 18. If the location of a well will be unorthodox under the spacing rules in effect at the time of completion, Operator shall obtain the OCD's approval for a non-standard location in accordance with 19.15.16.15(C) NMAC.
- 19. If the Unit is a non-standard horizontal spacing unit which has not been approved under this Order, Operator shall obtain the OCD's approval for a non-standard horizontal spacing unit in accordance with 19.15.16.15(B)(5) NMAC.
- 20. The Operator shall commence drilling the Well(s) within one year after the date of this Order, and complete each Well no later than one (1) year after the commencement of drilling the Well.
- 21. This Order shall terminate automatically if Operator fails to comply with Paragraph 20 unless Operator obtains an extension by amending this Order for good cause shown.
- 22. The infill well requirements in 19.15.13.9 NMAC through 19.15.13.12 NMAC shall be applicable.
- 23. Operator shall submit each owner of an uncommitted working interest in the pool ("Pooled Working Interest") an itemized schedule of estimated costs to drill, complete, and equip the well ("Estimated Well Costs").
- 24. No later than thirty (30) days after Operator submits the Estimated Well Costs, the owner of a Pooled Working Interest shall elect whether to pay its share of the Estimated Well Costs or its share of the actual costs to drill, complete and equip the well ("Actual Well Costs") out of production from the well. An owner of a Pooled

Working Interest who elects to pay its share of the Estimated Well Costs shall render payment to Operator no later than thirty (30) days after the expiration of the election period, and shall be liable for operating costs, but not risk charges, for the well. An owner of a Pooled Working Interest who fails to pay its share of the Estimated Well Costs or who elects to pay its share of the Actual Well Costs out of production from the well shall be considered to be a "Non-Consenting Pooled Working Interest."

- 25. No later than one hundred eighty (180) days after Operator submits a Form C-105 for a well, Operator shall submit to each owner of a Pooled Working Interest an itemized schedule of the Actual Well Costs. The Actual Well Costs shall be considered to be the Reasonable Well Costs unless an owner of a Pooled Working Interest files a written objection no later than forty-five (45) days after receipt of the schedule. If an owner of a Pooled Working Interest files a timely written objection, OCD shall determine the Reasonable Well Costs after public notice and hearing.
- 26. No later than sixty (60) days after the expiration of the period to file a written objection to the Actual Well Costs or OCD's order determining the Reasonable Well Costs, whichever is later, each owner of a Pooled Working Interest who paid its share of the Estimated Well Costs shall pay to Operator its share of the Reasonable Well Costs that exceed the Estimated Well Costs, or Operator shall pay to each owner of a Pooled Working Interest who paid its share of the Estimated Well Costs that exceed the Estimated Well Costs its share of the Estimated Well Costs that exceed the Reasonable Well Costs its share of the Estimated Well Costs that exceed the Reasonable Well Costs.
- 27. The reasonable charges for supervision to drill and produce a well ("Supervision Charges") shall not exceed the rates specified in Exhibit A, provided however that the rates shall be adjusted annually pursuant to the COPAS form entitled "Accounting Procedure-Joint Operations."
- 28. No later than within ninety (90) days after Operator submits a Form C-105 for a well, Operator shall submit to each owner of a Pooled Working Interest an itemized schedule of the reasonable charges for operating and maintaining the well ("Operating Charges"), provided however that Operating Charges shall not include the Reasonable Well Costs or Supervision Charges. The Operating Charges shall be considered final unless an owner of a Pooled Working Interest files a written objection no later than forty-five (45) days after receipt of the schedule. If an owner of a Pooled Working Interest files a timely written objection, OCD shall determine the Operating Charges after public notice and hearing.
- 29. Operator may withhold the following costs and charges from the share of production due to each owner of a Pooled Working Interest who paid its share of the Estimated Well Costs: (a) the proportionate share of the Supervision Charges; and (b) the proportionate share of the Operating Charges.

- 30. Operator may withhold the following costs and charges from the share of production due to each owner of a Non-Consenting Pooled Working Interest: (a) the proportionate share of the Reasonable Well Costs; (b) the proportionate share of the Supervision and Operating Charges; and (c) the percentage of the Reasonable Well Costs specified as the charge for risk described in Exhibit A.
- 31. Operator shall distribute a proportionate share of the costs and charges withheld pursuant to paragraph 29 to each Pooled Working Interest that paid its share of the Estimated Well Costs.
- 32. Each year on the anniversary of this Order, and no later than ninety (90) days after each payout, Operator shall provide to each owner of a Non-Consenting Pooled Working Interest a schedule of the revenue attributable to a well and the Supervision and Operating Costs charged against that revenue.
- 33. Any cost or charge that is paid out of production shall be withheld only from the share due to an owner of a Pooled Working Interest. No cost or charge shall be withheld from the share due to an owner of a royalty interests. For the purpose of this Order, an unleased mineral interest shall consist of a seven-eighths (7/8) working interest and a one-eighth (1/8) royalty interest.
- 34. Except as provided above, Operator shall hold the revenue attributable to a well that is not disbursed for any reason for the account of the person(s) entitled to the revenue as provided in the Oil and Gas Proceeds Payment Act, NMSA 1978, Sections 70-10-1 *et seq.*, and relinquish such revenue as provided in the Uniform Unclaimed Property Act, NMSA 1978, Sections 7-8A-1 *et seq.*
- 35. The Unit shall terminate if (a) the owners of all Pooled Working Interests reach a voluntary agreement; or (b) the well(s) drilled on the Unit are plugged and abandoned in accordance with the applicable rules. Operator shall inform OCD no later than thirty (30) days after such occurrence.
- 36. OCD retains jurisdiction of this matter for the entry of such orders as may be deemed necessary.

STATE OF NEW MEXICO OIL CONSERVATION DIVISION

Date: 4/30/2023

DYLAN MEUGE DIRECTOR (ACTING) DMF/hat

Exhibit A

ALL INFORMATION IN THE APPLICATION MUST B	E SUPPORTED BY SIGNED AFFIDAVITS
Case: 23315	APPLICANT'S RESPONSE
Date of hearing:	February 16, 2023
Applicant	Silverback Operating II, LLC
Designated Operator & OGRID (affiliation if applicable)	330968
Applicant's Counsel:	Darin C. Savage - Abadie & Schill, PC
Case Title:	Application of Silverback Operating II, LLC, for a Horizontal Spacing Unit and Compulsory Pooling, Eddy County, New Mexico
Entries of Appearance/Intervenors:	COG Operating LLC and Concho Oil & Gas LLC
Well Family	Krauss
Formation/Pool	
Formation Name(s) or Vertical Extent:	Yeso
Primary Product (Oil or Gas):	0)
Pooling this vertical extents	Ex. A, Para. 7, 8, 9, 10; 103H Well: TVD apprx. 3000'; 203H Well: TVD apprx. 3600'; 102H Well: TVD apprx. 3000'; 204H Well: TVD apprx. 3600'
Pool Name and Pool Code:	Yeso (Atoka; Glorieta Yeso [Pool Code 3250])
Well Location Setback Rules:	NMAC Statewide Rules
Spacing Unit Size:	160.00 acres, more or less
Spacing Unit	
Type (Horizontal/Vertical)	Horizontai
Size (Acres)	160.00 acres, more or less
Building Blocks:	quarter-quarter sections (40 ac tracts)
Grientation:	East-West
Description: TRS/County	N/2 S/2 of Section 22, Township 18 South, Range 26 East NMPM, Eddy County, New Mexico
Standard Horizontal Well Spacing Unit (Y/N), If No, describe and is approval of non-standard unit requested in this application?	Yes, this is a standard horizontal spacing unit. No NSP request.
Other Situations	
Depth Severance: Y/N. If yes, description	No
Proximity Tracts: If yes, description	No
Proximity Defining Well: if yes, description	N/A
Applicant's Ownership in Each Tract	See Landman Exhibit A-2
Well(s)	
Name & API (if assigned), surface and bottom hole location, footages, completion target, orientation, completion status (standard or non-standard)	
Marina o o nersangaror Well #1	Krauss 22 #103H Well, (API No. 30-015-53283), SHL: Unit I, 2146' FSL, 158' FEL, Section 22, T18S-R26E, NMPM; BHL Unit L, 2174' FSL, 100' FWL, Section 22, T18S-R26E, Javdown, standard location
Horizontal Well First and Last Take Points	Krauss 22 #103H Well: FTP 2174' FSL, 100' FEL, Section 22 LTP 2174' FSL, 100' FWL, Section 22
Completion Target (Formation, TVD and MD)	Krauss 22 #103 Well: TVD approx. 3000', TMD 8600'; Yeso Formation, See Exhibit B-3 and B-4
Well #2	Krauss 22 #203H Well, (API No. 30-015-53333), SHL: Unit P, 1145' FSL, 178 FEL, Section 22, T185-R26E, NMPM; BHL: Unit L, 1679' FSL, 100' FWL, Section 22, T185-R26E, laydown, standard location
Horizontal Well First and Last Take Points	Krauss 22 #203H Well: FTP 1679' FSL, 100' FEL, Section 22 LTP 1679' FSL, 100' FWL, Section 22
Completion Target (Formation, TVD and MD)	Krauss 22 #203 Well: TVD approx: 3600', TMD 8600'; Yeso Formation, See Exhibit B-3 and B-4
Well #3	Krauss 22 #102H Well, (API No. 30-015-53330), SHL: Unit P, 1125' FSL, 178 FEL, Section 22, T185 R26E, NMPM; BHL: Unit L, 1513' FSL, 100' FWL, Section 22, T185-R26E, Jaydown, nonstandard location
Horizontal Well First and Last Take Points	Krauss 22 #102H Well: FTP 1513' FSL, 100' FEL, Section 22 LTP 1513' FSL, 100' FWL, Section 22

Heleanod in Junging: 2/19/2023 8:3752 AM

Page 11 0/126

Completion Target (Formation, TVD and MD)	Krauss 22 #102 Well: TVD approx. 3000', TMD 8600'; Yeso Formation, See Exhibit 8-3 and 8-4
Well #4	Krauss 22 #204H Well, (API No. 30-015-53284), SHL: Unit I, 2166' FSL, 158' FEL, Section 22, T18S-R26E, NMPM; BHL Unit L, 2298' FSL, 100' FWL, Section 22, T18S-R26E, laydown, standard location
Horizontal Well First and Last Take Points	Krauss 22 #204H Well: FTP 2303' FSL 100' FEL Section 22
	LTP 2298 FSL, 100' FWL, Section 22
Completion Target (Formation, TVD and MD)	Krauss 22 #204 Well: TVD approx. 3600', TMD 8600') Yeso Formation, See Exhibit B-3 and B-4
AFE Capex and Operating Costs	
Drilling Supervision/Month \$	\$8,000, Exhibit A
Production Supervision/Month \$	\$800, Exhibit A
Justification for Supervision Costs	Exhibit A
Requested Risk Charge	200%, Exhibit A
Notice of Hearing	
Proposed Notice of Hearing	Exhibit C, C=1
Proof of Mailed Notice of Hearing (20 days before hearing)	Exhibit C-2
Proof of Published Notice of Hearing (10 days before hearing)	Exhibit C-3
Ownership Determination	
Land Ownership Schematic of the Spacing Unit	Exhibit A-2
Tract List (including lease numbers and owners)	Exhibit A-2
Pooled Parties (Including ownership type)	Exhibit A-2
Uniocatable Parties to be Pooled	Exhibit A, Para. 15
Ownership Depth Severance (including percentage above &	
below)	N/A
Joinder	
Sample Copy of Proposal Letter	Exhibit A-3
List of Interest Owners (le Exhibit A of JOA)	Exhibit A-2
Chronology of Contact with Non-Joined Working Interests	Exhibit A-4
Overhead Rates In Proposal Letter	Exhibit A-3
Cost Estimate to Drill and Complete	Exhibit A-3
Cost Estimate to Equip Well	Exhibit A-3
Cost Estimate for Production Facilities	Exhibit A-3
Geology	
Summary (including special considerations)	Exhibit B
Spacing Unit Schematic	Exhibits B 1, B 2, B 3
Gunbarrel/Lateral Trajectory Schematic	Exhibit B-4, B-5
Well Orientation (with rationale)	Exhibits B, B-1, B-2
Target Formation	Exhibits B, B-3, B-4, B-5
HSU Cross Section	Exhibit 8-3, 8-4, 8-5
Depth Severance Discussion	
Forms, Figures and Tables	
C-102	Exhibit A-1
Tracts	Exhibits A-1, A-2, B-1
Summary of Interests, Unit Recapitulation (Tracts)	Exhibit A-2
General Location Map (including basin)	Exhibit A-2
Well Bore Location Map	Exhibits A 1, B-1, B-4, B-5
Structure Contour Man Subsea Depth	Exhibit B-2
Cross Section Location Map (including wells)	Exhibits 8-3, 8-4, 8-5
Cross Section (including Landing Zone) Additional Information	Exhibit B-4, B-5
Special Provisions/Stipulations	None
CERTIFICATION: I hereby certify that the information provid	led in this checklist is complete and accurate.
Printed Name (Attorney or Party Representative): Signed Name (Attorney or Party Representative):	Darin C. Savage
A CONTRACTOR OF A DESCRIPTION OF A DESCR	/s/Darin C. Savage
Date:	02.14.2023

TAB 2

- Exhibit D: Self-Affirmed Statement of Jake Bebermeyer, Landman
- Exhibit D-1: C-102 Forms
- Exhibit D-2: Ownership and Sectional Map
- Exhibit D-3: Well Proposal Letter and AFEs
- Exhibit D-4: Chronology of Contact with Uncommitted Owners

STATE OF NEW MEXICO ENERGY, MINERALS AND NATURAL RESOURCES DEPARTMENT OIL CONSERVATION DIVISION

APPLICATION OF SILVERBACK OPERATING II, LLC, TO REOPEN CASE NO. 23315 AND AMEND ORDER NO. R-22655 FOR A COMPULSORY POOLING, EDDY COUNTY, NEW MEXICO

Case No. 24082 Re-open Case No. 23315

AMENDED SELF-AFFIRMED STATEMENT OF JAKE BEBERMEYER

I, being duly sworn on oath, state the following:

1. I am over the age of eighteen years and have the capacity to execute this Self-Affirmed Statement, which is based on my personal knowledge.

2. I am a Landman with Silverback Operating II, LLC ("Silverback"), and I am familiar with the subject application and the lands involved.

3. I graduated in 2014 from the University of Tulsa with a bachelor's degree in Energy Management. I have worked at Silverback Exploration for approximately 4 months and have been working as a Landman for 9 years. I have previously worked for Apache Corporation and Forge Energy II and am experienced working both the Texas and New Mexico sides of the Permian Basin. I am a Registered Professional Landman and a member in good standing with the American Association of Professional Landman.

4. I have NOT previously testified before the New Mexico Oil Conservation Division as a petroleum landman. My credentials as a petroleum landman have NOT been accepted by the Division and made a matter of record. Attached is my resume, showing my educational



background and work experience, and I respectfully request that I be accepted by the Oil Conservation Division as a petroleum landman.

5. This self-affirmed statement is submitted in connection with the filing by Silverback of the above-referenced spacing and compulsory pooling applications pursuant to 19.15.4.12.A(1).

6. Silverback seeks to reopen Case No. 23315 and amend Order No. R-22655 to provide Silverback the opportunity to pool all working interest owners, including additional owner or owners recently discovered, in the Yeso formation (Atoka: Glorieta-Yeso [Pool Code 3250]), an oil pool, underlying the standard 160-acre, more or less, spacing and proration unit comprised of the N/2 S/2 of Section 22, Township 18 South, Range 26 East, NMPM, Eddy County, New Mexico, as originally pooled by Division Order No. R-22655.

7. Under Case No. 24082, Silverback seeks to dedicate to the HSU four initial oil wells, the **Krauss 22 C #103H Well, Krauss 22 C #203H Well, Krauss 22 C #102H Well, and the Krauss 22 C #204H Well,**¹ as initial wells, to be drilled to a sufficient depth to test the Yeso formation, whose locations and take points remain the same as in the original pooling application and pooling order.

8. The **Krauss 22 C #103H Well**, an oil well, API No. 30-015-53283, is to be horizontally drilled from a surface location in the NE/4 SE/4 (Unit I) of Section 22 to a bottom hole location in the NW/4 SW/4 (Unit L) of Section 22; approximate TVD of 3,000'; approximate TMD of 8,600'; FTP in Section 22: 2,218' FSL, 100' FEL; LTP in Section 22: 2,298' FSL, 100' FWL.

¹ The wells originally in Case No. 23315 were proposed under the well names of Krauss 22 #103H, #203H, #102H and #204H; however, after the hearing, Silverback applied for and received approval for name changes (pursuant to Sundry Form 103) to Krauss 22 C #103H, #203H, #102H, and #204H, hence the addition of the "C" to the names.

Received by OCD: 1/9/2024 9:51:02 AM

9. The **Krauss 22 C #203H Well**, an oil well, API No. 30-015-53333, is to be horizontally drilled from a surface location in the SE/4 SE/4 (Unit P) of Section 22 to a bottom hole location in the NW/4 SW/4 (Unit L) of Section 22; approximate TVD of 3,600'; approximate TMD of 8,600'; FTP in Section 22: 1,679' FSL, 100' FEL; LTP in Section 22: 1,679' FSL, 100' FWL.

10. The **Krauss 22 C #102H Well**, an oil well, API No. 30-015-53330, is to be horizontally drilled from a surface location in the SE/4 SE/4 (Unit P) of Section 22 to a bottom hole location in the NW/4 SW/4 (Unit L) of Section 22; approximate TVD of 3,000'; approximate TMD of 8,600'; FTP in Section 22: 1,513' FSL, 100' FEL; LTP in Section 22: 1,513' FSL, 100' FWL.

11. The **Krauss 22 C #204H Well**, an oil well, API No. 30-015-53284, is to be horizontally drilled from a surface location in the NE/4 SE/4 (Unit I) of Section 22 to a bottom hole location in the NW/4 SW/4 (Unit L) of Section 22; approximate TVD of 3,600'; approximate TMD of 8,600'; FTP in Section 22: 1,950' FSL, 100' FEL; LTP in Section 22: 1,950' FSL, 100' FWL.

12. The C-102 for each well is attached as **Exhibit D-1**.

13. A general location plat and a plat outlining the units being pooled is attached hereto as **Exhibit D-2**, which show the location of the proposed well within the unit.

14. The proposed 103H Well, 203H Well and 204H Well are orthodox in their locations, and the take points and completed intervals comply with setback requirements under the statewide rules. However, the proposed 102H Well is unorthodox in its location under applicable

statewide rules. Consequently, Silverback will be applying to the Division for administrative approval of the nonstandard location.

15. The additional parties being pooled, the nature of their interests, and their last known addresses are listed on **Exhibit D-2** attached hereto. **Exhibit D-2** includes information regarding the additional working interest owners.

16. There are no depth severances in the Yeso formation in this acreage, and we did not find any overlapping units.

17. I provided the law firm of Abadie & Schill P.C. a list of names and addresses for the uncommitted interest owners shown on **Exhibit D-2**. In compiling these addresses, I conducted a diligent search of the public records in Eddy County, New Mexico, where the wells are located, and of phone directories and did computer searches to locate the contact information for parties entitled to notification. Notice for two (2) Interest owners are listed as Undelivered: Chester Russell and Karen Dunning. Silverback was able to locate Karen Dunning and reached an agreement with her interest. Silverback thereby only views those Chester Russell as unlocatable at this time. Silverback published notice in the Carlsbad Current Argus, a newspaper of general circulation in Eddy County, New Mexico, to account for any unlocatable parties and cover any contingencies regarding notice. Notice by publication was timely.

18. Silverback has made a good faith effort to negotiate with the interest owners, but has been unable to obtain, voluntary agreement from all interest owners to participate in the drilling of the wells or in the commitment of their interests to the well for its development within the proposed horizontal spacing unit. **Exhibit D-4** provides a chronology and history of contacts with the additional owners.

19. Silverback has been in ongoing discussions with some of the owners to voluntarily enter into a Joint Operating Agreement. If a mutually agreeable Joint Operating Agreement is

reached between Silverback and another interest owner or owners, Silverback requests that the voluntary agreement become operative and supersede the Division's order for said parties, except to the extent the Division deems it necessary to maintain spacing criteria for the purpose of conservation, the prevention of waste, and protection of correlative rights.

20. **Exhibit D-3** is a sample proposal letter and the AFEs for each proposed well. The estimated cost of the wells set forth in the AFEs is fair, reasonable, and comparable to the costs of other wells of similar depths and lengths drilled in this area of New Mexico.

21. Silverback requests overhead and administrative rates of \$8,000/month for drilling each well and \$800/month for producing each well. These rates are fair and comparable to the rates charged by other operators for wells of this type in this area of southeastern New Mexico. Silverback requests that these rates be adjusted periodically as provided in the COPAS Accounting Procedure.

22. Silverback requests the maximum cost, plus 200% risk charge be assessed against non-consenting working interest owners to the extent needed.

23. Silverback requests that it be designated operator of the units and wells.

24. The Exhibits to this Statement were prepared by me or compiled from Silverback's company business records under my direct supervision.

25. The granting of this Application is in the best interests of conservation, the prevention of waste, and the protection of correlative rights, and will avoid the drilling of unnecessary wells.

26. The foregoing is correct and complete to the best of my knowledge and belief.

[Signature page follows]

Signature page of Self-Affirmed Statement of Jake Bebermeyer:

I understand that this Amended Self-Affirmed Statement will be used as written testimony before the Division in Case No. 24082 and affirm that my testimony herein is true and correct, to the best of my knowledge and belief, and made under penalty of perjury under the laws of the State of New Mexico.

Delses

Jake Bebermeyer

2024

Date Signed

WILLIAM "JAKE" BEBERMEYER, RPL

918-519-4421 | San Antonio, Texas | BebermeyerLandCo@gmail.com

REGISTERED PROFESSIONAL LANDMAN

Landman experienced in mineral and surface land work, general land management, and cross functional collaboration to execute exploration and development projects. Accustomed to managing rig lines, working with operations teams, negotiations, and project management. Background includes the entire spectrum of land work, from taking leases and doing acreage trades to managing infrastructure projects and drilling locations.

EXPERIENCE

FORGE ENERGY II | San Antonio, TX Landman: In-House Contract

 Contract In-House Landman working with the Vice President of Land and Land Manager to manage a ~34,000 net acre, ~150 well position that ultimately resulted in a successful exit to a public E&P company. I performed a variety of functions in the department from surface and subsurface land work to land administration and business development.

Key Accomplishments:

- Managed a two-rig development program, performing all surface land functions through the course of the forty-five well D&C program.
- Contributed to ~\$700MM worth of acquisition and divesture projects including a sale of produced water infrastructure and a sale of company assets to a public E&P company.
- Surface Land Responsibilities:
 - New well location acquisition and preparation.
 - Infrastructure acquisition (ROW, Easements, Surface Sites).
 - Point of contact and interfacing with surface owners inside of Forge's operating area.
- Mineral Land Responsibilities:
 - Tracking and updating WI and NRI for Forge operated and non-operated wells.
 - Title reviews ahead of any new drill wells.
 - Circulating and managing any AFEs or ballots with working interest partners.
- Other Company Responsibilities:
 - o Land Administration Document processing and notarizing
 - Permitting Assisted regulatory team in generating permit plats and sorting through details of the well permitting process.

BEBERMEYER LAND COMPANY | Tulsa, OK & San Antonio, TX **Managing Member & Principal**

• Independent Landman providing a variety of services ranging from general Land Services, Minerals & Surface Management, Mineral & Surface Acquisition and Divestiture, Land, Negotiations, & Business Development Consulting, and Exploration, Development, Operations & Infrastructure Management.

Key Accomplishments:

- Conducted a business development and property management review for a client's ~1500 acres of surface lands in the Midland Basin.
- > Built run sheets in Garfield County, Colorado for a mineral buying firm.
- Performed title ownership checks in Texas and Oklahoma for various clients.
- > Assisted a client in putting together Production Sharing Agreements for an Eagleford prospect.
- Executed a lease buying project inside of a 24,000 acre AOI for a public E&P client.

December 2020 – Present

March 2020 – Present

WILLIAM "JAKE" BEBERMEYER, RPL | PAGE 2

APACHE CORPORATION | Midland & San Antonio, TX Landman I & II

Landman I & II – North American Unconventional Resources (2016-2020)

- Managed all Apache fee surface lands (~25,000 acres) in the Delaware Basin and negotiated agreements with third parties worth over \$9 MM to the company.
- Led a business development push to actively manage these properties to increase value and revenue from the ٠ portfolio of Apache-owned property.
- Built out forms, systems, and processes to improve management of company owned property.

Key Accomplishments:

- Managed and executed land responsibilities for a 3-rig exploitation program inside a ~10,000 acre project area in the core of the Delaware Basin.
- > Led the Land team that successfully executed the build out of a ~6 mile pipeline project along with tank batteries and compressor sites inside a new Delaware Basin project area on time and under budget, allowing Apache to meet drilling commitments.
- Successfully closed over 175 transactions: prepared and negotiated a multitude of agreements and contracts, including minerals leases, Water Sales Agreements, along with various easements.
- Contributed to execution of the infrastructure build out for over 100 miles of pipeline system in Apache's Alpine High play.

Landman I - West Permian Land Team (2014-2016)

- Handled Apache mineral leases and wells in Lea County, New Mexico and multiple Permian Basin Counties in Texas.
- Worked with multiple business units across the Permian Basin, including Conventional, Unconventional, and Improved Recovery assets.

Key Accomplishments:

Spearheaded land research and leasing for a ~169,000 acre AOI for an exploratory unconventional play \geq project.

CONTINENTAL RESOURCES | Oklahoma City, OK Land Intern

- Worked on the Bakken assets in the Williston Basin.
- Performed duties including checking Pooling and Spacing Orders to monitoring North Dakota well permitting. •

Key Accomplishments:

- Contributed to the establishment of a new Red River C drilling program in Montana.
- Prepared Communitization Agreements that allowed for the release of \$1,000,000.00 in BLM Royalties held in suspense.

CIMAREX ENERGY | Tulsa, OK Land Administration Intern

- Gained experience with multiple state regulatory agency databases (from North Dakota to Texas). ٠
- Worked with Production Reports, Well Status Reports, and Joint Interest Billing Decks ٠

SAMSON ENERGY | Tulsa, OK **Division Order Temp**

• Assisted with Title Opinions, Ownership Reports, Well Files, and other Title Curative Documents to prepare Royalty Owner Reconciliation Reports for wells in Oklahoma

December 2014 - March 2020

Released to Imaging: 1/9/2024 4:47:07 PM

May 2014 - August 2014

May 2013 - August 2013

May 2011 - August 2011

EDUCATION, LICENSING & TRAINING

BSBA, Energy Management | The University of Tulsa | Tulsa, OK | 2014

AAPL - Registered Professional Landman

Apache Corporation - Landman Development Program Graduate

AFFILIATIONS & SERVICE

Member, American Association of Professional Landmen | 2010 – Present

Form C-102 Revised August 1, 2011 Submit one copy to appropriate District Office

AMENDED REPORT

WELL LOCATION AND ACREAGE DEDICATION PLAT

¹ A	PI Number	r		² Pool Cod	e	³ Pool Name						
30-	30-015-53283			3250 ATOKA,				ATOKA, GLORIETA-YESO				
⁴ Property Co 333708	ode				⁵ Property Name ⁶ Well Number KRAUSS 22 C 103H							
⁷ OGRID N	0.				⁸ Operator	Name				⁹ Elevation		
330968				SIL	VERBACK OPEF	RATING II, LLC				3,316'		
	¹⁰ Surface Location											
UL or lot no.	Section	Township	Range	Lot Idn	Feet from the	North/South line	Feet from the	East	/West line	County		
I	22	18-S	26-E		2,146'	SOUTH	158'	EAS	Т	EDDY		
		•	^п Во	ttom Ho	le Location If	f Different Fron	n Surface					
UL or lot no.	Section	Township	Range	Lot Idn	Feet from the	North/South line	Feet from the	East	/West line	County		
L	22	18-S	26-E		2,298'	SOUTH	100'	WES	ST	EDDY		
¹² Dedicated Acres	¹³ Joint o	r Infill	Consolidation	Code ¹⁵ O	rder No.	1						
160												

No allowable will be assigned to this completion until all interests have been consolidated or a non-standard unit has been approved by the division.

1	_	L	.1 SF	CTION 15		1	_2			¹⁷ OPERATOR CERTIFICATION
	•	SURFACE HOLE NAD 83, NM EAST		Found RR Sp				N		I hereby certify that the information contained herein is true and complete to the best of my knowledge and belief, and that this organization either owns a working interest or unleased mineral
		X: 5326	605.12				l l			interest in the land including the proposed bottom hole location or
	1	Y: 6300 LAT.: N32	2.731972		LINE TABLE		w ∙	E	Í	has a right to drill this well at this location pursuant to a contract
	-	LONG.: W10	04.361731	LINE #	BEARING	LENGTH				with an owner of such a mineral or working interest, or to a
	i	FIRST TAKE NAD 83, NM EAST		L1	S89°21'29"E	2,653'	li -	S	i	voluntary pooling agreement or a compulsory pooling order
		X: 5326 Y: 6300	63.38	L2	N89°53'54"E	2,649'	li -	U		heretofore entered by the division.
00	NW/4	LAT.: N32	2.732170	- L3	S0°12'31"W	2,653'	∥ # — — –	NE/4	İM	Fatma Abdallah 09/30/2023
	1	LONG.: W1C	94.361542	L4	S0°12'31"W	2,653'				Signature Date
		LAST TAKE	POINT (LTP)	L5	N89°49'23"W	2,647'		GPS DATUM		Fatma Abdallah
	1	BOTTOM HOLE I NAD 83, NM EAST		L6	N89°49'31"W	2,647'	i	NAD83 NM EAST ZONE		Printed Name
	ļ	X: 527	584.79 191.78	L7	N0°34'17"E	2,648'	0'	500' 10	00, M	
N 21		LAT.: N32	2.732428 04.378058	L8	N0°20'04"W	2,666'	ļ ⊨			fabdallah@silverback.com
SECTION	.	LONG.: WIC							10	E-mail Address
SEC	350		110	5- R26E					435' SECTION	
				. ??						¹⁸ SURVEYOR
1	T	(~~						
		(LTP/BHL)						100'		CERTIFICATION
		(LTP/BHL)						100' (FTP)		
-	jer-	(LTP/BHL) 00'	N88°55'18"	W 5,07	79'					CERTIFICATION
-	jer-		N88°55'18"	₩ 5,07	79'					CERTIFICATION I hereby certify that the well location shown on
-	jer-		N88°55'18"	W 5,07	79'			(FTP)		CERTIFICATION I hereby certify that the well location shown on this plat was plotted from field notes of actual
-	jer-		N88°55'18"	W 5,07	79'			(FTP)		CERTIFICATION I hereby certify that the well location shown on this plat was plotted from field notes of actual surveys made by me or under my supervision,
	jer-	00'		W 5,07	79'			(FTP)		CERTIFICATION I hereby certify that the well location shown on this plat was plotted from field notes of actual surveys made by me or under my supervision, and that the same is true and correct to the best of my belief.
	jer-			W 5,07	79'	SE	 	(FTP)		CERTIFICATION I hereby certify that the well location shown on this plat was plotted from field notes of actual surveys made by me or under my supervision, and that the same is true and correct to the best of my belief.
	jer-	00'		W 5,07	79'	SE		(FTP) (SHL) 158'		CERTIFICATION I hereby certify that the well location shown on this plat was plotted from field notes of actual surveys made by me or under my supervision, and that the same is true and correct to the best of my belief. 08/04/23 Date of Survey
		00'		W 5,07	79'	SE	= /4 = =	(FTP) (SHL) 158'		CERTIFICATION I hereby certify that the well location shown on this plat was plotted from field notes of actual surveys made by me or under my supervision, and that the same is true and correct to the best of my belief. 08/04/23 Date of Survey
	7.398,	00'		W 5,07	79'	St		(FTP) (SHL) 158'		CERTIFICATION I hereby certify that the well location shown on this plat was plotted from field notes of actual surveys made by me or under my supervision, and that the same is true and correct to the best of my belief. 08/04/23 Date of Survey Signature and Seal of Professional Microver.
		00'		W 5,07	79'	SE	=/4	(FTP) (SHL) 158'		CERTIFICATION I hereby certify that the well location shown on this plat was plotted from field notes of actual surveys made by me or under my supervision, and that the same is true and correct to the best of my belief. 08/04/23 Date of Survey Signature and Seal of Professional Mexeror: (20450)
	7.398,	00'		W 5,07	79'	SE	=/4	(FTP) (SHL) 158'		CERTIFICATION I hereby certify that the well location shown on this plat was plotted from field notes of actual surveys made by me or under my supervision, and that the same is true and correct to the best of my belief. 08/04/23 Date of Survey Signature and Seal of Professional Mexeror: (20450)
	7.398,	00'		W 5,07	79'	St	-------------	(FTP) (SHL) 158'	Z,210	CERTIFICATION I hereby certify that the well location shown on this plat was plotted from field notes of actual surveys made by me or under my supervision, and that the same is true and correct to the best of my belief. 08/04/23 Date of Survey Signature and Seal of Professional Mexeror: (20450)
	7.398,	00'	//4	W 5,07	79'			(FTP) (SHL) 158'	Z,210	CERTIFICATION I hereby certify that the well location shown on this plat was plotted from field notes of actual surveys made by me or under my supervision, and that the same is true and correct to the best of my belief. 08/04/23 Date of Survey Signature and Seal of Professional Muyeyor.

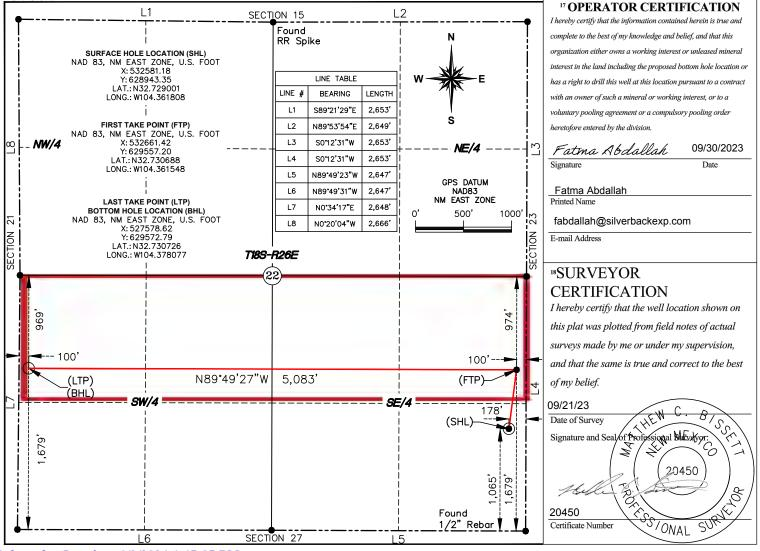
Form C-102 Revised August 1, 2011 Submit one copy to appropriate District Office

AMENDED REPORT

WELL LOCATION AND ACREAGE DEDICATION PLAT ¹ API Number ² Pool Code ³ Pool Name ATOKA, GLORIETA-YESO 30-015-53333 3250 ⁴ Property Code ⁵ Property Name ⁶ Well Number **KRAUSS 22 C** 203H 333708 OGRID No. ⁸ Operator Name Elevation SILVERBACK OPERATING II. LLC 3,317 330968 ¹⁰ Surface Location UL or lot no. Section Township Range Lot Idn Feet from the North/South line Feet from the East/West line County 1,065' SOUTH Р 22 18-S 26-E 178' EAST EDDY ¹¹ Bottom Hole Location If Different From Surface UL or lot no Section Township Lot Idn Feet from the North/South line Range Feet from the East/West line County

L	22	18-S	26-E	200 144	1,679'	SOUTH	100'	WEST	EDDY
¹² Dedicated Acres 160	¹³ Joint o	r Infill ¹⁴ C	Consolidation	Code ¹⁵ Or	rder No.				

No allowable will be assigned to this completion until all interests have been consolidated or a non-standard unit has been approved by the division.

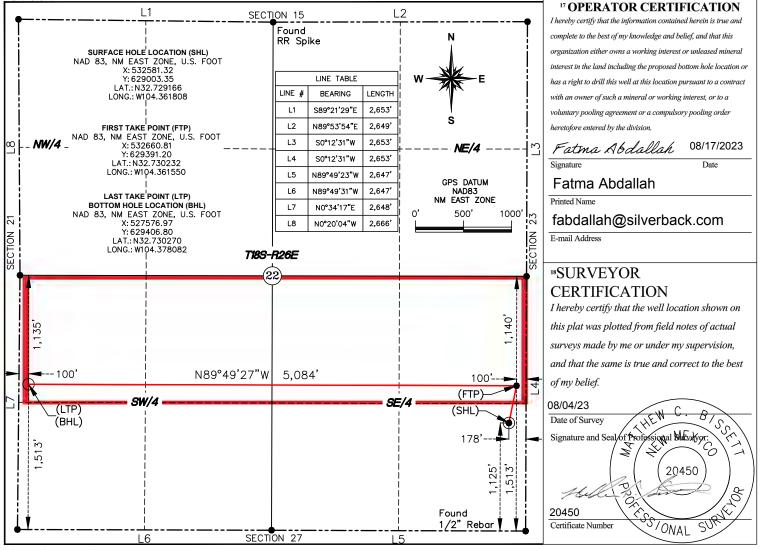


Form C-102 Revised August 1, 2011 Submit one copy to appropriate District Office

AMENDED REPORT

WELL LOCATION AND ACREAGE DEDICATION PLAT ¹ API Number ² Pool Code Pool Name 3250 ATOKA, GLORIETA-YESO 30-015-53330 ⁴ Property Code ⁵ Property Name ⁶ Well Number **KRAUSS 22 C** 102H 333708 OGRID No. 'Elevation ⁸ Operator Name SILVERBACK OPERATING II. LLC 3,317 330968 ¹⁰ Surface Location UL or lot no. Section Township Range Lot Idn Feet from the North/South line Feet from the East/West line County 1,125 SOUTH P 22 18-S 26-E 178' EAST EDDY ¹¹ Bottom Hole Location If Different From Surface UL or lot no. Feet from the North/South line Section Township Range Lot Idn Feet from the East/West line County 22 18-S 26-E 1,513 SOUTH 100' WEST EDDY Т ¹² Dedicated Acres ³ Joint or Infill ⁴ Consolidation Code Order No. 160

No allowable will be assigned to this completion until all interests have been consolidated or a non-standard unit has been approved by the division.



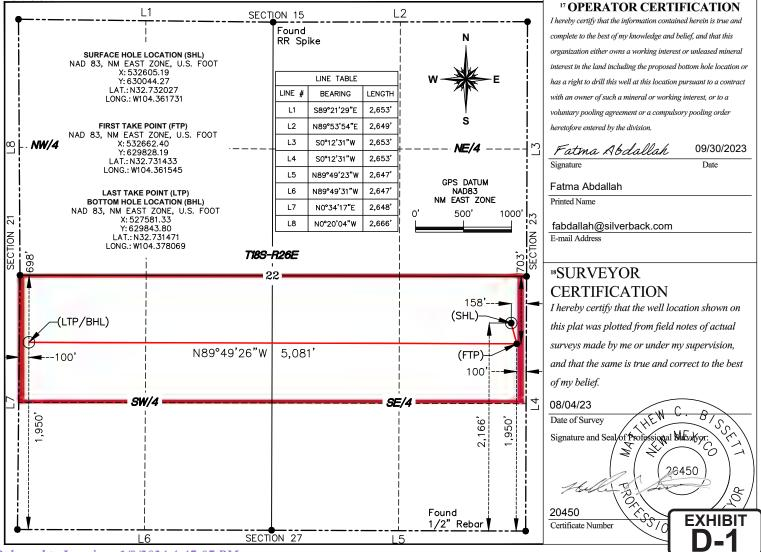
Form C-102 Revised August 1, 2011 Submit one copy to appropriate District Office

X AMENDED REPORT

WELL LOCATION AND ACREAGE DEDICATION PLAT

	PI Number						-50					
30-0)15-532	284		3250			ATONA, GEO		_30			
⁴ Property C	ode		⁵ Property Name ⁶ Well Number						Well Number			
333708					KRAUSS 2	22 C				204H		
⁷ OGRID N	0.				⁸ Operator 1	Name				⁹ Elevation		
330968	3			SIL	VERBACK OPEF	RATING II, LLC				3,316'		
	¹⁰ Surface Location											
UL or lot no.	Section	Township	Range	Lot Idn	Feet from the	North/South line	Feet from the	East	/West line	County		
I	22	18-S	26-E		2,166'	SOUTH	158'	EAS	Т	EDDY		
L			и Bo	ttom Ho	le Location If	Different Fron	n Surface					
UL or lot no.	Section	Township	Range	Lot Idn	Feet from the	North/South line	Feet from the	East	/West line	County		
L	22	18-S	26-E		1,950'	SOUTH	100'	WES	ST	EDDY		
¹² Dedicated Acres	¹³ Joint of	r Infill ¹⁴	Consolidation	Code ¹⁵ Or	rder No.		1					
160												

No allowable will be assigned to this completion until all interests have been consolidated or a non-standard unit has been approved by the division.



Silverback Operating II, LLC Summary of Interests: Case No. 24082

Silverback Operating II, LLC Working I 73.079428%	nterest	
Voluntary Joinder		0.878905%
Previously Compulsory Pool Interest Total:		24.804688%
Interest Currently being Compulsory Pooled Total:		1.236979%
Total		100.00000%
Interest Owner:	Description:	Interest:
Keith U. McCrary	Uncommitted Working Interest Owner	0.065104%
Chester Russell	Uncommitted Working Interest Owner	0.781250%

AmeriPermian Holdings, LLC

Uncommitted Working Interest Owner

0.390625%



.

Tra	ct 1	Trac	t 1A	22				
Tra	ct 2	Trac	t 2A		Tread 7			
Tract 3	Tract 4	Tract 5	;	T. 6		Tract 7		

(N/2 S/2 Case No. 24082)



November 1, 2023

VIA CERTIFIED MAIL/ RETURN RECEIPT

- To: Interest Owners Listed on Attached Exhibit "A"
- RE: Well Proposals Horizontal Wells
 Silverback Operating II, LLC: Krauss 22 C #102H, Krauss 22 C #103H, Krauss 22 C #203H, Krauss 22 C #204H
 N/2S/2 of Section 22-T18S-R26E
 Eddy County, New Mexico

Dear Sir or Madam,

Silverback Operating II, LLC ("SILVERBACK"), an affiliate of Silverback New Mexico, LLC, hereby proposes to drill and complete the **Krauss 22 C #102H, Krauss 22 C #103H, Krauss 22 C #203H, and Krauss 22 C #204H**, (the "Subject Wells") to the approximate total vertical depths as referenced below to target the Yeso Formation based on the following proposed locations (subject to change upon staking and survey).

Krauss 22 C #103H - Horizontal Yeso Well, Eddy County, NM

- Proposed Surface Hole Location 2146' FSL & 158' FEL, Section 22, T18S-R26E
- Proposed Bottom Hole Location 2298 FSL & 100' FWL, Section 22, T18S-R26E
- PROJECTED MD/TVD: 8600' / 3000'; Lateral Length: ~4900'

Krauss 22 C #102H - Horizontal Yeso Well, Eddy County, NM

- Proposed Surface Hole Location 1125' FSL & 178' FEL, Section 22, T18S-R26E
- Proposed Bottom Hole Location 1513' FSL & 100' FWL, Section 22, T18S-R26E
- PROJECTED MD/TVD: 8600' / 3000'; Lateral Length: ~4900'

Krauss 22 C #203H - Horizontal Yeso Well, Eddy County, NM

- Proposed Surface Hole Location 1,218' FSL & 178' FEL, Section 22, T18S-R26E
- Proposed Bottom Hole Location 1,679' FSL & 100' FWL, Section 22, T18S-R26E
- PROJECTED MD/TVD: 8600' / 3600'; Lateral Length: ~4900'

Krauss 22 C #204H - Horizontal Yeso Well, Eddy County, NM

6608 N. Western Ave #607, Oklahoma City, OK 73116 Email: jbebermeyer@silverbackexp.com



Krauss 22 C #102H / 103H / 204H / 203H N2S2 of Section 22, 18S-26E

- Proposed Surface Hole Location 2,166' FSL & 158' FEL, Section 22, T18S-R26E
- Proposed Bottom Hole Location 2,290' FSL & 100' FWL, Section 22, T18S-R26E
- PROJECTED MD/TVD: 8600' / 3600'; Lateral Length: ~4900'

Included herewith is SILVERBACK's Authority for Expenditure ("AFE") for each of the Subject Wells. The AFEs are an estimate only and those parties electing to participate in the Subject Wells shall be responsible for their share of actual well costs. SILVERBACK is proposing to drill this well under the terms of a modified 1989 A.A.P.L Form 610 Model Form Operating Agreement covering the N/2S/2 of Section 22, Township 18 South, Range 26 East, Eddy County, New Mexico (the "JOA"). It has the following general terms:

- 100%/300% Non-Consenting penalty
- \$8,000/\$800 Drilling and Producing Rate
- SILVERBACK named as Operator

If you wish to participate in the proposed operation(s), please indicate in the space provided below, along with a signed AFE and deliver to 6608 N. Western #607, Oklahoma City, OK 73116 or by email to <u>Darren.gagliardi@pakenergy.com</u> and SILVERBACK will provide the completed JOA for your review.

If you do not wish to participate under the JOA, SILVERBACK would like to lease your interest under an oil and gas lease with the following general terms:

- 3 year term with an option to extend for an additional 2 years
- 1/5th royalty on production
- \$700/acre bonus

Should you be interested in leasing your interest, please contact Blaine Gamble at (817) 223-4189 or at <u>bgamble@equitasenergy.com</u>. This lease offer is subject to verification of title.

Please indicate your elections as to each of the Subject Wells in the spaces provided below and execute and return one (1) copy of this letter (together with a signed copy of each AFE for any well(s) you elect to participate in) to the undersigned within thirty (30) days of receipt of this proposal in the self-addressed stamped envelope provided to the following address: 6608 N. Western #607, Oklahoma City, OK 73116 or by email to Darren.gagliardi@pakenergy.com. Silverback reserves the right to modify the locations and drilling plans in order to address surface and subsurface concerns. Should you have any questions regarding this proposal, please contact Jake Bebermeyer at jbebermeyer@silverbackexpc.com. Thank you very much for your assistance and cooperation.

Sincerely, SILVERBACK NEW MEXICO, LLC

Jake Bebermeyer, RPL Contract Landman

Enclosures

Exhibit "A" AFEs Krauss 22 C #102H / 103H / 204H / 203H N2S2 of Section 22, 18S-26E

Krauss 22 C #103H

I/We hereby elect to participate in the Krau I/We hereby elect <u>not</u> to participate in the I I/We hereby agree to lease our minerals to Blaine Gamble at (817) 223-4189 or at bga	Krauss 22 C #103H SILVERBACK at the terms herein proposed. Please contact
Well Insurance: The undersigned requests Well Insurance of The undersigned elects to obtain individuation	coverage provided by Silverback Energy Partners. al Well Insurance coverage.
Agreed to and Accepted thisday of	, 2023.
Company / Individual	
By:	
Name:	
Title:	

Krauss 22 C #102H

 I/We hereby elect to participate in the Krauss 22 C #102H
 I/We hereby elect <u>not</u> to participate in the Krauss 22 C #102H
 I/We hereby agree to lease our minerals to SILVERBACK at the terms herein proposed. Please contact
Blaine Gamble at (817) 223-4189 or at <u>bgamble@equitasenergy.com</u>

Well Insurance:

_____ The undersigned requests Well Insurance coverage provided by Silverback Energy Partners.

_____ The undersigned elects to obtain individual Well Insurance coverage.

Agreed to and Accepted this ____day of _____, 2023.

Company / Individual _____

By:	 	
Name:	 	

Title:

.

Krauss 22 C #102H / 103H / 204H / 203H N2S2 of Section 22, 18S-26E

Krauss 22 C #203H

	I/We hereby elect to participate in the Krauss 22 #203H I/We hereby elect <u>not</u> to participate in the Krauss 22 #203H I/We hereby agree to lease our minerals to SILVERBACK at the terms herein proposed. Please contact Blaine Gamble at (817) 223-4189 or at <u>bgamble@equitasenergy.com</u>
Well Insurar	The undersigned requests Well Insurance coverage provided by Silverback Energy Partners. The undersigned elects to obtain individual Well Insurance coverage.
Agreed to and	Accepted thisday of, 2023.
Company / I	ndividual
By:	
Name:	
Title:	
<u>Krauss 22</u>	<u>C #204H</u>
	I/We hereby elect to participate in the Krauss 22 #204H I/We hereby elect <u>not</u> to participate in the Krauss 22 #204H I/We hereby agree to lease our minerals to SILVERBACK at the terms herein proposed. Please contact Blaine Gamble at (817) 223-4189 or at <u>bgamble@equitasenergy.com</u>

Well Insurance:

The undersigned requests	Well Insurance coverage	provided by Silverb	ack Energy Partners.

_____ The undersigned elects to obtain individual Well Insurance coverage.

Agreed to and Accepted this ____day of _____, 2023.

Company / Individual _____

Title: _____

Krauss 22 C #102H / 103H / 204H / 203H N2S2 of Section 22, 18S-26E

EXHIBIT "A" Interest Owners

Chester Russell ADDRESS UNKNOWN

Cliff G. Currier PO Box 329 Artesia, New Mexico 88211

Michael C. Currier 1517 Vineyard Court Carlsbad, New Mexico

Missi Currier Barton 1204 S Country Club Circle Carlsbad, New Mexico, 88220

AmeriPermian Holdings, LLC 1733 Woodstead Court, Suite 206 The Woodlands, Texas 77380

Keith U. McCrary 716 Holopuni Road Kula, Hawaii 96790

Gregory Scott Odell 5466 N Foster Place Prescott Valley, Arizona 86314

Sherri Robin Odell 286 Hayes Road Schuylerville, New York 12871 Debbie Leithead 1115 Octate Road, Trailer 5 Sante Fe, New Mexico 87507

Karen Dunning 309 Lopas Street Menasha, Wisconsin 54952

Barabara Shaffer 416 Morningside Drive SE Albuquerque, New Mexico 87108 10088D

Authority for Expenditure

DRILLING:

COMPLETIONS:

D&C AFE#: Facilities AFE#:
Lease:
Well Name: County:
State:
SHL:
BHL:

10088F	
Krauss 22 103H Eddy NM 18S-26E-22; 1679 FSL, 100 FEL	

18S-26E-22; 1679 FSL, 100 FWL

Date: Dec 1, 2022	
Target:	
Project MD/TVD:	
Lateral Length:	

Total

\$1,817,284.00

\$3,002,470.00

Paddock 8600 / 3000 4,900

		FACILITIES: COMPLETED WELL COST:	\$664,997.00	=			
		TANGIBLE D&C COSTS			Dry Hole	Completion	Total
Tangible Drilling				\$	476,067.00	\$ -	\$ 476,067.00
	850.025	TDC - PRODUCTION CASING	-	\$	359,523	\$ -	\$ 359,523
	850.015	TDC - SURFACE CASING	-	\$	62,708	\$ -	\$ 62,708
	850.145	TDC - WELLHEAD EQUIPMENT		\$	53,836	\$ -	\$ 53,836
Tangible Completion	n	·		\$	-	\$ 103,537.00	\$ 103,537.00
	860.145	TCC - WELLHEAD EQUIPMENT		\$	-	\$ 12,232	\$ 12,232
Γ	860.140	TCC - PRODUCTION TUBING		\$	-	\$ 37,355	\$ 37,355
Ī	860.166	TCC - ARTIFICIAL LIFT		\$	-	\$ 53,950	\$ 53,950
		TOTAL TANGIBLE D&C COSTS >>>		\$	476,067.00	\$ 103,537.00	\$ 579,604.00
		INTANGIBLE D&C COSTS			Dry Hole	Completion	Total
Intangible Drilling			_	\$	1,341,217.00	\$ -	\$ 1,341,217.00
	830.105	IDC - TRANSPORTATION, TRUCKING	-	\$	12,948	\$ -	\$ 12,948
Γ	830.055	IDC - DIRECTNL DRILLING & SURVEY	_	\$	133,254	\$ -	\$ 133,254
Γ	830.050	IDC - MOUSE/RATHOLE/CONDUCT PIPE	-	\$	25,414	\$ -	\$ 25,414
Γ	830.080	IDC - MUD LOGGING	_	\$	10,360	\$ -	\$ 10,360
	830.215	IDC - MUD - BRINE		\$	13,017	\$ -	\$ 13,017
	830.155	IDC - DISPOSAL		\$	43,160	\$ -	\$ 43,160
	830.060	IDC - BITS, TOOLS, STABILIZERS		\$	44,239	\$ -	\$ 44,239
	830.115	IDC - COMPANY LABOR		\$	4,800	\$ -	\$ 4,800
	830.035	IDC - MOBILIZATION/DEMOBILIZATN		\$	85,781	\$ -	\$ 85,781
	830.075	IDC - MUD & CHEMICALS		\$	43,107	\$ -	\$ 43,107
	830.210	IDC - ROUSTABOUTS		\$	6,872	\$ -	\$ 6,872
	830.185	IDC - WELL CONTROL INSURANCE		\$	10,790	\$ -	\$ 10,790
	830.010	IDC - PERMITS,LICENSES,ETC	_	\$	2,158	\$ -	\$ 2,158
Γ	830.130	IDC - MANCAMP		\$	30,775	\$ -	\$ 30,775
Γ	830.125	IDC - EQUPMENT RENTALS		\$	45,935	\$ -	\$ 45,935
Γ	830.040	IDC - DAYWORK CONTRACT		\$	250,297	\$ -	\$ 250,297
Ē	830.140	IDC - MUD AUXILLARY		\$	19,662	\$ -	\$ 19,662
-	830.065	IDC - FUEL, POWER		\$	54,293	\$ -	\$ 54,293

\$

\$

\$

\$

\$

\$

2,751

41,111 \$

65.064 \$

43,160

10,790

86,442 \$

\$

\$

\$

830.180

830.135

830.175

830.190

830.020

830.145

IDC - OVERHEAD

IDC - SUPERVISION

IDC - CEMENT

IDC - SOLIDS CONTROL

IDC - LEGAL, TITLE SERVICES

IDC - STAKING & SURVEYING

2,751

41,111

65.064

43,160

10,790

86,442

\$

\$

\$

\$

\$

\$



	830.100	IDC - CEMENT SERV/FLOAT EQUIP	\$	15,281	\$ -	\$	15,281
	830.030	IDC - DAMAGES/ROW	\$	43,160	\$ -	\$	43,160
	830.170	IDC - INSPECTIONS	\$	18,343	\$ -	\$	18,343
	830.025	IDC - ROAD, LOCATIONS	\$	74,573	\$ -	\$	74,573
	830.070	IDC - DRILL WATER	\$	45,589	\$ -	\$	45,589
	830.205	IDC - SAFETY & ENVIRONMENTAL	\$	7,054	\$ -	\$	7,054
	830.120	IDC - CONTRACT LABOR	\$	27,838	\$ -	\$	27,83
	830.110	IDC - CASING CREW & EQPT	\$	23,199	\$ -	\$	23,19
Intangible Comp	pletion	·	\$	-	\$ 2,898,933.00	\$	2,898,933.0
	840.065	ICC - FUEL, POWER	\$	-	\$ 221,423	\$	221,423
	840.177	ICC - CONSULTING SERVICES	\$	-	\$ 140,810	\$	140,810
	840.120	ICC - CONTRACT LABOR	\$	-	\$ 11,276	\$	11,276
	840.025	ICC - ROAD, LOCATIONS	\$	-	\$ 1,241	\$	1,24
	840.126	ICC - BITS/TOOLS/PLUGS/STABILIZERS	\$	-	\$ 19,422	\$	19,422
	840.160	ICC - WELL TESTING	\$	-	\$ 67,977	\$	67,97
	840.180	ICC - OVERHEAD	\$	-	\$ 6,417	\$	6,41
	840.071	ICC - WATER TRANSFER	\$	-	\$ 21,580	\$	21,580
	840.125	ICC - EQUPMENT RENTALS	\$	-	\$ 16,994	\$	16,994
	840.050	ICC - PROPPANT	\$	-	\$ 819,366	\$	819,36
	840.130	ICC - COMPLETION RIG	\$	-	\$ 4,894	\$	4,89
	840.175	ICC - SUPERVISION	\$	-	\$ 3,884	\$	3,88
	840.108	ICC - TRANSPORTATION	\$	-	\$ 1,295	\$	1,29
	840.156	ICC - STIMULATION	\$	-	\$ 728,325	\$	728,32
	840.070	ICC - DRILL WATER	\$	-	\$ 226,590	\$	226,59
	840.090	ICC - EQUPMENT RENTALS SURFACE	\$	-	\$ 118,906	\$	118,90
	840.107	ICC - SALTWATER DISPOSAL	\$	-	\$ 6,099	\$	6,09
	840.035	ICC - PUMP DOWN	\$	-	\$ 45,102	\$	45,10
	840.145	ICC - PERFORATING/WIRELINE SERV	\$	-	\$ 192,170	\$	192,17
	840.091	ICC - MANCAMP	\$	-	\$ 18,570	\$	18,57
	840.055	ICC - CHEMICALS	\$	-	\$ 223,894	\$	223,89
	840.166	ICC - ENVIRONMENTAL/SAFETY	\$	-	\$ 2,698	\$	2,69
		TOTAL INTANGIBLE D&C COSTS >>>	\$	1,341,217.00	\$ 2,898,933.00	\$	4,240,150.0
			· · · ·		•	· · · ·	
		TOTAL D&C COSTS >>>	\$	1,817,284.00	\$ 3,002,470.00	\$	4,819,754.0

This Authority For Expenditure is based on cost estimates. Billing will reflect your proportionate share of the actual invoice costs.

		Facility	Total	
Tangible Facilities			\$ 458,280.0	0 \$ 458,280.00
	865.045	TFC - PUMP/SUPPLIES	\$ 16,20	0 \$ 16,200
	865.025	TFC - LACT UNIT	\$ 25,73	3 \$ 25,733
	865.200	TFC - CONTINGENCY	\$ 30,92	9 \$ 30,929
	865.070	TFC - AIR COMPRESSION	\$ 5,0*	4 \$ 5,014
	865.075	TFC - INSTRUMENT/ELECT PANELS	\$ 9,89	0 \$ 9,890
	865.020	TFC - METERING EQUPMENT	\$ 21,90	7 \$ 21,907
	865.005	TFC - VESSELS	\$ 190,85	4 \$ 190,854
	865.010	TFC - ELECTRICAL OH/TRANSFORMERS	\$ 8,57	1 \$ 8,571
	865.055	TFC - FLOWLINES	\$ 12,15	0 \$ 12,150
	865.030	TFC - TANKS	\$ 46,34	6 \$ 46,346
	865.035	TFC - ELECTICAL FACILITY	\$ 28,77	4 \$ 28,774

19707 West IH 10, Suite 201, San Antonio, TX 78257 Tel. 210-585-3316 www.silverbackexp.com



	865.065	TFC - FLARE/COMBUSTOR	\$	5,323	\$	5,323					
	865.015	TFC - CONNECTIONS/FITTINGS/SUPPLIES	\$	52,303	\$	52,303					
	865.040	TFC - CONTAINMENT	\$	4,286	\$	4,286					
	•	TOTAL TANGIBLE FACILITY COSTS >>>	\$	458,280.00	\$	458,280.00					
			·								
	INTANGIBLE FACILITY COSTS F					Total					
Intangible Facilities	s		\$	206,717.00	\$	206,717.00					
	845.050	IFC - TRANSPORTATION/TRUCKING	\$	15,493	\$	15,493					
	845.055	IFC - MISC INTANGIBLE FAC COSTS	\$	11,429	\$	11,429					
	845.025	IFC - CONTRACT LABOR PIPELINE	\$	17,650	\$	17,650					
	845.035	IFC - CONTR LABOR ENGINEER/TECHNICAL	\$	7,143	\$	7,143					
	845.040	IFC - CONTRACT LABOR CIVIL/MECHANICAL	\$	105,714	\$	105,714					
	845.020	IFC - ENVIRONMENTAL	\$	2,143	\$	2,143					
	845.030	IFC - CONTRACT LABOR AUTOMATION	\$	36,288	\$	36,288					
	845.065	IFC - CONTRACT LABOR-COMMISSIONING	\$	10,857	\$	10,857					
		TOTAL INTANGIBLE FACILITY COSTS >>>	\$	206,717.00	\$	206,717.00					
	*										
	-	TOTAL FACILITY COSTS >>>	\$	TOTAL FACILITY COSTS >>> \$ 664,997.00 \$							

This Authority For Expenditure is based on cost estimates. Billing will reflect your proportionate share of the actual invoice costs.

WI Owner:		Date:		
Approved By:		Title:		
Printed Name:		-		
	We elect to carry our own well control insurance:		Yes / No	(circle one)
	We elect to take our proportionate share of non-		Yes / No	(circle one)

consenting interest:

Authority for Expenditure

Total

D&C AFE#: Facilities AFE#:
Lease:
Well Name:
County:
State:
SHI

BHL:

10087D 10087F

Krauss 22 203H Eddy NM 18S-26E-22; 2174 FSL, 100 FEL 18S-26E-22; 2174 FSL, 100 FWL Date: Dec 1, 2022 Target: Project MD/TVD: Lateral Length:

Blinebry 8600 / 3000 4,900

		DRILLING: COMPLETIONS: FACILITIES: COMPLETED WELL COST:	\$1,817,284.00 \$3,002,470.00 \$664,997.00 5,484,751.00				
		TANGIBLE D&C COSTS		Dry Hole		Completion	Τ
Tangible Drillin	g			\$ 476	,067.00	\$-	\$
	850.025	TDC - PRODUCTION CASING		\$ 3	59,523	\$-	\$
	850.015	TDC - SURFACE CASING		\$	62,708	\$-	\$
	850.145	TDC - WELLHEAD EQUIPMENT		\$	53,836	\$-	\$
Tangible Comp	letion			\$	- :	\$ 103,537.00	\$
	860.140	TCC - PRODUCTION TUBING		\$	- :	\$ 37,355	\$
	860.145	TCC - WELLHEAD EQUIPMENT		\$	- :	\$ 12,232	\$
	860.166	TCC - ARTIFICIAL LIFT		\$	- :	\$ 53,950	\$
	•	TOTAL TANGIBLE D&C COSTS >>>		\$ 476	,067.00	\$ 103,537.00	\$
		INTANGIBLE D&C COSTS		Dry Hole		Completion	
Intangible Drilli	ing			\$ 1,341	,217.00	\$ -	\$
	830.175	IDC - SUPERVISION		\$	65,064	\$ -	\$
	830.125	IDC - EQUPMENT RENTALS		\$	45,935	\$ -	\$
	830.060	IDC - BITS, TOOLS, STABILIZERS		\$	44,239	\$ -	\$
	830.190	IDC - LEGAL, TITLE SERVICES		\$	43,160	\$ -	\$
	830.110	IDC - CASING CREW & EQPT		\$	23,199	\$ -	\$
	830.030	IDC - DAMAGES/ROW		\$	43,160	\$ -	\$
	830.040	IDC - DAYWORK CONTRACT		\$ 2	250,297	\$ -	\$
	830.155	IDC - DISPOSAL		\$	43,160	\$-	\$
	830.020	IDC - STAKING & SURVEYING		\$	10,790	\$ -	\$
	830.105	IDC - TRANSPORTATION, TRUCKING		\$	12,948	\$-	\$
	830.055	IDC - DIRECTNL DRILLING & SURVEY		\$ 1	33,254	\$-	\$
	830.205	IDC - SAFETY & ENVIRONMENTAL		\$	7.054	\$ -	\$

133,254	\$ \$-	133,254	\$	IDC - DIRECTNL DRILLING & SURVEY	830.055
7,054	\$ \$-	7,054	\$	IDC - SAFETY & ENVIRONMENTAL	830.205
41,111	\$ \$-	41,111	\$	IDC - SOLIDS CONTROL	830.135
2,158	\$ \$-	2,158	\$	IDC - PERMITS,LICENSES,ETC	830.010
2,751	\$ \$-	2,751	\$	IDC - OVERHEAD	830.180
45,589	\$ \$-	45,589	5	IDC - DRILL WATER	830.070
30,775	\$ \$-	30,775	\$	IDC - MANCAMP	830.130
43,107	\$ \$-	43,107	5	IDC - MUD & CHEMICALS	830.075
54,293	\$ \$-	54,293	\$	IDC - FUEL, POWER	830.065
6,872	\$ \$-	6,872	\$	IDC - ROUSTABOUTS	830.210
27,838	\$ \$-	27,838	\$	IDC - CONTRACT LABOR	830.120
85,781	\$ \$-	85,781	\$	IDC - MOBILIZATION/DEMOBILIZATN	830.035
86,442	\$ \$-	86,442	\$	IDC - CEMENT	830.145
18,343	\$ \$-	18,343	5	IDC - INSPECTIONS	830.170

Total

Total

1,341,217.00 65,064 45,935 44,239 43,160 23,199 43,160 250,297 43,160 10,790 12,948

476,067.00 359,523 62,708 53,836

103,537.00 37,355 12,232 53,950 579,604.00



		TOTAL D&C COSTS >>>	\$	1,817,284.00	¢	3,002,470.00	¢	4,819,754
		I U I AL IN I ANGIBLE D&C CUSIS >>>	\$	1,341,217.00	Ф	2,898,933.00	Ф	4,240,150
	040.070	TOTAL INTANGIBLE D&C COSTS >>>	\$\$	-	э \$,	э \$	- / -
	840.145 840.070	ICC - PERFORATING/WIRELINE SERV	\$	-	\$ \$	192,170 226,590		192,1
	840.130		\$	-	\$,	\$	4,8
	840.107		\$	-	\$	6,099		6,0
	840.108		\$	-	\$	1,295		1,
	840.055		\$	-	\$	223,894		223,
	840.025	ICC - ROAD, LOCATIONS	\$	-	\$	1,241		1,
	840.090	ICC - EQUPMENT RENTALS SURFACE	\$	-	\$	118,906		118,
	840.071	ICC - WATER TRANSFER	\$	-	\$	21,580		21,
	840.175		\$	-	\$	3,884	\$	3,
	840.156	ICC - STIMULATION	\$	-	\$	728,325	\$	728,
	840.180	ICC - OVERHEAD	\$	-	\$	6,417	\$	6
	840.120	ICC - CONTRACT LABOR	\$	-	\$	11,276	\$	11,
	840.125	ICC - EQUPMENT RENTALS	\$	-	\$	16,994	\$	16
	840.035	ICC - PUMP DOWN	\$	-	\$	45,102	\$	45
	840.050	ICC - PROPPANT	\$	-	\$	819,366	\$	819
	840.065	ICC - FUEL, POWER	\$	-	\$	221,423	\$	221
	840.166	ICC - ENVIRONMENTAL/SAFETY	\$	-	\$	2,698	\$	2,
	840.177	ICC - CONSULTING SERVICES	\$	-	\$	140,810	\$	140
	840.126	ICC - BITS/TOOLS/PLUGS/STABILIZERS	\$	-	\$	19,422	\$	19
	840.091	ICC - MANCAMP	\$	-	\$	18,570	\$	18
	840.160	ICC - WELL TESTING	\$	-	\$	67,977	\$	67
tangible Comp	letion		\$	-	\$	2,898,933.00	\$	2,898,93
	830.050	IDC - MOUSE/RATHOLE/CONDUCT PIPE	\$	25,414		-	\$	25
	830.100	IDC - CEMENT SERV/FLOAT EQUIP	\$,	\$	-	\$	15
	830.215	IDC - MUD - BRINE	\$	13,017		-	\$	13
	830.185	IDC - WELL CONTROL INSURANCE	\$,	\$	-	\$	10
	830.025	IDC - ROAD, LOCATIONS	\$	74.573	\$	-	\$	74
	830.115	IDC - COMPANY LABOR	\$	4,800	\$	-	\$	4
	830.140	IDC - MUD AUXILLARY	\$	10,360	\$	-	\$ \$	10

This Authority For Expenditure is based on cost estimates. Billing will reflect your proportionate share of the actual invoice costs.

	TANGIBLE FACILITY COSTS			Total
Tangible Facilities		\$	458,280.00	\$ 458,280.00
865.010	TFC - ELECTRICAL OH/TRANSFORMERS	\$	8,571	\$ 8,57
865.040	TFC - CONTAINMENT	\$	4,286	\$ 4,28
865.045	TFC - PUMP/SUPPLIES	\$	16,200	\$ 16,20
865.020	TFC - METERING EQUPMENT	\$	21,907	\$ 21,90
865.030	TFC - TANKS	\$	46,346	\$ 46,34
865.005	TFC - VESSELS	\$	190,854	\$ 190,85
865.070	TFC - AIR COMPRESSION	\$	5,014	\$ 5,01
865.025	TFC - LACT UNIT	\$	25,733	\$ 25,73
865.075	TFC - INSTRUMENT/ELECT PANELS	\$	9,890	\$ 9,89
865.200	TFC - CONTINGENCY	\$	30,929	\$ 30,92
865.065	TFC - FLARE/COMBUSTOR	\$	5,323	\$ 5,32



	865.035	TFC - ELECTICAL FACILITY	\$ 28,774	\$ 28,774
	865.055	TFC - FLOWLINES	\$ 12,150	\$ 12,150
	865.015	TFC - CONNECTIONS/FITTINGS/SUPPLIES	\$ 52,303	\$ 52,303
	•	TOTAL TANGIBLE FACILITY COSTS >>>	\$ 458,280.00	\$ 458,280.00
		INTANGIBLE FACILITY COSTS	Facility	Total
Intangible Facilitie	s		\$ 206,717.00	\$ 206,717.00
	845.065	IFC - CONTRACT LABOR-COMMISSIONING	\$ 10,857	\$ 10,857
	845.030	IFC - CONTRACT LABOR AUTOMATION	\$ 36,288	\$ 36,288
	845.055	IFC - MISC INTANGIBLE FAC COSTS	\$ 11,429	\$ 11,429
	845.050	IFC - TRANSPORTATION/TRUCKING	\$ 15,493	\$ 15,493
	845.035	IFC - CONTR LABOR ENGINEER/TECHNICAL	\$ 7,143	\$ 7,143
	845.020	IFC - ENVIRONMENTAL	\$ 2,143	\$ 2,143
	845.040	IFC - CONTRACT LABOR CIVIL/MECHANICAL	\$ 105,714	\$ 105,714
	845.025	IFC - CONTRACT LABOR PIPELINE	\$ 17,650	\$ 17,650
	•	TOTAL INTANGIBLE FACILITY COSTS >>>	\$ 206,717.00	\$ 206,717.00
		TOTAL FACILITY COSTS >>>	\$ 664,997.00	\$ 664,997.00

This Authority For Expenditure is based on cost estimates. Billing will reflect your proportionate share of the actual invoice costs.

WI Owner:		Date:		
Approved By:		Title:		
Printed Name:				
	We elect to carry our own well control insurance:		Yes / No	(circle one)
	We elect to take our proportionate share of non-		Yes / No	(circle one)

consenting interest:

10088D

NM

850.025

850.015

850.145

860.145

Authority for Expenditure

D&C AFE#: Facilities AFE#:
Lease:
Well Name:
County:
State:
SHL:
BHL:

Tangible Drilling

Tangible Completion

10088F		
Krauss 22 103H Eddy NM		

18S-26E-22; 1679 FSL, 100 FEL 18S-26E-22; 1679 FSL, 100 FWL

Date: Dec 1, 2022	
Target:	

Project MD/TVD: Lateral Length:

Paddock 8600 / 3000 4,900

Completion

\$

\$

\$

\$

\$

\$

Total

476,067.00

359,523

62,708

53,836

12,232

103,537.00

\$

\$

\$

\$

\$

103,537.00

12,232 \$

COMPLETIONS: \$3, FACILITIES: \$6	Total 817,284.00 002,470.00 664,997.00 184,751.00	
TANGIBLE D&C COSTS		Dry Hole
	\$	476,067.00
TDC - PRODUCTION CASING	\$	359,523
TDC - SURFACE CASING	\$	62,708
TDC - WELLHEAD EQUIPMENT	\$	53,836
	\$	-
TCC - WELLHEAD EQUIPMENT	\$	-
TCC - PRODUCTION TUBING	\$	-

	860.140	TCC - PRODUCTION TUBING	\$		\$ 37,355	\$ 37,355
	860.166	TCC - ARTIFICIAL LIFT	\$	5 -	\$ 53,950	\$ 53,950
	а 	TOTAL TANGIBLE D&C COSTS >>>	\$	6 476,067.00	\$ 103,537.00	\$ 579,604.00
		INTANGIBLE D&C COSTS		Dry Hole	Completion	Total
Intangible Drilling			\$	5 1,341,217.00	\$	\$ 1,341,217.00
	830.105	IDC - TRANSPORTATION, TRUCKING	\$	12,948	\$-	\$ 12,948
	830.055	IDC - DIRECTNL DRILLING & SURVEY	\$	5 133,254	\$-	\$ 133,254
	830.050	IDC - MOUSE/RATHOLE/CONDUCT PIPE	4	25,414	\$-	\$ 25,414
	830.080	IDC - MUD LOGGING	\$	5 10,360	\$-	\$ 10,360
	830.215	IDC - MUD - BRINE	\$	\$ 13,017	\$-	\$ 13,017
	830.155	IDC - DISPOSAL	\$	\$ 43,160	\$ -	\$ 43,160
	830.060	IDC - BITS, TOOLS, STABILIZERS	\$	\$ 44,239	\$-	\$ 44,239
	830.115	IDC - COMPANY LABOR	\$	\$ 4,800	\$ -	\$ 4,800
	830.035	IDC - MOBILIZATION/DEMOBILIZATN	\$	85,781	\$-	\$ 85,781
	830.075	IDC - MUD & CHEMICALS	\$	\$ 43,107	\$-	\$ 43,107
	830.210	IDC - ROUSTABOUTS	\$	6,872	\$-	\$ 6,872
	830.185	IDC - WELL CONTROL INSURANCE	\$	\$ 10,790	\$-	\$ 10,790
	830.010	IDC - PERMITS,LICENSES,ETC	\$	\$ 2,158	\$-	\$ 2,158
	830.130	IDC - MANCAMP	\$	\$ 30,775	\$-	\$ 30,775
	830.125	IDC - EQUPMENT RENTALS	\$	\$ 45,935	\$-	\$ 45,935
	830.040	IDC - DAYWORK CONTRACT	\$	\$ 250,297	\$-	\$ 250,297
	830.140	IDC - MUD AUXILLARY	\$	5 19,662	\$-	\$ 19,662
	830.065	IDC - FUEL, POWER	\$	\$ 54,293	\$-	\$ 54,293
	830.180	IDC - OVERHEAD	\$	\$ 2,751	\$-	\$ 2,751
	830.135	IDC - SOLIDS CONTROL	\$	\$ 41,111	\$-	\$ 41,111
	830.175	IDC - SUPERVISION	\$	65,064	\$-	\$ 65,064
	830.190	IDC - LEGAL, TITLE SERVICES	\$	\$ 43,160	\$-	\$ 43,160
	830.020	IDC - STAKING & SURVEYING	\$	\$ 10,790	\$-	\$ 10,790
ĺ	830.145	IDC - CEMENT	\$	86,442	\$-	\$ 86,442

19707 West IH 10, Suite 201, San Antonio, TX 78257 Tel. 210-585-3316 www.silverbackexp.com



		TOTAL D&C COSTS >>>	\$	1,817,284.00	\$	3,002,470.00	\$	4,819,754.
			 	1,541,217.00	Ŷ	2,030,333.00	Ψ	4,240,130.
	040.100	TOTAL INTANGIBLE D&C COSTS >>>	\$	1,341,217.00	э \$,	» 	4,240,150.
	840.055 840.166	ICC - CHEMICALS	\$	-	\$	223,894 2,698		223,8
	840.091		\$	-	\$		\$	18,5
	840.145		\$	-	\$,	\$	192,1
	840.035		\$	-	\$		\$	45,
	840.107		\$	-	\$	6,099	· · · · · ·	6,
	840.090	ICC - EQUPMENT RENTALS SURFACE	\$	-	\$	118,906		118,
	840.070		\$	-	\$,	\$	226,
	840.156		\$	-	\$	728,325		728
	840.108	ICC - TRANSPORTATION	\$	-	\$	1,295		1
	840.175		\$	-	\$	3,884		3
	840.130	ICC - COMPLETION RIG	\$	-	\$	4,894	\$	4
	840.050	ICC - PROPPANT	\$	-	\$	819,366	\$	819
	840.125	ICC - EQUPMENT RENTALS	\$	-	\$	16,994	\$	16
	840.071	ICC - WATER TRANSFER	\$	-	\$	21,580	\$	21
	840.180	ICC - OVERHEAD	\$	-	\$	6,417	\$	6
	840.160	ICC - WELL TESTING	\$	-	\$	67,977	\$	67
	840.126	ICC - BITS/TOOLS/PLUGS/STABILIZERS	\$	-	\$	19,422	\$	19
	840.025	ICC - ROAD, LOCATIONS	\$	-	\$	1,241	\$	1
	840.120	ICC - CONTRACT LABOR	\$	-	\$	11,276	\$	11
	840.177	ICC - CONSULTING SERVICES	\$	-	\$	140,810	\$	140
	840.065	ICC - FUEL, POWER	\$	-	\$	221,423	\$	221
angible Comple	etion		\$	-	\$	2,898,933.00	\$	2,898,93
	830.110	IDC - CASING CREW & EQPT	\$	23,199	\$	-	\$	23
	830.120	IDC - CONTRACT LABOR	\$	27,838	\$	-	\$	27
	830.205	IDC - SAFETY & ENVIRONMENTAL	\$	7,054	\$	-	\$	7
	830.070	IDC - DRILL WATER	\$	45,589	\$	-	\$	45
	830.025	IDC - ROAD, LOCATIONS	\$	74,573	\$	-	\$	74
	830.170	IDC - INSPECTIONS	\$	18,343	\$	-	\$	18
	830.030	IDC - DAMAGES/ROW	\$	43,160	\$	-	\$	43

This Authority For Expenditure is based on cost estimates. Billing will reflect your proportionate share of the actual invoice costs.

	TANGIBLE FACILITY COSTS			Facility	Total
Tangible Facilities				\$ 458,280.00	\$ 458,280.00
	865.045	TFC - PUMP/SUPPLIES		\$ 16,200	\$ 16,200
	865.025	TFC - LACT UNIT		\$ 25,733	\$ 25,733
	865.200	TFC - CONTINGENCY		\$ 30,929	\$ 30,929
	865.070	TFC - AIR COMPRESSION		\$ 5,014	\$ 5,014
	865.075	TFC - INSTRUMENT/ELECT PANELS		\$ 9,890	\$ 9,890
	865.020	TFC - METERING EQUPMENT		\$ 21,907	\$ 21,907
	865.005	TFC - VESSELS		\$ 190,854	\$ 190,854
	865.010	TFC - ELECTRICAL OH/TRANSFORMERS		\$ 8,571	\$ 8,571
	865.055	TFC - FLOWLINES		\$ 12,150	\$ 12,150
	865.030	TFC - TANKS		\$ 46,346	\$ 46,346
	865.035	TFC - ELECTICAL FACILITY		\$ 28,774	\$ 28,774

19707 West IH 10, Suite 201, San Antonio, TX 78257 Tel. 210-585-3316 www.silverbackexp.com



	865.065	TFC - FLARE/COMBUSTOR	\$	5,323	\$ 5,323
	865.015	TFC - CONNECTIONS/FITTINGS/SUPPLIES	\$	52,303	\$ 52,303
	865.040	TFC - CONTAINMENT	\$	4,286	\$ 4,286
	•	TOTAL TANGIBLE FACILITY COSTS >>>	\$	458,280.00	\$ 458,280.00
			·		
	-1	INTANGIBLE FACILITY COSTS		Facility	 Total
Intangible Facilities	s		\$	206,717.00	\$ 206,717.00
	845.050	IFC - TRANSPORTATION/TRUCKING	\$	15,493	\$ 15,493
	845.055	IFC - MISC INTANGIBLE FAC COSTS	\$	11,429	\$ 11,429
	845.025	IFC - CONTRACT LABOR PIPELINE	\$	17,650	\$ 17,650
	845.035	IFC - CONTR LABOR ENGINEER/TECHNICAL	\$	7,143	\$ 7,143
	845.040	IFC - CONTRACT LABOR CIVIL/MECHANICAL	\$	105,714	\$ 105,714
	845.020	IFC - ENVIRONMENTAL	\$	2,143	\$ 2,143
	845.030	IFC - CONTRACT LABOR AUTOMATION	\$	36,288	\$ 36,288
	845.065	IFC - CONTRACT LABOR-COMMISSIONING	\$	10,857	\$ 10,857
		TOTAL INTANGIBLE FACILITY COSTS >>>	\$	206,717.00	\$ 206,717.00
	*				
	-	TOTAL FACILITY COSTS >>>	\$	664,997.00	\$ 664,997.00

This Authority For Expenditure is based on cost estimates. Billing will reflect your proportionate share of the actual invoice costs.

WI Owner:		Date:		
Approved By:		Title:		
Printed Name:		-		
	We elect to carry our own well control insurance:		Yes / No	(circle one)
	We elect to take our proportionate share of non-		Yes / No	(circle one)

consenting interest:

Authority for Expenditure

DRILLING:

Total

\$1,817,284.00

D&C AFE#: Facilities AFE#:
Lease:
Well Name:
County:

State: SHL:

BHL:

10112D 10112F

Krauss 22 104H Eddy NM 18S-26E-22; 2288 FSL, 100 FEL 18S-26E-22; 2288 FSL, 100 FWL

Date: Nov 29, 2022
Target:
Project MD/TVD:
Lateral Length:

Paddock 8600 / 3000 4,900

		DRILLING: COMPLETIONS: FACILITIES:	\$1,817,284.00 \$3,002,470.00 \$664,997.00						
		COMPLETED WELL COST:	5,484,751.00	= 1		r			
	TANGIBLE D&C COSTS				Dry Hole		Completion		Total
Tangible Drilling				\$,		-	\$	476,067.00
	850.145	TDC - WELLHEAD EQUIPMENT	_	\$	53,836		-	\$	53,836
	850.025	TDC - PRODUCTION CASING		\$	359,523	\$	-	\$	359,523
	850.015	TDC - SURFACE CASING		\$	62,708	\$	-	\$	62,708
Tangible Comple	etion		_	\$	-	\$	103,537.00	\$	103,537.00
	860.145	TCC - WELLHEAD EQUIPMENT		\$	-	\$	12,232	\$	12,232
	860.166	TCC - ARTIFICIAL LIFT	_	\$	-	\$	53,950	\$	53,950
	860.140	TCC - PRODUCTION TUBING	_	\$	-	\$	37,355	\$	37,355
		TOTAL TANGIBLE D&C COSTS >>>		\$	476,067.00	\$	103,537.00	\$	579,604.00
		INTANGIBLE D&C COSTS		<u> </u>	Dry Hole		Completion		Total
Intangible Drillin	g			\$	1,341,217.00	\$	-	\$	1,341,217.00
	830.140	IDC - MUD AUXILLARY		\$	19,662	\$	-	\$	19,662
	830.065	IDC - FUEL, POWER	-	\$	54,293	\$	-	\$	54,293
	830.190	IDC - LEGAL, TITLE SERVICES	_	\$	43,160	\$	-	\$	43,160
	830.125	IDC - EQUPMENT RENTALS		\$	45,935	\$	-	\$	45,935
	830.035	IDC - MOBILIZATION/DEMOBILIZATN		\$	85,781	\$	-	\$	85,781
	830.115	IDC - COMPANY LABOR		\$	4,800	\$	-	\$	4,800
	830.055	IDC - DIRECTNL DRILLING & SURVEY		\$	133,254	\$	-	\$	133,254
	830.145	IDC - CEMENT		\$	86,442	\$	-	\$	86,442
	830.135	IDC - SOLIDS CONTROL		\$	41,111	\$	-	\$	41,111
	830.060	IDC - BITS, TOOLS, STABILIZERS		\$	44,239	\$	-	\$	44,239
	830.110	IDC - CASING CREW & EQPT		\$	23,199	\$	-	\$	23,199
	830.175	IDC - SUPERVISION		\$	65,064	\$	-	\$	65,064
	830.020	IDC - STAKING & SURVEYING		\$	10,790	\$	-	\$	10,790
	830.070	IDC - DRILL WATER		\$	45,589	\$	-	\$	45,589
	830.215	IDC - MUD - BRINE	-	\$	13,017	\$	-	\$	13,017
	830.180	IDC - OVERHEAD	_	\$	2,751	\$	-	\$	2,751
	830.155	IDC - DISPOSAL		\$	43,160	\$	-	\$	43,160
	830.075	IDC - MUD & CHEMICALS	_	\$	43,107	\$	-	\$	43,107
	830.025	IDC - ROAD, LOCATIONS		\$	74,573	\$	-	\$	74,573
	830.010	IDC - PERMITS,LICENSES,ETC	_	\$	2,158	\$	-	\$	2,158
	830.210	IDC - ROUSTABOUTS	-	\$	6,872	\$	-	\$	6,872
	830.170	IDC - INSPECTIONS	-	\$	18,343	\$	-	\$	18,343
	830.130	IDC - MANCAMP	_	\$	30,775	\$	-	\$	30,775
						<u> </u>		——	

\$

25,414

\$

830.050

IDC - MOUSE/RATHOLE/CONDUCT PIPE

\$

25,414



250,29	\$ -	\$ 250,297	\$ IDC - DAYWORK CONTRACT	830.040
27,83	\$ -	\$ 27,838	\$ IDC - CONTRACT LABOR	830.120
12,94	\$ -	\$ 12,948	\$ IDC - TRANSPORTATION, TRUCKING	830.105
10,30	\$ -	\$ 10,360	\$ IDC - MUD LOGGING	830.080
15,2	\$ -	\$ 15,281	\$ IDC - CEMENT SERV/FLOAT EQUIP	830.100
7,0	\$ -	\$ 7,054	\$ IDC - SAFETY & ENVIRONMENTAL	830.205
43,1	\$ -	\$ 43,160	\$ IDC - DAMAGES/ROW	830.030
10,7	\$ -	\$ 10,790	\$ IDC - WELL CONTROL INSURANCE	830.185
2,898,933.	\$ 2,898,933.00	\$ -	\$ -	pletion
16,9	\$ 16,994	\$ -	\$ ICC - EQUPMENT RENTALS	840.125
6,0	\$ 6,099	\$ -	\$ ICC - SALTWATER DISPOSAL	840.107
221,4	\$ 221,423	\$ -	\$ ICC - FUEL, POWER	840.065
19,4	\$ 19,422	\$ -	\$ ICC - BITS/TOOLS/PLUGS/STABILIZERS	840.126
18,5	\$ 18,570	\$ -	\$ ICC - MANCAMP	840.091
67,9	\$ 67,977	\$ -	\$ ICC - WELL TESTING	840.160
728,3	\$ 728,325	\$ -	\$ ICC - STIMULATION	840.156
11,2	\$ 11,276	\$ -	\$ ICC - CONTRACT LABOR	840.120
223,8	\$ 223,894	\$ -	\$ ICC - CHEMICALS	840.055
2,6	\$ 2,698	\$ -	\$ ICC - ENVIRONMENTAL/SAFETY	840.166
226,5	\$ 226,590	\$ -	\$ ICC - DRILL WATER	840.070
140,8	\$ 140,810	\$ -	\$ ICC - CONSULTING SERVICES	840.177
3,8	\$ 3,884	\$ -	\$ ICC - SUPERVISION	840.175
6,4	\$ 6,417	\$ -	\$ ICC - OVERHEAD	840.180
1,2	\$ 1,241	\$ -	\$ ICC - ROAD, LOCATIONS	840.025
45,1	\$ 45,102	\$ -	\$ ICC - PUMP DOWN	840.035
21,5	\$ 21,580	\$ -	\$ ICC - WATER TRANSFER	840.071
118,9	\$ 118,906	\$ -	\$ ICC - EQUPMENT RENTALS SURFACE	840.090
192,1	\$ 192,170	\$ -	\$ ICC - PERFORATING/WIRELINE SERV	840.145
1,2	\$ 1,295	\$ -	\$ ICC - TRANSPORTATION	840.108
819,3	\$ 819,366	\$ -	\$ ICC - PROPPANT	840.050
4,8	\$ 4,894	\$ -	\$ ICC - COMPLETION RIG	840.130
4,240,150	\$ 2,898,933.00	\$ 1,341,217.00	\$ TOTAL INTANGIBLE D&C COSTS >>>	- ·

This Authority For Expenditure is based on cost estimates. Billing will reflect your proportionate share of the actual invoice costs.

	TANGIBLE FACILITY COSTS			Facility	Total
Tangible Facilities			\$	458,280.00	\$ 458,280.00
	865.005	TFC - VESSELS	\$	190,854	\$ 190,854
	865.015	TFC - CONNECTIONS/FITTINGS/SUPPLIES	\$	52,303	\$ 52,303
	865.200	TFC - CONTINGENCY	\$	30,929	\$ 30,929
	865.055	TFC - FLOWLINES	\$	12,150	\$ 12,150
	865.075	TFC - INSTRUMENT/ELECT PANELS	\$	9,890	\$ 9,890
	865.035	TFC - ELECTICAL FACILITY	\$	28,774	\$ 28,774
	865.020	TFC - METERING EQUPMENT	\$	21,907	\$ 21,907
	865.065	TFC - FLARE/COMBUSTOR	\$	5,323	\$ 5,323
	865.045	TFC - PUMP/SUPPLIES	\$	16,200	\$ 16,200
	865.030	TFC - TANKS	\$	46,346	\$ 46,346
	865.010	TFC - ELECTRICAL OH/TRANSFORMERS	\$	8,571	\$ 8,571

19707 West IH 10, Suite 201, San Antonio, TX 78257 Tel. 210-585-3316 www.silverbackexp.com



	865.040	TFC - CONTAINMENT	\$ 4,286	\$	4,286
	865.070	TFC - AIR COMPRESSION	\$ 5,014	\$	5,014
	865.025	TFC - LACT UNIT	\$ 25,733	\$	25,733
		TOTAL TANGIBLE FACILITY COSTS >>>	\$ 458,280.00	\$	458,280.00
		INTANGIBLE FACILITY COSTS	Facility		Total
Intangible Facilitie	s		\$ 206,717.00	\$	206,717.00
	845.035	IFC - CONTR LABOR ENGINEER/TECHNICAL	\$ 7,143	\$	7,143
	845.020	IFC - ENVIRONMENTAL	\$ 2,143	\$	2,143
	845.025	IFC - CONTRACT LABOR PIPELINE	\$ 17,650	\$	17,650
	845.040	IFC - CONTRACT LABOR CIVIL/MECHANICAL	\$ 105,714	\$	105,714
	845.065	IFC - CONTRACT LABOR-COMMISSIONING	\$ 10,857	\$	10,857
	845.055	IFC - MISC INTANGIBLE FAC COSTS	\$ 11,429	\$	11,429
	845.030	IFC - CONTRACT LABOR AUTOMATION	\$ 36,288	\$	36,288
	845.050	IFC - TRANSPORTATION/TRUCKING	\$ 15,493	\$	15,493
		TOTAL INTANGIBLE FACILITY COSTS >>>	\$ 206,717.00	\$	206,717.00
				•	
	-	TOTAL FACILITY COSTS >>>	\$ 664,997.00	\$	664,997.00

This Authority For Expenditure is based on cost estimates. Billing will reflect your proportionate share of the actual invoice costs.

WI Owner:		Date:		
Approved By:		Title:		
Printed Name:		-		
	We elect to carry our own well control insurance:		Yes / No	(circle one)
	We elect to take our proportionate share of non-		Yes / No	(circle one)

19707 West IH 10, Suite 201, San Antonio, TX 78257

consenting interest:

Chronology of Contact with Non-Op Working Interests

(Silverback – 74% Interest)

Oxy Y-1 USA (~19% interest)

12/2/2022 – Mailed out well proposals

- 12/20/2022 Discussed well proposal and Oxy's WI
- 12/22/2022 Mailed out subsequent well proposals to re-adjust intervals being targeted

1/18/2023 - Had conversation with Alissa Payne (Land Negotiator at Oxy) on their interest in participating. They informed that they were not going to elect at this time and will wait until they get their elections under the force pooling order.

ConocoPhillips/Concho (~5% Interest)

12/2/2022 - Mailed out well proposals

- 12/22/2022 Mailed out subsequent well proposals to re-adjust intervals being targeted
- 1/13/2023 Introductory Email to Baylor Mitchell and to address any questions
- 1/16/2023 Follow-up email
- 1/19/2023 Received email Concho/Conoco that they are looking into proposal
- 1/25/2023 Email received that Concho/Conoco requesting a continuance for 30 days
- 1/25/2023 Email sent that Silverback would like to continue forward with February 2nd date
- 1//26/2023 Per discussion with Concho JOA advanced
- 1/26/2023 -Per discussion with Conoco/Concho Adavanced ownership
- 1/26/2023 Concho advances letter agreement
- 1/30/2023 Silverback requests lease form Concho/Conoco would like to use
- 1/30/2023 Concho/Conoco Follow up
- 1/30/2023 Silverback responds with requested changes to letter agreement
- 1/30/2023 Concho/Conoco responds with request to ask for a continuance
- 1/31/2023 Silverback responds to see if agreement can be reached so there isn't a continuance
- 2/1/2023 Silverback responds to questions regarding the letter agreement



- 2/6/2023 Silverback follows up on
- 2/6/2023 Concho/Conoco responds
- 2/8/2023 Sillverback request lease
- 2/8/2023 Lease is sent over
- 2/13/2023 Silverback responds back
- 2/13/2023 JOA issues worked out
- 2/14/2023 Signed letter atter agreement

Estate of Chester Russell (Deceased) [Less than 1% Interest]

- 10/31/2023 Made phone contact with who we have identified as descendant / heir of estate.
- 11/28/2023 Mailed out Well Proposal Packets
- 12/11/2023 Attempted to make phone contact again

Michael C Currier and Missi Currier Barton, as Joint Tenants [Less than 1% Interest]

- 10/26/2023 Phone contact
- 11/1/2023 Phone contact and explained leasing proposal
- 11/28/23 Mailed out Well Proposal Packets
- 12/11/2023 Emailed to follow up on leasing proposal
- 12/21/2023 Phone contact, left voicemail
- 12/22/2023 Phone contact, finalizing leasing documents

AmeriPermian Holdings, LLC [Less than 1% Interest]

- 10/26/23 Called and left VM.
- 11.2.23 Called and spoke with owner of the LLC
- 11/28/23 Mailed out Well Proposal Packets
- 11/14/23 Followed up via email.
- 12/8/23 Followed up via email.
- 12/13/23 Called and left VM.
- 12/18/23 Called and left VM.
- 12/22/23 Followed up via email.

<u>Wells Fargo National Bank, Successor Trustee of the Blanche Widaman Trust dated September 27, 1961 [Less than 1% Interest]</u>

10/26/23 - Called and made contact with Bank Admin, said information would be relayed to appropriate person

- 11/1/23 Called and unable to leave VM.
- 11/2/23 Called and unable to leave VM.
- 11/28/23 Mailed out Well Proposal Packets

12/11/23 - Still trying to get in direct contact with someone. Got contact info for Paul Midkiff. Left him a VM.

- 12/12/23 Got new contact person, sent her an email with an offer letter and GMA/NMA.
- 12/14/23 Exchanged emails
- 12/22/23 Followed up via email.

Keith U McCrary [Less than 1% Interest]

- 10/26/2023 Called and left VM
- 10/30/2023 Made contact and explained the proposal
- 11/28/2023 Mailed out Well Proposal Packets
- 12/11/2023 Called and left VM

Barbara Schaffer [Less than 1% Interest]

- 10/26/2023 Called and left VM
- 10/31/2023 Spoke on the phone and explained the proposal
- 11/2/2023 Spoke on the phone
- 11/28/2023 Mailed out Well Proposal Packets
- 12/11/2023 Spoke on the phone to finalize documents

TAB 3

- Exhibit E: Self-Affirmed Statement of Nathaniel Gilbertson, Geologist
- Exhibit B: Self-Affirmed Statement of Nathaniel Gilbertson, Case No. 23315
- Exhibit B-1: Base Map
- Exhibit B-2: Subsea Structure map
- Exhibit B-3: Structural Cross Section Map
- Exhibit B-4: Gun Barrel View
- Exhibit B-5: Lateral Wellbore Trajectory Schematic
- Exhibit B-Supplement for Case No. 23315
- Exhibit B-6: Existing Wellbores

STATE OF NEW MEXICO ENERGY, MINERALS AND NATURAL RESOURCES DEPARTMENT OIL CONSERVATION DIVISION

APPLICATION OF SILVERBACK OPERATING II, LLC, TO REOPEN CASE NO. 23315 AND AMEND ORDER NO. R-22655 FOR A COMPULSORY POOLING, EDDY COUNTY, NEW MEXICO

Case No. 24082 Re-open Case No. 23315

APPLICATION OF SILVERBACK OPERATING II, LLC, TO REOPEN CASE NO. 23316 AND AMEND ORDER NO. R-22671 FOR A COMPULSORY POOLING, EDDY COUNTY, NEW MEXICO

Case No. 24083 Re-open Case No. 23316

SELF-AFFIRMED STATEMENT OF NATHANIEL GILBERTSON

Nathaniel Gilbertson, of lawful age and being first duly sworn, declares as follows:

1. My name is Nathaniel Gilbertson, and I am employed by Silverback Operating II,

LLC ("Silverback") as a petroleum geologist.

2.

I have previously testified before the Oil Conservation Division ("Division") as an

expert witness in petroleum geology. My credentials have been made a matter of record and I have been recognized by the Division as an expert witness.

3. I am familiar with the applications filed by Silverback in these consolidated cases, and I have conducted a geologic study of the Yeso formation underlying the subject area.

4. The Geology Exhibits that were filed in Case Nos. 23315 and 23316 have not changed, are still relevant to, and accurately represent the geology of the Subject Lands in Case Nos. 24082 and 24083. My Self-Affirmed Statements along with Geology Exhibits from Case Nos. 23315 and 23316 are attached hereto with their corresponding exhibits, Exhibits B through B-6.

[Signature page follows]

1

Signature page of Self-Affirmed Statement of Nathaniel Gilbertson:

I understand that this Self-Affirmed Statement will be used as written testimony before the Division in Case No. 24082 and 24083 and affirm that my testimony herein is true and correct, to the best of my knowledge and belief and made under penalty of perjury under the laws of the State of New Mexico.

Nathaniel Gilbertson

12 (29 / 2023 Date Signed

STATE OF NEW MEXICO ENERGY, MINERALS AND NATURAL RESOURCES DEPARTMENT OIL CONSERVATION DIVISION

APPLICATION OF SILVERBACK OPERATING II, LLC, FOR A HORIZONTAL SPACING UNIT AND COMPULSORY POOLING, EDDY COUNTY, NEW MEXICO

Case No. 23315

SELF-AFFIRMED STATEMENT OF NATHANIEL GILBERTSON

Nathaniel Gilbertson, of lawful age and being first duly sworn, declares as follows:

1. My name is Nathaniel Gilbertson, and I am employed by Silverback Operating II, LLC ("Silverback") as a petroleum geologist.

2. I have previously testified before the Oil Conservation Division ("Division") as an expert witness in petroleum geology. My credentials have been made a matter of record and I have been recognized by the Division as an expert witness.

3. I am familiar with the applications filed by Silverback in these consolidated cases, and I have conducted a geologic study of the Yeso formation underlying the subject area.

 The initial targets for Silverback's proposed Krauss wells in Section 22 of T18S-R26E are intervals within the Yeso formation.

5. **Silverback Exhibit B-1** is a base map that shows the location of the proposed horizontal well spacing unit, the path of the proposed/drilled wellbores and offsetting well bores. Marked on the map is the location of the four wells in Cross Section A-A' of Exhibit B-3. These wells penetrate the targeted interval, are of good quality, and are representative of the geology in the subject area.

6. **Silverback Exhibit B-2** is a subsea structure map of the top of the Glorieta/Yeso with a 25-foot contour interval. The Yeso Formation structure is dipping to the east-southeast. The formation appears consistent across the proposed spacing unit. I do not observe any



faulting, pinchouts, or other geologic impediments to horizontal drilling within the proposed spacing unit. This map also shows line B-B' which is depicted in a gun barrel diagram in Exhibit B-4 and line C-C' which is depicted in a lateral trajectory cross-section in Exhibit B-5.

7. **Silverback Exhibit B-3** is a structural cross-section that I prepared with data from open-hole logs collected over the target formation in the representative wells denoted from A to A' (Exhibit B-1). For each well in the cross-section, the exhibit shows the following logs: gamma ray, deep resistivity, neutron porosity and bulk density. The targeted zone for each well is labeled and marked on the cross-section. The logs in the cross-section demonstrate that the targeted zones are continuous and consistent through the proposed spacing unit.

8. **Silverback Exhibit B-4** is a gun barrel diagram from B to B' illustrating Silverback's intended development in the Yeso formation across the proposed spacing unit. Each proposed or existing well is identified relative to the different intervals within the Yeso formation.

9. Silverback Exhibit B-5 is a West to East lateral trajectory cross-section illustrating Silverback's intended development in the Yeso formation across the proposed spacing unit.

10. In my opinion, the East-West orientation of the proposed wells in the preferred orientation for horizontal well development in this area and is appropriate to efficiently and effectively develop the subject acreage.

11. Based on my geologic study of the area, the targeted interval underlying the proposed spacing unit is suitable for development by horizontal wells and tracts comprising the proposed spacing unit with contribute more or less equally to the production of the wells.

12. The granting of this application is in the best interest of conservation, the prevention of waste and the protection of correlative rights and will avoid the drilling of unnecessary wells.

2

.

13. Silverback Exhibits B-1 through B-5 were either prepared by me or compiled

under my direction and supervision.

14. The foregoing is true to the best of my knowledge and belief.

[Signature page follows]

Signature page of Self-Affirmed Statement of Nathaniel Gilbertson:

I understand that this Self-Affirmed Statement will be used as written testimony before the Division in Case No. 23315 and affirm that my testimony herein is true and correct, to the best of my knowledge and belief and made under penalty of perjury under the laws of the State of New Mexico.

Jati allat

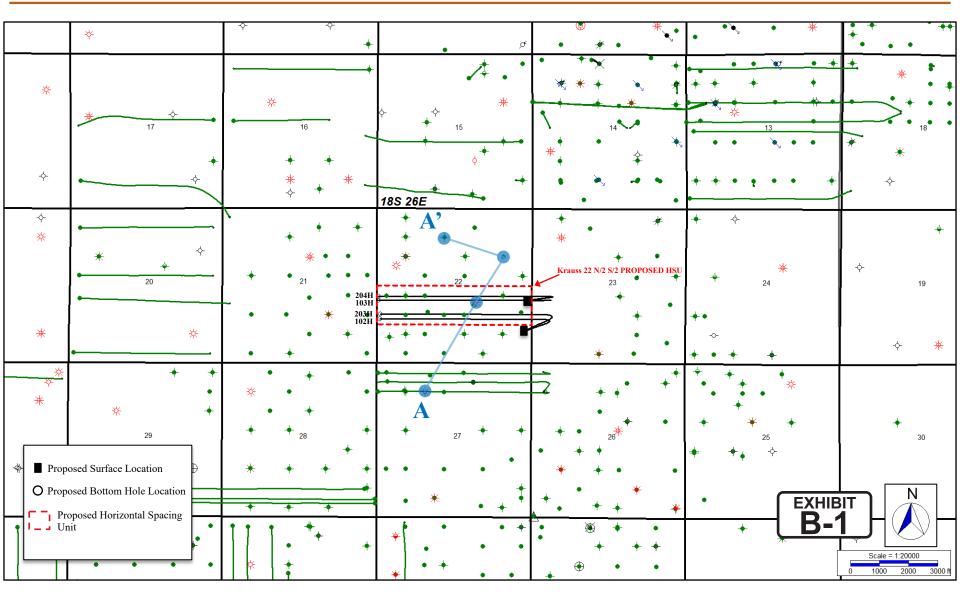
Nathaniel Gilbertson

<u>\/30/2023</u> Date Signed

Received by OCD: 1/9/2024 9:51:02 AM Exhibit B-1: Krauss 22 N/2 S/2 HSU Basemap



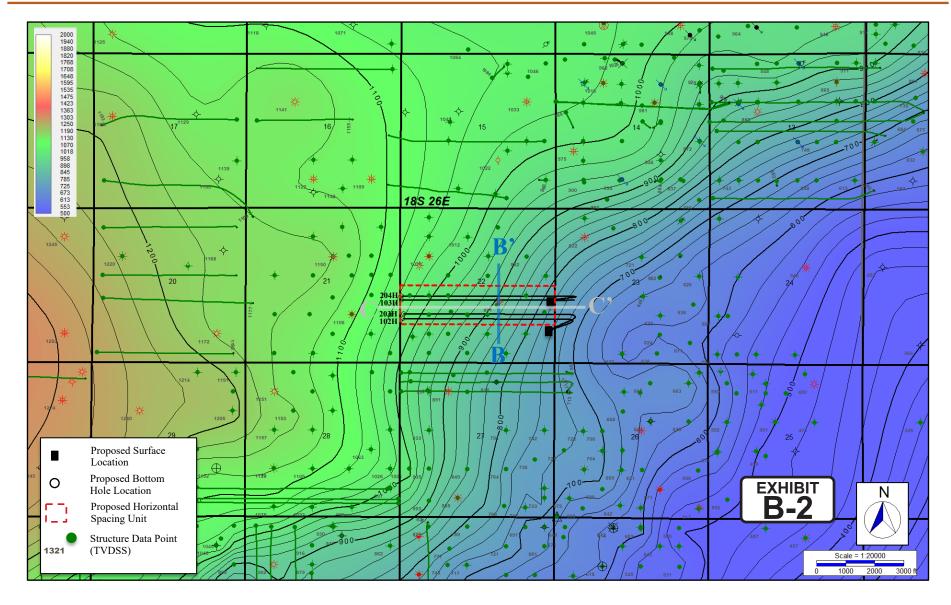
(Case No. 23315)



Received by OCD: 1/9/2024 9:51:02 AM Exhibit B-2: Structure Map: Glorieta (TVDSS)



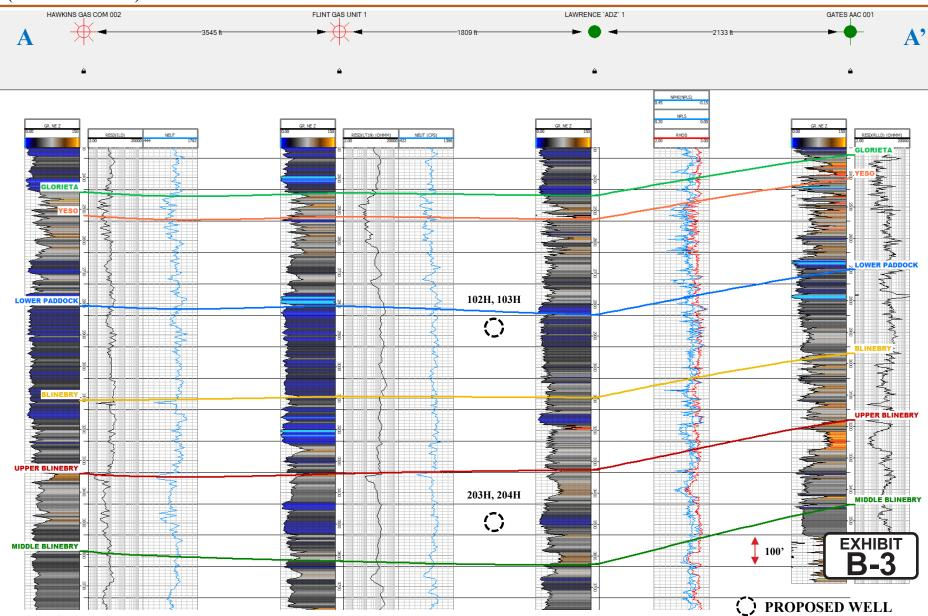
(Case No. 23315)



Received by OCD: 1/9/2024 9:51:02 AM Exhibit B-3: Structural Cross Section A – A' (TVDSS)



(Case No. 23315)

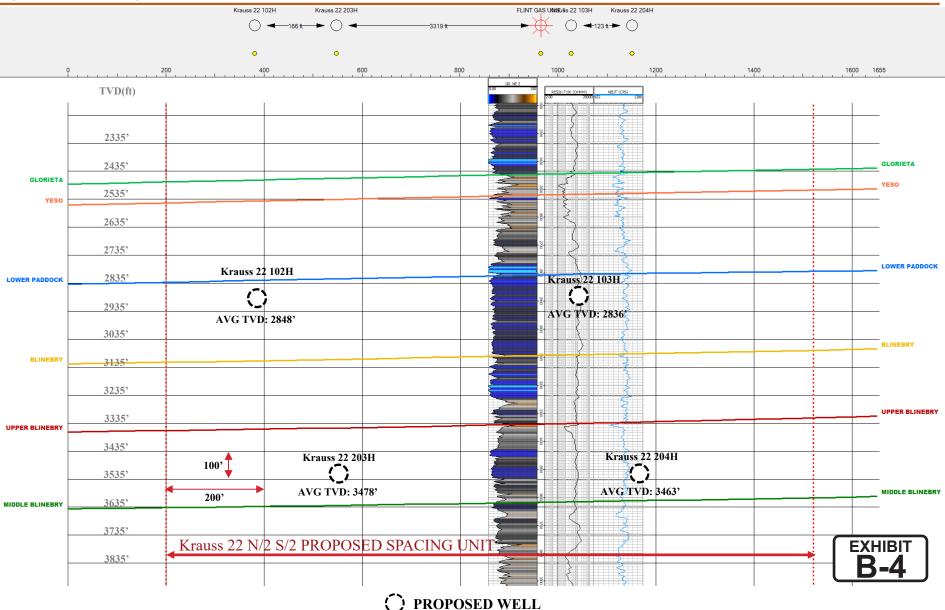


Released to Imaging: 1/9/2024 4:47:07 PM

Received by OCD: 1/9/2024 9:51:02 AM Exhibit B-4: Gun Barrel Diagram B-B' (TVD)



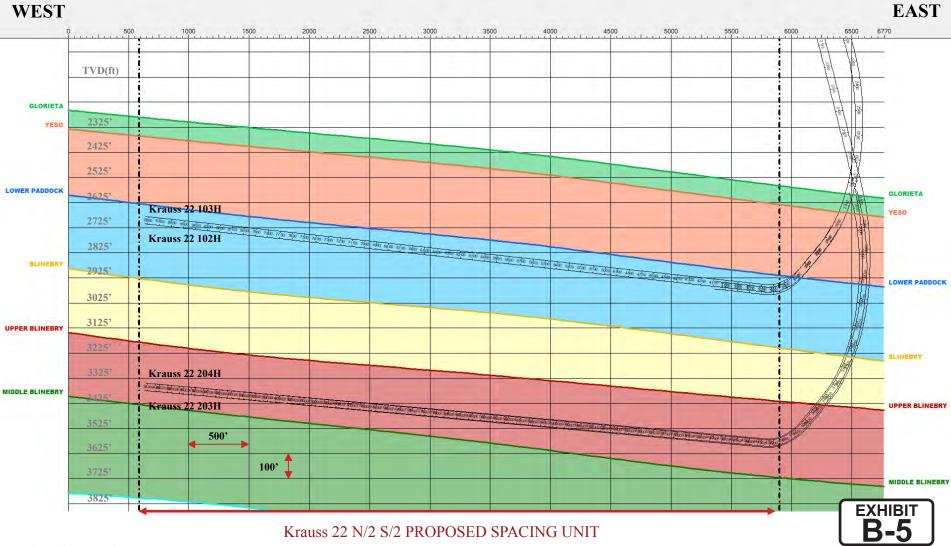
(Case No. 23315)



Received by OCD: 1/9/2024 9:51:02 AM Exhibit B-5: Proposed Well Trajectories C-C' (TVD)



(Case No. 23315)



Released to Imaging: 1/9/2024 4:47:07 PM

STATE OF NEW MEXICO ENERGY, MINERALS AND NATURAL RESOURCES DEPARTMENT OIL CONSERVATION DIVISION

APPLICATION OF SILVERBACK OPERATING II, LLC, FOR A HORIZONTAL SPACING UNIT AND COMPULSORY POOLING, EDDY COUNTY, NEW MEXICO

Case No. 23315

SUPPLEMENTAL SELF-AFFIRMED STATEMENT OF NATHANIEL GILBERTSON

Nathaniel Gilbertson, of lawful age and being first duly sworn, declares as follows:

1. My name is Nathaniel Gilbertson, and I am employed by Silverback Operating II,

LLC ("Silverback") as a petroleum geologist.

2. I am providing this statement, as requested by the Division's technical examiner, to supplement the written testimony that I had provided at the February 16, 2023, hearing in the above-referenced case. This supplemental statement addresses the concerns expressed by the Oil Conservation Division ("Division") regarding any potential risk to existing wells from completion procedures in the Yeso formation as well as concerns regarding any potential that completion fluids might travel through existing wellbores in unpredictable ways.

3. Silverback has procedures in place to assess the risk of damaging existing vertical wells and the risk of existing wellbores acting as conduits for completion fluids to reach the surface during hydraulic fracturing operations. These procedures are reviewed and enhanced continually based on observations and data from on-going operations.

4. Silverback has examined the Division's records for each well in the proposed Horizontal Spacing Unit and reviewed the drilling, completion, recompletion(s) and abandonment of those wellbores. Based on the information recorded with the Division Silverback has estimated the risk of hydraulic fracture fluids communicating with each wellbore and the ability to contain any communication within that wellbore. Based on the risk assessment



1

Silverback has determined necessary pre-operation preparation for each operated wellbore, including, but not limited to, shutting-in producing wells, plugging and abandoning high-risk wellbores, and modifying or skipping completion stages in close proximity to offset wellbores. Operated wells are monitored during hydraulic fracturing operations and design changes, including, but not limited to, reducing pump-rate, ending stages early and removing stages if offset wells exhibit unexpected pressure increases. Silverback personnel visually monitor plugged and abandoned wellbores on reclaimed locations during hydraulic fracturing operations for any potential signs of communication. Silverback provides 30-day notice prior to commencing hydraulic fracturing operations to operators of any wellbore within the proposed Horizontal Spacing Unit.

5. **Silverback Exhibit B-6,** prepared by me or under my supervision and attached hereto, illustrates the existing wellbores within the proposed Horizontal Spacing Unit. The total depth drilled, as reported to the Division, is listed below each well symbol. Wellbores drilled sufficiently deep to penetrate the top of the Yeso Formation are noted with a red box around the well symbol.

6. With one exception, all active and non-active wells contained within the proposed Horizontal Spacing Unit have a total depth shallower than the depths proposed for Silverback's intended development. Based on observations from prior hydraulic fracturing operations, wellbores that have a total depth shallower than the proposed lateral present low risk for damage or to act as conduits for hydraulic fracturing fluids. One well, the Flint GU #4 (API: 30015002210002) was drilled to a depth of 9263 feet and is located approximately 75 feet south of the proposed Krauss 22 103H. This well originally was a Pennsylvanian gas producer that was recompleted in the Yeso Formation followed by the San Andres Formation. Silverback is

2

the operator of the Flint GU #4 and intends to plug and abandon the wellbore, in accordance with the Division's requirements, prior to starting hydraulic fracturing operations. Additionally, Silverback intends to not complete portions of laterals that are adjacent to the Flint GU #4. It is my opinion that Silverback's intended development poses low risk for damage to existing wellbores and reduced risk of existing well bores acting as a conduit for completion fluids to reach the surface during hydraulic fracturing operations, enabling Silverback to be a prudent operator in this area of the Yeso formation.

7. The foregoing is true to the best of my knowledge and belief.

[Signature page follows]

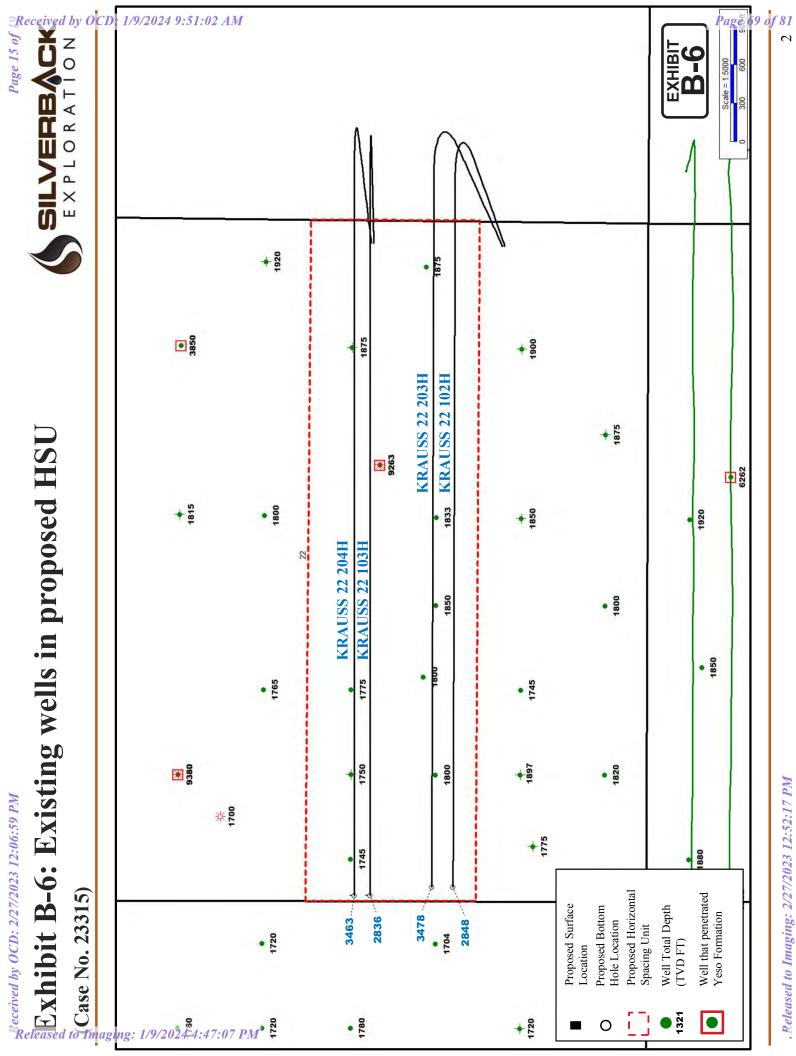
Signature page of Self-Affirmed Statement of Nathaniel Gilbertson:

I understand that this Supplemental Self-Affirmed Statement will be used as written testimony before the Division in Case No. 23315 and affirm that my testimony herein is true and correct, to the best of my knowledge and belief and made under penalty of perjury under the laws of the State of New Mexico.

Nathaniel Gilbertson

February 27, 2023 Date Signed





.Released to Imaging: 2/27/2023 12:52:17 PM

TAB 4

- Exhibit F: Self-Affirmed Statement of Notice, Darin C. Savage
- Exhibit F-1: Notice Letter
- Exhibit F-2:
- Mailing List Affidavit of Publication Exhibit F-3:

STATE OF NEW MEXICO ENERGY, MINERALS AND NATURAL RESOURCES DEPARTMENT OIL CONSERVATION DIVISION

APPLICATION OF SILVERBACK OPERATING II, LLC, TO REOPEN CASE NO. 23315 AND AMEND ORDER NO. R-22655 FOR A COMPULSORY POOLING, EDDY COUNTY, NEW MEXICO

Case No. 24082 Re-open Case No. 23315

SELF-AFFIRMED STATEMENT OF NOTICE

I, Darin C. Savage, attorney and authorized representative of Silverback Operating II, LLC ("Silverback" or "Applicant") the Applicant herein, states the following which is true and correct to the best of my knowledge and belief:

1. Notice of the applications and hearing in the above-reference cases was timely sent by certified mail, return receipt requested, through the United States Postal Service on December 14, 2023, to all uncommitted Interest owners sought to be pooled in this proceeding. *See* Exhibit C-2, attached hereto. Copies of notice letters and evidence of mailing to parties are attached hereto as Exhibits C-1 and C-2.

2. Notice was sent to the Carlsbad Current Argus, a newspaper of general circulation in Eddy County, New Mexico, and timely published in said newspaper on December 19, 2023. *See* Exhibit C-3.

[Signature page follows]



Signature page of Self-Affirmed Statement of Darin C. Savage:

I understand that this Self-Affirmed Statement will be used as written testimony before the Division in Case No. 24082 and affirm that my testimony herein is true and correct, to the best of my knowledge and belief and made under penalty of perjury under the laws of the State of New Mexico.

Darin Savage

2024 1/2/

Date Signed

Received by OCD: 1/9/2024 9:51:02 AM



Page 73 of 81 ABADIE | SCHILL PC

> Colorado New Mexico Louisiana Texas Nebraska Kansas Montana Wyoming Oklahoma California North Dakota

December 14, 2023

VIA CERTIFIED MAIL RETURN RECEIPT REQUESTED

TO: ALL INTEREST OWNERS SUBJECT TO POOLING PROCEEDINGS

Re: Application Of Silverback Operating II, LLC, To Reopen Case No. 23315 and Amend Order No. R-22655 for a Compulsory Pooling, Eddy County, New Mexico Krauss 22 C #103H Well (Case No. 24082) Krauss 22 C #203H Well (Case No. 24082) Krauss 22 C #102H Well (Case No. 24082) Krauss 22 C #204H Well (Case No. 24082)

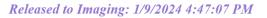
Case No. 24082:

Dear Interest Owner:

This letter is to advise you that Silverback Operating II, LLC ("Silverback"), has filed the enclosed application, in Case No. 24082, with the New Mexico Oil Conservation Division ("Division") for a compulsory pooling in the Yeso formation.

In Case No. 24082, Silverback is seeking to reopen Case No. 23315 and amend Order No. R-22655 to provide Silverback the opportunity to pool all working interest owners, including additional owner or owners recently discovered, in the Yeso formation (Atoka: Glorieta-Yeso [Pool Code 3250]), an oil pool, underlying the standard 160-acre, more or less, spacing and proration unit comprised of the N/2 S/2 of Section 22, Township 18 South, Range 26 East, NMPM, Eddy County, New Mexico, as originally pooled by Division Order No. R-22655.

A hearing has been requested before a Division Examiner on January 4, 2024, and the status of the hearing can be monitored through the Division's website. Division hearings will commence at 8:15 a.m., in Pecos Hall at the Oil Conservation Division's Santa Fe



EXHIBIT

Offices located at 1220 South Saint Francis Drive, Santa Fe, New Mexico 87505. If so desired, you can attend the hearing in person at Pecos Hall or you can attend virtually through remote online access. For information about attending by remote access and reviewing the status of the case, you can visit the Division's website at: <u>https://www.emnrd.nm.gov/ocd/hearing-info/</u> or call (505) 476-3441. It is recommended that you check with the Division to determine the best option for attendance.

You are being notified as an interest owner (subject to title examination) and are not required to attend this hearing, but as an owner of an interest that may be affected by this application, you may appear and present testimony. Failure to appear at that time and become a party of record will preclude you from challenging the matter at a later date.

Parties appearing in cases are required by Division Rule 19.15.4.13.B NMAC to file a Prehearing Statement at least four business days in advance of a scheduled hearing, but in no event later than 5 p.m. mountain time on the Thursday preceding the scheduled hearing date. This statement must be filed at the Division's Santa Fe office at the above specified address and should include: The names of the parties and their attorneys; a concise statement of the case; the names of all witnesses the party will call to testify at the hearing; the approximate time the party will need to present its case; and identification of any procedural matters that are to be resolved prior to the hearing.

If you have any questions about this matter, please contact Jake Bebermeyer at (210) 920-0221 or at jbebermeyer@silverbackexp.com.

Sincerely,

Darin C. Savage

Attorney for Silverback Operating II, LLC

		Service Options	Return Receipt - Electronic, Certified Mail								
		Mailing Status	Delivered	Delivered	Delivered	Delivered	Delivered	Delivered	Undelivered	Delivered	29465-1363 Undelivered
		Zip	88210	88220	88220	77380	96790	87507	54952	87108	29465-136
		State	ΣN	ΜN	ΜN	Ϋ́	Ŧ	ΜN	M	ΣN	SC
		City	Artesia	Carlsbad	Carlsbad	The Woodlands	Kula	Sante Fe	Menasha	Albuquerque	Mount Pleasant SC
		Address 2				Suite 206		Trailer 5			
Mail Activity Report - CertifiedPro.net Mailed from 12/11/2023 to 12/18/2023	Name: abadieschill l: 12/29/2023 5:38:06 AM	Address 1	289 N Lake Rd	1517 Vineyard Court	1204 S Country Club Circle	LLC 1733 Woodstead Court	716 Holopuni Road	1115 Octate Road	309 Lopas Street	416 Morningside Drive SE	POBox 1363
Mail Activity Re Mailed from 12/	User Nan Generated: 12,	Name 1	12/14/2023 Cliff G. Currier	2/14/2023 Michael C. Currier	12/14/2023 Missi Currier Barton	.2/14/2023 AmeriPermian Holdings, LLC	L2/14/2023 Keith U. McCrary	12/14/2023 Debbie Leithead	2/14/2023 Karen Dunning	12/14/2023 Barabara Shaffer	12/14/2023 Chester Russell
		Date Mailed	12/14/2023	12/14/2023	12/14/2023	12/14/2023	12/14/2023	12/14/2023	12/14/2023	12/14/2023	12/14/2023
		USPS Article Number	9314869904300115149407	9314869904300115149414	9314869904300115149421	9314869904300115149438	9314869904300115149445	9314869904300115149452	9314869904300115149469	9314869904300115149476	9314869904300115149391



December 19, 2023

Dear Covius Document Services:

The following is in response to your request for proof of delivery on your item with the tracking number: **9314 8699 0430 0115 1494 76**.

Item Details	
Status: Status Date / Time: Location: Postal Product: Extra Services:	Delivered, Left with Individual December 18, 2023, 09:52 a.m. ALBUQUERQUE, NM 87108 First-Class Mail [®] Certified Mail [™] Return Receipt Electronic Barabara Shaffer
Recipient Name: Shipment Details	
Weight:	2.0oz
Destination Delivery Address	
Street Address: City, State ZIP Code:	416 MORNINGSIDE DR SE ALBUQUERQUE, NM 87108-2654
Recipient Signature	
Signature of Recipient:	KSert I Virban Scaller
Address of Recipient:	r (A. p.) ust A-pris

Note: Scanned image may reflect a different destination address due to Intended Recipient's delivery instructions on file.

Thank you for selecting the United States Postal Service[®] for your mailing needs. If you require additional assistance, please contact your local Post Office[™] or a Postal representative at 1-800-222-1811.

Sincerely, United States Postal Service® 475 L'Enfant Plaza SW Washington, D.C. 20260-0004

Information in this section provided by Covius Document Services, LLC.

December 19, 2023

Dear Covius Document Services:

The following is in response to your request for proof of delivery on your item with the tracking number: **9314 8699 0430 0115 1494 52**.

Item Details					
Status:	Delivered, Individual Picked Up at Postal Facility				
Status Date / Time:	December 18, 2023, 11:36 a.m.				
Location:	SANTA FE, NM 87505				
Postal Product:	First-Class Mail [®]				
Extra Services:	Certified Mail™				
	Return Receipt Electronic				
Recipient Name:	Debbie Leithead				
Shipment Details					
Weight:	2.0oz				
Recipient Signature					
Signature of Recipient:	Takin All III				
Address of Recipient:	hay Jam				

Note: Scanned image may reflect a different destination address due to Intended Recipient's delivery instructions on file.

Thank you for selecting the United States Postal Service[®] for your mailing needs. If you require additional assistance, please contact your local Post Office[™] or a Postal representative at 1-800-222-1811.

Sincerely, United States Postal Service[®] 475 L'Enfant Plaza SW Washington, D.C. 20260-0004

Information in this section provided by Covius Document Services, LLC.

December 19, 2023

Dear Covius Document Services:

The following is in response to your request for proof of delivery on your item with the tracking number: **9314 8699 0430 0115 1494 45**.

Item Details	
Status: Status Date / Time: Location: Postal Product: Extra Services:	Delivered, Left with Individual December 18, 2023, 05:56 p.m. KULA, HI 96790 First-Class Mail [®] Certified Mail [™] Return Receipt Electronic
Recipient Name:	Keith U McCrary
Shipment Details	
Weight:	2.0oz
Destination Delivery Address	
Street Address: City, State ZIP Code:	716 HOLOPUNI RD KULA, HI 96790-8334
Recipient Signature	
Signature of Recipient:	9 Marcana. 2. Marcana
Address of Recipient:	716 HOLDIUNE

Note: Scanned image may reflect a different destination address due to Intended Recipient's delivery instructions on file.

Thank you for selecting the United States Postal Service[®] for your mailing needs. If you require additional assistance, please contact your local Post Office[™] or a Postal representative at 1-800-222-1811.

Sincerely, United States Postal Service® 475 L'Enfant Plaza SW Washington, D.C. 20260-0004

Information in this section provided by Covius Document Services, LLC.

December 19, 2023

Dear Covius Document Services:

The following is in response to your request for proof of delivery on your item with the tracking number: **9314 8699 0430 0115 1494 21**.

Item Details	
Status:	Delivered, Left with Individual
Status Date / Time:	December 18, 2023, 01:23 p.m.
Location:	CARLSBAD, NM 88220
Postal Product:	First-Class Mail®
Extra Services:	Certified Mail™
	Return Receipt Electronic
Recipient Name:	Missi Currier Barton
Shipment Details	
Weight:	3.0oz
Destination Delivery Address	
Street Address:	1204 S COUNTRY CLUB CIR
City, State ZIP Code:	CARLSBAD, NM 88220-4620
Recipient Signature	
Signature of Recipient:	March
Address of Recipient:	1264 SCC14

Note: Scanned image may reflect a different destination address due to Intended Recipient's delivery instructions on file.

Thank you for selecting the United States Postal Service[®] for your mailing needs. If you require additional assistance, please contact your local Post Office[™] or a Postal representative at 1-800-222-1811.

Sincerely, United States Postal Service® 475 L'Enfant Plaza SW Washington, D.C. 20260-0004

Information in this section provided by Covius Document Services, LLC.

December 21, 2023

Dear Covius Document Services:

The following is in response to your request for proof of delivery on your item with the tracking number: **9314 8699 0430 0115 1494 07**.

Item Details	
Status: Status Date / Time: Location: Postal Product: Extra Services:	Delivered, Individual Picked Up at Post Office December 20, 2023, 10:48 a.m. ARTESIA, NM 88210 First-Class Mail [®] Certified Mail [™] Return Receipt Electronic Cliff G Currier
Recipient Name: Shipment Details	
Weight:	3.0oz
Destination Delivery Address	
Street Address: City, State ZIP Code:	289 N LAKE RD ARTESIA, NM 88210-9124
Recipient Signature	
Signature of Recipient:	Cliff IS Curren Cliff & Curren
Address of Recipient:	289 N LAKE RD Artesia, NM 88210-9124

Note: Scanned image may reflect a different destination address due to Intended Recipient's delivery instructions on file.

Thank you for selecting the United States Postal Service[®] for your mailing needs. If you require additional assistance, please contact your local Post Office[™] or a Postal representative at 1-800-222-1811.

Sincerely, United States Postal Service® 475 L'Enfant Plaza SW Washington, D.C. 20260-0004

Information in this section provided by Covius Document Services, LLC.

Carlsbad Current Argus.

Affidavit of Publication Ad # 0005867428 This is not an invoice

ABADIE SCHILL P.C. 555 RIVERGATE # B 4-180

DURANGO, CO 81301-7485

I, a legal clerk of the **Carlsbad Current Argus**, a newspaper published daily at the City of Carlsbad, in said county of Eddy, state of New Mexico and of general paid circulation in said county; that the same is a duly qualified newspaper under the laws of the State wherein legal notices and advertisements may be published; that the printed notice attached hereto was published in the regular and entire edition of said newspaper and not in supplement thereof in editions dated as follows:

12/19/2023

Clerk

Subscribed and sworn before me this December 19,

2023

State of WI, County of Brown NOTARY PUBLIC

1-7-55

My commission expires

KATHLEEN ALLEN Notary Public State of Wisconsin

Ad # 0005867428 PO #: No. 24082 # of Affidavits1

This is not an invoice

CASE No. 24082: Notice -- to all parties and persons having any right, title, interest or claim in this case, including owners of working interest, overriding royalty interest, and record title, among others, whether such parties or persons are listed herein or not, as well as notice to all known and unknown heirs, devisees, assigns and successors of such affected parties and persons, which based on reasonable diligence include CHESTER RUSSELL; CLIFF G. CURRIER; MICHAEL C. CURRIER; MISSI CURRIER BARTON; AMERIPERMIAN HOLDINGS, LLC; KEITH U. MCCRARY; DEBBIE LEITHEAD; KAREN DUNNING and BARABARA SHAFFER -- of Silverback Operating II, LLC; to Reopen Case No. 23315 and Amend Order No. R-22655 for a Compulsory Pooling, Eddy County, New Mexico. The State of New Mexico, through its Oil Conservation Division, hereby gives notice that the Division Examiner will conduct a public hearing at 8:15 a.m. on January 4, 2024, held in Pecos Hall at the Oil Conservation Division's Santa Fe Offices located at 1220 South Saint Francis Drive, Santa Fe, New Mexico 87505. If so desired, you can attend the hearing in person at Pecos Hall or you can attend the Division's website at: https://www.emrd.nm.g ov/ocd/hearing-info/ or call (S05) 476-3441. It is recommended that you check with the Division to determine the best option for attend-ance. Silverback Operating II, LLC ("Silverback") at 19707 West IH 10, Suite 201, San Antonio, TX, 78257 (Main Office), seeks from the New Mexico Oil Conservation Division (to every) at 19707 West IH 10, Suite 201, San Antonio, TX, 78257 (Silverback") at 19707 West IH 10, Suite 201, San Antonio, TX, 78257 (bain Office), seeks from the New Mexico Oil Conservation discovered, in the Yeso formation (Atoka) avery or owners recently discovered, in the Yeso formation (Atoka). Mexico Oil Conservation Division ("Division") to reopen Case No. 23315 and to amend Order No. R-22655 to provide Silverback the opportunity to pool all working interest owners, including additional owner or owners recently discovered, in the Yeso formation (Atoka: Glorieta-Yeso [Pool Code 3250]), an oil pool, underlying the standard 160-acre, more or less, spacing and proration unit comprised of the N/2 S/2 of Section 22, Township 18 South, Range 26 East, NMPM, Eddy County, New Mexico. The proposed wells to be dedicated to the horizontal spacing unit are the Krauss 22 C #103H Well, an oil well, to be horizontally drilled from a surface location in the NE/4 SE/4 (Unit L) of Section 22; the Krauss 22 C #203H Well, an oil well, to be horizontally drilled from a surface location in the NE/4 SE/4 (Unit L) of same Section 22; the Krauss 22 C #102H Well, an oil well, to be horizontally drilled from a surface location in the SE/4 SE/4 (Unit L) of same Section 22; the Krauss 22 C #102H Well, an oil well, to be horizontally drilled from a surface location in the SE/4 SE/4 (Unit L) of same Section 22; the Krauss 22 C #102H Well, an oil well, to be horizontally drilled from a surface location in the NW/4 SW/4 (Unit L) of same Section 22; to a bottom hole location in the NW/4 SW/4 (Unit L) of same Section 22; to a bottom hole location in the NW/4 SW/4 (Unit L) of same Section 22 to a bottom hole location in the NE/4 SE/4 (Unit L) of same Section 22. The Krauss 22 C #103H, 203H and 204H Wells will be orthodox in their locations, as the take points and completed interval will comply with the setback requirements under the statewide Rules; however, the Krauss 22 C #102H Well will be considered will be the cost of drilling and completing the wells and the allocation of the costs of drilling and completing the wells and the allocation of the costs of drilling and completing the wells and the allocation of the costs of drilling and completing the wells and unit; and a 200% charge for the risk involved in drilling and completing t #5867428, Current Argus, December 19, 2023

