# STATE OF NEW MEXICO ENERGY, MINERALS AND NATURAL RESOURCES DEPARTMENT OIL CONSERVATION DIVISION

APPLICATION OF AMEREDEV OPERATING, LLC FOR COMPULSORY POOLING, LEA COUNTY, NEW MEXICO.

**CASE NO. 24084** 

#### NOTICE OF REVISED EXHIBIT

Ameredev Operating LLC ("Ameredev"), applicant in the above-referenced case, gives notice that it is filing the attached exhibit for acceptance into the record.

**Revised Exhibit A** is a revised compulsory pooling checklist correcting the pooled vertical extent.

Respectfully submitted,

Pather

HOLLAND & HART LLP

Michael H. Feldewert

Adam G. Rankin

Paula M. Vance

Post Office Box 2208

Santa Fe, New Mexico 87504-2208

(505) 988-4421

(505) 983-6043 Facsimile

mfeldewert@hollandhart.com

agrankin@hollandhart.com

pmvance@hollandhart.com

ATTORNEYS FOR AMEREDEV OPERATING LLC

# BEFORE THE OIL CONSERVATION DIVISION EXAMINER HEARING JANUARY 4, 2024

**CASE No. 24084** 

TEA OLIVE FED COM 25-36-33 71H

## LEA COUNTY, NEW MEXICO



#### STATE OF NEW MEXICO ENERGY, MINERALS AND NATURAL RESOURCES DEPARTMENT OIL CONSERVATION DIVISION

APPLICATIONS OF AMEREDEV OPERATING, LLC FOR COMPULSORY POOLING, LEA COUNTY, NEW MEXICO.

**CASE NO. 24084** 

#### **TABLE OF CONTENTS**

- Ameredev Revised Exhibit A: Compulsory Pooling Application Checklist
- Ameredev Exhibit B: Application of Ameredev Operating, LLC
- Ameredev Exhibit C: Affidavit of Lizzy Laufer, Landman
  - o Ameredev Exhibit C-1: C-102s
  - o Ameredev Exhibit C-2: Land Tract Map and Ownership
  - o Ameredev Exhibit C-3: Sample Well Proposal Letters with AFE & Lease Offers
  - o Ameredev Exhibit C-4: Chronology of Contacts
- Ameredev Exhibit D: Affidavit of Parker Foy, Geologist
  - o Ameredev Exhibit D-1: Locator map
  - o Ameredev Exhibit D-2: Subsea structure
  - o Ameredev Exhibit D-3: Cross-section map
  - o Ameredev Exhibit D-4: Stratigraphic cross-section
- Ameredev Exhibit E: Self-Affirmed Statement of Notice
- Ameredev Exhibit F: Affidavit of Publication

ALL INFORMATION IN THE APPLICATION MUST BE SUPPORTED BY SIGNED AFFIDAVITS					
Case: 24084	APPLICANT'S RESPONSE				
Date	January 4, 2024				
Applicant	Ameredev Operating, LLC				
Designated Operator & OGRID (affiliation if applicable)	Ameredev Operating, LLC (OGRID No. 372224)				
Applicant's Counsel:	Holland & Hart LLP				
Case Title:	APPLICATION OF AMEREDEV OPERATING, LLC FOR COMPULSORY POOLING, LEA COUNTY, NEW MEXICO.				
Entries of Appearance/Intervenors:	N/A				
Well Family	Tea Olive				
Formation/Pool					
Formation Name(s) or Vertical Extent:	Lower Bone Spring				
Primary Product (Oil or Gas):	Oil				
Pooling this vertical extent:	N/A				
Pool Name and Pool Code:	WC-025 G-08 S263620C; LWR Bone Spring [98150]				
Well Location Setback Rules:	Statewide oil rules				
Spacing Unit					
Type (Horizontal/Vertical)	Horizontal				
Size (Acres)	320				
Building Blocks:	40 acres				
Orientation:	South to North				
Description: TRS/County	W/2 W/2 of Sections 28 and 33, Township 25 South, Range 36 East, NMPM, Lea County, New Mexico				
Standard Horizontal Well Spacing Unit (Y/N), If No, describe <u>and</u> is approval of non-standard unit requested in this application?	Yes				
Other Situations					
Depth Severance: Y/N. If yes, description	No				
Proximity Tracts: If yes, description	N/A				
Proximity Defining Well: if yes, description	N/A				
Applicant's Ownership in Each Tract	Exhibit C-2				
Well(s)					
Name & API (if assigned), surface and bottom hole location, footages, completion target, orientation, completion status (standard or non-standard)	Add wells as needed				
Well #1  BEFORE THE OIL CONSERVATION DIVISION  Santa Fe, New Mexico  Revised Exhibit No. A  Submitted by: Ameredev Operating, LLC  Hearing Date: January 4, 2024  Case No. 24084	Tea Olive Fed Com 25 36 33 71H SHL: 230' FNL, 200' FWL (Unit D) of Sec. 4, T26S-R36E BHL: 50' FNL, 660' FWL (Unit D) of Section 28, T25S-R36E Target: Lower Bone Spring Orientation: South to North Completion: Standard Location				

Hoviceatel Mel (First: 2014/2024/7:124. Parinty	Exhibit C-1 Page 5
Completion Target (Formation, TVD and MD)	Exhibit C-3
AFE Capex and Operating Costs	
Drilling Supervision/Month \$	\$10,000
Production Supervision/Month \$	\$1,000
Justification for Supervision Costs	Exhibit C
Requested Risk Charge	200%
Notice of Hearing	
Proposed Notice of Hearing	Exhibit B
Proof of Mailed Notice of Hearing (20 days before hearing)	Exhibit E
Proof of Published Notice of Hearing (10 days before hearing)	Exhibit F
Ownership Determination	
Land Ownership Schematic of the Spacing Unit	Exhibit C-2
	Exhibit C-2
If approval of Non-Standard Spacing Unit is requested, Tract List	
(including lease numbers and owners) of Tracts subject to notice requirements.	N/A
Pooled Parties (including ownership type)	Exhibit C-2
Unlocatable Parties to be Pooled	6
Ownership Depth Severance (including percentage above &	
below)	N/A
Joinder	
Sample Copy of Proposal Letter	Exhibit C-3
List of Interest Owners (ie Exhibit A of JOA)	Exhibit C-2
Chronology of Contact with Non-Joined Working Interests	Exhibit C-4
Overhead Rates In Proposal Letter	Exhibit C-3
Cost Estimate to Drill and Complete	Exhibit C-3
Cost Estimate to Equip Well	Exhibit C-3
Cost Estimate for Production Facilities	Exhibit C-3
Geology	
Summary (including special considerations)	Exhibit D
Spacing Unit Schematic	Exhibit D-1
Gunbarrel/Lateral Trajectory Schematic	N/A
Well Orientation (with rationale)	Exhibit D
Target Formation	Exhibit D, D-4
HSU Cross Section	Exhibit D-3, D-4
	N/A
Forms, Figures and Tables	
C-102	Exhibit C-1

Tracts OCD: 1/4/2024 3:24:46 PM	Exhibit C-2	Page 6 o
Summary of Interests, Unit Recapitulation (Tracts)	Exhibit C-2	
General Location Map (including basin)	Exhibit D-1	
Well Bore Location Map	Exhibit D-1	
Structure Contour Map - Subsea Depth	Exhibit D-2	
Cross Section Location Map (including wells)	Exhibit D-3	
Cross Section (including Landing Zone)	Exhibit D-4	
Additional Information		
Special Provisions/Stipulations	N/A	
CERTIFICATION: I hereby certify that the information pro	ovided in this checklist is complete and accurate.	
Printed Name (Attorney or Party Representative):	Paula M. Vance	
Signed Name (Attorney or Party Representative):	Pho h	
Date:		4/2024

Received by OCD: 1/4/20243:24846 PM/

Page of lof 40

STATE OF NEW MEXICO ENERGY, MINERALS AND NATURAL RESOURCES DEPARTMENT **OIL CONSERVATION DIVISION** 

APPLICATION OF AMEREDEV **OPERATING, LLC FOR** COMPULSORY POOLING, LEA COUNTY, NEW MEXICO.

**CASE NO. 24084** 

APPLICATION

Ameredev Operating, LLC ("Ameredev" or "Applicant") (OGRID No. 372224), through

its undersigned attorneys, hereby files this application with the Oil Conservation Division pursuant

to the provisions of NMSA 1978, § 70-2-17, for an order pooling all uncommitted minerals owners

in a standard 320-acre, more or less, horizontal well spacing unit in the Bone Spring formation

underlying the W/2 W/2 of Sections 28 and 33, Township 25 South, Range 36 East, NMPM, Lea

County, New Mexico. In support of its application, Ameredev states:

1. Ameredev is a working interest owner in the proposed horizontal spacing unit and

has the right to drill thereon.

2. Ameredev seeks to initially dedicate the above-referenced spacing unit to the

proposed Tea Olive 25-36-33 Fed Com 71H, to be horizontally drilled from a surface location in

the NW/4 NW/4 (Unit D) of Section 4, Township 26 South, Range 36 East, a first take point from

the SW/4 SW/4 of Section 33, Township 25 South, Range 36 East, to a bottom hole location in the

NW/4 NW/4 (Unit D) of Section 28, Township 25 South, Range 36 East.

3. Ameredev has sought and been unable to obtain voluntary agreement for the

development of these lands from all working interest owners and unleased mineral interest owners

1

in the subject spacing unit.

69: CF9'H<9'C=@7CBG9FJ5H=CB'8=J=G=CB' GUbHJ: YZBYk AYI JWC

91\]V]hBc"6

Gi Va ]HYX'Vm'5 a YfYXYj 'CdYfUhjb[ z@@7' < YUf]b[ '8 UhY. '>Ubi Ufm'( ž&\$&( ' 7 UgY Bc "&(\$,(

4. The pooling of interests will allow Applicant to obtain a just and fair share of the oil and gas underlying the subject lands, avoid the drilling of unnecessary wells, will prevent waste, and will protect correlative rights.

WHEREFORE, Applicant requests that this application be set for hearing before an Examiner of the Oil Conservation Division on January 4, 2024, and, after notice and hearing as required by law, the Division enter an order:

- A. Pooling all uncommitted mineral owners in the horizontal spacing unit;
- B. Designating Ameredev Operating, LLC operator of this spacing unit and the horizontal well to be drilled thereon;
- C. Authorizing Ameredev to recover its costs of drilling, completing, and equipping the well;
- D. Approving the actual operating charges and costs of supervision while drilling and after completion, together with a provision adjusting the rates pursuant to the COPAS accounting procedures; and
- E. Imposing a 200% penalty for the risk assumed by Ameredev in drilling and completing the well against any working interest owner who does not voluntarily participate in the drilling of the well.

Respectfully submitted,

**HOLLAND & HART LLP** 

By:

Michael H. Feldewert
Adam G. Rankin
Julia Broggi
Paula M. Vance
Post Office Box 2208
Santa Fe, NM 87504
505-988-4421
505-983-6043 Facsimile
mfeldewert@hollandhart.com
agrankin@hollandhart.com
jbroggi@hollandhart.com
pmvance@hollandhart.com

ATTORNEYS FOR AMEREDEV OPERATING, LLC

CASE :

Application of Ameredev Operating, LLC for Compulsory Pooling, Lea County, New Mexico. Applicant in the above-styled cause seeks an order pooling all uncommitted mineral owners in a standard 320-acre, more or less, horizontal well spacing unit in the Bone Spring formation underlying the W/2 W/2 of Sections 28 and 33, Township 25 South, Range 36 East, NMPM, Lea County, New Mexico. Ameredev seeks to initially dedicate the above-referenced spacing unit to the proposed Tea Olive 25-36-33 Fed Com 71H, to be horizontally drilled from a surface location in the NW/4 NW/4 (Unit D) of Section 4, Township 26 South, Range 36 East, a first take point from the SW/4 SW/4 of Section 33, Township 25 South, Range 36 East, to a bottom hole location in the NW/4 NW/4 (Unit D) of Section 28, Township 25 South, Range 36 East. Also, to be considered will be the cost of drilling and completing the well and the allocation of the cost thereof as well as actual operating costs and charges for supervision, designation of Ameredev Operating, LLC as operator of the well, and a 200% charge for risk involved in drilling said well. Said area is located approximately 5 miles southwest of Jal, New Mexico.

Received by OCD: 1/4/2024 3:24:46 PM

Page 11 of 40

STATE OF NEW MEXICO ENERGY, MINERALS AND NATURAL RESOURCES DEPARTMENT OIL CONSERVATION DIVISION

APPLICATIONS OF AMEREDEV OPERATING, LLC FOR COMPULSORY POOLING, LEA COUNTY, NEW MEXICO.

**CASE NO. 24084** 

SELF-AFFIRMED STATEMENT OF LIZZY LAUFER

My name is Lizzy Laufer. I work for Ameredev Operating, LLC ("Ameredev") as

a Senior Landman.

2. I have previously testified before the New Mexico Oil Conservation Division

("Division") as an expert witness in petroleum land matters. My credentials as a petroleum

landman have been accepted by the Division and made a matter of record.

3. I am familiar with the application filed by Ameredev in this case, and I am familiar

with the status of the lands in the subject area.

4. None of the uncommitted parties in this case have indicated opposition to

proceeding by self-affirmed statement and, therefore, I do not expect any opposition at the hearing.

5. In this case, Ameredev seeks to initially dedicate the above-referenced spacing unit

to the proposed Tea Olive 25-36-33 Fed Com 71H, to be horizontally drilled from a surface

location in the NW/4 NW/4 (Unit D) of Section 4, Township 26 South, Range 36 East, a first take

point from the SW/4 SW/4 of Section 33, Township 25 South, Range 36 East, to a bottom hole

location in the NW/4 NW/4 (Unit D) of Section 28, Township 25 South, Range 36 East.

1

BEFORE THE OIL CONSERVATION DIVISION
Santa Fe, New Mexico
Exhibit No. C
Submitted by: Ameredev Operating, LLC
Hearing Date: January 4, 2024
Case No. 24084

Released to Imaging: 1/9/2024 4:20:00 PM

- 6. Ameredev Exhibit C-1 contains the C-102 for the proposed well. The exhibit shows that the wells will be assigned to the WC-025 G-08 S263620C; LWR Bone Spring [Pool Code 98150].
- 7. Ameredev Exhibit C-2 is an exhibit prepared by me that identifies the tracts of land comprising the proposed horizontal spacing unit in this case. The proposed spacing unit includes federal and fee land. This exhibit shows the interest owners and the percentage of their interest by tract. A unit recapitulation, showing the percentage of ownership interests in the proposed spacing unit, is also included in the exhibit. Ameredev is seeking to pool the uncommitted interest owners highlighted in yellow.
  - 8. There are no depth severances in the Bone Spring formation.
- 9. Ameredev Exhibit C-3 is a sample of the well proposal letter and AFEs sent to all working interest owners, plus sample lease offer sent to the unleased mineral interest owners. The costs reflected in the AFEs are consistent with what Ameredev and other operators have incurred for drilling similar horizontal wells in the area. Additionally, Ameredev requests overhead and administrative rates of \$10,000 per month for drilling and \$1,000 per month for a producing well. These rates are consistent with the rates charged by Ameredev and other operators for wells of this type in this area.
- 10. Ameredev Exhibit C-4 contains a general summary of the contacts with the uncommitted interest owners. As indicated in the exhibit, Ameredev has made a good faith effort to locate and has had communications with most of the parties that it seeks to pool in this case in an effort to reach voluntary joinder. Ameredev was unable to locate six of the parties; Ameredev tried multiple addresses for five of the unlocatable parties and was unable to make contact, and was unable to find any working address for one of the unlocatable parties. In my opinion,

Ameredev has undertaken good faith efforts to reach an agreement with the uncommitted interest owners.

- addresses of the parties that Ameredev seeks to pool and instructed that they be notified of this hearing. Ameredev has conducted a diligent search of all public records in the county where the property is located, reviewed telephone directories, and conducted computer searches to locate contact information for each interest owner.
- 12. Ameredev Exhibits C-1 through C-4 were either prepared by me or compiled under my direction and supervision.
- 13. I affirm under penalty of perjury under the laws of the State of New Mexico that the foregoing statements are true and correct. I understand that this self-affirmed statement will be used as written testimony in this case. This statement is made on the date next to my signature below

Lizzy Laufer

Date

District I 1625 N. French Dr., Hobbs, NM 88240 Phone: (575) 393-6161 Fax: (575) 393-0720 District II 811 S. First St., Artesia, NM 88210 Phone: (575) 748-1283 Fax: (575) 748-9720 District III 1000 Rio Brazos Road, Aztec, NM 87410 Phone: (505) 334-6178 Fax: (505) 334-6170 District IV 1220 S. St. Francis Dr., Santa Fe, NM 87505 Phone: (505) 476-3460 Fax: (505) 476-3462

State of New Mexico
Energy, Minerals & Natural Resources
Department
OIL CONSERVATION DIVISION
1220 South St. Francis Dr.
Santa Fe, NM 87505

FORM C-102
Revised August 1, 2011
Submit one copy to appropriate
District Office

AMENDED REPORT

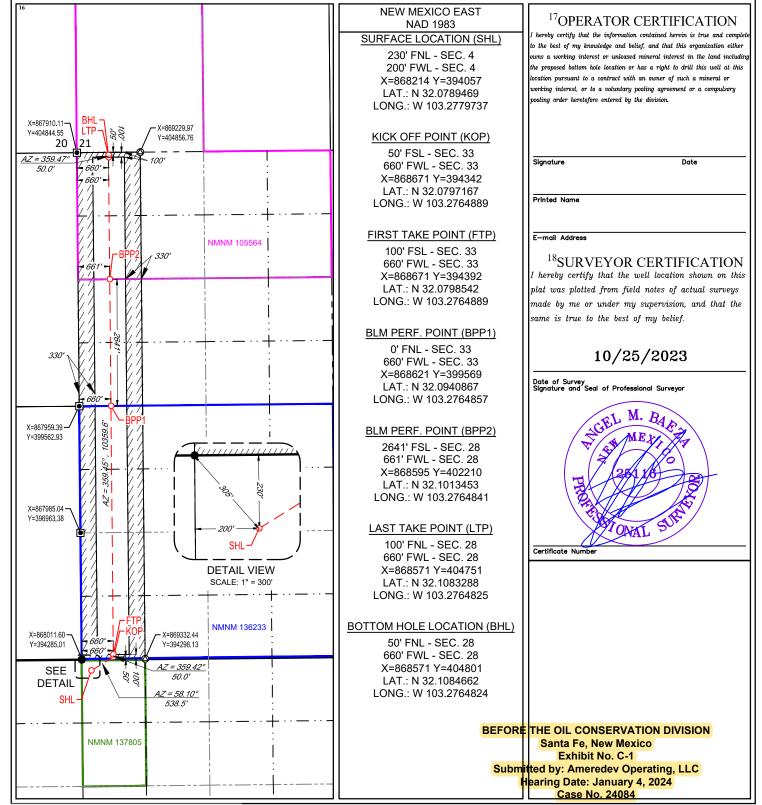
#### WELL LOCATION AND ACREAGE DEDICATION PLAT

<sup>1</sup> API Number <sup>2</sup> Pool Code		<sup>3</sup> Pool Name		
30-025-51076		98150 WC-025 G-08 S263620C;LOWER BONE SP.		SPRING
<sup>4</sup> Property Code	<sup>5</sup> Property Name		<sup>6</sup> Well Number	
333387	TEA OLIVE FED COM 25 36 33		071H	
<sup>7</sup> OGRID No.		<sup>8</sup> O <sub>l</sub>	perator Name	<sup>9</sup> Elevation
372224	AMEREDEV OPERATING, LLC.		2998'	
		10~	a =	·

<sup>10</sup>Surface Location

D UL or lot no.	Section 4	26-S	36-E	Lot Idn —	230'	NORTH	200'	WEST	LEA
	<sup>11</sup> Bottom Hole Location If Different From Surface								
UL or lot no.	Section	Township	Range	Lot Idn	Feet from the	North/South line	Feet from the	East/West line	County
D	28	25-S	36-E	_	50'	NORTH	660'	WEST	LEA
12Dedicated Acres	<sup>13</sup> Joint or l	infill 14Cc	nsolidation Co	de <sup>15</sup> Ord	er No.				
320									

No allowable will be assigned to this completion until all interests have been consolidated or a non-standard unit has been approved by the division.



W2NW OF SEC 28

W2SW OF SEC 28

W2W2 OF SEC 33

TR 2 FED NMNM 105564 80 AC	SEC 28, T25S-36E
TR 1 FEE 80 AC	
TR 3 FED NMNM 136233 160 AC	SEC 33, T25S-36E

TEA OLIVE FED COM 25 36 33 071H BONE SPRING UNIT	SEC 28, T25S-36E
TEA OLIVE FED CO BONE SPF	SEC 33, T25S-36E

TEA OLIVE FED COM 25 36 33 071H- BONE SPRING UNIT

W2W2 OF SECTIONS 28 & 33, T25S-R36E, LEA COUNTY, NM WELLS INCLUDED IN UNIT: TEA OLIVE FED COM 25 36 33 071H

LEASEHOLD OWNERSHIP IN TEA OLIVE FED COM 25 36 33 071H- BONE SPRING UNIT W2W2 OF SECTIONS 28 &33, T25S-R36E, LEA COUNTY, NM						
LEASEHOLD OWNER	TR 1	TR 2	TR 3	UNIT RECAP		
AMEREDEV NEW MEXICO, LLC	0.21681021	0.15800000	0.50000000	0.87481021		
CRP XII, LLC	0.01124272	-	-	0.01124272		
TETON RANGE OPERATING, LLC	0.00872256	-	-	0.00872256		
ROY G. BARTON JR.	0.00520833	-	-	0.00520833		
OXY Y-1 COMPANY	-	0.08000000	-	0.08000000		
WEST PECOS TRADING COMPANY, LLC	-	0.01200000	-	0.01200000		
JEREMY YOUNG (UMI)	0.00035714	-	-	0.00035714		
ANDREA NICHOLS (UMI)	0.00167411	-	-	0.00167411		
SUSAN R SAUNDERS (UMI)	0.00066964	-	-	0.00066964		
SANDRA RUTH KOVAL (UMI)	0.00055804	-	-	0.00055804		
CATHY C. LUCAS (UMI)	0.00011626	-	-	0.00011626		
FRANCIS A. SANDERS (UMI)	0.00011626	-	-	0.00011626		
SHERRIE LYNN PAYNE (UMI)	0.00055804	-	-	0.00055804		
DAVID NEWTON PAYNE, JR. (UMI)	0.00055804	-	-	0.00055804		
MARY KAY LUNDWALL (UMI)	0.00195313	-	-	0.00195313		
ESTATE OF JACK NICHOLS ROYAL, DECEASED (UMI)	0.00133929	-	-	0.00133929		
CHARLES FREDERICK CHAMBERS FAMILY TRUST (UMI)	0.00011626	-	-	0.00011626		
1.00000000						

Released to Imaging: 1/9/2024 4:20:00 PM

Ameredev II, LLC 2901 Via Fortune, Suite 600 Austin, Texas 78746



November 3, 2023

Via Certified Return Receipt Mail Tracking No. 9589 0710 5270 0480 9101 93
Via Email: wditto@frioenergypartners.com

West Pecos Trading Company, LLC 8849 Larston St. Houston, TX 77055

RE:

Tea Olive Fed Com 25-36-33 71H Well Proposal W2W2 of Sections 28 and 33
Township 25 South, Range 36 East, N.M.P.M., Lea County, New Mexico

#### Dear Owner:

Ameredev Operating, LLC ("Ameredev"), as Operator, hereby proposes to commence to drill and complete the following horizontal well, testing the 1st Bone Spring formation at an off-lease surface location in Section 4, T26S-36E with bottom hole location in Section 28, T25S-R36E, Lea County, New Mexico (collectively, the "Operation"). The proposed well will fall within a 320.00-acre spacing unit in the Bone Spring Formation limited to the W2W2 of Sections 28 and 33, T25S-R36E, Lea County, New Mexico.

#### Proposed Well:

1) Tea Olive Fed Com 25 36 33 71H to be drilled to a depth sufficient to test the 1st Bone Spring formation at an approximate total vertical depth of 9,457 feet and a measured depth of 20,155 feet. The surface location for this well is proposed at a legal location in unit letter D of Section 4, T26S, R36-E, 230' FNL, 200' FWL and a bottom hole location at a legal location in unit letter D of Section 28, T25S-36E, 50' FNL, 660' FWL. The estimated cost to drill and complete said well is \$11,313,565.13, as shown on the attached authority for expenditure ("AFE").

Ameredev is proposing the above wells under the 2015 Horizontal AAPL Form 610 Operating Agreement ("OA") with the following terms:

- Contract Area consisting of W2W2 of Sections 28 and 33, Township 25 South, Range 36 East, N.M.P.M., Lea County, New Mexico, limited to the Bone Spring Formation with Ameredev listed as the Operator ("Contract Area")
- 100%/300%/300% non-consent risk penalties
- \$10,000/\$1,000 drilling and producing overhead rates

The AFE is only an estimate and may not represent the actual costs. The actual depth and lateral length may change due to unexpected conditions encountered during drilling operations. Each participating party shall be obligated to bear its proportionate share of actual drilling and completion expenses.

In the interest of time, if we do not reach an agreement within thirty (30) days of the date of this letter, Ameredev will apply to the New Mexico Oil Conservation Division for compulsory pooling of your interest into a horizontal spacing unit for the proposed Operation.

If you elect to participate in the drilling and completion of the proposed wells, please indicate in the space below and return an executed copy of this letter along with signed copies of the enclosed AFEs to my attention at the letterhead address.

If you do not wish to participate in the Operation, Ameredev would be interested in acquiring your leasehold interest for a mutually acceptable offer.

Thank you for your consideration of our proposal. If you have any questions, please contact me at 737-444-2997 or <u>LLaufer@ameredev.com</u> Ameredev looks forward to working with you on this matter.

Page 1

69: CF9 'H<9 'C=@7 CBG9 FJ5 H+CB'8 =J=G+CB' GUbHJ: YžBYk 'A YI ]Wt 91 \ ]V]hBc"7!' Gi Va ]HhYX'Vm'5a YfYXYj 'CdYfUn]b[ ž@@7' < YUf]b[ '8 UhY.'>Ubi Ufm( ž&\$&( `7 UgY'Bc"&( \$, ( Sincerely Lizzy Laufer

#### Please indicate your election below:

Election Ballot for the Tea Olive Fed Com 25 36 33 71H Well Proposal (AFE# 2023-034)
West Pecos Trading Company, LLC elects to participate in the proposed Operation by paying its proportionate share of the costs outlined in the AFE 2022-034.
West Pecos Trading Company, LLC elects to not participate in the proposed Operation.
Executed this day of
West Pecos Trading Company, LLC
By:
In



Lea County, NM

# Tea Olive Fed Com 25-36-33 071H Original 2023-034 Single Well Project 6/20/2023

Ameredev Operating, LLC 2901 Via Fortuna Suite 600, Austin, TX 78746



## Company Entity Ameredev Operating, LLC

Date Prepared June 20, 2023

AFE Type	Project	Field Name	Cost Center	AFE No.
Capital	Tea Olive Fed Com 25-36-33 071H	Delaware	40164	2023-034

Location	County	State	e Well Type	
SHL: Sec. 04 26S-36E 230'FNL & 200'FWL	Loa	NM	Oil	Prod
BHL: Sec. 28 25S-36E 50'FNL & 660'FWL	Lea	INIVI	Oli	Piou

Estimate Type	Start Date	Completion Date	Formation	MD
Original	February 18, 2024	May 18, 2024	1st BONE SPRING	20,155' TVD
				9,457'

#### Project Description

Drill 10,000 ft BS Lateral for the Tea Olive Fed Com 25-36-33 071H. Set surface, interemediate and set 5.5" production string. Frac with plug and perf completion. Produce to Firethorn CTB.

Total Cost \$11,313,565.13

#### **Comments on Associated Costs**

Included costs for satellite pad if well goes through a satellite. This is split respectively on the number of wells that are going through the satellite.

#### **Comments on AFE**

The above costs are estimates only and anticipate trouble free operations without any foreseeable change in plans. The actual costs may exceed the estimated costs without affecting the authorization for expenditure herein granted. By approval of this AFE, the working interest owner agrees to pay its proportionate share of actual legal, curative, regulatory, and well costs under term of the joint operating agreement, regulatory order, or other applicable agreement covering this well.

#### **Well Control Insurance**

Unless otherwise indicated below, you, as a non-operating working interest owner, agree to be covered by Operator's well control insurance procured by Operator so long as Operator conducts operations hereunder and to pay your prorated share of the premiums therefore. If you elect to purchase your own well control insurance, you must provide a certificate of such insurance acceptable to Operator, as to form and limits, at the time this AFE is returned, if available, but in no event later than commencement of drilling operations. You agree that failure to provide the certificate of insurance, as provided herein, will result in your being covered by insurance procured by Operator.

	I elect to	purchase n	ny own	well	control	insurance	policy
--	------------	------------	--------	------	---------	-----------	--------

Well control insurance procured by Operator, provides, among other terms, for \$20,000,000 (100% W.I.) of Combined Single Limit coverage for well control and related redrilling and clean-up/pollution expense covering drilling (through completion) with a \$250,000 (100% W.I.) retention.

#### **Marketing Election**

Ameredev sells its gas under arm's-length contracts with third party purchasers. Such contracts may include fees. In addition, penalties may be incurred for insufficient volumes delivered over time. Should you choose to market your share of gas with Ameredev, you will be subject to all of the terms of such contracts. Upon written request to Ameredev, we will share with you the terms and conditions pursuant to which gas will be sold.

	Ι	elect	to	take	my	gas	in	kind.	
--	---	-------	----	------	----	-----	----	-------	--

I elect to market my gas with Ameredev	pursuant to the terms and	conditions of its contracts
1 Cicci to market my gas with Americaev	parsaunt to the terms and	conditions of its contract

#### Joint Interest Approval

Company	Approved By	Date



#### **Single Well Project**

#### Tea Olive Fed Com 25-36-33 071H Delaware

12,000.00 \$

102,000.00 \$

10,260.00 \$

\$

12,000.00

10,260.00

102,000.00

Intangibles	Code		Dry Hole Cost		After Casing Point Cost		Total Cost
MISC PREPARATION COSTS	4	\$	46,924.56	¢	-	\$	46,924.56
EASEMENT, ROW, AND ACQUISITION	6	\$	+0,324.30	Ś	17,266.06	<del>-</del>	17,266.06
ROAD / LOCATION PREP / RESTORATION	8	\$	8,005.90	\$	179,565.88	\$	187,571.78
DRILLING RIG	10	\$	602,000.00	\$	44,400.00	\$	646,400.00
COIL TUBING	12	\$	-	\$	165,306.75	_	165,306.75
FUEL	16	\$	100,485.00	\$	517,740.83		618,225.83
TRAILER, CAMP, AND CATERING	18	\$	45,000.00	\$	15,276.66	_	60,276.66
SURFACE RENTALS	24	\$	87,164.00	\$	82,739.33	_	169,903.33
DRILL BITS	28	\$	93,149.08	\$	3,500.00	\$	96,649.08
DOWNHOLE RENTALS	30	\$	31,588.24	\$	56,000.00	\$	87,588.24
DIRECTIONAL DRILLING	32	\$	235,128.71	\$	-	\$	235,128.71
COMPOSITE PLUGS	34	\$	-	\$	37,400.00	\$	37,400.00
TUBING & BHA INSPECT & REPAIR	42	\$	60,912.88	\$	-	\$	60,912.88
WELL CONTROL EQUIP / SERVICES	48	\$	48,399.23	\$	252,454.26	\$	300,853.49
PUMP TRUCK / PRESSURE TESTING	54	\$	8,000.00	\$	-	\$	8,000.00
MISC SUPPLIES & MATERIALS	56	\$	8,433.21	\$	-	\$	8,433.21
MUD, ADDITIVES, AND CHEMICALS	60	\$	180,850.94	\$	261,950.37	\$	442,801.30
FRAC PUMPING CHARGES	61	\$	-	\$	1,996,637.96	\$	1,996,637.96
WATER RIGHTS / TRANSFER / STORAGE	62	\$	45,597.14	\$	565,808.00	\$	611,405.14
SOLIDS CONTROL EQUIP / SERVICES	66	\$	73,136.00	\$	-	\$	73,136.00
MUD / FLUIDS DISPOSAL CHARGES	68	\$	188,760.00	\$	33,365.27	\$	222,125.27
CASING CREWS	70	\$	52,026.89	\$	-	\$	52,026.89
CEMENTING	72	\$	308,437.54	\$	-	\$	308,437.54
MOBILIZE & DEMOBILIZE	86	\$	188,342.51	\$	-	\$	188,342.51
SUPERVISION / COMPANY	92	\$	1,045.22	\$	-	\$	1,045.22
SUPERVISION / CONTRACT	94	\$	61,600.00	\$	98,569.29	\$	160,169.29
ENGINEERING / CONSULTANT	102	\$	43,833.27	\$	1,607.14	\$	45,440.41
CONTRACT ROUSTABOUT	103	\$	2,400.21	\$	-	\$	2,400.21
CONTRACT LANDWORK / SURVEY	114	\$	-	\$	14,000.00	\$	14,000.00
NONDESTRUCTIVE WELD TESTING	118	\$	-	\$	7,684.00	\$	7,684.00
CONSTRUCTION LABOR	120	\$	-	\$	17,925.00	\$	17,925.00
REGULTRY / ENVIRON CONSULTANT	122	\$	-	\$	13,500.00	\$	13,500.00
SAFETY AND EMERGENCY RESPONSE	124	\$	1,700.00	\$	102,395.01	\$	104,095.01
WELDING & MATERIALS	138	\$	769.20	\$	12,925.00	\$	13,694.20
GASLIFT / FLOW LINE CONSTRUCTION	144	\$	-	\$	46,183.73	\$	46,183.73
ENVIRONMENTAL / PERMITTING	172	\$	10,500.00	\$	-	\$	10,500.00
LEGAL / REGULATORY	182	\$	2,307.09	\$	-	\$	2,307.09
FLOW TESTING / EQUIP	194	\$	-	\$	66,706.46	\$	66,706.46
MUD LOGGING	198	\$	17,360.00	\$	-	\$	17,360.00
WIRELINE / PERF / PUMPDOWN COSTS	200	\$	-	\$	429,755.54	\$	429,755.54
FACILITY ELECTRIC & AUTOMATION	258	\$	-	\$	190,843.41		190,843.41
ELECTRICAL	296	\$	-	\$	51,800.00		51,800.00
TRANSPORTATION	326	\$	,	_	11,772.86		
VACUUM TRUCK	328	\$	7,831.74		27,255.19 240.94		35,086.93
TRANSPORTATION / GATHERING EXP	378	\$	78.950.66	\$	159,677.25		240.94 238,627.90
Contingency	3.00% 6.25%	_	164,480.53		332,660.93	_	
Tax	0.23%		,	<del>-</del>		+-	•
Total Intangible Cost		\$	2,875,119.74	<b>&gt;</b>	5,814,913.11	>	8,690,032.86
Tangibles - Well Equipment	Code		Dry Hole Cost		After Casing Point Cost		Total Cost
CASING / LINER / FLOAT EQUIPMENT	74	\$	64,500.00	\$	-	\$	64,500.00
SURFACE CASING	210	\$	106,855.00		_	\$	106,855.00
INTERMEDIATE CASING	212	\$	397,513.08		-	\$	397,513.08
PRODUCTION CASING	216	\$	1,223,513.05	<u> </u>	-	\$	1,223,513.05
TUBING	217	\$	-,-==,==0.00	\$	94,000.00	_	94,000.00
WELLHEAD / TREE / CHOKES	218	\$	108,079.30		149,191.95	_	257,271.25
ISOLATION PACKER	222	\$	-	\$	13,959.09		13,959.09
		_		-	, , , , , , , , , , , , , , , , , , , ,	+ -	

234

236

238

\$

DOWNHOLE LIFT EQUIPMENT

LINE PIPE

TANK BATT / PROCESS EQUIP / MAINT

FLOW LINE (PIPE WH TO FACILITY)	266	\$	-	\$ 39,996.39	\$ 39,996.39
PIPELINE TO SALES	270	\$	-	\$ 9,110.71	\$ 9,110.71
METERS AND METERING EQUIPMENT	274	\$	-	\$ 19,171.69	\$ 19,171.69
VALVES, FITTINGS, PROD INSTRUM	282	\$	-	\$ 51,252.28	\$ 51,252.28
Contingency	3.00%	\$	57,013.81	\$ 15,028.26	\$ 72,042.08
Tax	6.25%	\$	114,747.53	\$ 31,308.88	\$ 150,087.66
Total Tangible Cost			2,072,221.78	\$ 547,279.25	\$ 2,623,532.28
TOTAL			4,947,341.52	\$ 6,362,192.36	\$ 11,313,565.13

Ameredev II, LLC 2901 Via Fortune, Suite 600 Austin, Texas 78746



August 23, 2023

Via Certified Return Receipt Mail Tracking No. 9589 0710 5270 0480 9100 00

Andrea Nichols 1308 Francis Street Carrollton, TX 75006

RE: Lease Offer Letter – Limited to the Bone Spring

W/2SW/4 of Sections 28

Township 25 South, Range 36 East, N.M.P.M., Lea County, New Mexico

Dear Owner.

Our records indicate that you own a 0.669642857% unleased mineral interest in W/2SW/4 of Section 28, T25S-R36E, Lea County, New Mexico, limited to the Bone Spring Formation. Ameredev Operating, LLC ("Ameredev"), hereby offers to lease your interest under the following lease terms:

Legal Description: W/2SW/4 of Section 28, T25S-R36E, N.M.P.M Lea County, NM, limited to the Bone Spring formation

**Mineral Interest:** 0.669642857% (0.53571429 NMA)

Bonus: \$1,000/net acre
Term: 3 years
Royalty Rate: 25%
Lease Form: Enclosed

Upon acceptance of this lease offer please execute the enclosed Oil, Gas & Mineral Lease in front of a notary public. The following documents are to be returned to the attention of the undersigned:

- 1.) Fully executed and notarized Oil, Gas & Mineral Lease Form
- 2.) Fully executed W-9 form.

The terms of this lease offer are subject to confirmation of record title ownership and may be rescinded at any time. The lease offer shall expire on <u>Friday, September 29<sup>th</sup>, 2023</u>. In the interest of time, if we do not reach an agreement within thirty (30) days of the date of this letter, Ameredev will apply to the New Mexico Oil Conservation Division for compulsory pooling of your interest into a horizontal spacing unit.

Thank you for your consideration of our proposal. If you have any questions, please contact me at 737-444-2997 or <u>LLaufer@ameredev.com</u>. Ameredev looks forward to working with you on this matter.

Sincerely,

Lizzy Laufer

Page 1

Lease Offer Letter dated 8/23/2023

Released to Imaging: 1/9/2024 4:20:00 PM

Ameredev II, LLC 2901 Via Fortune, Suite 600 Austin, Texas 78746



November 15, 2023

Via Certified Return Receipt Mail Tracking No. 9589 0710 5270 0480 9103 15

Susan Saunders 9105 Shorelake Drive Missouri City, TX 77459

RE: Second Attempt Lease Offer Letter – Limited to the Bone Spring

W/2SW/4 of Sections 28

Township 25 South, Range 36 East, N.M.P.M., Lea County, New Mexico

Dear Owner.

Our records indicate that you own a 0.26785714% unleased mineral interest in W/2SW/4 of Section 28, T25S-R36E, Lea County, New Mexico, limited to the Bone Spring Formation. Ameredev Operating, LLC ("Ameredev"), hereby offers to lease your interest under the following lease terms:

Legal Description: W/2SW/4 of Section 28, T25S-R36E, N.M.P.M Lea County, NM, limited to the Bone Spring formation

**Mineral Interest:** 0.26785714% (0.21428571 NMA)

Bonus: \$1,000/net acre
Term: 3 years
Royalty Rate: 25%
Lease Form: Enclosed

Upon acceptance of this lease offer please execute the enclosed Oil, Gas & Mineral Lease in front of a notary public. The following documents are to be returned to the attention of the undersigned:

- 1.) Fully executed and notarized Oil, Gas & Mineral Lease Form
- 2.) Fully executed W-9 form.

The terms of this lease offer are subject to confirmation of record title ownership and may be rescinded at any time. The lease offer shall expire on **Friday, December 17<sup>th</sup>, 2023**. In the interest of time, if we do not reach an agreement within thirty (30) days of the date of this letter, Ameredev will apply to the New Mexico Oil Conservation Division for compulsory pooling of your interest into a horizontal spacing unit.

Thank you for your consideration of our proposal. If you have any questions, please contact me at 737-444-2997 or <u>LLaufer@ameredev.com</u>. Ameredev looks forward to working with you on this matter.

Sincerely,

Lizzy Laufer

Page 1

Lease Offer Letter dated 8/23/2023

Released to Imaging: 1/9/2024 4:20:00 PM

#### **Chronology Efforts:**

- **8/23/23** Well proposals, AFE's and lease offer letters mailed via certified mail to all unleased mineral owners.
- **11/03/23 to Present** Used computer data services to locate last known address, relatives and phone numbers for unlocatable parties. Sent lease offer and proposal letters to multiple addresses listed on computer data services. Called phone numbers listed on computer data services.
- **11/03/23** Well proposal and AFEs send via certified mail and email to all working interest owners (Oxy Y-1 Company, CRP XII, LLC, Teton Range Operating, LLC, West Pecos Trading Company, LLC, and Roy G. Barton Jr.)
- **11/03/23 to Present**—Email correspondence with CRP XII, LLC regarding development plan and technical questions.
- **11/06/2023** Phone call and email correspondence with West Pecos Trading Company, LLC regarding development plan and technical questions
- **11/06/23 to Present**—Email correspondence with Oxy regarding development plan and technical questions
- **11/07/23**—Email correspondence with Erin Frankenfield at Teton Range regarding Tea Olive development. Teton Range said they would participate under approved order and not the JOA.
- **11/08/2023** Sent all working interest owners copy of proposed JOA for the Tea Olive Fed Com 25 36 33 71H.
- 11/08/23- Send second attempt lease offer via email to Caddo Minerals.
- **11/14/2023** Second attempt lease offer/proposal letters mailed via certified mail to all unleased mineral owners.

Received by OCD: 1/4/2024 3:24:46 PM

Page 26 of 40

STATE OF NEW MEXICO
ENERGY, MINERALS AND NATURAL RESOURCES DEPARTMENT
OIL CONSERVATION DIVISION

APPLICATIONS OF AMEREDEV OPERATING, LLC FOR COMPULSORY POOLING, LEA COUNTY, NEW MEXICO.

**CASE NO. 234084** 

SELF-AFFIRMED STATEMENT OF PARKER FOY

1. My name is Parker Foy. I work for Ameredev Operating, LLC ("Ameredev") as a

Geologist.

2. I have previously testified before the New Mexico Oil Conservation Division

("Division") as an expert witness in petroleum geology matters. My credentials as a petroleum

geologist have been accepted by the Division and made a matter of record.

3. I am familiar with the applications filed by Ameredev in this case, and I have

conducted a geologic study of the lands in the subject area.

4. Ameredev Exhibit D-1 is a locator map that shows Ameredev's acreage in yellow

and the path of the proposed wellbore. Nearby wells that are producing in the target formation are

marked with green dots. This map also shows the location of the Capitan Reef Complex.

5. Ameredev Exhibit D-2 is a subsea structure map that I prepared for the targeted

interval within the Bone Spring formation, with a contour interval of 50 feet. The structure map

shows the Bone Spring gently dipping to the southwest. The Bone Spring structure appears

consistent across the proposed wellbore paths. I do not observe any faulting, pinchouts, or other

geologic impediments to horizontally drilling the well proposed in this spacing unit.

BEFORE THE OIL CONSERVATION DIVISION
Santa Fe, New Mexico
Exhibit No. D
Submitted by: Ameredev Operating, LLC
Hearing Date: January 4, 2024

Case No. 24084

- 6. Ameredev Exhibit D-3 shows a line of cross-section in red consisting of wells penetrating the Bone Spring formation that I used to construct a stratigraphic cross-section from A to A'. I consider these wells to be representative of the geology in the area.
- displaying open-hole logs run over the target formations from three representative wells denoted from A to A'. For each well in the cross-sections, the exhibit shows the following logs: gamma ray, resistivity, and porosity. The targeted interval is labeled and marked on the left side of the cross-sections. The logs in the cross-sections demonstrate that the interval is continuous across the entire spacing unit.
- 8. In my opinion, standup orientation of the proposed wells is the appropriate orientation for horizontal well development in this area because it is near perpendicular to the maximum horizontal stress of the area.
- 9. Based on my geologic study, the Bone Spring formation underlying the subject area is suitable for development by horizontal wells and the acreage comprising the proposed spacing units will contribute more-or-less equally to the production from the wellbore. I have not identified any geologic impediments to drilling horizontal wells in the area of the spacing unit proposed.
- 10. In my opinion, horizontal drilling will be the most efficient method to develop this acreage, to prevent the drilling of unnecessary wells, and to result in the greatest ultimate recovery, and that approving Ameredev's application will be in the best interest of conservation, the prevention of waste, and protection of correlative rights.
- 11. **Ameredev's Exhibits D-1 through D-4** were either prepared by me or compiled under my direction and supervision.

12. I affirm under penalty of perjury under the laws of the State of New Mexico that the foregoing statements are true and correct. I understand that this self-affirmed statement will be used as written testimony in this case. This statement is made on the date next to my signature

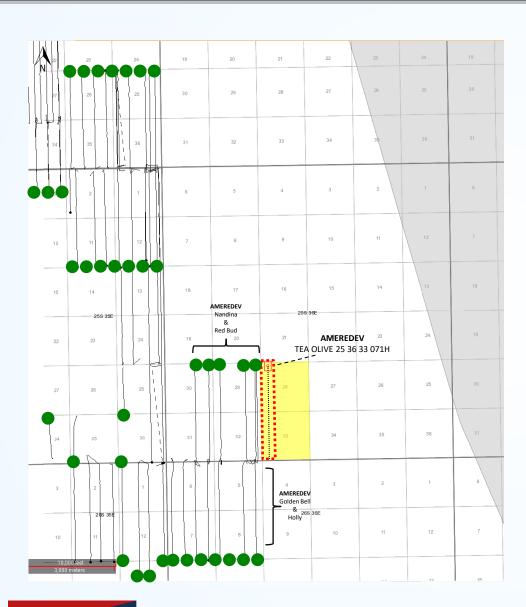
below.

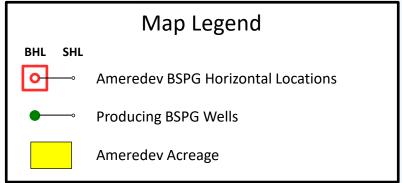
Parker Foy

Date

12/20/27

## Bone Spring Pool - Tea Olive 25 36 33 071H



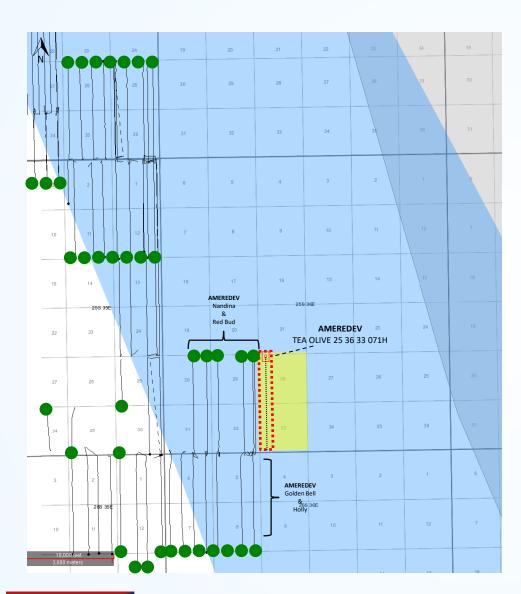


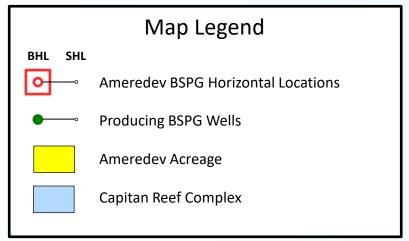
**BEFORE THE OIL CONSERVATION DIVISION** 

Santa Fe, New Mexico Exhibit No. D-1

Submitted by: Ameredev Operating, LLC
Hearing Date: January 4, 2024
Case No. 24084

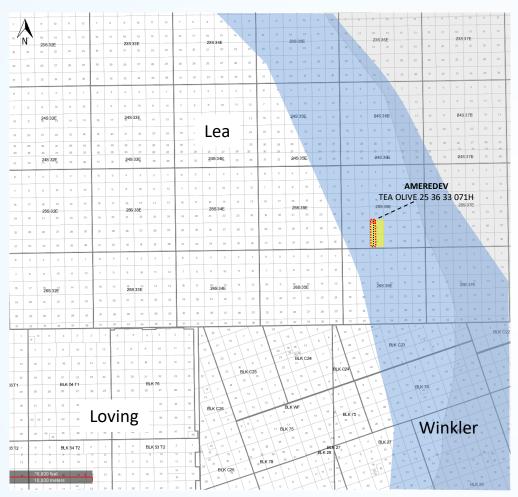
## Bone Spring Pool — Capitan Reef Complex

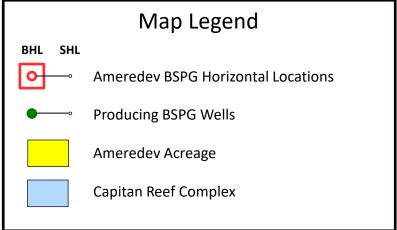




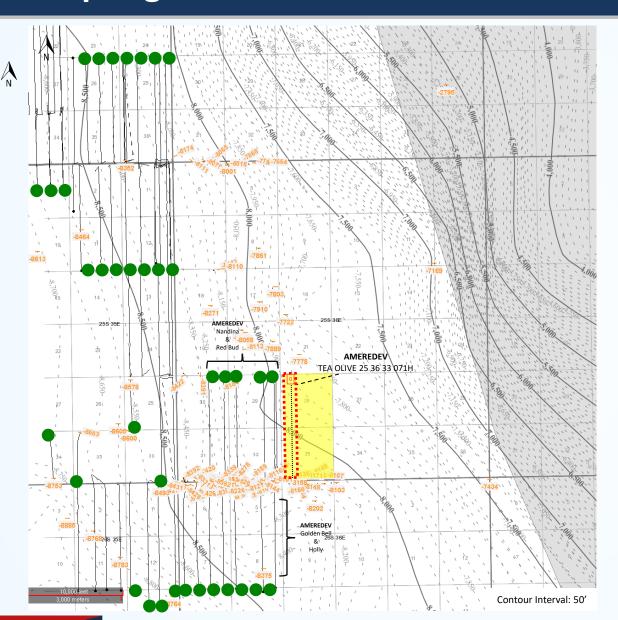


## Bone Spring Pool - Capitan Reef Complex





## Bone Spring Pool — BSPG Structure Map (Subsea Depth)

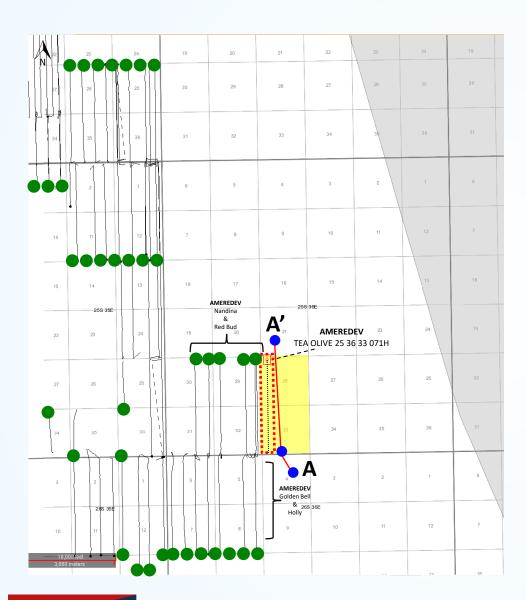


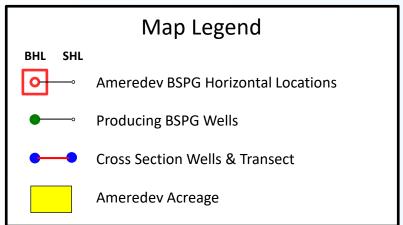


BEFORE THE OIL CONSERVATION DIVISION
Santa Fe, New Mexico
Exhibit No. D-2
Submitted by: Ameredey Operating, LLC

Submitted by: Ameredev Operating, LLC
Hearing Date: January 4, 2024
Case No. 24084

## Bone Spring Pool – Cross Section Map





BEFORE THE OIL CONSERVATION DIVISION

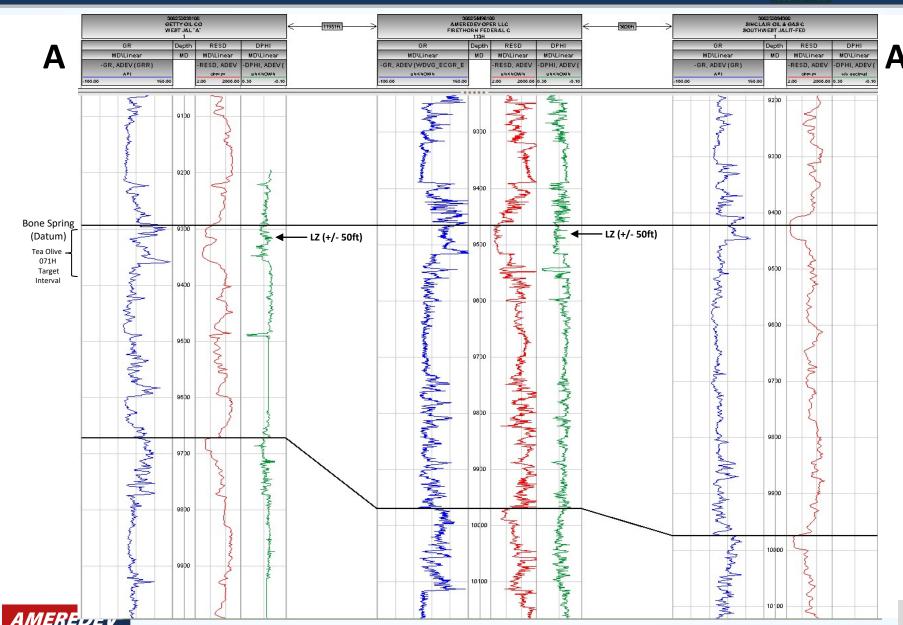
Santa Fe, New Mexico
Exhibit No. D-3
Submitted by: Ameredev Operating, LLC

Hearing Date: January 4, 2024 Case No. 24084

# Bone Spring Pool - Stratigraphic Cross Section

Released to Imaging: 1/9/2024 4:20:00 PM

Submitted by: Ameredev Operating, LLC
Hearing Date: January 4, 2024
Case No. 24084



STATE OF NEW MEXICO ENERGY, MINERALS AND NATURAL RESOURCES DEPARTMENT OIL CONSERVATION DIVISION

APPLICATIONS OF AMEREDEV OPERATING, LLC FOR COMPULSORY POOLING, LEA COUNTY, NEW MEXICO.

**CASE NO. 24084** 

## SELF-AFFIRMED STATEMENT OF PAULA M. VANCE

- 1. I am attorney in fact and authorized representative of Ameredev Operating, LLC ("Ameredev"), the Applicant herein. I have personal knowledge of the matters addressed herein and am competent to provide this self-affirmed statement.
- 2. The above-referenced application and notice of the hearing on this application was sent by certified mail to the affected parties on the date set forth in the letter attached hereto.
- 3. The spreadsheet attached hereto contains the names of the parties to whom notice was provided.
- 4. The spreadsheet attached hereto contains the information provided by the United States Postal Service on the status of the delivery of this notice as of December 29, 2023.
- 5. I caused a notice to be published to all parties subject to these compulsory pooling proceedings. An affidavit of publication from the publication's legal clerk with a copy of the notice publication is attached herein.
- 6. I affirm under penalty of perjury under the laws of the State of New Mexico that the foregoing statements are true and correct. I understand that this self-affirmed statement will be used as written testimony in this case. This statement is made on the date next to my signature below.

BEFORE THE OIL CONSERVATION DIVISION
Santa Fe, New Mexico
Exhibit No. E
Submitted by: Ameredev Operating, LLC
Hearing Date: January 4, 2024
Case No. 24084

Patriva

Paula M. Vance

1	2/2	$\alpha / \alpha$	$\alpha \alpha \alpha$
- 1	,,,,	u / /	11/3
	414	ノレム	023

Date



Paula M. Vance Associate Phone (505) 988-4421 Email pmvance@hollandhart.com

December 15, 2023

#### VIA CERTIFIED MAIL CERTIFIED RECEIPT REQUESTED

TO: ALL INTEREST OWNERS SUBJECT TO POOLING PROCEEDINGS

Application of Ameredev Operating, LLC for Compulsory Pooling, Lea Re: County, New Mexico: Tea Olive Fed Com 25 36 33 71H Well

Ladies & Gentlemen:

This letter is to advise you that Ameredev Operating, LLC has filed the enclosed application with the New Mexico Oil Conservation Division. A hearing has been requested before a Division Examiner on January 4, 2024, and the status of the hearing can be monitored through the Division's website at https://www.emnrd.nm.gov/ocd/.

Due to the remodeling of the state building where the New Mexico Oil Conservation Division is located, hearings will be conducted remotely beginning at 8:15 a.m. To participate in the electronic hearing, see the instructions posted on the OCD Hearings website: https://www.emnrd.nm.gov/ocd/hearing-info/.

You are not required to attend this hearing, but as an owner of an interest that may be affected by this application, you may appear and present testimony. Failure to appear at that time and become a party of record will preclude you from challenging the matter at a later date. Parties appearing in cases are required to file a Pre-hearing Statement four business days in advance of a scheduled hearing that complies with the provisions of NMAC 19.15.4.13.B.

If you have any questions about this matter, please contact Lizzy Laufer at (737) 444-2997 or llaufer@ameredev.com.

Sincerely,

Paula M. Vance

ATTORNEY FOR AMEREDEV OPERATING, LLC

#### Ameredev - Tea Olive 71H - Case no. 24084 Postal Delivery Report

						Your item has been delivered to
						an agent for final delivery in
						HOUSTON, TX 77046 on
9414811898765496136053	OXY Y-1 Company	5 GREENWAY PLZ STE 110	HOUSTON	TX		December 20, 2023 at 10:46 am.
						Your item was picked up at the
9414811898765496136466	Jeremy Young	2105 KINGS RD	CARROLLTON	TX	75007-3227	post office at 11:14 am on
						Your item was delivered to an
						individual at the address at 2:35
9414811898765496136497	Jeremy Young	1101 CHERRYTREE DR	ARLINGTON	TX		pm on December 19, 2023 in
						We attempted to deliver your
						item at 5:33 pm on December
						19, 2023 in DALLAS, TX 75254
9414811898765496136442	Andrea Nichols	14100 MONTFORT DR APT 1236	DALLAS	TX	75254-3021	and a notice was left because an
						Your package will arrive later
						than expected, but is still on its
9414811898765496136435	Andreah Nichols	1308 FRANCIS ST	CARROLLTON	TX	75006-7247	way. It is currently in transit to
						Your package will arrive later
						than expected, but is still on its
9414811898765496136473	Sandra Ruth Koval	16 MANGROVE CT N	HOMOSASSA	FL	34446-4509	way. It is currently in transit to
						Your package will arrive later
						than expected, but is still on its
9414811898765496136510	Sherrie Lynn Payne	13051 GRAN BAY PKWY UNIT 1101	JACKSONVILLE	FL	32258-6509	way. It is currently in transit to
						Your item was forwarded to a
						different address at 3:44 pm on
						December 20, 2023 in FAIRFAX,
9414811898765496136558	Sherrie Lynn Payne	13290A BLUEBERRY LN APT 101	FAIRFAX	VA	22033-4143	VA. This was because of
						Your item was returned to the
						sender at 2:35 pm on December
						22, 2023 in FALLS CHURCH, VA
9414811898765496136565	David Newton Payne, Jr.	2300 PIMMIT DR APT 404	FALLS CHURCH	VA	22043-2816	22043 because the forwarding
						Your item was delivered to an
						individual at the address at 12:24
9414811898765496136527	David Newton Payne, Jr.	2004 MACDOWELL ST	ROCKVILLE	MD	20851-1574	pm on December 20, 2023 in
						Your item was delivered to an
						individual at the address at 10:34
9414811898765496136060	CRP XII, LLC	6301 WATERFORD BLVD STE 215	OKLAHOMA CITY	ОК	73118-1126	am on December 20, 2023 in
						Your item was picked up at a
9414811898765496136008	Teton Range Operating, LLC	970 W. BROADWAY STREET E	JACKSON	WY	83002	postal facility at 6:07 am on
						This is a reminder to arrange for
9414811898765496136091	Susan R. Saunders	9105 SHORELAKE DR	MISSOURI CITY	TX	77459-7561	redelivery of your item or your

Received by OCD: 1/4/2024 3:24:46 PM

#### Ameredev - Tea Olive 71H - Case no. 24084 Postal Delivery Report

						Your item was delivered to an
						individual at the address at 5:16
9414811898765496136046	Cathy C. Lucas	6503 MOUNT HOOD DR	BAKERSFIELD	CA	93309-2499	pm on December 20, 2023 in
						This is a reminder to arrange for
9414811898765496136084	Francis A. Sanders	1503 CENTRAL AVE NW UNIT 114	ALBUQUERQUE	NM	87104-1181	redelivery of your item or your
						Your item was delivered to an
						individual at the address at 8:23
9414811898765496136039	Mary Kay Lundwall	1224 E 18TH AVE	SPOKANE	WA	99203-3410	am on December 23, 2023 in
						Your item was delivered to an
						individual at the address at 1:27
9414811898765496136077	Roy G. Barton Jr.	1919 N TURNER ST	HOBBS	NM	88240-2712	pm on December 19, 2023 in
						Your item was delivered to an
						individual at the address at 10:23
9414811898765496136459	Charles Frederick Chambers Fam	11818 VILLAGE PARK CIR	HOUSTON	TX	77024-4418	am on December 20, 2023 in

## **Affidavit of Publication**

STATE OF NEW MEXICO COUNTY OF LEA

I, Daniel Russell, Publisher of the Hobbs News-Sun, a newspaper published at Hobbs, New Mexico, solemnly swear that the clipping attached hereto was published in the regular and entire issue of said newspaper, and not a supplement thereof for a period of 1 issue(s).

> Beginning with the issue dated December 17, 2023 and ending with the issue dated December 17, 2023.

Publisher

Sworn and subscribed to before me this 17th day of December 2023.

usselwth Black

Business Manager

My commission expires January 29, 2027 (Seal)

This newspaper is duly qualified to publish legal notices or advertisements within the meaning of Section 3, Chapter 167, Laws of 1937 and payment of fees for said publication has been made.

LEGAL NOTICE December 17, 2023

STATE OF NEW MEXICO
ENERGY, MINERALS AND NATURAL RESOURCES DEPARTMENT
OIL CONSERVATION DIVISION
SANTA FE, NEW MEXICO

The State of New Mexico, Energy Minerals and Natural Resources Department, Oil Conservation Division ("Division") hereby gives notice that the Division will hold public hearings before a hearing examiner on the following cases. The hearings will be conducted remotely on Thursday, January 4, 2024, beginning at 8:15 a.m. To participate in the hearings, see the instructions posted below. The docket may be viewed at https://www.emnrd.nm.gov/ocd/hearing-info/ or obtained from Sheila Apodaca, at Sheila.Apodaca@emnrd.nm.gov/ Documents filed in these cases may be viewed at https://ocdimage.emnrd.nm.gov/lmaging/Default.aspx. If you are an individual with a disability who needs a reader, amplifier, qualified sign language interpreter, or other form of auxiliary aid or service to attend or participate in a hearing, contact Sheila Apodaca at Sheila.Apodaca@emnrd.nm.gov, or the New Mexico Relay Network at 1-800-659-1779, no later than December 24, 2023.

Persons may view and participate in the hearings through the following link: https://nmemnrd.webex.com/nmemnrd/j.php?MTID=mdc8645ccf2c0febe64ceac720dd750a3

Webinar number: 2484 878 5178

Join by video system: Dial 24848785178@nmemnrd.webex.com You can also dial 173.243.2.68 and enter your webinar number.

Join by phone: 1-844-992-4726 United States Toll Free +1-408-418-9388 United States Toll

Access code: 2484 878 5178
Panelist password: bxEpP3Je3a5 (29377353 from phones and video systems)

STATE OF NEW MEXICO TO: All named parties and persons having any right, title, interest or claim in the following case and notice to the public.

(NOTE: All land descriptions herein refer to the New Mexico Principal Meridian whether or not so stated.)

To: All affected interest owners, including: OXY Y-1 Company; CRP XII, LLC; Teton Range Operating, LLC; Susan R. Saunders, her heirs and devisees; Cathy C. Lucas, her heirs and devisees; Francis A. Sanders, his or her heirs and devisees; Mary Kay Lundwall, her heirs and devisees; Roy G. Barton Jr., his heirs and devisees; Charles Frederick Chambers Family Trust; Jeremy Young, his heirs and devisees; Andrea Nichols, her heirs and devisees; Andrea Nichols, her heirs and devisees; Sandra Ruth Koval, her heirs and devisees; Sherrie Lynn Payne, her heirs and devisees; David Newton Payne, Jr., his heirs and devisees, and ESTATE OF JACK NICHOLS ROYAL, DECEASED NO KNOWN ADDRESS, his heirs and devisees.

Case No. 24084: Application of Ameredev Operating, LLC for Compulsory Pooling, Lea County, New Mexico. Applicant in the above-styled cause seeks an order pooling all uncommitted mineral owners in a standard 320-acre, more or less, horizontal well spacing unit in the Bone Spring formation underlying the W/2 W/2 of Sections 28 and 33, Township 25 South, Range 36 East, NMPM, Lea County, New Mexico. Ameredev seeks to initially dedicate the above-referenced spacing unit to the proposed Tea Olive 25-36-33 Fed Com 71H, to be horizontally drilled from a surface location in the NW/4 NW/4 (Unit D) of Section 4. Township 26 South, Range 36 East, a first take point from the SW/4 SW/4 of Section 33, Township 25 South, Range 36 East, to a bottom hole location in the NW/4 NW/4 (Unit D) of Section 28, Township 25 South, Range 36 East. Also, to be considered will be the cost of drilling and completing the well and the allocation of the cost thereof as well as actual operating costs and charges for supervision, designation of Ameredev Operating, LLC as operator of the well, and a 200% charge for risk involved in drilling said well. Said area is located approximately 5 miles southwest of Jal, New Mexico.

67100754

00285825

HOLLAND & HART LLC PO BOX 2208 SANTA FE, NM 87504-2208

69: CF9 'H<9 'C=@7 CBG9 FJ5 H±CB '8 =J =G±CB'
GUbHJ: YžBYk 'A YI ]W:
91 \ ]V]hBc":
Gi Va ]HYX'Vm'5a YfYXYj 'CdYfUn]b[ ž@@7'
< YUf]b[ '8 UhY. >Ubi Ufm( ž&\$&(
7 UgY'Bc "&( \$, (