# STATE OF NEW MEXICO DEPARTMENT OF ENERGY, MINERALS AND NATURAL RESOURCES OIL CONSERVATION DIVISION

APPLICATION OF E.G.L. RESOURCES, INC. TO EXTEND TIME TO COMMENCE DRILLING OPERATIONS, LEA COUNTY, NEW MEXICO.

**CASE NO. 24210 ORDER NO. R-22554** 

### **EXHIBIT INDEX**

Exhibit A	Self-Affirmed Statement of Matthew Langhoff
A-1	Application & Proposed Notice of Hearing
A-2	Order No. R-22554
Exhibit B	Self-Affirmed Statement of Dana S. Hardy
B-1	Sample Notice Letter to All Interested Parties
B-2	Chart of Notice to All Interested Parties
B-3	Copies of Certified Mail Receipts and Returns
B-4	Affidavit of Publication from February 20, 2024

# STATE OF NEW MEXICO DEPARTMENT OF ENERGY, MINERALS AND NATURAL RESOURCES OIL CONSERVATION DIVISION

APPLICATION OF E.G.L. RESOURCES, INC. TO EXTEND TIME TO COMMENCE DRILLING OPERATIONS, LEA COUNTY, NEW MEXICO.

CASE NO. 24210 ORDER NO. R-22554

### SELF-AFFIRMED STATEMENT OF MATTHEW LANGHOFF

- 1. I am a Landman with E.G.L. Resources, Inc. ("E.G.L"). I am over 18 years of age, have personal knowledge of the matters addressed herein, and am competent to provide this Self-Affirmed Statement. I have previously testified before the New Mexico Oil Conservation Division ("Division") and my qualifications as an expert in petroleum land matters were accepted and made a matter of record.
- 2. I am familiar with the land matters involved in the above-reference case. Copies of E.G.L.'s application and proposed hearing notice are attached as **Exhibit A-1**.
- 3. The Division issued Order No. R-22554 ("Order") in Case No. 22607 on March 30, 2023. The Order: pooled all uncommitted interests in the Wolfcamp formation underlying a 320-acre, more or less, standard horizontal spacing unit comprised of the W/2 W/2 of Sections 22 and 27, Township 19 South, Range 33 East, Lea County, New Mexico ("Unit"); dedicated the Unit to the Moonraker 22-27 Fed. Com. Well No. 501H well ("Well"); and designated Applicant as operator of the Unit and Well. A copy of the Order is attached as **Exhibit A-2.**
- 4. The Order provides that it shall terminate automatically if E.G.L. fails to commence drilling the Well by March 30, 2024, unless good cause is shown.
- 5. E.G.L. has been unable to commence drilling the Well due to delays in the issuance of federal drilling permits. As a result, there is good cause for the requested extension.

E.G.L. Resources, Inc. Case No. 24210 Exhibit A

- 6. E.G.L. requests that the Division extend the deadline to commence drilling the Well to March 30, 2025.
  - 7. E.G.L. further requests the other provisions of the Order remain in force and effect.
  - 8. E.G.L. is in good standing under the statewide rules and regulations.
- 9. In my opinion, the granting of E.G.L.'s application would best serve the interests of conservation, the protection of correlative rights, and the prevention of waste.
- 10. I understand this Self-Affirmed Statement will be used as written testimony in this case. I affirm that my testimony above is true and correct and is made under penalty of perjury under the laws of the State of New Mexico. My testimony is made as of the date handwritten next to my signature below.

Matthew Langhoff

March 6, 7024 Date

# STATE OF NEW MEXICO DEPARTMENT OF ENERGY, MINERALS AND NATURAL RESOURCES OIL CONSERVATION DIVISION

APPLICATION OF E.G.L. RESOURCES, INC. TO EXTEND TIME TO COMMENCE DRILLING OPERATIONS, LEA COUNTY, NEW MEXICO.

**CASE NO. 24210 ORDER NO. R-22554** 

### **APPLICATION**

E.G.L. Resources, Inc. ("E.G.L." or "Applicant") (OGRID No. 192373) files this application with the Oil Conservation Division ("Division") requesting a one-year extension of time to commence drilling operations under Order No. R-22554 ("Order"). In support of this application, E.G.L. states the following.

- 1. The Division entered the Order in Case No. 22607 on March 30, 2023.
- 2. The Order pooled all uncommitted interests in the Wolfcamp formation underlying a 320-acre, more or less, standard horizontal spacing unit comprised of the W/2 W/2 of Sections 22 and 27, Township 19 South, Range 33 East, Lea County, New Mexico ("Unit") and dedicated the Unit to the Moonraker 22-27 Fed. Com. Well No. 501H ("Well").
  - 3. The Order designated Applicant as operator of the Unit and Well.
- 4. Paragraph 19 of the Order requires Applicant to commence drilling the Well within one (1) year of the date of the Order unless Applicant obtains a time extension from the Division Director for good cause shown.
- 5. Applicant's ability to commence drilling the Well has been impacted by delays in the issuance of federal drilling permits.
- 6. Accordingly, Applicant requests that the Division extend the deadline to commence drilling the Well until March 30, 2025.

E.G.L. Resources, Inc. Case No. 24210 Exhibit A-1 7. Good cause exists for the requested extension.

WHEREFORE, Applicant requests this application be set for hearing on March 7, 2024, and after notice and hearing, the Division extend the deadline to commence drilling the Well under the Order until March 30, 2025.

Respectfully submitted,

HINKLE SHANOR LLP

/s/ Dana S. Hardy

Dana S. Hardy
Jaclyn M. McLean
P.O. Box 2068
Santa Fe, NM 87504-2068
Phone: (505) 982-4554
dhardy@hinklelawfirm.com
jmclean@hinklelawfirm.com
Attorneys for E.G.L. Resources, Inc.

Application of E.G.L. Resources, Inc. to Extend Time to Commence Drilling Operations, Lea County, New Mexico. E.G.L. Resources, Inc. ("Applicant") seeks an order extending the deadline to commence drilling operations under Order No. R-22554 ("Order"). The Order, which was issued on March 30, 2023: pooled all uncommitted interests in the Wolfcamp formation underlying a 320-acre, more or less, standard horizontal spacing unit comprised of the W/2 W/2 of Sections 22 and 27, Township 19 South, Range 33 East, Lea County, New Mexico ("Unit"); dedicated the Unit to the Moonraker 22-27 Fed. Com. Well No. 501H ("Well"); and designated Applicant as operator of the Unit and Well. Applicant requests the Division extend the deadline to commence drilling the Well until March 30, 2025. The Well is located approximately 8.5 miles northeast of Halfway, New Mexico.

## STATE OF NEW MEXICO ENERGY, MINERALS AND NATURAL RESOURCES DEPARTMENT OIL CONSERVATION DIVISION

IN THE MATTER OF APPLICATION FOR COMPULSORY POOLING SUBMITTED BY EGL RESOURCES INC

CASE NO. 22607 ORDER NO. R-22554

### <u>ORDER</u>

The Director of the New Mexico Oil Conservation Division ("OCD"), having heard this matter through a Hearing Examiner on November 17, 2022, and after considering the testimony, evidence, and recommendation of the Hearing Examiner, issues the following Order.

### FINDINGS OF FACT

- 1. EGL Resources Inc. ("Operator") submitted an application ("Application") to compulsory pool the uncommitted oil and gas interests within the spacing unit ("Unit") described in Exhibit A. The Unit is expected to be a standard horizontal spacing unit. 19.15.16.15(B) NMAC. Operator seeks to be designated the operator of the Unit.
- 2. Operator will dedicate the well(s) described in Exhibit A ("Well(s)") to the Unit.
- 3. Operator proposes the supervision and risk charges for the Well(s) described in Exhibit A.
- 4. Operator identified the owners of uncommitted interests in oil and gas minerals in the Unit and provided evidence that notice was given.
- 5. The Application was heard by the Hearing Examiner on the date specified above, during which Operator presented evidence through affidavits in support of the Application. No other party presented evidence at the hearing.

### **CONCLUSIONS OF LAW**

- 6. OCD has jurisdiction to issue this Order pursuant to NMSA 1978, Section 70-2-17.
- 7. Operator is the owner of an oil and gas working interest within the Unit.
- 8. Operator satisfied the notice requirements for the Application and the hearing as required by 19.15.4.12 NMAC.
- 9. OCD satisfied the notice requirements for the hearing as required by 19.15.4.9 NMAC.
- 10. Operator has the right to drill the Well(s) to a common source of supply at the

E.G.L. Resources, Inc. Case No. 24210 Exhibit A-2

Released to Imaging: 3/19/2024 9:04:05 AM

- depth(s) and location(s) in the Unit described in Exhibit A.
- 11. The Unit contains separately owned uncommitted interests in oil and gas minerals.
- 12. Some of the owners of the uncommitted interests have not agreed to commit their interests to the Unit.
- 13. The pooling of uncommitted interests in the Unit will prevent waste and protect correlative rights, including the drilling of unnecessary wells.
- 14. This Order affords to the owner of an uncommitted interest the opportunity to produce his just and equitable share of the oil or gas in the pool.

### **ORDER**

- 15. The uncommitted interests in the Unit are pooled as set forth in Exhibit A.
- 16. The Unit shall be dedicated to the Well(s) set forth in Exhibit A.
- 17. Operator is designated as operator of the Unit and the Well(s).
- 18. If the location of a well will be unorthodox under the spacing rules in effect at the time of completion, Operator shall obtain the OCD's approval for a non-standard location in accordance with 19.15.16.15(C) NMAC.
- 19. The Operator shall commence drilling the Well(s) within one year after the date of this Order, and complete each Well no later than one (1) year after the commencement of drilling the Well.
- 20. This Order shall terminate automatically if Operator fails to comply with Paragraph 19 unless Operator obtains an extension by amending this Order for good cause shown.
- 21. The infill well requirements in 19.15.13.9 NMAC through 19.15.13.12 NMAC shall be applicable.
- 22. Operator shall submit each owner of an uncommitted working interest in the pool ("Pooled Working Interest") an itemized schedule of estimated costs to drill, complete, and equip the well ("Estimated Well Costs").
- 23. No later than thirty (30) days after Operator submits the Estimated Well Costs, the owner of a Pooled Working Interest shall elect whether to pay its share of the Estimated Well Costs or its share of the actual costs to drill, complete and equip the well ("Actual Well Costs") out of production from the well. An owner of a Pooled Working Interest who elects to pay its share of the Estimated Well Costs shall render payment to Operator no later than thirty (30) days after the expiration of the election period, and shall be liable for operating costs, but not risk charges, for the

CASE NO. 22607 ORDER NO. R-22554

Page 2 of 7

well. An owner of a Pooled Working Interest who fails to pay its share of the Estimated Well Costs or who elects to pay its share of the Actual Well Costs out of production from the well shall be considered to be a "Non-Consenting Pooled Working Interest."

- 24. No later than one hundred eighty (180) days after Operator submits a Form C-105 for a well, Operator shall submit to each owner of a Pooled Working Interest an itemized schedule of the Actual Well Costs. The Actual Well Costs shall be considered to be the Reasonable Well Costs unless an owner of a Pooled Working Interest files a written objection no later than forty-five (45) days after receipt of the schedule. If an owner of a Pooled Working Interest files a timely written objection, OCD shall determine the Reasonable Well Costs after public notice and hearing.
- 25. No later than sixty (60) days after the expiration of the period to file a written objection to the Actual Well Costs or OCD's order determining the Reasonable Well Costs, whichever is later, each owner of a Pooled Working Interest who paid its share of the Estimated Well Costs shall pay to Operator its share of the Reasonable Well Costs that exceed the Estimated Well Costs, or Operator shall pay to each owner of a Pooled Working Interest who paid its share of the Estimated Well Costs its share of the Estimated Well Costs that exceed the Reasonable Well Costs.
- 26. The reasonable charges for supervision to drill and produce a well ("Supervision Charges") shall not exceed the rates specified in Exhibit A, provided however that the rates shall be adjusted annually pursuant to the COPAS form entitled "Accounting Procedure-Joint Operations."
- 27. No later than within ninety (90) days after Operator submits a Form C-105 for a well, Operator shall submit to each owner of a Pooled Working Interest an itemized schedule of the reasonable charges for operating and maintaining the well ("Operating Charges"), provided however that Operating Charges shall not include the Reasonable Well Costs or Supervision Charges. The Operating Charges shall be considered final unless an owner of a Pooled Working Interest files a written objection no later than forty-five (45) days after receipt of the schedule. If an owner of a Pooled Working Interest files a timely written objection, OCD shall determine the Operating Charges after public notice and hearing.
- 28. Operator may withhold the following costs and charges from the share of production due to each owner of a Pooled Working Interest who paid its share of the Estimated Well Costs: (a) the proportionate share of the Supervision Charges; and (b) the proportionate share of the Operating Charges.
- 29. Operator may withhold the following costs and charges from the share of production due to each owner of a Non-Consenting Pooled Working Interest: (a) the proportionate share of the Reasonable Well Costs; (b) the proportionate share

of the Supervision and Operating Charges; and (c) the percentage of the Reasonable Well Costs specified as the charge for risk described in Exhibit A.

- 30. Operator shall distribute a proportionate share of the costs and charges withheld pursuant to paragraph 29 to each Pooled Working Interest that paid its share of the Estimated Well Costs.
- 31. Each year on the anniversary of this Order, and no later than ninety (90) days after each payout, Operator shall provide to each owner of a Non-Consenting Pooled Working Interest a schedule of the revenue attributable to a well and the Supervision and Operating Costs charged against that revenue.
- 32. Any cost or charge that is paid out of production shall be withheld only from the share due to an owner of a Pooled Working Interest. No cost or charge shall be withheld from the share due to an owner of a royalty interests. For the purpose of this Order, an unleased mineral interest shall consist of a seven-eighths (7/8) working interest and a one-eighth (1/8) royalty interest.
- 33. Except as provided above, Operator shall hold the revenue attributable to a well that is not disbursed for any reason for the account of the person(s) entitled to the revenue as provided in the Oil and Gas Proceeds Payment Act, NMSA 1978, Sections 70-10-1 *et seq.*, and relinquish such revenue as provided in the Uniform Unclaimed Property Act, NMSA 1978, Sections 7-8A-1 *et seq.*
- 34. The Unit shall terminate if (a) the owners of all Pooled Working Interests reach a voluntary agreement; or (b) the well(s) drilled on the Unit are plugged and abandoned in accordance with the applicable rules. Operator shall inform OCD no later than thirty (30) days after such occurrence.
- 35. OCD retains jurisdiction of this matter for the entry of such orders as may be deemed necessary.

STATE OF NEW MEXICO OIL CONSERVATION DIVISION

DYLAN M-FOGE DIRECTOR (ACTING)

DMF/jrh

Date: 3/30/23

### Exhibit A

ALL INFORMATION IN THE APPLICA	TION MUST BE SUPPORTED BY SIGNED AFFIDAVITS
Case:	22607
Date:	November 17, 2022
Applicant	E.G.L. Resources, Inc.
Designated Operator & OGRID	
(affiliation if applicable)	E.G.L. Resources, Inc./OGRID No.192373
Applicant's Counsel:	James Bruce
Case Title:	Application of E.G.L. Resources, Inc. for Compulsory Pooling, Lea County, New Mexico
Entries of Appearance/Intervenors:	EOG Resources, Inc./Holland & Hart LLP
Well Family	Moonraker Wolfcamp wells
Formation/Pool	
Formation Name(s) or Vertical Extent:	Wolfcamp formation
Primary Product (Oil or Gas):	Oil
Pooling this vertical extent:	Wolfcamp formation
Pool Name and Pool Code:	Wildcat; Wolfcamp (Oil)
Well Location Setback Rules:	Current horizontal well rules
Spacing Unit Size:	Quarter-quarter sections/40 acres
Spacing Unit	
Type (Horizontal/Vertical)	Horizontal
Size (Acres)	320 acres
Building Blocks:	
Orientation:	North - South
Description: TRS/County	W/2W/2 §22 and W/2W/2 §27-19S-33E, NMPM, Lea County
Standard Horizontal Well Spacing Unit (Y/N), If No, describe	Yes
Other Situations	
Depth Severance: Y/N. If yes, description	No
Proximity Tracts: If yes, description	
Proximity Defining Well: if yes, description	
Applicant's Ownership in Each Tract	Exhibit 2-A
Well(s)	
Name & API (if assigned), surface and bottom hole location, footages,	Moonraker 22-27 Fed. Com. Well No. 501H API No. 30-015-Pending
completion target, orientation,	SHL: 497 FSL & 1301 FWL §15
completion status (standard or non-	BHL: 100 FSL & 660 FWL §27
standard)	FTP: 100 FNL & 660 FWL §22
	LTP: 100 FSL & 660 FWL §27 Wolfcamp /TVD 10880 feet/MD 21595 feet
Horizontal Well First and Last Take	See above

Released to Imaging: 11/15/2022 10:54:54 AM

Completion Target (1/37/1127/611): 44/34/414 MD)	See above	Page 37 of
AFE Capex and Operating Costs		
Drilling Supervision/Month \$	\$8500	
Production Supervision/Month \$	\$800	5
Justification for Supervision Costs	Exhibit 2, page 2	
Requested Risk Charge	Cost + 200%/Exhibit 2, page 2	
Notice of Hearing	665t · 26679 Exmiss = 9 page =	
Proposed Notice of Hearing	Exhibit 1	
Proof of Mailed Notice of Hearing (20		
days before hearing)	Exhibit 4	
Proof of Published Notice of Hearing (10		
days before hearing)		
Ownership Determination		
Land Ownership Schematic of the		
Spacing Unit	Exhibit 2-A	
Tract List (including lease numbers and	Entrate E / 1	
owners)	Exhibit 2-A	
Pooled Parties (including ownership	EXITION E /	
type)	Exhibit 2	
Unlocatable Parties to be Pooled	N/A	
Ownership Depth Severance (including	3	,
percentage above & below)	None	
Joinder	NOTE	
Sample Copy of Proposal Letter	Exhibit 2-B	
List of Interest Owners (i.e. Exhibit A of	EXHIBIT 2-B	
JOA)	Exhibit 2	
Chronology of Contact with Non-Joined		
Working Interests	Exhibit 2-B	
Overhead Rates In Proposal Letter	Exhibit 2-B	
Cost Estimate to Drill and Complete	Exhibit 2-C	
Cost Estimate to Equip Well	Exhibit 2-C	1
Cost Estimate for Production Facilities	Exhibit 2-C	
Geology		
Summary (including special		
considerations)	Exhibit 3	
Spacing Unit Schematic	Exhibit 2-A	
Gunbarrel/Lateral Trajectory Schematic	Exhibit 3-F	
Well Orientation (with rationale)	Standup/Exhibit 3	
Target Formation	Wolfcamp	
HSU Cross Section	Exhibit 3-F	
Depth Severance Discussion	Not Applicable	
Forms, Figures and Tables		
C-102	Exhibit 2-A	
Tracts	Exhibit 2-A	
Summary of Interests, Unit		
Recapitulation (Tracts)	Exhibit 2-B	
General Location Map (including basin)	Exhibit 2-A	

Released to Imaging: 11/15/2022 10:54:54 AM

stRucture es Acour Mag/282258245844	Exhibit 3-D Page 38 of 4
Cross Section Location Map (including	
wells)	Exhibits 3-A and 3-F
Cross Section (including Landing Zone)	Exhibit 3-F
Additional Information	
<b>CERTIFICATION:</b> I hereby certify that the	
information provided in this checklist is	
complete and accurate.	
Printed Name (Attorney or Party	J
Representative):	James Bruce
Signed Name (Attorney or Party	//
Representative):	4 (Mus () ruce
Date:	November 14, 2022

Released to Imaging: 11/15/2022 10:54:54 AM

STATE OF NEW MEXICO
DEPARTMENT OF ENERGY, MINERALS AND NATURAL RESOURCES
OIL CONSERVATION DIVISION

APPLICATION OF E.G.L. RESOURCES, INC. TO EXTEND TIME TO COMMENCE DRILLING OPERATIONS, LEA COUNTY, NEW MEXICO.

CASE NO. 24210 ORDER NO. R-22554

### SELF-AFFIRMED STATEMENT OF DANA S. HARDY

- 1. I am attorney in fact and authorized representative of E.G.L. Resources, Inc., the Applicant herein.
- 2. I am familiar with the Notice Letter attached as **Exhibit B-1** and caused the Notice Letter, along with the Application in this case, to be sent to the parties set out in the chart attached as **Exhibit B-2**.
- 3. Exhibit B-2 also provides the date each Notice Letter was sent and the date each return was received.
- 4. Copies of the certified mail green cards and white slips are attached as **Exhibit B-3** as supporting documentation for proof of mailing and the information provided on Exhibit B-2.
- 5. On February 20, 2024, I caused a notice to be published to all interested parties in the Hobbs News-Sun. An Affidavit of Publication from the Legal Clerk of the Hobbs News-Sun, along with a copy of the notice publication, is attached as **Exhibit B-4**.
- 6. I understand this Self-Affirmed Statement will be used as written testimony in the subject cases. I affirm that my testimony above is true and correct and it made under penalty of perjury under the laws of the State of New Mexico. My testimony is made as of the date handwritten next to my signature below.

/s/ Dana S. Hardy
Dana S. Hardy

March 15, 2024

Date

E.G.L. Resources, Inc. Case No. 24210 Exhibit B



### HINKLE SHANOR LLP

#### ATTORNEYS AT LAW

P.O. BOX 2068 SANTA FE, NEW MEXICO 87504 505-982-4554 (FAX) 505-982-8623

> WRITER: Dana S. Hardy, Partner dhardy@hinklelawfirm.com

February 16, 2024

### <u>VIA CERTIFIED MAIL</u> <u>RETURN RECEIPT REQUESTED</u>

### TO ALL PARTIES ENTITLED TO NOTICE

Re: Case Nos. 24208, 24209, 24210, & 24212 – Applications of E.G.L. Resources, Inc. to Extend Time to Commence Drilling Operations Under Order Nos. R-22552, R-22553, R-22554, & R-22555, Lea County, New Mexico.

To whom it may concern:

This letter is to advise you that the enclosed applications were filed with the New Mexico Oil Conservation Division. The hearing will be conducted on **March 21**, **2024**, beginning at 8:15 a.m.

The hearing will be conducted in a hybrid fashion, both in-person at the Energy, Minerals, Natural Resources Department, Wendell Chino Building, Pecos Hall, 1220 South St. Francis Drive, 1st Floor, Santa Fe, NM 87505 and via the WebEx virtual meeting platform. To participate virtually, see the instructions posted on the OCD Hearings website: <a href="https://www.emnrd.nm.gov/ocd/hearing-info/">https://www.emnrd.nm.gov/ocd/hearing-info/</a>. You are not required to attend this hearing, but as an owner of an interest that may be affected by this application, you may appear and present testimony. Failure to appear at that time and become a party of record will preclude you from challenging the matter at a later date.

Pursuant to Division Rule 19.15.4.13.B, a party who intends to present evidence at the hearing shall file a pre-hearing statement and serve copies on other parties, or the attorneys of parties who are represented by counsel, at least four business days in advance of a scheduled hearing, but in no event later than 5:00 p.m. Mountain Time, on the Thursday preceding the scheduled hearing date. The statement must be submitted through the OCD E-Permitting system (<a href="https://www.apps.emnrd.nm.gov/ocd/ocdpermitting/">https://www.apps.emnrd.nm.gov/ocd/ocdpermitting/</a>) or via e-mail to ocd.hearings@emnrd.nm.gov and should include: the names of the parties and their attorneys, a concise statement of the case, the names of all witnesses the party will call to testify at the hearing, the approximate time the party will need to present its case, and identification of any procedural matters that are to be resolved prior to the hearing.

Please contact Matthew Langhoff, Landman, PBEX, LLC via email at mlanghoff@pbex.com if you have questions regarding these matters.

Sincerely,

/s/ Dana S. Hardy
Dana S. Hardy

E.G.L. Resources, Inc. Case No. 24210 Exhibit B-1

Enclosure

PO BOX 10 ROSWELL, NEW MEXICO 88202 (575) 622-6510 FAX (575) 623-9332 7601 JEFFERSON ST NE · SUITE 180 ALBUQUERQUE, NEW MEXICO 87109 505-858-8320 (FAX) 505-858-8321 PO BOX 2068 SANTA FE, NEW MEXICO 87504 (505) 982-4554 FAX (505) 982-8623

# STATE OF NEW MEXICO ENERGY, MINERALS AND NATURAL RESOURCES DEPARTMENT OIL CONSERVATION DIVISION

APPLICATIONS OF E.G.L. RESOURCES, INC. TO EXTEND TIME TO COMMENCE DRILLING OPERATIONS, LEA COUNTY, NEW MEXICO.

CASE NOS. 24208 – 24210 & 24212 ORDER NOS. R-22552 – R-22555

### **NOTICE LETTER CHART**

Daniel Brady, Trustee of the Daniel Brady   Living Trust	PARTY	NOTICE LETTER SENT	RETURN RECEIVED
518 Pier Avenue #7         Santa Monica, CA 90405           Elizabeth Bate Brady (address unknown)         Erin E. Brady, Trustee of the Erin E. Brady Living Trust (address unknown)           Patrick & Kimberly Brady, Co-Trustees of the Patrick Brady & Kimberly Brady Living Trust 330 Cherry Hill Ct Thousand Oaks, CA 91320         02/16/24         02/23/24           Burlington Resources Oil & Gas 600 W. Illinois Ave Midland, TX 79701         02/16/24         03/04/24           Berthstone Operating LLC 600 N. Marienfeld Suite 1000 Midland, TX 79701         02/16/24         Per USPS Tracking (Last Checked 03/15/24): 02/20/24 – Delivered to individual at the address.           Nortex Corporation 3009 Post Oak Blvd Houston, TX 77056         02/16/24         Per USPS Tracking (Last Checked 03/15/24): 02/20/24 – Delivered to individual at the address.           Spencer Family Holdings LLC 3379 S. Los Altos St Millcreek, UT 84109         02/16/24         Per USPS Tracking (Last Checked 03/15/24): Delivered to individual at the address.	ļ	02/16/24	02/26/24
Santa Monica, CA 90405	e e e e e e e e e e e e e e e e e e e		
Elizabeth Bate Brady	518 Pier Avenue #7		
(address unknown)       Erin E. Brady, Trustee of the Erin E.         Brady Living Trust (address unknown)       02/16/24       02/23/24         Patrick & Kimberly Brady, Co-Trustees of the Patrick Brady & Kimberly Brady Living Trust       02/16/24       02/23/24         330 Cherry Hill Ct Thousand Oaks, CA 91320       02/16/24       03/04/24         Burlington Resources Oil & Gas 600 W. Illinois Ave Midland, TX 79701       02/16/24       Per USPS Tracking (Last Checked 03/15/24):         600 N. Marienfeld Suite 1000 Midland, TX 79701       02/16/24       Per USPS Tracking (Last Checked 03/15/24):         Nortex Corporation 3009 Post Oak Blvd Houston, TX 77056       02/16/24       02/26/24         Occidental Permian LP 6001 Deauville Midland, TX 79706       02/16/24       Per USPS Tracking (Last Checked 03/15/24):         Midland, TX 79706       02/20/24 - Delivered to individual at the address.         Spencer Family Holdings LLC 3379 S. Los Altos St Millcreek, UT 84109       02/16/24       Per USPS Tracking (Last Checked 03/15/24):         Millcreek, UT 84109       02/20/24 - Delivered to	Santa Monica, CA 90405		
Erin E. Brady, Trustee of the Erin E. Brady Living Trust (address unknown)  Patrick & Kimberly Brady, Co-Trustees of the Patrick Brady & Kimberly Brady Living Trust 330 Cherry Hill Ct Thousand Oaks, CA 91320  Burlington Resources Oil & Gas 600 W. Illinois Ave Midland, TX 79701  Earthstone Operating LLC 600 N. Marienfeld Suite 1000  Midland, TX 79701  O2/16/24  Per USPS Tracking (Last Checked 03/15/24):  Nortex Corporation 300 Post Oak Blvd Houston, TX 77056 Occidental Permian LP 6001 Deauville Midland, TX 79706  O2/16/24  Per USPS Tracking (Last Checked 03/15/24):  O2/16/24  Per USPS Tracking (Last Checked 03/15/24):  O2/16/24  Per USPS Tracking (Last Checked 03/15/24):  O2/20/24 - Delivered to individual at the address.  Spencer Family Holdings LLC 3379 S. Los Altos St Millcreek, UT 84109  O2/20/24 - Delivered to	Elizabeth Bate Brady		
Brady Living Trust (address unknown)     Patrick & Kimberly Brady, Co-Trustees of the Patrick Brady & Kimberly Brady Living Trust     330 Cherry Hill Ct	(address unknown)		
(address unknown)         02/16/24         02/23/24           Patrick & Kimberly Brady, Co-Trustees of the Patrick Brady & Kimberly Brady Living Trust 330 Cherry Hill Ct         02/16/24         03/04/24           Thousand Oaks, CA 91320         02/16/24         03/04/24           Burlington Resources Oil & Gas 600 W. Illinois Ave Midland, TX 79701         02/16/24         Per USPS Tracking (Last Checked 03/15/24):           Midland, TX 79701         02/16/24         Per USPS Tracking (Last Checked 03/15/24):           Midland, TX 79701         02/16/24         02/20/24 - Delivered to individual at the address.           Nortex Corporation 3009 Post Oak Blvd Houston, TX 77056         02/16/24         Per USPS Tracking (Last Checked 03/15/24):           Midland, TX 79706         02/16/24         Per USPS Tracking (Last Checked 03/15/24):           Midland, TX 79706         02/20/24 - Delivered to individual at the address.           Spencer Family Holdings LLC 3379 S. Los Altos St Millcreek, UT 84109         02/16/24         Per USPS Tracking (Last Checked 03/15/24):	Erin E. Brady, Trustee of the Erin E.		
Patrick & Kimberly Brady, Co-Trustees of the Patrick Brady & Kimberly Brady Living Trust         02/16/24         02/23/24           330 Cherry Hill Ct Thousand Oaks, CA 91320         02/16/24         03/04/24           Burlington Resources Oil & Gas 600 W. Illinois Ave Midland, TX 79701         02/16/24         Per USPS Tracking (Last Checked 03/15/24):           600 N. Marienfeld Suite 1000 Midland, TX 79701         02/16/24         Per USPS Tracking (Last Checked 03/15/24):           Nortex Corporation 3009 Post Oak Blvd Houston, TX 77056         02/16/24         02/26/24           Occidental Permian LP 6001 Deauville Midland, TX 79706         02/16/24         Per USPS Tracking (Last Checked 03/15/24):           Midland, TX 79706         02/20/24 - Delivered to individual at the address.           Spencer Family Holdings LLC 379 S. Los Altos St Millcreek, UT 84109         02/16/24         Per USPS Tracking (Last Checked 03/15/24):           Millcreek, UT 84109         02/20/24 - Delivered to	Brady Living Trust		
of the Patrick Brady & Kimberly Brady Living Trust 330 Cherry Hill Ct Thousand Oaks, CA 91320  Burlington Resources Oil & Gas 600 W. Illinois Ave Midland, TX 79701  Earthstone Operating LLC 600 N. Marienfeld Suite 1000 Midland, TX 79701  O2/16/24  Per USPS Tracking (Last Checked 03/15/24):  Nortex Corporation 309 Post Oak Blvd Houston, TX 77056  Occidental Permian LP 6001 Deauville Midland, TX 79706  O2/20/24 — Delivered to individual at the address.  Spencer Family Holdings LLC 379 S. Los Altos St Millcreek, UT 84109  O2/20/24 — Delivered to O2/20/24 — Delivered to O2/20/24 — Delivered to O2/16/24  O2/16/24  Per USPS Tracking (Last Checked 03/15/24):  (Last Checked 03/15/24):	(address unknown)		
Living Trust 330 Cherry Hill Ct Thousand Oaks, CA 91320  Burlington Resources Oil & Gas 600 W. Illinois Ave Midland, TX 79701  Earthstone Operating LLC 600 N. Marienfeld Suite 1000 Midland, TX 79701  Earthstone Operating LC 600 N. Marienfeld Suite 1000 Midland, TX 79701  O2/20/24 – Delivered to individual at the address.  Nortex Corporation 3009 Post Oak Blvd Houston, TX 77056  Occidental Permian LP 6001 Deauville Midland, TX 79706  O2/16/24  Per USPS Tracking (Last Checked 03/15/24):  O2/16/24  Per USPS Tracking (Last Checked 03/15/24):  O2/20/24 – Delivered to individual at the address.  Spencer Family Holdings LLC 379 S. Los Altos St Millcreek, UT 84109  O2/20/24 – Delivered to	Patrick & Kimberly Brady, Co-Trustees	02/16/24	02/23/24
330 Cherry Hill Ct	of the Patrick Brady & Kimberly Brady		
Thousand Oaks, CA 91320   Burlington Resources Oil & Gas   600 W. Illinois Ave   Midland, TX 79701   Earthstone Operating LLC   02/16/24   Per USPS Tracking   (Last Checked 03/15/24): Midland, TX 79701   02/20/24 - Delivered to individual at the address.   Nortex Corporation   02/16/24   02/26/24   02/26/24   O2/26/24   O2/26/	Living Trust		
Burlington Resources Oil & Gas   600 W. Illinois Ave   Midland, TX 79701	330 Cherry Hill Ct		
600 W. Illinois Ave Midland, TX 79701  Earthstone Operating LLC 600 N. Marienfeld Suite 1000 Midland, TX 79701  Der USPS Tracking (Last Checked 03/15/24):  02/20/24 – Delivered to individual at the address.  Nortex Corporation 3009 Post Oak Blvd Houston, TX 77056  Occidental Permian LP 6001 Deauville Midland, TX 79706  O2/16/24  Per USPS Tracking (Last Checked 03/15/24):  02/20/24 – Delivered to individual at the address.  Spencer Family Holdings LLC 3379 S. Los Altos St Millcreek, UT 84109  O2/20/24 – Delivered to O2/20/24 – Delivered to	Thousand Oaks, CA 91320		
Midland, TX 79701  Earthstone Operating LLC 600 N. Marienfeld Suite 1000 Midland, TX 79701  Midland, TX 79701  Midland, TX 79701  O2/20/24 – Delivered to individual at the address.  Nortex Corporation 3009 Post Oak Blvd Houston, TX 77056  Occidental Permian LP 6001 Deauville Midland, TX 79706  O2/16/24  Per USPS Tracking (Last Checked 03/15/24):  Midland, TX 79706  O2/20/24 – Delivered to individual at the address.  Spencer Family Holdings LLC 3379 S. Los Altos St Millcreek, UT 84109  O2/20/24 – Delivered to O2/20/24 – Delivered to	Burlington Resources Oil & Gas	02/16/24	03/04/24
Earthstone Operating LLC 600 N. Marienfeld Suite 1000 Midland, TX 79701  Midland, TX 79701  02/20/24 - Delivered to individual at the address.  Nortex Corporation 3009 Post Oak Blvd Houston, TX 77056  Occidental Permian LP 6001 Deauville Midland, TX 79706  Midland, TX 79706  Spencer Family Holdings LLC 3379 S. Los Altos St Millcreek, UT 84109  Per USPS Tracking (Last Checked 03/15/24):  02/16/24  Per USPS Tracking (Last Checked 03/15/24):  02/16/24  Per USPS Tracking (Last Checked 03/15/24):	600 W. Illinois Ave		
Clast Checked 03/15/24):   Midland, TX 79701	Midland, TX 79701		
Midland, TX 79701  02/20/24 – Delivered to individual at the address.  Nortex Corporation 3009 Post Oak Blvd Houston, TX 77056  Occidental Permian LP 6001 Deauville Midland, TX 79706  Midland, TX 79706  Spencer Family Holdings LLC 3379 S. Los Altos St Millcreek, UT 84109  02/20/24 – Delivered to individual at the address.  02/20/24 – Delivered to	Earthstone Operating LLC	02/16/24	Per USPS Tracking
Nortex Corporation 3009 Post Oak Blvd Houston, TX 77056  Occidental Permian LP 6001 Deauville Midland, TX 79706  Spencer Family Holdings LLC 3379 S. Los Altos St Millcreek, UT 84109  O2/16/24  O2/16/24  O2/16/24  Per USPS Tracking (Last Checked 03/15/24):  02/16/24  Per USPS Tracking (Last Checked 03/15/24):  O2/16/24  Per USPS Tracking (Last Checked 03/15/24):  O2/16/24  Per USPS Tracking (Last Checked 03/15/24):	600 N. Marienfeld Suite 1000		(Last Checked 03/15/24):
Nortex Corporation 3009 Post Oak Blvd Houston, TX 77056  Occidental Permian LP 6001 Deauville Midland, TX 79706  Spencer Family Holdings LLC 3379 S. Los Altos St Millcreek, UT 84109  Molecular O2/16/24  Der USPS Tracking (Last Checked 03/15/24):  02/16/24  Per USPS Tracking (Last Checked 03/15/24):  02/20/24 – Delivered to individual at the address.  O2/16/24  Per USPS Tracking (Last Checked 03/15/24):  02/20/24 – Delivered to	Midland, TX 79701		
Nortex Corporation 3009 Post Oak Blvd Houston, TX 77056  Occidental Permian LP 6001 Deauville Midland, TX 79706  Spencer Family Holdings LLC 3379 S. Los Altos St Millcreek, UT 84109  O2/16/24  O2/16/24  Per USPS Tracking (Last Checked 03/15/24):  02/20/24 – Delivered to individual at the address.  Per USPS Tracking (Last Checked 03/15/24):  O2/16/24  Per USPS Tracking (Last Checked 03/15/24):			
3009 Post Oak Blvd Houston, TX 77056  Occidental Permian LP 6001 Deauville Midland, TX 79706  Spencer Family Holdings LLC 3379 S. Los Altos St Millcreek, UT 84109  O2/16/24  Per USPS Tracking (Last Checked 03/15/24):  Per USPS Tracking (Last Checked 03/15/24):  O2/16/24  Per USPS Tracking (Last Checked 03/15/24):  O2/20/24 — Delivered to			
Houston, TX 77056  Occidental Permian LP 6001 Deauville Midland, TX 79706  Midland, TX 79706  Spencer Family Holdings LLC 3379 S. Los Altos St Millcreek, UT 84109  O2/16/24  Per USPS Tracking (Last Checked 03/15/24):  02/20/24 – Delivered to individual at the address.  (Last Checked 03/15/24):  02/20/24 – Delivered to	_	02/16/24	02/26/24
Occidental Permian LP 6001 Deauville Midland, TX 79706  Spencer Family Holdings LLC 3379 S. Los Altos St Millcreek, UT 84109  O2/16/24  Per USPS Tracking (Last Checked 03/15/24):  02/20/24 – Delivered to individual at the address.  Per USPS Tracking (Last Checked 03/15/24):  02/20/24 – Delivered to			
6001 Deauville Midland, TX 79706  Midland, TX 79706  Spencer Family Holdings LLC 3379 S. Los Altos St Millcreek, UT 84109  (Last Checked 03/15/24):  (Last Checked 03/15/24):  02/16/24  Per USPS Tracking (Last Checked 03/15/24):  02/20/24 – Delivered to			
Midland, TX 79706  Midland, TX 79706  02/20/24 – Delivered to individual at the address.  Spencer Family Holdings LLC 3379 S. Los Altos St Millcreek, UT 84109  02/20/24 – Delivered to		02/16/24	
Spencer Family Holdings LLC  Spencer Family Holdings LLC  3379 S. Los Altos St  Millcreek, UT 84109  02/20/24 – Delivered to individual at the address.  Per USPS Tracking (Last Checked 03/15/24):  02/20/24 – Delivered to			(Last Checked 03/15/24):
individual at the address.  Spencer Family Holdings LLC  3379 S. Los Altos St  Millcreek, UT 84109  individual at the address.  Per USPS Tracking (Last Checked 03/15/24):  02/20/24 – Delivered to	Midland, TX 79706		02/20/24 D 1: 14
Spencer Family Holdings LLC 3379 S. Los Altos St Millcreek, UT 84109  O2/16/24  Per USPS Tracking (Last Checked 03/15/24):  02/20/24 – Delivered to			
3379 S. Los Altos St Millcreek, UT 84109  (Last Checked 03/15/24): 02/20/24 – Delivered to	Spanger Femily Holdings I I C	02/16/24	
Millcreek, UT 84109 02/20/24 – Delivered to		02/10/24	
02/20/24 – Delivered to			(Last Checked 05/15/24).
	Williciteek, U1 84109		02/20/24 – Delivered to
individual at the address			individual at the address.

E.G.L. Resources, Inc. Case No. 24210 Exhibit B-2

# STATE OF NEW MEXICO ENERGY, MINERALS AND NATURAL RESOURCES DEPARTMENT OIL CONSERVATION DIVISION

APPLICATIONS OF E.G.L. RESOURCES, INC. TO EXTEND TIME TO COMMENCE DRILLING OPERATIONS, LEA COUNTY, NEW MEXICO.

CASE NOS. 24208 – 24210 & 24212 ORDER NOS. R-22552 – R-22555

### **NOTICE LETTER CHART**

Nancy Seaton Widener, Trustee of the Nancy	02/16/24	Per USPS Tracking
Seaton Widener Living Trust		(Last Checked 03/15/24):
1834 E. Cinnabar		
Phoenix, AZ 85020		03/10/24 – Item in transit
		to next facility.
Nancy Seaton Widener, Trustee of the Nancy	02/16/24	02/26/24
Seaton Widener Living Trust		
47836 PO Box		
Phoenix, AZ 85068		
Wills Royalty, Inc.	02/16/24	Per USPS Tracking
PO Box 1358		(Last Checked 03/15/24):
Carlsbad, NM 88220		
·		02/24/24 – Item in transit
		to next facility.
Wing Resources IV-B LLC	02/16/24	02/26/24
2100 McKinney Ave, Suite 1540		
Dallas, TX 75201		

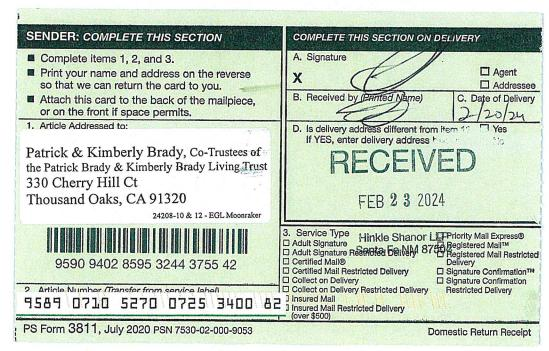
Received by OCD: 3/19/2024 8:51:30 AM

25 0	U.S. Postal Service™ CERTIFIED MAIL® RECEIPT  Domestic Mail Only
3400	For delivery information, visit our website at www.usps.com®.  Certified Mall Fee
3 5270 0725	Extra Services & Fees (check box, add fee as appropriate)   Return Receipt (hardcopy)   Return Receipt (electronic)   Postmetk     Cartifled Mail Restricted Delivery   Adult Signature Required   Adult Signature Restricted Delivery
9589 0710	Postage \$ Total Postage and Fees \$ Se^* 7Daniel Brady, Trustee of the Daniel Brady Living Trust 518 Pier Avenue #7 Santa Monica, CA 90405 CI 24208-10 & 12 - EGL Moonraker
	PS Form 3800, January 2023 PSN 7530-02-000-9047 See Reverse for Instructions

SENDER: COMPLETE THIS SECTION	COMPLETE THIS SECTION ON DELIVERY
<ul> <li>Complete items 1, 2, and 3.</li> <li>Print your name and address on the reverse so that we can return the card to you.</li> <li>Attach this card to the back of the mailpiece, or on the front if space permits.</li> </ul>	A. Signature  X
Daniel Brady, Trustee of the Daniel Brady Living Trust  518 Pier Avenue #7 Santa Monica, CA 90405	D. Is delivery address if YES, enter difference in FEB 2 6 2024
24208-10 & 12 - EGL Moonraker  9590 9402 8595 3244 3755 59  2. Article Number (Transfer from service label)  9589 0710 5270 0725 3400 7	3. Service Typanta Fe NM 87504   Priority Mail Express®   Adult Signature Restricted Delivery   Registered Mail™   Registered Mail™   Registered Mail Restricted Delivery   Collect on Delivery   Signature Confirmation   Signature Confirmation   Restricted Delivery   Insured Mail   Insured Mail   Insured Mail (over \$500)

E.G.L. Resources, Inc. Case No. 24210 Exhibit B-3


ED LTI	U.S. Postal Service <sup>™</sup> CERTIFIED MAIL® RECEIPT
3400	Pomestic Mail Only  For delivery information, visit our website at www.usps.com®.
0725	Certified Mail Fee \$ Extra Services & Fees (check box, add fee as appropriate)   Return Receipt (hardcopy) \$
5270	Return Receipt (electronic) \$ Postmark Certified Mall Restricted Delivery \$ Here Adult Signature Required \$ Adult Signature Restricted Delivery \$
0770	Postage \$ Total Postage and Fees \$
<b>9589</b>	Ser Traitick & Kimberly Brady, Co-Trustees of the Patrick Brady & Kimberly Brady Living Trust 330 Cherry Hill Ct Thousand Oaks, CA 91320
	PS Form 3800, January 2023 PSN 7530-02-000-9047 See Reverse for Instructions



2	Domestic Mail Only  For delivery information, visit our website at www.usps.com®.
ה ה	OFFICIALANDESE
- - - - -	Certified Mail Fee \$  Extra Services & Fees (check box, add fee as abpropriate)  Return Receipt (hardcopy) \$
	Return Receipt (electronic) \$   Postmark
	Postage \$ Table Postage and Face
3	Total Postage and Fees \$
	Sen' -  Burlington Resources Oil & Gas  Str 600 W. Illinois Ave

SENDER: COMPLETE THIS SECTION	COMPLETE THIS SECTION ON DELIVERY
<ul> <li>Complete items 1, 2, and 3.</li> <li>Print your name and address on the reverse so that we can return the card to you.</li> <li>Attach this card to the back of the mailpiece, or on the front if space permits.</li> </ul>	A. Signature  X Agent  Addresses  B. Received by (Printed Name)  C. Date of Delivery  C. Date of Delivery  D. Is delivery address different from Item 1?
Burlington Resources Oil & Gas 600 W Illinois Ave Midland, TX 79701	If YES, enter delivery address below: No No NAR 04/2024
9590 9402 8595 3244 3755 35  2. Article Number (Transfer from service label)  9589 0710 5270 0725 3400 44	3. Service Type  ☐ Adult Signature ☐ Adult Signature Restricted Delivey ☐ Certified Mail® ☐ Certified Mail® ☐ Collect on Delivery ☐ Collect on Delivery ☐ Insured Mail Restricted Delivey ☐ Insured Mail Restricted Delivey ☐ Cover S500) ☐ Priority Mail Express® ☐ Registered Mail™ ☐ Registered Mail Restricted Deliver ☐ Signature Confirmation Restricted Delivery ☐ Insured Mail Restricted Delivey ☐ Cover S500)

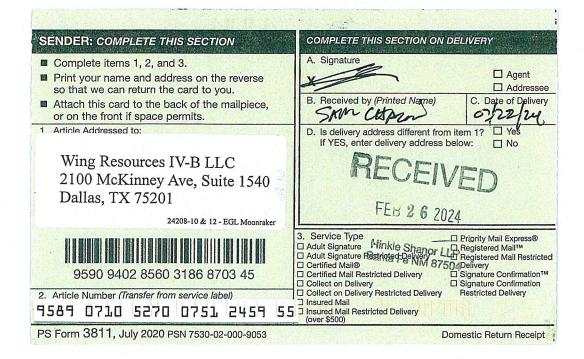
F 93	U.S. Postal Service <sup>™</sup> CERTIFIED MAIL <sup>®</sup> RECEIPT  Domestic Mail Only
LT T	For delivery information, visit our website at www.usps.com®.
กับ	OF ECLASANIAN
0751	Certified Mail Fee
70	S  Extra Services & Fees (check box, add fee as appropriate)  Return Receipt (nardcopy)  Return Receipt (electronic)  Postmark
5270	Return Receipt (electronic) \$ Postmark    Certified Mail Restricted Delivery \$     Adult Signature Required       Adult Signature Restricted Delivery \$     Postage
	Postage
0770	Total Postage and Fees
9589	Sep* T=   Nortex Corporation
	PS Form 3800, January 2023 PSN 7530-02-000-9047 See Reverse for Instructions



75 0	U.S. Postal Service™ CERTIFIED MAIL® RECEIPT  Domestic Mail Only
	For delivery information, visit our website at www.usps.com®.
디막카근	OFFICIALIDAS
27	Certified Mail Fee
07	\$ Extra Services & Fees (check box, add fee as appropriate)    Return Receipt (nardcopy) \$   Return Receipt (electronic) \$   Certified Mail Restricted Delivery \$   Here
	Return Receipt (electronic) \$ Postmark
5270	Certified Mail Restricted Delivery \$
LU	Adult Signature Restricted Delivery \$ 4024
	Postage
07.20	\$
2	Total Postage and Fees
	\$ Nathanas
9589	Sent To Nancy Seaton Widener, Trustee of the Nancy Seaton Widener Living Trust 47836 PO Box Phoenix, AZ 85068 C 24208-10 & 12 - EGL Moontaker
	PS Form 3800, January 2023 PSN 7530-02-000-9047 See Reverse for Instructions

A September 1	
SENDER: COMPLETE THIS SECTION	COMPLETE THIS SECTION ON DELIVERY
■ Complete items 1, 2, and 3. 3uIAIT 1  ■ Print your name and address on the reverse so that we can return the card to you.  ■ Attach this card to the back of the mailpiece, or on the front if space permits.  1. Article Addressed to:  Nancy Seaton Widener, Trustee of the Nancy Seaton Widener Living Trust 47836 PO Box Phoenix, AZ 85068	A. Signature  X
9590 9402 8560 3186 8703 <b>6</b> 9	3. Service Type
2. Article Number ( <i>Transfer from service label</i> ) 9589 0710 5270 0751 2460 3	Collect on Delivery Restricted Delivery Restricted Delivery  Insured Mail Restricted Delivery (over \$500)
PS Form 3811, July 2020 PSN 7530-02-000-9053	Domestic Return Receipt

7. 7.2	U.S. Postal Service <sup>™</sup> CERTIFIED MAIL <sup>®</sup> RECEIPT  Domestic Mail Only
459	For delivery information, visit our website at www.usps.com®.
51. 2	Certified Mail Fee
075	\$   Extra Services & Fees (check box, add fee as appropriate)   Return Receipt (hardcopy) \$
5270	☐ Return Receipt (electronic) ☐ Certified Mail Restricted Delivery ☐ Adult Signature Required ☐ Adult Signature Restricted Delivery ☐ Adult Signature Restricted Delivery ☐ Adult Signature Restricted Delivery
	Postage \$ Total Postage and Fees \$
589	Wing Resources IV-B LLC
	PS Form 3800, January 2023 PSN 7530-02-000-9047 See Reverse for Instructions



8 01	U.S. Postal Service <sup>™</sup> CERTIFIED MAIL <sup>®</sup> RECEIPT Domestic Mail Only
Ш	For delivery information, visit our website at www.usps.com®.
יח	OFFICIALISE
27	Certified Mail Fee
5	Extra Services & Fees (check box, add fee as appropriate)
20	Extra Services & Fees (check box, add fee as appropriate)  Return Receipt (hardcopy)
	Return Receipt (electronic)
	Certified Mail Restricted Delivery \$ Here
5270	Adult Signature Required \$
L	Adult Signature Restricted Delivery \$
_	Postage
0770	Total Postage and Fees
<u></u>	o de la constanta de la consta
	Ser-T-
п.	Earthstone Operating LLC
	Sti 600 N. Marienfeld Suite 1000
7	Midland, TX 79701
_	ON 2-12-0-10 to 12 - LOD INDOINANCE
	PS Form 3800, January 2023 PSN 7530-02-000-9047 See Reverse for Instructions

## **USPS Tracking®**

FAQs >

Remove X

### **Tracking Number:**

### 9589071052700751245801

Copy Add to Informed Delivery (https://informeddelivery.usps.com/)

### **Latest Update**

Your item was delivered to an individual at the address at 9:31 am on February 20, 2024 in MIDLAND, TX 79701.

### **Get More Out of USPS Tracking:**

USPS Tracking Plus®

### **Delivered**

Delivered, Left with Individual

MIDLAND, TX 79701 February 20, 2024, 9:31 am

### **Arrived at USPS Regional Facility**

MIDLAND TX DISTRIBUTION CENTER February 18, 2024, 7:56 pm

### In Transit to Next Facility

February 18, 2024

### **Departed USPS Facility**

ALBUQUERQUE, NM 87101 February 16, 2024, 9:30 pm

### **Arrived at USPS Facility**

ALBUQUERQUE, NM 87101 February 16, 2024, 9:08 pm Feedback

Hide Tracking History

What Do USPS	<b>Tracking</b>	Statuses N	Mean? (h	ttps://fag.us	ps.com/s/a	rticle/Where-	is-mv-ı	oackage`

Text & Email Updates	~
USPS Tracking Plus®	~
Product Information	~
See Less ^	
Track Another Package	
Enter tracking or barcode numbers	

### **Need More Help?**

Contact USPS Tracking support for further assistance.

**FAQs** 



## **USPS Tracking®**

FAQs >

Remove X

### **Tracking Number:**

### 9589071052700751246006

Copy Add to Informed Delivery (https://informeddelivery.usps.com/)

### **Latest Update**

Your item was delivered to an individual at the address at 1:44 pm on February 20, 2024 in MIDLAND, TX 79706.

### **Get More Out of USPS Tracking:**

USPS Tracking Plus®

### **Delivered**

Delivered, Left with Individual

MIDLAND, TX 79706 February 20, 2024, 1:44 pm

### **Arrived at USPS Regional Facility**

MIDLAND TX DISTRIBUTION CENTER February 18, 2024, 7:56 pm

### In Transit to Next Facility

February 18, 2024

### **Departed USPS Facility**

ALBUQUERQUE, NM 87101 February 16, 2024, 9:30 pm

### **Arrived at USPS Facility**

ALBUQUERQUE, NM 87101 February 16, 2024, 9:08 pm Feedbac

Hide Tracking History

What Do USPS Tracking S	Statuses Mean?	(https://faq.us	ps.com/s/article/	Where-is-my-pacl	cage
-------------------------	----------------	-----------------	-------------------	------------------	------

Text & Email Updates	~
USPS Tracking Plus®	~
Product Information	~
See Less ^	
Track Another Package	
Enter tracking or barcode numbers	

### **Need More Help?**

Contact USPS Tracking support for further assistance.

**FAQs** 

D 13	U.S. Postal Service <sup>™</sup> CERTIFIED MAIL <sup>®</sup> RECEIPT  Domestic Mail Only
	For delivery information, visit our website at www.usps.com®.
2460	OFFICIALS SANGA
2	Certified Mail Fee
ru	Extra Services & Fees (check box, add fee as appropriate)
2	Extra Services & Fees (check box, add fee as appropriate)  Return Receipt (hardcopy)
	Return Receipt (hardcopy)  Return Receipt (electronic)  Postmark
	Certified Mail Restricted Delivery \$
L-	Adult Signature Required \$ 124
5270	Adult Signature Restricted Delivery \$
	Postage
OZZO	\$ 12
-	Total Postage and Fees
	s AIN POS
-	Se <sup>-</sup> -
1	Spencer Family Holdings LLC Str 3379 S. Los Altos St
5	Millcreek, UT 84109
<u>.</u>	Ci 24208-10 & 12 - EGL Moonraker
_	
	PS Form 3800, January 2023 PSN 7530-02-000-9047 See Reverse for Instructions

## **USPS Tracking®**

FAQs >

Remove X

### **Tracking Number:**

### 9589071052700751246013

Copy Add to Informed Delivery (https://informeddelivery.usps.com/)

### **Latest Update**

Your item was delivered to an individual at the address at 10:14 am on February 20, 2024 in SALT LAKE CITY, UT 84109.

### **Get More Out of USPS Tracking:**

**USPS Tracking Plus®** 

### **Delivered**

#### Delivered, Left with Individual

SALT LAKE CITY, UT 84109 February 20, 2024, 10:14 am

### **Arrived at USPS Regional Facility**

SALT LAKE CITY DISTRIBUTION CENTER February 18, 2024, 2:19 pm

### In Transit to Next Facility

February 17, 2024

### **Departed USPS Facility**

ALBUQUERQUE, NM 87101 February 16, 2024, 9:30 pm

### **Arrived at USPS Facility**

ALBUQUERQUE, NM 87101 February 16, 2024, 9:08 pm Feedbac

Hide Tracking History

WILL BOUND T		A / 1	110	/ / 1 1 /	A/I -	
What IIA IIGUS Ira	AVINA STATILICAC I	MASH' Intt	ne!//taa ilen	ie com/e/article/\	Mhara-ie-mv.	-nackada
What Do USPS Trac	JRIIIU Olaluses I	vicali: lilli	<b>J3.//I</b> au.u3µ	/3.60111/3/al libit/	AA 11616-19-111A -	Dackade

Text & Email Updates	~
USPS Tracking Plus®	~
Product Information	~
See Less ^	
Track Another Package	
Enter tracking or barcode numbers	

### **Need More Help?**

Contact USPS Tracking support for further assistance.

**FAQs** 

	U.S. Postal Service <sup>™</sup> CERTIFIED MAIL <sup>®</sup> RECEIPT  Domestic Mail Only
П	For delivery information, visit our website at www.usps.com®.
II.	OFFICIALISMUME
F	Certified Mail Fee
0757	\$ \\\\\\\\\\\\\\\\\\\\\\\\\\\\\\\\\\\\\
	Extra Services & Fees (check box, add fee as appropriate)  Return Receipt (hardcopy)  Return Receipt (electronic)
	Return Receipt (electronic) \$ Postmark
	Certified Mail Restricted Delivery \$   Fiere /
5270	Adult Signature Required \$
LT.	Adult Signature Restricted Delivery \$
	Postage
1710	\$
7	Total Postage and Fees
	\$ AIN PUS
_	Sent To Nancy Seaton Widener, Trustee of the Nancy Seaton Widener, Trustee of the Nancy
30	Si Seaton Widener Living Trust
1581	1834 E. Cinnabar Phoenix, AZ 85020
T	C 24208-10 & 12 - EGL Moonmker
•	PS Form 3800, January 2023 PSN 7530-02-000-9047 See Reverse for Instructions
	TO FORM GOOD, MANUALLY 2023 PSN 7530-02-000-9047. See Reverse for Instructions

## **USPS Tracking®**

FAQs >

Remove X

### **Tracking Number:**

### 9589071052700751246020

Copy Add to Informed Delivery (https://informeddelivery.usps.com/)

### **Latest Update**

Your package is moving within the USPS network and is on track to be delivered to its final destination. It is currently in transit to the next facility.

### **Get More Out of USPS Tracking:**

USPS Tracking Plus®

### **Moving Through Network**

In Transit to Next Facility

March 10, 2024

### Arrived at USPS Regional Facility

PHOENIX AZ DISTRIBUTION CENTER ANNEX March 6, 2024, 9:45 am

### **Return to Sender**

PHOENIX, AZ 85020 February 20, 2024, 11:31 am

### **Departed USPS Facility**

ALBUQUERQUE, NM 87101 February 16, 2024, 9:30 pm

### **Arrived at USPS Facility**

ALBUQUERQUE, NM 87101 February 16, 2024, 9:08 pm Feedbac

Hide Tracking History

What Do USPS Tracking S	Statuses Mean?	(https://faq.us	ps.com/s/article/	Where-is-my-pacl	kage
-------------------------	----------------	-----------------	-------------------	------------------	------

Text & Email Updates	~
USPS Tracking Plus®	~
Product Information	~
See Less ^	
Track Another Package	
Enter tracking or barcode numbers	

### **Need More Help?**

Contact USPS Tracking support for further assistance.

**FAQs** 

	Domestic Mail Only  For delivery information, visit our website at www.usps.com®.
T U	OFFICIALUSE
75	Certified Mail Fee
	Extra Services & Fees (check box, add fee as appropriate)  Return Receipt (hardcopy)
של של	Certified Mail Fee \$  Extra Services & Fees (check box, add fee as appropriate)  Return Receipt (hardcopy)  Return Receipt (electronic)  Certified Mail Restricted Delivery  Adult Signature Required  Adult Signature Restricted Delivery \$
	Postage 4024
ロイアロ	Total Postage and Fees
ו בטלר	Sept 7a   Wills Royalty, Inc.   Si   PO Box 1358   Carlsbad, NM 88220   24208-10 & 12 - EGL Moonvaker   Ci   24208-10 & 12 - EGL Moonvaker   Ci   Ci   Ci   Ci   Ci   Ci   Ci   C

## **USPS Tracking®**

FAQs >

Remove X

### **Tracking Number:**

### 9589071052700751246044

Copy Add to Informed Delivery (https://informeddelivery.usps.com/)

### **Latest Update**

Your package is moving within the USPS network and is on track to be delivered to its final destination. It is currently in transit to the next facility.

### **Get More Out of USPS Tracking:**

USPS Tracking Plus®

**Delivered** 

**Out for Delivery** 

**Preparing for Delivery** 

### **Moving Through Network**

In Transit to Next Facility

February 24, 2024

### **Departed USPS Regional Facility**

LUBBOCK TX DISTRIBUTION CENTER February 20, 2024, 4:20 am

### Arrived at USPS Regional Facility

LUBBOCK TX DISTRIBUTION CENTER February 19, 2024, 4:12 pm

### **Departed USPS Facility**

ALBUQUERQUE, NM 87101 February 16, 2024, 9:30 pm Feedback

Arrived at USPS Facility
ALBUQUERQUE, NM 87101
February 16, 2024, 9:08 pm

**Hide Tracking History** 

What Do USPS Tracking Statuse	s Mean? (https://faq.usps.	com/s/article/Where-is-my-package)
-------------------------------	----------------------------	------------------------------------

Text & Email Updates	~
USPS Tracking Plus®	~
Product Information	~
See Less ^	
rack Another Package	
Enter tracking or barcode numbers	

### **Need More Help?**

Contact USPS Tracking support for further assistance.

**FAQs** 

### Affidavit of Publication

STATE OF NEW MEXICO COUNTY OF LEA

I, Daniel Russell, Publisher of the Hobbs News-Sun, a newspaper published at Hobbs, New Mexico, solemnly swear that the clipping attached hereto was published in the regular and entire issue of said newspaper, and not a supplement thereof for a period of 1 issue(s).

> Beginning with the issue dated February 20, 2024 and ending with the issue dated February 20, 2024.

Publisher

Sworn and subscribed to before me this 20th day of February 2024.

eRuthBlack

Business Manager

My commission expires

January 29, 2027

(Seal)STATE OF NEW MEXICO NOTARY PUBLIC GUSSIE RUTH BLACK COMMISSION # 1087526 COMMISSION EXPIRES 01/29/2027

This newspaper is duly qualified to publish legal notices or advertisements within the meaning of Section 3, Chapter 167, Laws of 1937 and payment of fees for said publication has been made.

LEGAL

LEGA

**LEGAL NOTICE** February 20, 2024

This is to notify all interested parties, including Daniel Brady, Trustee of the Daniel Brady Living Trust; Elizabeth Bate Brady; Erin E. Brady, Trustee of the Erin E. Brady Living Trust; Patrick & Kimberly Brady, Co-Trustees of the Patrick Brady & Kimberly Brady Living Trust; Burlington Resources Oil & Gas; Earthstone Operating LLC; Nortex Corporation, Occidental Permian LP; Spencer Family Holdings LLC; Nancy Seaton Widener, Trustee of the Nancy Seaton Widener Living Trust; Wills Royalty, Inc., Wing Resources IV-B LLC; and their successors and assigns, that the New Mexico Oil Conservation Division will conduct a hearing on an application submitted by E.G.L. Resources, Inc. (Case No. 24210). The hearing will be conducted on March 21, 2024 in a hybrid fashlon, both In-person at the Energy, Minerals, Natural Resources Department, Wendell Chino Building, Pecos Hall, 1220 South St. Francis Drive, 1st Floor, Santa Fe, NM 87505 and via the WebEx virtual meeting platform. To participate virtually, see the instructions posted on the OCD Hearings website https://www.emnrd.nm.gov/ocd/hearing-info/. E.G.L. Resources, Inc. ("Applicant") seeks an order extending the deadline to commence drilling operations under Order No. R-22554 ("Order"). The Order, which was issued on March 30, 2023: pooled all uncommitted interests in the Wolfcamp formation underlying a 320-acre, more or less, standard all uncommitted interests in the Wolfcamp formation all uncommitted interests in the Wolfcamp formation underlying a 320-acre, more or less, standard horizontal spacing unit comprised of the W/2 W/2 of Sections 22 and 27, Township 19 South, Range 33 East, Lea County, New Mexico ("Unit"); dedicated the Unit to the Moonraker 22-27 Fed. Com. Well No. 501H ("Well"); and designated Applicant as operator of the Unit and Well. Applicant requests the Division extend the deadline to commence drilling the Well until March 30, 2025. The Well is located approximately 8.5 miles northeast of Halfway, New Mexico. Mexico. #00287518

02107475

00287518

**GILBERT** HINKLE, SHANOR LLP PO BOX 2068 SANTA FE, NM 87504

E.G.L. Resources, Inc. Case No. 24210 Exhibit B-4