STATE OF NEW MEXICO DEPARTMENT OF ENERGY, MINERALS AND NATURAL RESOURCES OIL CONSERVATION DIVISION

APPLICATION OF COLGATE PRODUCTION, LLC FOR COMPULSORY POOLING, EDDY COUNTY, NEW MEXICO.

CASE NO. 24164

EXHIBIT INDEX

Compulsory Pooling Checklist

Exhibit A	Self-Affirmed Statement of Ryan Curry
A-1	Application & Proposed Notice of Hearing
A-2	C-102s
A-3	Plat of Tracts, Tract Ownership, Applicable Lease Numbers, Unit Recapitulation, Pooled Parties
A-4	Sample Well Proposal Letter & AFEs
A-5	Chronology of Contact
Exhibit B	Self-Affirmed Statement of Christopher Cantin
B-1	Regional Locator Map
B-2	Cross Section Location Map
B-3	Second Bone Spring Subsea Structure Map
B-4	Third Bone Spring Subsea Structure Map
B-4	Stratigraphic Cross-Section
B-5	Gun Barrel Development Plan
Exhibit C	Self-Affirmed Statement of Dana S. Hardy
C-1	Notice Letters to All Interested Parties
C-2	Chart of Notice to All Interested Parties
C-3	Copies of Certified Mail Receipts and Returns
C-4	Affidavit of Publication for February 18, 2024
C-5	Affidavit of Publication for March 27, 2024

COMPULSORY POOLING APPLICATION CHECKLIST

ALL INFORMATION IN THE APPLICATION MUST BE SUPPORTED BY SIGNED AFFIDAVITS

Case: 24164	APPLICANT'S RESPONSE
Date	April 18, 2024
Applicant	Colgate Production, LLC
Designated Operator & OGRID (affiliation if applicable)	Permian Resources Operating, LLC (OGRID No. 372165)
Applicant's Counsel:	Hinkle Shanor LLP
Case Title:	Application of Colgate Production, LLC for Compulsory Pooling, Eddy County, New Mexico.
Entries of Appearance/Intervenors:	EOG Resources, Inc.; MRC Delaware Resources Company, LLC; COG Operating LLC; Concho Oil & Gas LLC; Tap Rock Resources III, LLC
Well Family	Alpine
Formation/Pool	
Formation Name(s) or Vertical Extent:	Bone Spring Formation
Primary Product (Oil or Gas):	Oil
Pooling this vertical extent:	Bone Spring Formation
Pool Name and Pool Code:	Winchester; Bone Spring, West (Code 97569)
Well Location Setback Rules:	Statewide
Spacing Unit	
Type (Horizontal/Vertical)	Horizontal
Size (Acres)	243.35
Building Blocks:	quarter-quarter
Orientation:	East to West
Description: TRS/County	N/2 N/2 of Section 7, Township 19 South, Range 28 East, and the N/2 NE/4 of Section 12, Township 19 South, Range 27 East, Eddy County.
Standard Horizontal Well Spacing Unit (Y/N), If No, describe and is approval of non-standard unit requested in this application?	Yes.
Other Situations	
Depth Severance: Y/N. If yes, description	N/A
Proximity Tracts: If yes, description	N/A
Proximity Defining Well: if yes, description	N/A
Applicant's Ownership in Each Tract	Exhibit A-3
Well(s)	
Name & API (if assigned), surface and bottom hole location, footages, completion target, orientation, completion status (standard or non-standard)	Add wells as needed

Received by OCD: 4/16/2024 9:25:51 AM	Page 3 of 119
Well #1	Alpine 7-12 State 121H well (API #) SHL: 1149' FNL & 271' FEL (Unit A), Section 7, T19S, R28E BHL: 393' FNL & 2634' FEL (Unit B), Section 12, T19S, R27E Completion Target: Bone Spring (Approx. 6970' TVD)
Well #2	Alpine 7-12 State 131H well (API #) SHL: 1182' FNL & 271' FEL (Unit A), Section 7, T19S, R28E BHL: 393' FNL & 2634' FEL (Unit B), Section 12, T19S, R27E Completion Target: Bone Spring (Approx. 8169' TVD)
Horizontal Well First and Last Take Points	Exhibit A-2
Completion Target (Formation, TVD and MD)	Exhibit A-4
AFE Capex and Operating Costs	
Drilling Supervision/Month \$	\$10,000.00
Production Supervision/Month \$	\$1,000.00
Justification for Supervision Costs	Exhibit A
Requested Risk Charge	200%
Notice of Hearing	
Proposed Notice of Hearing	Exhibit A-1
Proof of Mailed Notice of Hearing (20 days before hearing)	Exhibit C-1, Exhibit C-2, Exhibit C-3
Proof of Published Notice of Hearing (10 days before hearing)	Exhibit C-4, Exhibit C-5
Ownership Determination	
Land Ownership Schematic of the Spacing Unit	Exhibit A-3
Tract List (including lease numbers and owners) If approval of Non-Standard Spacing Unit is requested, Tract List (including lease numbers and owners) of Tracts subject to notice requirements.	Exhibit A-3 N/A
Pooled Parties (including ownership type)	Exhibit A-3
Unlocatable Parties to be Pooled	N/A
Ownership Depth Severance (including percentage above & below)	N/A
Joinder	
Sample Copy of Proposal Letter	Exhibit A-4
List of Interest Owners (ie Exhibit A of JOA)	Exhibit A-3
Chronology of Contact with Non-Joined Working Interests	Exhibit A-5
Overhead Rates In Proposal Letter	Exhibit A-4
Cost Estimate to Drill and Complete	Exhibit A-4
Cost Estimate to Equip Well	Exhibit A-4
Cost Estimate for Production Facilities	Exhibit A-4
Geology	
Summary (including special considerations)	Exhibit B
Spacing Unit Schematic	Exhibit B-1
Gunbarrel/Lateral Trajectory Schematic	Exhibit B-6
Well Orientation (with rationale)	Exhibit B
Released to Imaging: 4/16/2024 9:35:02 AM Target Formation	Exhibit B

Received by OCD: 4/16/2024 9:25:51 AM	Page 4 of 119
HSU Cross Section	Exhibit B-2
Depth Severance Discussion	N/A
Forms, Figures and Tables	
C-102	Exhibit A-2
Tracts	Exhibit A-3
Summary of Interests, Unit Recapitulation (Tracts)	Exhibit A-3
General Location Map (including basin)	Exhibit B-1
Well Bore Location Map	Exhibit B-2
Structure Contour Map - Subsea Depth	Exhibit B-3, Exhibit B-4
Cross Section Location Map (including wells)	Exhibit B-2
Cross Section (including Landing Zone)	Exhibit B-5
Additional Information	
Special Provisions/Stipulations	N/A
CERTIFICATION: I hereby certify that the information provide	ded in this checklist is complete and accurate.
Printed Name (Attorney or Party Representative):	Dana S. Hardy
Signed Name (Attorney or Party Representative):	/s/ Dana S. Hardy
Date:	4/16/2024

Received by OCD: 4/16/2024 9:25:51 AM

STATE OF NEW MEXICO DEPARTMENT OF ENERGY, MINERALS AND NATURAL RESOURCES OIL CONSERVATION DIVISION

APPLICATION OF COLGATE PRODUCTION, LLC FOR COMPULSORY POOLING, EDDY COUNTY, NEW MEXICO.

CASE NO. 24164

SELF-AFFIRMED STATEMENT OF RYAN CURRY

- 1. I am a landman with Permian Resources Operating, LLC ("Permian Resources"). I am over 18 years of age, have personal knowledge of the matters addressed herein, and am competent to provide this Self-Affirmed Statement. I have previously testified before the New Mexico Oil Conservation Division ("Division") and my credentials as an expert in petroleum land matters were accepted and made a matter of record.
- 2. Copies of Colgate Production, LLC's ("Colgate") application and proposed hearing notice are attached as **Exhibit A-1**.
- 3. None of the parties proposed to be pooled in this case indicated opposition to this matter proceeding by affidavit; therefore I do not expect any opposition at hearing.
- 4. Colgate seeks an order pooling all uncommitted interests in the Bone Spring formation underlying a 240-acre, more or less, standard horizontal spacing unit comprised of the N/2 N/2 of Section 7, Township 19 South, Range 28 East, and the N/2 NE/4 of Section 12, Township 19 South, Range 27 East, Eddy County, New Mexico ("Unit").
- 5. The Unit will be dedicated to the Alpine 7-12 State 121H and Alpine 7-12 State 131H wells ("Wells"), which will be drilled from surface hole locations in the NE/4 NE/4 (Unit A) of Section 7, Township 19 South, Range 28 East, to bottom hole locations in the NW/4 NE/4 (Unit B) of Section 12, Township 19 South, Range 27 East. The Wells will be completed in the WINCHESTER; BONE SPRING, WEST Pool (Code 97569).

- 6. The completed intervals of the Wells will be orthodox.
- 7. **Exhibit A-2** contains the C-102s for the Wells.
- 8. **Exhibit A-3** contains a plat identifying ownership by tract in the Unit. This exhibit also includes any applicable lease numbers, a unit recapitulation, and the interests Colgate seeks to pool highlighted in yellow.
- 9. Colgate has conducted a diligent search of all county public records, including phone directories and computer databases, as well as internet searches, to locate the interest owners it seeks to pool.
- 10. **Exhibit A-4** contains a sample well proposal letter and AFEs sent to working interest owners for the Wells. The estimated costs reflected on the AFEs are fair and reasonable and comparable to the cost of other wells of similar depth and length drilled in the subject formation in the area.
- 11. In my opinion, Colgate made a good-faith effort to reach voluntary joinder of uncommitted interests in the Wells as indicated by the chronology of contact described in **Exhibit** A-5.
- 12. Colgate requests that Permian Resources Operating, LLC (OGRID No. 372165) ("Permian Resources") be designated operator of the Wells and the Unit.
- 13. Permian Resources requests overhead and administrative rates of \$10,000 per month while the Wells are being drilled and \$1,000 per month while the Wells are producing. These rates are fair and are comparable to the rates charged by Permian Resources and other operators in the vicinity.

- 14. The attached exhibits were either prepared by me or under my supervision or were compiled from company business records.
- 15. In my opinion, the granting of Colgate's application would serve the interests of conservation, the protection of correlative rights, and the prevention of waste.
- 16. I understand this Self-Affirmed Statement will be used as written testimony in this case. I affirm that my testimony above is true and correct and is made under penalty of perjury under the laws of the State of New Mexico. My testimony is made as of the date next to my electronic signature below.

Ryan Curry

<u>4/12/24</u> Date

STATE OF NEW MEXICO DEPARTMENT OF ENERGY, MINERALS AND NATURAL RESOURCES OIL CONSERVATION DIVISION

APPLICATION OF COLGATE PRODUCTION, LLC FOR COMPULSORY POOLING, EDDY COUNTY, NEW MEXICO.

CASE NO. 24164

APPLICATION

Pursuant to NMSA § 70-2-17, Colgate Production, LLC ("Applicant") applies for an order pooling all uncommitted interests in the Bone Spring formation underlying a 240-acre, more or less, standard horizontal spacing unit comprised of the N/2 N/2 of Section 7, Township 19 South, Range 28 East, and the N/2 NE/4 of Section 12, Township 19 South, Range 27 East, Eddy County, New Mexico ("Unit"). In support of its application, Applicant states the following:

- 1. Applicant is a working interest owner in the Unit and has the right to drill wells thereon.
 - 2. The Unit will be dedicated to the following wells ("Wells"):
 - a. Alpine 7-12 State 121H well, which will be drilled from a surface hole location in the SE/4 NE/4 (Unit H) of Section 7, Township 19 South, Range 28 East, to a bottom hole location in the NW/4 NE/4 (Unit B) of Section 12, Township 19 South, Range 27 East; and
 - b. **Alpine 7-12 State 131H** well, which will be drilled from a surface hole location in the SE/4 NE/4 (Unit H) of Section 7, Township 19 South, Range 28 East, to a bottom hole location in the NW/4 NE/4 (Unit B) of Section 12, Township 19 South, Range 27 East.
 - 3. The completed intervals of the Wells will be orthodox.

Colgate Production, LLC Case No. 24164 Exhibit A-1

- 4. Applicant has undertaken diligent, good faith efforts to obtain voluntary agreements from all interest owners to participate in the drilling of the Wells but has been unable to obtain voluntary agreements from all interest owners.
- 5. The pooling of uncommitted interests will avoid the drilling of unnecessary wells, prevent waste, and protect correlative rights.
- 6. In order to allow Applicant to obtain its just and fair share of the oil and gas underlying the subject lands, all uncommitted interests in the Unit should be pooled and Permian Resources Operating, LLC (OGRID No. 372165) should be designated the operator of the Wells and the Unit.

WHEREFORE, Applicant requests that this application be set for hearing before an Examiner of the Oil Conservation Division on March 7, 2024, and, after notice and hearing as required by law, the Division enter an order:

- A. Pooling all uncommitted interests in the Unit;
- B. Approving the Wells in the Unit;
- C. Designating Permian Resources Operating, LLC as the operator of the Unit and the
 Wells to be drilled thereon;
- D. Authorizing Permian Resources Operating, LLC to recover its costs of drilling, equipping, and completing the Wells;
- E. Approving the actual operating charges and costs of supervision while drilling and after completion, together with a provision adjusting the rates pursuant to the COPAS accounting procedures; and

F. Imposing a 200% charge for the risk assumed by Permian Resources Operating,

LLC in drilling and completing the Wells against any working interest owner who

does not voluntarily participate in the drilling of the Wells.

Respectfully submitted,

HINKLE SHANOR LLP

/s/ Dana S. Hardy

Dana S. Hardy
Jaclyn M. McLean
P.O. Box 2068
Santa Fe, NM 87504-2068
Phone: (505) 982-4554
dhardy@hinklelawfirm.com
jmclean@hinklelawfirm.com
Counsel for Colgate Production, LLC and
Permian Resources Operating, LLC

Application of Colgate Production, LLC for Compulsory Pooling, Eddy County, New Mexico. Colgate Production, LLC ("Applicant") applies for an order pooling all uncommitted interests in the Bone Spring formation underlying a 240-acre, more or less, standard horizontal spacing unit comprised of the N/2 N/2 of Section 7, Township 19 South, Range 28 East, and the N/2 NE/4 of Section 12, Township 19 South, Range 27 East, Eddy County, New Mexico ("Unit"). The Unit will be dedicated to the following wells ("Wells"): Alpine 7-12 State 121H well, which will be drilled from a surface hole location in the SE/4 NE/4 (Unit H) of Section 7, Township 19 South, Range 28 East, to a bottom hole location in the NW/4 NE/4 (Unit B) of Section 12, Township 19 South, Range 27 East; and Alpine 7-12 State 131H well, which will be drilled from a surface hole location in the SE/4 NE/4 (Unit H) of Section 7, Township 19 South, Range 28 East, to a bottom hole location in the NW/4 NE/4 (Unit B) of Section 12, Township 19 South, Range 27 East. The completed intervals of the Wells will be orthodox. Also to be considered will be the cost of drilling and completing the Wells and the allocation of the costs, the designation of Permian Resources Operating, LLC as operator of the Wells, and a 200% charge for the risk involved in drilling and completing the Wells. The Wells are located approximately 18 miles northeast of Carlsbad, New Mexico.

Received by OCD: 4/16/2024 9:25:51 AM

1625 N. French Dr., Hobbs, NM 88240 Phone: (575) 393-6161 Fax: (575) 393-0720 District II

811 S. First St., Artesia, NM 88210 Phone: (575) 748-1283 Fax: (575) 748-9720 District III

1000 Rio Brazos Road, Aztec, NM 87410 Phone: (505) 334-6178 Fax: (505) 334-6170 District IV

1220 S. St. Francis Dr., Santa Fe, NM 87505 Phone: (505) 476-3460 Fax: (505) 476-3462

State of New Mexico

Energy, Minerals & Natural Resources Department OIL CONSERVATION DIVISION 1220 South St. Francis Dr. Santa Fe, NM 87505

Form C-102 Revised August 1, 2011 Submit one copy to appropriate District Office

☐ AMENDED REPORT

Colgate Production, LLC Case No. 24164 Exhibit A-2

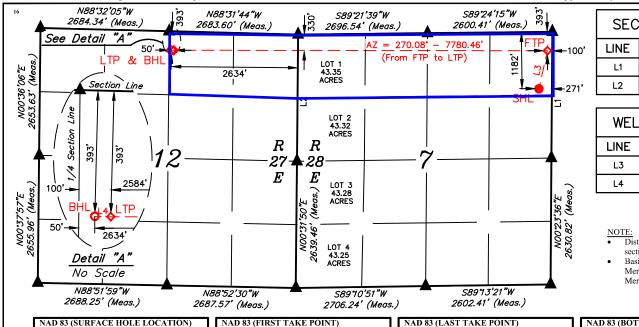
WELL LOCATION AND ACREAGE DEDICATION PLAT

¹ API Number		² Pool Code [97569]	G, WEST	
⁴ Property Code		⁶ Well Number 131H		
⁷ OGRID No. 372165			perator Name URCES OPERATING, LLC	⁹ Elevation 3539.6'

¹⁰ Surface Location

UL or lot no. A	Section 7	Township 19S	Range 28E	Lot Idn	Feet from the 1182	North/South line NORTH	Feet from the 271	East/West line EAST	County EDDY
	Bottom Hole Location If Different From Surface								
UL or lot no. B	Section 12	Township 19S	Range 27E	Lot Idn	Feet from the 393	North/South line NORTH	Feet from the 2634	East/West line EAST	County EDDY
12 Dedicated Acre 243.35	es 13 J.	oint or Infill	14 Conso	olidation Code	15 Order No.				

No allowable will be assigned to this completion until all interests have been consolidated or a non-standard unit has been approved by the division.



SECTION - LINE TABLE					
LINE	DIRECTION	LENGTH			
L1	N00°24'52"E	2630.13'			
L2	N00°31'27"E	2638.46'			

WELLBORE - LINE TABLE						
LINE	DIRECTION	LENGTH				
L3	AZ = 12.58°	810.46				
L4	AZ = 271.47°	50.01'				

NOTE:

LATITUDE =

- Distances referenced on plat to section lines are perpendicular.
- Basis of Bearings is a Transverse Mercator Projection with a Central Meridian of W103°53'00" (NAD 83)

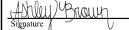
TOM HOLE LOCATION)	
32°40'51.52" (32.680977°)	
= -104°13'55.41" (-104.232059°)	
TOM HOLE LOCATION)	
32°40'51.10" (32.680861°)	
= -104°13'53.57" (-104.231548°)	
E NAD 83 (N.M. EAST)	
E: 572497.07'	
E NAD 27 (N.M. EAST)	
E: 531317.44'	

17 OPERATOR CERTIFICATION

Page 12 of 119

4/4/2024 Date

I hereby certify that the information contained herein is true and complete to the best of my knowledge and belief, and that this organization either owns a working interest or unleased mineral interest in the land including the proposed bottom hole location or has a right to drill this well at this location pursuant to a contract with an owner of such a mineral or working interest, or to a voluntary pooling agreement or a compulsory pooling order heretofore entered by the division.



Ashley Brown

Printed Name

ashley.brown@permianres.com

E-mail Address

18 SURVEYOR CERTIFICATION

I hereby certify that the well location shown on this plat was plotted from field notes of actual surveys made by me or under my supervision, and that the same is true and correct to the best of my belief.

November 20, 2023

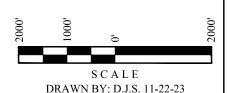
Signature and Seal of Professional Surveyor:



Certificate Number:

- = SURFACE HOLE LOCATION
- = FIRST TAKE POINT/ LAST TAKE POINT
- BOTTOM HOLE LOCATION

= SECTION CORNER LOCATED



LATITUDE = 32°40'43.82" (32.678838°) LONGITUDE = -104°12'25.85" (-104.207181°) NAD 27 (SURFACE HOLE LOCATION) LATITUDE = 32°40'43.40" (32.678722°) LONGITUDE = -104°12'24.01" (-104.206670°) STATE PLANE NAD 83 (N.M. EAST) N: 610715.39' E: 580152.49' STATE PLANE NAD 27 (N.M. EAST)

NAD 83 (FIRST TAKE POINT)
LATITUDE = 32°40'51.65" (32.681013°)
LONGITUDE = -104°12'23.81" (-104.206615°)
NAD 27 (FIRST TAKE POINT)
LATITUDE = 32°40'51.23" (32.680897°)
LONGITUDE = -104°12'21.98" (-104.206105°)
STATE PLANE NAD 83 (N.M. EAST)
N: 611506.94' E: 580325.65'
STATE PLANE NAD 27 (N.M. EAST)
N: 611444.77' E: 539146.03'

LATITUDE = 32°40'51.50" (32.680973°) LONGITUDE = -104°13'54.83" (-104.231897° NAD 27 (LAST TAKE POINT) LATITUDE = 32°40'51.09" (32.680857°) LONGITUDE = -104°13'52.99" (-104.231386°) STATE PLANE NAD 83 (N.M. EAST) N: 611484.21' E: 572547.05 STATE PLANE NAD 27 (N.M. EAST) N: 611422.09' E: 531367.42'

LONGITUDE NAD 27 (BOT LATITUDE = LONGITUDE = STATE PLAN N: 611485.28' STATE PLAN N: 611423.16'

N: 610653.23' E: 538972.86'

Received by OCD: 4/16/2024 9:25:51 AM

1625 N. French Dr., Hobbs, NM 88240 Phone: (575) 393-6161 Fax: (575) 393-0720 District II

811 S. First St., Artesia, NM 88210 Phone: (575) 748-1283 Fax: (575) 748-9720 District III

1000 Rio Brazos Road, Aztec, NM 87410 Phone: (505) 334-6178 Fax: (505) 334-6170 District IV

1220 S. St. Francis Dr., Santa Fe, NM 87505 Phone: (505) 476-3460 Fax: (505) 476-3462

State of New Mexico

Energy, Minerals & Natural Resources Department OIL CONSERVATION DIVISION 1220 South St. Francis Dr.

Santa Fe, NM 87505

Form C-102 Revised August 1, 2011 Submit one copy to appropriate District Office

☐ AMENDED REPORT

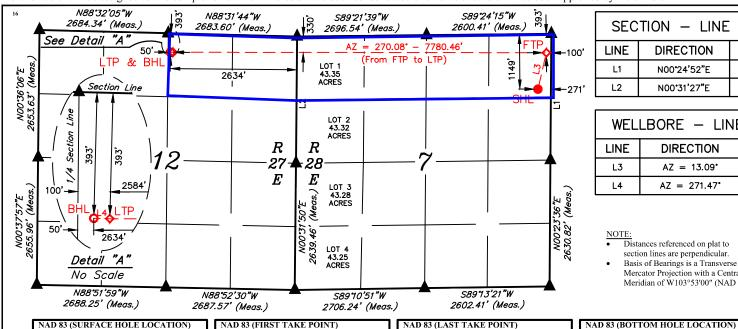
WELL LOCATION AND ACREAGE DEDICATION PLAT

¹ API Number		² Pool Code [97569]	³ Pool Name WINCHESTER; BONE SPRING	G, WEST
⁴ Property Code	⁵ Property Name ALPINE 7-12 STATE			⁶ Well Number 121H
⁷ OGRID No. 372165			perator Name URCES OPERATING, LLC	⁹ Elevation 3540.1'

¹⁰ Surface Location

UL or lot no. A	Section 7	Township 19S	Range 28E	Lot Idn	Feet from the 1149	North/South line NORTH	Feet from the 271	East/West line EAST	County EDDY
	Bottom Hole Location If Different From Surface								
UL or lot no. B	Section 12	Township 19S	Range 27E	Lot Idn	Feet from the 393	North/South line NORTH	Feet from the 2634	East/West line EAST	County EDDY
12 Dedicated Acre 243.35	es 13 J	oint or Infill	14 Conso	lidation Code	15 Order No.				

No allowable will be assigned to this completion until all interests have been consolidated or a non-standard unit has been approved by the division.



LATITUDE = 32°40'51.65" (32.681013°)

LATITUDE = 32°40'51.23" (32.680897°)

STATE PLANE NAD 83 (N.M. EAST)

STATE PLANE NAD 27 (N.M. EAST)

NAD 27 (FIRST TAKE POINT)

N: 611506.94' E: 580325.65'

N: 611444.77' E: 539146.03'

LONGITUDE = -104°12'23.81" (-104.206615°

LONGITUDE = -104°12'21.98" (-104.206105°)

SECTION - LINE TABLE				
LINE	DIRECTION	LENGTH		
L1	N00°24'52"E	2630.13'		
L2	N00°31'27"E	2638.46'		

WELLBORE - LINE TABLE				
LINE	DIRECTION	LENGTH		
L3	AZ = 13.09*	778.21'		
L4	AZ = 271.47°	50.01'		

NOTE:

LATITUDE = 32°40'51.50" (32.680973°)

LATITUDE = 32°40'51.09" (32.680857°)

STATE PLANE NAD 83 (N.M. EAST)

STATE PLANE NAD 27 (N.M. EAST)

NAD 27 (LAST TAKE POINT)

N: 611484.21' E: 572547.05

N: 611422.09' E: 531367.42'

- Distances referenced on plat to section lines are perpendicular.
- Basis of Bearings is a Transverse Mercator Projection with a Central Meridian of W103°53'00" (NAD 83)

¹⁷OPERATOR CERTIFICATION

Page 13 of 119

4/4/2024 Date

I hereby certify that the information contained herein is true and complete to the best of my knowledge and belief, and that this organization either owns a working interest or unleased mineral interest in the land including the proposed bottom hole location or has a right to drill this well at this location pursuant to a contract with an owner of such a mineral or working interest, or to a voluntary pooling agreement or a compulsory pooling order heretofore entered by the division.

Ashley Brown

Printed Name

ashley.brown@permianres.com

E-mail Address

18 SURVEYOR CERTIFICATION

I hereby certify that the well location shown on this plat was plotted from field notes of actual surveys made by me or under my supervision, and that the same is true and correct to the best of my belief.

November 20, 2023

Signature and Seal of Professional Surveyor:



Certificate Number:

- = SURFACE HOLE LOCATION
- ♦ = FIRST TAKE POINT/ LAST TAKE POINT
- = BOTTOM HOLE LOCATION
- = SECTION CORNER LOCATED



DRAWN BY: D.J.S. 11-22-23

LONGITUDE = -104°13'54.83" (-104.231897° LONGITUDE = -104°13'55.41" (-104.232059°) NAD 27 (BOTTOM HOLE LOCATION) LATITUDE = 32°40'51.10" (32.680861°) LONGITUDE = -104°13'52.99" (-104.231386°) LONGITUDE = -104°13'53.57" (-104.231548°) STATE PLANE NAD 83 (N.M. EAST)

LATITUDE = 32°40'51.52" (32.680977°)

N: 611485.28' E: 572497.07

STATE PLANE NAD 27 (N.M. EAST)

N: 611423.16' E: 531317.44'

Released to Imaging: 4/16/2024 9:35:02 AM

LATITUDE = 32°40'44.14" (32.678928°

LONGITUDE = -104°12'25.85" (-104.207180°)

LONGITUDE = -104°12'24.01" (-104.206670°) STATE PLANE NAD 83 (N.M. EAST)

NAD 27 (SURFACE HOLE LOCATION)

LATITUDE = 32°40'43.72" (32.678812°)

STATE PLANE NAD 27 (N.M. EAST)

N: 610748.38' E: 580152.67

N: 610686.23' E: 538973.04'

Colgate Production, LLC Alpine 7-12 State 121H & 131H

<u>Township 19 South – Range 28 East, N.M.P.M.</u>

Section 7: N/2N/2

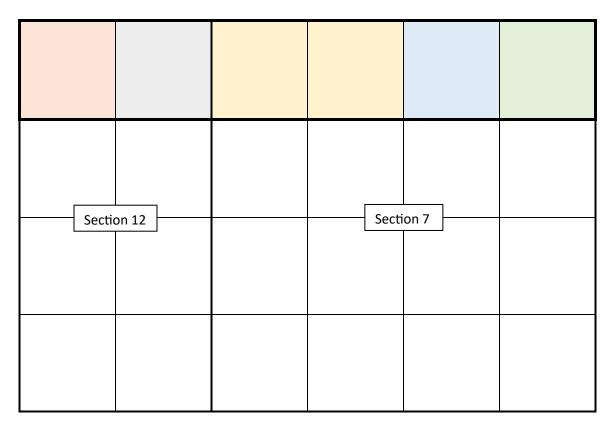
<u>Township 19 South – Range 27 East, N.M.P.M.</u>

Section 12: N/2NE/4

Eddy County, New Mexico

Limited in Depth to the Bone Spring Formation

243.35 Acres, more or less



Tract 1 State of New Mexico E0-0641-5
Tract 2 State of New Mexico LG-2723-2
Tract 3 State of New Mexico VC-0886
Tract 4 State of New Mexico V0-6202
Tract 5 State of New Mexico LG-0465-2

Colgate Production, LLC Case No. 24164 Exhibit A-3

Tract 1: Section 7: NE/4NE/4 (40.00 Acres more or less)

EOG Resources, Inc	37.451312%
Oxy Y-1 Company	8.750000%
Vladin, LLC	10.625000%
Tinian Oil & Gas, LLC	10.625000%
Margaret V Dowling	10.000000%
MRC Delaware Resources, LLC	7.135634%
Jalapeno Corporation	1.871387%
Sharbro Energy, LLC	9.375000%
Santo Legado, LLC	4.166667%
Total	100.000000%

Tract 2: Section 7: NW/4NE/4 (40.00 Acres more or less)

EOG Resources, Inc.	100.000000%		
Total	100.000000%		

Tract 3: Section 7: N/2NW/4 (83.35 Acres more or less)

Colgate Production, LLC	100.000000%
Total	100.000000%

Tract 4: Section 12: NE/4NE/4 (40.00 Acres more or less)

COG Operating, LLC	45.659357%
Concho Oil & Gas LLC	2.403124%
ZPZ Delaware I, LLC	17.187500%
Featherstone Development Corp.	1.749963%
Parrot Head Properties, L.L.C.	0.875038%
Big Three Energy Group, LLC	0.874981%
Prospector, L.L.C.	8.750038%
Harvard Petroleum Corporation	2.500000%
Tap Rock Resources III, LLC	20.000001%
Total	100.000000%

Tract 5: Section 12: NW/4NE/4 (40.00 Acres more or less)

COG Operating, LLC	45.659357%
Concho Oil & Gas LLC	2.403124%
ZPZ Delaware I, LLC	17.187500%
Featherstone Development Corp.	1.749963%
Parrot Head Properties, L.L.C.	0.875038%
Big Three Energy Group, LLC	0.874981%
Prospector, L.L.C.	8.750038%
Harvard Petroleum Corporation	2.500000%
Tap Rock Resources III, LLC	20.000001%
Total	100.000000%

Unit Working Interest

Colgate Production, LLC	34.251079%
EOG Resources, Inc	22.593189%
Oxy Y-1 Company	1.438258%
Vladin, LLC	1.746456%
Tinian Oil & Gas, LLC	1.746456%
Margaret V Dowling	1.643723%
MRC Delaware Resources, LLC	1.172901%
Jalapeno Corporation	0.307604%
Sharbro Energy, LLC	1.540990%
Santo Legado, LLC	0.684885%
COG Operating, LLC	15.010267%
Concho Oil & Gas LLC	0.790014%
ZPZ Delaware I, LLC	5.650298%
Featherstone Development Corp.	0.575291%
Parrot Head Properties, L.L.C.	0.287664%
Big Three Energy Group, LLC	0.287645%
Prospector, L.L.C.	2.876528%
Harvard Petroleum Corporation	0.821862%
Tap Rock Resources III, LLC	6.574892%
Total	100.000000%
Total Committed to Unit	54.057935%
Total Seeking to Pool	45.942065%
Parties We Seek to Pool	



300 N. MARIENFELD STREET, SUITE 1000 MIDLAND, TX 79701

OFFICE 432.695.4222 **FAX** 432.695.4063

January 25, 2024

Via Certified Mail

Concho Oil & Gas LLC 600 West Illinois Avenue Midland, Texas 79701

RE: Well Proposals – Alpine 7-12 State

All of Section 7, T19S-R28E, & the E/2 of Section 12, T19S-R27E,

Eddy County, New Mexico

To Whom It May Concern:

Permian Resources Operating, LLC ("Permian"), as operator for Colgate Production, LLC, hereby proposes the drilling and completion of the following eight (8) wells, the Alpine 7 State at the following approximate locations within Township 19 South, Range 27 East, & Township 19 South, Range 28 East, Eddy Co., NM. The purpose of this letter is to give notice of some corrections to the footage calls on the below captioned wells:

1. Alpine 7-12 State 121H

SHL: To be located at a legal location in Unit A of Section 7, T19S-R28E

BHL: 2,637' FEL & 393' FNL of Section 12 FTP: 100' FEL & 393' FNL of Section 7 LTP: 2,547' FEL & 393' FNL of Section 12

TVD: Approximately 6,970' TMD: Approximately 14,755'

Proration Unit: N/2N/2 of Section 7, & N/2NE/4 of Section 12

Targeted Interval: 2nd Bone Spring

Total Cost: See AFE in previous proposal packet

2. Alpine 7 State 122H

SHL: To be located at a legal location in Unit A of Section 7, T19S-R28E

BHL: 2,637' FEL & 1,712' FNL of Section 12 FTP: 100' FEL & 1,712' FNL of Section 7 LTP: 2,547' FEL & 1,712' FNL of Section 12

TVD: Approximately 6,999' TMD: Approximately 14,784'

Proration Unit: S/2N/2 of Section 7, & S/2NE/4 of Section 12

Targeted Interval: 2nd Bone Spring

Total Cost: See AFE in previous proposal packet

3. Alpine 7-12 State 123H

SHL: To be located at a legal location in Unit I of Section 7, T19S-R28E

BHL: 2,637' FEL & 2,251' FSL of Section 12 FTP: 100' FEL & 2,251' FSL of Section 7 LTP: 2,547' FEL & 2,251' FSL of Section 12

TVD: Approximately 7,038' TMD: Approximately 14,823'

Proration Unit: N/2S/2 of Section 7, & N/2SE/4 of Section 12

Targeted Interval: 2nd Bone Spring

Total Cost: See AFE in previous proposal packet

Colgate Production, LLC Case No. 24164 Exhibit A-4

4. Alpine 7-12 State 124H

SHL: To be located at a legal location in Unit I of Section 7, T19S-R28E

BHL: 2,637' FEL & 932' FSL of Section 12 FTP: 100' FEL & 932' FSL of Section 7 LTP: 2,547' FEL & 932' FSL of Section 12

TVD: Approximately 7,077' TMD: Approximately 14,862'

Proration Unit: S/2S/2 of Section 7, & S/2SE/4 of Section 12

Targeted Interval: 2nd Bone Spring

Total Cost: See AFE in previous proposal packet

5. Alpine 7-12 State 131H

SHL: To be located at a legal location in Unit A of Section 7, T19S-R28E

BHL: 2,637' FEL & 393' FNL of Section 12 FTP: 100' FEL & 393' FNL of Section 7 LTP: 2,547' FEL & 393' FNL of Section 12

TVD: Approximately 8,169' TMD: Approximately 15,954'

Proration Unit: N/2N/2 of Section 7, & N/2NE/4 of Section 12

Targeted Interval: 3rd Bone Spring

Total Cost: See AFE in previous proposal packet

6. Alpine 7-12 State 132H

SHL: To be located at a legal location in Unit A of Section 7, T19S-R28E

BHL: 2,637' FEL & 1,712' FNL of Section 12 FTP: 100' FEL & 1,712' FNL of Section 7 LTP: 2,547' FEL & 1,712' FNL of Section 12

TVD: Approximately 8,269' TMD: Approximately 16,054'

Proration Unit: S/2N/2 of Section 7, & S/2NE/4 of Section 12

Targeted Interval: 3rd Bone Spring

Total Cost: See AFE in previous proposal packet

7. Alpine 7-12 State 133H

SHL: To be located at a legal location in Unit I of Section 7, T19S-R28E

BHL: 2,637' FEL & 2,251' FSL of Section 12 FTP: 100' FEL & 2,251' FSL of Section 7 LTP: 2,547' FEL & 2,251' FSL of Section 12

TVD: Approximately 8,263' TMD: Approximately 16,048'

Proration Unit: N/2S/2 of Section 7, & N/2SE/4 of Section 12

Targeted Interval: 3rd Bone Spring

Total Cost: See AFE in previous proposal packet

8. Alpine 7-12 State 134H

SHL: To be located at a legal location in Unit I of Section 7, T19S-R28E

BHL: 2,637' FEL & 932' FSL of Section 12 FTP: 100' FEL & 932' FSL of Section 7 LTP: 2,547' FEL & 932' FSL of Section 12

TVD: Approximately 8,362' TMD: Approximately 16,147'

Proration Unit: S/2S/2 of Section 7, & S/2SE/4 of Section 12

Targeted Interval: 3rd Bone Spring

Total Cost: See AFE in previous proposal packet

The locations, TVDs, and targets are approximate and subject to change dependent on surface or subsurface issues encountered. Permian is proposing to drill these wells under the modified terms of the 1989 AAPL Operating Agreement and a form of said Operating Agreement is enclosed. The Operating Agreement has the following general provisions:

- 100%/300%/300% non-consent provisions
- \$10,000/\$1,000 drilling and producing rates
- Permian Resources Operating, LLC named as Operator

Please indicate your election to participate in the drilling and completion of the proposed wells on the enclosed ballot. Please sign and return one copy of this letter, signed copies of the proposed AFEs, a signed copy of the enclosed insurance declaration, and your geologic well requirements.

In the interest of time, should we not reach an agreement within thirty (30) days of the date of your receipt of this letter, Permian will apply to the New Mexico Oil Conservation Division for compulsory pooling of your interest into spacing units for the proposed wells. If you do not wish to participate, Permian would be interested in acquiring your interest in the subject lands which is subject to further mutually agreeable negotiation.

Please further note that it is the intention of Colgate Production, LLC to relinquish all interest in this unit unto its parent company, Permian Resources Operating, LLC in the near future.

Thank you for your time and consideration, if you have any questions at all, please don't hesitate to contact me at 432.400.1037 or by email at mark.hajdik@permianres.com.

Respectfully,

Mark Hajdik Senior Landman

Malfleydich

Enclosures

ELECTIONS ON PAGE TO FOLLOW.

Alpine 7 State Elections:

Well Elections: (Please indicate your responses in the spaces below)					
Well(s)	Elect to Participate	Elect to <u>NOT</u> Participate			
Alpine 7 State 121H					
Alpine 7 State 122H					
Alpine 7 State 123H					
Alpine 7 State 124H					
Alpine 7 State 131H					
Alpine 7 State 132H					
Alpine 7 State 133H					
Alpine 7 State 134H					

Company Name (If Applicable):		
Ву:		
Printed Name:		
Date:		

Participate / Rejection Declaration

Please return this page to Permian Resources Operating, LLC ("Permian") by the date specified in the letter, signed indicating your election to either participate in or reject this insurance program. If you reject the insurance coverage arranged by Permian, then, to the extent that Permian has an obligation to secure any such insurance on your behalf under any applicable agreements or otherwise, Permian will be relieved of such obligation, and Permian will assume that you maintain appropriate levels of insurance and will provide a current Certificate of Insurance upon request. If you fail to make an election within 30 days from receipt of this notice, you will be deemed a participant in the program as detailed on the attached and billed for your percentage participation as such.

- □ I hereby elect to participate in the insurance coverage arranged by Permian Resources Operating, LLC and understand that I will be charged for such participation.
- □ I hereby elect to reject the insurance coverage arranged by Permian Resources Operating, LLC.

Company Name (If Applicable):	
Ву:	
Printed Name:	
Date:	

Permian Resources Operating, LLC

300 N. Marienfeld St., Ste. 1000 Midland, TX 79701 Phone (432) 695-4222 • Fax (432) 695-4063

ESTIMATE OF COSTS AND AUTHORIZATION FOR EXPENDITURE

DATE:				AFE NO.:	0
WELL NAME:	Alpine 7-12 State 131H			FIELD:	BONE SPRING
LOCATION:	Section 7, T19S-R28E, Se	ection 12 T19S-R27E		MD/TVD:	15954' MD / 8169' TVD
COUNTY/STATE:	Eddy County, New Mex	ico		LATERAL LENGTH:	7,500
Colgate WI:				DRILLING DAYS:	
GEOLOGIC TARGET:	TBSG			COMPLETION DAYS:	
	Drill a horizontal BSG w	ell and complete. AFE	includes drilling, comple	etions, flowback and In	itial AL install cost
REMARKS:					
D. W. A. V. C. DV. V.	COSTO	DRILLING COSTS	COMPLETION COSTS	PRODUCTION COSTS	TOTAL COSTS
INTANGIBLE 1 Land / Legal / Regulatory	COSIS		\$	\$	\$ 42,500
2 Location, Surveys & Dama		209,509	13,000	10,000	232,509
4 Freight / Transportation		34,270	31,500		65,770
5 Rental - Surface Equipmen		116,083	155,000	13,700	284,783
6 Rental - Downhole Equipm 7 Rental - Living Quarters	nent	150,338 42,330	43,032 39,200		193,370 81,530
10 Directional Drilling, Surv	reys	378,981			378,981
11 Drilling		702,498			702,498
12 Drill Bits 13 Fuel & Power		72,080 183,526	521,706		72,080
14 Cementing & Float Equip		175,060	321,700		705,232 175,060
15 Completion Unit, Swab, C				26,000	26,000
16 Perforating, Wireline, Slice		-	282,875	9,000	291,875
17 High Pressure Pump Truc 18 Completion Unit, Swab, O			46,000 105,400		46,000 105,400
20 Mud Circulation System		96,666	100,400		96,666
21 Mud Logging		19,213			19,213
22 Logging / Formation Eval	uation	8,792	6,000		14,792
23 Mud & Chemicals 24 Water		324,950 31,270	344,601 524,376		669,551 555,646
25 Stimulation		31,270	656,514		656,514
26 Stimulation Flowback & l	_	-	87,500		87,500
28 Mud/Wastewater Dispos		138,945	44,000		182,945
30 Rig Supervision / Enginee 32 Drlg & Completion Overl	•	118,862	96,000	9,800	224,662 10,125
35 Labor	icud	110,346	50,000	20,000	180,346
54 Proppant			988,882		988,882
95 Insurance		11,338			11,338
97 Contingency 99 Plugging & Abandonmen	ıt		19,695	8,850	28,545
3) I lugging & rivalidolinici	TOTAL INTANGIBLES >	2,977,681	4,055,281	97,350	7,130,312
	TOTTLE INTIMAGIDEES			· · · · · · · · · · · · · · · · · · ·	
TANGIBLE C	COSTS	DRILLING COSTS	COMPLETION COSTS	PRODUCTION COSTS	TOTAL COSTS
60 Surface Casing	\$	87,952	\$	\$	\$ 87,952
61 Intermediate Casing		247,724			247,724
62 Drilling Liner					-
63 Production Casing 64 Production Liner		530,990			530,990
65 Tubing				55,000	55,000
66 Wellhead		46,640		59,100	105,740
67 Packers, Liner Hangers		10,600	-	4,500	15,100
68 Tanks 69 Production Vessels					
70 Flow Lines		-			-
71 Rod string		-			-
72 Artificial Lift Equipment		-		88,000	88,000
73 Compressor 74 Installation Costs					
75 Surface Pumps		-		5,000	5,000
76 Downhole Pumps		_			-
77 Measurement & Meter Ins				7,500	7,500
78 Gas Conditioning / Dehyo 79 Interconnecting Facility P					
80 Gathering / Bulk Lines	-18				
81 Valves, Dumps, Controlle					
82 Tank / Facility Containme	ent				-
83 Flare Stack 84 Electrical / Grounding				90,900	90,900
85 Communications / SCAD	A			70,700	-
86 Instrumentation / Safety					
	TOTAL TANGIBLES >		0	310,000	1,233,906
	TOTAL COSTS >	3,901,587	4,055,281	407,350	8,364,219
EPARED BY Colgate Ener	gy:				
Drilling Engineer	r: SS/RM/PS				
Completions Engineer	r: BA/ML				
Production Engineer	r: Levi Harris				
gata Engagy A DDD OX/47					
gate Energy APPROVAL:	:				
Co-CEO		Co-C		VP - Ope	
	WH		JW		CRM
VP - Land & Lega	BG BG	VP - Geoscien	ces		
	BG		SO		
N OPERATING PARTNE	ER APPROVAL:				
Company Name	2:		Working Interest (%):		Tax ID:
Signed by	<i>T</i> :		Date:		
Title	<u>:</u> :		Approval:	Yes	No (mark one)
	-		· · ·		 · ′

proportionate share of actual costs incurred, including, legal, curative, regulatory, brokerage and well costs under the terms of the applicable joint operating agreement, regulatory order or other agreement covering this well. Participants shall be covered by and billed proportionately for Operator's well control and general liability insurance unless participant provides Operator a certificate evidencing its own insurance in an amount acceptable to the Operator by the date of spud.

Permian Resources Operating, LLC

300 N. Marienfeld St., Ste. 1000 Midland, TX 79701 Phone (432) 695-4222 • Fax (432) 695-4063

ESTIMATE OF	COSTS AND	AUTHORIZATION FO	R EXPENIDITION

DATE:				AFE NO.:	0
WELL NAME:	Alpine 7-12 State 121H			FIELD:	BONE SPRING
LOCATION:	Section 7, T19S-R28E, Se			MD/TVD:	14755' MD / 6970' TVD
COUNTY/STATE:	Eddy County, New Mex	cico		LATERAL LENGTH:	7,500
Colgate WI:				DRILLING DAYS:	
GEOLOGIC TARGET:	SBSG			COMPLETION DAYS:	
REMARKS:	Drill a horizontal BSG w	vell and complete. AFE	includes drilling, comple	etions, flowback and In	itial AL install cost
		DRILLING	COMPLETION	PRODUCTION	TOTAL
INTANGIBLE T Land / Legal / Regulatory	COSTS	COSTS 42,500	COSTS	COSTS	COSTS \$ 42,500
2 Location, Surveys & Dama		209,509	13,000	10,000	232,509
4 Freight / Transportation		34,270	31,500		65,770
5 Rental - Surface Equipmen		116,083	155,000 43,032	13,700	284,783
6 Rental - Downhole Equips 7 Rental - Living Quarters	nent	150,338 42,330	39,200		193,370 81,530
10 Directional Drilling, Surv	reys	378,981			378,981
11 Drilling		702,498			702,498
12 Drill Bits 13 Fuel & Power		72,080	F231 1/0V		72,080
14 Cementing & Float Equip	1	183,526 175,060	521,706		705,232 175,060
15 Completion Unit, Swab, C				26,000	26,000
16 Perforating, Wireline, Slice			282,875	9,000	291,875
17 High Pressure Pump Truc 18 Completion Unit, Swab, (46,000 105,400		46,000 105,400
20 Mud Circulation System		96,666	103,400		96,666
21 Mud Logging		19,213			19,213
22 Logging / Formation Eval	uation	8,792	6,000		14,792
23 Mud & Chemicals 24 Water		324,950 31,270	344,601 524,376		669,551 555,646
25 Stimulation		- 31,270	656,514		656,514
26 Stimulation Flowback & I	-		87,500		87,500
28 Mud / Wastewater Dispos		138,945	44,000		182,945
30 Rig Supervision / Engine 32 Drlg & Completion Overl	_	118,862	96,000	9,800	224,662 10,125
35 Labor		110,346	50,000	20,000	180,346
54 Proppant			988,882		988,882
95 Insurance		11,338	7070	0.0.0	11,338
97 Contingency 99 Plugging & Abandonmen	nt		19,695	8,850	28,545
	TOTAL INTANGIBLES >	2,977,681	4,055,281	97,350	7,130,312
		DRILLING	COMPLETION	PRODUCTION	TOTAL
TANGIBLE O	COSTS	COSTS	COSTS	COSTS	COSTS
60 Surface Casing	9	87,952	\$	\$	\$ 87,952
61 Intermediate Casing		247,724			247,724
62 Drilling Liner 63 Production Casing		530,990			530,990
64 Production Liner		-			- 330,990
65 Tubing				55,000	55,000
66 Wellhead		46,640		59,100	105,740
67 Packers, Liner Hangers 68 Tanks		10,600	-	4,500	15,100
69 Production Vessels					
70 Flow Lines		-			-
71 Rod string		-			-
72 Artificial Lift Equipment 73 Compressor				88,000	88,000
74 Installation Costs					
75 Surface Pumps				5,000	5,000
76 Downhole Pumps	-t-11-ti			77.00	
77 Measurement & Meter In 78 Gas Conditioning/Dehy				7,500	7,500
79 Interconnecting Facility P					-
80 Gathering / Bulk Lines					
81 Valves, Dumps, Controlle					-
82 Tank / Facility Containme 83 Flare Stack					
84 Electrical / Grounding				90,900	90,900
85 Communications / SCAD	A				
86 Instrumentation / Safety	TOTAL TANGIBLES >	923,906	0	310,000	1,233,906
	TOTAL TANGIBLES >		4,055,281	407,350	8,364,219
	TOTAL COSTS	3,301,367	4,033,281	407,330	0,304,219
REPARED BY Colgate Ener	gy:				
Drilling Engineer	r: SS/RM/PS				
Completions Engineer					
Production Engineer	r: Levi Harris				
olgate Energy APPROVAL:	:				
Co-CEO	0	Co-C	EO	VP - Ope	erations
	WH		JW		CRM
VP - Land & Lega	al	VP - Geoscien	ces		
0	BG		SO		
ON OPERATING PARTNI	ER APPROVAL:				
Company Name	e:		Working Interest (%):		Tax ID:
Signed by	v:		Date:		
Signed by	· ·		- Date.		
Title	e:		Approval:	Yes	No (mark one)

proportionate share of actual costs incurred, including, legal, curative, regulatory, brokerage and well costs under the terms of the applicable joint operating agreement, regulatory order or other agreement covering this well. Participants shall be covered by and billed proportionately for Operator's well control and general liability insurance unless participant provides Operator a certificate evidencing its own insurance in an amount acceptable to the Operator by the date of spud.

300 N. MARIENFELD STREET, SUITE 1000 MIDLAND, TX 79701

OFFICE 432.695.4222 FAX 432.695.4063

<u>Alpine – Chronology of Communication</u>

December 22, 2023 – Proposal to all parties sent.

December 28, 2023 – Email received from Sharbro Energy, LLC requesting information on interest.

January 3, 2024 – Email communication with Featherstone, Big Three, Parrot Head and Prospector.

January 8, 2024 – Email received from Santo Petroleum, LLC requesting information on interest.

January 16, 2024 – Received Sharbro Energy, LLC's election to participate.

January 18, 2024 – Email received from Santo Petroleum, LLC requesting information on interest.

January 18, 2024 – Email response to Santo Petroleum, LLC regarding requested information.

January 22, 2024 – Email received from Vladin, LLC requesting information on interest.

January 22, 2024 – Email response to Vladin, LLC regarding requested information.

January 24, 2024 - Email received from Sharbro Energy, LLC requesting information on interest.

January 24, 2024 – Email response to Sharbro Energy, LLC regarding requested information.

January 25, 2024 – Clarification letter sent to all parties.

January 31, 2024 – Email received from Javelina Partners & Zorro Partners, Ltd requesting information on interest.

January 31, 2024 – Received John A. Yates, Trustee of Trust Q u/w/o Peggy A. Yates, now owned by Tinian Oil & Gas, LLC, election to participate.

February 7, 2024 – Email response to Javelina Partners & Zorro Partners, Ltd regarding requested information.

February 21, 2024 - Email received from Sharbro Energy, LLC requested a copy of the JOA.

February 27, 2024 – Emailed KWA, Inc. a copy of the draft JOA for their review.

February 27, 2024 – Emailed Sharbro Energy, LLC a copy of the draft JOA for their review.

February 28, 2024 – Emailed Javelina Partners & Zorro Partners, Ltd a copy of the draft JOA for their review.

March 1, 2024 – Received Harvard Petroleum Company, LLCs election to participate.



300 N. MARIENFELD STREET, SUITE 1000 MIDLAND. TX 79701

OFFICE 432.695.4222 FAX 432.695.4063

March 4, 2024 – Email received from Santo Petroleum, LLC requesting information on interest.

March 4, 2024 – Email response to Santo Petroleum, LLC regarding requested information.

March 5, 2024 – Received Sharbro Energy executed JOA signature pages.

March 6, 2024 – Email correspondence with Hudson Family regarding Javelina Partners, Zorro Partners, Ltd. regarding Hudson Family entities interests.

March 13, 2024 - Emailed Tap Rock Resources III, LLC a copy of the draft JOA for their review

April 3, 2024 – Email received from Delmar Hudson Lewis requesting information on interest.

April 3, 2024 – Email response to Delmar Hudson Lewis regarding requested information.

April 3, 2024 - Email correspondence with COG Operating LLC and Concho Oil & Gas, LLC

April 8, 2024 - Email correspondence with ZPZ Delaware I, LLC

April 10, 2024 – Email correspondence with ZPZ Delaware I, LLC

April 12, 2024 – Email correspondence with COG Operating LLC and Concho Oil & Gas, LLC

April 12, 2024 – Email correspondence with WPX and OXY Y-1

*Multiple discussions over the previous months with EOG Resources Inc. and Marathon Oil Permian LLC regarding interests in the subject project.

STATE OF NEW MEXICO DEPARTMENT OF ENERGY, MINERALS AND NATURAL RESOURCES OIL CONSERVATION DIVISION

APPLICATION OF COLGATE PRODUCTION, LLC FOR COMPULSORY POOLING, EDDY COUNTY, NEW MEXICO.

CASE NOS. 24164

24165

24166

24167

SELF-AFFIRMED STATEMENT OF CHRISTOPHER CANTIN

- 1. I am a geologist with Permian Resources Operating, LLC ("Permian Resources").

 I am over 18 years of age, have personal knowledge of the matters addressed herein, and am competent to provide this Self-Affirmed Statement. I have previously testified before the New Mexico Oil Conservation Division ("Division") and my credentials as an expert in petroleum geology were accepted and made a matter of record.
 - 2. I am familiar with the geological matters that pertain to the above-referenced case.
- 3. **Exhibit B-1** is a regional locator map that identifies the Alpine project area, in proximity to the Capitan Reef within the Delaware Basin, for the Bone Spring horizontal spacing unit that is the subject of this application.
- 4. Exhibit B-2 is a cross section location map for the proposed horizontal spacing unit ("Unit") within the Bone Spring formation. The approximate wellbore paths for the proposed Alpine 7-12 State 121H, Alpine 7-12 State 131H, Alpine 7-12 State 122H, Alpine 7-12 State 132H, Alpine 7-12 State 123H, Alpine 7-12 State 133H, Alpine 7-12 State 124H, and Alpine 7-12 State 134H wells ("Wells") are represented by dashed lines. Existing producing wells in the targeted interval are represented by solid lines. This map identifies the cross-section running from A-A' with the cross-section wells name and a black line in proximity to the proposed Wells.

Colgate Production, LLC Case No. 24164 Exhibit B

- 5. **Exhibit B-3** is a Subsea Structure map on the base of the Second Bone Spring formation in TVD subsea with a contour interval of 50 ft. The map identifies the approximate wellbore paths for the proposed Wells with an orange dashed line. It also identifies the location of the cross-section running from A-A' in proximity to the proposed Wells. The data points are indicated by red stars. The map demonstrates the formation is gently dipping to the southwest in this area. I do not observe any faulting, pinch-outs, or geologic impediments to developing the targeted intervals with horizontal wells.
- 6. **Exhibit B-4** is a Subsea Structure map on the top of the Third Bone Spring formation in TVD subsea with a contour interval of 50 ft. The map identifies the approximate wellbore paths for the proposed Wells with a red dashed line. It also identifies the location of the cross-section running from A-A' in proximity to the proposed Wells. The data points are indicated by red stars. The map demonstrates the formation is gently dipping to the southwest in this area. I do not observe any faulting, pinch-outs, or geologic impediments to developing the targeted intervals with horizontal wells.
- 7. **Exhibit B-5** identifies two wells penetrating the targeted interval I used to construct a stratigraphic cross-section from A to A'. It contains gamma ray, resistivity, and porosity logs. The cross section is oriented from West to East and is flattened on the top of the Wolfcamp formation. The proposed landing zone for the Wells is labeled on the exhibit. The approximate well-path for the proposed Wells are indicated by a dashed line to be drilled from East to West across the units. This cross-section demonstrates the target interval is continuous across the Unit.
- 8. **Exhibit B-6** is a gun barrel diagram that shows the proposed Wells in the Bone Spring formation.

- 9. In my opinion, a lay-down orientation for the Wells is appropriate to properly develop the subject acreage because of consistent rock properties throughout the Unit and is the preferred fracture orientation in this portion of the trend.
- 10. Based on my geologic study of the area, the targeted interval underlying the Unit is suitable for development by horizontal wells and the tracts comprising the Unit will contribute more or less equally to the production of the Wells.
- 11. In my opinion, the granting of Colgate's application will serve the interests of conservation, the protection of correlative rights, and the prevention of waste.
- 12. The exhibits attached hereto were either prepared by me or under my supervision or were compiled from company business records.
- 13. I understand this Self-Affirmed Statement will be used as written testimony in this case. I affirm my testimony above is true and correct and is made under penalty of perjury under the laws of the State of New Mexico. My testimony is made as of the date identified next to my signature below.

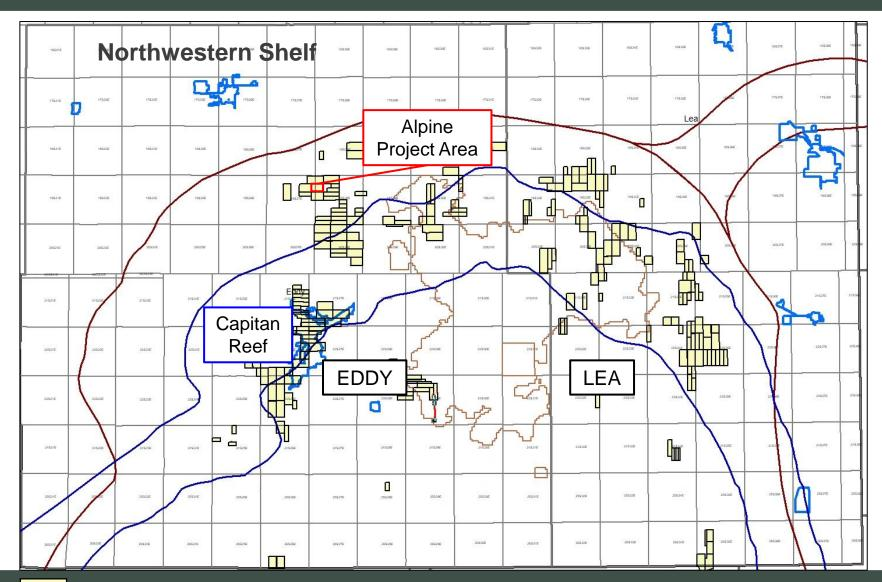
Christopher Cantin

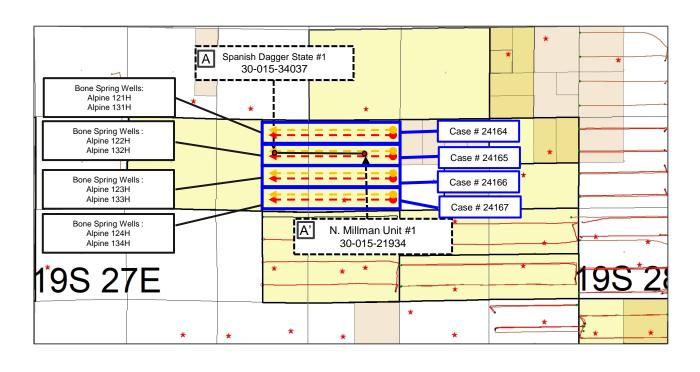
Date

Received by OCD: 4/16/2024 9:25:51 AM

Colgate Production, LLC Case No. 24164 Exhibit B-1







Approximate
Wellbore paths

SBSG BHL

TBSG

Producing Wells

SBSG

TBSG

Control Wells

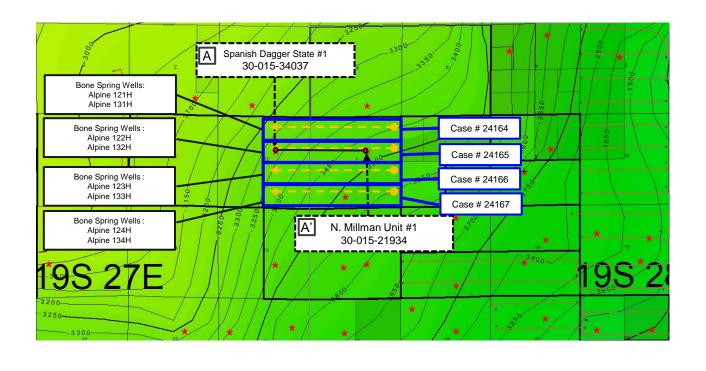


Permian Resources





Base Second Bone Spring— Structure Map (50' CI) Alpine 7-12 State Com



Approximate
Wellbore paths



Producing Wells



Permian Resources

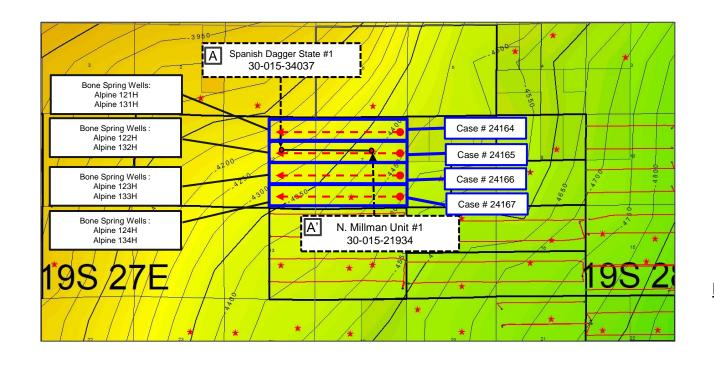


Control Wells





Top Third Bone Spring— Structure Map (50' C.I.) Alpine 7-12 State Com



Approximate
Wellbore paths



Producing Wells



Permian Resources



Control Wells



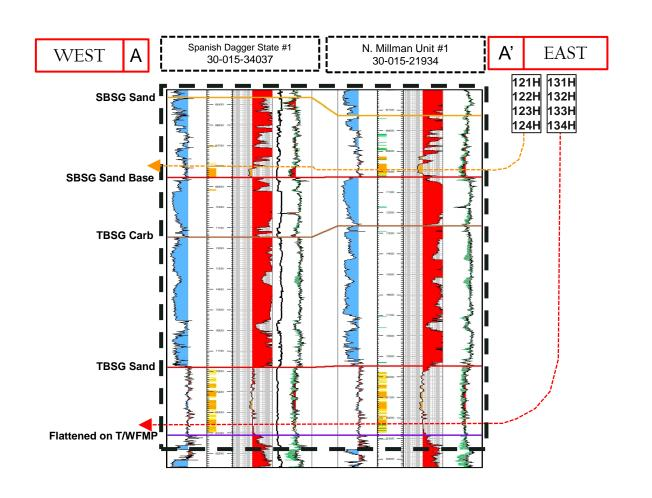
Alpine 7-12 State Com

Stratigraphic Cross-Section A-A'

Colgate Production, LLC Case No. 24164

Exhibit B-5



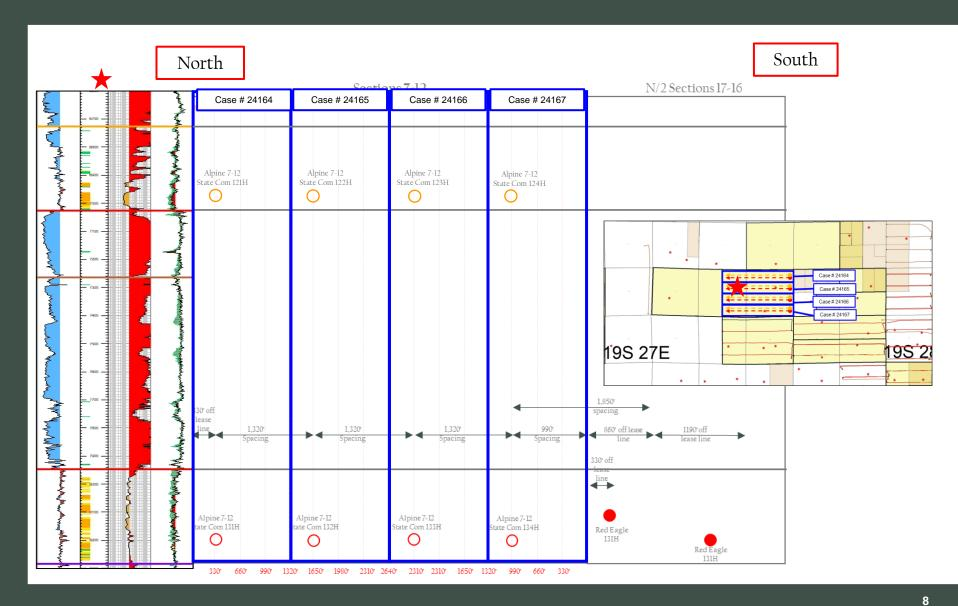


Approximate Wellbore paths SBSG **TBSG**



Gun Barrel Development Plan Alpine 7-12 State Com

Colgate Production, LLC Case No. 24164 **Exhibit B-6**



STATE OF NEW MEXICO DEPARTMENT OF ENERGY, MINERALS AND NATURAL RESOURCES OIL CONSERVATION DIVISION

APPLICATION OF COLGATE PRODUCTION, LLC FOR COMPULSORY POOLING, EDDY COUNTY, NEW MEXICO.

CASE NO. 24164

SELF-AFFIRMED STATEMENT OF DANA S. HARDY

- I am attorney in fact and authorized representative of Colgate Production, LLC, the Applicant herein, and Permian Resources Operating, LLC.
- 2. I am familiar with the Notice Letters attached as **Exhibit C-1** and caused the Notice Letters, along with the Application in this case, to be sent to the parties set out in the chart attached as **Exhibit C-2**.
- 3. Exhibit C-2 also provides the date each Notice Letter was sent and the date each return was received.
- 4. Copies of the certified mail green cards and white slips are attached as **Exhibit C-3** as supporting documentation for proof of mailing and the information provided on Exhibit C-2.
- 5. On February 18, 2024, I caused a notice to be published to interested parties in the Carlsbad Current Argus. An Affidavit of Publication from the Legal Clerk of the Carlsbad Current Argus, along with a copy of the notice publication, is attached as **Exhibit C-4**.
- 6. On March 27, 2024, I caused a notice to be published to additional interested parties, discovered by the Applicant in this case, in the Carlsbad Current Argus. An Affidavit of Publication from the Legal Clerk of the Carlsbad Current Argus, along with a copy of the notice publication, is attached as **Exhibit C-5**.
- 7. I understand this Self-Affirmed Statement will be used as written testimony in the subject cases. I affirm that my testimony above is true and correct and it made under penalty of

Colgate Production, LLC Case No. 24164 Exhibit C perjury under the laws of the State of New Mexico. My testimony is made as of the date handwritten next to my signature below.

/s/ Dana S. Hardy Dana S. Hardy April 12, 2024 Date



HINKLE SHANOR LLP

ATTORNEYS AT LAW

P.O. BOX 2068

SANTA FE, NEW MEXICO 87504 505-982-4554 (FAX) 505-982-8623

WRITER: Dana S. Hardy, Partner dhardy@hinklelawfirm.com

February 14, 2024

<u>VIA CERTIFIED MAIL</u> RETURN RECEIPT REQUESTED

TO ALL PARTIES ENTITLED TO NOTICE

Re: Case Nos. 24164, 24165, 24166, & 24167 – Applications of Colgate Production, LLC for Compulsory Pooling, Eddy County, New Mexico.

To whom it may concern:

This letter is to advise you that the enclosed applications were filed with the New Mexico Oil Conservation Division. The hearing will be conducted on **March 7**, **2024**, beginning at 8:15 a.m.

The hearing will be conducted in a hybrid fashion, both in-person at the Energy, Minerals, Natural Resources Department, Wendell Chino Building, Pecos Hall, 1220 South St. Francis Drive, 1st Floor, Santa Fe, NM 87505 and via the WebEx virtual meeting platform. To participate virtually, see the instructions posted on the OCD Hearings website: https://www.emnrd.nm.gov/ocd/hearing-info/. You are not required to attend this hearing, but as an owner of an interest that may be affected by this application, you may appear and present testimony. Failure to appear at that time and become a party of record will preclude you from challenging the matter at a later date.

Pursuant to Division Rule 19.15.4.13.B, a party who intends to present evidence at the hearing shall file a pre-hearing statement and serve copies on other parties, or the attorneys of parties who are represented by counsel, at least four business days in advance of a scheduled hearing, but in no event later than 5:00 p.m. Mountain Time, on the Thursday preceding the scheduled hearing date. The statement must be submitted through the OCD E-Permitting system (https://www.apps.emnrd.nm.gov/ocd/ocdpermitting/) or via e-mail to ocd.hearings@emnrd.nm.gov and should include: the names of the parties and their attorneys, a concise statement of the case, the names of all witnesses the party will call to testify at the hearing, the approximate time the party will need to present its case, and identification of any procedural matters that are to be resolved prior to the hearing.

Please contact Mark Hajdik, Senior Staff Landman, Permian Resources, at (432) 257-3886, if you have questions regarding these matters.

Sincerely,

/s/ Dana S. Hardy
Dana S. Hardy

Colgate Production, LLC Case No. 24164 Exhibit C-1

Enclosure

PO BOX 10 ROSWELL, NEW MEXICO 88202 (575) 622-6510 FAX (575) 623-9332 7601 JEFFERSON ST NE · SUITE 180 ALBUQUERQUE, NEW MEXICO 87109 505-858-8320 (FAX) 505-858-8321 PO BOX 2068 SANTA FE, NEW MEXICO 87504 (505) 982-4554 FAX (505) 982-8623



HINKLE SHANOR LLP

ATTORNEYS AT LAW

P.O. BOX 2068 SANTA FE, NEW MEXICO 87504 505-982-4554 (FAX) 505-982-8623

WRITER: Dana S. Hardy, Partner dhardy@hinklelawfirm.com

March 21, 2024

<u>VIA CERTIFIED MAIL</u> RETURN RECEIPT REQUESTED

TO ALL PARTIES ENTITLED TO NOTICE

Re: Case Nos. 24164, 24165, 24166, & 24167 – Applications of Colgate Production, LLC for Compulsory Pooling, Eddy County, New Mexico.

To whom it may concern:

This letter is to advise you that the enclosed applications were filed with the New Mexico Oil Conservation Division. The hearing will be conducted on **April 18, 2024**, beginning at 8:15 a.m.

The hearing will be conducted in a hybrid fashion, both in-person at the Energy, Minerals, Natural Resources Department, Wendell Chino Building, Pecos Hall, 1220 South St. Francis Drive, 1st Floor, Santa Fe, NM 87505 and via the WebEx virtual meeting platform. To participate virtually, see the instructions posted on the OCD Hearings website: https://www.emnrd.nm.gov/ocd/hearing-info/. You are not required to attend this hearing, but as an owner of an interest that may be affected by this application, you may appear and present testimony. Failure to appear at that time and become a party of record will preclude you from challenging the matter at a later date.

Pursuant to Division Rule 19.15.4.13.B, a party who intends to present evidence at the hearing shall file a pre-hearing statement and serve copies on other parties, or the attorneys of parties who are represented by counsel, at least four business days in advance of a scheduled hearing, but in no event later than 5:00 p.m. Mountain Time, on the Thursday preceding the scheduled hearing date. The statement must be submitted through the OCD E-Permitting system (https://www.apps.emnrd.nm.gov/ocd/ocdpermitting/) or via e-mail to ocd.hearings@emnrd.nm.gov and should include: the names of the parties and their attorneys, a concise statement of the case, the names of all witnesses the party will call to testify at the hearing, the approximate time the party will need to present its case, and identification of any procedural matters that are to be resolved prior to the hearing.

Please contact Mark Hajdik, Senior Staff Landman, Permian Resources, at (432) 257-3886, if you have questions regarding these matters.

Sincerely,

/s/ Dana S. Hardy
Dana S. Hardy

Enclosure

PO BOX 10 ROSWELL, NEW MEXICO 88202 (575) 622-6510 FAX (575) 623-9332 7601 JEFFERSON ST NE · SUITE 180 ALBUQUERQUE, NEW MEXICO 87109 505-858-8320 (FAX) 505-858-8321 PO BOX 2068 SANTA FE, NEW MEXICO 87504 (505) 982-4554 FAX (505) 982-8623



HINKLE SHANOR LLP

ATTORNEYS AT LAW

P.O. BOX 2068 SANTA FE, NEW MEXICO 87504

505-982-4554 (FAX) 505-982-8623

WRITER: Dana S. Hardy, Partner dhardy@hinklelawfirm.com

March 22, 2024

<u>VIA CERTIFIED MAIL</u> RETURN RECEIPT REQUESTED

TO ALL PARTIES ENTITLED TO NOTICE

Re: Case Nos. 24164, 24165, 24166, & 24167 – Applications of Colgate Production, LLC for Compulsory Pooling, Eddy County, New Mexico.

To whom it may concern:

This letter is to advise you that the enclosed applications were filed with the New Mexico Oil Conservation Division. The hearing will be conducted on **April 18, 2024**, beginning at 8:15 a.m.

The hearing will be conducted in a hybrid fashion, both in-person at the Energy, Minerals, Natural Resources Department, Wendell Chino Building, Pecos Hall, 1220 South St. Francis Drive, 1st Floor, Santa Fe, NM 87505 and via the WebEx virtual meeting platform. To participate virtually, see the instructions posted on the OCD Hearings website: https://www.emnrd.nm.gov/ocd/hearing-info/. You are not required to attend this hearing, but as an owner of an interest that may be affected by this application, you may appear and present testimony. Failure to appear at that time and become a party of record will preclude you from challenging the matter at a later date.

Pursuant to Division Rule 19.15.4.13.B, a party who intends to present evidence at the hearing shall file a pre-hearing statement and serve copies on other parties, or the attorneys of parties who are represented by counsel, at least four business days in advance of a scheduled hearing, but in no event later than 5:00 p.m. Mountain Time, on the Thursday preceding the scheduled hearing date. The statement must be submitted through the OCD E-Permitting system (https://www.apps.emnrd.nm.gov/ocd/ocdpermitting/) or via e-mail to ocd.hearings@emnrd.nm.gov and should include: the names of the parties and their attorneys, a concise statement of the case, the names of all witnesses the party will call to testify at the hearing, the approximate time the party will need to present its case, and identification of any procedural matters that are to be resolved prior to the hearing.

Please contact Mark Hajdik, Senior Staff Landman, Permian Resources, at (432) 257-3886, if you have questions regarding these matters.

Sincerely,

/s/ Dana S. Hardy Dana S. Hardy

Enclosure

PO BOX 10 ROSWELL, NEW MEXICO 88202 (575) 622-6510 FAX (575) 623-9332 7601 JEFFERSON ST NE · SUITE 180 ALBUQUERQUE, NEW MEXICO 87109 505-858-8320 (FAX) 505-858-8321 PO BOX 2068 SANTA FE, NEW MEXICO 87504 (505) 982-4554 FAX (505) 982-8623

APPLICATIONS OF COLGATE PRODUCTION, LLC FOR COMPULSORY POOLING, EDDY COUNTY, NEW MEXICO.

CASE NOS. 24164 – 24167

NOTICE LETTER CHART

PARTY	NOTICE LETTER SENT	RETURN RECEIVED
Mary T. Ard	02/14/24	03/04/24
616 Texas Street		
Fort Worth, Texas 76102		
Mary T. Ard	03/22/24	04/12/24
PO Box 101027		
Fort Worth, Texas 76185		
Paul R. Barwis	02/14/24	03/04/24
PO Box 230		
Midland, TX 79702		
Big Three Energy Group, LLC	02/14/24	02/22/24
P.O. Box 429		
Roswell, New Mexico 88202		
Kurt W. Boley		
(address unknown)		
COG Operating LLC	02/14/24	03/04/24
600 West Illinois Avenue		
Midland, Texas 79701		
Cibola Land Corporation	02/14/24	02/20/24
1429 Central Ave NW		
Albuquerque, NM 87104		
Colkelan Corporation	02/14/24	03/12/24
PO Box 25663		
Albuquerque, NM 87125		Return to sender.
Concho Oil & Gas LLC	02/14/24	02/22/24
600 West Illinois Avenue		
Midland, Texas 79701		
Delmar Hudson Lewis Living Trust	03/22/24	04/01/24
PO Box 2546		
Fort Worth, Texas 76113		
Delmar Hudson Lewis Living Trust	02/14/24	03/01/24
created by Trust Agreement dated		
September 9, 2002		
616 Texas Street		
Fort Worth, Texas 76102		

Colgate Production, LLC Case No. 24164 Exhibit C-2

APPLICATIONS OF COLGATE PRODUCTION, LLC FOR COMPULSORY POOLING, EDDY COUNTY, NEW MEXICO.

CASE NOS. 24164 – 24167

Margaret V. Dowling	02/14/24	02/20/24
1829 Georgia Street NE		
Albuquerque, NM 87110		
EOG Resources, Inc.	02/14/24	03/04/24
5509 Champions Drive		
Midland, Texas 79706		
The Edward R. Hudson Trust 1	03/22/24	Per USPS Tracking
640 Taylor Street		(Last Checked 04/12/24):
Fort Worth, Texas 76102		
		03/25/24 – Delivered to
		individual at the address.
The Edward R. Hudson Trusts 1, 2, 3,	02/14/24	02/26/24
and 4		
616 Texas Street		
Fort Worth, Texas 76102	02/22/24	0.4/0.1/0.4
The Edward R. Hudson Trust 2	03/22/24	04/01/24
616 Texas Street		
Fort Worth, Texas 76102		
The Edward R. Hudson Trust 3	03/22/24	04/01/24
616 Texas Street		
Fort Worth, Texas 76102		
The Edward R. Hudson Trust 4	03/22/24	04/01/24
P O Box 101027		
Fort Worth, Texas 76185		
Estate of Florence M. Dooley, Deceased		
(address unknown)		
Estate of Josephine T. Hudson	02/14/24	02/26/24
616 Texas Street		
Fort Worth, Texas 76102		
Estate of Josephine T. Hudson	03/22/24	Per USPS Tracking
640 Taylor Street		(Last Checked 04/12/24):
Fort Worth, Texas 76102		
		03/25/24 – Delivered to
D. C. C. L. D. W.		individual at the address.
Estate of Mark D. Wilson		
(address unknown)		

APPLICATIONS OF COLGATE PRODUCTION, LLC FOR COMPULSORY POOLING, EDDY COUNTY, NEW MEXICO.

CASE NOS. 24164 – 24167

Estate of Mary E. Boling		
(address unknown)		
Estate of Mary Lou Wilson		
(address unknown)		
Estate of Meredith Wall Jones, Deceased		
(address unknown)		
Estate of Robert E. Boling		
(address unknown)		
The Estate of Roxie E. Hudson	02/14/24	02/26/24
616 Texas Street		
Fort Worth, Texas 76102		
Estate of Will Holt and wife, Vina Holt		
(address unknown)		
Explorers Petroleum Corporation	02/14/24	02/26/24
PO Box 1933		
Roswell, NM 88202		
Featherstone Development Corp.	02/14/24	02/22/24
P.O. Box 429		
Roswell, New Mexico 88202		
James E. Geitgey	02/14/24	02/28/24
6804 Island Cir		
Midland, TX 79707		
Harvard Petroleum Corporation	02/14/24	02/22/24
P.O. Box 936		
Roswell, New Mexico 88202		
Haynie Enterprises, LLC	02/14/24	03/12/24
P.O. Box 510		
Fairacres, New Mexico 88033		Return to sender.
Heyco Development Corporation	02/14/24	02/26/24
PO Box 1933		
Roswell, NM 88202		
Vergil Wesley Hopp		
(address unknown)		
Edward R. Hudson, Jr.	02/14/24	02/26/24
616 Texas Street		
Fort Worth, Texas 76102		

APPLICATIONS OF COLGATE PRODUCTION, LLC FOR COMPULSORY POOLING, EDDY COUNTY, NEW MEXICO.

CASE NOS. 24164 – 24167

Francis H. Hudson	03/22/24	03/28/24
215 W. Bandera Road, Suite 114-620		
Boerne, Texas 78006		
Francis H. Hudson	02/14/24	Per USPS Tracking
616 Texas Street		(Last Checked 04/12/24):
Fort Worth, Texas 76102		, ,
		02/20/24 – Delivered to
		front desk, reception
		area, or mail room.
William A. Hudson	02/14/24	02/26/24
616 Texas Street		
Fort Worth, Texas 76102		
Jalapeno Corporation	02/14/24	02/20/24
P.O. Box 1608		
Albuquerque, New Mexico 87103		
Javelina Partners	02/14/24	02/26/24
616 Texas Street		
Fort Worth, Texas 76102		
KWA, Inc.,	02/14/24	03/04/24
P.O. Box 1309		
Midland, Texas 79702		
Delmar Hudson Lewis	02/14/24	03/01/24
616 Texas Street		
Fort Worth, Texas 76102		
Delmar Hudson Lewis	03/22/24	04/01/24
PO Box 2546		
Fort Worth, Texas 76113		
Lindy's Living Trust	03/22/24	03/28/24
215 W. Bandera Road, Suite 114-620		
Boerne, Texas 78006		
Lindy's Living Trust created by Trust	02/14/24	Per USPS Tracking
Agreement dated July 8, 1994		(Last Checked 04/12/24):
616 Texas Street		
Fort Worth, Texas 76102		02/20/24 – Delivered to
		front desk, reception
		area, or mail room.

APPLICATIONS OF COLGATE PRODUCTION, LLC FOR COMPULSORY POOLING, EDDY COUNTY, NEW MEXICO.

CASE NOS. 24164 – 24167

MRC Delaware Resources, LLC	02/14/24	02/26/24
One Lincoln Centre		
5400 LBJ Freeway, Suite 1500		
Dallas, Texas 75240		
Marathon Oil Company	03/22/24	04/01/24
990 Town & Country Blvd.		
Houston, Texas 77024		
Marathon Oil Permian LLC	02/14/24	02/26/24
990 Town and Country Blvd.		
Houston, TX 77024		
Raye Miller	02/14/24	02/22/24
2308 Sierra Vista Road		
Artesia, NM 88210		
Nadel and Gussman Capitan, LLC	02/14/24	02/27/24
15 East 5th Street, Ste 3300		
Tulsa, OK 74103		
OXY Y-1 Company	02/14/24	02/26/24
5 Greenway Plaza, Suite 110		
Houston, Texas 77046		
Nancy N. Oakland, Trustee of the Ruth		
K. North Revocable Trust		
(address unknown)		
Parrot Head Properties, L.L.C.	02/14/24	02/22/24
P.O. Box 429		
Roswell, New Mexico 88202		
Penwell Employee Royalty Pool	02/14/24	03/05/24
310 W. Wall St, Suite 1001		
Midland, TX 79701		Return to sender.
Prospector, L.L.C.	03/21/24	03/28/24
P.O. Box 429		
Roswell, NM 88202		
Santo Legado, LLC	02/14/24	02/23/24
P.O. Box 1020		
Artesia, New Mexico 88211		
Sharbro Energy, LLC	02/14/24	02/23/24
423 West Main Street		
Artesia, New Mexico 88210		

APPLICATIONS OF COLGATE PRODUCTION, LLC FOR COMPULSORY POOLING, EDDY COUNTY, NEW MEXICO.

CASE NOS. 24164 – 24167

Southwest Oil & Gas Income Fund VII-A,	02/14/24	02/23/24
L.P		
200 N Loraine St., Ste. 400		
Midland, TX 79701		
Southwest Oil & Gas Income Fund VIII-	02/14/24	02/23/24
A, L.P.		
200 N Loraine St., Ste. 400		
Midland, TX 79701		
Southwest Royalties Inc	02/14/24	02/23/24
200 N Loraine St., Ste. 400		
Midland, TX 79701		
Southwest Royalties Institutional Income	02/14/24	02/23/24
Fund VII-B, L.P.		
200 N Loraine St., Ste. 400		
Midland, TX 79701		
Southwest Royalties Institutional Income	02/14/24	02/23/24
Fund VIII-B, L.P.		
200 N Loraine St., Ste. 400		
Midland, TX 79701		
Spiral, Inc.	02/14/24	02/26/24
PO Box 1933		
Roswell, NM 88202		
Tap Rock Resources III, LLC	02/14/24	02/26/24
523 Park Point Dr #200		
Golden, CO 80401		
John Thoma		
(address unknown)		
Tinian Oil & Gas, LLC	02/14/24	02/26/24
PO Box 900		
Artesia, NM 88211-0900		
Vladin, LLC	02/14/24	02/22/24
P.O. Box 100		
Artesia, New Mexico 88211		
WPX Energy Permian, LLC	02/14/24	02/26/24
333 W Sheridan Ave		
Oklahoma City, OK 73102		

APPLICATIONS OF COLGATE PRODUCTION, LLC FOR COMPULSORY POOLING, EDDY COUNTY, NEW MEXICO.

CASE NOS. 24164 – 24167

Joseph F. Walton		
(address unknown)		
Westway Petro	02/14/24	02/27/24
6440 N Central Expressway, Suite 308		
Dallas, Texas 75206		Return to sender.
C. Mark Wheeler		
(address unknown)		
ZPZ Delaware I, LLC	03/21/24	04/01/24
2000 Post Oak Boulevard, Suite 100		
Houston, TX 77056		
Zorro Partners, Ltd.	02/14/24	02/26/24
616 Texas Street		
Fort Worth, Texas 76102		

Received by OCD: 4/16/2024 9:25:51 AM

, OE	U.S. Postal Service [™] CERTIFIED MAIL® RECEIPT Domestic Mail Only
37	For delivery information, visit our website at www.usps.com®.
H	OFFICIAL USE
II IS	Certified Mail Fee \$ Extra Services & Fees (check box, add fee as appropriate) Return Receipt (hardcom)
6	Extra Services & Fees (check box, add fee as appropriate) Return Receipt (hardcopy) \$
	Return Receipt (electronic) \$ Postmark
5270	Adult Signature Regulard
Ŋ	Adult Signature Restricted Delivery \$
	s shows shows
0770	Total Postage and Fees
	\$ Sent To
Г	Mary T. A. I
	Street and Ap Mary T. Ard 616 Texas Street
디	Fort Worth, Texas 76102 City, State, Z) 24164-67 - Permian Alpine
	PS Form 3800, January 2023 PSN 7530-02-000-9047 See Reverse for Instructions

SENDER: COMPLETE THIS SECTION	COMPLETE THIS SECTION ON DELIVERY
 Complete items 1, 2, and 3. Print your name and address on the reverse so that we can return the card to you. Attach this card to the back of the mailpiece, or on the front if space permits. 	A. Signature X
Mary T. Ard 616 Texas Street Fort Worth, Texas 76102	D. Is delivery address different from item 1?
24164-67 – Permian Alpine	MAR C 4 324
9590 9402 8560 3186 8711 82	3. Service Type ☐ Adult Signature ☐ Adult Signature Restricted Delivery ☐ Certified Mail Restricted Delivery ☐ Certified Mail Restricted Delivery ☐ Certified Mail Restricted Delivery ☐ Collect on Delivery ☐ Thirding Mail Restricted Delivery ☐ Signature Confirmation™ ☐ Collect on Delivery ☐ Signature Confirmation The Signature Confirmation Th
2. Article Number (Transfer from service label)	☐ Collect on Delivery Restricted Delivery Restricted Delivery ☐ Insured Mail
9589 0710 5270 0725 3431 06	I Insured Mail Restricted Delivery (over \$500)

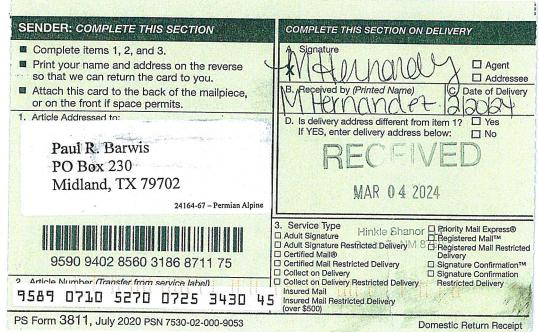
Colgate Production, LLC Case No. 24164 Exhibit C-3

03	U.S. Postal Service [™] CERTIFIED MAIL [®] RECEIPT Domestic Mail Only
27	
근유유그	For delivery information, visit our website at www.usps.com®.
757	Certified Mail Fee \$ Extra Services & Fees (check box, add fee as appropriate)
17	Return Receipt (hardcopy) \$
5270	Adult Signature Required \$
9	Postage \$
0770	Total Postage and Fees
589	Sent Tc
L.	Oity, S. 24164-67 - Permian Alpine PS Form 3800, January 2023 PSN 7530-02-000-9047 See Reverse for Instructions

drawn decreed	SENDER: COMPLETE THIS SECTION	COMPLETE THIS SECTION ON DELIVERY
	 Complete items 1, 2, and 3. Print your name and address on the reverse so that we can return the card to you. Attach this card to the back of the mailpiece, or on the front if space permits. 1. Article Addressed to: 	A. Signature A. Signature Adgent Addressee B. Received by (Printed Name) C. Date of Delivery 3/27/24 D. Is delivery address different from item 1? Yes
	Mary T. Ard PO Box 101027 Fort Worth, Texas 76185	RECEIVED APR 1 2 24
4 1	9590 9402 8560 3186 8735 37 2. Article Number (Transfer from service label)	3. Service Type
Shrain.	9589 0730 5270 0753 2487 03	Insured Mail Restricted Delivery (over \$500)
200	PS Form 3811, July 2020 PSN 7530-02-000-9053	Domestic Return Receipt

Received by OCD: 4/16/2024 9:25:51 AM

	U.S. Postal Service [™]
T J	CERTIFIED MAIL® RECEIPT
	Domestic Mail Only
m	For delivery information, visit our website at www.usps.com®.
m T	OFFICIALUSE
LM	Certified Mail Fee
n	8 OT 4 SC
~	Extra Services & Fees (check box, add fee as appropriate)
	\$ Extra Services & Fees (check box, add fee as appropriale) Return Receipt (hardcopy) \$ Return Receipt (electronic) \$ Certified Mell Restricted Delivery \$
	Return Receipt (electronic) \$ Postmark
	Certified Mail Restricted Delivery \$ Here
L-	Certified Mall Restricted Delivery \$ Here
5270	Adult Signature Restricted Delivery \$
U ,	Postage
	Postage
0770	Total Postage and Fees
~	Total Cotage and Cota
	\$
	Sent To
0	Paul R. Barwis
FD	Street and PO Box 230
5	Midland, TX 79702 City State 24164-67 - Permian Alpine
	City, State, . 24164-67 - Permian Alpine
	PS Form 3800, January 2023 PSN 7530-02-000-9047 See Reverse for Instructions



רו ניו		al Service [™] IED MAIL [®] RECE	IPT .
3430	For delivery inf	ormation, visit our website at	
20 0725	Extra Services & Fees Return Receipt (hard Return Receipt (elect Certified Mall Restric	ronic) \$ted Delivery \$	SdSn-10se
10 5270	Adult Signature Requestration Adult Signature Restriction Postage Total Postage and Formula (1988)	icted Delivery \$	HELD STATES
0770	\$ Sent To	308	
9589	Street and Apt. I City, State, ZIP+	Big Three Energy Group, LLC P.O. Box 429 Roswell, New Mexico 88202 24164-67 – Permian A	lpine
	PS Form 3800, Janu	Sunet rependance and a resident	ee Reverse for Instructions

SENDER: COMPLETE THIS SECTION	COMPLETE THIS SECTION ON DELIVERY
 Complete items 1, 2, and 3. Print your name and address on the reverse so that we can return the card to you. Attach this card to the back of the mailpiece, or on the front if space permits. 	A. Signature A. Signature Agent Addressee B. Received by (Printed-Name) AC. Date of Delivery
1. Article Addressed to: Big Three Energy Group, LLC P.O. Box 429 Roswell, New Mexico 88202 24164-67 - Permian Alpine	D. Is delivery address different from item 12 Yes If YES enter delivery address below No FEB 2 2 2024
9590 9402 8560 3186 8711 68 2. Article Number (Transfer from service label) 9589 0710 5270 0725 3430 55	3. Service Type Santa Fe NM 875DFriority Mail Express® Registered Mail™ Registered Mail™ Registered Mail™ Registered Mail Restricted Delivery Certified Mail Restricted Delivery Signature Confirmation™ Signature Confirmation™ Signature Confirmation Restricted Delivery Insured Mail Restricted Delivery Registered Mail Restricted Delivery Signature Confirmation™ Restricted Delivery Registered Mail Restricted Delivery
PS Form 3811, July 2020 PSN 7530-02-000-9053	T (over \$500)

5	U.S. Postal Service [™] CERTIFIED MAIL [®] REC Domestic Mail Only	EIPT
3430	For delivery information, visit our website	at www.usps.com°.
0710 5270 0725	Certified Mail Fee \$ Extra Services & Fees (check box, add fee as appropriate) Return Receipt (hardcopy)	Postmarki Hora
9589	Sent To COG Operating LLC 600 West Illinois Avenue Midland, Texas 79701 City, State, 2 PS Form 3800, January 2023 PSN 7530-02-000-8047	ne See Reverse for Instructions

SENDER: COMPLETE THIS SECTION	COMPLETE THIS SECTION ON DELIVERY
 Complete items 1, 2, and 3. Print your name and address on the reverse so that we can return the card to you. Attach this card to the back of the mailpiece, or on the front if space permits. Article Addressed to: 	A. Signature X
COG Operating LLC 600 West Illinois Avenue Midland, Texas 79701	RECFIVED MAR 04 2024
9590 9402 8560 3186 8711 51	3. Service Type □ Adult Signature □ Adult Signature Restricted Delivery □ Certified Mail Restricted Delivery □ Collect on Delivery □ Collect on Delivery □ Collect on Delivery
9589 0710 5270 0725 3430 b	Collect on Delivery Restricted Delivery Restricted Delivery Insured Mail Restricted Delivery (over \$500)

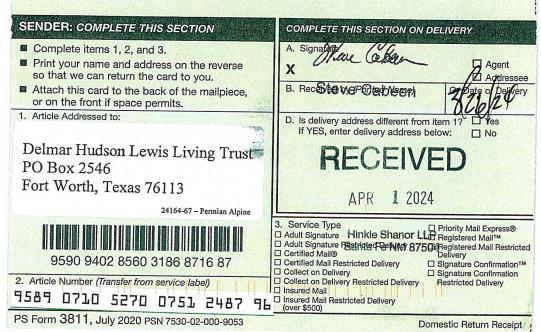
38	U.S. Postal Service [™] CERTIFIED MAIL [®] RECEIPT Domestic Mail Only
m	For delivery information, visit our website at www.usps.com®.
3430	OFFICIAL USE
ы	Certified Mail Fee
Ę	SdSII-10s
2	Extra Services & Fees (check box, add fee as eppropriate) Return Receipt (hardcopy)
_	Return Receipt (electronic) \$Postmark
7	Certified Mail Restricted Delivery \$Here
5270	Adult Signature Restricted Delivery \$
	Postage
	\$ Total Postage and Fees
0770	lotal Postage and Pees
	Sent To
	Cibola Land Corporation
58	Street and Apt. 1 1429 Central Ave NW Albuquerque, NM 87104
	City, State, ZiP+4 24164-67 - Permian Alpine
	PS Form 3800, January 2023 PSN 7530-02-000-9047 See Reverse for Instructions
100	300 / 3

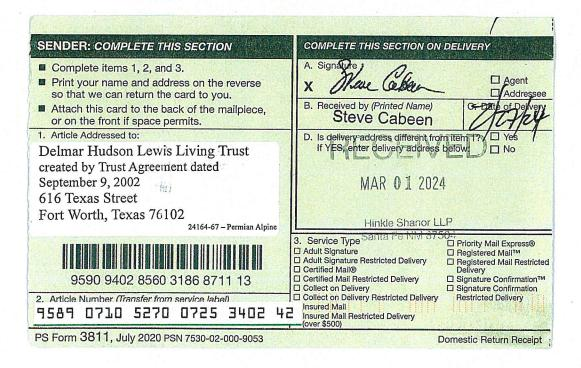
SENDER: COMPLETE THIS SECTION	COMPLETE THIS SECTION ON DELIVERY
Complete items 1, 2, and 3. Print your name and address on the reverse so that we can return the card to you. Attach this card to the back of the mailpiece, or on the front if space permits. Cibola Land Corporation 1429 Central Ave NW Albuquerque, NM 87104	A algnature B. Received by (Printed Name) C. Date of Delivery 2/16/24 D. Is delivery address different from item 1? Yes If YES, enter delivery address below: RECEIVED FEB 20 2024
9590 9402 8560 3186 8711 44 7587 0710 5270 0725 3430 38	3. Service Type i-linkle Shanor LLT priority Mail Express® □ Adult Signature Santa Fe NM 875(1/4 Registered Mail™ □ Adult Signature Restricted Delivery □ Certified Mail® □ Certified Mail Restricted Delivery □ Collect on Delivery □ Collect on Delivery Restricted Delivery □ Insured Mail □ Insured Mail Restricted Delivery □ Signature Confirmation □ Restricted Delivery □ Insured Mail Restricted Delivery □ Signature Confirmation □ Restricted Delivery □ Name Mail □ Insured Mail Restricted Delivery □ Signature Confirmation
PS Form 3811, July 2020 PSN 7530-02-000-9053	Domestic Return Receipt

ת מח	CERTIFIED MAIL® RECEIPT Domestic Mail Only
7	For delivery information, visit our website at www.usps.com®.
η	OFFICIAL USE
n	Certified Mail Fee
U	SdSn-1
	Extra Services & Fees (check box, add fee as appropriate) Return Receipt (hardcopy)
_	Return Receipt (electronic) \$ Postmark
שב עם	Certified Mail Restricted Delivery \$ Here
n	Adult Signature Required \$ Adult Signature Restricted Delivery \$
× 1	Postage
]	\$
コマンコ	Total Postage and Fees
3	\$
_	Sent To
	Street and A Concho Oil & Gas LLC 600 West Illinois Avenue
7	Midland, Texas 79701 City, State, Z 24164-67 - Permian Alpine

PS Form 3800, January 2023 PSN 7530	-02-000-9047 See Reverse for Instructions
SENDER: COMPLETE THIS SECTION Complete items 1, 2, and 3. Print your name and address on the reverse so that we can return the card to you. Attach this card to the back of the mailpiece, or on the front if space permits.	A. Signature X
Concho Oil & Gas LLC 600 West Illinois Avenue Midland, Texas 79701	D. Is delivery address different from item 1? Yes If YES enter-delivery address below: No FEB 2 2 2024
9590 9402 8560 3186 8711 20 2 Article Number (Transfer from service label) 9589 0710 5270 0725 3402 35	3. Service Type Santa Fe NM 875 Registered Mail™ Registered Mail™ Registered Mail™ Registered Mail™ Registered Mail™ Registered Mail Restricted Delivery Signature Confirmation™ Signature Confirmation™ Signature Confirmation Restricted Delivery Insured Mail Restricted Delivery Restricte
PS Form 3811, July 2020 PSN 7530-02-000-9053	(over \$500) Domestic Return Receipt








6 7	U.S. Postal Service [™] CERTIFIED MAIL [®] RECEIPT Domestic Mail Only
금	
340	For delivery information, visit our website at www.usps.com®.
D D	Certified Mail Fee
-	Extra Services & Fees (check box, add fee as appropriate)
5270	Return Receipt (electronic) \$ Postmark Certified Mail Restricted Delivery \$ Here Adult Signature Required \$ Adult Signature Restricted Delivery \$
SUL SA	Postage \$
0770	Total Postage and Fees
_	Sent To Margaret V. Dowling Street and 1829 Georgia Street NE Albuquerque, NM 87110
<u>.</u>	City, State 24164-67 – Permian Alpine
	PS Form 3800, January 2023 PSN 7530-02-000-9047 See Reverse for Instructions


SENDER: COMPLETE THIS SECTION	COMPLETE THIS SECTION ON DELIVERY
Complete items 1, 2, and 3. Print your name and address on the reverse so that we can return the card to you. Attach this card to the back of the mailpiece, or on the front if space permits. Article Addressed to: Margaret V. Dowling 1829 Georgia Street NE Albuquerque, NM 87110	A. Signature A. Signature Addressee B. Received by (Printed Name) C. Date of Delivery D. Is delivery address different from Jenn 12 If YES, enter delivery address below: No F. B. 2024
9590 9402 8560 3186 8711 06 2. Article Number (Transfer from service label) 9589 0710 5270 0725 3401 67	3. Service Type Hinkle Shanot Herity Mail Express® Adult Signature Santa Fe NM Official Express® Registered Mail™ Restricted Delivery Certified Mail® Delivery Delivery Signature Confirmation™ Signature Confirmation Restricted Delivery Collect on Delivery Restricted Delivery Restricted Delivery Restricted Delivery Restricted Delivery Restricted Delivery Insured Mail Restricted Delivery (over \$500)
PS Form 3811, July 2020 PSN 7530-02-000-9053	Domestic Return Receipt

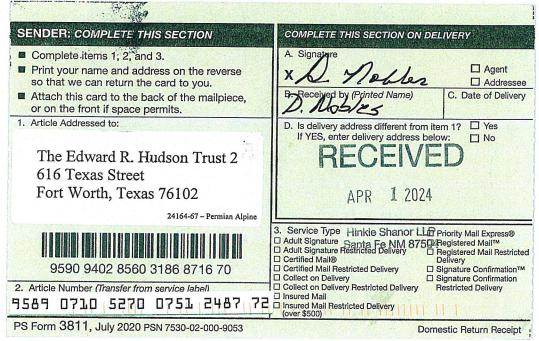
7 74		stal Service [™] FIED MAIL [®] RECEIPT ^{Mail Only}
3401	For delivery	information, visit our website at www.usps.com ^o .
25	Certified Mail Fee	TON
17	Extra Services & I Return Receipt (Return Receipt (electronic) \$
5270	Certified Mall Re	stricted Delivery \$ Here
	Postage	Restricted Delivery \$
0770	Total Postage an	d Fees
589	Sent To Street and	EOG Resources, Inc. 5509 Champions Drive
Г	City, State, .	Midland, Texas 79706 24164-67 - Permian Alpine Vanuary 2023 PSN 7539-02-000-9047 See Reverse for Instructions



For delivery information	, visit our websi	te at www.usps.com®.
O Per Per	CIAI	
Certified Mall Fee Extra Services & Fees (check box,	\$ \$ \$	Postmark Here
\$ Sent To The Edward R. Hudso Street and 616 Texas Street Fort Worth, Texas 761 City, State.		

SENDER: COMPLETE THIS SECTION	COMPLETE THIS SECTION ON DELIVERY
Complete items 1, 2, and 3. Print your name and address on the reverse so that we can return the card to you. Attach this card to the back of the mailpiece, or on the front if space permits.	A Signature A Agent Addressee B Received by (Printed Name) C. Date of Delivery A Course of Delivery
1. Article Addressed to:	D. Is delivery address different from item 1?
The Edward R. Hudson Trusts 1, 2, 3, and 4 616 Texas Street Fort Worth, Texas 76102	FEB 2 6 2024
24164-67 – Permian Alpine	Hinkle Stenor LLD
9590 9402 8560 3186 8710 83	3. Service Type anta Fe NM 8750 ☐ Priority Mail Express® ☐ Adult Signature ☐ Registered Mail™ ☐ Registered Mail™ ☐ Registered Mail Restricted Delivery ☐ Certified Mail® ☐ Certified Mail Restricted Delivery ☐ Signature Confirmation™ ☐ Collect on Delivery ☐ Signature Confirmation
2. Article Number (Transfer from Society 1940) 81	Collect on Delivery Restricted Delivery Restricted Delivery
PS Form 3811, July 2020 PSN 7530-02-000-9053	Domestic Return Receipt



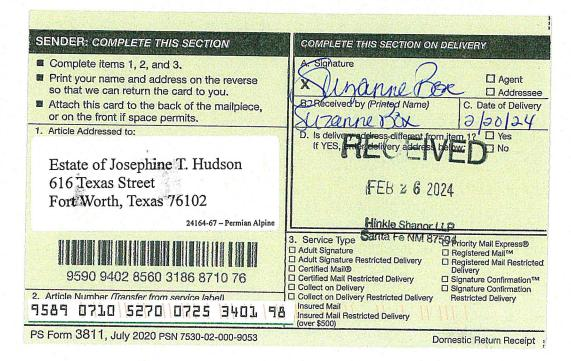


SENDER: COMPLETE THIS SECTION	COMPLETE THIS SECTION ON DELIVERY
 Complete items 1, 2, and 3. Print your name and address on the reverse so that we can return the card to you. Attach this card to the back of the mailpiece, or on the front if space permits. 	A. Signature A. Signature Agent Addressee B. Received by (Printed Name) C. Date of Delivery
1. Article Addressed to:	D. Is delivery address different from item 1? Yes
The Edward R. Hudson Trust 3 616 Texas Street Fort Worth, Texas 76102	APR 1 2024
24164-67 – Permian Alpine	Hinkle Shanor LTP
9590 9402 8560 3186 8716 94	3. Service Type Santa Fe NM 875C Priority Mail Express® Adult Signature Sentricted Delivery
2. Article Number (<i>Transfer from service label</i>) 9589 0710 5270 0751 2487 65	Insured Mail Insured Mail Insured Mail (over \$500)
PS Form 3811, July 2020 PSN 7530-02-000-9053	Domestic Return Receipt





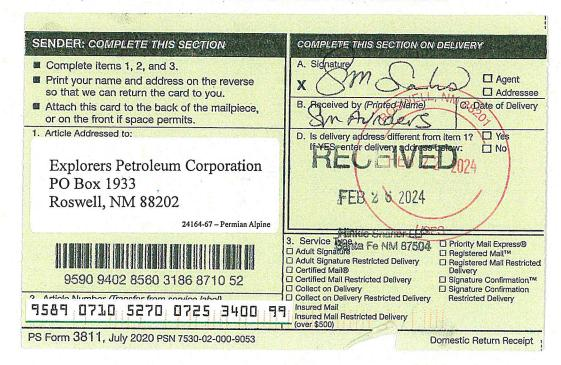
0 7	CERTIFIED MAIL® RECEIPT Domestic Mail Only
コーロー	For delivery information, visit our website at www.usps.com®.
n	OFFICIAL USE
7	Certified Mail Fee
]	Extra Services & Fees (check box, add fee as appropriate) Return Receipt (hardcopy)
3	Return Receipt (electronic) \$ Postmark Certified Mail Restricted Delivery \$ Here
1	Adult Signature Restricted Delivery \$
	Postage \$
	Total Postage and Fees \$
1	Sent To Estate of Josephine T. Hudson Street and 616 Texas Street Fort Worth, Texas 76102
1	City, State, 24164-67 – Permian Alpine



10	U.S. Postal Service [™] CERTIFIED MAIL [®] RECEIPT Domestic Mail Only
3402	For delivery information, visit our website at www.usps.com®.
.0 5270 0725 D.	Certified Mail Fee \$ Extra Services & Fees (check box, add fee as appropriate) Return Receipt (hardcopy)
0770	Total Postage and Fees \$ Sent To
LIT	The Estate of Roxie E. Hudson Street and 3- 616 Texas Street Fort Worth, Texas 76102
	City, State, 1 24164-67 - Permian Alpine PS Form 3800, January 2023 PSN 7530-02-000-9047 See Reverse for Instructions

SENDER: COMPLETE THIS SECTION	COMPLETE THIS SECTION ON DELIVERY
 Complete items 1, 2, and 3. Print your name and address on the reverse so that we can return the card to you. Attach this card to the back of the mailpiece, or on the front if space permits. 	A. Signature X Electron Hame B. Received by (Printed Name) C. Date of Delivery
The Estate of Roxie E. Hudson 616 Texas Street Fort Worth, Texas 76102	D. Is delivery address different from item 1? Yes If YES, enter delivery address below: No Respectively Secretarian Secretaria
24164-67 – Permian Alpine 9590 9402 8560 3186 8710 69	3. Service Type ☐ Priority Mail Express® ☐ Adult Signature ☐ Adult Signature ReinidadDistreer LT☐ Registered Mail™ ☐ Certified Mail® Santa Fe MM 87504 Delivery ☐ Certified Mail® Santa Fe MM 87504 Delivery ☐ Certified Mail® Santa Fe MM 87504 Delivery ☐ Collect on Delivery ☐ Signature Confirmation™ ☐ Signature Confirmation
2. Article Number (Transfer from service label) 9589 0710 5270 0725 3402 04 PS Form 3811, July 2020 PSN 7530-02-000-9053	Collect on Delivery Restricted Delivery Insured Mail Insured Mail Restricted Delivery (over \$500) Domestic Return Receipt

	Domestic Mail Only For delivery information, visit our website at www.usps.com®.
1	OFFICIAL USE
E	xtra Services & Fees (check box, edd fee as appropriate)
	Return Receipt (electronic) \$ Postmark
	Adult Signature Required \$
	ostage SNVS SN
\$ To	otal Postage and Fees
	ent To
St	Explorers Petroleum Corporation PO Box 1933
	Roswell, NM 88202



1 05	U.S. Postal Service [™] CERTIFIED MAIL [®] RECEIPT Domestic Mail Only
5 340	For delivery information, visit our website at www.usps.com®. Certified Mall Fee
5270 075	\$ Extra Services & Fees (check box, add fee as appropriate) Return Receipt (hardcopy) \$ Return Receipt (electronic) \$ Certified Mail Restricted Delivery \$ Adult Signature Required \$ Adult Signature Restricted Delivery \$ Postmark
207	\$ Total Postage and Fees \$ Sent To Street at P.O. Box 429 Roswell, New Mexico 88202 2164-67 - Permian Alpine

SENDER: COMPLETE THIS SECTION	COMPLETE THIS SECTION ON DELIVERY
 Complete items 1, 2, and 3. Print your name and address on the reverse so that we can return the card to you. Attach this card to the back of the mailpiece, or on the front if space permits. 	A. Signature A. Signature Agent Addressee B. Received by (Printed Name) C. Date of Delivery
Featherstone Development Corp. P.O. Box 429 Roswell, New Mexico 88202 24164-67 - Permian Alpine	D. Is delivery address different from item 1? Yes If YES, enter delivery address below? No
9590 9402 8560 3186 8710 45 2. Article Number (Francisco) 9589 10710 5270 10725 3401 0	3. Service Type Hinkle Shanor i Priority Mail Express® Registered Mail™ Adult Signature Restricted Delivery Priority Mail Express® Registered Mail™ Adult Signature Restricted Delivery Priority Mail Restricted Delivery Priority Mail Restricted Delivery Signature Confirmation™ Signature Confirmation Restricted Delivery Insured Mail Priority Mail Restricted Delivery Signature Confirmation Restricted Delivery Insured Mail Priority Mail Restricted Delivery Signature Confirmation Restricted Delivery Priority Mail Express® Priority Mail Express Prio
PS Form 3811, July 2020 PSN 7530-02-000-9053	Domestic Return Receipt

디디	U.S. Postal Service [™] CERTIFIED MAIL [®] RECEIPT Domestic Mail Only
3401	For delivery information, visit our website at www.usps.com®.
m	OFFICIAL USE
ш	Certified Mail Fee
N N	\$ Extra Services & Fees (check box, add fee as appropriate)
20	Return Receipt (hardcopy) \$
	Return Receipt (electronic) \$Postmark
~	☐ Certifled Mall Restricted Delivery \$Here ☐ Adult Signature Required \$
5270	Adult Signature Restricted Delivery \$
	Postage
	\$
0770	Total Postage and Fees
	\$ Sent To
_	James E. Geitgey
	Street and A 6804 Island Cir Midland, TX 79707
75	City, State, Z 24164-67 – Permian Alpine
_	Oily, State, 2
	PS Form 3800, January 2023 PSN 7530-02-000-9047 See Reverse for Instructions



디	U.S. Postal Service [™] CERTIFIED MAIL [®] RECEIPT Domestic Mail Only
0725 3401	For delivery information, visit our website at www.usps.com*. Certified Mail Fee \$ Extra Services & Fees (check box, add fee as appropriate)
0710 5270 0	Return Receipt (hardcopy) Return Receipt (electronic) Certified Mail Restricted Delivery Adult Signature Required Adult Signature Restricted Delivery Postage Total Postage and Fees
9589	Sent To Harvard Petroleum Corporation Street a P.O. Box 936 Roswell, New Mexico 88202 City, Sit 24164-67 - Permian Alpine PS Form 3800, January 2023 PSN 7530-02-000-9047 See Reverse for Instructions

SENDER: COMPLETE THIS SECTION	COMPLETE THIS SECTION ON DELIVERY
Complete items 1, 2, and 3. Print your name and address on the reverse so that we can return the card to you. Attach this card to the back of the mailpiece, or on the front if space permits.	A. Signature A. Signature Addressee B. Received by (Printed Name) C. Date of Delivery C. Date of Delivery
1. Article Addressed to: Harvard Petroleum Corporation P.O. Box 936 Roswell, New Mexico 88202	D. Is delivery address different from item 1? Yes If YES, enter delivery address below: No
24164-67 – Permian Alpine	FEB 2 2 2024
9590 9402 8560 3186 8710 21	3. Service Type
9589 0710 5270 0725 3401 2	Sollect on Delivery Restricted Delivery Insured Mail Insured Mail Restricted Delivery (over \$500)
PS Form 3811, July 2020 PSN 7530-02-000-9053	Domestic Return Receipt

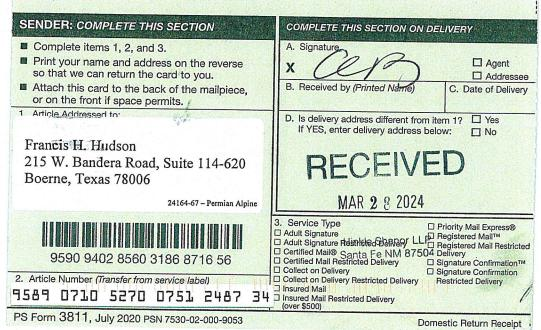
= -7	CERTIFIED MAIL® RECEIPT Domestic Mail Only
j	For delivery information, visit our website at www.usps.com®.
n	OF ELC ALLS
n	Certified Mail Fee
IJ	\$ Extra Services & Fees (check box, add fee as appropriate)
_	Extra Services & Fees (check box, add fee as appropriate) Return Receipt (hardcopy)
3	Company to the compan
1	Adult Signature Required
.,	Adult Signature Postrioted Delivery 6
	Postage VVS 5
	\$
7	Total Postage and Fees
_	\$
	Sent To
-	Heyco Development Corporation
3	Street and Ap PO Box 1933 Roswell, NM 88202

SENDER: COMPLETE THIS SECTION	COMPLETE THIS SECTION ON DELIVERY
 Complete items 1, 2, and 3. Print your name and address on the reverse so that we can return the card to you. Attach this card to the back of the mailpiece, or on the front if space permits. 	A. Signature A. Agent Addressee B. Received by (Printed Name) C. Date of Delivery
Heyco Development Corporation PO Box 1933 Roswell, NM 88202 24164-67-Permian Alpine	D. Is delivery address different from item 1? ves If YES, enter delivery address below: No RECEIVED FER 2 6 2024
9590 9402 8560 3186 8710 07	3. Service Type Hinks Shanor LL Priority Mail Express® □ Adult Signature Postilicate Delivery □ Adult Signature Postilicate Delivery □ Certified Mail® □ Certified Mail Restricted Delivery □ Collect on Delivery □ Collect on Delivery Restricted Delivery □ Collect on Delivery Restricted Delivery □ Restricted Delivery Restricted Delivery
9589 0710 5270 0725 3401 43	Insured Mail Restricted Delivery ((over \$500)
PS Form 3811, July 2020 PSN 7530-02-000-9053	Domestic Return Receipt


20	U.S. Postal Service [™] CERTIFIED MAIL® RECEIPT Domestic Mail Only			
3401	For delivery information, visit our website at www.usps.com®.			
m	OFFICIAL USE			
0725	Certified Mail Fee \$ Extra Services & Fees (check box, add fee as appropriate) Con SdS			
5270 0	☐ Return Receipt (hardcopy) ☐ Return Receipt (electronic) ☐ Certified Mail Restricted Delivery ☐ Adult Signature Regulred ☐ Adult Signature Restricted Delivery ☐ Adult Signature Restricted Delivery			
	Postage \$			
0770	Total Postage and Fees			
20	Sent To Edward R. Hudson, Jr. 616 Texas Street Fort Worth, Texas 76102			
0-	Clty, State, . 24164-67 – Permian Alpine			

A STATE OF THE PARTY OF THE PAR	
SENDER: COMPLETE THIS SECTION	COMPLETE THIS SECTION ON DELIVERY
 Complete items 1, 2, and 3. Print your name and address on the reverse so that we can return the card to you. Attach this card to the back of the mailpiece, or on the front if space permits. 	A. Signature A. Signature A. Signature A. Agent A. Addressee B. Beceived by (Printed Name) C. Date of Delivery
Article Addressed to:	D. Is delivery address different from item 1? Yes
Edward R. Hudson, Jr. 616 Texas Street Fort Worth, Texas 76102	FEB 2 6 2024
24164-67 – Permian Alpine	Alvoids St.
9590 9402 8560 3186 8709 94	3. Service Types anta Fe NM 8750 ☐ Priority Mail Express® ☐ Adult Signature ☐ Adult Signature Restricted Delivery ☐ Certified Mail Restricted Delivery ☐ Certified Mail Restricted Delivery ☐ Collect on Delivery ☐ Collect on Delivery ☐ Collect on Delivery ☐ Signature Confirmation ☐ Signature ☐ Signatur
2. Article Number Transfer from continue table 9589 0710 5270 0725 9401 50	Collect on Delivery Restricted Delivery Restricted Delivery Insured Mail Restricted Delivery (over \$500)
PS Form 3811, July 2020 PSN 7530-02-000-9053	Domestic Return Receipt





3	Domestic Mail Only		
3	For delivery information, visit our website at www.usps.com ^o .		
3	Certified Mail Fee \$ Extra Services & Fees (check box, add fee as appropriate) Return Receipt (hardcopy)		
3	☐ Return Receipt (electronic) \$ ☐ Certified Mall Restricted Delivery \$ ☐ Here ☐ Adult Signature Required \$ ☐ Adult Signature Restricted Delivery \$ ☐ Postage		
3	Total Postage and Fees		
3	Sent To William A. Hudson 616 Texas Street Fort Worth, Texas 76102 City 24164-67 - Permian Alpine		



0	CERTIFIED MAIL® RECEIPT Domestic Mail Only		
7	For delivery information, visit our website at www.usps.com®.		
'n	OFFICIAL USE		
1	Certified Mail Fee		
1	Extra Services & Fees (check box, add fee as appropriate) Return Receipt (hardcopy)		
3	☐ Return Receipt (electronic) \$ Postmark ☐ Certified Mall Restricted Delivery \$ Here		
מושר	Adult Signature Required \$ Adult Signature Restricted Delivery \$		
	Postage		
1	\$ Total Postage and Fees		
1	\$		
•	Sept To		
	Albuquerque, New Mexico 87103		

SENDER: COMPLETE THIS SECTION	COMPLETE THIS SECTION ON DELIVERY
 Complete items 1, 2, and 3. Print your name and address on the reverse so that we can return the card to you. Attach this card to the back of the mailpiece, or on the front if space permits. Article Addressed to: Jalapeno Corporation P.O. Box 1608 Albuquerque, New Mexico 87103 	A. Signature A. Signature A. Signature A. Agent Addresse B. Received by (Printed Name) C. Date of Deliver D. Is delivery address different from frem to Yes If YES, enter delivery address below: REB 2 0 2024
9590 9402 8595 3244 3756 34 2. Article Number (Transfer from service label) 9589 0710 5270 0725 3406 48	3. Service Type Hinkle Shanor LI S Priority Mail Express® Adult Signature Restricted Delivery Delivery □ Collect on Delivery □ Collect on Delivery Policy Restricted Delivery □ Collect on Delivery □

For delivery information, visit our website at www.usps.com®.
OFFICIAL USE
Certified Mail Fee \$ Extra Services & Fees (check box, add fee as appropriate)
Extra Services & Fees (check box, add fee as appropriate) Return Receipt (hardcopy)
Return Receipt (electronic) \$ Postmark Certified Mail Restricted Delivery \$ Here
Adult Signature Required \$
Postage
Total Postage and Fees
State of the state
6f · =
Javelina Partners

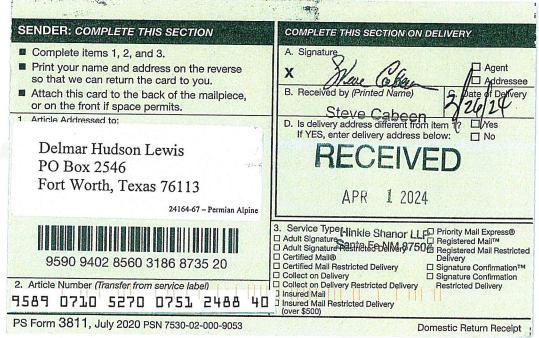
Signature Agent Addressee
Is delivery address different from item 1?
ervice Type anta Fe MM 875041 Priority Mail Express® Integristered Mail™ Integrited Mail Restricted Delivery Interestricted Mail Restricted Delivery Interestricted Delivery I

Certified Mail Fee \$ Extra Services & Fees (check box, add fee as appropriate) Return Receipt (nardcopy) Return Receipt (electronic) Certified Mall Restricted Delivery Adult Signature Required Adult Signature Restricted Delivery \$ Postage	Democtic Mail Only	고
Certified Mail Fee \$ Extra Services & Fees (check box, add fee as appropriate) Return Receipt (hardcopy) Return Receipt (electronic) Certified Mail Restricted Delivery Adult Signature Required Adult Signature Restricted Delivery Postage	For delivery information, visit our website at www.usps.com®.	3406
	Certified Mail Fee Stra Services & Fees (check box, add fee as appropriate) Return Receipt (hardcopy) Return Receipt (electronic) Certified Mail Restricted Delivery Adult Signature Required Adult Signature Restricted Delivery \$ Postmark	5270 075
Iotal Postage and Fees \$ \$ \$ \$ \$ \$ \$ \$ \$	Sin	58

SENDER: COMPLETE THIS SECTION	COMPLETE THIS SECTION ON DELIVERY
 Complete items 1, 2, and 3. Print your name and address on the reverse so that we can return the card to you. Attach this card to the back of the mailpiece, or on the front if space permits. 	A. Signature X
1. Article Addressed to:	D. Is delivery address different from item 1? ☐ Yes If YES, enter delivery address below: ☐ No
KWA, Inc., P.O. Box 1309 Midland, Texas 79702	RECEIVED MAR 04 2024
24164-67 – Permian Alpine	3. Service Type
9590 9402 8595 3244 3755 97	3. Service type □ Adult Signature Hinkle Shanor □ Adult Signature Restated Delivery □ Certified Mail® □ Certified Mail Restricted Delivery □ Cellect on Delivery □ Collect on Delivery
2. Article Number (<i>Transfer from service label</i>) 9589 0710 5270 0725 3406 2	Collect on Delivery Restricted Delivery Insured Mail Restricted Delivery Over \$500)
PS Form 3811, July 2020 PSN 7530-02-000-9053	Domestic Return Receipt

Attach this card to the back of the mailpiece, or on the front if space permits. 1. Article Addressed to: Delmar Hudson Lewis 616 Texas Street Fort Worth, Texas 76102 24164-67 - Permian Alpino 9590 9402 8595 3244 3755 73 B. Restev by Card Clarate D. Is delivery address different from item 17	SENDER: COMPLETE THIS SECTION	COMPLETE THIS SECTION ON L	DELIVERY
If YES, enter delivery address below: No Delmar Hudson Lewis 616 Texas Street Fort Worth, Texas 76102 24164-67 - Permian Alpinc 3. Service Type Adult Signature Adult Signature Restricted Delivery Certified Mail® Certified Mail® Certified Mail Restricted Delivery Collect on Delivery Collect on Delivery Collect on Delivery Restricted Delivery Signature Confirmation Collect on Delivery Restricted Delivery Signature Confirmation Restricted Delivery	 Print your name and address on the reverse so that we can return the card to you. Attach this card to the back of the mailpiece, 	x orac asac	C. Jajop Gallyry
Delmar Hudson Lewis 616 Texas Street Fort Worth, Texas 76102 24164-67 - Permian Alpinc 3. Service Type Adult Signature Restricted Delivery 9590 9402 8595 3244 3755 73 3. Service Type Adult Signature Restricted Delivery Certified Mail® Certified Mail® Certified Mail Restricted Delivery Collect on Delivery Collect on Delivery Collect on Delivery Restricted Delivery Signature Confirmation Collect on Delivery Restricted Delivery Signature Confirmation Restricted Delivery Restricted Delivery Restricted Delivery Restricted Delivery Restricted Delivery Restricted Delivery	1. Article Addressed to:		
3. Service Type Adult Signature Adult Signature Restricted Delivery Certified Mail® Certified Mail Restricted Delivery Collect on Delivery Collect on Delivery Restricted Delivery Collect on Delivery Restricted Delivery Signature Confirmation Collect on Delivery Restricted Delivery Signature Confirmation Restricted Delivery Signature Confirmation Restricted Delivery Registered Mail Restricted Delivery Signature Confirmation Restricted Delivery Restricted Delivery	616 Texas Street Fort Worth, Texas 76102	MAR 01 2024	manda sundania
(over \$500)	9590 9402 8595 3244 3755 73	□ Adult Signature □ Adult Signature Restricted Delivery □ Certified Mail® □ Certified Mail Restricted Delivery □ Collect on Delivery □ Collect on Delivery Restricted Delivery □ Insured Mail Restricted Delivery	□ Registered Mail™ □ Registered Mail Restricted Delivery □ Signature Confirmation™ □ Signature Confirmation






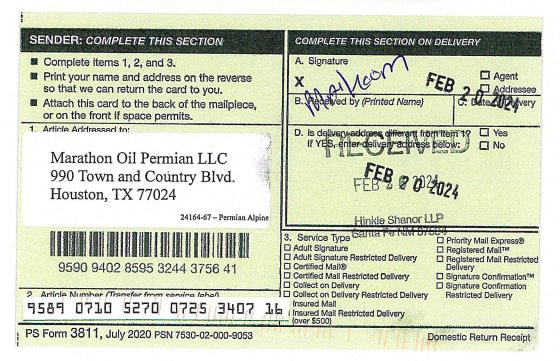
SENDER: COMPLETE THIS SECTION	COMPLETE THIS SECTION ON DELIVERY
 Complete items 1, 2, and 3. Print your name and address on the reverse so that we can return the card to you. Attach this card to the back of the mailpiece, or on the front if space permits. 	A. Signature X
Lindy's Living Trust 215 W. Bandera Road, Suite 114-620 Boerne, Texas 78006	D. Is delivery address different from item 1?
24164-67 – Permian Alpine	
9590 9402 8560 3186 8735 44 2. Article Number (Transfer from service label) 9589 0710 5270 0751 2488 35	3. Service Type HINKIE SNANOT LL Priority Mail Express® Adult Signature Santa Fe NM 875 de Registered Mail™ Registered Mail™ Registered Mail® Registered Mail Restricted Delivery Signature Confirmation™ Signature Confirmation™ Signature Confirmation Restricted Delivery Insured Mail Restricted Delivery

SENDER: COMPLETE THIS SECTION	COMPLETE THIS SECTION ON DELIVERY
 Complete items 1, 2, and 3. Print your name and address on the reverse so that we can return the card to you. Attach this card to the back of the mailpiece, or on the front if space permits. 	A Signature X CI Agent CI Addressee B. Received by (Printed Name) C. Date of Delivery
MRC Delaware Resources, LLC One Lincoln Centre 5400 LBJ Freeway, Suite 1500 Dallas, Texas 75240	D. Is delivery address different from item 1? Yes If YES, enter delivery address below: No RECEIVED FEB 2 2 2024
9590 9402 8595 3244 3756 27 2. Article Number (Transfer from service label)	3. Service Type Hinkle Shanor L Priority Mail Express® Adult Signature Restricted Delivery Registered Mail™ Restricted Delivery Signature Confirmation™ Certified Mail® Signature Confirmation™ Signature Confirmation™ Signature Confirmation Restricted Delivery Restricted Delivery Restricted Delivery
9589 0710 5270 0725 3407 2	1 Insured Mail
PS Form 3811, July 2020 PSN 7530-02-000-9053	Domestic Return Receipt





III -	U.S. Postal Service [™] CERTIFIED MAIL [®] RECEIPT Domestic Mail Only
7	For delivery information, visit our website at www.usps.com [®] .
בונם	Certified Mail Fee \$ Extra Services & Fees (check box, add fee as appropriate)
ור ה ה	Return Receipt (hardcopy) Return Receipt (electronic) Certified Mail Restricted Delivery \$ Adult Signature Required \$ Adult Signature Restricted Delivery \$
j	Postage \$ STotal Postage and Fees
	Sept To Marathon Oil Permian LLC 990 Town and Country Blvd. Houston, TX 77024 Ci 24164-67 - Permian Alpine



SENDER: COMPLETE THIS SECTION	COMPLETE THIS SECTION ON DELIVERY
 Complete items 1, 2, and 3: Print your name and address on the reverse so that we can return the card to you. Attach this card to the back of the mailpiece, or on the front if space permits. 	A. Signature X
Raye Miller 2308 Sierra Vista Road Artesia, NM 88210	D. Is delivery address different from item 1? Yes If YES, enter delivery address below: RECIVED FEB 2 2 2024
9590 9402 8595 3244 3756 58 2 Article Number (Transfer from service label) 9589 0710 5270 0725 3403 41	3. Service Type □ Adult Signature Hinkle Shanor LL□ Registered Mail™ □ Adult Signature Restricted Delivery □ Certified Mail® Restricted Delivery □ Collect on Delivery Collect on Delivery Restricted Delivery □ Insured Mail □ Insured Mail Restricted Delivery (over \$500)
PS Form 3811, July 2020 PSN 7530-02-000-9053	Domestic Return Receipt


ALCONOMIC TO A STATE OF THE PARTY OF THE PAR	
SENDER: COMPLETE THIS SECTION	COMPLETE THIS SECTION ON DELIVERY
Complete items 1, 2, and 3. Print your name and address on the reverse so that we can return the card to you. Attach this card to the back of the mailpiece, or on the front if space permits. Article Addressed to: Nadel and Gussman Capitan, LLC 15 East 5th Street, Ste 3300 Tulsa, OK 74103	A. Signature A. Signature A. Signature A. Agent Addressee B. Received by (Printed Name) C. Date of Delivery C. Date of Delivery D. Is delivery address different from item 1? If YES, enter delivery address below: RECEIVED FEB 2 7 2024
9590 9402 8595 3244 3758 70 2. Article Number (Transfer from service label)	3. Service Type ☐ Adult Signature ☐ Adult Signature Restricted Delivery ☐ Certified Mail® Sanda Fe NM 8750Belivery ☐ Certified Mall Restricted Delivery ☐ Collect on Delivery ☐ Signature Confirmation ☐ Collect on Delivery Restricted Delivery ☐ Insured Mall ☐ Insured Mall Restricted Delivery ☐ (over \$500)
PS Form 3811, July 2020 PSN 7530-02-000-9053	Domestic Return Receipt

SENDER: COMPLETE THIS SECTION	COMPLETE THIS SECTION ON DELIVERY
 Complete items 1, 2, and 3. Print your name and address on the reverse so that we can return the card to you. Attach this card to the back of the mailpiece, or on the front if space permits. 	A. Signature A. Signature Agent Addressee B. Regeived by (Printed Name) C. Date of Delivery
OXY Y-1 Company 5 Greenway Plaza, Suite 110 Houston, Texas 77046	D. Is delivery address different from Item 1?
9590 9402 8595 3244 3758 63 2. Article Number (Transfer from service label) 9589 0710 5270 0725 3403 27	3. Service Type ☐ Adult Signature ☐ Adult Signature Resolute Delivery ☐ Certified Mail® ☐ Certified Mail Restricted Delivery ☐ Collect on Delivery Restricted Delivery ☐ Insured Mail ☐ Insured Mail ☐ Insured Mail ☐ Restricted Delivery ☐ Collect on Delivery Restricted Delivery ☐ Insured Mail ☐ Insured Mail ☐ Insured Mail ☐ Restricted Delivery ☐ Collect on Service Delivery ☐ Collect on Delivery ☐ Insured Mail ☐ Insured Mail ☐ Insured Mail ☐ Insured Mail Restricted Delivery ☐ Collect Online Type ☐ Collect Online Type ☐ Confirmation ☐ Confirma
PS Form 3811, July 2020 PSN 7530-02-000-9053	Domestic Return Receipt

3 75	U.S. Postal Service [™] CERTIFIED MAIL [®] RECEIPT Domestic Mail Only
口力	For delivery information, visit our website at www.usps.com®.
m	OFFICIAL USE
5	Certified Mail Fee
072	\$ Extra Services & Fees (check box, add fee as appropriate) Return Receipt (hardcopy) \$
	Return Receipt (electronic) \$ Postmark
5270	☐ Certified Mall Restricted Delivery \$ Here W
5	Adult Signature Restricted Delivery \$
o o	\$
0770	Total Postage and Fees SAM
	Sent To
8	Parrot Head Properties, L.L.C.
95	Roswell, New Mexico 88202 Ci 24164-67 - Permian Alpine
	PS Form 3800, January 2023 PSN 7550-02-000-9047 See Reverse for Instructions







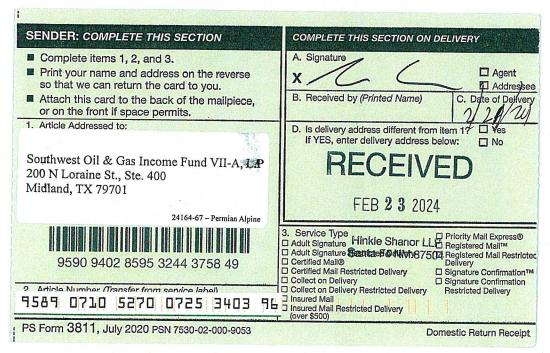
50	U.S. Postal Service [™] CERTIFIED MAIL [®] RECEIPT
3403	For delivery information, visit our website at www.usps.com®.
5270 0725	Certified Mail Fee \$ Extra Services & Fees (check box, add fee as appropriate) Return Receipt (hardcopy) \$ Return Receipt (electronic) \$ Certified Mail Restricted Delivery \$ Adult Signature Required \$ Adult Signature Restricted Delivery \$ Postage
9589 0710	\$ Total Postage and Fees \$ Sen! Santo Legado, LLC Sire P.O. Box 1020 Artesia, New Mexico 88211 City, 24164-67 - Permian Alpine

SENDER: COMPLETE THIS SECTION	COMPLETE THIS SECTION ON DELIVERY
 Complete items 1, 2, and 3. Print your name and address on the reverse so that we can return the card to you. Attach this card to the back of the mailpiece, or on the front if space permits. 1. Article Addressed to: 	A. Signature X A Agent Addressee B. Received by (Printed Name) A. HUCNTCS D. Is delivery address different from item 1? Yes
Santo Legado, LLC P.O. Box 1020 Artesia, New Mexico 88211 24164-67 - Permian Alpine	RECEIVED FEH 2 3 2024
9590 9402 8595 3244 3758 94 2. Article Number (Transfer from service label) 1589 0710 5270 0725 3403 58	
PS Form 3811, July 2020 PSN 7530-02-000-9053	(over \$500) Domestic Return Rece


4 02	U.S. Postal Service [™] CERTIFIED MAIL [®] RECEIPT Domestic Mail Only
340	For delivery information, visit our website at www.usps.com°.
1 5270 0725	Certified Mail Fee \$ Extra Services & Fees (check box, add fee as appropriate) Return Receipt (hardcopy) Return Receipt (electronic) Certified Mail Restricted Delivery Adult Signature Required Adult Signature Restricted Delivery \$ Postage
9589	\$ Sent To S. Sharbro Energy, LLC 423 West Main Street Artesia, New Mexico 88210 C 24164-67 - Permian Alpine
	PS Form 3800, January 2023 PSN 7530-02-000-9047 See Reverse for Instructions



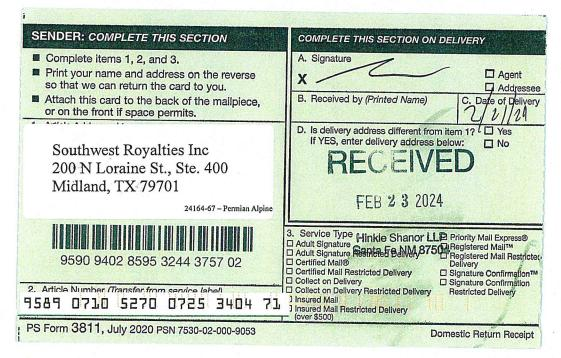
72		
3403	Domestic Mail Only For delivery information, visit our website at www.usps.com®.	
0725	Certified Mail Fee \$ Extra Services & Fees (check box, add fee as appropriate) Return Receipt (hardcopy)	
5270	Return Receipt (electronic) Certified Mail Restricted Delivery Adult Signature Required Adult Signature Restricted Delivery \$ Postage	
0770	Total Postage and Fees \$ Sent To	
589	Si Southwest Oil & Gas Income Fund VII-A, L.P	
	PS Form 3800, January 2023 PSN 7530-02-000-9047 See Reverse for Instructions	



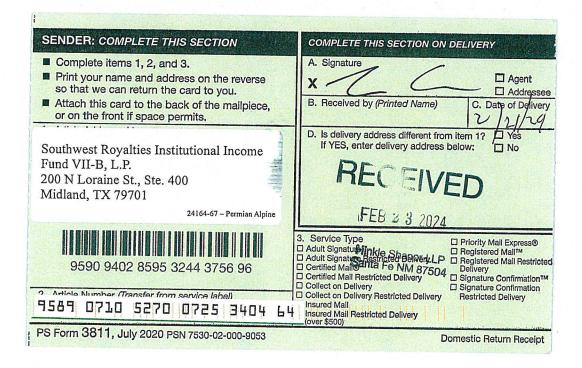
40 F	U.S. Postal Service [™] CERTIFIED MAIL [®] RECEIPT Domestic Mail Only		
403			
m	OFFICIAL USE		
LU LU	Certified Mail Fee		
12.0	Extra Services & Fees (check box, add fee as appropriate) Return Receipt (hardcopy)		
5270	☐ Return Receipt (electronic) \$ Postmark ☐ Certified Mail Restricted Delivery \$ Adult Signature Required \$ Adult Signature Restricted Delivery \$ Postmark		
	Postage \$		
0770	Total Postage and Fees \$ Security		
2	Southwest Oil & Gas Income Fund VIII-A, L.P. Si 200 N Loraine St., Ste. 400 Midland, TX 79701		
<u></u>	C. 24164-67 – Permian Alpine		
	PS Form 3800, January 2023 PSN 7530-02-000-9047 See Reverse for Instructions		



4 71			
3404	For delivery information, visit our website at www.usps.com®.		
0725	Certified Mail Fee \$ Extra Services & Fees (check box, add fee as appropriate) Return Receipt (hardcopy) \$		
5270	□ Return Receipt (electronic) \$ Postmark □ Certified Mail Restricted Delivery \$ Personal Here □ Adult Signature Required \$ □ Adult Signature Restricted Delivery \$ □		
0770	Postage \$ Total Postage and Fees \$ Se^* 7-		
9589	Southwest Royalties Inc St		
	PS Form 3800, January 2023 PSN 7530-02-000-9047 See Reverse for Instructions		



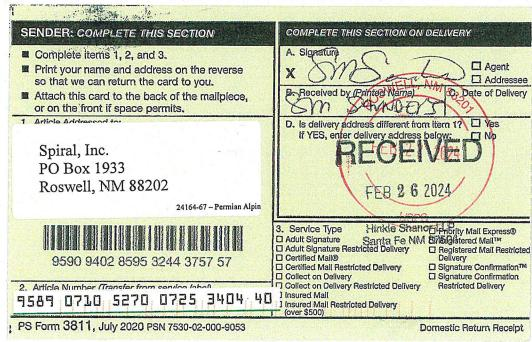
t 64	U.S. Postal Service [™] CERTIFIED MAIL® RECEIPT Domestic Mail Only
340	For delivery information, visit our website at www.usps.com®.
The	OFFICIAL USE
LU LU	Certified Mail Fee
072	Extra Services & Fees (check box, add fee as appropriate) Return Receipt (hardcopy) \$
5270	Return Receipt (electronic) \$
	Postage \$
0770	Total Postage and Fees
<u></u>	Southwest Royalties Institutional Income Fund VII-B, L.P. 200 N Loraine St., Ste. 400 Midland, TX 79701 24164-67 - Permian Alpine
	PS Form 3800, January 2023 PSN 7530-02-000-9047 See Reverse for Instructions



4 57	U.S. Postal Service [™] CERTIFIED MAIL [®] RECEIPT Domestic Mail Only
1	For delivery information, visit our website at www.usps.com®.
m	OFFICIAL USE
1 1 2	Certified Mail Fee
2	Extra Services & Fees (check box, add fee as appropriate) Return Receipt (hardcopy) \$
5270	□ Return Receipt (electronic) \$ Postmark □ Certiffed Mail Restricted Delivery \$ Personal Here □ Adult Signature Required \$ □ Adult Signature Restricted Delivery \$
	Postage
0770	Total Postage and Fees
9589	Sent To Southwest Royalties Institutional Income Fund Sire VIII-B, L.P. 200 N Loraine St., Ste. 400 Midland, TX 79701 City, 24164-67 - Permian Alpine
	PS Form 3800, January 2023 PSN 7580-02-000-9047 See Reverse for Instructions

SENDER: COMPLETE THIS SECTION	COMPLETE THIS SECTION ON DELIVERY
 Complete items 1, 2, and 3. Print your name and address on the reverse so that we can return the card to you. Attach this card to the back of the mailpiece, or on the front if space permits. 	A. Signature X
Southwest Royalties Institutional Income Fund VIII-B, L.P. 200 N Loraine St., Ste. 400 Midland, TX 79701	D. Is delivery address different from item 1? Yes If YES, enter delivery address below: No RECEIVED
9590 9402 8595 3244 3757 26 2. Article Number (Transfer from service label) 9589 0710 5270 0725 3404 57	3. Service Type □ Adult Signature □ Adult Signature Restricted Delivery □ Collect on Delivery □ Collect on Delivery □ Insured Mail
PS Form 3811, July 2020 PSN 7530-02-000-9053	Domestic Return Receipt

	U.S. Postal Service [™] CERTIFIED MAIL [®] RECEIPT Domestic Mail Only
	For delivery information, visit our website at www.usps.com®.
'n	OFFICIAL USE
7	Certified Mail Fee
_	Extra Services & Fees (check box, add fee as appropriate) Return Receipt (hardcopy)
7-10	Return Receipt (electronic) \$
	Adult Signature Restricted Delivery \$
1	Total Postage and Fees \$ SANTA (5)
	Ser* To Spiral, Inc. Str PO Box 1933 Roswell, NM 88202
•	ČÍŁ 24164-67 – Permian Alpine



N. WORN - To .	The state of the s
SENDER: COMPLETE THIS SECTION	COMPLETE THIS SECTION ON DELIVERY
 Complete items 1, 2, and 3. Print your name and address on the reverse so that we can return the card to you. Attach this card to the back of the mailpiece, or on the front if space permits. Article Addressed to: 	A. Signature X M G G Agent Addressee B. Received by (Printed Name) C. Date of Delivery C. SSG G G G G G G G G G G G G G G G G G
Tap Rock Resources III, LLC 523 Park Point Dr #200 Golden, CO 80401	FEB 2 6 2024
9590 9402 8595 3244 3757 64	3. Service Type Hinkle Shanot EE Adult Signature Santa Fe NM 875 ⊕ Priority Mall Express® Registered Mall™ Adult Signature Restricted Delivery □ Certified Mali Restricted Delivery □ Collect on Delivery □ Collect on Delivery □ Collect on Delivery
2. Article Number (Transfer from service label) 9589 0710 5270 0725 3404 33	☐ Collect on Delivery Restricted Delivery ☐ Insured Mail ☐ Insured Mail Restricted Delivery (over \$500) ☐ Restricted Delivery
PS Form 3811, July 2020 PSN 7530-02-000-9053	Domestic Return Receipt



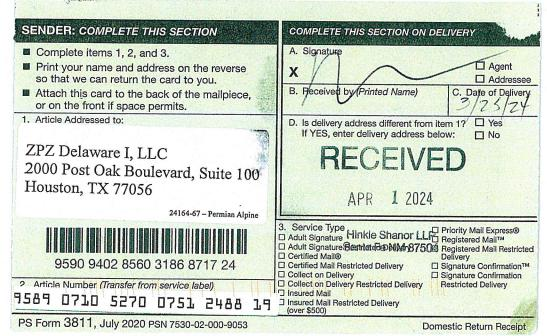
02 0	U.S. Postal Service [™] CERTIFIED MAIL [®] RECEIPT Domestic Mail Only
3400	For delivery information, visit our website at www.usps.com®.
0725	Certified Mail Fee \$ Extra Services & Fees (check box, add fee as appropriate)
5270 0	Return Receipt (hardcopy) \$ Postmark Postmark Postmark Pere Postmark Pere Postmark Pere Postmark Pere Postmark Pere Postmark Pere Pere
0770	Postage \$ Total Postage and Fees \$ Sent To
9589	Vladin, LLC Si P.O. Box 100 Artesia, New Mexico 88211 Ci 24164-67 - Permian Alpine
	PS Form 3800, January 2023 PSN 7530-02-000-9047 See Reverse for Instructions

SENDER: COMPLETE THIS SECTION	COMPLETE THIS SECTION ON DELIVERY
 Complete items 1, 2, and 3. Print your name and address on the reverse so that we can return the card to you. Attach this card to the back of the mailpiece, or on the front if space permits. Article Addressed to: 	A. Signature A. Signature Addressee B. Received by (Printed Name) C. Date of Delivery C. Date of Delivery
Vladin, LLC P.O. Box 100 Artesia, New Mexico 88211	D. Is delivery address different from item 1? Yes If YES, enter delivery address below: No RECEIVED FEB 2 2 2024
24164-67 - Permian Alpine	
9590 9402 8595 3244 3756 89	3. Service Type Hinkle Shanor L Priority Mail Express® □ Adult Signature Santa Fe NM 875 Registered Mail™ □ Adult Signature Restricted Delivery □ Registered Mail Restricted □ Certified Mail® □ Certified Mail® □ Certified Mail® □ Signature Confirmation™ □ Collect on Delivery □ Signature Confirmation
2. Article Number (<i>Transfer from service label</i>) 9589 0710 5270 0725 3400 20	Collect on Delivery Restricted Delivery Insured Mail Insured Mail Restricted Delivery
PS Form 3811, July 2020 PSN 7530-02-000-9053	(over \$500) Domestic Return Receipt

	CERTIFIED MAIL® RECEIPT
	Domestic Mail Only
3	For delivery information, visit our website at www.usps.com®.
1	OFFICIAL USE
3	Certified Mail Fee
1	\$
-	Extra Services & Fees (check box, add fee as appropriate)
3	Return Receipt (hardcopy) \$
]	☐ Return Receipt (electronic) \$
-	☐ Certified Mail Hestricted Delivery \$ ☐ Here ☐ Adult Signature Required \$ ☐ ☐ ☐ ☐ ☐ ☐ ☐ ☐ ☐ ☐ ☐ ☐ ☐ ☐ ☐ ☐ ☐ ☐
שב לה	Madult Cignoture Postricted Delivery C
,	Postage SAME
3	\$
חדוח	Total Postage and Fees
7	\$
	Sent T-
	WPX Energy Permian, LLC Stree 333 W Sheridan Ave
3	Stree 333 W Sheridan Ave Oklahoma City, OK 73102
÷	City, 24164-67 – Pennian Alpine







LideGallia	omestic Mail Only r delivery information	ı, visit our webs	ite at www.usps.com	0 ±
	OFF	CIA	LUGE	at .
Certif	ied Mail Fee		STATION	100
	Services & Fees (check box, eturn Receipt (hardcopy)	, add fee as appropriate		13
1	eturn Receipt (electronic) ertified Mail Restricted Delivery	\$	Postmark Here	875
□ Ad	dult Signature Required	\$		13
Posta	duit Signature Restricted Deliveringe	y \$	= ST CAUTAF	61
\$ Total	Postage and Fees		A	
\$	rostage and rees			
Se	Zorro Partners, Ltd.			
Sti	616 Texas Street Fort Worth, Texas 7610			


SENDER: COMPLETE THIS SECTION	COMPLETE THIS SECTION ON DEL	IVERY
 Complete items 1, 2, and 3. Print your name and address on the reverse so that we can return the card to you. Attach this card to the back of the mailpiece, or on the front if space permits. 	A. Signature A. Signature B. Received by (Printed Name) D. Nob) & S	☐ Agent☐ Addressee☐ C. Date of Delivery
Article Addressed to:	D. Is delivery address different from Ite	
Zorro Partners, Ltd. 616 Texas Street Fort Worth, Texas 76102	RECEIVE FEB 2 6 2024	D a No
24164-67 – Permian Alpine	L	
9590 9402 8595 3244 3757 19	Adult Signature Sama re turn of particular of particular Restricted Delivery Certified Mail® Certified Mail Restricted Delivery Cellect on Delivery Collect on Delivery	riority Mail Express® egistered Mail™ egistered Mail Restricted elivery ignature Confirmation™ ignature Confirmation
2. Article Number (Transfer from service label)	Insured Mail	estricted Delivery
9589 0710 5270 0725 3400 5	Insured Mail Restricted Delivery (over \$500)	
PS Form 3811, July 2020 PSN 7530-02-000-9053	Dome	estic Return Receipt

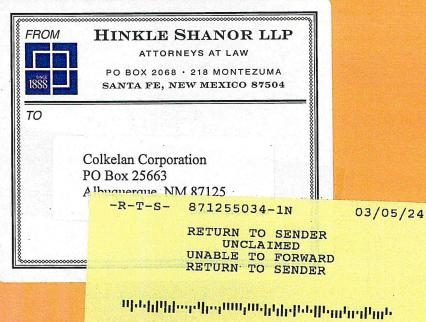


9589 0710 5270 0725 3402 28









RECEIVED

MAR 1 2 2024

Hinkle Shanor LLP Santa Fe NM 87504



9589 0710 5270 0725 3401 36



8	FROM	
000000000000000000000000000000000000000		
000000	1888	

HINKLE SHANOR LLP

ATTORNEYS AT LAW

PO BOX 2068 · 218 MONTEZUMA SANTA FE, NEW MEXICO 87504

TO

Haynie Enterprises, LLC P.O. Box 510 Fairacres, New Mexico 88033

24164-67 - Permian Alpine

NIXIE

DE 1

0003/05/24

RETURN TO SENDER UNCLAIMED UNABLE TO FORWARD

87504206868 2266N065192-02086 դինվարակիկերությունների հետարարություններ BC: 87504206868

1st NOTICE 2nd NOTICE RETURNED_

RECEIVED

MAR 12 2024

Hinkle Shanor LLP Santa Fe NM 87504





NIXIE

731 52 1

0102/22/24

Page 103 of 119

US POSTAGE IMIPITNEY BOWES

RETURN TO SENDER ATTEMPTED - NOT KNOWN UNABLE TO FORWARD

FIRST-CLASS

BC: 87504206868 2266N053175-00098



USPS Tracking®

FAQs >

Remove X

Tracking Number:

9589071052700751248789

Copy Add to Informed Delivery (https://informeddelivery.usps.com/)

Latest Update

Your item was delivered to an individual at the address at 12:56 pm on March 25, 2024 in FORT WORTH, TX 76102.

Get More Out of USPS Tracking:

USPS Tracking Plus®

Delivered

Delivered, Left with Individual

FORT WORTH, TX 76102 March 25, 2024, 12:56 pm

In Transit to Next Facility

March 24, 2024

Arrived at USPS Regional Facility

FORT WORTH TX DISTRIBUTION CENTER March 24, 2024, 9:18 am

Departed USPS Facility

ALBUQUERQUE, NM 87101 March 22, 2024, 10:04 pm

Arrived at USPS Facility

ALBUQUERQUE, NM 87101 March 22, 2024, 9:43 pm Hide Tracking History

What Do USPS Tracking S	Statuses Mean?	(https://faq.us	ps.com/s/article/	Where-is-my-packa	age
-------------------------	----------------	-----------------	-------------------	-------------------	-----

Text & Email Updates	~
USPS Tracking Plus®	~
Product Information	~
See Less ^	
rack Another Package	
Enter tracking or barcode numbers	

Need More Help?

Contact USPS Tracking support for further assistance.



USPS Tracking®

FAQs >

Remove X

Tracking Number:

9589071052700751248741

Copy Add to Informed Delivery (https://informeddelivery.usps.com/)

Latest Update

Your item was delivered to an individual at the address at 12:56 pm on March 25, 2024 in FORT WORTH, TX 76102.

Get More Out of USPS Tracking:

USPS Tracking Plus®

Delivered

Delivered, Left with Individual

FORT WORTH, TX 76102 March 25, 2024, 12:56 pm

In Transit to Next Facility

March 24, 2024

Arrived at USPS Regional Facility

FORT WORTH TX DISTRIBUTION CENTER March 24, 2024, 9:18 am

Departed USPS Facility

ALBUQUERQUE, NM 87101 March 22, 2024, 10:04 pm

Arrived at USPS Facility

ALBUQUERQUE, NM 87101 March 22, 2024, 9:43 pm Hide Tracking History

What Do USPS Tracking Statuses Mean? (https://faq.usps.com/s/article/Where-is-my-package)

Text & Email Updates	~
USPS Tracking Plus®	~
Product Information	~
See Less ^	
Track Another Package	
Enter tracking or barcode numbers	

Need More Help?

Contact USPS Tracking support for further assistance.

-D	U.S. Postal Service [™] CERTIFIED MAIL [®] RECEIPT Domestic Mail Only
0710 5270 0755 3406	For delivery information, visit our website at www.usps.com®. Certified Mail Fee \$ Extra Services & Fees (check box, add fee as appropriate) Return Receipt (hardcopy) \$ Return Receipt (electronic) \$ Certified Mail Restricted Delivery \$ Adult Signature Required \$ Adult Signature Restricted Delivery \$ Postage \$ Total Postage and Fees
9589	Francis H. Hudson

USPS Tracking[®]

FAQs >

Remove X

Tracking Number:

9589071052700725340662

Copy Add to Informed Delivery (https://informeddelivery.usps.com/)

Latest Update

Your item was delivered to the front desk, reception area, or mail room at 2:39 pm on February 20, 2024 in FORT WORTH, TX 76102.

Get More Out of USPS Tracking:

USPS Tracking Plus®

Delivered

Delivered, Front Desk/Reception/Mail Room

FORT WORTH, TX 76102 February 20, 2024, 2:39 pm

Redelivery Scheduled for Next Business Day

FORT WORTH, TX 76102 February 17, 2024, 10:39 am

Departed USPS Regional Facility

FORT WORTH TX DISTRIBUTION CENTER February 16, 2024, 10:10 pm

Arrived at USPS Regional Facility

FORT WORTH TX DISTRIBUTION CENTER February 16, 2024, 11:03 am

Reflective to the program of the pro

Departed USPS Facility

ALBUQUERQUE, NM 87101 February 15, 2024, 7:38 am

Arrived at USPS Facility

ALBUQUERQUE, NM 87101 February 14, 2024, 9:11 pm

Hide Tracking History

What Do USPS Track	ng Statuses Mean?	(https://faq.usps.co	com/s/article/Where-is-m	y-package)
--------------------	-------------------	----------------------	--------------------------	------------

Text & Email Updates	~
USPS Tracking Plus®	~
Product Information	~
See Less ^	
Track Another Package	
Enter tracking or barcode numbers	

Need More Help?

Contact USPS Tracking support for further assistance.



USPS Tracking®

FAQs >

Remove X

Tracking Number:

9589071052700725340730

Copy Add to Informed Delivery (https://informeddelivery.usps.com/)

Latest Update

Your item was delivered to the front desk, reception area, or mail room at 2:39 pm on February 20, 2024 in FORT WORTH, TX 76102.

Get More Out of USPS Tracking:

USPS Tracking Plus®

Delivered

Delivered, Front Desk/Reception/Mail Room

FORT WORTH, TX 76102 February 20, 2024, 2:39 pm

Redelivery Scheduled for Next Business Day

FORT WORTH, TX 76102 February 17, 2024, 10:39 am

Departed USPS Regional Facility

FORT WORTH TX DISTRIBUTION CENTER February 16, 2024, 10:10 pm

Arrived at USPS Regional Facility

FORT WORTH TX DISTRIBUTION CENTER February 16, 2024, 11:01 am

Departed USPS Facility

ALBUQUERQUE, NM 87101 February 15, 2024, 7:38 am

Arrived at USPS Facility

-eedback

ALBUQUERQUE, NM 87101 February 14, 2024, 9:11 pm

Hide Tracking History

What Do USPS Tracking Statuses Mean? (https://faq.usps.com/s/article/Where-is-my-package)

Text & Email Updates	~
USPS Tracking Plus®	~
Product Information	~
See Less ^	
rack Another Package	
Enter tracking or barcode numbers	

Need More Help?

Contact USPS Tracking support for further assistance.

Carlsbad Current Argus.

Affidavit of Publication Ad # 0005880590 This is not an invoice

HINKLE SHANOR, LLP POBOX 2068

SANTA FE, NM 87504

I, a legal clerk of the Carlsbad Current Argus, a newspaper published daily at the City of Carlsbad, in said county of Eddy, state of New Mexico and of general paid circulation in said county; that the same is a duly qualified newspaper under the laws of the State wherein legal notices and advertisements may be published; that the printed notice attached hereto was published in the regular and entire edition of said newspaper and not in supplement thereof in editions dated as follows:

02/18/2024

Subscribed and sworn before me this February 18,

legal Clerk

State of WI, County of Brown

NOTARY PUBLIC

My commission expires

KATHLEEN ALLEN Notary Public State of Wisconsin

Ad # 0005880590 PO #: Alpine 24164 # of Affidavits 1

This is not an invoice

This is to notify all interested parties, including Mary T. Ard; Paul R. Barwis; Big Three Energy Group, LLC; Kurt W. Boley; COG Operating LLC; Cibola Land Corporation; Colkelan Corporation; Concho Oil & Gas LLC; Irma Leota Davis; Delmar Hudson Lewis Living Trust created by Trust Agreement dated September 9, 2002; Margaret V. Dowling; EOG Resources, Inc.; The Edward R. Hudson Trusts 1, 2, 3, and 4; Estate of Florence M. Dooley, Deceased; Estate of Josephine T. Hudson; Estate of Mark D. Wilson; Estate of Mary E. Boling; Estate of Mary Lou Wilson: Estate of Meredith Wall Jones. Estate of Mary Lou Wilson; Estate of Meredith Wall Jones, Deceased; Estate of Robert E. Boling; The Estate of Rosie E. Hudson; Estate of Will Holt and wife, Vina Holt; Explorers Petroleum Corporation; Featherstone Development Corpo-Petroleum Corporation; Featherstone Development Corporation; James E. Geitgey; Harvard Petroleum Corporation; Haynie Enterprises, LLC; Heyco Development Corporation; Vergil Wesley Hopp; Edward R. Hudson, Jr.; Francis H. Hudson; William A. Hudson; Jalapeno Corporation; Javelina Partners; KWA, Inc.; Delmar Hudson Lewis; Lindy's Living Trust created by Trust Agreement dated July 8, 1994; MRC Delaware Resources, LLC; Marathon Oil Permian LLC; Raye Miller; Nadel and Gussman Capitan, LLC; OXY Y-1 Company; Nancy N. Oakland, Trustee of the Ruth K. North Revocable Trust; Parrot Head Properties, L.L.C.; Penwell Employee Royalty Pool; Santo Legado, LLC; Sharbro Energy, LLC; Southwest Oil & Gas Income Fund VIII-A, L.P.; Southwest Royalties Institutional Income Fund VIII-B, L.P.; Southwest Royalties Institutional Income Fund VIII-B, L.P.; Spiral, Inc.; Tap Rock Resources III, LLC; John Thoma; Tinian Southwest Royalties Institutional Income Fund VII-B, L.P.; Southwest Royalties Institutional Income Fund VIII-B, L.P.; Southwest Royalties Institutional Income Fund VIII-B, L.P.; Spiral, Inc.; Tap Rock Resources III, LLC; John Thoma; Tinian Oil & Gas, LLC; Vladin, LLC; WPX Energy Permian, LLC; Joseph F. Walton; Westway Petro; C. Mark Wheeler; Zorro Partners, Ltd.; and their successors and assigns, that the New Mexico Oil Conservation Division will conduct a hearing on an application submitted by Colgate Production, LLC (Case No. 24164). The hearing will be conducted on March 7, 2024 in a hybrid fashion, both in-person at the Energy, Minerals, Natural Resources Department, Wendell Chino Building, Pecos Hall, 1220 South St. Francis Drive, 1st Floor, Santa Fe, NM 87505 and via the WebEx virtual meeting platform. To participate virtually, see the instructions posted on the OCD Hearings website: https://www.emnrd.nm.gov/ocd/hearing-info/. Colgate Production, LLC ("Applicant") applies for an order pooling all uncommitted interests in the Bone Spring formation underlying a 240-acre, more or less, standard horizontal spacing unit comprised of the N/2 N/2 of Section 7, Township 19 South, Range 28 East, and the N/2 NE/4 of Section 12, Township 19 South, Range 27 East, Eddy County, New Mexico ("Unit"). The Unit will be dedicated to the following wells ("Wells"): Alpine 7-12 State 121H well, which will be drilled from a surface hole location in the SE/4 NE/4 (Unit H) of Section 7, Township 19 South, Range 28 East, to a bottom hole location in the NW/4 NE/4 (Unit B) of Section 12, Township 19 South, Range 27 East; and Alpine 7-12 State 131H well, which will be drilled from a surface hole location in the NW/4 NE/4 (Unit B) of Section 12, Township 19 South, Range 27 East, and Alpine 7-12 State 131H well, which will be drilled from a surface hole location in the NW/4 NE/4 (Unit B) of Section 12, Township 19 South, Range 27 East, and Alpine 7-12 State 131H well, which will be drilled from a surface hole location in the NW/4 NE/ South, Range 28 East, to a bottom hole location in the NW/4 NE/4 (Unit B) of Section 12, Township 19 South, Range 27 East. The completed intervals of the Wells will be orthodox. Also to be considered will be the cost of drilling and completing the Wells and the allocation of the costs, the designation of Permian Resources Operating, LLC as operator of the Wells, and a 200% charge for the risk involved in drilling and completing the Wells. The Wells are located approximately 18 miles northeast of Carlsbad, New Mexico. #5880590, Current Argus, February 18, 2024

> Colgate Production, LLC Case No. 24164 Exhibit C-4



PO Box 631667 Cincinnati, OH 45263-1667

PROOF OF PUBLICATION

Everett Holmes Hinkle Shanor Llp Pobox 10 Roswell NM 88202-0010

STATE OF WISCONSIN, COUNTY OF BROWN

The Carlsbad Current Argus, a newspaper published in the city of Carlsbad, Eddy County, State of New Mexico, and personal knowledge of the facts herein state and that the notice hereto annexed was Published in said newspapers in the issue:

03/27/2024

and that the fees charged are legal. Sworn to and subscribed before on 03/27/2024

Legal Clerk

Notary, State of WI, County of Brown

My commission expires

Publication Cost:

\$129,56

Order No:

9999246

of Copies:

Customer No:

1366930

1

PO #:

24164

THIS IS NOT AN INVOICE!

Please do not use this form for payment remittance.

KATHLEEN ALLEN Notary Public State of Wisconsin

> Colgate Production, LLC Case No. 24164 Exhibit C-5

Page 1 of 3

This is to notify all interested parties, including Mary T. Ard; Paul R. Barwis; Big Three Energy Group, LLC; Kurt W. Boley; COG Operating LLC; Cibola Land Corporation; Concho Oil & Gas LLC; Irma Leota Davis; Delmar Hudson Lewis Living Trust; Delmar Hudson Lewis Living Trust created by Trust Agreement dated September 9, 2002; Margaret V. Dowling; EOG Resources, Inc.; The Edward R. Hudson Trust 1; The Edward R. Hudson Trust 2; The Edward R. Hudson Trust 3; The Edward R. Hudson Trust 4; Estate of Florence M. Dooley, Deceased; Estate of Mary Lou Wilson; Estate of Meredith Wall Jones, Deceased; Estate of Robert E. Boling; The Estate of Rose E. Hudson; Estate of Rose E. Hudson; Estate of Mary Lou Wilson; Estate of Robert E. Boling; The Estate of Rose E. Hudson; Estate of Will Holt and Wife, Vina Holt; Explorers Petroleum Corporation; Featherstone Development Corporation; James E. Geitgey; Harvard Petroleum Corporation; Haynie Enterprises, LLC; Heyco Development Corporation; James E. Geitgey; Harvard Petroleum Corporation; James Hudson, Jr.; Francis H. Hudson,

Spring formation underlying a 240-acre, more or less, standard horizontal spacing unit comprised of the N/2 N/2 of Section 7, Township 19 South, Range 28 East, and the N/2 NE/4 of Section 12, Township 19 South, Range 27 East, Eddy County, New Mexico ("Unit"). The Unit will be dedicated to the following wells ("Wells"): Alpine 7-12 State 121H well, which will be drilled from a surface hole location in the SE/4 NE/4 (Unit H) of Section 7, Township 19 South, Range 28 East, to a bottom hole location in the NW/4 NE/4 (Unit B) of Section 12, Township 19 South, Range 27 East; and Alpine 7-12 State 131H well, which will be drilled from a surface hole location in the SE/4 NE/4 (Unit H) of Section 7, Township 19 South, Range 27 East; and Alpine 7-12 State 131H well, which will be drilled from a surface hole location in the SE/4 NE/4 (Unit B) of Section 12, Township 19 South, Range 28 East, to a bottom hole location in the NW/4 NE/4 (Unit B) of Section 12, Township 19 South, Range 27 East, The completed intervals of the completed intervals of the completed intervals of the completing the Wells and completing the Wells and completing the Wells and a 200% charge for the risk involved in drilling and completing the Wells. The Wells are located approximately 18 miles northeast of Carlsbad, New Mexico.

Market Albert Argus, March 27, 2024