BEFORE THE OIL CONSERVATION DIVISION EXAMINER HEARING MAY 2, 2024

APPLICATION OF DEVON ENERGY PRODUCTION COMPANY, L.P., FOR COMPULSORY POOLING, EDDY COUNTY, NEW MEXICO

Case No. 24378:

Thoroughbred 10-3 Fed Com 121H Well Thoroughbred 10-3 Fed Com 521H Well Thoroughbred 10-3 Fed Com 522H Well Thoroughbred 10-3 Fed Com 523H Well

DEVON ENERGY PRODUCTION COMPANY, L.P.

TABLE OF CONTENTS

TAB 1 Reference for Case No. 24378

> **Application Case No. 24378:** Thoroughbred 10-3 Fed Com 121H Well

Thoroughbred 10-3 Fed Com 521H Well Thoroughbred 10-3 Fed Com 522H Well Thoroughbred 10-3 Fed Com 523H Well

NMOCD Checklist Case No. 24378

TAB 2 Exhibit A: Self-Affirmed Statement of Ryan Cloer, Landman

> Exhibit A-1: C-102 Forms

Exhibit A-2: Ownership and Sectional Map Well Proposal Letters and AFEs Exhibit A-3:

Chronology of Contacts with Uncommitted Owners Exhibit A-4:

TAB 3 Exhibit B: Self-Affirmed Statement of Keegan DePriest, Geologist

> Exhibit B-1: Structure Map

Exhibit B-2: Stratigraphic Cross Section

Exhibit B-3: Gross Isochore Exhibit B-4: Gun Barrel View

Exhibit C: TAB 4 Self-Affirmed Statement of Notice, Darin C. Savage

> Exhibit C-1: Notice Letters Exhibit C-2: Mailing List

Exhibit C-3: Affidavits of Publication

TAB 1

Reference for Case No. 24378

Application Case No. 24378:

Thoroughbred 10-3 Fed Com 121H Well Thoroughbred 10-3 Fed Com 521H Well Thoroughbred 10-3 Fed Com 522H Well Thoroughbred 10-3 Fed Com 523H Well

NMOCD Checklist Case No. 24378

STATE OF NEW MEXICO ENERGY, MINERALS AND NATURAL RESOURCES DEPARTMENT OIL CONSERVATION DIVISION

APPLICATION OF DEVON ENERGY PRODUCTION COMPANY, L.P., FOR COMPULSORY POOLING, EDDY COUNTY, NEW MEXICO.

Case No. <u>2437</u>8

APPLICATION

Devon Energy Production Company, L.P., ("Devon"), OGRID No. 6137, through its undersigned attorneys, hereby files this Application with the Oil Conservation Division ("Division") pursuant to the provisions of NMSA 1978, Section 70-2-17, seeking an order pooling all uncommitted mineral interests in the interval of the Bone Spring formation, designated as an oil pool, from the base of the Bone Spring Limestone at 8,217' to the base of the Bone Spring formation at 11,520', as calibrated to the log from the Poker Lake Unit #196 Well, underlying a standard 240-acre, more or less, spacing and proration unit comprised of the W/2 W/2 of Section 10 and the W/2 SW/4 of Section 3, all in Township 26 South, Range 31 East, NMPM, Eddy County, New Mexico.

In support of its Application, Devon states the following:

- 1. Devon is a working interest owner in the proposed horizontal spacing unit ("HSU") and has a right to drill a well thereon.
- 2. Devon proposes and dedicates to the HSU the Thoroughbred 10-3 Fed Com 121H Well, the Thoroughbred 10-3 Fed Com 521H Well, the Thoroughbred 10-3 Fed Com 522H Well and the Thoroughbred 10-3 Fed Com 523H Well, as the initial wells, to be drilled to a sufficient depth to test the Bone Spring formation.

- 3. Devon proposes the **Thoroughbred 10-3 Fed Com 121H Well,** an oil well, to be horizontally drilled from a surface location in SW/4 SW/4 (Unit M) of Section 10 to a bottom hole location in NW/4 SW/4 (Unit L) of Section 3.
- 4. Devon proposes the **Thoroughbred 10-3 Fed Com 521H Well,** an oil well, to be horizontally drilled from a surface location in SW/4 SW/4 (Unit M) of Section 10 to a bottom hole location in NW/4 SW/4 (Unit L) of Section 3.
- 5. Devon proposes the **Thoroughbred 10-3 Fed Com 522H Well,** an oil well, to be horizontally drilled from a surface location in SW/4 SW/4 (Unit M) of Section 10 to a bottom hole location in NW/4 SW/4 (Unit L) of Section 3.
- 6. Devon proposes the **Thoroughbred 10-3 Fed Com 523H Well,** an oil well, to be horizontally drilled from a surface location in SE/4 SW/4 (Unit N) of Section 10 to a bottom hole location in NW/4 SW/4 (Unit L) of Section 3.
- 7. The Thoroughbred 10-3 Fed Com 121H Well, the Thoroughbred 10-3 Fed Com 521H Well, the Thoroughbred 10-3 Fed Com 522H Well and the Thoroughbred 10-3 Fed Com 523H Well are orthodox in their locations, and their take points and completed intervals comply with setback requirements under statewide rules.
- 8. Devon has sought in good faith, but has been unable to obtain, voluntary agreement from all interest owners to participate in the drilling of the wells or in the commitment of their interests to the wells for their development within the proposed HSU.
- 9. The pooling of all interests in the Bone Spring formation within the proposed HSU will avoid the drilling of unnecessary wells, prevent waste, and protect correlative rights.

10. In order to provide for its just and fair share of the oil and gas underlying the subject lands, Devon requests that all uncommitted interests in this HSU be pooled and that Devon be designated the operator of the proposed horizontal wells and HSU.

WHEREFORE, Devon requests that this Application be set for hearing on May 2, 2024, before an Examiner of the Oil Conservation Division, and after notice and hearing as required by law, the Division enter an order:

- A. Pooling all uncommitted mineral interests in the interval of the Bone Spring formation, designated as an oil pool, from the base of the Bone Spring Limestone at 8,217' to the base of the Bone Spring formation at 11,520', as calibrated to the log from the Poker Lake Unit #196 Well, underlying a standard 240-acre, more or less, spacing and proration unit comprised of the W/2 W/2 of Section 10 and the W/2 SW/4 of Section 3, all in Township 26 South, Range 31 East, NMPM, Eddy County, New Mexico;
- B. Approving the Thoroughbred 10-3 Fed Com 121H Well, the Thoroughbred 10-3 Fed Com 521H Well, the Thoroughbred 10-3 Fed Com 522H Well and the Thoroughbred 10-3 Fed Com 523H Well as the wells for the HSU;
- C. Designating Devon as operator of this HSU and the horizontal wells to be drilled thereon;
- D. Authorizing Devon to recover its costs of drilling, equipping, and completing the wells;
- E. Approving actual operating charges and costs of supervision, to the maximum extent allowable, while drilling and after completion, together with a provision for adjusting the rates pursuant to the COPAS accounting procedures; and

F. Setting a 200% charge for the risk assumed by Devon in drilling and completing the wells in the event a working interest owner elects not to participate in the wells.

Respectfully submitted,

ABADIE & SCHILL, PC

/s/ Darin C. Savage
Darin C. Savage

Andrew D. Schill
William E. Zimsky
214 McKenzie Street
Santa Fe, New Mexico 87501
Telephone: 970.385.4401
Facsimile: 970.385.4901
darin@abadieschill.com
andrew@abadieschill.com
bill@abadieschill.com

Attorneys for Devon Energy Production Company, L.P.

Application of Devon Energy Production Company, L.P., for Compulsory Pooling, Eddy County, New Mexico. Applicant in the above-styled cause seeks an order from the Division pooling all uncommitted mineral interests in the interval of the Bone Spring formation, designated as an oil pool, from the base of the Bone Spring Limestone at 8,217' to the base of the Bone Spring formation at 11,520', as calibrated to the log from the Poker Lake Unit #196 Well, underlying a standard 240-acre, more or less, spacing and proration unit comprised of the W/2 W/2 of Section 10 and the W/2 SW/4 of Section 3, all in Township 26 South, Range 31 East, NMPM, Eddy County, New Mexico. The proposed wells to be dedicated to the horizontal spacing unit are the Thoroughbred 10-3 Fed Com 121H Well, an oil well, to be horizontally drilled from a surface location in SW/4 SW/4 (Unit M) of Section 10 to a bottom hole location in NW/4 SW/4 (Unit L) of Section 3; the Thoroughbred 10-3 Fed Com 521H Well, an oil well, to be horizontally drilled from a surface location in SW/4 SW/4 (Unit M) of Section 10 to a bottom hole location in NW/4 SW/4 (Unit L) of Section 3; the Thoroughbred 10-3 Fed Com 522H Well, an oil well, to be horizontally drilled from a surface location in SW/4 SW/4 (Unit M) of Section 10 to a bottom hole location in NW/4 SW/4 (Unit L) of Section 3; and the Thoroughbred 10-3 Fed Com 523H Well, an oil well, to be horizontally drilled from a surface location in SE/4 SW/4 (Unit N) of Section 10 to a bottom hole location in NW/4 SW/4 (Unit L) of Section 3. The proposed wells will be orthodox in their locations, and their take points and completed intervals will comply with the setback requirements under the statewide Rules. Also to be considered will be approval for the cost of drilling and completing the wells and the allocation of the costs thereof; actual operating costs and charges for supervision; the designation of the Applicant as Operator of the wells and unit; and a 200% charge for the risk involved in drilling and completing the wells. The wells and lands are located approximately 20.5 miles southeast of Malaga, New Mexico.

HECKLIST
ORTED BY SIGNED AFFIDAVITS
APPLICANT'S RESPONSE
Devon Energy Production Company, L.P.
6137
Darin C. Savage, Abadie & Schill, P.C.
APPLICATION OF DEVON ENERGY PRODUCTION COMPANY, L.P., FOR A HORIZONTAL SPACING UNIT AND COMPULSORY POOLING, EDDY COUNTY, NEW MEXICO
N/A
Thoroughbred 10-3 Fed Com
Bone Spring formation
Oil
Bone Spring formation
Jennings; Bone Spring, West; Pool Code: [97860]
Statewide Rules
Horizontal
240-acre, more or less
Quarter-Quarter Sections (40 Acre Blocks)
South to North
W/2 W/2 of Section 10 and W/2 SW/4 of Section 3, all in Township 26 South, Range 31 East, NMPM, Eddy County, New Mexico
Yes, Standard Spacing Unit
No, N/A
No
No
See Exhibit A-2, breakdown of ownership
Add wells as needed Thoroughbred 10-3 Fed Com 121H Well (API No. Pending), SHL: Unit M, 370' FSL, 530' FWL, Section 10, T26S-R31E; BHL: Unit L, 2646' FSL, 330' FWL, Section 3, T26S-R31E, NMPM; Eddy County, New Mexico, standup,

Proof of Published Notice of Hearing (10 days before hearing)	Exhibit C-3
Ownership Determination	
Land Ownership Schematic of the Spacing Unit	Exhibit A-2
Tract List (including lease numbers and owners)	Exhibit A-2
If approval of Non-Standard Spacing Unit is requested, Tract List	
(including lease numbers and owners) of Tracts subject to notice requirements.	N/A
requirements.	N/A
Pooled Parties (including ownership type)	All uncommitted WI owners; ORRI owners; and Record Title owners; including as shown on Exhibit A-2
Unlocatable Parties to be Pooled	Exhibit A, Para. 15
Ownership Depth Severance (including percentage above & below)	Extribitery Furd. 25
	N/A
Joinder	
Sample Copy of Proposal Letter	Exhibit A-3
List of Interest Owners (ie Exhibit A of JOA)	Exhibit A-2
Chronology of Contact with Non-Joined Working Interests	Exhibit A-4
Overhead Rates In Proposal Letter	Exhibit A-3
Cost Estimate to Drill and Complete	Exhibit A-3
Cost Estimate to Equip Well	Exhibit A-3
Cost Estimate for Production Facilities	Exhibit A-3
Geology	
Summary (including special considerations)	Exhibit B
Spacing Unit Schematic	Exhibit B-1, B-3
Gunbarrel/Lateral Trajectory Schematic	Exhibit B-4
Well Orientation (with rationale)	Exhibit B, B-1, B-3
Target Formation	Exhibit B-2, B-4
HSU Cross Section	Exhibit B-2, B-4
Depth Severance Discussion	N/A
Forms, Figures and Tables	
C-102	Exhibit A-1
Tracts	Exhibit A-2
Summary of Interests, Unit Recapitulation (Tracts)	Exhibit A-2
General Location Map (including basin)	Exhibit A-2
Well Bore Location Map	Exhibit A-1, B-1, B-2, B-4
Structure Contour Map - Subsea Depth	Exhibit B-1
Cross Section Location Map (including wells)	Exhibit B-2, B-4
Cross Section (including Landing Zone)	Exhibit B-2, B-4
Additional Information	
Special Provisions/Stipulations	
CERTIFICATION: I hereby certify that the information provided in the	is checklist is complete and accurate.
Printed Name (Attorney or Party Representative):	Darin C. Savage
Signed Name (Attorney or Party Representative):	/s/ Darín Savage
Date:	30-Apr-24

TAB 2

Exhibit A: Self-Affirmed Statement of Ryan Cloer, Landman

Exhibit A-1: C-102 Forms

Exhibit A-2: Ownership and Sectional Map Exhibit A-3: Well Proposal Letters and AFEs

Exhibit A-4: Chronology of Contacts with Uncommitted Owners

STATE OF NEW MEXICO DEPARTMENT OF ENERGY, MINERALS AND NATURAL RESOURCES OIL CONSERVATION DIVISION

APPLICATION OF DEVON ENERGY PRODUCTION COMPANY, L.P., FOR COMPULSORY POOLING, EDDY COUNTY, NEW MEXICO

Case No. 24378

SELF-AFFIRMED STATEMENT OF RYAN CLOER

- I, Ryan Cloer, state and affirm the following:
- 1. I am over the age of eighteen years and have the capacity to execute this Affidavit, which is based on my personal knowledge.
- 2. I am employed as a Landman with Devon Energy Production Company, L.P. ("Devon"), and I am familiar with the subject application and the lands involved.
- 3. I graduated in 2008 from The University of Oklahoma with a bachelor's degree in Business Administration. I have worked at Devon Energy Production Company, L.P. for approximately 15 years, and I have been working in New Mexico for 8 years. My credentials as a petroleum landman have been accepted by the New Mexico Oil Conservation Division ("Division") and made a matter of record.
- 4. This Self-Affirmed Statement is submitted in connection with the filing by Devon of the above-referenced spacing and compulsory pooling applications pursuant to 19.15.4.12.A(1).
- 5. Devon seeks an order pooling all uncommitted mineral interests in the interval of the Bone Spring formation (more specifically, the Jennings; Bone Spring West [Pool Code 97860]), designated as an oil pool, from the base of the Bone Spring Limestone at 8,217' to the base of the Bone Spring formation at 11,520', as calibrated to the log from the Poker Lake Unit #196 Well, underlying a standard 240-acre, more or less, spacing and proration unit comprised of

EXHIBIT A the W/2 W/2 of Section 10 and the W/2 SW/4 of Section 3, all in Township 26 South, Range 31 East, NMPM, Eddy County, New Mexico.

- 6. Under <u>Case No. 24378</u>, Devon seeks to dedicate the **Thoroughbred 10-3 Fed Com**121H Well, the **Thoroughbred 10-3 Fed Com 521H Well**, the **Thoroughbred 10-3 Fed Com**522H Well and the **Thoroughbred 10-3 Fed Com 523H Well**, as the initial wells, to be drilled to a sufficient depth to test the Bone Spring formation.
- 7. The **Thoroughbred 10-3 Fed Com 121H Well,** an oil well, will be horizontally drilled from a surface location in SW/4 SW/4 (Unit M) of Section 10 to a bottom hole location in NW/4 SW/4 (Unit L) of Section 3; approximate TVD of 10,081'; approximate TMD of 17,581'; FTP in Section 10: 100' FSL, 330' FWL; LTP in Section 3: 2,566' FSL, 330' FWL.
- 8. The **Thoroughbred 10-3 Fed Com 521H Well,** an oil well, will be horizontally drilled from a surface location in SW/4 SW/4 (Unit M) of Section 10 to a bottom hole location in NW/4 SW/4 (Unit L) of Section 3; approximate TVD of 8,488'; approximate TMD of 15,988'; FTP in Section 10: 100' FSL, 330' FWL; LTP in Section 3: 2,540' FSL, 330' FWL.
- 9. The **Thoroughbred 10-3 Fed Com 522H Well,** an oil well, will be horizontally drilled from a surface location in SW/4 SW/4 (Unit M) of Section 10 to a bottom hole location in NW/4 SW/4 (Unit L) of Section 3; approximate TVD of 8,757'; approximate TMD of 16,257'; FTP in Section 10: 100' FSL, 990' FWL; LTP in Section 3: 2,540' FSL, 990' FWL.
- 10. The **Thoroughbred 10-3 Fed Com 523H Well,** an oil well, will be horizontally drilled from a surface location in SE/4 SW/4 (Unit N) of Section 10 to a bottom hole location in NW/4 SW/4 (Unit L) of Section 3; approximate TVD of 10,712'; approximate TMD of 18,212'; FTP in Section 10: 100' FSL, 990' FWL; LTP in Section 3: 2,566' FSL, 990' FWL.
 - 11. The proposed C-102 for each well is attached as **Exhibit A-1**.

- 12. A general location plat and a plat outlining the units being pooled is attached hereto as **Exhibit A-2**, which show the location of the proposed wells within the unit. The location of each well is orthodox, and it meets the Division's offset requirements.
- 13. The parties being pooled, the nature of their interests, and their last known addresses are listed on **Exhibit A-2** attached hereto. **Exhibit A-2** includes information regarding working interest owners, overriding royalty interest owner, and record title owners.
- 14. There are no depth severances in the interval of the Bone Spring formation being pooled.
- 15. I provided the law firm of Abadie & Schill P.C. a list of names and addresses for the uncommitted interest owners shown on **Exhibit A-2**. In compiling these addresses, I conducted a diligent search of the public records in Eddy County, New Mexico, where the wells are located, and of phone directories and did computer searches to locate the contact information for parties entitled to notification. All working interest owners were locatable and noticed; there were no unlocatable parties who were overriding interest owners, as shown in **Exhibit C-2**. Devon published notice in the Carlsbad Current Argus, a newspaper of general circulation in Eddy County, New Mexico, to account for any unlocatable parties and cover any contingencies regarding notice.
- 16. Devon has made a good faith effort to negotiate with the interest owners, but has been unable to obtain, voluntary agreement from all interest owners to participate in the drilling of the wells or in the commitment of their interests to the wells for its development within the proposed horizontal spacing unit. **Exhibit A-4** provides a chronology and history of contacts with the owners.

- 17. The interest owners being pooled have been contacted regarding the proposed wells but have failed or refused to voluntarily commit their interest in the wells. However, Devon has been in ongoing discussions with some of the interest owners to voluntarily enter into a Joint Operating Agreement. If a mutually agreeable Joint Operating Agreement is reached between Devon and another interest owner or owners, Devon requests that the voluntary agreement become operative and supersede the Division's order for said parties, except to the extent the Division deems it necessary to maintain spacing criteria for the purpose of conservation, the prevention of waste, and protection of correlative rights.
- 18. **Exhibit A-3** is a sample proposal letter and the AFEs for each proposed well. The estimated cost of the wells set forth in the AFEs is fair, reasonable, and comparable to the costs of other wells of similar depths and lengths drilled in this area of New Mexico.
- 19. Devon requests overhead and administrative rates of \$10,000/month for drilling each well and \$1,000/month for producing each well. These rates are fair and comparable to the rates charged by other operators for wells of this type in this area of southeastern New Mexico. Devon requests that these rates be adjusted periodically as provided in the COPAS Accounting Procedure.
- 20. Devon requests the maximum cost, plus 200% risk charge be assessed against nonconsenting working interest owners to the extent needed.
 - 21. Devon requests that it be designated operator of the unit and wells.
- 22. The Exhibits to this Statement were prepared by me or compiled from Devon's company business records under my direct supervision.

- 23. The granting of this Application is in the best interests of conservation, the prevention of waste, and the protection of correlative rights, and will avoid the drilling of unnecessary wells.
 - 24. The foregoing is correct and complete to the best of my knowledge and belief.

[Signature page follows]

Signature page of Self-Affirmed Statement of Ryan Cloer:

I understand that this Self-Affirmed Statement will be used as written testimony before the Division in Case No. 24378 and affirm that my testimony herein is true and correct, to the best of my knowledge and belief and made under penalty of perjury under the laws of the State of New Mexico.

Ryan Cloer

Date Signed

District I 1625 N. French Dr., Hobbs, NM 88240 Phone: (575) 393-6161 Fax: (575) 393-0720 District II 811 S. First St., Artesia, NM 88210 Phone: (575) 748-1283 Fax: (575) 748-9720

<u>District III</u> 1000 Rio Brazos Road, Aztec, NM 87410 Phone: (505) 334-6178 Fax: (505) 334-6170 District IV

1220 S. St. Francis Dr., Santa Fe, NM 87505 Phone: (505) 476-3460 Fax: (505) 476-3462

240

State of New Mexico

Energy, Minerals & Natural Resources Department OIL CONSERVATION DIVISION 1220 South St. Francis Dr.

Santa Fe, NM 87505

Form C-102 Revised August 1, 2011 Submit one copy to appropriate District Office

☐ AMENDED REPORT


WELL LOCATION AND ACREAGE DEDICATION PLAT

¹ API Number Pending		² Pool Code 97860	JENNINGS; BONE SPRING,	WEST		
⁴ Property Code	⁴ Property Code ⁵ Property Name					
	THOROUGHBRED 10-3 FED COM					
⁷ OGRID No.		⁹ Elevation				
6137		DEVON ENERGY PRO	ODUCTION COMPANY, L.P.	3242.2		

¹⁰ Surface Location

UL or lot no.	Section	Township	Range	Lot Idn	Feet from the	North/South line	Feet from the	East/West line	County			
M	10	26 S	31 E		370 SOUTH 530		530	WEST	EDDY			
" Bottom Hole Location If Different From Surface												
UL or lot no.	Section	Township	Range	Lot Idn	Feet from the	North/South line	Feet from the	East/West line	County			
L	3	26 S	31 E		2646	SOUTH	330	WEST	EDDY			
12 Dedicated Acre	s 13 Joint	or Infill 14	Consolidation	n Code	¹⁵ Order No.							

No allowable will be assigned to this completion until all interests have been consolidated or a non-standard unit has been approved by the division.



Inten	t	As Dril	led											
API#														
DE\	rator Nai /ON EN MPANY	NERGY P		perty N OROL			D 10-	3 FI	ED C	ОМ	Well Number 121H			
	Off Point	1	T	_			1		1					
UL	Section	Township	Range	Lot	Feet		From N	I/S	Feet		Fron	n E/W	County	
Latitu	ıde				Longitu	ıde							NAD	
First ⁷	Гаke Poir	nt (FTP)			1									
UL M	Section 10	Township 26S	Range 31E	Lot	Feet 100		From N		Feet 330		Fron	n E/W	County EDDY	
Latitu	ıde		31L		Longitu			11	330		VVL.	<i>3</i> I	NAD	
32.0	050397	9			103.7	7735	5895						83	
Last T	ake Poin	t (LTP)												
UL L	Section 3	Township 26S	Range 31E	Lot	Feet 2566		m N/S OUTH	Feet		From WES		Count		
Latitu 32.0	ude 071829	7			Longitu 103.7		5577					NAD 83		
										7				
Is this	well the	defining v	vell for th	e Horiz	zontal Sp	oacin	g Unit?							
Is this	s well an	infill well?			7									
					_									
	ll is yes p ng Unit.	lease prov	ide API if	availab	ole, Oper	rator	Name	and v	vell n	umbei	for I	Definir	ng well fo	r Horizontal
API#														
Ope	rator Nai	me:				Pro	perty N	lame	:					Well Number
L														V7.0C/20/2010

KZ 06/29/2018

District I 1625 N. French Dr., Hobbs, NM 88240 Phone: (575) 393-6161 Fax: (575) 393-0720 District II 811 S. First St., Artesia, NM 88210 Phone: (575) 748-1283 Fax: (575) 748-9720

<u>District III</u> 1000 Rio Brazos Road, Aztec, NM 87410 Phone: (505) 334-6178 Fax: (505) 334-6170 District IV

1220 S. St. Francis Dr., Santa Fe, NM 87505 Phone: (505) 476-3460 Fax: (505) 476-3462

240

State of New Mexico

Energy, Minerals & Natural Resources Department OIL CONSERVATION DIVISION 1220 South St. Francis Dr.

Santa Fe, NM 87505

Form C-102
Revised August 1, 2011
Submit one copy to appropriate
District Office

☐ AMENDED REPORT


WELL LOCATION AND ACREAGE DEDICATION PLAT

¹ API Numbe	er	² Pool Code				
Pending	l	97860	JENNINGS; BONE SPRING,	WEST		
⁴ Property Code	⁴ Property Code ⁵ Property Name					
	THOROUGHBRED 10-3 FED COM					
⁷ OGRID No.		8 O _I	8 Operator Name			
6137		DEVON ENERGY PRO	ODUCTION COMPANY, L.P.	3242.1		

¹⁰ Surface Location

UL or lot no.	Section	Township	Range	Lot Idn	Feet from the	North/South line	Feet from the	East/West line	County		
M	10	26 S	31 E		370 SOUTH		500	WEST	EDDY		
	" Bottom Hole Location If Different From Surface										
UL or lot no.	Section	Township	Range	Lot Idn	Feet from the	North/South line	Feet from the	East/West line	County		
L	3	26 S	31 E		2620 SOUTH 330 WEST ED						
12 Dedicated Acre	s 13 Joint	or Infill 14	Consolidation	n Code	e 15 Order No.						

No allowable will be assigned to this completion until all interests have been consolidated or a non-standard unit has been approved by the division.



Intent	t	As Dril	led										
API#													
DEV	rator Nai /ON EN MPANY	IERGY P	RODUC	CTION	I		perty N		: BRED 10)-3 FI	ED C	ОМ	Well Number 521H
Kick C	Off Point	(KOP)											
UL	Section	Township	Range	Lot	Feet		From N	1/S	Feet	Fron	n E/W	County	
Latitu	ıde			<u> </u>	Longitu	ıde						NAD	
Cinc+ 7	Taka Dai-	»+ (ETD)			1							1	
UL	ake Poir	Township	Range	Lot	Feet		From N	1/S	Feet	Fror	n E/W	County	
M Latitu	10	26S	31E		100 Longitu	ıde	SOUT	ГН	330	WE	ST	EDDY	
	50397	9			103.7		895					83	
Last T	ake Poin	t (LTP)											
UL L	Section 3	Township 26S	Range 31E	Lot	Feet 2540		m N/S UTH	Feet		n E/W ST	Count		
132.0	ode 071758	9			Longitu 103.7		5578	•	,		NAD 83		
Is this	well the	defining v	vell for th	e Horiz	ontal Sp	oacin	g Unit?	, Г					
								_					
Is this	well an	infill well?]								
	l is yes p ng Unit.	lease prov	ide API if	availab	le, Oper	rator	Name	and v	vell numbe	er for	Definir	ng well fo	r Horizontal
API#]										
Ope	rator Nai	me:				Prop	perty N	lame	:				Well Number
													V7.06/20/2018

KZ 06/29/2018

<u>District I</u>
1625 N. French Dr., Hobbs, NM 88240
Phone: (575) 393-6161 Fax: (575) 393-0720
<u>District II</u>
811 S. First St., Artesia, NM 88210
Phone: (575) 748-1283 Fax: (575) 748-9720

<u>District III</u> 1000 Rio Brazos Road, Aztec, NM 87410 Phone: (505) 334-6178 Fax: (505) 334-6170 District IV

1220 S. St. Francis Dr., Santa Fe, NM 87505 Phone: (505) 476-3460 Fax: (505) 476-3462

240

State of New Mexico

Energy, Minerals & Natural Resources Department
OIL CONSERVATION DIVISION
1220 South St. Francis Dr.
Santa Fe, NM 87505

Form C-102
Revised August 1, 2011
Submit one copy to appropriate
District Office

☐ AMENDED REPORT

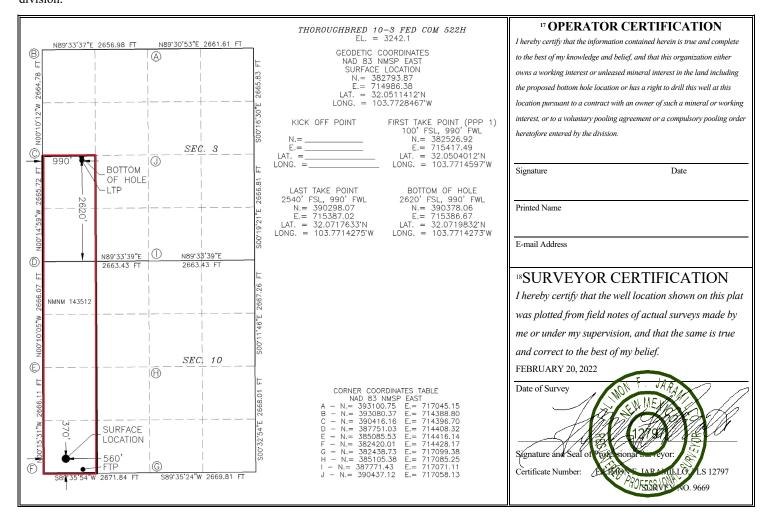
WELL LOCATION AND ACREAGE DEDICATION PLAT

¹ API Numbe	er	² Pool Code	³ Pool Name					
Pending	g	97860	JENNINGS; BONE SPRING, WEST					
⁴ Property Code	⁴ Property Code ⁵ Property Name							
		THOROUGHE	THOROUGHBRED 10-3 FED COM					
⁷ OGRID No.	OGRID No. 8 Operator Name							
6137	3242.1							

¹⁰ Surface Location

UL or lot no.	Section	Township	Range	Lot Idn	Feet from the	North/South line	Feet from the	East/West line	County			
M	10	26 S	31 E		370 SOUTH 560		560	WEST	EDDY			
	" Bottom Hole Location If Different From Surface											
UL or lot no.	Section	Township	Range	Lot Idn	Feet from the	North/South line	Feet from the	East/West line	County			
L	3	26 S	31 E		2620	SOUTH	990	WEST	EDDY			
12 Dedicated Acre	s 13 Joint	or Infill 14	Consolidation	n Code	e 15 Order No.							

No allowable will be assigned to this completion until all interests have been consolidated or a non-standard unit has been approved by the division.



Inten	t	As Dril	led											
API#														
DE\	rator Nai /ON EN MPANY	IERGY P	RODUC	CTION	J		perty N OROL			D 10-	-3 FE	ED C	ОМ	Well Number 522H
)((D : 1	(VOD)												
UL UL	Off Point Section	Township	Range	Lot	Feet		From N	I/S	Feet		From	n E/W	County	
Latitu	ıde				Longitu	ide							NAD	
First 1	Γake Poir	nt (FTP)												
UL M	Section 10	Township 26S	Range 31E	Lot	Feet 100		From N SOUT		Feet 990		From WES	n E/W ST	County EDDY	
	Latitude 22.0504012 Longitude 103.7714597 NAD 83													
Last T	ake Poin	t (LTP)												
UL L	Section 3	Township 26S	Range 31E	Lot	Feet 2540		m N/S OUTH	Feet 990		From WES		Count		
132.0	ode 071763	3			Longitu 103.7		1275					NAD 83		
Is this	s well the	defining v	vell for th	e Horiz	zontal Sp	oacin	g Unit?]				
Is this	s well an	infill well?												
	l is yes p ng Unit.	lease prov	ide API if	availab	ole, Oper	rator	Name	and v	vell n	umbei	r for I	Definir	ng well fo	r Horizontal
API#]											
Ope	rator Nai	me:				Pro	perty N	lame:	:					Well Number
														K7 0C /20 /2010

KZ 06/29/2018

District I 1625 N. French Dr., Hobbs, NM 88240 Phone: (575) 393-6161 Fax: (575) 393-0720 District II 811 S. First St., Artesia, NM 88210 Phone: (575) 748-1283 Fax: (575) 748-9720

<u>District III</u> 1000 Rio Brazos Road, Aztec, NM 87410 Phone: (505) 334-6178 Fax: (505) 334-6170 District IV

1220 S. St. Francis Dr., Santa Fe, NM 87505 Phone: (505) 476-3460 Fax: (505) 476-3462

240

State of New Mexico

Energy, Minerals & Natural Resources Department OIL CONSERVATION DIVISION 1220 South St. Francis Dr.

Santa Fe, NM 87505

Form C-102
Revised August 1, 2011
Submit one copy to appropriate
District Office

☐ AMENDED REPORT

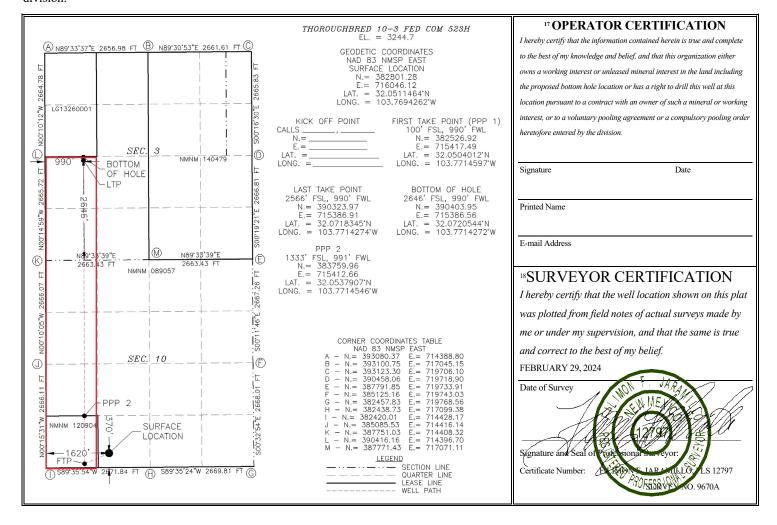
WELL LOCATION AND ACREAGE DEDICATION PLAT

¹ API Numbe Pendin		² Pool Code 97860	JENNINGS; BONE SPRING, WEST				
⁴ Property Code	⁴ Property Code ⁵ Property Name						
		THOROUGHE	BRED 10-3 FED COM	523H			
⁷ OGRID No.		⁸ Operator Name					
6137		DEVON ENERGY PRO	3244.7				

¹⁰ Surface Location

UL or lot no.	Section	Township	Range	Lot Idn	Feet from the	North/South line	Feet from the	East/West line	County
N	10	26 S	31 E		370	SOUTH	1620	WEST	EDDY
	¹¹ Bottom Hole Location If Different From Surface								
UL or lot no.	Section	Township	Range	Lot Idn	Feet from the	North/South line	Feet from the	East/West line	County
L	3	26 S	31 E		2646	SOUTH	990	WEST	EDDY
12 Dedicated Acre	s 13 Joint	or Infill	Consolidation	n Code			15 Order No.		

No allowable will be assigned to this completion until all interests have been consolidated or a non-standard unit has been approved by the division.



Intent	t	As Dril	led											
API#														
DEV							perty N			D 10-	3 FI	ED C	ОМ	Well Number 523H
		(4.0.5)												
UL UL	Off Point Section	(KOP)	Range	Lot	Feet		From N	1/ S	Feet		Eron	n E/W	County	
OL .	Section	TOWNSHIP	ivarige	LOC			1101111	4/3	reet		11011	1 L/ VV	County	
Latitu	ıde				Longitu	ıde							NAD	
First T	Γake Poir	nt (FTP)												
UL M	Section 10	Township 26S	Range 31E	Lot	Feet 100		From N		Feet 990		Fron	n E/W ST	County EDDY	
Latitu			• • •		Longitu 103.7				1000			<u></u>	NAD 83	
Last T	ake Poin	t (LTP)												
UL L	Section 3	Township 26S	Range 31E	Lot	Feet 2566		m N/S UTH	Feet 990		From WES		Count		
Latitu 32.0	^{ide})71834	-5	I		Longitu 103.7	ude NAD 7714274 83								
Is this	well the	defining v	vell for th	e Horiz	zontal Sp	oacin	g Unit?							
Is this	well an	infill well?												
	l is yes p ng Unit.	lease prov	ide API if	availab	ole, Oper	rator	Name	and v	vell n	umbei	for I	Definir	ng well fo	r Horizontal
API#]											
Ope	rator Nai	me:				Prop	perty N	lame:						Well Number
														W7.00/20/2018

KZ 06/29/2018

OWNERSHIP BREAKDOWN

Thoroughbred 10-3 Fed Com 121H, 521H, 522H, & 523H

W/2 SW/4 of Section 3 & W/2 W/2 of Sections 10, T26S, R31E Eddy County, New Mexico Bone Spring Formation; Permian Basin

Tract 1: NMNM 037489 (80 acres)

Tract 2: NMNM 036379 (77.44 acres)



Tract 3: NMNM 042625 (159.76 acres)



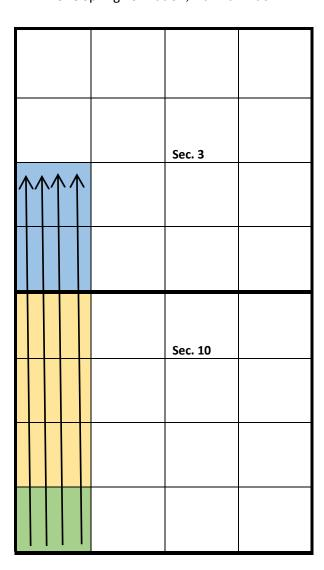


EXHIBIT A-2

TRACT 1 OWNERSHIP (W/2 SW/4 of Section 3-T26S-R31E, being 80.00 acres):

Owner	Net Acres	Tract WI	Status
Devon Energy Production Company, L.P.	40.00	0.500000	Committed
333 W. Sheridan Ave.			
Oklahoma City, OK 73102			
XTO Holdings, LLC	40.00	0.500000	Uncommitted
22777 Springwoods Village Pkwy			
Spring, TX 77389			
Total:	80.00	1.00	

TRACT 2 OWNERSHIP (W/2 NW/4, NW/4 SW/4 of Section 10-T26S-R31E, being 120.00 acres):

Owner	Net Acres	Tract WI	Status
Devon Energy Production Company, L.P.	60.00	0.500000	Committed
XTO Holdings, LLC	60.00	0.500000	Uncommitted
 Total:	120.00	1.00	

TRACT 3 OWNERSHIP (SW/4 SW/4 of Section 3-T26S-R31E, being 40.00 acres):

As to depths below the base of the Bone Spring Limestone, being 8,217', to the stratigraphic equivalent of the base of the Bone Spring formation, being 11,520' on the Open Hole Platform Express log for the PLU #196 well.

 Owner	Net Acres	Tract WI	Status
Chevron USA Inc.	20.00	0.500000	Uncommitted
XTO Delaware Basin, LLC 22777 Springwoods Village Pkwy Spring, TX 77389	20.00	0.500000	Uncommitted
 Total:	40.00	1.00	

UNIT RECAPITULATION

Thoroughbred 10-3 Fed Com 121H, 521H, 522H, & 523H

W/2 SW/4 of Section 3 & W/2 W/2 of Sections 10, T26S, R31 E Eddy County, New Mexico Bone Spring Formation; 240-ac. HSU

Owner	Interest
Devon Energy Production Company, L.P.	41.666667%
XTO Holdings, LLC	<mark>41.666667%</mark>
XTO Delaware Basin, LLC	08.333333%
Chevron U.S.A. Inc	08.333333%
TOTAL	100.000000%

Uncommitted Working Interest Owners seeking to Compulsory Pool

Overriding Royalty Interest seeking to Compulsory Pool:

ConocoPhillips Company
LMBI I BPEOR NM, LLC
LMBI II BPEOR NM, LLC
Keystone (RMB) BPEOR NM, LLC
Keystone (CTAM) BPEOR NM, LLC
Thru Line BPEOR NM, LLC
SRBI I BPEOR NM, LLC
SRBI II BPEOR NM, LLC
CTV-LMB I BPEOR NM, LLC
CTV-LMB II BPEOR NM, LLC
CTV-CTAM BPEOR NM, LLC
CTV-SRB I BPEOR NM, LLC
CTV-SRB I BPEOR NM, LLC

Pooling List Recapitulation: Full List of Parties/Persons to be Pooled:

XTO Holdings, LLC	WI
XTO Delaware Basin, LLC	WI
Chevron U.S.A. Inc.	WI
ConocoPhillips Company	ORRI
LMBI I BPEOR NM, LLC	ORRI
LMBI II BPEOR NM, LLC	ORRI
Keystone (RMB) BPEOR NM, LLC	ORRI
Keystone (CTAM) BPEOR NM, LLC	ORRI
Thru Line BPEOR NM, LLC	ORRI
SRBI I BPEOR NM, LLC	ORRI
SRBI II BPEOR NM, LLC	ORRI
CTV-LMB I BPEOR NM, LLC	ORRI
CTV-LMB II BPEOR NM, LLC	ORRI
CTV-CTAM BPEOR NM, LLC	ORRI
CTV-SRB I BPEOR NM, LLC	ORRI
CTV-SRB II BPEOR NM, LLC	ORRI



Devon Energy Corporation 333 W. Sheridan Avenue Oklahoma City, OK 73102 405 519 9359 Phone www.devonenergy.com

February 22, 2024

XTO Holdings, LLC 22777 Springswood Village Pkwy Spring, TX 77389

RE: Thoroughbred 10-3 Fed Com Well Proposals W/2W/2 of Section 10-T26S-R31E and W/2SW/4 of Section 3-T26S-R31E Eddy County, New Mexico

To Whom It May Concern,

Devon Energy Production Company, L.P. ("Devon"), hereby proposes to drill the following horizontal wells with a productive lateral in the W/2W/2 of Section 10-T26S-R31E and W/2SW/4 of Section 3-T26S-R31E, Eddy County, New Mexico;

Thoroughbred 10-3 Fed Com 121H - to be drilled to a depth sufficient to test the Bone Spring formation (TVD of 10,081'; TMD of 17,581'). The surface location for this well is proposed to be approximately 530' FWL & 370' FSL, Section 10-T26S-R31E, and a bottom hole location at approximately 330' FWL & 2620' FSL, Section 3-T26S-R31E. The dedicated horizontal spacing unit will be the W/2W/2 of Section 10 and the W/2SW/4 of Section 3-T26S-R31E, Eddy County, New Mexico. The total estimated cost to drill and complete said well is \$7,536,503.27, as shown on the attached Authority for Expenditure ("AFE").

Thoroughbred 10-3 Fed Com 521H - to be drilled to a depth sufficient to test the Bone Spring formation (TVD of 8,488'; TMD of 15,988'). The surface location for this well is proposed to be approximately 500' FWL & 370' FSL, Section 10-T26S-R31E, and a bottom hole location at approximately 330' FWL & 2620' FSL, Section 3-T26S-R31E. The dedicated horizontal spacing unit will be the W/2W/2 of Section 10 and the W/2SW/4 of Section 3-T26S-R31E, Eddy County, New Mexico. The total estimated cost to drill and complete said well is \$7,540,047.14, as shown on the attached Authority for Expenditure ("AFE").

Thoroughbred 10-3 Fed Com 522H - to be drilled to a depth sufficient to test the Bone Spring formation (TVD of 8,757'; TMD of 16,257'). The surface location for this well is proposed to be approximately 560' FWL & 370' FSL, Section 10-T26S-R31E, and a bottom hole location at approximately 990' FWL & 2620' FSL, Section 3-T26S-R31E. The dedicated horizontal spacing unit will be the W/2W/2 of Section 10 and the W/2SW/4 of Section 3-T26S-R31E, Eddy County, New Mexico. The total estimated cost to drill and complete said well is \$7,945,047.14, as shown on the attached Authority for Expenditure ("AFE").

Thoroughbred 10-3 Fed Com 523H - to be drilled to a depth sufficient to test the Bone Spring formation (TVD of 10,712'; TMD of 18,212'). The surface location for this well is proposed to be approximately 1620' FWL & 370' FSL, Section 10-T26S-R31E, and a bottom hole location at approximately 990' FWL & 2620' FSL, Section 3-T26S-R31E. The dedicated horizontal spacing unit will be the W/2W/2 of Section 10 and the W/2SW/4 of Section 3-T26S-R31E, Eddy County, New Mexico. The total estimated cost to drill and complete said well is \$9,108,957.69, as shown on the attached Authority for Expenditure ("AFE").

These proposed locations and spacing for the above referenced wells are subject to change depending on any surface or subsurface concerns. Also, the enclosed AFEs represent an estimate of the costs that

EXHIBIT A-3 will be incurred to drill, complete, and equip these wells, but those electing to participate in the wells are responsible for their share of the actual costs incurred.

Devon is proposing to drill the Wells under the terms of a modified 2015 AAPL form of Operating Agreement ("JOA"). The JOA will be supplied to the parties interested in participating. The JOA is proposed to have the following general provisions:

- Devon Energy Production Company, L.P., as Operator
- Contract area of W/2W/2 of Section 10 & W/2SW/4 of Section 3-26S-31E, being approximately 240 acres
- 100%/300% Non-Consent penalty
- Overhead rates of \$10,000 drilling/\$1000 producing

If an agreement cannot be reached within 30 days of receipt of this letter, Devon will apply to the New Mexico Oil Conservation Division for compulsory pooling for your interest into a spacing unit for the Wells, if uncommitted at such time.

Please indicate your election to participate in the drilling and completion of the Wells in the spaces provided below, within 30 days of receipt, by signing and returning one (1) copy of this letter and AFE along with your well data requirements sheet.

If you have any questions or concerns regarding this proposal, please contact me at (405) 228-2448 or ryan.cloer@dvn.com.

Sincerely,

DEVON ENERGY PRODUCTION COMPANY, L.P.

Ryan Cloer Advising Landman

Enclosures

XTO Holdings, LLC hereby elects to:

_____ I/We elect to participate in the drilling and completion of the **Thoroughbred 10-3 Fed Com 121H.**

_____ I/We elect \underline{not} to participate in the drilling and completion of the **Thoroughbred 10-3 Fed Com 121H.**

_____ I/We elect to participate in the drilling and completion of the **Thoroughbred 10-3 Fed Com**

Com 521H	I/We elect <u>not</u> to participate in the I.	drilling and completion of	the Thoroughbred 10-3 Fed
522H.	I/We elect to participate in the dril	ling and completion of the	Thoroughbred 10-3 Fed Com
Com 522H	I/We elect <u>not</u> to participate in the I.	drilling and completion of	the Thoroughbred 10-3 Fed
523H.	I/We elect to participate in the drill	ling and completion of the	Thoroughbred 10-3 Fed Com
Com 523H	I/We elect <u>not</u> to participate in the I.	drilling and completion of	the Thoroughbred 10-3 Fed
XTO Holdi	ings, LLC		
Ву:			
Name:			
Title:			
Date:			



Authorization for Expenditure

AFE # XX-155672.01

Well Name: THOROUGHBRED 10-3 FED COM 121H

Cost Center Number: 1094760001 Legal Description: SEC 10 & 3-26S-31E

Revision:

AFE Date: State: County/Parish: 2/22/2024 NM

EDDY

Explanation and Justification:

DRILL AND COMPLETE FOR THE THOROUGHBRED 10-3 FED COM 121H WELL.

Code	Intangible Description	Drilling Costs	Completion Costs	Dry Hole Costs	Total Costs
6010130	COMPANY LABOR-ADJ	1,503.79	0.00	0.00	1,503.79
6040110	CHEMICALS - OTHER	0.00	80,796.20	0.00	80,796.20
6060100	DYED LIQUID FUELS	88,244.73	148,202.26	0.00	236,446.99
6060130	GASEOUS FUELS	0.00	50,709.27	0.00	50,709.27
6080100	DISPOSAL - SOLIDS	66,393.01	5,285.42	0.00	71,678.43
6080110	DISP-SALTWATER & OTH	0.00	13,485.00	0.00	13,485.00
6080115	DISP VIA PIPELINE SW	0.00	145,814.40	0.00	145,814.40
6090100	FLUIDS - WATER	21,949.62	97,419.92	0.00	119,369.54
6090120	RECYC TREAT&PROC-H20	0.00	117,266.32	0.00	117,266.32
6100100	PERMIT SURVEY&TITLE	10,000.00	0.00	0.00	10,000.00
6100110	RIGHT OF WAY	4,500.00	0.00	0.00	4,500.00
6110120	ROAD&SITE PREP M&S	36,166.67	0.00	0.00	36,166.67
6110130	ROAD&SITE PREP SVC	72,333.33	40,635.62	0.00	112,968.95
6120100	I & C SERVICES	0.00	103,587.50	0.00	103,587.50
6130170	COMM SVCS - WAN	754.71	0.00	0.00	754.71
6130360	RTOC - ENGINEERING	0.00	2,261.79	0.00	2,261.79
6130370	RTOC - GEOSTEERING	6,032.84	0.00	0.00	6,032.84
6140160	ENV-SERVICES	1,000.00	0.00	0.00	1,000.00
6150100	CH LOG PERFRTG&WL SV	9,148.67	205,796.35	0.00	214,945.02
6160100	MATERIALS & SUPPLIES	12,686.43	0.00	0.00	12,686.43
6170100	PULLING&SWABBING SVC	0.00	13,500.00	0.00	13,500.00
6170110	SNUBBG&COIL TUBG SVC	0.00	107,822.47	0.00	107,822.47
6190100	TRCKG&HL-SOLID&FLUID	25,748.56	0.00	0.00	25,748.56
6190110	TRUCKING&HAUL OF EQP	32,304.42	41,989.58	0.00	74,294.00
6200130	CONSLT & PROJECT SVC	83,943.42	64,768.19	0.00	148,711.61
6230120	SAFETY SERVICES	24,775.13	1,892.71	0.00	26,667.84
6300270	SOLIDS CONTROL SRVCS	53,385.09	0.00	0.00	53,385.09
6310120	STIMULATION SERVICES	0.00	596,831.76	0.00	596,831.76
6310190	PROPPANT PURCHASE	0.00	471,034.39	0.00	471,034.39
6310200	CASING & TUBULAR SVC	79,718.23	0.00	0.00	79,718.23
6310250	CEMENTING SERVICES	175,000.00	0.00	0.00	175,000.00
6310280	DAYWORK COSTS	592,000.00	0.00	0.00	592,000.00
6310300	DIRECTIONAL SERVICES	185,311.85	0.00	0.00	185,311.85
6310310	DRILL BITS	60,514.89	0.00	0.00	60,514.89
6310330	DRILL&COMP FLUID&SVC	240,971.21	16,701.91	0.00	257,673.12
6310370	MOB & DEMOBILIZATION	45,000.00	0.00	0.00	45,000.00
6310380	OPEN HOLE EVALUATION	14,795.42	0.00	0.00	14,795.42
6310480	TSTNG-WELL, PL & OTH	0.00	131,844.62	0.00	131,844.62
6310600	MISC PUMPING SERVICE	0.00	27,283.30	0.00	27,283.30
6320100	EQPMNT SVC-SRF RNTL	105,813.06	212,497.10	0.00	318,310.16
6320110	EQUIP SVC - DOWNHOLE	63,935.73	32,544.94	0.00	96,480.67
6320160	WELDING SERVICES	2,661.07	0.00	0.00	2,661.07
6320190	WATER TRANSFER	0.00	68,662.28	0.00	68,662.28
6350100	CONSTRUCTION SVC	0.00	181,074.59	0.00	181,074.59



Authorization for Expenditure

AFE # XX-155672.01

Well Name: THOROUGHBRED 10-3 FED COM 121H

Cost Center Number: 1094760001 Legal Description: SEC 10 & 3-26S-31E

TOTAL ESTIMATED COST

Revision:

AFE Date: State: 2/22/2024 NM

State: NM County/Parish: EDDY

Code	Intangible Description	Drilling Costs	Completion Costs	Dry Hole Costs	Total Costs
	LEGAL FEES	1,000.00	0.00	0.00	1,000.00
6550100	MISCS COSTS & SERVS	0.00	9,124.85	0.00	9,124.85
6550110	MISCELLANEOUS SVC	32,251.92	0.00	0.00	32,251.92
6550120	OTHER ROUSTABOUT SER	0.00	5,000.00	0.00	5,000.00
6630110	CAPITAL OVERHEAD	6,626.59	41,453.77	0.00	48,080.36
6740340	TAXES OTHER	0.00	33,558.68	0.00	33,558.68
	Total Intangibles	2,156,470.39	3,068,845.19	0.00	5,225,315.58

Code	Tangible Description	Drilling Costs	Completion Costs	Dry Hole Costs	Total Costs
6060180	ELEC & PWRLINE EQUIP	0.00	41,666.67	0.00	41,666.67
6120110	I&C EQUIPMENT	0.00	131,241.43	0.00	131,241.43
6120120	MEASUREMENT EQUIP	0.00	72,053.20	0.00	72,053.20
6150110	LOG PERFORATG&WL EQP	0.00	11,250.00	0.00	11,250.00
6300150	SEPARATOR EQUIPMENT	0.00	378,684.78	0.00	378,684.78
6300220	STORAGE VESSEL&TANKS	0.00	64,610.00	0.00	64,610.00
6300230	PUMPS - SURFACE	0.00	9,896.67	0.00	9,896.67
6310130	ARTIFICIAL LIFT EQP	0.00	30,000.00	0.00	30,000.00
6310150	CASG-COND&DRIVE PIPE	25,000.00	0.00	0.00	25,000.00
6310420	TUBING & COMPONENTS	0.00	91,902.75	0.00	91,902.75
6310460	WELLHEAD EQUIPMENT	50,235.36	169,323.93	0.00	219,559.29
6310530	SURFACE CASING	45,420.00	0.00	0.00	45,420.00
6310540	INTERMEDIATE CASING	357,052.00	0.00	0.00	357,052.00
6310550	PRODUCTION CASING	495,600.00	0.00	0.00	495,600.00
6310580	CASING COMPONENTS	26,370.17	0.00	0.00	26,370.17
6330100	PIPE,FIT,FLANG,CPLNG	0.00	310,880.73	0.00	310,880.73
	Total Tangibles	999,677.53	1,311,510.16	0.00	2,311,187.69

WORKING INTEREST OWNER APPROVA	NL		

4,380,355.35

0.00

7,536,503.27

3,156,147.92

Company Name: Signature: Print Name: Title: Date: Email:

Note: Please include/attach well requirement data with ballot.



Authorization for Expenditure

AFE # XX-155673.01

Well Name: THOROUGHBRED 10-3 FED COM 521H

Cost Center Number: 1094760101 Legal Description: SEC 10 & 3-26S-31E

Revision:

AFE Date: State: County/Parish:

2/22/2024 NM

EDDY

Explanation and Justification:

DRILL AND COMPLETE FOR THE THOROUGHBRED 10-3 FED COM 521H WELL.

Code	Intangible Description	Drilling Costs	Completion Costs	Dry Hole Costs	Total Costs
6040110	CHEMICALS - OTHER	0.00	92,364.90	0.00	92,364.90
6060100	DYED LIQUID FUELS	35,967.50	167,266.53	0.00	203,234.03
6060130	GASEOUS FUELS	0.00	57,502.54	0.00	57,502.54
6080100	DISPOSAL - SOLIDS	28,774.00	5,285.42	0.00	34,059.42
6080110	DISP-SALTWATER & OTH	0.00	13,485.00	0.00	13,485.00
	DISP VIA PIPELINE SW	0.00	149,400.00	0.00	149,400.00
	FLUIDS - WATER	4,795.67	111,365.16	0.00	116,160.83
	RECYC TREAT&PROC-H20	0.00	134,255.65	0.00	134,255.65
6100100	PERMIT SURVEY&TITLE	10,000.00	0.00	0.00	10,000.00
6100110	RIGHT OF WAY	4,500.00	0.00	0.00	4,500.00
6110120	ROAD&SITE PREP M&S	44,500.00	0.00	0.00	44,500.00
6110130	ROAD&SITE PREP SVC	89,000.00	40,635.62	0.00	129,635.62
	I & C SERVICES	0.00	103,587.50	0.00	103,587.50
6130170	COMM SVCS - WAN	4,316.10	0.00	0.00	4,316.10
6130360	RTOC - ENGINEERING	0.00	2,618.56	0.00	2,618.56
6140160	ENV-SERVICES	1,000.00	0.00	0.00	1,000.00
	CH LOG PERFRTG&WL SV	0.00	248,051.09	0.00	248,051.09
	MATERIALS & SUPPLIES	3,836.53	0.00	0.00	3,836.53
	PULLING&SWABBING SVC	0.00	6,750.00	0.00	6,750.00
	SNUBBG&COIL TUBG SVC	0.00	107,822.47	0.00	107,822.47
	TRCKG&HL-SOLID&FLUID	21,580.50	0.00	0.00	21,580.50
	TRUCKING&HAUL OF EQP	23,498.77	41,989.58	0.00	65,488.35
	CONSLT & PROJECT SVC	35,967.50	65,746.03	0.00	101,713.53
	SAFETY SERVICES	6,234.37	2,107.89	0.00	8,342.26
6300270	SOLIDS CONTROL SRVCS	32,130.97	0.00	0.00	32,130.97
6310120	STIMULATION SERVICES	0.00	679,634.76	0.00	679,634.76
6310190	PROPPANT PURCHASE	0.00	475,118.81	0.00	475,118.81
6310200	CASING & TUBULAR SVC	21,580.50	0.00	0.00	21,580.50
6310250	CEMENTING SERVICES	120,000.00	0.00	0.00	120,000.00
6310280	DAYWORK COSTS	542,500.00	0.00	0.00	542,500.00
6310300	DIRECTIONAL SERVICES	58,027.57	0.00	0.00	58,027.57
6310310	DRILL BITS	25,896.60	0.00	0.00	25,896.60
6310330	DRILL&COMP FLUID&SVC	45,558.84	16,701.91	0.00	62,260.75
6310370	MOB & DEMOBILIZATION	45,000.00	0.00	0.00	45,000.00
6310380	OPEN HOLE EVALUATION	7,193.50	0.00	0.00	7,193.50
6310480	TSTNG-WELL, PL & OTH	0.00	131,844.62	0.00	131,844.62
6310600	MISC PUMPING SERVICE	0.00	31,586.94	0.00	31,586.94
6320100	EQPMNT SVC-SRF RNTL	71,935.01	200,701.99	0.00	272,637.00
6320110	EQUIP SVC - DOWNHOLE	23,978.34	32,544.94	0.00	56,523.28
6320190	WATER TRANSFER	0.00	77,054.37	0.00	77,054.37
6350100	CONSTRUCTION SVC	0.00	181,074.59	0.00	181,074.59
6520100	LEGAL FEES	1,000.00	0.00	0.00	1,000.00
	MISCS COSTS & SERVS	0.00	7,640.30	0.00	7,640.30
	MISCELLANEOUS SVC	14,387.00	0.00	0.00	14,387.00



AFE # XX-155673.01

Well Name: THOROUGHBRED 10-3 FED COM 521H

Cost Center Number: 1094760101 Legal Description: SEC 10 & 3-26S-31E

TOTAL ESTIMATED COST

Revision:

AFE Date: State: 2/22/2024 NM

County/Parish: EDDY

Code	Intangible Description	Drilling Costs	Completion Costs	Dry Hole Costs	Total Costs
6550120	OTHER ROUSTABOUT SER	0.00	5,000.00	0.00	5,000.00
6630110	CAPITAL OVERHEAD	0.00	41,360.98	0.00	41,360.98
6740340	TAXES OTHER	0.00	31,992.36	0.00	31,992.36
	Total Intangibles	1,323,159.27	3,262,490.51	0.00	4,585,649.78

	Tangible	Drilling	Completion	Dry Hole	Total
Code	Description	Costs	Costs	Costs	Costs
6060180	ELEC & PWRLINE EQUIP	0.00	41,666.67	0.00	41,666.67
6120110	I&C EQUIPMENT	0.00	131,241.43	0.00	131,241.43
6120120	MEASUREMENT EQUIP	0.00	72,053.20	0.00	72,053.20
6150110	LOG PERFORATG&WL EQP	0.00	11,250.00	0.00	11,250.00
6300150	SEPARATOR EQUIPMENT	0.00	378,684.78	0.00	378,684.78
6300220	STORAGE VESSEL&TANKS	0.00	64,610.00	0.00	64,610.00
6300230	PUMPS - SURFACE	0.00	9,896.67	0.00	9,896.67
6310130	ARTIFICIAL LIFT EQP	0.00	30,000.00	0.00	30,000.00
6310150	CASG-COND&DRIVE PIPE	25,000.00	0.00	0.00	25,000.00
6310420	TUBING & COMPONENTS	0.00	85,602.75	0.00	85,602.75
6310460	WELLHEAD EQUIPMENT	52,000.00	169,323.93	0.00	221,323.93
6310530	SURFACE CASING	92,666.20	0.00	0.00	92,666.20
6310540	INTERMEDIATE CASING	676,360.00	0.00	0.00	676,360.00
6310550	PRODUCTION CASING	760,000.00	0.00	0.00	760,000.00
6310580	CASING COMPONENTS	43,161.00	0.00	0.00	43,161.00
6330100	PIPE,FIT,FLANG,CPLNG	0.00	310,880.73	0.00	310,880.73
	Total Tangibles	1,649,187.20	1,305,210.16	0.00	2,954,397.36

WORKING INTEREST OWNER APPROVAL		
Company Name:		
Signature:	Print Name:	
Fitle:		
Date:		
Email:		

2,972,346.47

4,567,700.67

0.00

7,540,047.14

Note: Please include/attach well requirement data with ballot.



AFE # XX-155671.01

Well Name: THOROUGHBRED 10-3 FED COM 522H

Cost Center Number: 1094759001 Legal Description: SEC 10 & 3-26S-31E

Revision:

AFE Date: State: County/Parish: 2/22/2024 NM

EDDY

Explanation and Justification:

DRILL AND COMPLETE FOR THE THOROUGHBRED 10-3 FED COM 522H WELL.

Code	Intangible Description	Drilling Costs	Completion Costs	Dry Hole Costs	Total Costs
6040110	CHEMICALS - OTHER	0.00	92,364.90	0.00	92,364.90
6060100	DYED LIQUID FUELS	35,967.50	167,266.53	0.00	203,234.03
	GASEOUS FUELS	0.00	57,502.54	0.00	57,502.54
	DISPOSAL - SOLIDS	28,774.00	5,285.42	0.00	34,059.42
6080110	DISP-SALTWATER & OTH	0.00	13,485.00	0.00	13,485.00
	DISP VIA PIPELINE SW	0.00	149,400.00	0.00	149,400.00
	FLUIDS - WATER	4,795.67	111,365.16	0.00	116,160.83
	RECYC TREAT&PROC-H20	0.00	134,255.65	0.00	134,255.65
	PERMIT SURVEY&TITLE	10,000.00	0.00	0.00	10,000.00
6100110	RIGHT OF WAY	4,500.00	0.00	0.00	4,500.00
6110120	ROAD&SITE PREP M&S	44,500.00	0.00	0.00	44,500.00
6110130	ROAD&SITE PREP SVC	89,000.00	40,635.62	0.00	129,635.62
6120100	& C SERVICES	0.00	103,587.50	0.00	103,587.50
6130170	COMM SVCS - WAN	4,316.10	0.00	0.00	4,316.10
6130360	RTOC - ENGINEERING	0.00	2,618.56	0.00	2,618.56
6140160	ENV-SERVICES	1,000.00	0.00	0.00	1,000.00
6150100	CH LOG PERFRTG&WL SV	0.00	248,051.09	0.00	248,051.09
6160100	MATERIALS & SUPPLIES	3,836.53	0.00	0.00	3,836.53
6170100	PULLING&SWABBING SVC	0.00	6,750.00	0.00	6,750.00
6170110	SNUBBG&COIL TUBG SVC	0.00	107,822.47	0.00	107,822.47
6190100	TRCKG&HL-SOLID&FLUID	21,580.50	0.00	0.00	21,580.50
6190110	TRUCKING&HAUL OF EQP	23,498.77	41,989.58	0.00	65,488.35
6200130	CONSLT & PROJECT SVC	35,967.50	65,746.03	0.00	101,713.53
6230120	SAFETY SERVICES	6,234.37	2,107.89	0.00	8,342.26
6300270	SOLIDS CONTROL SRVCS	32,130.97	0.00	0.00	32,130.97
6310120	STIMULATION SERVICES	0.00	679,634.76	0.00	679,634.76
6310190	PROPPANT PURCHASE	0.00	475,118.81	0.00	475,118.81
6310200	CASING & TUBULAR SVC	21,580.50	0.00	0.00	21,580.50
6310250	CEMENTING SERVICES	120,000.00	0.00	0.00	120,000.00
6310280	DAYWORK COSTS	542,500.00	0.00	0.00	542,500.00
6310300	DIRECTIONAL SERVICES	58,027.57	0.00	0.00	58,027.57
6310310	DRILL BITS	25,896.60	0.00	0.00	25,896.60
6310330	DRILL&COMP FLUID&SVC	45,558.84	16,701.91	0.00	62,260.75
6310370	MOB & DEMOBILIZATION	450,000.00	0.00	0.00	450,000.00
6310380	OPEN HOLE EVALUATION	7,193.50	0.00	0.00	7,193.50
6310480	TSTNG-WELL, PL & OTH	0.00	131,844.62	0.00	131,844.62
6310600	MISC PUMPING SERVICE	0.00	31,586.94	0.00	31,586.94
6320100	EQPMNT SVC-SRF RNTL	71,935.01	200,701.99	0.00	272,637.00
6320110	EQUIP SVC - DOWNHOLE	23,978.34	32,544.94	0.00	56,523.28
6320190	WATER TRANSFER	0.00	77,054.37	0.00	77,054.37
6350100	CONSTRUCTION SVC	0.00	181,074.59	0.00	181,074.59
6520100	LEGAL FEES	1,000.00	0.00	0.00	1,000.00
	MISCS COSTS & SERVS	0.00	7,640.30	0.00	7,640.30
6550110	MISCELLANEOUS SVC	14,387.00	0.00	0.00	14,387.00



AFE # XX-155671.01

Well Name: THOROUGHBRED 10-3 FED COM 522H

Cost Center Number: 1094759001 Legal Description: SEC 10 & 3-26S-31E

Revision:

AFE Date: State: 2/22/2024 NM

County/Parish: EDDY

Code	Intangible Description	Drilling Costs	Completion Costs	Dry Hole Costs	Total Costs
6550120	OTHER ROUSTABOUT SER	0.00	5,000.00	0.00	5,000.00
6630110	CAPITAL OVERHEAD	0.00	41,360.98	0.00	41,360.98
6740340	TAXES OTHER	0.00	31,992.36	0.00	31,992.36
	Total Intangibles	1,728,159.27	3,262,490.51	0.00	4,990,649.78

Code	Tangible Description	Drilling Costs	Completion Costs	Dry Hole Costs	Total Costs
	ELEC & PWRLINE EQUIP	0.00	41,666.67	0.00	41,666.67
6120110	I&C EQUIPMENT	0.00	131,241.43	0.00	131,241.43
6120120	MEASUREMENT EQUIP	0.00	72,053.20	0.00	72,053.20
6150110	LOG PERFORATG&WL EQP	0.00	11,250.00	0.00	11,250.00
6300150	SEPARATOR EQUIPMENT	0.00	378,684.78	0.00	378,684.78
6300220	STORAGE VESSEL&TANKS	0.00	64,610.00	0.00	64,610.00
6300230	PUMPS - SURFACE	0.00	9,896.67	0.00	9,896.67
6310130	ARTIFICIAL LIFT EQP	0.00	30,000.00	0.00	30,000.00
6310150	CASG-COND&DRIVE PIPE	25,000.00	0.00	0.00	25,000.00
6310420	TUBING & COMPONENTS	0.00	85,602.75	0.00	85,602.75
6310460	WELLHEAD EQUIPMENT	52,000.00	169,323.93	0.00	221,323.93
6310530	SURFACE CASING	92,666.20	0.00	0.00	92,666.20
6310540	INTERMEDIATE CASING	676,360.00	0.00	0.00	676,360.00
6310550	PRODUCTION CASING	760,000.00	0.00	0.00	760,000.00
6310580	CASING COMPONENTS	43,161.00	0.00	0.00	43,161.00
6330100	PIPE,FIT,FLANG,CPLNG	0.00	310,880.73	0.00	310,880.73
	Total Tangibles	1,649,187.20	1,305,210.16	0.00	2,954,397.36

TOTAL ESTIMATED COST	3,377,346.47	4,567,700.67	0.00	7,945,047.14
WORKING INTEREST OWNER APPR	OVAL			
Company Name:				
Signature:		Print Name:		
Title:				
Date:				

Note: Please include/attach well requirement data with ballot.

Email:



AFE # XX-155675.01

Well Name: THOROUGHBRED 10-3 FED 523H

Cost Center Number: 1094760201 Legal Description: SEC 10 & 3-26S-31E

Revision:

AFE Date: State: County/Parish:

2/22/2024 NM

EDDY

Explanation and Justification:

DRILL AND COMPLETE FOR THE THOROUGHBRED 10-3 FED COM 523H WELL.

Code	Intangible Description	Drilling Costs	Completion Costs	Dry Hole Costs	Total Costs
6010130	COMPANY LABOR-ADJ	2,020.94	0.00	0.00	2,020.94
6040110	CHEMICALS - OTHER	0.00	104,098.35	0.00	104,098.35
6060100	DYED LIQUID FUELS	118,591.75	209,125.46	0.00	327,717.21
6060130	GASEOUS FUELS	0.00	71,597.66	0.00	71,597.66
6080100	DISPOSAL - SOLIDS	89,225.31	5,285.42	0.00	94,510.73
6080110	DISP-SALTWATER & OTH	0.00	13,485.00	0.00	13,485.00
6080115	DISP VIA PIPELINE SW	0.00	74,700.00	0.00	74,700.00
6090100	FLUIDS - WATER	29,498.00	124,582.37	0.00	154,080.37
6090120	RECYC TREAT&PROC-H20	0.00	150,358.04	0.00	150,358.04
6100100	PERMIT SURVEY&TITLE	10,000.00	0.00	0.00	10,000.00
6100110	RIGHT OF WAY	4,500.00	0.00	0.00	4,500.00
6110120	ROAD&SITE PREP M&S	36,166.67	0.00	0.00	36,166.67
6110130	ROAD&SITE PREP SVC	72,333.33	40,635.62	0.00	112,968.95
	& C SERVICES	0.00	103,587.50	0.00	103,587.50
6130170	COMM SVCS - WAN	1,014.25	0.00	0.00	1,014.25
6130360	RTOC - ENGINEERING	0.00	2,967.29	0.00	2,967.29
	RTOC - GEOSTEERING	8,107.51	0.00	0.00	8,107.51
	ENV-SERVICES	1,000.00	0.00	0.00	1,000.00
	CH LOG PERFRTG&WL SV	12,294.87	249,142.23	0.00	261,437.10
	MATERIALS & SUPPLIES	17,049.24	0.00	0.00	17,049.24
	PULLING&SWABBING SVC	0.00	13,500.00	0.00	13,500.00
	SNUBBG&COIL TUBG SVC	0.00	107,822.47	0.00	107,822.47
	TRCKG&HL-SOLID&FLUID	34,603.38	0.00	0.00	34,603.38
6190110	TRUCKING&HAUL OF EQP	43,413.79	41,989.58	0.00	85,403.37
	CONSLT & PROJECT SVC	112,811.23	72,634.26	0.00	185,445.49
6230120	SAFETY SERVICES	33,295.19	2,318.22	0.00	35,613.41
6300270	SOLIDS CONTROL SRVCS	71,744.01	0.00	0.00	71,744.01
	STIMULATION SERVICES	0.00	760,572.18	0.00	760,572.18
	PROPPANT PURCHASE	0.00	583,326.13	0.00	583,326.13
	CASING & TUBULAR SVC	107,133.02	0.00	0.00	107,133.02
6310250	CEMENTING SERVICES	175,000.00	0.00	0.00	175,000.00
6310280	DAYWORK COSTS	555,000.00	0.00	0.00	555,000.00
6310300	DIRECTIONAL SERVICES	249,039.86	0.00	0.00	249,039.86
6310310	DRILL BITS	81,325.72	0.00	0.00	81,325.72
6310330	DRILL&COMP FLUID&SVC	323,840.25	16,701.91	0.00	340,542.16
6310370	MOB & DEMOBILIZATION	575,000.00	0.00	0.00	575,000.00
6310380	OPEN HOLE EVALUATION	19,883.50	0.00	0.00	19,883.50
6310480	TSTNG-WELL, PL & OTH	0.00	131,844.62	0.00	131,844.62
	MISC PUMPING SERVICE	0.00	35,793.61	0.00	35,793.61
	EQPMNT SVC-SRF RNTL	142,201.75	222,079.70	0.00	364,281.45
	EQUIP SVC - DOWNHOLE	85,922.98	32,544.94	0.00	118,467.92
	WELDING SERVICES	3,576.20	0.00	0.00	3,576.20
	WATER TRANSFER	0.00	85,257.38	0.00	85,257.38
6350100	CONSTRUCTION SVC	0.00	181,074.59	0.00	181,074.59
			,		,



AFE # XX-155675.01

Well Name: THOROUGHBRED 10-3 FED 523H

Cost Center Number: 1094760201 Legal Description: SEC 10 & 3-26S-31E

TOTAL ESTIMATED COST

Revision:

AFE Date: State: 2/22/2024 NM

State: NM County/Parish: EDDY

Code	Intangible Description	Drilling Costs	Completion Costs	Dry Hole Costs	Total Costs
6520100	LEGAL FEES	1,000.00	0.00	0.00	1,000.00
6550100	MISCS COSTS & SERVS	0.00	9,394.85	0.00	9,394.85
6550110	MISCELLANEOUS SVC	43,343.23	0.00	0.00	43,343.23
6550120	OTHER ROUSTABOUT SER	0.00	5,000.00	0.00	5,000.00
6630110	CAPITAL OVERHEAD	8,905.45	42,160.13	0.00	51,065.58
6740340	TAXES OTHER	0.00	30,287.82	0.00	30,287.82
	Total Intangibles	3,068,841.43	3,523,867.33	0.00	6,592,708.76

Code	Tangible Description	Drilling Costs	Completion Costs	Dry Hole Costs	Total Costs
6060180	ELEC & PWRLINE EQUIP	0.00	41,666.67	0.00	41,666.67
6120110	I&C EQUIPMENT	0.00	131,241.43	0.00	131,241.43
6120120	MEASUREMENT EQUIP	0.00	72,053.20	0.00	72,053.20
6150110	LOG PERFORATG&WL EQP	0.00	11,250.00	0.00	11,250.00
6300150	SEPARATOR EQUIPMENT	0.00	378,684.78	0.00	378,684.78
6300220	STORAGE VESSEL&TANKS	0.00	64,610.00	0.00	64,610.00
6300230	PUMPS - SURFACE	0.00	9,896.67	0.00	9,896.67
6310130	ARTIFICIAL LIFT EQP	0.00	30,000.00	0.00	30,000.00
6310150	CASG-COND&DRIVE PIPE	25,000.00	0.00	0.00	25,000.00
6310420	TUBING & COMPONENTS	0.00	97,302.75	0.00	97,302.75
6310460	WELLHEAD EQUIPMENT	42,500.00	180,523.93	0.00	223,023.93
6310530	SURFACE CASING	44,400.00	0.00	0.00	44,400.00
6310540	INTERMEDIATE CASING	473,800.00	0.00	0.00	473,800.00
6310550	PRODUCTION CASING	567,000.00	0.00	0.00	567,000.00
6310580	CASING COMPONENTS	35,438.77	0.00	0.00	35,438.77
6330100	PIPE,FIT,FLANG,CPLNG	0.00	310,880.73	0.00	310,880.73
	Total Tangibles	1,188,138.77	1,328,110.16	0.00	2,516,248.93

WORKING INTEREST OWNER APPROVAL	
Company Name:	
Signature:	Print Name:

4,851,977.49

0.00

9,108,957.69

4,256,980.20

Email:

Note: Please include/attach well requirement data with ballot.

Title:

Date:

Chronology of Contact with Non-Joined Working Interests

Chevron U.S.A. Inc.

- 2/22/2024 Mailed & E-mailed well proposals to Chevron U.S.A. Inc.
- 2/27/2024 E-mail discussions with Scott Sabrsula; Discussing proposals & providing timing estimates
- 2/27/2024 E-mail discussions with Sassan Mouri; Discussing proposals
- 2/28/2024 E-mail discussions with Sassan Mouri; Discussing proposals

XTO Energy

- 2/22/2024 Mailed & E-mailed well proposals to XTO Energy
- 2/26/2024 E-mail discussions with Matt Fletcher; Discussing proposals & providing timing estimates
- 2/29/2024 Held zoom meeting with XTO team; Discussing proposals
- 3/21/2024 E-mail discussions with Matt Fletcher; Discussing voluntary agreement
- 4/11/2024 E-mail discussions with Matt Fletcher; Discussing voluntary agreement
- 4/12/2024 E-mail discussions with Matt Fletcher; Discussing voluntary agreement
- 4/16/2024 E-mail discussions with Matt Fletcher; Discussing voluntary agreement
- 4/17/2024 E-mail discussions with Matt Fletcher; Discussing voluntary agreement

EXHIBIT A-4

TAB 3

Exhibit B: Self-Affirmed Statement of Keegan DePriest, Geologist

Exhibit B-1: Structure Map

Exhibit B-2: Stratigraphic Cross Section

Exhibit B-3: Gross Isochore Exhibit B-4: Gun Barrel View

STATE OF NEW MEXICO DEPARTMENT OF ENERGY, MINERALS AND NATURAL RESOURCES OIL CONSERVATION DIVISION

APPLICATION OF DEVON ENERGY PRODUCTION COMPANY, L.P., FOR COMPULSORY POOLING, EDDY COUNTY, NEW MEXICO

Case Nos. 24378

SELF-AFFIRMED STATEMENT OF KEEGAN DEPRIEST

- I, Keegan DePriest, being duly sworn on oath, state the following:
- 1. I am over the age of 18, and I have personal knowledge of the matters stated herein.
- 2. I am employed as a petroleum geologist for Devon Energy Production Company, L.P. ("[Devon]"), and I am familiar with the subject application and the geology involved.
- 3. I have testified previously by affidavit before the Oil Conservation Division ("Division") as an expert petroleum geologist; my credentials have been made a matter of record, and I have been qualified as an expert by the Division.
 - a. I have a Bachelor of Science Degree in Geology from Colorado Mesa
 University and a Master of Science Degree in Geology from Southern
 Illinois University.
 - b. I have worked on New Mexico Oil and Gas matters since October,2019.
- 4. This affidavit is submitted in connection with the filing by Devon of the above-referenced compulsory pooling application pursuant to 19.15.4.12.A(1) NMAC.

EXHIBIT B

- 5. **Exhibit B-1** is a structure map showing the depth (subsea) to the top of the Bone Spring, a marker that defines the top of the target interval for the proposed wells. Contour interval of 50°. The units being pooled are outlined by the red rectangle. The structure map shows that there is a regional down-dip to the east. Proposed wells are color coded as dashed arrows. I do not observe any faulting, pinchouts, or other geologic impediments to developing this targeted interval.
- 6. **Exhibit B-2** is a stratigraphic cross-section flattened on the Bone Spring. Each well in the cross-section contains a gamma ray, resistivity, and porosity log (porosity log not run on the Almost Texas Unit 1 at this depth). The cross-section demonstrates continuity and consistent thickness across the target zone. The well logs on the cross-section give a representative sample of the Avalon, 2nd Bone Spring Sand, and 3rd Bone Spring Lime. The landing zones are highlighted by the well numbers and color coded by landing.
- 7. Additional exhibits for the benefit of the Division's review include **Exhibit B-3**, gross thickness map from the top of Bone Spring to the top of the Wolfcamp, as well as **Exhibit B-4**. **Exhibit B-4** is a gun barrel representation of the unit and is color coded by landing.
 - 8. I conclude from the attached exhibits that:
 - a. The horizontal spacing and proration unit is justified from a geologic standpoint.
 - b. There are no structural impediments or faulting that will interfere with horizontal development.

- 10. The Exhibits to this Affidavit were prepared by me or compiled from Devon's company business records under my direct supervision.
- 11. The granting of this Application is in the interests of conservation, the prevention of waste and the drilling of unnecessary wells, and the protection of correlative rights.
 - 12. The foregoing is correct and complete to the best of my knowledge and belief.

[Signature page follows]

Signature page of Self-Affirmed Statement of Keegan DePriest:

I understand that this Self-Affirmed Statement will be used as written testimony before the Division in Case Nos. 24378 and affirm that my testimony herein is true and correct, to the best of my knowledge and belief and made under penalty of perjury under the laws of the State of New Mexico.

X Defit KEEGAN DEPRIEST

4/25/24

Date Signed

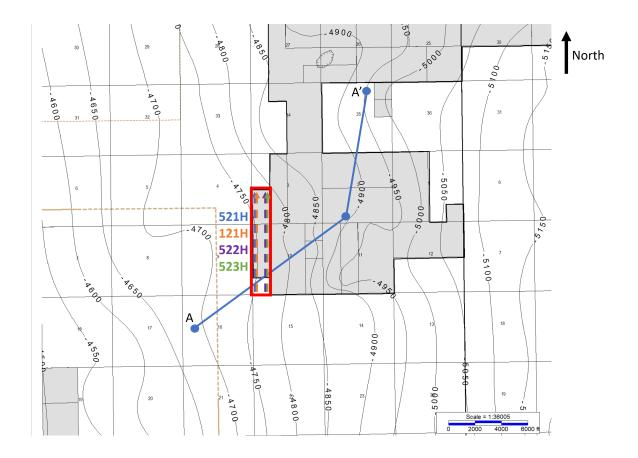


Exhibit B-1 is a structure map showing the depth (subsea) of the top of the Bone Spring, a marker that is representative of overall structure for the development.

EXHIBIT B-1

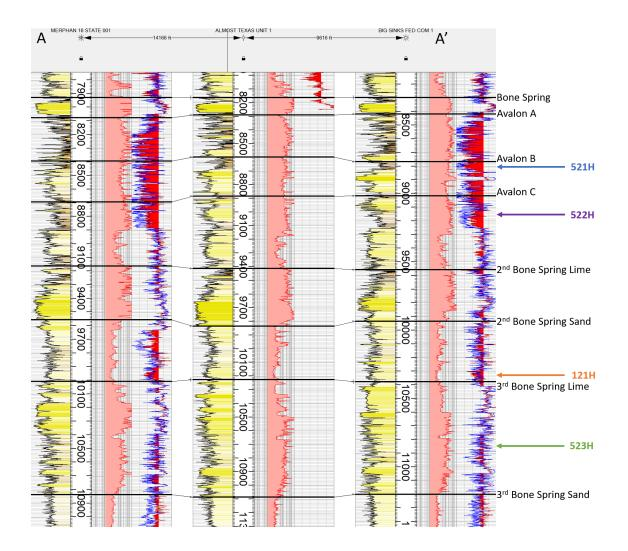


Exhibit B-2 Cross-section A to A'. Stratigraphic cross-section hung on top of Wolfcamp. Target interval indicated by well number.

EXHIBIT B-2

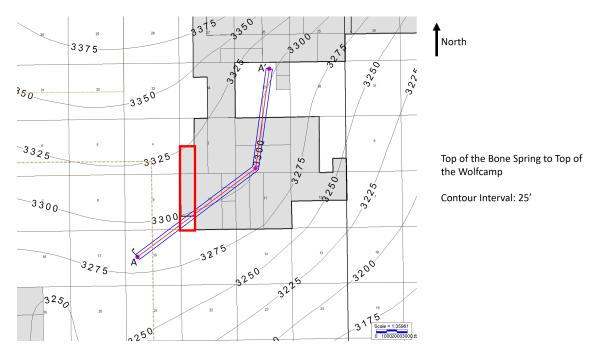


Exhibit B-3 is a gross thickness map from the top of Bone Spring to the top of the Wolfcamp with a 25' contour interval. Map demonstrates a general thickness increase in the Bone Spring increasing to the northwest and decreasing the southeast as it pertains to the map extents.

EXHIBIT B-3

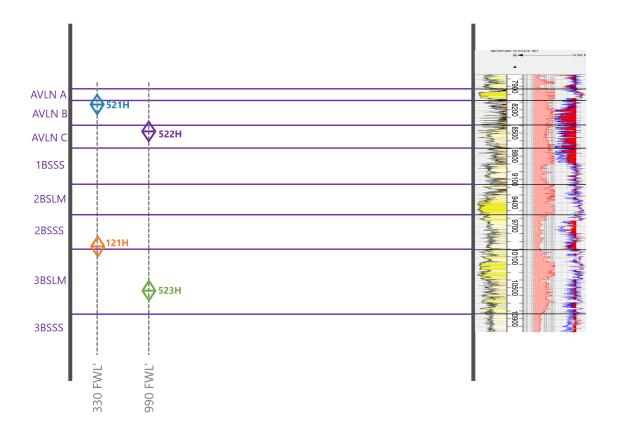


Exhibit B-4 is a gun barrel representation of the unit.



TAB 4

Exhibit C: Self-Affirmed Statement of Notice, Darin C. Savage

Exhibit C-1: Notice Letter Exhibit C-2: Mailing List

Exhibit C-3: Affidavits of Publication

STATE OF NEW MEXICO ENERGY, MINERALS AND NATURAL RESOURCES DEPARTMENT OIL CONSERVATION DIVISION

APPLICATION OF DEVON ENERGY PRODUCTION COMPANY, L.P., FOR COMPULSORY POOLING, EDDY COUNTY, NEW MEXICO

Case No. 24378

SELF-AFFIRMED STATEMENT OF NOTICE

- I, Darin C. Savage, attorney and authorized representative of Devon Energy Production Company, L.P. ("Devon"), the Applicant herein, state and affirm the following:
- 1. Notice of the applications and hearing in the above-reference case was timely sent by certified mail, return receipt requested, through the United States Postal Service on April 12, 2024, to all uncommitted interest owners sought to be pooled in this proceeding. *See* Exhibit C-2, attached hereto. Copies of notice letters and evidence of mailing to parties are attached hereto as Exhibits C-1 and C-2.
- 2. Notice was sent to the Carlsbad Current Argus, a newspaper of general circulation in Eddy County, New Mexico, and timely published in said newspaper on April 17, 2024. *See* Exhibit C-3.

Exhibit C Signature page of Self-Affirmed Statement of Darin C. Savage:

I understand that this Self-Affirmed Statement will be used as written testimony before the Division in Case No. 24378 and affirm that my testimony herein is true and correct, to the best of my knowledge and belief and made under penalty of perjury under the laws of the State of New Mexico.

Darin Savage

Date Signed

For the Pursuit of Energy

ABADIE I SCHILL PC

Colorado New Mexico
Louisiana Texas
Nebraska Kansas
Montana Wyoming
Oklahoma California
North Dakota

April 11, 2024

VIA CERTIFIED MAIL RETURN RECEIPT REQUESTED

TO: ALL INTEREST OWNERS SUBJECT TO POOLING PROCEEDINGS

Re: Application of Devon Energy Production Company, L.P., for

compulsory pooling, Eddy County, New Mexico

Thoroughbred 10-3 Fed Com 121H Well Thoroughbred 10-3 Fed Com 521H Well Thoroughbred 10-3 Fed Com 522H Well Thoroughbred 10-3 Fed Com 523H Well

Case No. 24378:

Dear Interest Owners:

This letter is to advise you that Devon Energy Production Company, L.P. ("Devon"), has filed the enclosed application, Case No. 24378, with the New Mexico Oil Conservation Division ("Division") for the compulsory pooling of a unit in the Bone Spring formation.

In Case No. 24378, Devon seeks to pool the Bone Spring formation, designated as an oil pool, from the base of Bone Spring Limestone at 8,217' to the base of the Bone Spring formation at 11,520', as calibrated to the log from the Poker Lake Unit #196 Well, underlying a standard 240-acre, more or less, spacing and proration unit comprised of the W/2 W/2 of Section 10 and the W/2 SW/4 of Section 3, all in Township 26 South, Range 31 East, NMPM, Eddy County, New Mexico. The proposed wells to be dedicated to the horizontal spacing unit are the above-referenced 121H, 521H, 522H and 523H Wells.

A hearing has been requested before the Division Examiner for the May 2024 docket, and the Division scheduled a hearing for May 2, 2024. The status of the hearing can be

abadieschill.com

214 McKenzie Street, Santa Fe, New Mexico, 87501

O: 970.385.4401 • F: 970.385.4901

EXHIBIT C-1 monitored through the Division's website. Division hearings will commence at 8:15 a.m., in Pecos Hall at the Oil Conservation Division's Santa Fe Offices located at 1220 South Saint Francis Drive, Santa Fe, New Mexico 87505. If so desired, you can attend the hearing in person at Pecos Hall or you can attend virtually through remote online access. For information about attending by remote access and reviewing the status of the case, you can visit the Division's website at: https://www.emnrd.nm.gov/ocd/hearing-info/ or call (505) 476-3441.

You are being notified as an interest owner (subject to title examination) and are not required to attend this hearing, but as an owner of an interest that may be affected by this application, you may appear and present testimony. Failure to appear at that time and become a party of record will preclude you from challenging the matter at a later date.

Parties appearing in cases are required by Division Rule 19.15.4.13.B NMAC to file a Prehearing Statement at least four business days in advance of a scheduled hearing, but in no event later than 5 p.m. mountain time on the Thursday preceding the scheduled hearing date. This statement must be filed at the Division's Santa Fe office at the above specified address and should include: The names of the parties and their attorneys; a concise statement of the case; the names of all witnesses the party will call to testify at the hearing; the approximate time the party will need to present its case; and identification of any procedural matters that are to be resolved prior to the hearing.

If you have any questions about this matter, please contact Ryan Cloer at (405) 228-2448 or at Ryan.Cloer@dvn.com.

Sincerely,

Darin C. Savage

Attorney for Devon Energy Production Company, L.P.

			Mailed Mailed Gener	Mail Activity Report - CertifiedPro.net Mailed from 4/12/2024 to 4/25/2024 User Name: abadieschill Generated: 4/25/2024 10:47:18 AM	ifiedPro.net o 4/25/2024 schill o-47:18 AM						
USPS Article Number	Reference Number Date Mailed	. Date Mailed	Name 1	Name 2	Address 1	City	State	Zip	FMB ID User Name	User ID Mailing Status	s Service Options
9314869904300119727007	4188.64 - 24378	04/12/2024	Bureau of Land Management		620 E. GREENEST.	CARLSBAD	ΣN	88220	264117 abadieschill	21902 Delivered	Return Receipt - Electronic, Certified Mail
9314869904300119727014	4188.64 - 24378	04/12/2024	Chevron USA Inc.	Attn: Scott Sabrsula 1400 Smith Street	1400 Smith Street	Houston	¥	77002	264117 abadieschill	21902 Delivered	Return Receipt - Electronic, Certified Mail
9314869904300119727021	4188.64 - 24378	04/12/2024	XTO Delaware Basin, LLC		22777 Springwoods Village Pkwy	cwy Spring	¥	77389	264117 abadieschill	21902 Delivered	Return Receipt - Electronic, Certified Mail
9314869904300119727038	4188.64 - 24378	04/12/2024	XTO Holdings, LLC		22777 Springwoods Village Pkwy	cwy Spring	¥	77389	264117 abadieschill	21902 Delivered	Return Receipt - Electronic, Certified Mail
9314869904300119727045	4188.64 - 24378	04/12/2024	ConocoPhillips Company	Attn: OBO Land	600 West Illinois Ave.	Midland	¥	79701	264117 abadieschill	21902 Delivered	Return Receipt - Electronic, Certified Mail
9314869904300119727052	4188.64 - 24378	04/12/2024	LMBI I BPEOR NM, LLC		201 Main St., Suite 3100	Fort Worth	¥	76102	264117 abadieschill	21902 Delivered	Return Receipt - Electronic, Certified Mail
9314869904300119727069	4188.64 - 24378	04/12/2024	LMBI II BPEOR NM, LLC		201 Main St., Suite 3100	Fort Worth	¥	76102	264117 abadieschill	21902 Delivered	Return Receipt - Electronic, Certified Mail
9314869904300119727076	4188.64 - 24378	04/12/2024	Keystone (RMB) BPEOR NM, LLC		201 Main St., Suite 3100	Fort Worth	¥	76102	264117 abadieschill	21902 Delivered	Return Receipt - Electronic, Certified Mail
9314869904300119727106	4188.64 - 24378	04/12/2024	SRBI I BPEOR NM, LLC		201 Main St., Suite 3100	Fort Worth	¥	76102	264117 abadieschill	21902 Delivered	Return Receipt - Electronic, Certified Mail
9314869904300119727113	4188.64 - 24378	04/12/2024	SRBI II BPEOR NM, LLC		201 Main St., Suite 3100	Fort Worth	¥	76102	264117 abadieschill	21902 Delivered	Return Receipt - Electronic, Certified Mail
9314869904300119727120	4188.64 - 24378	04/12/2024	CTV-LMB I BPEOR NM, LLC		201 Main St., Suite 3100	Fort Worth	¥	76102	264117 abadieschill	21902 Delivered	Return Receipt - Electronic, Certified Mail
9314869904300119727137	4188.64 - 24378	04/12/2024	CTV-LMB II BPEOR NM, LLC		201 Main St., Suite 3100	Fort Worth	¥	76102	264117 abadieschill	21902 Delivered	Return Receipt - Electronic, Certified Mail
9314869904300119727144	4188.64 - 24378	04/12/2024	CTV-CTAM BPEOR NM, LLC		201 Main St., Suite 3100	Fort Worth	¥	76102	264117 abadieschill	21902 Delivered	Return Receipt - Electronic, Certified Mail
9314869904300119727151	4188.64 - 24378	04/12/2024	CTV-SRB I BPEOR NM, LLC		201 Main St., Suite 3100	Fort Worth	¥	76102	264117 abadieschill	21902 Delivered	Return Receipt - Electronic, Certified Mail
9314869904300119727168	4188.64 - 24378	04/12/2024	CTV-SRB II BPEOR NM, LLC		201 Main St., Suite 3100	Fort Worth	¥	76102	264117 abadieschill	21902 Delivered	Return Receipt - Electronic, Certified Mail
9314869904300119727083	4188.64 - 24378	04/14/2024	Keystone (CTAM) BPEOR NM, LLC		201 Main St., Suite 3100	Fort Worth	¥	76102	264117 abadieschill	21902 Delivered	Return Receipt - Electronic, Certified Mail
9314869904300119727090	4188.64 - 24378	04/14/2024	Thru Line BPEOR NM, LLC		201 Main St., Suite 3100	Fort Worth	¥	76102	264117 abadieschill	21902 Delivered	Return Receipt - Electronic, Certified Mail

Exhibit C-2

Recipient:

Bureau of Land Management 620 E. GREENE ST. CARLSBAD, NM 88220

Sender:

Abadie & Schill PC

555 Rivergate Lane, Ste. B4-180

Durango, CO 81301

Transaction created by: abadieschill User ID: 21902 Firm Mailing Book ID: 264117 Batch ID: 282217

Date Created: 04/11/2024 2:14 PM

Date Mailed: 04/11/2024

 Date Mail Delivered:
 04/16/2024 1:57 PM

 USPS Article Number:
 9314869904300119727007

Return Receipt Article Number: Not Applicable

Service Options: Return Receipt - Electronic

Certified Mail Certified

Mail Service: Certified Reference #: 4188.64 - 24378

Postage: \$1.39 Certified Mail Fees: \$6.72 Status: Delivered

Event Description	Event Date	Details
Mailbook Generated	04-11-2024 02:17 PM	[WALZ] - Firm Mailing Book 264117 generated by abadieschill
USPS® Certified Mail	04-11-2024 05:40 PM	[USPS] - PRESHIPMENT INFO SENT USPS AWAITS ITEM at DURANGO,CO
USPS® Certified Mail	04-12-2024 11:05 PM	[USPS] - ORIGIN ACCEPTANCE at DURANGO,CO
USPS® Certified Mail	04-13-2024 12:20 AM	[USPS] - PROCESSED THROUGH USPS FACILITY at ALBUQUERQUE,NM
USPS® Certified Mail	04-13-2024 02:10 AM	[USPS] - DEPARTED USPS REGIONAL FACILITY at ALBUQUERQUE,NM
USPS® Certified Mail	04-13-2024 04:32 AM	[USPS] - PROCESSED THROUGH USPS FACILITY at ALBUQUERQUE,NM
USPS® Certified Mail	04-15-2024 06:30 PM	[USPS] - PROCESSED THROUGH USPS FACILITY at LUBBOCK TX DISTRIBUTION CENTER
USPS® Certified Mail	04-15-2024 07:49 PM	[USPS] - PROCESSED THROUGH USPS FACILITY at LUBBOCK TX DISTRIBUTION CENTER
USPS® Certified Mail	04-16-2024 05:23 AM	[USPS] - DEPARTED USPS REGIONAL FACILITY at LUBBOCK TX DISTRIBUTION CENTER
USPS® Certified Mail	04-16-2024 01:57 PM	[USPS] - CERTIFIED MAIL DELIVERED LEFT WITH INDIVIDUAL at CARLSBAD,NM

Recipient:

XTO Delaware Basin, LLC 22777 Springwoods Village Pkwy Spring, TX 77389

Sender:

Abadie & Schill PC

555 Rivergate Lane, Ste. B4-180

Durango, CO 81301

Transaction created by: abadieschill User ID: 21902 Firm Mailing Book ID: 264117 Batch ID: 282217

Date Created: 04/11/2024 2:14 PM

Date Mailed: 04/11/2024

 Date Mail Delivered:
 04/15/2024 11:08 AM

 USPS Article Number:
 9314869904300119727021

Return Receipt Article Number: Not Applicable

Service Options: Return Receipt - Electronic

Mail Service: Certified Mail
Reference #: 4188.64 - 24378

Postage: \$1.39 Certified Mail Fees: \$6.72 Status: Delivered

Event Description	Event Date	Details
Mailbook Generated	04-11-2024 02:17 PM	[WALZ] - Firm Mailing Book 264117 generated by abadieschill
USPS® Certified Mail	04-11-2024 05:40 PM	[USPS] - PRESHIPMENT INFO SENT USPS AWAITS ITEM at DURANGO,CO
USPS® Certified Mail	04-12-2024 11:05 PM	[USPS] - ORIGIN ACCEPTANCE at DURANGO,CO
USPS® Certified Mail	04-13-2024 12:20 AM	[USPS] - PROCESSED THROUGH USPS FACILITY at ALBUQUERQUE,NM
USPS® Certified Mail	04-13-2024 02:10 AM	[USPS] - DEPARTED USPS REGIONAL FACILITY at ALBUQUERQUE,NM
USPS® Certified Mail	04-14-2024 10:48 AM	[USPS] - PROCESSED THROUGH USPS FACILITY at NORTH HOUSTON TX DISTRIBUTION C
USPS® Certified Mail	04-14-2024 08:35 PM	[USPS] - PROCESSED THROUGH USPS FACILITY at NORTH HOUSTON TX DISTRIBUTION C
USPS® Certified Mail	04-15-2024 11:08 AM	[USPS] - CERTIFIED MAIL DELIVERED LEFT WITH INDIVIDUAL at SPRING,TX

Recipient:

XTO Holdings, LLC

22777 Springwoods Village Pkwy

Spring, TX 77389

Sender:

Abadie & Schill PC

555 Rivergate Lane, Ste. B4-180

Durango, CO 81301

Transaction created by: abadieschill User ID: 21902 Firm Mailing Book ID: 264117 Batch ID: 282217

Date Created: 04/11/2024 2:14 PM

Date Mailed: 04/11/2024

 Date Mail Delivered:
 04/15/2024 11:08 AM

 USPS Article Number:
 9314869904300119727038

Return Receipt Article Number: Not Applicable

Service Options: Return Receipt - Electronic

Mail Service: Certified Mail
Reference #: 4188.64 - 24378

Postage: \$1.39 Certified Mail Fees: \$6.72 Status: Delivered

Event Description	Event Date	Details
Mailbook Generated	04-11-2024 02:17 PM	[WALZ] - Firm Mailing Book 264117 generated by abadieschill
USPS® Certified Mail	04-11-2024 05:40 PM	[USPS] - PRESHIPMENT INFO SENT USPS AWAITS ITEM at DURANGO,CO
USPS® Certified Mail	04-12-2024 11:05 PM	[USPS] - ORIGIN ACCEPTANCE at DURANGO,CO
USPS® Certified Mail	04-13-2024 12:20 AM	[USPS] - PROCESSED THROUGH USPS FACILITY at ALBUQUERQUE,NM
USPS® Certified Mail	04-13-2024 02:10 AM	[USPS] - DEPARTED USPS REGIONAL FACILITY at ALBUQUERQUE,NM
USPS® Certified Mail	04-14-2024 10:48 AM	[USPS] - PROCESSED THROUGH USPS FACILITY at NORTH HOUSTON TX DISTRIBUTION C
USPS® Certified Mail	04-14-2024 08:35 PM	[USPS] - PROCESSED THROUGH USPS FACILITY at NORTH HOUSTON TX DISTRIBUTION C
USPS® Certified Mail	04-15-2024 11:08 AM	[USPS] - CERTIFIED MAIL DELIVERED LEFT WITH INDIVIDUAL at SPRING,TX

Recipient:

LMBI I BPEOR NM, LLC 201 Main St., Suite 3100 Fort Worth, TX 76102

Sender:

Abadie & Schill PC

555 Rivergate Lane, Ste. B4-180

Durango, CO 81301

Transaction created by: abadieschill User ID: 21902 Firm Mailing Book ID: 264117 Batch ID: 282217

Date Created: 04/11/2024 2:14 PM

Date Mailed: 04/11/2024

 Date Mail Delivered:
 04/15/2024 11:08 AM

 USPS Article Number:
 9314869904300119727052

Return Receipt Article Number: Not Applicable

Service Options: Return Receipt - Electronic

Mail Service: Certified Mail
Reference #: 4188.64 - 24378

Postage: \$1.39 Certified Mail Fees: \$6.72 Status: Delivered

Event Description	Event Date	Details
Mailbook Generated	04-11-2024 02:17 PM	[WALZ] - Firm Mailing Book 264117 generated by abadieschill
USPS® Certified Mail	04-11-2024 05:40 PM	[USPS] - PRESHIPMENT INFO SENT USPS AWAITS ITEM at DURANGO,CO
USPS® Certified Mail	04-12-2024 11:05 PM	[USPS] - ORIGIN ACCEPTANCE at DURANGO,CO
USPS® Certified Mail	04-13-2024 12:20 AM	[USPS] - PROCESSED THROUGH USPS FACILITY at ALBUQUERQUE,NM
USPS® Certified Mail	04-13-2024 02:10 AM	[USPS] - DEPARTED USPS REGIONAL FACILITY at ALBUQUERQUE,NM
USPS® Certified Mail	04-14-2024 10:07 AM	[USPS] - PROCESSED THROUGH USPS FACILITY at FORT WORTH TX DISTRIBUTION CENT
USPS® Certified Mail	04-15-2024 02:47 AM	[USPS] - PROCESSED THROUGH USPS FACILITY at FORT WORTH TX DISTRIBUTION CENT
USPS® Certified Mail	04-15-2024 11:08 AM	[USPS] - CERTIFIED MAIL DELIVERED FRONT DESKRECEPTIONMAIL ROOM at FORT
		WORTH,TX

Recipient:

LMBI II BPEOR NM, LLC 201 Main St., Suite 3100 Fort Worth, TX 76102

Sender:

Abadie & Schill PC

555 Rivergate Lane, Ste. B4-180

Durango, CO 81301

Transaction created by: abadieschill User ID: 21902
Firm Mailing Book ID: 264117
Batch ID: 282217

Date Created: 04/11/2024 2:14 PM

Date Mailed: 04/11/2024

 Date Mail Delivered:
 04/15/2024 11:08 AM

 USPS Article Number:
 9314869904300119727069

Return Receipt Article Number: Not Applicable

Service Options: Return Receipt - Electronic

Mail Service: Certified Mail
Reference #: 4188.64 - 24378

Postage: \$1.39 Certified Mail Fees: \$6.72 Status: Delivered

Event Description	Event Date	Details
Mailbook Generated	04-11-2024 02:17 PM	[WALZ] - Firm Mailing Book 264117 generated by abadieschill
USPS® Certified Mail	04-11-2024 05:40 PM	[USPS] - PRESHIPMENT INFO SENT USPS AWAITS ITEM at DURANGO,CO
USPS® Certified Mail	04-12-2024 11:05 PM	[USPS] - ORIGIN ACCEPTANCE at DURANGO,CO
USPS® Certified Mail	04-13-2024 12:20 AM	[USPS] - PROCESSED THROUGH USPS FACILITY at ALBUQUERQUE,NM
USPS® Certified Mail	04-13-2024 02:10 AM	[USPS] - DEPARTED USPS REGIONAL FACILITY at ALBUQUERQUE,NM
USPS® Certified Mail	04-14-2024 10:07 AM	[USPS] - PROCESSED THROUGH USPS FACILITY at FORT WORTH TX DISTRIBUTION CENT
USPS® Certified Mail	04-15-2024 02:47 AM	[USPS] - PROCESSED THROUGH USPS FACILITY at FORT WORTH TX DISTRIBUTION CENT
USPS® Certified Mail	04-15-2024 11:08 AM	[USPS] - CERTIFIED MAIL DELIVERED FRONT DESKRECEPTIONMAIL ROOM at FORT
		WORTH,TX

Recipient:

Keystone (RMB) BPEOR NM, LLC 201 Main St., Suite 3100 Fort Worth, TX 76102

Sender:

Abadie & Schill PC

555 Rivergate Lane, Ste. B4-180

Durango, CO 81301

Transaction created by: abadieschill User ID: 21902 Firm Mailing Book ID: 264117 Batch ID: 282217

Date Created: 04/11/2024 2:14 PM

Date Mailed: 04/11/2024

 Date Mail Delivered:
 04/15/2024 11:08 AM

 USPS Article Number:
 9314869904300119727076

Return Receipt Article Number: Not Applicable

Service Options: Return Receipt - Electronic Certified Mail

Mail Service: Certified
Reference #: 4188.64 - 24378

Postage: \$1.39 Certified Mail Fees: \$6.72 Status: Delivered

Event Description	Event Date	Details
Mailbook Generated	04-11-2024 02:17 PM	[WALZ] - Firm Mailing Book 264117 generated by abadieschill
USPS® Certified Mail	04-11-2024 05:40 PM	[USPS] - PRESHIPMENT INFO SENT USPS AWAITS ITEM at DURANGO,CO
USPS® Certified Mail	04-12-2024 11:05 PM	[USPS] - ORIGIN ACCEPTANCE at DURANGO,CO
USPS® Certified Mail	04-13-2024 12:20 AM	[USPS] - PROCESSED THROUGH USPS FACILITY at ALBUQUERQUE,NM
USPS® Certified Mail	04-13-2024 02:10 AM	[USPS] - DEPARTED USPS REGIONAL FACILITY at ALBUQUERQUE,NM
USPS® Certified Mail	04-14-2024 10:07 AM	[USPS] - PROCESSED THROUGH USPS FACILITY at FORT WORTH TX DISTRIBUTION CENT
USPS® Certified Mail	04-15-2024 02:47 AM	[USPS] - PROCESSED THROUGH USPS FACILITY at FORT WORTH TX DISTRIBUTION CENT
USPS® Certified Mail	04-15-2024 11:08 AM	[USPS] - CERTIFIED MAIL DELIVERED FRONT DESKRECEPTIONMAIL ROOM at FORT WORTH.TX
		WORTH,TX

Recipient:

Keystone (CTAM) BPEOR NM, LLC 201 Main St., Suite 3100 Fort Worth, TX 76102

Sender:

Abadie & Schill PC

555 Rivergate Lane, Ste. B4-180

Durango, CO 81301

Transaction created by: abadieschill User ID: 21902
Firm Mailing Book ID: 264117
Batch ID: 282217

Date Created: 04/11/2024 2:14 PM

Date Mailed: 04/11/2024

 Date Mail Delivered:
 04/15/2024 11:08 AM

 USPS Article Number:
 9314869904300119727083

Return Receipt Article Number: Not Applicable

Service Options: Return Receipt - Electronic Certified Mail

Mail Service: Certified Reference #: 4188.64 - 24378

Postage: \$1.39 Certified Mail Fees: \$6.72 Status: Delivered

Transaction History

Event Description Event Date Details Mailbook Generated 04-11-2024 02:17 PM [WALZ] - Firm Mailing Book 264117 generated by abadieschill [USPS] - PRESHIPMENT INFO SENT USPS AWAITS ITEM at DURANGO, CO USPS® Certified Mail 04-11-2024 05:40 PM USPS® Certified Mail 04-14-2024 09:46 AM [USPS] - PROCESSED THROUGH USPS FACILITY at FORT WORTH TX DISTRIBUTION CENT USPS® Certified Mail [USPS] - PROCESSED THROUGH USPS FACILITY at FORT WORTH TX DISTRIBUTION CENT 04-15-2024 02:40 AM [USPS] - CERTIFIED MAIL DELIVERED FRONT DESKRECEPTIONMAIL ROOM at FORT USPS® Certified Mail 04-15-2024 11:08 AM

WORTH,TX

Recipient:

Thru Line BPEOR NM, LLC 201 Main St., Suite 3100 Fort Worth, TX 76102

Sender:

Abadie & Schill PC

555 Rivergate Lane, Ste. B4-180

Durango, CO 81301

Transaction created by: abadieschill User ID: 21902
Firm Mailing Book ID: 264117
Batch ID: 282217

Date Created: 04/11/2024 2:14 PM

Date Mailed: 04/11/2024

 Date Mail Delivered:
 04/15/2024 11:08 AM

 USPS Article Number:
 9314869904300119727090

Return Receipt Article Number: Not Applicable

Service Options: Return Receipt - Electronic Certified Mail

Mail Service: Certified Reference #: 4188.64 - 24378

Postage: \$1.39 Certified Mail Fees: \$6.72 Status: Delivered

Transaction History

Event Description Event Date Details Mailbook Generated 04-11-2024 02:17 PM [WALZ] - Firm Mailing Book 264117 generated by abadieschill [USPS] - PRESHIPMENT INFO SENT USPS AWAITS ITEM at DURANGO, CO USPS® Certified Mail 04-11-2024 05:40 PM USPS® Certified Mail 04-14-2024 09:46 AM [USPS] - PROCESSED THROUGH USPS FACILITY at FORT WORTH TX DISTRIBUTION CENT USPS® Certified Mail [USPS] - PROCESSED THROUGH USPS FACILITY at FORT WORTH TX DISTRIBUTION CENT 04-15-2024 02:40 AM [USPS] - CERTIFIED MAIL DELIVERED FRONT DESKRECEPTIONMAIL ROOM at FORT USPS® Certified Mail 04-15-2024 11:08 AM WORTH,TX

Recipient:

SRBI I BPEOR NM, LLC 201 Main St., Suite 3100 Fort Worth, TX 76102

Sender:

Abadie & Schill PC

555 Rivergate Lane, Ste. B4-180

Durango, CO 81301

Transaction created by: abadieschill User ID: 21902 Firm Mailing Book ID: 264117 Batch ID: 282217

Date Created: 04/11/2024 2:14 PM

Date Mailed: 04/11/2024

 Date Mail Delivered:
 04/15/2024 11:08 AM

 USPS Article Number:
 9314869904300119727106

Return Receipt Article Number: Not Applicable

Service Options: Return Receipt - Electronic

Mail Service: Certified Mail
Reference #: 4188.64 - 24378

Postage: \$1.39 Certified Mail Fees: \$6.72 Status: Delivered

Event Description	Event Date	Details
Mailbook Generated	04-11-2024 02:17 PM	[WALZ] - Firm Mailing Book 264117 generated by abadieschill
USPS® Certified Mail	04-11-2024 05:40 PM	[USPS] - PRESHIPMENT INFO SENT USPS AWAITS ITEM at DURANGO,CO
USPS® Certified Mail	04-12-2024 11:05 PM	[USPS] - ORIGIN ACCEPTANCE at DURANGO,CO
USPS® Certified Mail	04-13-2024 12:20 AM	[USPS] - PROCESSED THROUGH USPS FACILITY at ALBUQUERQUE,NM
USPS® Certified Mail	04-13-2024 02:10 AM	[USPS] - DEPARTED USPS REGIONAL FACILITY at ALBUQUERQUE,NM
USPS® Certified Mail	04-14-2024 10:07 AM	[USPS] - PROCESSED THROUGH USPS FACILITY at FORT WORTH TX DISTRIBUTION CENT
USPS® Certified Mail	04-15-2024 02:44 AM	[USPS] - PROCESSED THROUGH USPS FACILITY at FORT WORTH TX DISTRIBUTION CENT
USPS® Certified Mail	04-15-2024 11:08 AM	[USPS] - CERTIFIED MAIL DELIVERED FRONT DESKRECEPTIONMAIL ROOM at FORT WORTH.TX
		WORTH, TX

Recipient:

SRBI II BPEOR NM, LLC 201 Main St., Suite 3100 Fort Worth, TX 76102

Sender:

Abadie & Schill PC

555 Rivergate Lane, Ste. B4-180

Durango, CO 81301

Transaction created by: abadieschill User ID: 21902 Firm Mailing Book ID: 264117 Batch ID: 282217

Date Created: 04/11/2024 2:14 PM

Date Mailed: 04/11/2024

 Date Mail Delivered:
 04/15/2024 11:08 AM

 USPS Article Number:
 9314869904300119727113

Return Receipt Article Number: Not Applicable

Service Options: Return Receipt - Electronic

Certified Mail Certified 4188.64 - 24378

Postage: \$1.39 Certified Mail Fees: \$6.72 Status: Delivered

Mail Service:

Reference #:

Event Description	Event Date	Details
Mailbook Generated	04-11-2024 02:17 PM	[WALZ] - Firm Mailing Book 264117 generated by abadieschill
USPS® Certified Mail	04-11-2024 05:40 PM	[USPS] - PRESHIPMENT INFO SENT USPS AWAITS ITEM at DURANGO,CO
USPS® Certified Mail	04-12-2024 11:05 PM	[USPS] - ORIGIN ACCEPTANCE at DURANGO,CO
USPS® Certified Mail	04-13-2024 12:20 AM	[USPS] - PROCESSED THROUGH USPS FACILITY at ALBUQUERQUE,NM
USPS® Certified Mail	04-13-2024 02:10 AM	[USPS] - DEPARTED USPS REGIONAL FACILITY at ALBUQUERQUE,NM
USPS® Certified Mail	04-14-2024 10:07 AM	[USPS] - PROCESSED THROUGH USPS FACILITY at FORT WORTH TX DISTRIBUTION CENT
USPS® Certified Mail	04-15-2024 02:44 AM	[USPS] - PROCESSED THROUGH USPS FACILITY at FORT WORTH TX DISTRIBUTION CENT
USPS® Certified Mail	04-15-2024 11:08 AM	[USPS] - CERTIFIED MAIL DELIVERED FRONT DESKRECEPTIONMAIL ROOM at FORT WORTH.TX
		WORTH, TX

Recipient:

CTV-LMB I BPEOR NM, LLC 201 Main St., Suite 3100 Fort Worth, TX 76102

Sender:

Abadie & Schill PC

555 Rivergate Lane, Ste. B4-180

Durango, CO 81301

Transaction created by: abadieschill User ID: 21902
Firm Mailing Book ID: 264117
Batch ID: 282217

Date Created: 04/11/2024 2:14 PM

Date Mailed: 04/11/2024

 Date Mail Delivered:
 04/15/2024 11:08 AM

 USPS Article Number:
 9314869904300119727120

Return Receipt Article Number: Not Applicable

Service Options: Return Receipt - Electronic

Mail Service: Certified Mail
Reference #: 4188.64 - 24378

Postage: \$1.39 Certified Mail Fees: \$6.72 Status: Delivered

Event Description	Event Date	Details
Mailbook Generated	04-11-2024 02:17 PM	[WALZ] - Firm Mailing Book 264117 generated by abadieschill
USPS® Certified Mail	04-11-2024 05:40 PM	[USPS] - PRESHIPMENT INFO SENT USPS AWAITS ITEM at DURANGO,CO
USPS® Certified Mail	04-12-2024 11:07 PM	[USPS] - ORIGIN ACCEPTANCE at DURANGO,CO
USPS® Certified Mail	04-13-2024 12:22 AM	[USPS] - PROCESSED THROUGH USPS FACILITY at ALBUQUERQUE,NM
USPS® Certified Mail	04-13-2024 02:10 AM	[USPS] - DEPARTED USPS REGIONAL FACILITY at ALBUQUERQUE,NM
USPS® Certified Mail	04-14-2024 03:30 PM	[USPS] - PROCESSED THROUGH USPS FACILITY at FORT WORTH TX DISTRIBUTION CENT
USPS® Certified Mail	04-15-2024 02:37 AM	[USPS] - PROCESSED THROUGH USPS FACILITY at FORT WORTH TX DISTRIBUTION CENT
USPS® Certified Mail	04-15-2024 11:08 AM	[USPS] - CERTIFIED MAIL DELIVERED FRONT DESKRECEPTIONMAIL ROOM at FORT
		WORTH,TX

Recipient:

CTV-LMB II BPEOR NM, LLC 201 Main St., Suite 3100 Fort Worth, TX 76102

Sender:

Abadie & Schill PC

555 Rivergate Lane, Ste. B4-180

Durango, CO 81301

Transaction created by: abadieschill User ID: 21902 Firm Mailing Book ID: 264117 Batch ID: 282217

Date Created: 04/11/2024 2:14 PM

Date Mailed: 04/11/2024

 Date Mail Delivered:
 04/15/2024 11:08 AM

 USPS Article Number:
 9314869904300119727137

Return Receipt Article Number: Not Applicable

Service Options: Return Receipt - Electronic Certified Mail

Mail Service: Certified Reference #: 4188.64 - 24378

Postage: \$1.39 Certified Mail Fees: \$6.72 Status: Delivered

Event Description	Event Date	Details
Mailbook Generated	04-11-2024 02:17 PM	[WALZ] - Firm Mailing Book 264117 generated by abadieschill
USPS® Certified Mail	04-11-2024 05:40 PM	[USPS] - PRESHIPMENT INFO SENT USPS AWAITS ITEM at DURANGO,CO
USPS® Certified Mail	04-12-2024 11:05 PM	[USPS] - ORIGIN ACCEPTANCE at DURANGO,CO
USPS® Certified Mail	04-13-2024 12:20 AM	[USPS] - PROCESSED THROUGH USPS FACILITY at ALBUQUERQUE,NM
USPS® Certified Mail	04-13-2024 02:10 AM	[USPS] - DEPARTED USPS REGIONAL FACILITY at ALBUQUERQUE,NM
USPS® Certified Mail	04-14-2024 10:07 AM	[USPS] - PROCESSED THROUGH USPS FACILITY at FORT WORTH TX DISTRIBUTION CENT
USPS® Certified Mail	04-15-2024 02:47 AM	[USPS] - PROCESSED THROUGH USPS FACILITY at FORT WORTH TX DISTRIBUTION CENT
USPS® Certified Mail	04-15-2024 11:08 AM	[USPS] - CERTIFIED MAIL DELIVERED FRONT DESKRECEPTIONMAIL ROOM at FORT
		WORTH,TX

Recipient:

CTV-CTAM BPEOR NM, LLC 201 Main St., Suite 3100 Fort Worth, TX 76102

Sender:

Abadie & Schill PC

555 Rivergate Lane, Ste. B4-180

Durango, CO 81301

Transaction created by: abadieschill User ID: 21902
Firm Mailing Book ID: 264117
Batch ID: 282217

Date Created: 04/11/2024 2:14 PM

Date Mailed: 04/11/2024

 Date Mail Delivered:
 04/15/2024 11:08 AM

 USPS Article Number:
 9314869904300119727144

Return Receipt Article Number: Not Applicable

Service Options: Return Receipt - Electronic

Mail Service: Certified Mail
Reference #: 4188.64 - 24378

Postage: \$1.39 Certified Mail Fees: \$6.72 Status: Delivered

Event Description	Event Date	Details
Mailbook Generated	04-11-2024 02:17 PM	[WALZ] - Firm Mailing Book 264117 generated by abadieschill
USPS® Certified Mail	04-11-2024 05:40 PM	[USPS] - PRESHIPMENT INFO SENT USPS AWAITS ITEM at DURANGO,CO
USPS® Certified Mail	04-12-2024 11:05 PM	[USPS] - ORIGIN ACCEPTANCE at DURANGO,CO
USPS® Certified Mail	04-13-2024 12:20 AM	[USPS] - PROCESSED THROUGH USPS FACILITY at ALBUQUERQUE,NM
USPS® Certified Mail	04-13-2024 02:10 AM	[USPS] - DEPARTED USPS REGIONAL FACILITY at ALBUQUERQUE,NM
USPS® Certified Mail	04-14-2024 10:07 AM	[USPS] - PROCESSED THROUGH USPS FACILITY at FORT WORTH TX DISTRIBUTION CENT
USPS® Certified Mail	04-15-2024 02:47 AM	[USPS] - PROCESSED THROUGH USPS FACILITY at FORT WORTH TX DISTRIBUTION CENT
USPS® Certified Mail	04-15-2024 11:08 AM	[USPS] - CERTIFIED MAIL DELIVERED FRONT DESKRECEPTIONMAIL ROOM at FORT
		WORTH,TX

Recipient:

CTV-SRB I BPEOR NM, LLC 201 Main St., Suite 3100 Fort Worth, TX 76102

Sender:

Abadie & Schill PC

555 Rivergate Lane, Ste. B4-180

Durango, CO 81301

Transaction created by: abadieschill User ID: 21902 Firm Mailing Book ID: 264117 Batch ID: 282217

Date Created: 04/11/2024 2:14 PM

Date Mailed: 04/11/2024

 Date Mail Delivered:
 04/15/2024 11:08 AM

 USPS Article Number:
 9314869904300119727151

Return Receipt Article Number: Not Applicable

Service Options: Return Receipt - Electronic Certified Mail

Mail Service: Certified
Reference #: 4188.64 - 24378

Postage: \$1.39 Certified Mail Fees: \$6.72 Status: Delivered

Event Description	Event Date	Details
Mailbook Generated	04-11-2024 02:17 PM	[WALZ] - Firm Mailing Book 264117 generated by abadieschill
USPS® Certified Mail	04-11-2024 05:40 PM	[USPS] - PRESHIPMENT INFO SENT USPS AWAITS ITEM at DURANGO,CO
USPS® Certified Mail	04-12-2024 11:07 PM	[USPS] - ORIGIN ACCEPTANCE at DURANGO,CO
USPS® Certified Mail	04-13-2024 12:22 AM	[USPS] - PROCESSED THROUGH USPS FACILITY at ALBUQUERQUE,NM
USPS® Certified Mail	04-13-2024 02:10 AM	[USPS] - DEPARTED USPS REGIONAL FACILITY at ALBUQUERQUE,NM
USPS® Certified Mail	04-14-2024 09:45 AM	[USPS] - PROCESSED THROUGH USPS FACILITY at FORT WORTH TX DISTRIBUTION CENT
USPS® Certified Mail	04-15-2024 02:40 AM	[USPS] - PROCESSED THROUGH USPS FACILITY at FORT WORTH TX DISTRIBUTION CENT
USPS® Certified Mail	04-15-2024 11:08 AM	[USPS] - CERTIFIED MAIL DELIVERED FRONT DESKRECEPTIONMAIL ROOM at FORT
		WORTH,TX

Recipient:

CTV-SRB II BPEOR NM, LLC 201 Main St., Suite 3100 Fort Worth, TX 76102

Sender:

Abadie & Schill PC

555 Rivergate Lane, Ste. B4-180

Durango, CO 81301

Transaction created by: abadieschill User ID: 21902 Firm Mailing Book ID: 264117 Batch ID: 282217

Date Created: 04/11/2024 2:14 PM

Date Mailed: 04/11/2024

 Date Mail Delivered:
 04/15/2024 11:08 AM

 USPS Article Number:
 9314869904300119727168

Return Receipt Article Number: Not Applicable

Service Options: Return Receipt - Electronic

Mail Service: Certified Mail
Reference #: 4188.64 - 24378

Postage: \$1.39 Certified Mail Fees: \$6.72 Status: Delivered

Event Description	Event Date	Details
Mailbook Generated	04-11-2024 02:17 PM	[WALZ] - Firm Mailing Book 264117 generated by abadieschill
USPS® Certified Mail	04-11-2024 05:40 PM	[USPS] - PRESHIPMENT INFO SENT USPS AWAITS ITEM at DURANGO,CO
USPS® Certified Mail	04-12-2024 11:07 PM	[USPS] - ORIGIN ACCEPTANCE at DURANGO,CO
USPS® Certified Mail	04-13-2024 12:22 AM	[USPS] - PROCESSED THROUGH USPS FACILITY at ALBUQUERQUE,NM
USPS® Certified Mail	04-13-2024 02:10 AM	[USPS] - DEPARTED USPS REGIONAL FACILITY at ALBUQUERQUE,NM
USPS® Certified Mail	04-14-2024 09:45 AM	[USPS] - PROCESSED THROUGH USPS FACILITY at FORT WORTH TX DISTRIBUTION CENT
USPS® Certified Mail	04-15-2024 02:40 AM	[USPS] - PROCESSED THROUGH USPS FACILITY at FORT WORTH TX DISTRIBUTION CENT
USPS® Certified Mail	04-15-2024 11:08 AM	[USPS] - CERTIFIED MAIL DELIVERED FRONT DESKRECEPTIONMAIL ROOM at FORT
		WORTH,TX



April 19, 2024

Dear Covius Document Services:

The following is in response to your request for proof of delivery on your item with the tracking number: 9314 8699 0430 0119 7270 14.

Item Details

Status: Delivered, Individual Picked Up at Postal Facility

Status Date / Time:April 17, 2024, 10:46 a.m.Location:HOUSTON, TX 77002

Postal Product: First-Class Mail®
Extra Services: Certified Mail™

Return Receipt Electronic

Recipient Name: Chevron USA Inc. Attn. Scott Sabrsula

Shipment Details

Weight: 1.0oz

Destination Delivery Address


Street Address: 1400 SMITH ST

City, State ZIP Code: HOUSTON, TX 77002-7327

Recipient Signature

Signature of Recipient:

Address of Recipient:



Note: Scanned image may reflect a different destination address due to Intended Recipient's delivery instructions on file.

Thank you for selecting the United States Postal Service® for your mailing needs. If you require additional assistance, please contact your local Post Office™ or a Postal representative at 1-800-222-1811.

Sincerely, United States Postal Service® 475 L'Enfant Plaza SW Washington, D.C. 20260-0004

Information in this section provided by Covius Document Services, LLC.

Reference Number: 4188.64 - 24378



April 17, 2024

Dear Covius Document Services:

The following is in response to your request for proof of delivery on your item with the tracking number: **9314 8699 0430 0119 7270 45**.

Item Details

Status: Delivered, Individual Picked Up at Postal Facility

Status Date / Time: April 16, 2024, 07:43 a.m.

Location: MIDLAND, TX 79701

First Class Mail®

Postal Product: First-Class Mail®
Extra Services: Certified Mail™

Return Receipt Electronic

Recipient Name: ConocoPhillips Company Attn OBO Land

Shipment Details

Weight: 1.0oz

Destination Delivery Address

Street Address: 600 W ILLINOIS AVE

City, State ZIP Code: MIDLAND, TX 79701-4882

Recipient Signature

Signature of Recipient:

X U MARACO - I I KOR VINO FRANCO

MARACO VINO

Address of Recipient:

Note: Scanned image may reflect a different destination address due to Intended Recipient's delivery instructions on file.

Thank you for selecting the United States Postal Service® for your mailing needs. If you require additional assistance, please contact your local Post Office™ or a Postal representative at 1-800-222-1811.

Sincerely, United States Postal Service® 475 L'Enfant Plaza SW Washington, D.C. 20260-0004

Information in this section provided by Covius Document Services, LLC.

Reference Number: 4188.64 - 24378



Texas/New Mexico
GANNETT

PO Box 631667 Cincinnati, OH 45263-1667

AFFIDAVIT OF PUBLICATION

_ DEFAULT Lesley Forrest Abadie Schill P.C. 555 Rivergate # B 4-180 Durango CO 81301-7485

STATE OF WISCONSIN, COUNTY OF BROWN

The Carlsbad Current Argus, a newspaper published in the city of Carlsbad, Eddy County, State of New Mexico, and personal knowledge of the facts herein state and that the notice hereto annexed was Published in said newspapers in the issue:

04/17/2024

and that the fees charged are legal. Sworn to and subscribed before on 04/17/2024

Notary, State of WI, County of Brown

My commission expires

Publication Cost:

\$198.00

Order No:

10072954

of Copies:

Customer No:

1360500

PO#:

THIS IS NOT AN INVOICE!

Please do not use this form for payment remittance.

KATHLEEN ALLEN Notary Public State of Wisconsin CASE No. 24378: Notice — fo all parties and persons having any right, title, interest or claim in this case, including owners of working interest, overriding royalty interest, and record title, among others, whether such parties or persons are listed herein or not, as well as notice to all known and unknown heirs, devisees, assigns and successors of such affected parties and persons, which based on reasonable diligence include, CHEVRON USA INC.; XTO DELAWARE BASIN, LLC; XTO HOLDINGS, LLC; CONOCOPHILLIPS COMPANY; LMBI I BPEOR NM, LLC; LMBI II BPEOR NM, LLC; KEYSTONE (CTAM) BPEOR NM, LLC; LMBI II BPEOR NM, LLC; CTY-LMB II BPEOR NM, LLC; SRBI I BPEOR NM, LLC; TV-CTAM BPEOR NM, LLC; CTV-LMB II BPEOR NM, LLC; CTY-LMB II BPEOR NM, LLC; CTY-CTAM BPEOR NM, LLC; CTY-LMB II BPEOR NM, LLC; CTY-CTAM BPEOR NM, LLC; CTY-LMB II BPEOR NM, LLC; CTY-CTAM BPEOR NM, LLC; CTY-LMB II BPEOR NM, LLC; CTY-CTAM BPEOR NM, LLC; CTY-LMB II BPEOR NM, LLC; CTY-CTAM BPEOR NM, LLC; CTY-LMB II BPEOR NM, LLC; CTY-CTAM BPEOR NM, LLC; CTY-LMB II BPEOR NM, LLC; CTY-CTAM BPEOR NM, LLC; CTY-LMB II BPEOR NM, LLC; CTY-CTAM BPEOR NM, LLC; CTY-LMB II BPEOR NM, LLC; CTY-CTAM BPEOR NM, LLC; CTY-LMB II BPEOR NM, LLC; CTY-CTAM BPEOR NM, LLC; CTY-LMB II BPEOR NM, LLC; CTY-CTAM BPEOR NM, LLC; CTY-LMB II BPEOR NM, LLC; CTY-CTAM BPEOR NM, LLC; CTY-LMB II BPEOR NM, LLC; CTY-CTAM BPEOR NM, LLC; CTY-LMB II BPEOR NM, LLC; CTY-CTAM BPEOR NM, LLC; CTY-LMB II BPEOR NM, LLC; CTY-CTAM BPEOR NM, LLC; CTY-CTAM BPEOR NM, LLC; CTY-LMB II BPEOR NM, LLC; CTY-CTAM BPEOR NM, LLC; CTY-LMB II BPEOR NM, LLC; CTY-CTAM BPEOR NM, LLC; CTY-LMB II BPEOR NM, LLC; CTY-CTAM BPEOR NM, LLC; CTY-LMB II BPEOR NM, LLC; CTY-LMB II BPEOR NM, LLC; CTY-CTAM BPEOR NM, LLC; CTY-CTAM BPEOR NM, LLC; CTY-LMB II BPEOR NM, LLC; CTY-CTAM BPEOR NM, LLC; CTY-LMB II BPEOR NM, LLC; CTY-CTAM BPEOR NM, LLC

EXHIBIT C-3