BEFORE THE OIL CONSERVATION DIVISION EXAMINER HEARING JUNE 13, 2024

Case No. 24502

Eagle 34 Tank Battery

Eddy County, New Mexico



STATE OF NEW MEXICO ENERGY, MINERALS, AND NATURAL RESOURCES DEPARTMENT OIL CONSERVATION DIVISION

APPLICATION OF RILEY PERMIAN OPERATING COMPANY, LLC TO AUTHORIZE POOL AND LEASE COMMINGLING AND TO AMEND EXISTING COMMINGLING ORDER, ORDER NO. R-10759-A, EDDY COUNTY, NEW MEXICO

CASE NO. 24502

HEARING PACKAGE TABLE OF CONTENTS

- **Riley Exhibit A:** Filed Application
- **Riley Exhibit B:** Affidavit of Mark Smith, Senior Landman
- **Riley Exhibit C:** Notice Affidavit
 - Notice Letter
 - Certified Mail Receipts
- **Riley Exhibit D:** Affidavit of Publication

STATE OF NEW MEXICO ENERGY, MINERALS, AND NATURAL RESOURCES DEPARTMENT OIL CONSERVATION DIVISION

APPLICATION OF RILEY PERMIAN OPERATING COMPANY, LLC TO AUTHORIZE POOL AND LEASE COMMINGLING AND TO AMEND EXISTING COMMINGLING ORDER, ORDER NO. R-10759-A, EDDY COUNTY, NEW MEXICO

CASE NO.

APPLICATION

Riley Permian Operating Company, LLC ("Riley" or "Applicant") (OGRID No. 372290), the Applicant in the above-referenced case, by and through its undersigned attorneys of Beatty & Wozniak, P.C., filed this application with the Oil Conservation Division ("Division") for an order adding additional leases and pools to the surface and pool commingling order approved by Order R-10759-A for the Eagle "34" Tank Battery located in the NE¹/4SW¹/4 (Unit K) of Section 34, Township 17 South, Range 27 East, N.M.P.M., Eddy County, New Mexico. In support of this application, Riley states:

1. As authorized by Order No. R-10759-A, Applicant seeks continued approval to commingle Northeast Red Lake Glorieta-Yeso Pool and Red Lake Queen-Grayburg-San Andres Pool production from its wells located on the leases and to authorize the allocation of production from these diversely owned wells on the basis of periodic well tests. All production from these wells is to be stored at the Eagle 34 Tank Battery.

2. The Application includes a completed Form C-107-B Application for Surface Commingling (Diverse Ownership) to add two additional wells and an additional lease to the surface and pool commingling order approved by Order R-10759-A.

3. Applicant is the operator of the Northeast Red Lake Glorieta-Yeso Pool and the Red Lake Queen-Grayburg-San Andres Pool underlying United States Oil and Gas Leases NM 056122, LC 026874-B, NM 025528, NM 0557370, LC 064050-A, LC 067849, NM 033865, and NM 29270, which comprise all or parts of Sections 33, 34 and 35, Township 17 South, Range 27 East, N.M.P.M., Eddy County, New Mexico.

4. Applicant seeks to include those portions of United States Oil and Gas Lease NM 0557370, lying outside the existing order and comprising the S/2S/2 of Section 27, Township 17 South, Range 27 East, N.M.P.M., Eddy County, New Mexico.

5. In addition to the lease, Riley requests approval to add two new wells, the Eagle 27 Federal#02 and the Eagle 27 Federal #08, for surface commingling.

6. Royalty interest ownership under the subject leases is common but overriding royalty interest and/or working interest ownership varies.

7. The Application indicates notice was provided as required by Rules 19.15.12.10(C)(4) and 19.15.4.12 NMAC.

8. In accordance with Rule 19.15.12.10(C)(4)(g) NMAC, Riley requests authorization to include additional pools, leases, or spacing units, within the defined parameters set forth in the Order for future additions.

9. Approval of the Application will result in efficient production, storage, and measurement operations for the subject leases; lessens the impact on the surface estate; and is otherwise in the best interest of conservation, the prevention of waste, and the protection of correlative rights.

10. Riley requests this matter be set for hearing before a Division Examiner. Notice of the filing of this application and the administrative application has been provided to the interested parties by certified mail through its counsel of record.

WHEREFORE, Riley requests the Division set this matter for hearing before an Examiner of the Oil Conservation Division on June 13, 2024, and that after notice and hearing the Division enter an order amending Order R-10759-A to include the additional lease and wells identified in the Application for surface and pool commingling at the Eagle "34" tank battery.

Respectfully submitted,

By:

James P. Parrot Miguel A. Suazo Sophia A. Graham 500 Don Gaspar Ave., Santa Fe, NM 87505 (505) 946-2090 jparrot@bwenergylaw.com msuazo@bwenergylaw.com sgraham@bwenergylaw.com

Attorneys for Riley Permian Operating Company, LLC Application of Riley Permian Operating Company, LLC to authorize pool and lease commingling and to amend existing commingling order, Order No. R-10759-A, Eddy County, New Mexico. Applicant in the above-styled cause seeks an order from the Division adding two additional wells and an additional lease to the surface and pool commingling order approved by Order R-10759-A for the Eagle "34" Tank Battery located in the NE¼SW¼ (Unit K) of Section 34, Township 17 South, Range 27 East, N.M.P.M., Eddy County, New Mexico. Applicant seeks to include those portions of United States Oil and Gas Lease NM 0557370, lying outside the existing order and comprising the S/2S/2 of Section 27, Township 17 South, Range 27 East, N.M.P.M., Eddy County, New Mexico. Applicant further requests approval to add two new wells, the Eagle 27 Federal #02 and the Eagle 27 Federal #08, for surface commingling. Allocation of production from these diversely owned wells will continue to be on the basis of periodic well tests. Riley requests authorization to include additional pools, leases, or spacing units, within the defined parameters set forth in the Order for future additions. The facility is located approximately 8 miles East-Northeast from Atoka, New Mexico. IN THE ABSENCE OF OBJECTION, THIS MATTER WILL BE TAKEN UNDER ADVISEMENT.

District I 1625 N. French Drive, Hobbs, NM 88240 District II		e of New Mexico d Natural Resources De	epartment		Form C-107-B August 1, 2011
 811 S. First St., Artesia, NM 88210 <u>District III</u> 1000 Rio Brazos Road, Aztec, NM 87410 <u>District IV</u> 1220 S. St Francis Dr, Santa Fe, NM 87505 	1220 S	RVATION DIVIS . St Francis Drive New Mexico 87505	ION	Submit application to t office with one appropriate Dis	copy to the
APPLICATION	FOR SURFACE	COMMINGLING	(DIVERSE	OWNERSHIP)	
OPERATOR NAME: Riley Pe	rmian Operating Com	bany, LLC			
OPERATOR ADDRESS: 29 E Ren	no Avenue, Suite 500,	Oklahoma City, Oklaho	oma 73104		
APPLICATION TYPE:					
Pool Commingling Lease Commingli	ng Pool and Lease Co	mmingling Off-Lease	Storage and Measure	ement (Only if not Surface	e Commingled)
LEASE TYPE: Fee	State 🛛 Fede	eral			
Is this an Amendment to existing Orde Have the Bureau of Land Management ⊠Yes □No					
		OL COMMINGLIN ts with the following in			
(1) Pool Names and Codes	Gravities / BTU of Non-Commingled Production	Calculated Gravities / BTU of Commingled Production		Calculated Value of Commingled Production	Volumes
Northeast Red Lake-Glorieta Yeso (96836)					
Lake-Queen Grayburg San Andres (51300)					
]			
(2) Are any wells producing at top allowa					
 (3) Has all interest owners been notified (4) Measurement type: Metering 			$\square Yes \square No.$		
(4) Measurement typeMetering(5) Will commingling decrease the value				ng should be approved	

(B) LEASE COMMINGLING

Ρίδοεο	attach	choote	with	the	foll	wina	infor	nation
rease	attacii	Sheets	with	une	TOIL	owing	mon	nation

(1)	Tool Name and Code.
(2)	Is all production from same source of supply?

Yes No

(3) Has all interest owners been notified by certified mail of the proposed commingling? Yes No (4) Measurement type: Metering Other (Specify) PERIODIC WELL TESTING (MONTHLY)

(C) POOL and LEASE COMMINGLING Please attach sheets with the following information

Complete Sections A and E. (1)

Pool Name and Code

(1)

(D) OFF-LEASE STORAGE and MEASUREMENT

Please attached sheets with the following information

Yes No Is all production from same source of supply? (1)(2)Include proof of notice to all interest owners.

(E) ADDITIONAL INFORMATION (for all application types) Please attach sheets with the following information

(1)A schematic diagram of facility, including legal location.

(2) A plat with lease boundaries showing all well and facility locations. Include lease numbers if Federal or State lands are involved.

(3) Lease Names, Lease and Well Numbers, and API Numbers.

I hereby certify that the information above is true and complete to the best of my knowledge and belief.

SIGNATURE:__/s/ James P. Parrot

TITLE: ____Shareholder at Beatty & Wozniak, P.C._ DATE:____May 1, 2024_

TYPE OR PRINT NAME_ James P. Parrot E-MAIL ADDRESS: jparrot@bwenergylaw.com TELEPHONE NO .: __303-407-4458_

Case No. 24502 Riley Permian Operating, LLC - Exhibit A

RECEIVED:	REVIEWER:	TYPE:	APP NO:
	- Geologi	ABOVE THIS TABLE FOR OCD DIVISION CO OIL CONSERVATIO cal & Engineering Bu ancis Drive, Santa Fo	ON DIVISION ureau –
THIS	CHECKLIST IS MANDATORY FOR A	RATIVE APPLICATION	NS FOR EXCEPTIONS TO DIVISION RULES AND
Well Name: Pool:			OGRID Number: API: Pool Code: TO PROCESS THE TYPE OF APPLICATION
A. Location B. Check o [1] Con [1] Inje 2) NOTIFICATIO	one only for [1] or [1] nmingling – Storage – M DHC CTB P oction – Disposal – Pressu WFX PMX S N REQUIRED TO : Check	taneous Dedication ROJECT AREA) NSP(PR PLC PC OLS URE INCREASE - Enhanc WD IPI EOR those which apply.	OLM ced Oil Recovery
B. Roya C. Appl D. Notif E. Notif F. Surfa G. For a	et operators or lease hol alty, overriding royalty o ication requires publish ication and/or concurre ication and/or concurre ice owner all of the above, proof o otice required	wners, revenue owner ed notice ent approval by SLO ent approval by BLM	
administrativ understand t notifications	e approval is accurate hat no action will be ta are submitted to the Div	and complete to the ken on this application vision.	itted with this application for best of my knowledge. I also on until the required information and nagerial and/or supervisory capacity.

Print or Type Name

Date

Phone Number

Signature

e-mail Address

.



May 1, 2024

State of New Mexico Oil Conservation Division 1220 S. St. Francis Drive Santa Fe, New Mexico 87505

RE: Commingling Application/Amendment Eagle 34 Facility Eddy County, New Mexico

Ladies and Gentlemen:

As stated in the Application, Riley Permian Operating Company, LLC ("Riley") requests approval to expand authority granted in Order No. R-10759-A, to include those portions of United States Oil and Gas Lease NM 0557370 ("Lease NM 0557370"), lying outside the existing order and comprising the S/2S/2 of Section 27, Township 17 South, Range 27 East, N.M.P.M., Eddy County, New Mexico. Portions of Lease NM 0557370 are already included in the existing commingling order. The underlying Order No. R-10759-A is attached for your convenience as Exhibit 1.

Riley further requests approval to add two new wells, the Eagle 27 Federal #02 and the Eagle 27 Federal #08, for surface commingling, which are located on Lease NM 0557370.

The Application includes a lease and well data spreadsheet, <u>Exhibit 2</u>, detailing the existing and proposed leases and wells, along with pool codes and current production data.

Exhibit 3 is a detailed schematic, which shows the tank battery as it currently exists along with the equipment that we expect to utilize to determine well production from each lease.

A plat is also enclosed as <u>Exhibit 4</u>, showing the lease numbers and location of all leases and wells that will contribute production to the proposed commingled facility. The Eagle "34" Tank Battery is located on Federal Lease #NMLC67849 in the NE¼SW¼ (Unit K) of Section 34, Township 17 South, Range 27 East, N.M.P.M., Eddy County, New Mexico.

Process and Flow Description: The common gas sales meter will be located at the Eagle "34" Tank Battery. Gas from these wells will be flowed up the casing and measured at each well location with a portable trailer mounted gas meter. Oil and water will be produced via the tubing and go to a header system at the tank battery. Individual wells will be periodically switched into the test treater. From there, oil will go to a test tank where it can be measured, and water production will be metered. All oil will then be sold and trucked from the location.

Production Allocation: Production allocation will be based on the periodic well tests, as described above. Gas allocation will be based on the portable meter tests, oil allocation will be based on the treater test.

The proposed commingling of production is to reduce operating expense on the referenced wells. This will result in increased economic life on each well. This commingling will not result in reduced royalty or improper measurement of production and will not decrease the value of production.

All working interest and overriding royalty owners, including BLM, have been notified in writing of this Application. Through our counsel, Riley has sent the owners Notice Letters dated May 1, 2024, along with the Application and the corresponding attachments via U.S. Postal Service Certified Mail. In the Notice Letters, Riley advised the interest owners on how they may file an objection with the New Mexico Oil Conservation Division. A sample Notice Letter, along with the owners and their addresses, have been included for your convenience, labeled <u>Exhibit 5</u>.

Best Regards,

MWfmith

Mark W. Smith Sr. Landman

EXHIBIT 1

STATE OF NEW MEXICO ENERGY, MINERALS AND NATURAL RESOURCES DEPARTMENT OIL CONSERVATION DIVISION

IN	THE	MA	TTER	OF	THE	HEAR	ING
CAL	LED	BY	THE	OIL	CONS	ERVAT	ION
DIV	ISION	F	OR	THE	PURE	POSE	OF
CON	ISIDE	RING	:				

 $\overline{}$

CASE NO. 13630 ORDER NO. R-10759-A

APPLICATION OF DEVON ENERGY PRODUCTION COMPANY, L.P. FOR LEASE COMMINGLING, EDDY COUNTY, NEW MEXICO.

ORDER OF THE DIVISION

BY THE DIVISION:

This case came on for hearing on March 2, 2006 at 8:15 a.m. at Santa Fe, New Mexico, before Examiner Richard I. Ezeanyim.

NOW, on this 21^{st} day of March, 2006, the Division Director, having considered the testimony, the record, and the recommendations of the Examiner,

FINDS THAT:

(1) Due public notice has been given, and the Division has jurisdiction of this case and of the subject matter.

(2) By Order No. R-10759 issued in Case No. 11693 on February 3, 1997, the Division approved the application of Devon Energy Corporation (Nevada), to commingle production from the Red Lake Queen-Grayburg-San Andres Pool from six Federal Leases namely: NM 025528, NM 056122, LC 026874-B, NM 0557370, LC 067849, and LC 064050-A into a common tank battery located in the NE/4 SW/4 (Unit K) of Section 34 (the Eagle "34" Tank Battery), allocating production to each well and to each lease on the basis of monthly well tests.

(3) The applicant, Devon Energy Production Company, L.P. ("Devon" or "Applicant"), now seeks to expand the authority granted by Order No. R-10759 to add two new Federal leases to the existing six Federal leases, and to permit the commingling of production from the Red Lake-Queen-Grayburg-San Andres Pool and the Northeast Red Lake-Glorieta-Yeso Pool from the eight federal leases described below into the Eagle "34" Tank Battery located in the NE/4 SW/4 (Unit K) of Section 34, Township 17 South, Range 27 East, NMPM, Eddy County, New Mexico.

~

Case No. 13630 Order No. R-10759-A Page 2

Leases to be added:

(a) Federal Lease NM 033865 comprising the N/2 SE/4 of Section 33;

(b) Federal Lease NM 29270 comprising the SE/4 SE/4 of Section 34.

Existing Leases:

(c) Federal Lease NM 025528 comprising the N/2 NE/4, SW/4 NE/4, and S/2 SE/4 of Section 33;

(d) Federal Lease NM 056122 comprising the SE/4 NE/4 of Section 33;

(e) Federal Lease LC 026874-B comprising the SE/4 SW/4 of Section 33;

(f) Federal Lease NM 0557370 comprising the NE/4 and NW/4 SE/4 of Section 34;

(g) Federal Lease NM LC 064050-A comprising the E/2 NW/4 and NE/4 SE/4 of Section 34 and NW/4 SW/4 of Section 35;

(h) Federal Lease LC 067849 comprising the W/2 NW/4 and SW/4 of Section 34; and

The expanded area will cover approximately 1000 acres, more or less, and the expanded authority will apply to 58 existing and planned wells.

(4) The royalty interest on all leases is 1/8, and belongs to the United States of America. Applicant is the largest working interest owner in all of the leases. Occidental Permian Ltd. owns working interests as to certain depths in all leases except Federal Leases NM 033865 and LC 026874-B; Chesapeake Energy Corporation owns working interests as to certain depths in Federal Leases NM 025528 and NM 033865; and Yates Petroleum Corporation owns a working interest in Federal Lease NM 033865. Overriding royalty ownership is diverse in some of the leases.

Case No. 13630 OrderNo. R-10759-A Page 3

(5) Applicant testified that production would be allocated to each well and to each lease on the basis of monthly well tests. In addition, production shall be allocated to each well based on the number of days each month a well produces.

(8) Production from the Red Lake-Queen-Grayburg-San Andres Pool and the Northeast Red Lake-Glorieta-Yeso Pool will be downhole commingled in certain wells. Downhole commingling in those pools is pre-approved by Division Rule 303.C.

(7) Division Rule 303.B.4(a) contains provisions that require the separate metering of production from each lease when leases of diverse ownership are to be commingled.

(8) Each mineral interest owner (working, royalty, and overriding royalty) within the 1000-acre area was provided notice of the application. Only Occidental Permian Ltd. entered an appearance in this matter, and did not object to the application. In addition, the United States Bureau of Land Management has approved the lease commingling.

(9) Approval of this application will result in economic savings to the operator, is in the best interests of conservation, exhibits sound engineering principles, and will serve to prevent waste and protect correlative rights.

(10) The commingling facilities should be operated in accordance with the applicable provisions of Division Rule 303.

IT IS THEREFOREORDERED THAT:

(1) The Applicant, Devon Energy Production Company, L.P., is hereby authorized to surface commingle Red Lake-Queen-Grayburg-San Andres Pool and the Northeast Red Lake-Glorieta-Yeso Pool production from the following leases described below in Township 17 South, Range 27 East, N.M.P.M., Eddy County, New Mexico in a common, existing tank battery located in the NE/4 SW/4 (Unit K) of Section 34, Township 17 South, Range 27 East, N.M.P.M.

Leases to be added:

(a) Federal Lease NM 033865 comprising the N/2 SE/4 of Section 33;

(b) Federal Lease NM 29270 comprising the SE/4 SE/4 of Section 34;

_

Case No. 13630 Order No. R-10759-A Page 4

Existing Leases:

(c) Federal Lease NM 025528 comprising the N/2 NE/4, SW/4 NE/4, and S/2 SE/4 of Section 33;

(d) Federal Lease NM 056122 comprising the SE/4 NE/4 of Section 33;

(e) Federal Lease LC 026874-B comprising the SE/4 SW/4 of Section 33;

(t) Federal Lease NM 0557370 comprising the NE/4 and NW/4 SE/4 of Section 34;

(g) Federal Lease NM LC 064050-A comprising the E/2 NW/4 and NE/4 SE/4 of Section 34 and NW/4 SW/4 of Section 35; and

(h) Federal Lease LC 067849 comprising the W/2 NW/4 and SW/4 of Section 34; and

PROVIDED HOWEVER THAT: The facilities for said commingling of production shall be installed and maintained in a manner that will permit a determination of the production capacity of each of the wells on the subject leases at least once a month.

PROVIDED FURTHER THAT: The commingling facilities shall be installed and operated in accordance with the applicable provisions of Division Rule 303.

PROVIDED FURTHER THAT: Applicant shall conduct monthly productivity tests on each of the wells on the subject leases and shall file the results of said tests with the Division on Division Form C-115 each month.

PROVIDED FURTHER THAT: Applicant shall allocate production to each well based on the number of days each month a well produces.

(2) The operator shall notify the supervisor of the Artesia District Office of the Division prior to implementation of the commingling process, and at such time as wells are completed and production from said wells is included to the facility.

(3) It will be the responsibility of the operator to notify the transporter of this commingling authority.

(4) This Order No. R-10759-A supersedes Order No. R-10759.

Case No. 13630 Order No. R-10759-A Page 5

SEAL

(5) Jurisdiction of this case is retained for the entry of such further orders as the Division may deem necessary.

DONE at Santa Fe, New Mexico, on the day and year hereinabove designated.

STATE OF NEW MEXICO OIL CONSERVATION DIVISION

MARK E. FESMIRE, P.E. Director

 $\widehat{}$

.

EXHIBIT 2

								CURRENT PR				
dditional Leases	Lease Name	Legal Description	Additional Wells	API Numbers	Location	Pool Code/Name	Oil (BOD)	Gas (MCF)	BWPD	Gravity	BTU/cf	
IMNM0557370		S/2S/2 of Section 27	Eagle 27 O Federal 2	30-015-43186	M-S27-T17S-R27E	Red Lake; Glorieta - Yeso Northeast	0	0	0	0	0	
			Eagle 27 M Federal 8	30-015-43768	O-S27-T17S-R27E	Red Lake; Glorieta - Yeso Northeast	0	0	0	0	0	
Existing Leases	Lease Name	Legal Description	Existing Wells	API Numbers	Surface Location	Pool Code/Name	Oil (BOD)	Gas (MCF)	BWPD	Gravity	BTU/cf	
						Red Lake-Queen Grayburg San Andres and/or						
NMNM033865	Eagle 33 Federal	N/2SE/4 of Section 33	Eagle 33 Federal 17	30-015-34191	I-S33-T17S-R27E	Northeast Red Lake-Glorieta Yeso		14.53			1.3174	
						Red Lake-Queen Grayburg San Andres and/or						
			Eagle 33 Federal 18C	30-015-33830	I-S33-T17S-R27E	Northeast Red Lake-Glorieta Yeso						
				00.015.00005	L 000 T170 D075	Red Lake-Queen Grayburg San Andres and/or						
			Eagle 33 J Federal 21E	30-015-33835	J-S33-T17S-R27E	Northeast Red Lake-Glorieta Yeso						
												_
				30-015-doesn't		Red Lake-Queen Grayburg San Andres and/or						
NMNM29270	Eagle 34 Federal	SE/4SE/4 of Section 34	Eagle 34 Federal 37	exist	P-S34-T17S-R27E	Northeast Red Lake-Glorieta Yeso						
11 11 120270		02/402/4 0/ 00000/01/04		- CAISE	1 304-11/0-112/L							
						Red Lake-Queen Grayburg San Andres and/or						
			Eagle 34 Federal 38	30-015-32871	P-S34-T17S-R27E	Northeast Red Lake-Glorieta Yeso	0	15.07	0	0	1.3174	
									Ť			
						Red Lake-Queen Grayburg San Andres and/or						
			Eagle 34 P Federal 59	30-015-39767	P-S34-T17S-R27E	Northeast Red Lake-Glorieta Yeso	2.3	9.69	0	40.59	1.3174	
NMNM056122	Eagle 33 Federal	SE/4NE/4 of Section 33	Eagle 33 H Federal 8	30-015-29596	H-S33-T17S-R27E	Red Lake-Queen Grayburg San Andres	0	23.14	0	0	1.3174	
						Red Lake-Queen Grayburg San Andres and/or						
			Eagle 33 H Federal 23	30-015-34008	H-S33-T17S-R27E	Northeast Red Lake-Glorieta Yeso	0	0	0	0	0	
NMLC026874-B	Eagle 33 Federal	SE/4SW/4 of Section 33	Eagle 33 N Federal 10	30-015-29597	N-S33-T17S-R27E	Red Lake-Queen Grayburg San Andres	0	7.53	0	0	1.3174	_
		N/2NE/4, SW/4NE/4, and		00.015.00500	A 000 T170 D075	Badd also Outran Oranhung Can Andra						
NMNM025528	Eagle 33 Federal	S/2SE/4 of Section 33	Eagle 33 A Federal 2	30-015-29593	A-S33-T17S-R27E	Red Lake-Queen Grayburg San Andres		0.00			1 0174	
			Eagle 33 B Federal 4	30-015-29594	B-S33-T17S-R27E	Red Lake-Queen Grayburg San Andres	0			0	1.3174	
			Eagle 33 G Federal 6	30-015-29595	G-S33-T17S-R27E	Red Lake-Queen Grayburg San Andres	0	0 9.15		v	1 2174	
			Eagle 33 O Federal 12	30-015-29598	O-S33-T17S-R27E	Red Lake-Queen Grayburg San Andres	0	9.15	+ 0		1.3174	
						Red Lake-Queen Grayburg San Andres and/or						
			Eagle 33 O Federal 19C	30-015-33831	O-S33-T17S-R27E	Northeast Red Lake-Glorieta Yeso						
				00-013-00031	0-335-11/3-112/E							
						Red Lake-Queen Grayburg San Andres and/or						
			Eagle 33 O Federal 20	30-015-33832	O-S33-T17S-R27E	Northeast Red Lake-Glorieta Yeso	0	0	0	0	0	
			Eagle 33 P Federal 14	30-015-29599	P-S33-T17S-R27E	Red Lake-Queen Grayburg San Andres	0	-	-	v	1.3174	
				20000				0.50	t – Ť	Ť		
						Red Lake-Queen Grayburg San Andres and/or						
			Eagle 33 P Federal 15	30-015-33829	P-S33-T17S-R27E	Northeast Red Lake-Glorieta Yeso	0	0	0	0	0	
									1	, in the second se		
						Red Lake-Queen Grayburg San Andres and/or						
			Eagle 33 P Federal 16	30-015-34103	O-S33-T17S-R27E	Northeast Red Lake-Glorieta Yeso	0	0	0	0	0	
					,			ľ	† Ť	ľ		

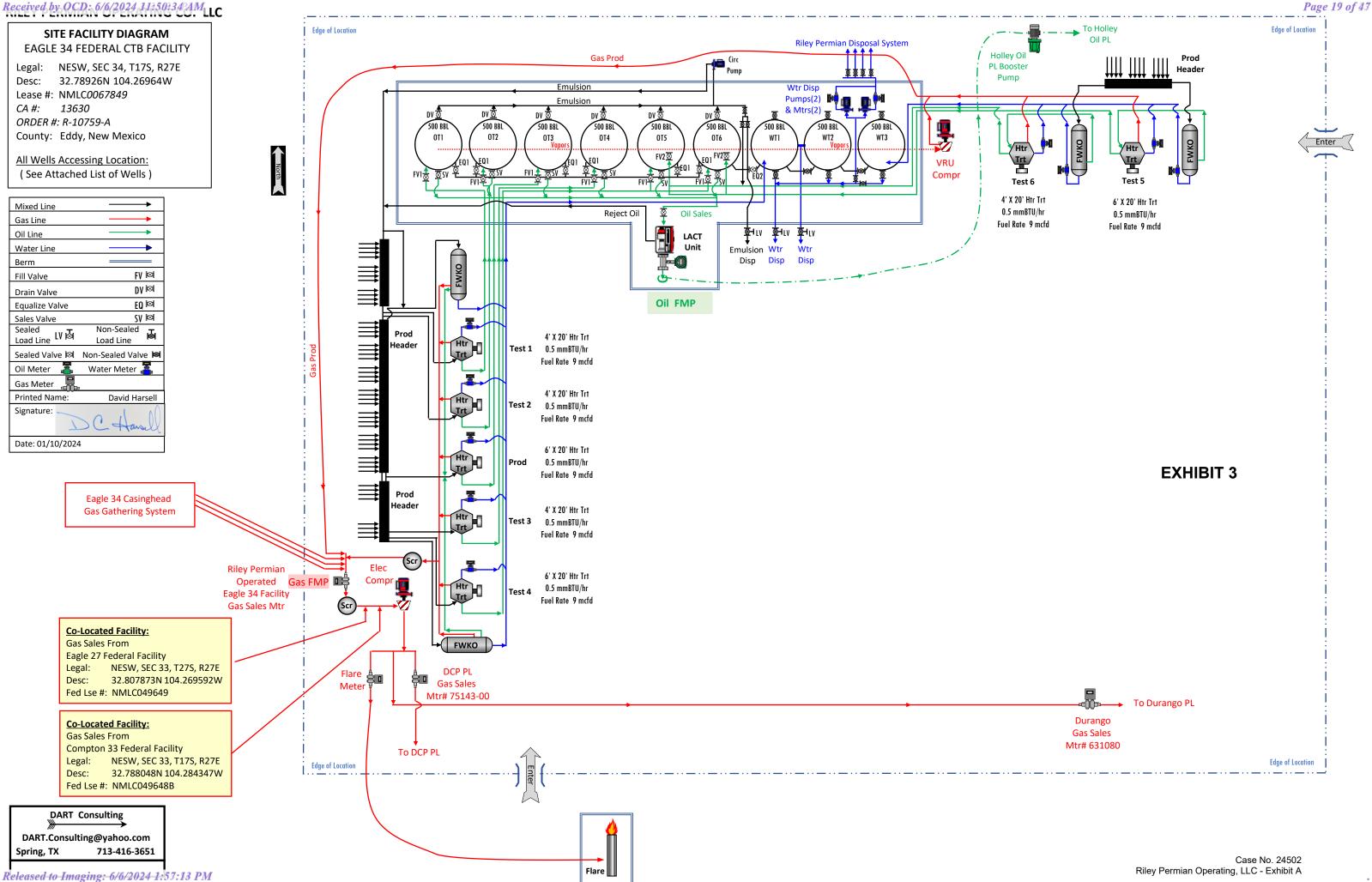
•

		NE/4 and NW/4SE/4 of				Red Lake-Queen Grayburg San Andres and/or					
MNM0557370	Eagle 34 Federal	Section 34	Eagle 34 A Federal 39	30-015-33195	A-S34-T17S-R27E	Northeast Red Lake-Glorieta Yeso	0	8.07	0	0	1.3174
						Red Lake-Queen Grayburg San Andres and/or					
			Eagle 34 A Federal 49	30-015-33624	A-S34-T17S-R27E	Northeast Red Lake-Glorieta Yeso	2.3	9.69	1.61	40.59	1.3174
						Red Lake-Queen Grayburg San Andres and/or					
			Eagle 34 B Federal 48	30-015-33273	B-S34-T17S-R27E	Northeast Red Lake-Glorieta Yeso					
						Red Lake-Queen Grayburg San Andres and/or					
			Eagle 34 B Federal 52	30-015-33274	B-S34-T17S-R27E	Northeast Red Lake-Glorieta Yeso					
						Red Lake-Queen Grayburg San Andres and/or					
			Eagle 34 G Federal 14	30-015-29636	G-S34-T17S-R27E	Northeast Red Lake-Glorieta Yeso					
						Red Lake-Queen Grayburg San Andres and/or					
			Eagle 34 G Federal 41	30-015-33182	G-S34-T17S-R27E	Northeast Red Lake-Glorieta Yeso	0	11.3	0	0	1.3174
						Red Lake-Queen Grayburg San Andres and/or					
			Eagle 34 G Federal 54 Eagle 34 H Federal 16	30-015-33261 30-015-29654	G-S34-T17S-R27E H-S34-T17S-R27E	Northeast Red Lake-Glorieta Yeso	2.3	11.84	1.61	40.59	1.3174
			Eagle 34 H Federal 16	30-015-29654	п-534-11/5-К2/Е	Red Lake-Queen Grayburg San Andres					
						Red Lake-Queen Grayburg San Andres and/or					
			Eagle 34 H Federal 42	30-015-33191	H-S34-T17S-R27E	Northeast Red Lake-Glorieta Yeso	0	8.07	0	0	1.3174
				00.015.00005		Red Lake-Queen Grayburg San Andres and/or		5.00		0	1 0174
			Eagle 34 H Federal 55	30-015-33265	H-S34-T17S-R27E	Northeast Red Lake-Glorieta Yeso	0	5.38	0	0	1.3174
						Red Lake-Queen Grayburg San Andres and/or					
			Eagle 34 J Federal 20	30-015-29641	J-S34-T17S-R27E	Northeast Red Lake-Glorieta Yeso	0	4.84	0	0	1.3174
			Forda 24 Fordaral 20	20.015.21724	L 004 T170 D070	Red Lake-Queen Grayburg San Andres and/or					
			Eagle 34 J Federal 29	30-015-31734	J-S34-T17S-R27E	Northeast Red Lake-Glorieta Yeso					
						Red Lake-Queen Grayburg San Andres and/or					
			Eagle 34 Federal 31	30-015-31736	J-S34-T17S-R27E	Northeast Red Lake-Glorieta Yeso	0	10.22	0	0	1.3174
		E/2NW/4 and NE/4SE/4				Red Lake-Queen Grayburg San Andres and/or					
NMLC064050-A	Eagle 34 Federal	of Section 34, and	Eagle 34 C Federal 51	30-015-33272	C-S34-T17S-R27E	Northeast Red Lake-Glorieta Yeso					
						Red Lake-Queen Grayburg San Andres and/or					
			Eagle 34 C Federal 47	30-015-33275	C-S34-T17S-R27E	Northeast Red Lake-Glorieta Yeso	0	21.52	0	0	1.3174
			Eagle 34 F Federal 12	30-015-29635	F-S34-T17S-R27E	Red Lake-Queen Grayburg San Andres					
						Red Lake-Queen Grayburg San Andres and/or					
			Eagle 34 F Federal 40	30-015-33236	F-S34-T17S-R27E	Northeast Red Lake-Glorieta Yeso	0	6.46	0	0	1.3174
						Red Lake-Queen Grayburg San Andres and/or					
			Eagle 34 F Federal 57	30-015-33535	F-S34-T17S-R27E	Northeast Red Lake-Glorieta Yeso	2.3	25.83	1.61	40.59	1.3174
			Eagle 34 Federal 18	30-015-29655	I-S34-T17S-R27E	Red Lake-Queen Grayburg San Andres					

.

		NW/4SW/4 of Section 35	Eagle 34 Federal 30 Eagle 34 I Federal 32 Eagle 35 L Federal 2 Eagle 35 Federal 3 Eagle 35 L Federal 4C	30-015-31735 30-015-31747 30-015-29633 30-015-31761	I-S34-T17S-R27E	Red Lake-Queen Grayburg San Andres and/or Northeast Red Lake-Glorieta Yeso Red Lake-Queen Grayburg San Andres and/or Northeast Red Lake-Glorieta Yeso Red Lake-Queen Grayburg San Andres	0	10.22	0	0	1.3174
		NW/4SW/4 of Section 35	Eagle 35 L Federal 2 Eagle 35 Federal 3	30-015-29633	L-S35-T17S-R27E	Northeast Red Lake-Glorieta Yeso	0	10.22	0	0	1.3174
		NW/4SW/4 of Section 35	Eagle 35 L Federal 2 Eagle 35 Federal 3	30-015-29633	L-S35-T17S-R27E		0		0	0	
		NW/4SW/4 of Section 35	Eagle 35 Federal 3			Red Lake-Queen Grayburg San Andres					
10067040			Eagle 35 Federal 3			Red Lake-Queen Grayburg San Andres					
41 0067940				30-015-31761	L 625 T176 D275						1
11 0067940				30-015-31761	1 C25 T17C D27F	Red Lake-Queen Grayburg San Andres and/or					
11 0067940			Eagle 35 L Federal 4C		L-030-11/0-KZ/E	Northeast Red Lake-Glorieta Yeso	0	31.75	0	0	1.3174
41 0067940				30-015-32836	L-S35-T17S-R27E	Red Lake-Queen Grayburg San Andres and/or Northeast Red Lake-Glorieta Yeso					
41 0067940											
VI C067040		W/2NW/4 and SW/4 of				Red Lake-Queen Grayburg San Andres and/or					
MLC067849 Ea	Eagle 34 Federal	Section 34	Eagle 34 D Federal 46C	30-015-33264	D-S34-T17S-G59	Northeast Red Lake-Glorieta Yeso					┼──╂─
						Red Lake-Queen Grayburg San Andres and/or					
			Eagle 34 D Federal 50	30-015-33262	D-S34-T17S-G59	Northeast Red Lake-Glorieta Yeso	0	5.92	0		1.3174
			Eagle 34 E Federal 10	30-015-29632	E-S34-T17S-R27E	Red Lake-Queen Grayburg San Andres	0	4.3	0	0	1.3174
						Red Lake-Queen Grayburg San Andres and/or					
			Eagle 34 E Federal 53	30-015-33463	E-S34-T17S-R27E	Northeast Red Lake-Glorieta Yeso					──
						Red Lake-Queen Grayburg San Andres and/or					
			Eagle 34 E Federal 56	30-015-33263	E-S34-T17S-R27E	Northeast Red Lake-Glorieta Yeso	0	0	0	0	0 0
			Eagle 34 K Federal 22	30-015-29642	K-S34-T17S-R27E	Red Lake-Queen Grayburg San Andres					+-+
			Eagle 34 K Federal 43	30-015-33192	K-S34-T17S-R27E	Red Lake-Queen Grayburg San Andres and/or Northeast Red Lake-Glorieta Yeso					
			Eagle 34 K Federal 44	30-015-33194	K-S34-T17S-R27E	Red Lake-Queen Grayburg San Andres and/or Northeast Red Lake-Glorieta Yeso					
			Eagle 34 L Federal 24	30-015-29643	L-S34-T17S-R27E	Red Lake-Queen Grayburg San Andres	0	0	0	0	0
			Eagle 34 L Federal 45	30-015-33237	L-S34-T17S-R27E	Red Lake-Queen Grayburg San Andres and/or Northeast Red Lake-Glorieta Yeso	0	8.07	0	C	1.3174
			Eagle 34 L Federal 58	30-015-33353	L-S34-T17S-R27E	Red Lake-Queen Grayburg San Andres and/or Northeast Red Lake-Glorieta Yeso					
			Eagle 34 M Federal 26	30-015-29644	M-S34-T17S-R27E	Red Lake-Queen Grayburg San Andres	0	8.61	0	0	1.3174
			Eagle 34 Federal 33	30-015-31763	M-S34-T17S-R27E	Red Lake-Queen Grayburg San Andres and/or Northeast Red Lake-Glorieta Yeso					
			Lagie 34 redeldi 33	30-013-31/03	1/1-304-11/3-K2/E	INUITIEAST NEU LAKE-GIUIIELA TESU					\vdash
				00.015.000.0		Red Lake-Queen Grayburg San Andres and/or				-	
			Eagle 34 Federal 35Q Eagle 34 N Federal 28	30-015-32841 30-015-29645	M-S34-T17S-R27E N-S34-T17S-R27E	Northeast Red Lake-Glorieta Yeso Red Lake-Queen Grayburg San Andres	0	8.07	0		1.3174 1.3174
			Eagle 34 Federal 34Q	30-015-32840	N-S34-T17S-R27E	Red Lake-Queen Grayburg San Andres and/or Northeast Red Lake-Glorieta Yeso	Ű	0.20			

.



Received by OCD: 6/6/2024 11:50:34AM

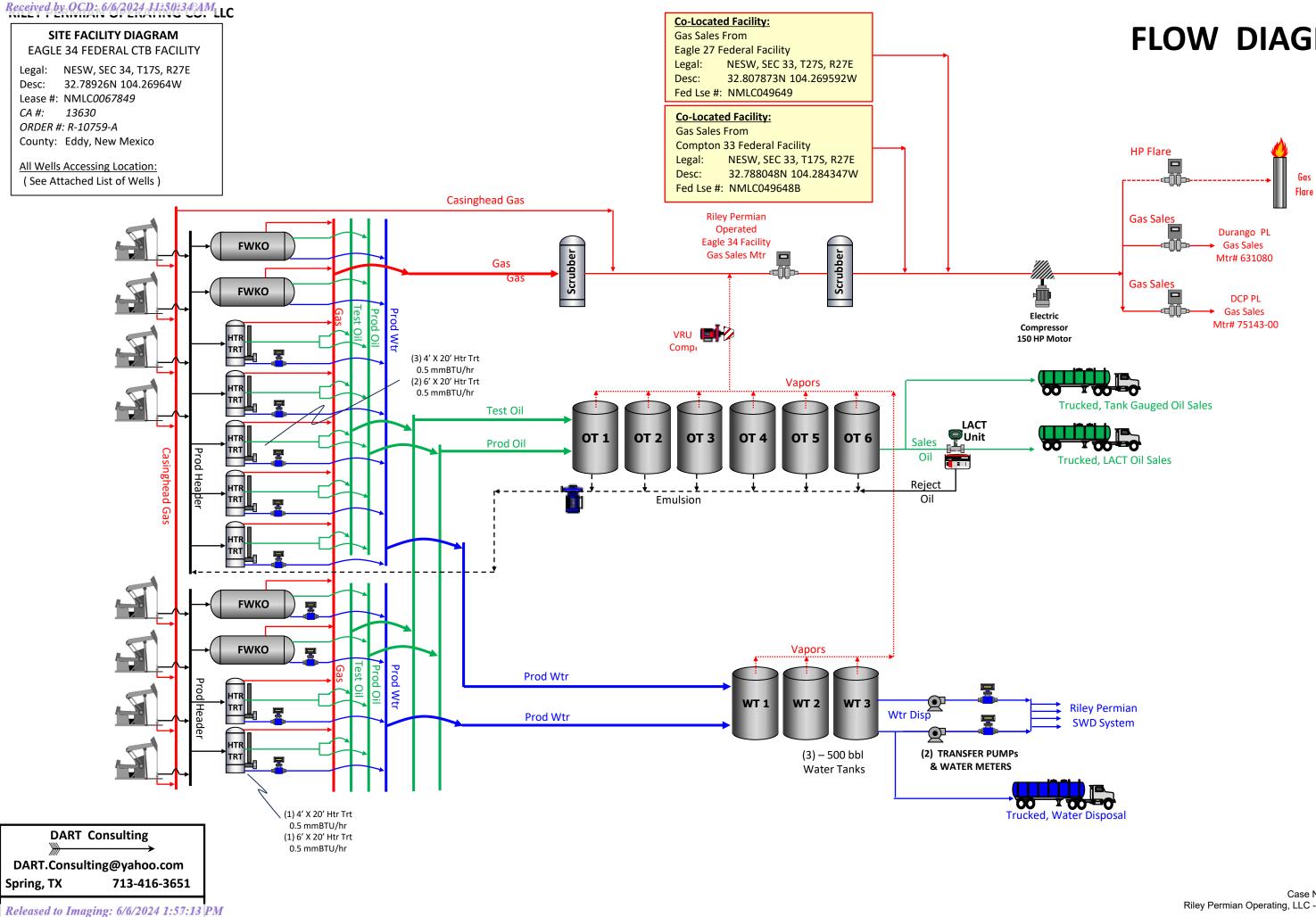
List of Wells Accessing Eagle 34 Facility

SI	TE FACILITY DIAGRAM
EAGLE	34 FEDERAL CTB FACILITY
Legal:	NESW, SEC 34, T17S, R27E
Desc:	32.78926N 104.26964w
Lease #:	NMLC0067849
CA #:	13630
ORDER #	: R-10759-A
County:	Eddy, New Mexico

All Wells Accessing Location:

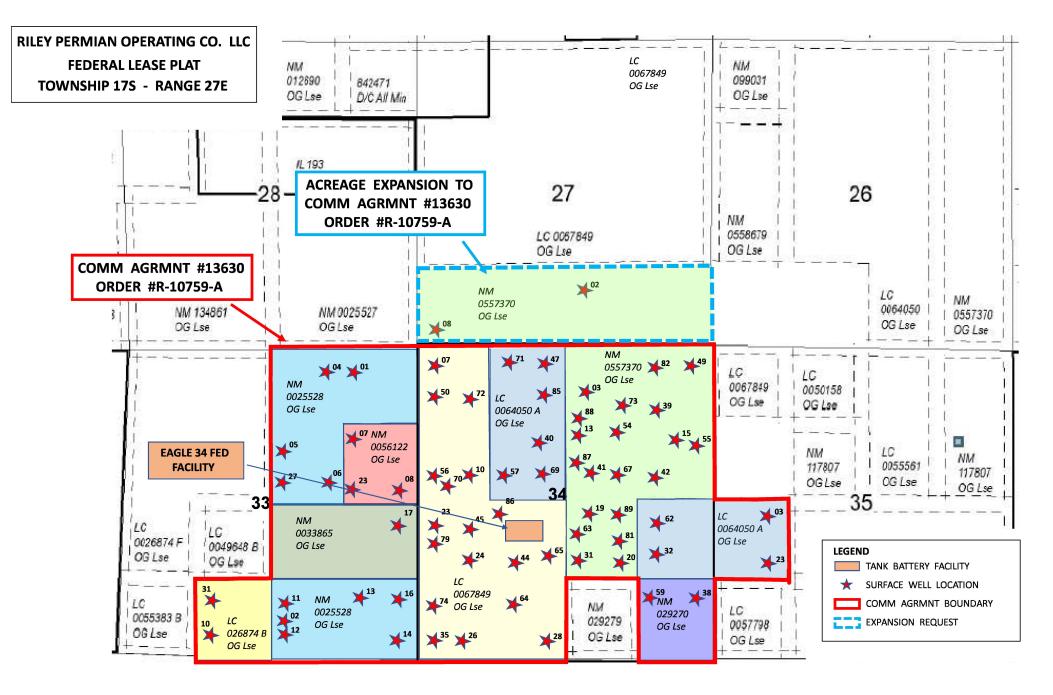
								Prop	1									
CompletionName	API#	UL*	Sec	Twn	Rng	Fed Lse#	CA#	Code#		CompletionName	API#	UL*	Sec	Twn	Rng	Fed Lse#	CA#	
agle 33 N Federal 10	3001529597	Ν	33	17S	27E	NMLC026874B	13630	334359		Eagle 34 A Federal 39	3001533195	А	34	17S	27E	NMNM0557370	13630	
agle 33 N Federal 31	3001542263	Ν	33	17S	27E	NMLC026874B	13630	334359		Eagle 34 A Federal 49		А	34	17S	27E	NMNM0557370	13630	
agle 34 C Federal 47	3001533275	С	34	17S	27E	NMLC064050A	13630	334363		Eagle 34 A Federal 82	3001543887	А	34	17S	27E	NMNM0557370	13630	
agle 34 C Federal 71	3001541218	С	34	17S	27E	NMLC064050A	13630	334363		Eagle 34 B Federal 03	3001529109	В	34	17S	27E	NMNM0557370	13630	
agle 34 C Federal 85	3001543813	С	34	17S	27E	NMLC064050A	13630	334363	_	Eagle 34 B Federal 73	3001543279	В	34	17S	27E	NMNM0557370	13630	
agle 34 F Federal 40	3001533236	F	34	17S	27E	NMLC064050A	13630	334366		Eagle 34 Federal 31	3001531736	J	34	17S	27E	NMNM0557370	13630	
agle 34 F Federal 57	3001533535	F	34	17S	27E	NMLC064050A	13630	334366		Eagle 34 G Federal 13	3001529085	G	34	17S	27E	NMNM0557370	13630	
agle 34 F Federal 69	3001541287	F	34	17S	27E	NMLC064050A	13630	334366		Eagle 34 G Federal 41	3001533182	G	34	17S	27E	NMNM0557370	13630	
agle 34 I Federal 62	3001541285	- I	34	17S	27E	NMLC064050A	13630	334370		Eagle 34 G Federal 54	3001533261	G	34	17S	27E	NMNM0557370	13630	
agle 35 Federal 03	3001531761	L	35	17S	27E	NMLC064050A	13630	334382		Eagle 34 G Federal 67	3001541432	G	34	17S	27E	NMNM0557370	13630	
agle 35 L Federal 23	3001541441	L	35	17S	27E	NMLC064050A	13630	334384		Eagle 34 G Federal 87	3001543770	G	34	17S	27E	NMNM0557370	13630	
agle 34 D Federal 07	3001529095	D	34	17S	27E	NMLC067849	13630	334364		Eagle 34 G Federal 88	3001544021	G	34	17S	27E	NMNM0557370	13630	
agle 34 D Federal 50	3001533262	D	34	17S	27E	NMLC067849	13630	334364		Eagle 34 H Federal 15	3001529110	Н	34	17S	27E	NMNM0557370	13630	
agle 34 D Federal 72	3001541216	D	34	17S	27E	NMLC067849	13630	334364		Eagle 34 H Federal 42	3001533191	Н	34	17S	27E	NMNM0557370	13630	
agle 34 E Federal 10	3001529632	Е	34	17S	27E	NMLC067849	13630	334365		Eagle 34 H Federal 55	3001533265	Н	34	17S	27E	NMNM0557370	13630	
agle 34 E Federal 56	3001533263	Е	34	17S	27E	NMLC067849	13630	334365		Eagle 34 J Federal 19	3001529111	J	34	17S	27E	NMNM0557370	13630	
agle 34 E Federal 70	3001541217	Е	34	17S	27E	NMLC067849	13630	334365		Eagle 34 J Federal 20	3001529641	J	34	17S	27E	NMNM0557370	13630	
agle 34 Federal 35Q	3001532841	М	34	17S	27E	NMLC067849	13630	334367		Eagle 34 J Federal 63	3001541446	J	34	17S	27E	NMNM0557370	13630	
agle 34 K Federal 44	3001533194	К	34	17S	27E	NMLC067849	13630	334372		Eagle 34 J Federal 81	3001543772	J	34	17S	27E	NMNM0557370	13630	
agle 34 K Federal 65	3001541433	К	34	17S	27E	NMLC067849	13630	334372		Eagle 34 J Federal 89	3001544018	J	34	17S	27E	NMNM0557370	13630	
agle 34 K Federal 77	3001543886	К	34	17S	27E	NMLC067849	13630	334372		Eagle 33 H Federal 07	3001529094	Н	33	17S	27E	NMNM056122	13630	
agle 34 K Federal 86	3001543863	К	34	17S	27E	NMLC067849	13630	334372		Eagle 33 H Federal 08	3001529596	Н	33	17S	27E	NMNM056122	13630	
agle 34 L Federal 23	3001529113	L	34	17S	27E	NMLC067849	13630	334373		Eagle 33 H Federal 23	3001534008	Н	33	17S	27E	NMNM056122	13630	
agle 34 L Federal 24	3001529643	L	34	17S	27E	NMLC067849	13630	334373		Eagle 34 Federal 38	3001532871	Р	34	17S	27E	NMNM29270	13630	
agle 34 L Federal 45	3001533237	L	34	17S	27E	NMLC067849	13630	334373		Eagle 34 P Federal 59	3001539767	Р	34	17S	27E	NMNM29270	13630	
agle 34 L Federal 79	3001542522	L	34	17S	27E	NMLC067849	13630	334373		_								
agle 34 M Federal 26	3001529644	М	34	17S	27E	NMLC067849	13630	334374										
agle 34 M Federal 74	3001542640	М	34	17S	27E	NMLC067849	13630	334374										
agle 34 N Federal 28	3001529645	Ν	34	17S	27E	NMLC067849	13630	334375										
agle 34 N Federal 64			34	17S	27E	NMLC067849	13630	334375										
agle 33 A Federal 01	3001529106	А	33	17S	27E	NMNM025528	13630	334352										
agle 33 B Federal 04	3001529594	В	33	17S	27E	NMNM025528	13630	334353										
agle 33 G Federal 05	3001529107	G	33	17S	27E	NMNM025528	13630	334355										
agle 33 G Federal 06	3001529595	G	33	17S	27E	NMNM025528	13630	334355										
agle 33 G Federal 27	3001541226	G	33	17S	27E	NMNM025528	13630	334355										
agle 33 O Federal 11			33	17S	27E	NMNM025528	13630	334178										
agle 33 O Federal 12			33			NMNM025528		334178										
agle 33 P Federal 13			33			NMNM025528		334176										
agle 33 P Federal 14			33			NMNM025528		334176										
agle 33 P Federal 16			33			NMNM025528		334176										
-	3001532494		33			NMNM025528		334406										
agle 33 Federal 17						NMNM033865		334357										





FLOW DIAGRAM

EXHIBIT 4



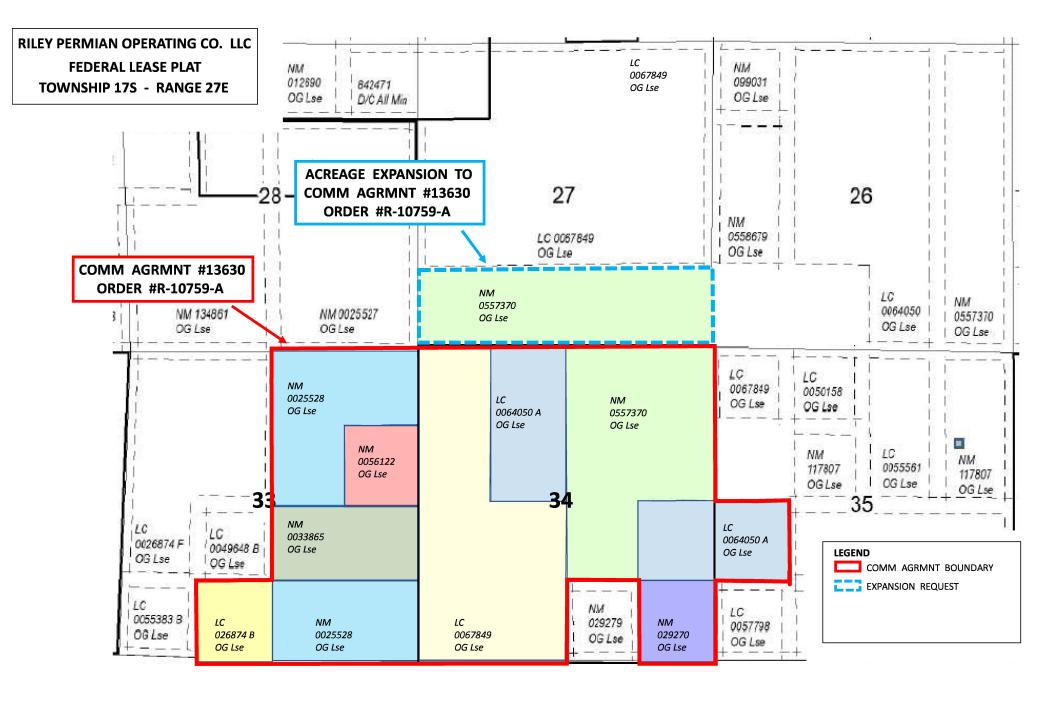


EXHIBIT 5

OFFICE LOCATIONS

COLORADO

NEW MEXICO

WYOMING

BEATTY & WOZNIAK, P.C.

ATTORNEYS AT LAW 500 DON GASPAR AVENUE SANTA FE, NEW MEXICO 87505 TELEPHONE 505-983-8545 FAX 1-800-886-6566 www.bwenergylaw.com

MIGUEL SUAZO

(505) 946-2090 msuazo@bwenergylaw.com

May 1, 2023

VIA CERTIFIED MAIL RETURN RECEIPT REQUESTED

TO: ALL INTEREST OWNERS SUBJECT TO SPACING AND POOLING PROCEEDINGS

Re: Application of Riley Permian Operating Company, LLC to authorize pool and lease commingling and to amend existing commingling order, Order No. R-10759-A, Eddy County, New Mexico

Dear Interest Owners:

This letter is to advise you that Riley Permian Operating Company, LLC ("Riley") has filed the enclosed application on this day with the New Mexico Oil Conservation Division. The application seeks to authorize pool and lease commingling and to amend existing commingling order, Order No. R-10759-A.

You are being notified as an interest owner. Any objection to this application must be filed in writing within twenty days from this date at the Division's Santa Fe office located at 1220 South St. Francis Drive, Santa Fe, New Mexico, 87505. If no objection is received within this twentyday period, the Division may approve this application administratively.

This notice is to advise you that the enclosed application for surface commingling is for the wells referenced in the enclosed application. In accordance with Rule 19.15.12.10(C)(4)(g) NMAC, Riley requests the authorization to include additional pools or spacing units, within the defined parameters set forth in the Order for future additions.

If you have any questions about this matter, please contact Mark Smith at (405) 415-8925 or at <u>marksmith@rileypermian.com</u>.

Sincerely,

Miguel Suazo *Attorney for Riley Permin Operating Company, LLC*

Received by OCD: 6/6/2024 11350334PAM

DWNER	ADDRESS1	ADDRESS2	CITY	STATE	ZIP	TYPE_INT
NN R ALLEN	6283 OLD CLOVIS HIGHWAY		ROSWELL	NM	88201	OR
POLLO PERMIAN, LLC	PO BOX 14779		OKLAHOMA CITY	OK	73113	OR
USTIN WRIGHT	113 METCALFE		HOPKINSVILLE	KY	42240	OR
ECKY COOPER	PO BOX 1482		SONOITA	AZ	85637	OR
RIAN DAVID ARNESON	P.O. BOX 914		HOPLAND	CA	95449	OR
RITT ALLEN BAILEY	170 BUCKNER RIDGE LANE		MADISONVILLE	KY	42431	OR
RYAN W WELCH	1764 S PAIGE CREEK PLACE		TUCSON	AZ	85764	OR
LAIRE ANN IVERSON REV LIV TRS	C/O PAMELA J. BURKE, TRUSTEE	P O BOX 10508	MIDLAND	TX	79702	OR
LAIRE IVERSON	9101 N. 100TH EAST AVE		OWASSO	OK	74055	OR
OKE FAMILY TRUST	GLORIA MEFFORD, TRUSTEE	17158 HWY 5	ELDORADO	OK	73537	OR
DWARD J BOLLIG JR	PO BOX 995		UKIAH	CA	95482	OR
GP REVOCABLE LIVING TRUST	PAMELA J. BURKE, TRUSTEE	PO BOX 10508	MIDLAND	TX	79702	OR
RIN COFRIN REVOCABLE TRUST	43 CAMINO ARROYO PLACE		PALM DESERT	CA	92260	OR
ILLMAN ROYALTIES, LP	1415 S VOSS, SUITE 110-105		HOUSTON	TX	77057	OR
W LAND COMPANY, LLC	3711 N. CLASSEN BLVD		OKLAHOMA CITY	ОК	73118	OR
AMES GARY WELCH	9307 SAM RAYBURN CT		CYPRESS	TX	77433	OR
MES S EVARTS	2301 REESE DR		CLOVIS	NM	88101	OR
NE ANN HUDSON DAVIS	6770 WOLF CREEK COURT		RIO RANCHO	NM	87144	OR
AN SEYBERT	14618 TYLER FOOTE ROAD #92		NEVADA CITY	CA	95959	OR
DAN A HUDSON	660 CAMINO DE LOS MARES	APT 337	SAN CLEMENTE	CA	92673	OR
DE LAMAR GUY	6104 BANDERA AVE NO. D		DALLAS	тх	75225	OR
DHN C EVARTS	704 PENSACOLA AVE		ATMORE	AL	36502	OR
DHNNY DOYAL GILBERT	1719 HOLLY LANE		PAMPA	TX	79065	OR
DNEL SUSAN GRASSO	11 OCEAN RIDGE		LAGUNA NIGUEL	CA	92677	OR
JLIA MAY LUTZ	2618 MARLBORO STREET		LUBBOCK	TX	79415	OR
		11525 LINDSEY GARD				OR
JLIA TERRI WELCH AREN SCHROEDER	AS HER SOLE AND SEPARATE PROPERTY 2139 SPRING CREEK ROAD	11525 LINDSET GAND	LEBANON	TX TN	75709	OR
					37087	
ATHY GAIL BRAWLEY	PO BOX 121	DO DOV 40500	MACK	CO	81525	OR
IP REVOCABLE LIVING TRUST	PAMELA J. BURKE, TRUSTEE	PO BOX 10508	MIDLAND	TX	79702	OR
DA ROSE, LLC	3016 N COUNTRY CLUB ROAD		DUNCAN	OK	73533	OR
IARIAN WELCH PENDERGRASS	2705 GAYE DRIVE		ROSWELL	NM	88201	OR
ELISSA BAILEY GOBIN	1799 PROVIDENCE RD		PROVIDENCE	KY	42450	OR
IICHAEL IRWIN WELCH	AS HIS SOLE AND SEPARATE PROPERTY	5317 CR 7675	LUBBOCK	TX	79424	OR
ONTE J MONTGOMERY	208 HOBBS STREET		SAN ANGELO	TX	76903	OR
CCIDENTAL PERMIAN LTD	PO BOX 841803		DALLAS	TX	75284	
FFICE OF NATURAL RESOURCES REVENUE	P.O. Box 25627		Denver	CO	80225	FED
ATRICIA B SCHENK	14615 CRESCENT VALLEY DR. N.W.		GIG HARBOR	WA	98332	OR
ECOS ROYALTY, LLC	1455 WEST LOOP SOUTH, SUITE 230		HOUSTON	TX	77027	OR
HOEBE WELCH	20350 MARSH CREEK ROAD		BRENTWOOD	CA	94513	OR
EBECCA WILD, A MARRIED WOMAN	12620 DOYLE RD		KRUM	TX	76249	OR
ICHARD S EVARTS	2108 W BULLOCK AVE		ARTESIA	NM	88210	OR
OBERT EVARTS	P O BOX 873		CARLSBAD	NM	882210873	OR
OBERT WELCH	839 S. SUNSET CYN. DRIVE		BURBANK	CA	91501	OR
OBERT WELCH GILLESPIE	186 SIERRA VIEW		PASADENA	CA	91105	OR
USSELL EDWARD GUY	101 W MAIN ST		ARTESIA	NM	88210	OR
J IVERSON III	PO BOX 4095		MIDLAND	TX	79704	OR
ANDRA LEIGH TERRY	PO BOX 222010		EL PASO	ТХ	79913	OR
ANDRA SCHALLER REVOCABLE TRUST	1721 ANTLER LANE		FINKSBURG	MD	21048	OR
EGFRIED IVERSON III RV LV TR	C/O PAMELA J. BURKE, TRUSTEE	P O BOX 10508	MIDLAND	ТХ	79702	OR
LVERBACK O-1, LLC	19707 WEST IH 10	STE. 201	SAN ANTONIO	ТХ	78257	WI
ACY WELCH GREEN	PO BOX 164		SONOITA	AZ	85637	OR
AFFORD BAILEY	809 E WALNUT ST		DAWSON SPRINGS	KY	42408	OR
JMMIT OVERSEAS EXPLORATION	PO BOX 271127		LITTLETON	CO	80127-1127	OR
JSAN LYNN TERRY REVOCABLE TRUST	SUSAN LYNN TERRY, TRUSTEE	PO BOX 90370	ALBUQUERQUE	NM	87199	OR
G PROPERTIES LP	PARTNER ANDREW S IVERSON PRES	PO BOX 30370 PO BOX 10508	MIDLAND	TX	79702-0000	OR
W INVESTMENTS LLC	P O BOX 301535	1 0 007 10000	DALLAS	TX	75303-1535	WI
	204 153RD PLACE SE					
		DOV 410	BELLEVUE	WA	98007	OR
RIGG OIL & GAS LIMITED PSH	18291 N. PIMA ROAD, STE. 110	BOX 410	SCOTTSDALE	AZ	85255	OR
TO HOLDINGS LLC	PO BOX 840780		DALLAS	TX	75284-0780	OR
ATES BROTHERS	PO BOX 1394		ARTESIA	NM	88211-1394	OR
DLANDA JUANITA BURKEHOLDER	613 141ST COURT SE	APT. D107	BELLEVUE	WA	98007	OR
PZ DELAWARE I LLC	PO BOX 840133		DALLAS	ТХ	75284-0133	OR
ureau of Land Management	Attn: Kyle Paradis	301 Dinosaur Trail	Santa Fe	NM	0	7508

•

STATE OF NEW MEXICO ENERGY, MINERALS, AND NATURAL RESOURCES DEPARTMENT OIL CONSERVATION DIVISION

APPLICATION OF RILEY PERMIAN OPERATING COMPANY, LLC TO AUTHORIZE POOL AND LEASE COMMINGLING AND TO AMEND EXISTING COMMINGLING ORDER, ORDER NO. R-10759-A, EDDY COUNTY, NEW MEXICO

CASE NO. 24502

AFFIDAVIT OF MARK SMITH

Mark Smith, being first duly sworn upon oath, deposes and states as follows:

1. My name is Mark Smith, and I am employed by Riley Permian Operating Company, LLC ("Riley") as a Senior Landman.

2. I have previously testified before the New Mexico Oil Conservation Division ("Division"), and my qualifications as an expert in petroleum land matters were accepted and made a matter of record. I have several years of experience in petroleum land matters, and I have worked directly or in a supervisory role with the properties that are the subject of these matters.

3. I am familiar with the Application filed by Riley in this case and the status of the lands in the subject lands.

4. Under Case No. 24502, Riley seeks to add additional leases and pools to the surface and pool commingling order approved by Order R-10759-A for the Eagle "34" Tank Battery located in the NE¼SW¼ (Unit K) of Section 34, Township 17 South, Range 27 East, N.M.P.M., Eddy County, New Mexico.

Received by OCD: 6/6/2024 11:50:34 AM

Received by OCD: 6/6/2024 11:50:34 AM

5. The Application includes a completed Form C-107-B Application for Surface Commingling (Diverse Ownership) to add two additional wells and an additional lease to the surface and pool commingling order approved by Order R-10759-A.

6. Applicant is the operator of the Northeast Red Lake Glorieta-Yeso Pool and the Red Lake Queen-Grayburg-San Andres Pool underlying United States Oil and Gas Leases NM 056122, LC 026874-B, NM 025528, NM 0557370, LC 064050-A, LC 067849, NM 033865, and NM 29270, which comprise all or parts of Sections 33, 34 and 35, Township 17 South, Range 27 East, N.M.P.M., Eddy County, New Mexico.

7. Applicant seeks to include those portions of United States Oil and Gas Lease NM 0557370, lying outside the existing order and comprising the S/2S/2 of Section 27, Township 17 South, Range 27 East, N.M.P.M., Eddy County, New Mexico.

8. In addition to the lease, Riley requests approval to add two new wells, the Eagle 27 Federal #02 and the Eagle 27 Federal #08, for surface commingling.

9. In accordance with Rule 19.15.12.10(C)(4)(g) NMAC, Riley requests authorization to include additional pools, leases, or spacing units, within the defined parameters set forth in the Order for future additions.

10. Riley provided notice of the Application to the interest owners as required by Rules 19.15.12.10(C)(4) and 19.15.4.12 NMAC.

11. The granting of this Application is in the best interest of conservation, the prevention of waste, and the protection of correlative rights, and will avoid the drilling of unnecessary wells.

12. I hereby swear that to the best of my knowledge and belief, all of the matters set forth herein and in the exhibits are true, correct, and accurate.

[Remainder of page left intentionally blank]

Case No. 24502 Riley Permian Operating, LLC - Exhibit B Released to Imaging: 6/6/2024 1:57:13 PM

•

FURTHER AFFIANT SAYETH NOT.

Dated this $\underline{44}$ day of June, 2024.

Mark Smith Riley Permian Operating Company, LLC

STATE OF OKLAHOMA

CITY OF OKLAHOMA CITY AND COUNTY OF OKLAHOMA

The foregoing instrument was subscribed and sworn to before me this _____ day of _____, 2024, by Mark Smith, Senior Landman for Riley Permian Operating Company, LLC.

Witness my hand and official seal.

My commission expires: <u>3-15-2026</u>



)) ss.

)

Page 29 of 47

Released to Imaging: 6/6/2024 1:57:13 PM

STATE OF NEW MEXICO ENERGY, MINERALS AND NATURAL RESOURCES DEPARTMENT **OIL CONSERVATION DIVISION**

APPLICATION OF RILEY PERMIAN OPERATING COMPANY, LLC TO AUTHORIZE POOL AND COMMINGLING LEASE AND TO AMEND EXISTING COMMINGLING ORDER, ORDER NO. R-**10759-A, EDDY COUNTY, NEW MEXICO**

CASE NO. 24502

AFFIDAVIT

STATE OF TEXAS)
) ss.
CITY AND COUNTY OF DALLAS)

Sophia A. Graham, attorney in fact and authorized representative of Riley Permian Operating Company, LLC ("Riley"), the Applicant herein, being first duly sworn, upon oath, states that the Applicant has notified each interest owner of above-referenced Application by sending them Notice Letters dated May 1, 2024, along with the Application and the corresponding attachments via U.S. Postal Service Certified Mail. Further, Applicant advised the interest owners on how they may file an objection with the New Mexico Oil Conservation Division. Notice was delivered to the interested parties on or about May 4, 2024, as shown on certified mail receipts attached as Exhibit C.

Applicant also published notice of the Application in the Carlsbad Current Argus on June 2, 2023. Proof of receipts is shown on Exhibit D.

a a Gicham

SUBSCRIBED AND SWORN to before me on June 5^+ , 2024 by Sophia A. Graham.

My commission expires: 08/01/2026

NOTARY PUBLIC



OFFICE LOCATIONS

COLORADO

NEW MEXICO

WYOMING

BEATTY & WOZNIAK, P.C.

ATTORNEYS AT LAW 500 DON GASPAR AVENUE SANTA FE, NEW MEXICO 87505 TELEPHONE 505-983-8545 FAX 1-800-886-6566 www.bwenergylaw.com

MIGUEL SUAZO

(505) 946-2090 msuazo@bwenergylaw.com

May 1, 2023

VIA CERTIFIED MAIL RETURN RECEIPT REQUESTED

TO: ALL INTEREST OWNERS SUBJECT TO SPACING AND POOLING PROCEEDINGS

Re: Application of Riley Permian Operating Company, LLC to authorize pool and lease commingling and to amend existing commingling order, Order No. R-10759-A, Eddy County, New Mexico

Dear Interest Owners:

This letter is to advise you that Riley Permian Operating Company, LLC ("Riley") has filed the enclosed application on this day with the New Mexico Oil Conservation Division. The application seeks to authorize pool and lease commingling and to amend existing commingling order, Order No. R-10759-A.

You are being notified as an interest owner. Any objection to this application must be filed in writing within twenty days from this date at the Division's Santa Fe office located at 1220 South St. Francis Drive, Santa Fe, New Mexico, 87505. If no objection is received within this twentyday period, the Division may approve this application administratively.

This notice is to advise you that the enclosed application for surface commingling is for the wells referenced in the enclosed application. In accordance with Rule 19.15.12.10(C)(4)(g) NMAC, Riley requests the authorization to include additional pools or spacing units, within the defined parameters set forth in the Order for future additions.

If you have any questions about this matter, please contact Mark Smith at (405) 415-8925 or at marksmith@rileypermian.com.

Sincerely,

Miguel Suazo *Attorney for Riley Permin Operating Company, LLC*




































9310.0005 JULIA TERRI WELCH AS HER SOLE AND SEPARATE PROPERTY 11525 LINDSEY GARDEN DR TYLER, TX 75709

54959

SENDER: COMPLETE THIS SECTION	COMPLETE THIS SECTION ON DELIVERY		
 Complete items 1, 2, and 3. Print your name and address on the reverse so that we can return the card to you. Attach this card to the back of the mailpiece, or on the front if space permits. 		Agent Addressee of Delivery	
. Article Addressed to:	D. Is delivery address different from item 1?	los	
9310.0005 JULIA TERRI WELCH AS HER SOLE AND SEPARATE PROPERTY 11525 LINDSEY GARDEN DR TYLER, TX 75709	If YES, enter delivery address below:		
9590 9402 8474 3186 4739 15 Article Number (Transfer from service label)	3. Service Type Priority Mail E Adult Signature Registered Mi Addft Signature Restricted Delivery Registered Mi Certified Mail® Delivery Collect on Delivery Signature Cor Collect on Delivery Signature Cor Mail Restricted Delivery	Il Restricted Il Restricted firmation™ firmation	E 731 52 1 0105/24/24 RETURN TO SENDER UNCLAIMED UNABLE TO FORWARD
9589 0710 5270 0749 9123 S Form 3811, July 2020 PSN 7530-02-000-9053	Mail Restricted Delivery	Receip	





US POSTAGE \$009.929 First-Class - IMI

9310.0005 PHOEBE WELCH 20350 MARSH CREEK ROAD BRENTWOOD, CA 94513

SENDER: COMPLETE THIS SECTION	COMPLETE THIS SECTION ON DELIVERY
 Complete items 1, 2, and 3. Print your name and address on the reverse so that we can return the card to you. Attach this card to the back of the mailpiece, or on the front if space permits. Article Addressed to: 	A. Signature A. Signature X B. Received by (Printed Name) C. Date of Delivery
9310.0005 PHOEBE WELCH	D. Is delivery address different from item 1? If YES, enter delivery address below: No
20350 MARSH CREEK ROAD BRENTWOOD, CA 94513	
20350 MARSH CREEK ROAD	3. Service Type □ Priority Mail Express® □ Adult Signature □ Registered Mail™ □ Adult Signature Restricted Delivery □ Registered Mail™ □ Certified Mail® □ Registered Mail™ □ Certified Mail® □ Signature Confirmation™ □ Collect on Delivery □ Signature Confirmation™ □ Collect on Delivery Restricted Delivery □ Signature Confirmation™

PS Form 3811, July 2020 PSN 7530-02-000-9053

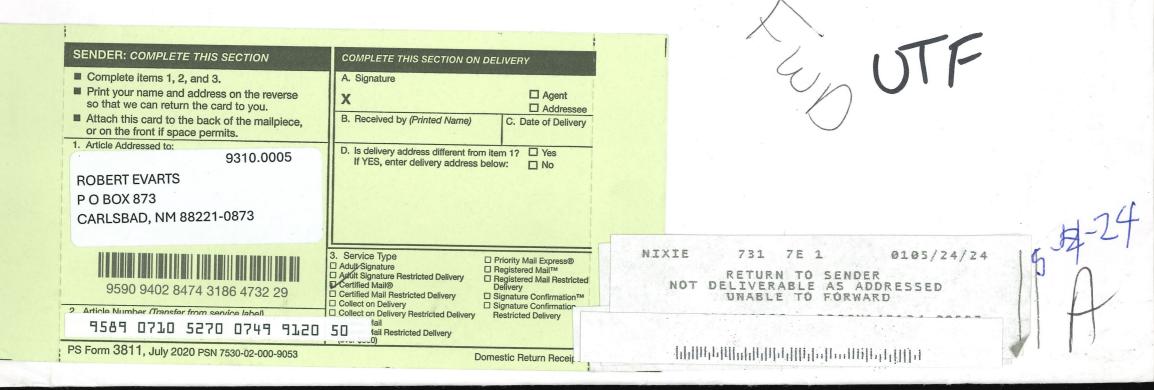
PS Form 3800, January 2023 PSN 7530-02-000-9047 See Reverse for Instruct

Domestic Return Receipt





9310.0005 ROBERT EVARTS P O BOX 873 CARLSBAD, NM 88221-0873





PO Box 631667 Cincinnati, OH 45263-1667

AFFIDAVIT OF PUBLICATION

Rachael Ketchledge Beatty & Wozniak, P.C. 1675 Broadway # 600 Denver CO 80202-4692

STATE OF WISCONSIN, COUNTY OF BROWN

The Carlsbad Current Argus, a newspaper published in the city of Carlsbad, Eddy County, State of New Mexico, and personal knowledge of the facts herein state and that the notice hereto annexed was Published in said newspapers in the issue:

06/02/2024

and that the fees charged are legal. Sworn to and subscribed before on 06/02/2024

Mult Records Moran Junty of Brown 2.14.28 Legal Clerk Notary, State of WI, County of Brown

My commission expires

Publication Cost:	\$273.40	
Tax Amount:	\$20.22	
Payment Cost:	\$293.62	
Order No:	10229137	# of Copies:
Customer No:	1367010	1
PO #:		

THIS IS NOT AN INVOICE!

Please do not use this form for payment remittance.

KEEGAN MORAN Notary Public State of Wisconsin

=

LEGAL NOTICE JUNE 2, 2024

STATE OF NEW MEXICO ENERGY, MINERALS, AND NATURAL RESOURCES DEPARTMENT OIL CONSERVATION DIVISION, SANTA FE, NEW MEXICO

The State of New Mexico, Energy Minerals and Natural Resources Depart-ment, Oil Conservation Division ("Division") hereby gives notice that the Division will hold public hearings before a hearing examiner on the following case. following case.

hedring examiner on the following case. The hearing will be conducted on Thursday, June 13, 2024, beginning at 8:15 A.M in a hybrid fash-ion, both in-person at the Energy, Minerals, Natural Resources Department, Wendell Chino Building, Pecos Hall, 120 South St. Francis Drive, 1st Floor, Santa Fe, NM 87505 and via the WebEx virtual meeting platform. To view the hearing docket and to determine how to partici-pate in the electronic hear-ing, visit the Division's website at: http://www.emnrd.state.n m.us/OCD/hearing-info/ Sheila.Apodaca@emnrd.tm .gov. Documents filed in the case may also be viewed at https://ocdimage.emnrd.sta et.nm.us/imaging/CaseFile Criteria.aspx. If you are an individual with a disability who needs a reader, ampli-fier, qualified sign language interpreter, or other form of auxiliary aid or service to attend or participate in the hearing, contact Sheila Apodaca or the New Mexico Relay Network at 1-800-659-1779, no later than June 3, 2024. STATE OF NEW MEXICO

STATE OF NEW MEXICO TO: All named parties and persons having any right, title, interest or claim in the following case and notice to the public.

(NOTE: All land descrip-tions herein refer to the New Mexico Principal Meridian whether or not so stated.)

To: All interested parties, including: Ann R Allen; Apollo Permian, LLC; Austin Wright; Becky Cooper; Brian David Arne-son; Britt Allen Bailey; Bryan W Welch; Claire Ann Iverson Rev. Liv. Trust; Claire Iverson; Coke Family Trust; Edward J Bollig Jr; EGP Revocable Living Trust; Erin Cofrin Revocable Trust; Hillman Royalties, Lp; HW Land Company, LLC; James Gary Welch; James S Evarts; Jane Ann Hudson Davis; Jean Audson; Joel Susan Grasso; Julia May Lutz; Julia Terri Welch; Karen Schroeder; Kathy Gail Brawley; Kip Revocable Living Trust; Lida Rose, LLC; Marian Welch Pendergrass; Melissa Bailey Gobin; Michael Irwin Welch; Monte J Montgomery; Occidental Permian Ltd; Office Of Natural Resources Revenue; Patricia B Schenk; Pecos Royalty, LLC; Phoebe Welch; Revenue; Patricia B Schenk; Pecos Royalty, LLC; Phoebe Welch;

Page 47 of 47

Rebecca Wild; Richard S Evarts; Robert Evarts; Robert Welch; Robert Welch Gillespie; Russell Edward Guy; S J Iverson Iii; Sandra Leigh Terry; Sandra Schaller Revocable Trust; Siegfried Iverson III Rv Lv Tr; Silverback O-1, LLC; Stacy Welch Green; Stafford Bailey; Summit Overseas Exploration; Susan Lynn Terry Revoca-ble Trust; Tig Properties LP; TLW Investments LLC; Toni Anne Wolcott; Trigg Oil & Gas Limited Psh; XTO Holdings LLC; Yates Brothers; Yolanda Juanita Burkeholder; ZPZ Delaware I LLC; Bureau of Land Management.

CASE NO. 24502: Applica-tion of Riley Permian Operating Company, LLC to authorize pool and lease commingling and to amend existing commin-gling order, Order No. R-10759-A, Eddy County, New Mexico. Applicant in the above-styled cause seeks an order from the Division adding two addi-tional wells and an addi-tional lease to the surface and pool commingling order approved by Order R-10759-A for the Eagle "34" Tank Battery located in the NEV/SW/4 (Unit K) of Section 34, Township 17 South, Range 27 East, N.M.P.M., Eddy County, New Mexico. Applicant seeks to include those portions of United States Oil and Gas Lease NM 0557370, lying outside the existing order and comprising the S/25/2 of Section 27, Township 17 South, Range 27 East, N.M.P.M., Eddy County, New Mexico. Applicant further requests approval to add two new wells, the Eagle 27 Federal #02 and the Eagle 27 Federal #08, for surface commingling. Allocation of production from these diversely owned wells will continue to be on the basis of periodic well tests. Riley requests autho-rization to include addi-tional pools, leases, or spacing units, within the defined parameters set forth in the Order for future additions. The facil-ity is located approxi-imately 8 miles East-North-east from Atoka, New Mexico. IN THE ABSENCE OF OBJEC-TION, THIS MATTER ADVISEMENT. June 2, 2024 10229137