STATE OF NEW MEXICO ENERGY, MINERALS AND NATURAL RESOURCES DEPARTMENT OIL CONSERVATION DIVISION

APPLICATION OF AVANT OPERATING, LLC FOR COMPULSORY POOLING AND APPROVAL OF NON-STANDARD SPACING UNIT, LEA COUNTY, NEW MEXICO

CASE NO. 24543

NOTICE OF SUPPLEMENTAL EXHIBITS

Avant Operating, LLC, ("Avant") provides notice that it is supplementing the evidentiary record in this case by replacing Exhibit C-5 to Avant's Exhibit Packet in the above-referenced cases. The replacement exhibit provides for an updated list of committed interest owners and an updated list of parties to be pooled.

Respectfully submitted,

BEATTY & WOZNIAK, P.C.

Bv:

Miguel A .Suazo James P. Parrot Sophia A. Graham Kaitlyn A. Luck Beatty & Wozniak, P.C. 500 Don Gaspar Ave., Santa Fe, NM 87505

(505) 946-2090 Fax: 800-886-6566

msuazo@bwenergylaw.com jparrot@bwenergylaw.com sgraham@bwenergylaw.com kluck@bwenergylaw.com

Attorneys for Avant Operating, LLC

BEFORE THE OIL CONSERVATION DIVISION EXAMINER HEARING JUNE 27, 2024

Case Nos. 24543 & 24544

Royal Oak 25 Fed Com #006H Royal Oak 25 Fed Com #007H Royal Oak 25 Fed Com #008H Royal Oak 25 Fed Com #009H Royal Oak 25 Fed Com #301H Royal Oak 25 Fed Com #302H Royal Oak 25 Fed Com #303H Royal Oak 25 Fed Com #304H Royal Oak 25 Fed Com #501H Royal Oak 25 Fed Com #502H Royal Oak 25 Fed Com #503H Royal Oak 25 Fed Com #504H Royal Oak 25 Fed Com #601H Royal Oak 25 Fed Com #602H Royal Oak 25 Fed Com #603H Royal Oak 25 Fed Com #604H

Lea County, New Mexico



STATE OF NEW MEXICO

ENERGY, MINERALS, AND NATURAL RESOURCES DEPARTMENT OIL CONSERVATION DIVISION

APPLICATIONS OF AVANT OPERATING, LLC FOR COMPULSORY POOLING AND APPROVAL OF NON-STANDARD SPACING UNIT, LEA COUNTY, NEW MEXICO

CASE NOS. 24543 & 24544

HEARING PACKAGE TABLE OF CONTENTS

Avant Exhibit A: Compulsory Pooling Application Checklists

Avant Exhibit B: Filed Applications & Proposed Notices of Hearing

Avant Exhibit C: Prepared by Sophia Guerra, Senior Landman

• Avant Exhibit C-1: General Location Map(s)

• Avant Exhibit C-2: C-102(s)

• Avant Exhibit C-3: Depiction of Spacing Unit

• Avant Exhibit C-4: Interest Calculations for Bone Spring Spacing Unit

• Avant Exhibit C-5: Interest Calculations for Wolfcamp Spacing Unit

• Avant Exhibit C-6: Map of Non-Standard Spacing Unit

• Avant Exhibit C-7: Sample Proposal Letter

Avant Exhibit C-8: AFEs

• Avant Exhibit C-9: Chronology of Contact

Avant Exhibit D: Prepared by John Harper, Senior Geologist

• Avant Exhibit D-1: Base Map

• Avant Exhibit D-2: Bone Spring Structure Map

• Avant Exhibit D-3: Wolfcamp Structure Map

• Avant Exhibit D-4: Cross Section Locator Maps

• Avant Exhibit D-5: Stratigraphic Cross-Sections

Avant Exhibit E: Notice Affidavit

• Notice Letter to Interested Parties and Offset Owners

• Certified Mail Receipts

Avant Exhibit F: Affidavit of Publication

COMPULSORY POOLING APPLICATION CHECKLIST

	ALL INFORMATION IN THE APPLICATION MUST BE SUPPORTED BY SIGNED AFFIDAVITS
П	, , , , , , , , , , , , , , , , , , ,

Case: 24543	APPLICANT'S RESPONSE
Date	
Applicant	Avant Operating, LLC
Designated Operator & OGRID (affiliation if applicable)	330396
Applicant's Counsel:	Miguel Suazo, Beatty &Wozniak, P.C.
Case Title:	Application of Avant Operating, LLC FOR Compulsory
	Pooling and Approval of Non-Standard Spacing Unit,
	Lea County, New Mexico
Entries of Appearance/Intervenors:	COG Operating LLC; EOG Resources, Inc.; Prima
Entities of Appearance/intervenors.	Exploration, Inc.
Well Family	Royal Oak Fed Com
Formation/Pool	Noyal Oak red com
Formation Name(s) or Vertical Extent:	Wolfcamp
Primary Product (Oil or Gas):	Oil
, , , , , , , , , , , , , , , , , , , ,	Entire Formation
Pooling this vertical extent: Pool Name and Pool Code (Only if NSP is requested):	N/A
Well Location Setback Rules (Only if NSP is Requested):	N/A
	IV/A
Spacing Unit	Horizontal
Type (Horizontal/Vertical)	Horizontal
Size (Acres)	1,280 acres, more or less
Building Blocks:	Quarter-Quarter sections
Orientation:	North-South
Description: TRS/County	All of Sections 25 and 36, T-18-S, R-33-E, Lea County, NM
Standard Horizontal Well Spacing Unit (Y/N), If No, describe and is approval of non-standard unit requested in this application?	No. Applicant seeks approval of non-standard unit.
Other Situations	
Depth Severance: Y/N. If yes, description	No
Proximity Tracts: If yes, description	No
Proximity Defining Well: if yes, description	N/A
Applicant's Ownership in Each Tract	Exhibit C
Well(s)	
Name & API (if assigned), surface and bottom hole location,	Add wells as needed
footages, completion target, orientation, completion status	
(standard or non-standard)	
Well #1	Royal Oak 25 Fed Com #006H Well (API No. 30-025-
	52841)
	SHL: 320' FNL & 1,280' FWL (Unit D) of Section 25,
	Township 18 South, Range 33 East, N.M.P.M.
	BHL: 100' FSL & 330' FWL (Unit M) of Section 36,
	Township 18 South, Range 33 East, N.M.P.M.
	Completion Target: Wolfcamp Formation
	Well Orientation: Standup
	Completion Location: Standard
	Case Nos. 24543 & 24544
	Avant Operating, LLC - Exhibit A

Avant Operating, LLC - Exhibit A

Tract List (including lease numbers and owners)

Received by OCD: 7/9/2024 4:11:17 PM	Page 6 of 22
If approval of Non-Standard Spacing Unit is requested, Tract List	
(including lease numbers and owners) of Tracts subject to notice	5 1 11 11 0 6
requirements.	Exhibit C-6
Pooled Parties (including ownership type)	Exhibits C-3, C-4, and C-5
Unlocatable Parties to be Pooled	N/A
Ownership Depth Severance (including percentage above &	
below)	N/A
Joinder	
Sample Copy of Proposal Letter	Exhibit C-7
List of Interest Owners (ie Exhibit A of JOA)	Exhibit C-4 and C-5
Chronology of Contact with Non-Joined Working Interests	Exhibit C-9
Overhead Rates In Proposal Letter	Exhibits C-7 and C-8
Cost Estimate to Drill and Complete	Exhibit C-8
Cost Estimate to Equip Well	Exhibit C-8
Cost Estimate for Production Facilities	Exhibit C-8
Geology	
Summary (including special considerations)	Exhibit D
Spacing Unit Schematic	Exhibits C-2, C-3, D-2, D-3, D-4
Gunbarrel/Lateral Trajectory Schematic	Exhibits C-3, D-2, D-3, D-4
Well Orientation (with rationale)	Exhibit D
Target Formation	Exhibit D
HSU Cross Section	Exhibit D-3, D-4, D-5
Depth Severance Discussion	N/A
Forms, Figures and Tables	
C-102	Exhibit C-2
Tracts	Exhibit C-3
Summary of Interests, Unit Recapitulation (Tracts)	Exhibit C-4 and C-5
General Location Map (including basin)	Exhibits C-1 and D-1
Well Bore Location Map	Exhibits C-2, C-3, and D-4
Structure Contour Map - Subsea Depth	Exhibit D-2 and D-3
Cross Section Location Map (including wells)	Exhibit D-4
Cross Section (including Landing Zone)	Exhibit D-5
Additional Information	
Special Provisions/Stipulations	N/A
CERTIFICATION: I hereby certify that the information provide	ed in this checklist is complete and accurate.
Printed Name (Attorney or Party Representative):	Miguel Suazo
Signed Name (Attorney or Party Representative):	11:112
Date:	6/20/2024
L	1

ALL INFORMATION IN THE APPLICATION MUST BE	SUPPORTED BY SIGNED AFFIDAVITS
Case: 24544	APPLICANT'S RESPONSE
Date	APPLICANT 5 RESPONSE
Applicant	Avant Operating, LLC
Designated Operator & OGRID (affiliation if applicable)	330396
Applicant's Counsel:	Miguel Suazo, Beatty &Wozniak, P.C.
Case Title:	Application of Avant Operating, LLC FOR Compulsor
	Pooling and Approval of Non-Standard Spacing Unit
	Lea County, New Mexico
Entries of Appearance/Intervenors:	COG Operating LLC; EOG Resources, Inc.; Prima Exploration, Inc.
Well Family	Royal Oak Fed Com
Formation/Pool	,
Formation Name(s) or Vertical Extent:	Bone Spring
Primary Product (Oil or Gas):	Oil
Pooling this vertical extent:	Entire Formation
Pool Name and Pool Code (Only if NSP is requested):	N/A
Well Location Setback Rules (Only if NSP is Requested):	N/A
Spacing Unit	
Type (Horizontal/Vertical)	Horizontal
Size (Acres)	1,280 acres, more or less
Building Blocks:	Quarter-Quarter sections
Orientation:	North-South
Description: TRS/County	All of Sections 25 and 36, T-18-S, R-33-E, Lea Count NM
Standard Horizontal Well Spacing Unit (Y/N), If No, describe and	No. Applicant seeks approval of non-standard unit.
is approval of non-standard unit requested in this application?	
Other Situations	
Depth Severance: Y/N. If yes, description	No
Proximity Tracts: If yes, description	No
Proximity Defining Well: if yes, description	N/A
Applicant's Ownership in Each Tract	Exhibit C
Well(s)	
Name & API (if assigned), surface and bottom hole location,	Add wells as needed
footages, completion target, orientation, completion status	
(standard or non-standard)	
Well #1	Royal Oak 25 Fed Com #301H Well (API No. 30-025
	52841)
	SHL: 320' FNL & 1,340 FWL (Unit C) of Section 25,
	Township 18 South, Range 33 East, N.M.P.M.
	BHL: 100' FSL & 990' FWL (Unit M) of Section 36,
	Township 18 South, Range 33 East, N.M.P.M.
	Completion Target: Bone Spring Formation
	Well Orientation: Standup
	Completion Location: Standard
M/-II #2	Royal Oak 25 Fed Com #302H Well (API No. 30-025
Well #2	E2042\
Well #2	52843)
Well #2	SHL: 160' FNL & 1,340' FWL (Unit C) of Section 25,
Well #2	SHL: 160' FNL & 1,340' FWL (Unit C) of Section 25, Township 18 South, Range 33 East, N.M.P.M.
Well #2	SHL: 160' FNL & 1,340' FWL (Unit C) of Section 25, Township 18 South, Range 33 East, N.M.P.M. BHL: 100' FSL & 2,310' FWL (Unit N) of Section 36,
Well #2	SHL: 160' FNL & 1,340' FWL (Unit C) of Section 25, Township 18 South, Range 33 East, N.M.P.M.
Well #2	SHL: 160' FNL & 1,340' FWL (Unit C) of Section 25, Township 18 South, Range 33 East, N.M.P.M. BHL: 100' FSL & 2,310' FWL (Unit N) of Section 36, Township 18 South, Range 33 East, N.M.P.M.
Well #2	SHL: 160' FNL & 1,340' FWL (Unit C) of Section 25, Township 18 South, Range 33 East, N.M.P.M. BHL: 100' FSL & 2,310' FWL (Unit N) of Section 36, Township 18 South, Range 33 East, N.M.P.M.
Well #2	SHL: 160' FNL & 1,340' FWL (Unit C) of Section 25, Township 18 South, Range 33 East, N.M.P.M. BHL: 100' FSL & 2,310' FWL (Unit N) of Section 36, Township 18 South, Range 33 East, N.M.P.M. Completion Target: Bone Spring Formation Well Orientation: Standup
Well #2	SHL: 160' FNL & 1,340' FWL (Unit C) of Section 25, Township 18 South, Range 33 East, N.M.P.M. BHL: 100' FSL & 2,310' FWL (Unit N) of Section 36, Township 18 South, Range 33 East, N.M.P.M.
Well #2	SHL: 160' FNL & 1,340' FWL (Unit C) of Section 25, Township 18 South, Range 33 East, N.M.P.M. BHL: 100' FSL & 2,310' FWL (Unit N) of Section 36, Township 18 South, Range 33 East, N.M.P.M. Completion Target: Bone Spring Formation Well Orientation: Standup
	SHL: 160' FNL & 1,340' FWL (Unit C) of Section 25, Township 18 South, Range 33 East, N.M.P.M. BHL: 100' FSL & 2,310' FWL (Unit N) of Section 36, Township 18 South, Range 33 East, N.M.P.M. Completion Target: Bone Spring Formation Well Orientation: Standup Completion Location: Standard
	SHL: 160' FNL & 1,340' FWL (Unit C) of Section 25, Township 18 South, Range 33 East, N.M.P.M. BHL: 100' FSL & 2,310' FWL (Unit N) of Section 36, Township 18 South, Range 33 East, N.M.P.M. Completion Target: Bone Spring Formation Well Orientation: Standup Completion Location: Standard
Well #2	SHL: 160' FNL & 1,340' FWL (Unit C) of Section 25, Township 18 South, Range 33 East, N.M.P.M. BHL: 100' FSL & 2,310' FWL (Unit N) of Section 36, Township 18 South, Range 33 East, N.M.P.M. Completion Target: Bone Spring Formation Well Orientation: Standup Completion Location: Standard Royal Oak 25 Fed Com #303H Well (API No. Pendin SHL: 320' FNL & 1,420' FEL (Unit B) of Section 25,
	SHL: 160' FNL & 1,340' FWL (Unit C) of Section 25, Township 18 South, Range 33 East, N.M.P.M. BHL: 100' FSL & 2,310' FWL (Unit N) of Section 36, Township 18 South, Range 33 East, N.M.P.M. Completion Target: Bone Spring Formation Well Orientation: Standup Completion Location: Standard Royal Oak 25 Fed Com #303H Well (API No. Pendit SHL: 320' FNL & 1,420' FEL (Unit B) of Section 25, Township 18 South, Range 33 East, N.M.P.M.
	SHL: 160' FNL & 1,340' FWL (Unit C) of Section 25, Township 18 South, Range 33 East, N.M.P.M. BHL: 100' FSL & 2,310' FWL (Unit N) of Section 36, Township 18 South, Range 33 East, N.M.P.M. Completion Target: Bone Spring Formation Well Orientation: Standup Completion Location: Standard Royal Oak 25 Fed Com #303H Well (API No. Pendit SHL: 320' FNL & 1,420' FEL (Unit B) of Section 25, Township 18 South, Range 33 East, N.M.P.M. BHL: 100' FSL & 990' FEL (Unit O) of Section 36,
	SHL: 160' FNL & 1,340' FWL (Unit C) of Section 25, Township 18 South, Range 33 East, N.M.P.M. BHL: 100' FSL & 2,310' FWL (Unit N) of Section 36, Township 18 South, Range 33 East, N.M.P.M. Completion Target: Bone Spring Formation Well Orientation: Standup Completion Location: Standard Royal Oak 25 Fed Com #303H Well (API No. Pendit SHL: 320' FNL & 1,420' FEL (Unit B) of Section 25, Township 18 South, Range 33 East, N.M.P.M.
	SHL: 160' FNL & 1,340' FWL (Unit C) of Section 25, Township 18 South, Range 33 East, N.M.P.M. BHL: 100' FSL & 2,310' FWL (Unit N) of Section 36, Township 18 South, Range 33 East, N.M.P.M. Completion Target: Bone Spring Formation Well Orientation: Standup Completion Location: Standard Royal Oak 25 Fed Com #303H Well (API No. Pendit SHL: 320' FNL & 1,420' FEL (Unit B) of Section 25, Township 18 South, Range 33 East, N.M.P.M. BHL: 100' FSL & 990' FEL (Unit O) of Section 36, Township 18 South, Range 33 East, N.M.P.M.
	SHL: 160' FNL & 1,340' FWL (Unit C) of Section 25, Township 18 South, Range 33 East, N.M.P.M. BHL: 100' FSL & 2,310' FWL (Unit N) of Section 36, Township 18 South, Range 33 East, N.M.P.M. Completion Target: Bone Spring Formation Well Orientation: Standup Completion Location: Standard Royal Oak 25 Fed Com #303H Well (API No. Pendir SHL: 320' FNL & 1,420' FEL (Unit B) of Section 25, Township 18 South, Range 33 East, N.M.P.M. BHL: 100' FSL & 990' FEL (Unit O) of Section 36, Township 18 South, Range 33 East, N.M.P.M.
	SHL: 160' FNL & 1,340' FWL (Unit C) of Section 25, Township 18 South, Range 33 East, N.M.P.M. BHL: 100' FSL & 2,310' FWL (Unit N) of Section 36, Township 18 South, Range 33 East, N.M.P.M. Completion Target: Bone Spring Formation Well Orientation: Standup Completion Location: Standard Royal Oak 25 Fed Com #303H Well (API No. Pendit SHL: 320' FNL & 1,420' FEL (Unit B) of Section 25, Township 18 South, Range 33 East, N.M.P.M. BHL: 100' FSL & 990' FEL (Unit O) of Section 36, Township 18 South, Range 33 East, N.M.P.M. Completion Target: Bone Spring Formation Well Orientation: Standup
	SHL: 160' FNL & 1,340' FWL (Unit C) of Section 25, Township 18 South, Range 33 East, N.M.P.M. BHL: 100' FSL & 2,310' FWL (Unit N) of Section 36, Township 18 South, Range 33 East, N.M.P.M. Completion Target: Bone Spring Formation Well Orientation: Standup Completion Location: Standard Royal Oak 25 Fed Com #303H Well (API No. Pendir SHL: 320' FNL & 1,420' FEL (Unit B) of Section 25, Township 18 South, Range 33 East, N.M.P.M. BHL: 100' FSL & 990' FEL (Unit O) of Section 36, Township 18 South, Range 33 East, N.M.P.M.

Received by OCD: 7/9/2024 4 Weil #4	Royal Oak 25 Fed Com #304H Well (API No. Pendin SHL: 160' FNL & 1,420' FEL (Unit B) of Section 25,
	Township 18 South, Range 33 East, N.M.P.M. BHL: 100' FSL & 330' FEL (Unit P) of Section 36,
	Township 18 South, Range 33 East, N.M.P.M.
	Completion Target: Bone Spring Formation Well Orientation: Standup
	Completion Location: Standard
Vell #5	Royal Oak 25 Fed Com #501H Well (API No. 30-025 52844)
	SHL: 320' FNL & 1,300' FWL (Unit D) of Section 25, Township 18 South, Range 33 East, N.M.P.M. BHL: 100' FSL & 330' FWL (Unit M) of Section 36, Township 18 South, Range 33 East, N.M.P.M.
	Completion Target: Bone Spring Formation Well Orientation: Standup Completion Location: Standard
Mall #C	David Oak 27 Fed Com #F02U Well (ADI No. 20 025
Well #6	Royal Oak 25 Fed Com #502H Well (API No. 30-025 52845) SHL: 160' FNL & 1,300' FWL (Unit D) of Section 25, Township 18 South, Range 33 East, N.M.P.M. BHL: 100' FSL & 1,650 FWL (Unit N) of Section 36, Township 18 South, Range 33 East, N.M.P.M.
	Completion Target: Bone Spring Formation Well Orientation: Standup Completion Location: Standard
Well #7	Royal Oak 25 Fed Com #503H Well (API No. Pendir SHL: 320' FNL & 1,460' FEL (Unit B) of Section 25, Township 18 South, Range 33 East, N.M.P.M. BHL: 100' FSL & 2,310' FEL (Unit O) of Section 36, Township 18 South, Range 33 East, N.M.P.M.
	Completion Target: Bone Spring Formation Well Orientation: Standup Completion Location: Standard
Well #8	Royal Oak 25 Fed Com #504H Well (API No. Pendir SHL: 160' FNL & 1,460' FEL (Unit B) of Section 25, Township 18 South, Range 33 East, N.M.P.M. BHL: 100' FSL & 990' FEL (Unit P) of Section 36, Township 18 South, Range 33 East, N.M.P.M.
	Completion Target: Bone Spring Formation Well Orientation: Standup Completion Location: Standard
Well #9	Royal Oak 25 Fed Com #601H Well (API No. 30-025 52846) SHL: 320' FNL & 1,320' FWL (Unit C) of Section 25, Township 18 South, Range 33 East, N.M.P.M. BHL: 100' FSL & 990' FWL (Unit M) of Section 36, Township 18 South, Range 33 East, N.M.P.M.
	Completion Target: Bone Spring Formation Well Orientation: Standup Completion Location: Standard
Well #10	Royal Oak 25 Fed Com #602H Well (API No. 30-025 52847) SHL: 160' FNL &1,320 FWL (Unit C) of Section 25, Township 18 South, Range 33 East, N.M.P.M. BHL: 100' FSL & 2,310' FWL (Unit N) of Section 36, Township 18 South, Range 33 East, N.M.P.M.
	Completion Target: Bone Spring Formation Well Orientation: Standup Completion Location: Standard

Received by OCD: 7/9/2024 4:11:17 PM Well #11 Well #12	Royal Oak 25 Fed Com #603H Well (API No. Pending) SHL: 320' FNL & 1,440' FEL (Unit B) of Section 25, Township 18 South, Range 33 East, N.M.P.M. BHL: 100' FSL & 1,650' FEL (Unit O) of Section 36, Township 18 South, Range 33 East, N.M.P.M. Completion Target: Bone Spring Formation Well Orientation: Standup Completion Location: Standard Royal Oak 25 Fed Com #604H Well (API No. Pending) SHL: 160' FNL & 1,440' FEL (Unit B) of Section 25, Township 18 South, Range 33 East, N.M.P.M. BHL: 100' FSL & 330' FEL (Unit P) of Section 36, Township 18 South, Range 33 East, N.M.P.M. Completion Target: Bone Spring Formation Well Orientation: Standup Completion Location: Standard
Horizontal Well First and Last Take Points	Exhibit C-2
Completion Target (Formation, TVD and MD)	Exhibits C-7, C-8, D-2, and D-3
AFE Capex and Operating Costs	
Drilling Supervision/Month \$	\$8,000
Production Supervision/Month \$	\$800
Justification for Supervision Costs	Exhibit C 200%
Requested Risk Charge Notice of Hearing	200%
Proposed Notice of Hearing	Exhibit B
Proof of Mailed Notice of Hearing (20 days before hearing)	Exhibit E
Proof of Published Notice of Hearing (10 days before hearing)	Exhibit F
Ownership Determination	
Land Ownership Schematic of the Spacing Unit	Exhibits C-3, C-4, and C-5
Tract List (including lease numbers and owners)	Exhibits C-3, C-4, and C-5
If approval of Non-Standard Spacing Unit is requested, Tract List	
(including lease numbers and owners) of Tracts subject to notice requirements.	Exhibit C-6
Pooled Parties (including ownership type)	Exhibits C-3, C-4, and C-5
Unlocatable Parties to be Pooled	N/A
Ownership Depth Severance (including percentage above & below)	N/A
Joinder	
Sample Copy of Proposal Letter	Exhibit C-7
List of Interest Owners (ie Exhibit A of JOA) Chronology of Contact with Non-Joined Working Interests	Exhibit C-4 and C-5
Overhead Rates In Proposal Letter	Exhibit C-9 Exhibits C-7 and C-8
Cost Estimate to Drill and Complete	Exhibit C-8
Cost Estimate to Equip Well	Exhibit C-8
Cost Estimate for Production Facilities	Exhibit C-8
Geology	
Summary (including special considerations)	Exhibit D
Spacing Unit Schematic Curborrel / Lateral Trajectory Schematic	Exhibits C-2, C-3, D-2, D-3, D-4
Gunbarrel/Lateral Trajectory Schematic Well Orientation (with rationals)	Exhibits C-3, D-2, D-3, D-4
Well Orientation (with rationale) Target Formation	Exhibit D Exhibit D
HSU Cross Section	Exhibit D-3, D-4, D-5
Depth Severance Discussion	N/A
Forms, Figures and Tables	
C-102	Exhibit C-2
Tracts	Exhibit C-3
Summary of Interests, Unit Recapitulation (Tracts)	Exhibit C-4 and C-5
General Location Map (including basin) Well Bore Location Map	Exhibits C-1 and D-1 Exhibits C-2, C-3, and D-4
Structure Contour Map - Subsea Depth	Exhibit D-2 and D-3
Cross Section Location Map (including wells)	Exhibit D-4
Cross Section (including Landing Zone)	Exhibit D-5
Additional Information	
Special Provisions/Stipulations	N/A
CERTIFICATION: I hereby certify that the information provide	ed in this checklist is complete and accurate.
Printed Name (Attorney or Party Representative):	Miguel Suazo
Signed Name (Attorney or Party Representative):	1/
Date:	6/20/2024

STATE OF NEW MEXICO ENERGY, MINERALS, AND NATURAL RESOURCES DEPARTMENT OIL CONSERVATION DIVISION

APPLICATION OF AVANT OPERATING, LLC FOR COMPULSORY POOLING AND APPROVAL OF NON-STANDARD HORIZONTAL SPACING UNIT, LEA COUNTY, NEW MEXICO

Case No.		

APPLICATION

Avant Operating, LLC, OGRID No. 330396 ("Avant" or "Applicant"), through its undersigned attorneys, hereby files this Application with the Oil Conservation Division ("Division") pursuant to the provisions of NMSA 1978, § 70-2-17 and 19.15.16.15(B)(5) NMAC, for an order (1) approving a non-standard 1,280-acre, more or less, horizontal spacing unit ("HSU") composed of all of Sections 25 and 36, Township 18 South, Range 33 East, N.M.P.M. (the "Application Lands"), and (2) pooling all uncommitted mineral interests in the Wolfcamp Formation, designated as an oil pool, underlying said HSU.

In support of its Application, Avant states the following:

- 1. Avant is a working interest owner in the subject lands and has a right to drill wells thereon.
- 2. Avant seeks to dedicate all of the Application Lands to form a 1,280-acre, more or less, HSU.
 - 3. Avant seeks to dedicate the above-referenced HSU to the following proposed wells:
 - A. **Royal Oak 25 Fed Com #006H**, which is an oil well that will be horizontally drilled from a surface location in the NW/4NW/4 (Unit D) of Section 25 to a bottom hole location in the Wolfcamp Formation in the SW/4SW/4 (Unit M) of Section 36;

- B. **Royal Oak 25 Fed Com #007H**, which is an oil well that will be horizontally drilled from a surface location in the NW/4NW/4 (Unit D) of Section 25 to a bottom hole location in the Wolfcamp Formation in the SE/4SW/4 (Unit N) of Section 36;
- C. **Royal Oak 25 Fed Com #008H**, which is an oil well that will be horizontally drilled from a surface location in the NW/4NE/4 (Unit B) of Section 25 to a bottom hole location in the Wolfcamp Formation in the SE/4SW/4 (Unit O) of Section 36; and
- D. **Royal Oak 25 Fed Com #009H**, which is an oil well that will be horizontally drilled from a surface location in the NW/4NE/4 (Unit B) of Section 25 to a bottom hole location in the Wolfcamp Formation in the SE/4SE/4 (Unit P) of Section 36.
- 4. The wells are orthodox in their location as defined by 19.15.16.15.(C) NMAC, and the take points and laterals comply with Statewide Rules for setbacks under 19.15.16.15.(C) NMAC.
- 5. Avant has sought in good faith but has been unable to obtain voluntary agreement from all interest owners in the Wolfcamp Formation underlying the proposed spacing unit to participate in the drilling of the wells or to otherwise commit their interests to the wells.
- 6. The pooling of all interests in the Wolfcamp Formation within the proposed unit will avoid the drilling of unnecessary wells, prevent waste, and protect correlative rights.
- 7. Approval of a non-standard horizontal spacing unit is necessary to prevent waste and protect correlative rights.
- 8. To provide for its just and fair share of the oil and gas underlying the subject lands, Avant requests that all uncommitted interests in this HSU be pooled and that Avant be designated as the operator of the proposed horizontal wells and HSU.

WHEREFORE, Avant requests this Application be set for hearing on June 13th, 2024, before an Examiner of the Oil Conservation Division, and after notice and hearing as required by law, the Division enter an order:

- A. Approving the creation of an approximately 1,280-acre non-standard HSU, composed of the Application Lands, pursuant to 19.15.16.15(B)(5) NMAC;
- B. Pooling all uncommitted interests in the Wolfcamp Formation underlying the HSU within the Application Lands;
- C. Approving the Royal Oak 25 Fed Com #006H, Royal Oak 25 Fed Com #007H, Royal Oak 25 Fed Com #008H, and Royal Oak 25 Fed Com #009H, as the wells for the HSU.
- D. Designating Avant as operator of the HSU and the horizontal wells to be drilled thereon;
- E. Authorizing Avant to recover its costs of drilling, equipping, and completing the wells;
- F. Approving actual operating charges and costs of supervision, to the maximum extent allowable, while drilling and after completion, together with a provision adjusting the rates pursuant to the COPAS accounting procedures; and
- G. Setting a 200% charge for the risk assumed by Avant in drilling and completing the wells in the event a working interest owner elects not to participate in the wells, as authorized by NMSA 1978, § 70-2-17.

Respectfully submitted,

BEATTY & WOZNIAK, P.C.

Bv:

James P. Parrot Miguel A. Suazo Sophia A. Graham 500 Don Gaspar Ave., Santa Fe, NM 87505 (505) 946-2090 msuazo@bwenergylaw.com jparrot@bwenergylaw.com sgraham@bwenergylaw.com

Attorneys for Avant Operating, LLC

Application of Avant Natural Resources, LLC for Compulsory Pooling and Approval of a Non-Standard Horizontal Spacing Unit, Lea County, New Mexico. Applicant in the above-styled cause seeks an order from the Division: (1) approving a 1,280-acre, more or less, non-standard horizontal spacing and proration unit composed of all of Sections 25 and 36, Township 18 South. Range 33 East, N.M.P.M.; and (2) pooling all uncommitted mineral interests in the Wolfcamp Formation, designated as an oil pool, underlying said unit. The proposed wells to be dedicated to the horizontal spacing unit are the Royal Oak 25 Fed Com #006H, which is an oil well that will be horizontally drilled from a surface location in the NW/4NW/4 (Unit D) of Section 25 to a bottom hole location in the Wolfcamp Formation in the SW/4SW/4 (Unit M) of Section 36; the Royal Oak 25 Fed Com #007H, which is an oil well that will be horizontally drilled from a surface location in the NW/4NW/4 (Unit D) of Section 25 to a bottom hole location in the Wolfcamp Formation in the SE/4SW/4 (Unit N) of Section 36; the Royal Oak 25 Fed Com #008H, which is an oil well that will be horizontally drilled from a surface location in the NW/4NE/4 (Unit B) of Section 25 to a bottom hole location in the Wolfcamp Formation in the SE/4SW/4 (Unit O) of Section 36; and the Royal Oak 25 Fed Com #009H, which is an oil well that will be horizontally drilled from a surface location in in the NW/4NE/4 (Unit B) of Section 25 to a bottom hole location in the Wolfcamp Formation in the SE/4SE/4 (Unit P) of Section 36. The wells are orthodox in location, and the take points and laterals comply with Statewide Rules for setbacks. Also to be considered will be the cost of drilling and completing the wells and the allocation of the costs thereof; actual operating costs and charges for supervision; the designation of the Applicant as Operator of the wells and unit; and a 200% charge for the risk involved in drilling and completing the wells. The wells and lands are located approximately 28 miles west from Hobbs, New Mexico.

STATE OF NEW MEXICO ENERGY, MINERALS, AND NATURAL RESOURCES DEPARTMENT OIL CONSERVATION DIVISION

APPLICATION OF AVANT OPERATING, LLC FOR COMPULSORY POOLING AND APPROVAL OF NON-STANDARD HORIZONTAL SPACING UNIT, LEA COUNTY, NEW MEXICO

Case No.		

APPLICATION

Avant Operating, LLC, OGRID No. 330396 ("Avant" or "Applicant"), through its undersigned attorneys, hereby files this Application with the Oil Conservation Division ("Division") pursuant to the provisions of NMSA 1978, § 70-2-17 and 19.15.16.15(B)(5) NMAC, for an order (1) approving a 1,280-acre, more or less, non-standard horizontal spacing unit ("HSU") composed of all of Sections 25 and 36, Township 18 South, Range 33 East, N.M.P.M. (the "Application Lands"), and (2) pooling all uncommitted mineral interests in the Bone Spring Formation, designated as an oil pool, underlying said HSU.

In support of its Application, Avant states the following:

- 1. Avant is a working interest owner in the subject lands and has a right to drill wells thereon.
- 2. Avant seeks to dedicate all of the Application Lands to form a 1,280-acre, more or less, HSU.
 - 3. Avant seeks to dedicate the above-referenced HSU to the following proposed wells:
 - A. **Royal Oak 25 Fed Com #501H**, which is an oil well that will be horizontally drilled from a surface location in the NW/4NW/4 (Unit D) of Section 25 to a bottom hole location in the Bone Spring Formation in the SW/4SW/4 (Unit M) of Section 36;

- B. **Royal Oak 25 Fed Com #502H**, which is an oil well that will be horizontally drilled from a surface location in the NW/4NW/4 (Unit D) of Section 25 to a bottom hole location in the Bone Spring Formation in the SE/4SW/4 (Unit N) of Section 36;
- C. Royal Oak 25 Fed Com #301H and Royal Oak 25 Fed Com #601H, which are oil wells that will be horizontally drilled from a surface location in the NE/4NW/4 (Unit C) of Section 25 to a bottom hole location in the Bone Spring Formation in the SW/4SW/4 (Unit M) of Section 36;
- D. Royal Oak 25 Fed Com #302 and Royal Oak 25 Fed Com #602H, which are oil wells that will be horizontally drilled from a surface location in the NE/4NW/4 (Unit C) of Section 25 to a bottom hole location in the Bone Spring Formation in the SE/4SW/4 (Unit N) of Section 36;
- E. Royal Oak 25 Fed Com #303H, Royal Oak 25 Fed Com #503H, and Royal Oak 25 Fed Com #603H, which are oil wells that will be horizontally drilled from a surface location in the NW/4NE/4 (Unit B) of Section 25 to a bottom hole location in the Bone Spring Formation in the SE/4SW/4 (Unit O) of Section 36; and
- F. Royal Oak 25 Fed Com #304H, Royal Oak 25 Fed Com #504H, and Royal Oak 25 Fed Com #604H, which are oil wells that will be horizontally drilled from a surface location in the NW/4NE/4 (Unit B) of Section 25 to a bottom hole location in the Bone Spring Formation in the SE/4SE/4 (Unit P) of Section 36.
- 4. The wells are orthodox in their location as defined by 19.15.16.15.(C) NMAC, and the take points and laterals comply with Statewide Rules for setbacks under 19.15.16.15.(C) NMAC.

- 5. Avant has sought in good faith but has been unable to obtain voluntary agreement from all interest owners in the Bone Spring Formation underlying the proposed spacing unit to participate in the drilling of the wells or to otherwise commit their interests to the wells.
- 6. The pooling of all interests in the Bone Spring Formation within the proposed unit will avoid the drilling of unnecessary wells, prevent waste, and protect correlative rights.
- 7. Approval of a non-standard horizontal spacing unit is necessary to prevent waste and protect correlative rights.
- 8. To provide for its just and fair share of the oil and gas underlying the subject lands, Avant requests that all uncommitted interests in this HSU be pooled and that Avant be designated as the operator of the proposed horizontal wells and HSU.

WHEREFORE, Avant requests this Application be set for hearing on June 13th, 2024, before an Examiner of the Oil Conservation Division, and after notice and hearing as required by law, the Division enter an order:

- A. Approving the creation of an approximately 1,280-acre non-standard HSU, composed of the Application Lands, pursuant to 19.15.16.15(B)(5) NMAC;
- B. Pooling all uncommitted interests in the Bone Spring Formation underlying the HSU within the Application Lands;
- C. Approving the Royal Oak 25 Fed Com #301H, Royal Oak 25 Fed Com #302H, Royal Oak 25 Fed Com #303H, Royal Oak 25 Fed Com #304H, Royal Oak 25 Fed Com #501H, Royal Oak 25 Fed Com #502H, Royal Oak 25 Fed Com #503H, Royal Oak 25 Fed Com #504H, Royal Oak 25 Fed Com #601H, Royal Oak 25 Fed Com #602H, Royal Oak 25 Fed Com #603H, and Royal Oak 25 Fed Com #604H as the wells for the HSU.

- D. Designating Avant as operator of the HSU and the horizontal wells to be drilled thereon;
- E. Authorizing Avant to recover its costs of drilling, equipping, and completing the wells;
- F. Approving actual operating charges and costs of supervision, to the maximum extent allowable, while drilling and after completion, together with a provision adjusting the rates pursuant to the COPAS accounting procedures; and
- G. Setting a 200% charge for the risk assumed by Avant in drilling and completing the wells in the event a working interest owner elects not to participate in the wells, as authorized by NMSA 1978, § 70-2-17.

Respectfully submitted,

BEATTY & WOZNIAK, P.C.

By:

James P. Parrot
Miguel A. Suazo
Sophia A. Graham
500 Don Gaspar Ave.,
Santa Fe, NM 87505
(505) 946-2090
msuazo@bwenergylaw.com
jparrot@bwenergylaw.com
sgraham@bwenergylaw.com

Attorneys for Avant Operating, LLC

Application of Avant Natural Resources, LLC for Compulsory and Approving a Non-Standard Horizontal Spacing Unit and Pooling, Lea County, New Mexico. Applicant in the above-styled cause seeks an order from the Division: (1) approving a 1,280-acre, more or less, non-standard horizontal spacing and proration unit composed of all of Sections 25 and 36, Township 18 South, Range 33 East, N.M.P.M.; and (2) pooling all uncommitted mineral interests in the Bone Spring Formation, designated as an oil pool, underlying said unit. The proposed wells to be dedicated to the horizontal spacing unit are Royal Oak 25 Fed Com #501H, which is an oil well that will be horizontally drilled from a surface location in the NW/4NW/4 (Unit D) of Section 25 to a bottom hole location in the Bone Spring Formation in the SW/4SW/4 (Unit M) of Section 36; Royal Oak 25 Fed Com #502H, which is an oil well that will be horizontally drilled from a surface location in the NW/4NW/4 (Unit D) of Section 25 to a bottom hole location in the Bone Spring Formation in the SE/4SW/4 (Unit N) of Section 36; Royal Oak 25 Fed Com #301H and Royal Oak 25 Fed Com #601H, which are oil wells that will be horizontally drilled from a surface location in the NE/4NW/4 (Unit C) of Section 25 to a bottom hole location in the Bone Spring Formation in the SW/4SW/4 (Unit M) of Section 36; Royal Oak 25 Fed Com #302 and Royal Oak 25 Fed Com #602H, which are oil wells that will be horizontally drilled from a surface location in the NE/4NW/4 (Unit C) of Section 25 to a bottom hole location in the Bone Spring Formation in the SE/4SW/4 (Unit N) of Section 36; Royal Oak 25 Fed Com #303H, Royal Oak 25 Fed Com #503H, and Royal Oak 25 Fed Com #603H, which are oil wells that will be horizontally drilled from a surface location in in the NW/4NE/4 (Unit B) of Section 25 to a bottom hole location in the Bone Spring Formation in the SE/4SW/4 (Unit O) of Section 36; and Royal Oak 25 Fed Com #304H, Royal Oak 25 Fed Com #504H, and Royal Oak 25 Fed Com #604H, which are oil wells that will be horizontally drilled from a surface location in the NW/4NE/4 (Unit B) of Section 25 to a bottom hole location in the Bone Spring Formation in the SE/4SE/4 (Unit P) of Section 36. The wells are orthodox in location, and the take points and laterals comply with Statewide Rules for setbacks. Also to be considered will be the cost of drilling and completing the wells and the allocation of the costs thereof; actual operating costs and charges for supervision; the designation of the Applicant as Operator of the wells and unit; and a 200% charge for the risk involved in drilling and completing the wells. The wells and lands are located approximately 28 miles west from Hobbs, New Mexico.

Page 20 of 220

STATE OF NEW MEXICO ENERGY, MINERALS, AND NATURAL RESOURCES DEPARTMENT OIL CONSERVATION DIVISION

APPLICATIONS OF AVANT OPERATING, LLC FOR COMPULSORY POOLING AND APPROVAL OF NON-STANDARD SPACING UNIT, LEA COUNTY, NEW MEXICO

CASE NOS. 24543 & 24544

AFFIDAVIT OF SOPHIA GUERRA

Sophia Guerra, being first duly sworn upon oath, deposes and states as follows:

1. My name is Sophia Guerra, and I am employed by Avant Operating, LLC ("Avant")

as a Senior Landman.

2. I have previously testified before the New Mexico Oil Conservation Division

("Division"), and my qualifications as an expert in petroleum land matters were accepted and made

a matter of record. I have several years of experience in petroleum land matters, and I have worked

directly or in a supervisory role with the properties that are the subject of these matters.

3. I am familiar with the applications filed by Avant in the above-referenced cases and

the status of the lands in the subject lands.

4. I am submitting this affidavit in support of Avant's applications in the above-

referenced cases pursuant to 19.15.4.12.(A)(1) NMAC. None of the parties proposed to be pooled

in these cases indicated opposition to this matter proceeding by affidavit, and I do not expect

opposition at the hearing.

Under Case No. 24543, Avant seeks an order (1) approving a non-standard 1,280-

acre, more or less, horizontal spacing unit ("HSU") composed of all of Sections 25 and 36,

Township 18 South, Range 33 East, N.M.P.M. (the "Application Lands"), and (2) pooling all

Page 21 of 220

uncommitted mineral interests in the Wolfcamp Formation, designated as an oil pool, underlying

said HSU.

6. Under Case No. 24544, Avant seeks an order (1) approving a non-standard 1,280-

acre, more or less, horizontal spacing unit ("HSU") underlying the Application Lands, and (2)

pooling all uncommitted mineral interests in the Bone Spring Formation, designated as an oil pool,

underlying said HSU.

7. **Avant Exhibit C-1** is a general location map showing the proposed Bone Spring

and Wolfcamp formation spacing units. The acreage subject to the applications are federal and

state lands.

8. **Avant Exhibit C-2** contains the Form C-102s reflecting that the proposed Bone

Spring and Wolfcamp wells to be drilled and completed in the subject unit. The location of each

well is orthodox and meets the Division's offset requirements.

9. A review of the Bone Spring and Wolfcamp formations underlying the subject

lands indicated that there are no overlapping spacing units in these formations.

10. Avant Exhibit C-3 outlines the proposed Bone Spring and Wolfcamp units and

tracts therein.

11. **Avant Exhibit C-4** sets forth the ownership of the parties being pooled in the Bone

Spring Formation and the nature of their interests and **Avant Exhibit C-5** sets forth the ownership

of the parties being pooled in the Wolfcamp Formation. These exhibits identify the tract number

and spacing unit percentage interest for each mineral owner.

12. **Avant Exhibit C-6** is a map depicting the non-standard spacing unit in relation to

the outline of a standard spacing unit. The map also identified the interest owners in the tracts

surrounding the proposed units, who were also provided notice of the applications.

Page 22 of 220

13. Avant's request for approval of non-standard spacing units will allow it to consolidate surface facilities and will consequently prevent surface, environmental, and economic

waste. As a result, approval of a non-standard spacing unit is necessary to prevent waste and protect

correlative rights.

14. **Avant Exhibit C-7** contains a sample well proposal letter sent in March and April

of 2024 to each mineral interest owner.

15. **Avant Exhibit C-8** contains the AFE for each proposed well. The estimated costs

of the wells set forth in the AFEs is fair, reasonable, and comparable to the costs of other wells of

similar depths and lengths drilled in this area of New Mexico.

16. Avant requests overhead and administrative rates of \$8,000/month for drilling each

well and \$800/month for producing each well. These rates are fair and comparable to the rates

charged by other operators for wells of this type in this area of New Mexico. Avant respectfully

requests that these administrative and overhead costs be incorporated into any orders entered by

the Division in these cases.

17. Avant requests the maximum cost, plus 200% risk charge be assessed against

nonconsenting working interest owners.

18. **Avant Exhibit C-9** sets forth a chronology of the contacts with owners. Avant has

made a good faith effort to obtain voluntary joinder of the interest owners in the proposed wells.

In compiling these addresses, I conducted a diligent search of the public records in Lea

County, New Mexico, where the wells are located, and of phone directories and did computer

searches to locate the contact information for parties entitled to notification. All interest owners

were locatable and noticed, and there are no unleased mineral interest owners. Avant caused notice

to be published in the Hobbs News-Sun, a newspaper of general circulation in Lea County, New

Page 23 of 220

Mexico. I provided the law firm of Beatty & Wozniak, P.C. with the names and addresses for these mineral owners and instructed that each owner be provided notice of the hearing in these matters.

- 19. Avant requests that it be designated operator of the unit and wells.
- 20. **Exhibit C-1** through **Exhibit C-9** were either prepared by me or compiled from Avant's company business records under my direction and supervision.
- 21. The granting of these applications for compulsory pooling and approval of non-standard spacing units is in the best interest of conservation, the prevention of waste, and the protection of correlative rights, and will avoid the drilling of unnecessary wells.
- 22. I hereby swear that to the best of my knowledge and belief, all of the matters set forth herein and in the exhibits are true, correct, and accurate.

[Remainder of page left intentionally blank]

FURTHER AFFIANT	SAYETH NOT
------------------------	-------------------

Dated this 13th day of June, 2024.

Sophia Guerra

Avant Operating, LLC

Ketely Die

STATE OF COLORADO

) ss.

CITY OF DENVER

The foregoing instrument was subscribed and sworn to before me this day of 2024, by Sophia Guerra, Senior Landman for Avant Operating, LLC.

Witness my hand and official seal.

My commission expires: 6/24/2015

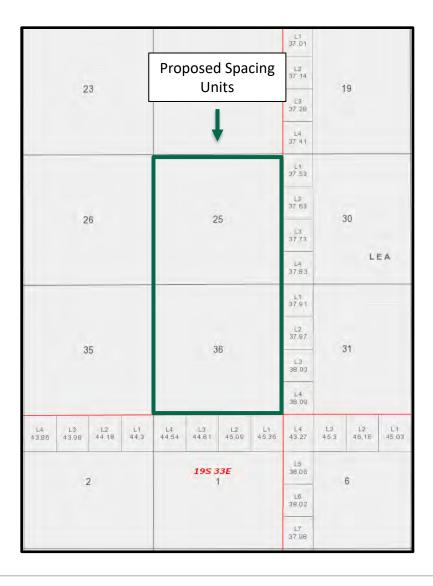
KATELYN DICK Notary Public State of Colorado Notary ID # 20214034126 My Commission Expires 08-26-2025

General Location Map

Royal Oak 25 Fed Com #301H-#304H / #501H-#504H / #601H-#604H / #006H-#009H Avant Operating, LLC Case Nos. 24543 & 24544 Exhibit C-1



ALL of Section 25, Township 18 South, Range 33 East, N.M.P.M., & ALL of Section 36, Township 18 South, Range 33 East, N.M.P.M., Lea County, New Mexico





DISTRICT I 1625 N. French Dr., Hobbs, N.M. 86240 Phone: (575) 393-6161 Fax: (575) 393-0720 DISTRICT II 811 S. First St., Artesia, N.M. 88210 Phone: (575) 748-1283 Fax: (575) 748-9720

DISTRICT III 1000 Rio Brazos Rd., Aztec, N.M. 87410 Phone: (505) 334-6178 Fax: (505) 334-6170

DISTRICT IV 1220 S. St. Francis Dr., Santa Fe, N.M. 87505 Phone: (505) 476-3480 Fax: (505) 476-3482

State of New Mexico Energy, Minerals & Natural Resources Department

> OIL CONSERVATION DIVISION 1220 South St. Francis Dr. Santa Fe, N.M. 87505

Form C-102 Revised August 1, 2011 Submit one copy to appropriate District Office

☐ AMENDED REPORT

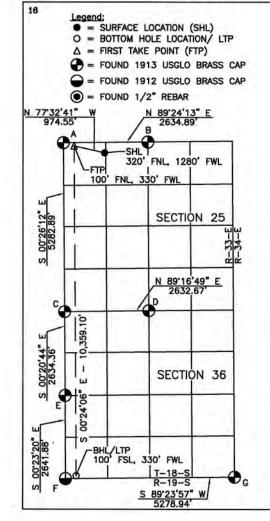
WELL LOCATION AND ACREAGE DEDICATION PLAT

¹ API Number	Pool Code	^a Pool	Name
⁴ Property Code	Property Naz		Well Number
OGRID No.	Operator Na		* Elevation 3869

10 Surface Location

UL or lot no.	Section 25	Township 18 S	Range 33 E	Lot Idn	Feet from the 320	North/South line	Feet from the	East/West line WEST	County LEA
			11 Bott	om Hole	Location If	f Different Fro	m Surface		
UL or lot no.	Section	Township	Range	Lot Idn	Feet from the	North/South line	Feet from the	East/West line	County
M	36	18 S	33 E		100	SOUTH	330	WEST	LEA
Dedicated Acre	5				18 Joint or Infill	14 Consolidation Code	15 Order No.		

NO ALLOWABLE WILL BE ASSIGNED TO THIS COMPLETION UNTIL ALL INTERESTS HAVE BEEN CONSOLIDATED OR A NON-STANDARD UNIT HAS BEEN APPROVED BY THE DIVISION



SCALE: 1"=3000'

SURFACE LOCATION NAD 83 NME, NMSPC ZONE 3001 Y= 628239.69 N X= 760410.37 E LAT: 32.7250464" N LONG: 103.6209643" W

FIRST TAKE POINT
NAD 83 NME, NMSPC ZONE 3001
100' FNL, 330' FWL
SEC. 25, T18S, R33E
Y= 628449.88 N
X= 759458.76 E AT: 32.7256417 LONG: 103.6240539' W

LAST TAKE POINT/ BOTTOM HOLE LOCATION NAD 83 NME, NMSPC ZONE 3001 Y= 618091.03 N X= 759531.40 E LAT: 32.6971692' N LONG: 103.6240431' W

CORNER COORDINATES TABLE NAD 83 NME, NMSPC ZONE 3001

NAD 83 NME, NMSPC 20NE 3001
A - Y= 628546.44 N, X= 759128.02 E
B - Y= 628573.87 N, X= 761762.76 E
C - Y= 623263.71 N, X= 759168.27 E
D - Y= 623296.78 N, X= 761800.73 E
- Y= 620629.40 N, X= 759184.16 E
F - Y= 617987.58 N, X= 759202.09 E
G - Y= 618042.94 N, X= 764480.74 E

CORNER COORDINATES TABLE NAD 83 NME, NMSPC ZONE 3001

LAT.=32.7041523 N, LONG.=103.6251273 LAT.=32.7259398 N, LONG.=103.6251273 LAT.=32.7113929 N, LONG.=103.6251112 LAT.=32.714352 N, LONG.=103.6251167 LAT.=32.6968909 N, LONG.=103.6251167 LAT.=32.6968909 N, LONG.=103.6251158 LONG.=103.6165596" W LONG.=103.6251112" W LAT.=32.6969450" N, LONG.=103.6079563"

17 OPERATOR CERTIFICATION

I hereby certify that the information contained herein is true and complete to the best of my knowledge and belief. and that this organization either owns a working interest or unleased mineral interest in the land including the proposed bottom hole location or has a right to drill this well at this location pursuant to a contract with an owner of such a mineral or working interest, or to a voluntary pooling agreement or a compulsory pooling ord heretofore entered by the division.

Signature	Date
Printed Name	

E-mail Address

18 SURVEYOR CERTIFICATION

I hereby certify that the well location shown on this plat was plotted from field notes of actual surveys made by me or under my supervision, and that the same is true and correct to the best of my belief.

10/28/22 Date of Survey	SHALL	1.40	
Signature and Seal	of Patronia	nal Surveyor:	
MA	11/4	15/2	
101	121018	T	
Tage	12.58-	3/3/	
100	SYONAL ST	JANE .	

DISTRICT J 1625 N. French Dr., Hobbs, N.M. 88240 Phone: (575) 393-6161 Fax: (575) 393-0720 DISTRICT J 811 S. First St., Artesia, N.M. 88210

Phone: (575) 748-1283 Fax: (575) 748-9720 DISTRICT III 1000 Rio Brazos Rd., Aztec, N.M. 87410 Phone: (505) 334-8178 Fax: (505) 334-8170

DISTRICT IV 1220 S. St. Francis Dr., Santa Fe, N.M. 87505 Phone: (505) 476-3460 Fax: (505) 476-3482 State of New Mexico Energy, Minerals & Natural Resources Department

> OIL CONSERVATION DIVISION 1220 South St. Francis Dr. Santa Fe, N.M. 87505

Form C-102
Revised August 1, 2011
Submit one copy to appropriate
District Office

☐ AMENDED REPORT

WELL LOCATION AND ACREAGE DEDICATION PLAT

¹ API Number	Pool Code	^B Pool Name
⁴ Property Code	Property Name ROYAL OAK 25 FE	
OGRID No.	*Operator Name AVANT OPERATIN	

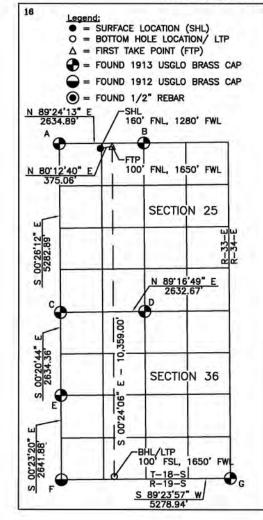
¹⁰ Surface Location

UL or lot no.	Section	Township	Range	Lot Idn	Feet from the	North/South line	Feet from the	East/West line	County
D	25	18 S	33 E		160	NORTH	1280	WEST	LEA

11 Bottom Hole Location If Different From Surface

UL or lot no.	Section	Township	Range	Lot Idn	Feet from the	North/South line	Feet from the	East/West line	County
N	36	18 S	33 E	12-6-61	100	SOUTH	1650	WEST	LEA
Dedicated Acre	5				15 Joint or Infill	14 Consolidation Code	15 Order No.		

NO ALLOWABLE WILL BE ASSIGNED TO THIS COMPLETION UNTIL ALL INTERESTS HAVE BEEN CONSOLIDATED OR A NON-STANDARD UNIT HAS BEEN APPROVED BY THE DIVISION



SCALE: 1"=3000"

SURFACE LOCATION NAD 83 NME, NMSPC ZONE 3001 Y= 628399.85 N X= 760409.10 E LAT: 32.7254866' N LONG: 103.6209650' W

FIRST TAKE POINT
NAD 83 NME, NMSPC ZONE 3001
100' FNL, 1650' FWL
SEC. 25, T18S, R33E
Y= 628463.62 N
X= 760778.70 E
LAT: 32.7256551' N
LONG: 103.6197618' W

LAST TAKE POINT/ BOTTOM HOLE LOCATION NAD 83 NME, NMSPC ZONE 3001 Y= 618104.88 N X= 760851.33 E LAT: 32.6971829 N LONG: 103.6197523 W

CORNER COORDINATES TABLE NAD 83 NME, NMSPC ZONE 3001

NAD 83 NME, NMSPC 20NE 3001
A - Y= 628546.44 N, X= 759128.02 E
B - Y= 628573.87 N, X= 761762.76 E
C - Y= 623263.71 N, X= 759168.27 E
D - Y= 623296.78 N, X= 761800.73 E
E - Y= 620629.40 N, X= 759184.16 E
F - Y= 617987.58 N, X= 759202.09 E
G - Y= 618042.94 N, X= 764480.74 E

CORNER COORDINATES TABLE NAD 83 NME, NMSPC ZONE 3001

A - LAT.=32.7259132' N, LONG.=103.6251273' W
B - LAT.=32.7259398' N, LONG.=103.6165596' W
C - LAT.=32.7113929' N, LONG.=103.6165592' W
D - LAT.=32.7114352' N, LONG.=103.6251112' W
D - LAT.=32.704152' N, LONG.=103.6251165' W
E - LAT.=32.6968909' N, LONG.=103.6251158' W
G - LAT.=32.6969450' N, LONG.=103.6079563' W

17 OPERATOR CERTIFICATION


I hereby certify that the information contained herein is true and complete to the best of my knowledge and belief, and that this organisation either owns a working interest or unleased mineral interest in the land including the proposed bottom hole location or has a right to drill this well at this location pursuant to a contract with an owner of such a mineral or working interest, or to a voluntary pooling agreement or a compulsory pooling order heretofore entered by the division.

me to	
gnature	Date

E-mail Address

18 SURVEYOR CERTIFICATION

I hereby certify that the well location shown on this plat was plotted from field notes of actual surveys made by mu or under my supervision, and that the same is true and correct to the best of my belief.



DISTRICT I 1625 N. French Dr., Hobbs, N.M. 88240 Phone: (575) 393-6161 Fax: (575) 393-0720

DISTRICT II 811 S. First St., Artesia, N.M. 88210 Phone: (575) 748-1283 Fax: (575) 748-9720

1000 Rio Brazos Rd., Aztec, N.M. 87410 Phone: (505) 334-6178 Fax: (505) 334-6170 DISTRICT IV

DISTRICT IV 1220 S. St. Francis Dr., Santa Fe, N.M. 87505 Phone: (505) 476-3460 Fax: (505) 476-3462 State of New Mexico Energy, Minerals & Natural Resources Department

OIL CONSERVATION DIVISION 1220 South St. Francis Dr. Santa Fe, N.M. 87505 Form C-102
Revised August 1, 2011
Submit one copy to appropriate
District Office

☐ AMENDED REPORT

WELL LOCATION AND ACREAGE DEDICATION PLAT

* Pool Code	² Pool Name
Property Name ROYAL OAK 25 FED CO	M Well Number
Operator Name AVANT OPERATING, LL	* Elevation
	Property Name ROYAL OAK 25 FED CO Operator Name

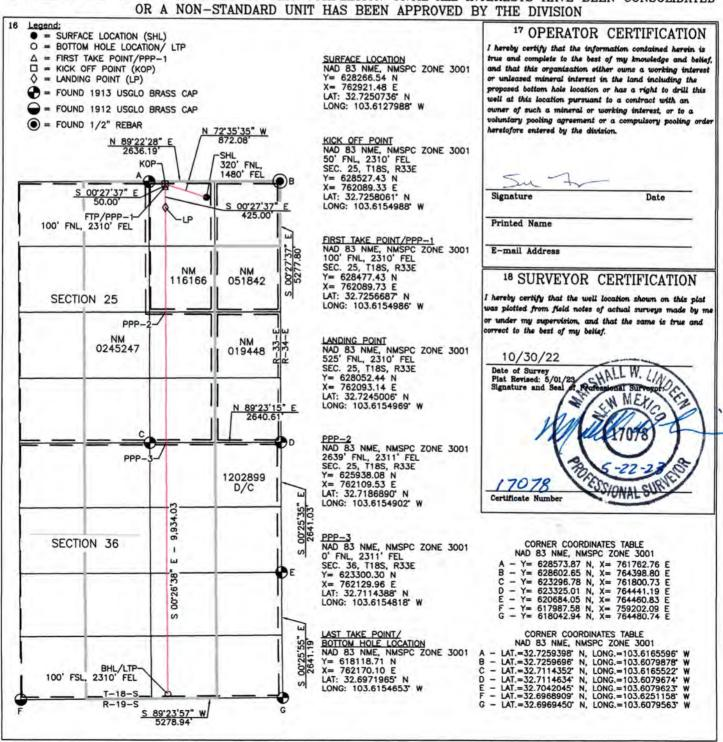
Surface Location

UL or lot no.	Section	Township	Range	Lot Idn	Feet from the	North/South line	Feet from the	East/West line	County	П
В	25	18 S	33 E		320	NORTH	1480	EAST	LEA	
			11 D-11	II-1-	T M 10	D:22 1 E				_

Bottom Hole Location If Different From Surface

UL or lot no.	Section	Township	Range	Lot Idn	Feet from the	North/South line	e Feet from the	East/West line	County
0	36	18 S	33 E		100	SOUTH	2310	EAST	LEA
Dedicated Acre SECTION 25: SECTION 36:	NE/4 NE/			; 360 Ac.	TOTAL: 680 Ac.		14 Consolidation Code	15 Order No.	

NO ALLOWABLE WILL BE ASSIGNED TO THIS COMPLETION UNTIL ALL INTERESTS HAVE BEEN CONSOLIDATED OR A NON-STANDARD UNIT HAS BEEN APPROVED BY THE DIVISION



DISTRICT I 1625 N. French Dr., Hobbs, N.M. 88240 Phone: (575) 393-6161 Fax: (575) 393-0720 DISTRICT II

DISTRICT II 811 S. First St., Artesia, N.M. 88210 Phone: (575) 748-1283 Fax: (575) 748-9720

DISTRICT III
1000 Rio Brazos Rd., Aztec, N.M. 87410
Phone: (505) 334-6178 Fax: (505) 334-6170
DISTRICT IV

DISTRICT IV 1220 S. St. Francis Dr., Santa Fe, N.M. 67505 Phone: (505) 476-3460 Fax: (505) 476-3462 State of New Mexico Energy, Minerals & Natural Resources Department


> OIL CONSERVATION DIVISION 1220 South St. Francis Dr. Santa Fe, N.M. 87505

Form C-102
Revised August 1, 2011
Submit one copy to appropriate
District Office

☐ AMENDED REPORT

WELL LOCATION AND ACREAGE DEDICATION PLAT

1 API	Number			Pool Cod	e	³ Pool Name				
*Property C	ode			RO		perty Name K 25 FED COM				
OGRID N	lo.				*Operator		° Elevation 3905			
V. T.					10 Surface	Location				
UL or lot no.	Section	Township	Range	Lot Idn	Feet from the	North/South line	Feet from the	East/West line	County	
В	25	18 S	33 E		160	NORTH	1480	EAST	LEA	
			11 Botto	om Hole	Location If	Different Fr	om Surface			
UL or lot no.	Section	Township	Range	Lot Idn	Feet from the	North/South line	Feet from the	East/West line	County	
0	36	18 S	33 E		100	SOUTH	1950	EAST	LEA	
Dedicated Acre SECTION 25: SECTION 36:	NE/4 NE/	4, W/2 E/2 160 Ac.	; 200 Ac.	TOTAL	360 Ac.	16 Joint or Infill	*Consolidation Code	16 Order No.		



DISTRICT I 1625 N. French Dr., Hobbs, N.M. 88240 Phone: (575) 393-6161 Fax: (575) 393-0720 DISTRICT II

DISTRICT II 811 S. First St., Artesia, N.M. 88210 Phone: (575) 748-1283 Fax: (575) 748-9720 DISTRICT III 1000 Rio Brazos Rd., Aztec, N.M. 87410 Phone: (505) 334-6178 Fax: (505) 334-6170

DISTRICT IV 1220 S. St. Francis Dr., Santa Fe, N.M. 87505 Phone: (505) 476-3480 Fax: (505) 476-3482 State of New Mexico
Energy, Minerals & Natural Resources Department

OIL CONSERVATION DIVISION 1220 South St. Francis Dr. Santa Fe, N.M. 87505 Form C-102
Revised August 1, 2011
Submit one copy to appropriate
District Office

☐ AMENDED REPORT

WELL LOCATION AND ACREAGE DEDICATION PLAT

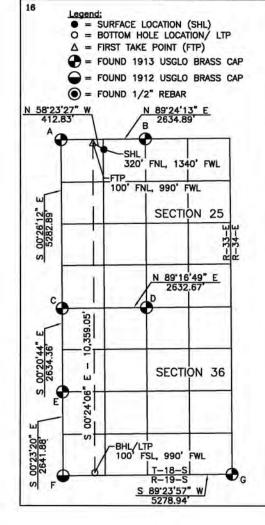
API Number				Pool Co	ie		*Pool	Name	
⁴ Property (*Property Code Property Name ROYAL OAK 25 FED COM								
OGRID N	lo.		AVANT OPERATING, LLC						Elevation 3869
	100	A			10 Surface	Location	5-7-6-		
UL or lot no.	Section 25	Township	Range	Lot Idn	Feet from the	North/South line	Feet from the	East/West line	County

¹¹ Bottom Hole Location If Different From Surface

Feet from the North/South line UL or lot no. Section Lot Idn Feet from the East/West line Township Range County M 36 18 S 33 E 100 SOUTH 990 WEST LEA

Dedicated Acres ¹⁵ Joint or Infill ¹⁴ Consolidation Code ¹⁵ Order No.

NO ALLOWABLE WILL BE ASSIGNED TO THIS COMPLETION UNTIL ALL INTERESTS HAVE BEEN CONSOLIDATED OR A NON-STANDARD UNIT HAS BEEN APPROVED BY THE DIVISION



SCALE: 1"=3000"

SURFACE LOCATION NAD 83 NME, NMSPC ZONE 3001 Y= 628240.38 N X= 760470.31 E LAT: 32.7250472' N LONG: 103.6207694' W

FIRST TAKE POINT
NAD 83 NME, NMSPC ZONE 3001
100' FNL, 990' FWL
SEC. 25, T18S, R33E
Y= 628456.75 N
X= 760118.73 E
LAT: 32.7256484' N
LONG: 103.6219079' W

LAST TAKE POINT/
BOTTOM HOLE LOCATION
NAD 83 NME, NMSPC ZONE 3001
Y= 618097.96 N
X= 760191.37 E
LAT: 32.6971761 N
LONG: 103.6218977 W

CORNER COORDINATES TABLE NAD 83 NME, NMSPC ZONE 3001

A - Y= 628546.44 N, X= 759128.02 E B - Y= 628573.87 N, X= 761762.76 E C - Y= 623263.71 N, X= 759168.27 E D - Y= 623296.78 N, X= 761800.73 E E - Y= 620629.40 N, X= 759184.16 E F - Y= 617987.58 N, X= 759202.09 E G - Y= 618042.94 N, X= 764480.74 E

CORNER COORDINATES TABLE NAD 83 NME, NMSPC ZONE 3001

A - LAT.=32.7259132° N, LONG.=103.6251273' W
B - LAT.=32.7259398' N, LONG.=103.6251273' W
C - LAT.=32.7213929' N, LONG.=103.6251112' W
D - LAT.=32.714352' N, LONG.=103.6165522' W
E - LAT.=32.7041523' N, LONG.=103.6251167' W
F - LAT.=32.6968909' N, LONG.=103.6251158' W
G - LAT.=32.6969450' N, LONG.=103.6079563' W

17 OPERATOR CERTIFICATION

I hereby certify that the information contained herein is true and complete to the best of my knowledge and belief, and that this organisation either owns a working interest or unleased mineral interest in the land including the proposed bottom hole location or has a right to drill this well at this location pursuant to a contract with an owner of such a mineral or working interest, or to a voluntary pooling agreement or a compulsory pooling order heretofore entered by the division.

Su Fr	
Signature	Date
Printed Name	

E-mail Address

18 SURVEYOR CERTIFICATION

I hereby certify that the well location shown on this plat was plotted from field notes of actual surveys made by me or under my supervision, and that the same is true and correct to the best of my belief.

Date of S	8/22 urvey	SHAL	VY. L	too	_
Signature	and Seal	Protein	iphel Syr	vereing.	1
	MI	POLI	\mathbb{Z}_{X}	2/	1.
	VUX	agi	7078)	4	1.
	1.1	1		1	1
	13	PESSIC	28-2	45	/
	10	ESCU	AMB CI	Blo.	
1707	20	2010	NAI O		

DISTRICT I 1625 N. French Dr., Hobbs, N.M. 88240 Phone: (575) 393-6161 Fax: (575) 393-0720

DISTRICT II
811 S. First St., Artesia, N.M. 88210
Phone: (575) 748-1283 Fax: (575) 748-9720
DISTRICT III
1000 Rio Brazos Rd., Aztec, N.M. 87410
Phone: (505) 334-6178 Fax: (505) 334-6170

DISTRICT IV 1220 S. St. Francis Dr., Santa Fe, N.M. 87505 Phone: (505) 476-3460 Fax: (505) 476-3462 State of New Mexico
Energy, Minerals & Natural Resources Department

OIL CONSERVATION DIVISION 1220 South St. Francis Dr. Santa Fe, N.M. 87505 Form C-102
Revised August 1, 2011
Submit one copy to appropriate
District Office

☐ AMENDED REPORT

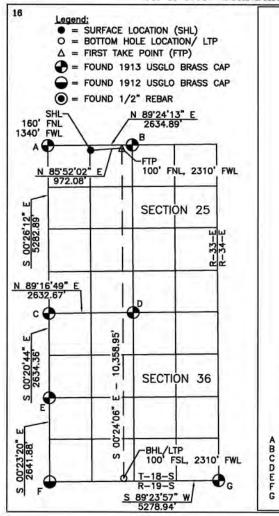
WELL LOCATION AND ACREAGE DEDICATION PLAT

¹ API Number	*Pool Code	Pool Name		
⁴ Property Code	Property Name ROYAL OAK 25 FED COM	*Well Number		
OGRID No.	*Operator Name AVANT OPERATING, LLC	* Elevation 3869		

¹⁰ Surface Location

					Duriucc	Docarion			
UL or lot no.	Section 25	Township 18 S	Range 33 E	Lot Idn	Feet from the	North/South line NORTH	Feet from the	East/West line WEST	County
			11 Botte	om Hole	Location If	f Different Fro	m Surface		
UL or lot no.	Section 36	Township 18 S	Range 33 E	Lot Idn	Feet from the	North/South line	Feet from the 2310	East/West line WEST	County
Dedicated Acre	18				15 Joint or Infill	14 Consolidation Code	18 Order No.		

NO ALLOWABLE WILL BE ASSIGNED TO THIS COMPLETION UNTIL ALL INTERESTS HAVE BEEN CONSOLIDATED OR A NON-STANDARD UNIT HAS BEEN APPROVED BY THE DIVISION



SCALE: 1"=3000"

SURFACE LOCATION NAD 83 NME, NMSPC ZONE 3001 Y= 628400.43 N X= 760469.11 E LAT: 32.7254871" N LONG: 103.6207698" W

FIRST TAKE POINT
NAD 83 NME, NMSPC ZONE 3001
100' FNL, 2310' FWL
SEC. 25, T18S, R33E
Y= 628470.49 N
X= 761438.66 E
LAT: 32.7256617' N
LONG: 103.6176158' W

LAST TAKE POINT/ BOTTOM HOLE LOCATION NAD 83 NME, NMSPC ZONE 3001 Y= 618111.80 N X= 761511.30 E LAT: 32.6971897' N LONG: 103.6176069' W

CORNER COORDINATES TABLE
NAD 83 NME, NMSPC ZONE 3001
A - Y= 628546.44 N, X= 759128.02 E
B - Y= 628573.87 N, X= 761762.76 E
C - Y= 623263.71 N, X= 759168.27 E
D - Y= 623296.78 N, X= 761800.73 E

E - Y= 620629.40 N, X= 759184.16 E F - Y= 617987.58 N, X= 759202.09 E G - Y= 618042.94 N, X= 764480.74 E

CORNER COORDINATES TABLE
NAD 83 NME, NMSPC ZONE 3001

A — LAT.=32.7259132* N, LONG.=103.6251273* W
B — LAT.=32.7259398* N, LONG.=103.6165596* W
C — LAT.=32.7113929* N, LONG.=103.6165522* W
D — LAT.=32.7114352* N, LONG.=103.6165522* W
E — LAT.=32.7041523* N, LONG.=103.6251167* W
F — LAT.=32.6968909* N, LONG.=103.6251168* W
G — LAT.=32.6969450* N, LONG.=103.6079563* W


¹⁷ OPERATOR CERTIFICATION

I hereby certify that the information contained herein is true and complete to the best of my knowledge and belief, and that this organisation either owns a working interest or unleased mineral interest in the land including the proposed bottom hole location or has a right to drill this well at this location pursuant to a contract with an owner of such a mineral or working interest, or to a voluntary pooling agreement or a compulsory pooling order heretofore entered by the division.

Su Fr	
Signature	Date
Printed Name	
E-mail Address	

18 SURVEYOR CERTIFICATION

I hereby certify that the well location shown on this plat was plotted from field notes of actual surveys made by me or under my supervision, and that the same is true and correct to the best of my belief.



DISTRICT I
1625 N. French Dr., Hobbs, N.M. 86240
Phone: (575) 393-6161 Fax: (575) 393-0720
DISTRICT II
811 S. First St., Artesia, N.M. 88210
Phone: (575) 748-1283 Fax: (575) 748-9720
DISTRICT III
1000 Rio Brazos Rd., Aztec, N.M. 87410
Phone: (505) 334-6178 Fax: (505) 334-6170
DISTRICT IV
1220 S. St. Francis Dr., Santa Fe, N.M. 87505
Phone: (505) 476-3460 Fax: (505) 476-3462

State of New Mexico Energy, Minerals & Natural Resources Department

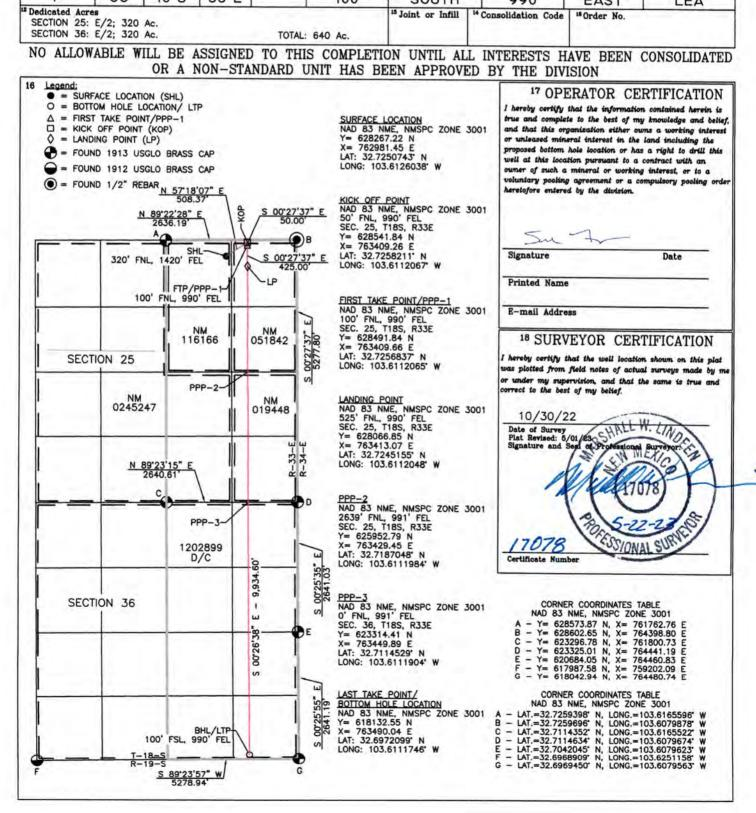
> OIL CONSERVATION DIVISION 1220 South St. Francis Dr. Santa Fe, N.M. 87505

Form C-102
Revised August 1, 2011
Submit one copy to appropriate
District Office

☐ AMENDED REPORT

WELL LOCATION AND ACREAGE DEDICATION PLAT

1 API	Number			² Pool Coo	le	³ Pool Name				
ROYAL OAK						Name 5 FED COM		Well Number		
OGRID N	o.	*Operator Name AVANT OPERATING, LLC							* Elevation 3906	
					10 Surface	Location				
UL or lot no.	Section	Township	Range	Lot Idn	Feet from the	North/South line	Feet from the	East/West line	County	
В	25	18 S	33 E		320	NORTH	1420	EAST	LEA	
			11 Botto	om Hole	Location If	Different Fro	m Surface			
UL or lot no.	Section	Township	Range	Lot Idn	Feet from the	North/South line	Feet from the	East/West line	County	
P	36	18 S	33 E		100	SOUTH	990	EAST	LEA	



DISTRICT | 1625 N. French Dr., Hobbs, N.M. 88240 Phone: (575) 393-6161 Fax: (575) 393-0720

DISTRICT II 811 S. First St. 811 S. First St., Artesia, N.M. 88210 Phone: (575) 748-1283 Fax: (575) 748-9720 DISTRICT III 1000 Rio Brazos Rd., Aztec, N.M. 87410 Phone: (505) 334-6178 Fax: (505) 334-6170

DISTRICT IV 1220 S. St. Francis Dr., Santa Fe, N.M. 87505 Phone: (505) 476-3460 Fax: (505) 476-3482

Section

Township

Range

UL or lot no.

State of New Mexico Energy, Minerals & Natural Resources Department

OIL CONSERVATION DIVISION 1220 South St. Francis Dr. Santa Fe, N.M. 87505

Form C-102 Revised August 1, 2011 Submit one copy to appropriate District Office

East/West line

☐ AMENDED REPORT

County

LEA

WELL LOCATION AND ACREAGE DEDICATION PLAT

API Number	² Pool Code ³ Pool Name				² Pool Code ³ Pool Name				
⁴ Property Code	Property Name ROYAL OAK 25 FED COM								
OGRID No.	*Operator Name AVANT OPERATING, LLC								
		10 Surface	Location						
or lot no. Section To	nship Range Lot Idn	Feet from the	North/South line	Feet from the	East/West line	County			

B 25 | 18 S | 33 E | 160 NORTH | 1420 | EAST LEA 11 Bottom Hole Location If Different From Surface

North/South line | Feet from the


36 18 S 33 E SOUTH 330 EAST Dedicated Acres 19 Joint or Infill 14 Consolidation Code 16 Order No. SECTION 25: NW/4 NE/4, E/2 E/2; 200 Ac. SECTION 36: E/2 E/2; 160 Ac.

TOTAL: 360 Ac.

Feet from the

Lot Idn

NO ALLOWABLE WILL BE ASSIGNED TO THIS COMPLETION UNTIL ALL INTERESTS HAVE BEEN CONSOLIDATED



DISTRICT J 1625 N. French Dr., Hobbs, N.M. 88240 Phone: (575) 393-6161 Fax: (575) 393-0720 DISTRICT II 811 S. First St., Artesia, N.M. 88210 Phone: (575) 748-1283 Fax: (575) 748-9720

Phone: (575) 748-1283 Fax: (575) 748-9720 <u>DISTRICT III</u> 1000 Rio Brazos Rd., Aztec, N.M. 87410 Phone: (505) 334-8178 Fax: (505) 334-8170

DISTRICT IV 1220 S. St. Francis Dr., Santa Fe, N.M. 87505 Phone: (505) 476-3480 Fax: (505) 476-3482 State of New Mexico Energy, Minerals & Natural Resources Department

> OIL CONSERVATION DIVISION 1220 South St. Francis Dr. Santa Fe, N.M. 87505

Form C-102
Revised August 1, 2011
Submit one copy to appropriate
District Office

☐ AMENDED REPORT

WELL LOCATION AND ACREAGE DEDICATION PLAT

¹ API Number	*Pool Code	³ Pool N	ame
⁴ Property Code	Property N ROYAL OAK 25		Well Number 501H
OGRID No.	*Operator 1 AVANT OPERA		° Elevation 3866

¹⁰ Surface Location

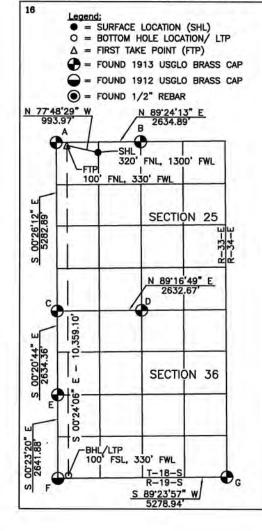
UL or lot no.	Section	Township	Range	Lot Idn	Feet from the	North/South line	Feet from the	East/West line	County
D	25	18 S	33 E		320	NORTH	1300	WEST	LEA

11 Bottom Hole Location If Different From Surface

UL or lot no.	Section	Township	Range	Lot Idn	Feet from the	North/South line	Feet from the	East/West line	County
M	36	18 S	33 E		100	SOUTH	330	WEST	LEA
Dedicated Acre	8				18 Joint or Infill	14 Consolidation Code	16 Order No.		

NO ALLOWABLE WILL BE ASSIGNED TO THIS COMPLETION UNTIL ALL INTERESTS HAVE BEEN CONSOLIDATED OR A NON-STANDARD UNIT HAS BEEN APPROVED BY THE DIVISION

SCALE: 1"=3000"



SURFACE LOCATION NAD 83 NME, NMSPC ZONE 3001 Y= 628239.97 N

Y= 628239.97 N X= 760430.31 E LAT: 32.7250468' N LONG: 103.6208995' W

FIRST TAKE POINT
NAD 83 NME, NMSPC ZONE 3001
100' FNL, 330' FWL
SEC. 25, T18S, R33E
Y= 628449.88 N
X= 759458.76 E
LAT: 32.7256417' N
LONG: 103.6240539' W

LAST TAKE POINT/ BOTTOM HOLE LOCATION NAD 83 NME, NMSPC ZONE 3001 Y= 618091.03 N X= 759531.40 E LAT: 32.6971692' N LONG: 103.6240431' W

CORNER COORDINATES TABLE NAD 83 NME, NMSPC ZONE 3001 - Y= 628546.44 N, X= 759128.02 E - Y= 628573.87 N, X= 761762.76 E

A - Y= 628346.44 N, A- 761762.76 E B - Y= 628573.87 N, X= 761762.76 E C - Y= 623263.71 N, X= 759168.27 E D - Y= 623296.78 N, X= 761800.73 E E - Y= 620629.40 N, X= 759184.16 E F - Y= 617987.58 N, X= 759202.09 E G - Y= 618042.94 N, X= 764480.74 E

CORNER COORDINATES TABLE NAD 83 NME, NMSPC ZONE 3001

A - LAT.=32.7259132' N, LONG.=103.6251273' W
B - LAT.=32.7259398' N, LONG.=103.6165596' W
C - LAT.=32.7113929' N, LONG.=103.6165522' W
D - LAT.=32.7114352' N, LONG.=103.6165522' W
E - LAT.=32.7041523' N, LONG.=103.6251167' W
F - LAT.=32.6968909' N, LONG.=103.6251158' W
G - LAT.=32.6969450' N, LONG.=103.6079563' W

17 OPERATOR CERTIFICATION

I hereby certify that the information contained herein is true and complete to the best of my knowledge and belief, and that this organisation either owns a working interest or unleased mineral interest in the land including the proposed bottom hole location or has a right to drill this well at this location pursuant to a contract with an owner of such a mineral or working interest, or to a voluntary pooling agreement or a compulsory pooling order heretofore entered by the division.

nature		

Printed Name

E-mail Address

18 SURVEYOR CERTIFICATION

Date

I hereby certify that the well location shown on this plat was plotted from field notes of actual surveys made by me or under my supervision, and that the same is true and correct to the best of my belief.

10/28/22 Date of Survey	/0	SHALL	W.	
Signature and Se	of of the	cw M	E L	13
f	Wie	Ve	48	2
1		1/07	(8)	
	意	12-28	7-21	</td
17078	(03)	OMUL O	IENERO	/

<u>DISTRICT I</u> 1625 N. French Dr., Hobbs, N.M. 88240 Phone: (575) 393-6161 Fax: (575) 393-0720

DISTRICT II 811 S. First St., Artesia, N.M. 88210 Phone: (575) 748-1283 Fax: (575) 748-9720

DISTRICT III 1000 Rio Brazos Rd., Aztec, N.M. 87410 Phone: (505) 334-6178 Fax: (505) 334-6170

DISTRICT IV 1220 S. St. Francis Dr., Santa Fe, N.M. 87505 Phone: (505) 478-3480 Fax: (505) 476-3482

State of New Mexico Energy, Minerals & Natural Resources Department

> OIL CONSERVATION DIVISION 1220 South St. Francis Dr. Santa Fe, N.M. 87505

Form C-102 Revised August 1, 2011 Submit one copy to appropriate District Office

☐ AMENDED REPORT

WELL LOCATION AND ACREAGE DEDICATION PLAT

¹ API Number	Pool Code	⁹ Pool Name
⁴ Property Code	Property Name ROYAL OAK 25 FED CO	*Well Number 502H
OGRID No.	*Operator Name AVANT OPERATING, LI	*Elevation 3866

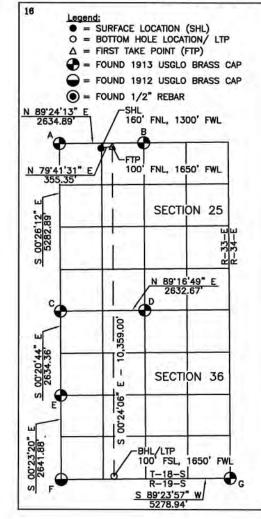
¹⁰ Surface Location

UL or lot no.	Section	Township	Range	Lot Idn	Feet from the	North/South line	Feet from the	East/West line	County
D	25	18 S	33 E		160	NORTH	1300	WEST	LEA

11 Bottom Hole Location If Different From Surface

UL or lot no.	Section	Township	Range	Lot Idn	Feet from the	North/South line	Feet from the	East/West line	County
N	36	18 S	33 E		100	SOUTH	1650	WEST	LEA
18 Dedicated Acres					15 Joint or Infill	14 Consolidation Code	16 Order No.		

NO ALLOWABLE WILL BE ASSIGNED TO THIS COMPLETION UNTIL ALL INTERESTS HAVE BEEN CONSOLIDATED OR A NON-STANDARD UNIT HAS BEEN APPROVED BY THE DIVISION



SCALE: 1"=3000"

SURFACE LOCATION
NAD 83 NME, NMSPC ZONE 3001
Y= 628400.03 N X= 760429.08 E LAT: 32.7254868' N

LONG: 103.6209000" W

FIRST TAKE POINT NAD 83 NME, NMSPC ZONE 3001 100' FNL, 1650' FWL SEC. 25, T18S, R33E Y= 628463.62 N X= 760778.70 E LAT: 32.7256551' N LONG: 103.6197618' W

LAST TAKE POINT/ BOTTOM HOLE LOCATION NAD 83 NME, NMSPC ZONE 3001 Y= 618104.88 N X= 760851.33 E LAT: 32.6971829' N LONG: 103.6197523' W

CORNER COORDINATES TABLE NAD 83 NME, NMSPC ZONE 3001

NAD 83 NME, NMSPC ZONE 3001 A - Y= 628546.44 N, X= 759128.02 E B - Y= 628573.87 N, X= 761762.76 E C - Y= 623263.71 N, X= 759168.27 E D - Y= 623296.78 N, X= 759184.16 E E - Y= 617987.58 N, X= 759202.09 E G - Y= 618042.94 N, X= 764480.74 E

CORNER COORDINATES TABLE
NAD 83 NME, NMSPC ZONE 3001
- LAT.=32.7259132* N, LONG.=103.6165596* W - LAT.=32.7113929' N, LONG.=103.615396 - LAT.=32.7113929' N, LONG.=103.6251112' - LAT.=32.7041523' N, LONG.=103.6251167' - LAT.=32.6968909' N, LONG.=103.6251158' - LAT.=32.6969450' N, LONG.=103.6079563' D

17 OPERATOR CERTIFICATION


I hereby certify that the information contained herein is true and complete to the best of my knowledge and belief, and that this organisation either owns a working interest or unleased mineral interest in the land including the proposed bottom hole location or has a right to drill this well at this location pursuant to a contract with an owner of such a mineral or working interest, or to a voluntary pooling agreement or a compulsory pooling o heretofore entered by the division.

Su Fr	
Signature	Date
Printed Name	

E-mail Address

18 SURVEYOR CERTIFICATION

I hereby certify that the well location shown on this plat was plotted from field notes of actual surveys made by m or under my supervision, and that the same is true and rrect to the best of my belief.



Case Nos. 24543 & 24544 Avant Operating, LLC - Exhibit C-2 DISTRICT I
1625 N. French Dr., Hobbs, N.M. 88240
Phone: (575) 393-6161 Fax: (575) 393-0720
DISTRICT II
811 S. First St., Artesia, N.M. 88210
Phone: (575) 748-1283 Fax: (575) 748-9720
DISTRICT III
1000 Rio Brazos Rd., Aztec, N.M. 87410
Phone: (505) 334-6178 Fax: (505) 334-6170
DISTRICT IV
1220 S. St. Francis Dr., Santa Fe, N.M. 87505
Phone: (505) 476-3480 Fax: (505) 476-3482

State of New Mexico
Energy, Minerals & Natural Resources Department

OIL CONSERVATION DIVISION 1220 South St. Francis Dr. Santa Fe, N.M. 87505 Form C-102
Revised August 1, 2011
Submit one copy to appropriate
District Office

☐ AMENDED REPORT

WELL LOCATION AND ACREAGE DEDICATION PLAT

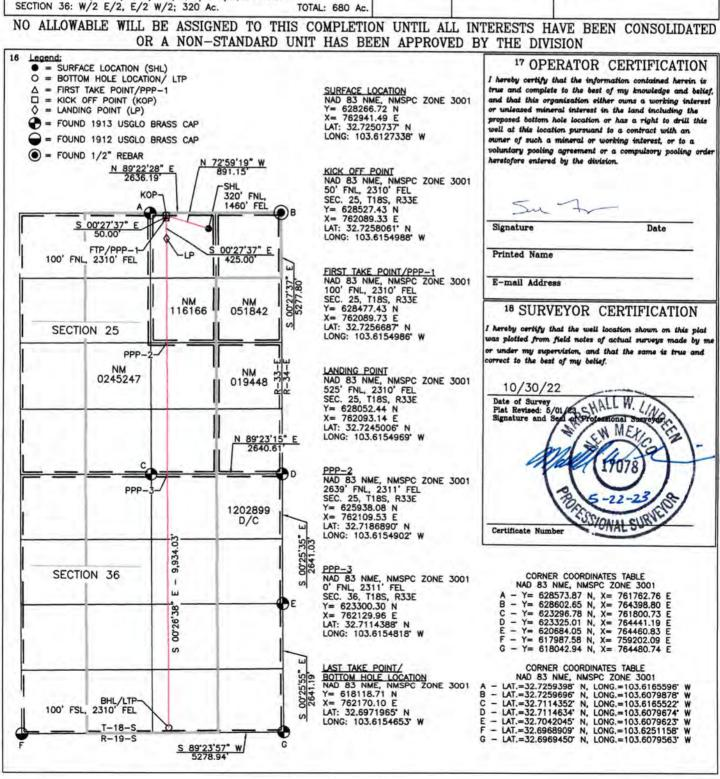
API Number	Pool Code	³ Pool Name		
⁴ Property Code	Property 1 ROYAL OAK 25		• Well Number 503H	
OGRID No.	*Operator AVANT OPERA	tor Name El		

10 Surface Location

UL or lot no.	Section	Township	Range	Lot Idn	Feet from the	North/South line	Feet from the	East/West line	County
В	25	18 S	33 E		320	NORTH	1460	EAST	LEA

11 Bottom Hole Location If Different From Surface

UL or lot no.	Section	Township	Range	Lot Idn	Feet from the	North/South lin	e Feet from the	East/West line	County
0	36	18 S	33 E		100	SOUTH	2310	EAST	LEA
* Dedicated Acres SECTION 25: NE/4 NE/4, W/2 E/2, E/2 W/2; 360 Ac.							14 Consolidation Code	15 Order No.	
SECTION 36:				; 360 Ac.	TOTAL: 680 Ac.				



DISTRICT I
1625 N. French Dr., Hobbs, N.M. 88240
Phone: (575) 393-6161 Fax: (575) 393-0720
DISTRICT II
811 S. First St., Artesia, N.M. 88210
Phone: (575) 748-1283 Fax: (575) 748-9720
DISTRICT II
1000 Rio Brazos Rd., Aztec, N.M. 87410
Phone: (505) 334-6178 Fax: (505) 334-6170
DISTRICT IV
1220 S. St. Francis Dr., Santa Fe, N.M. 87505
Phone: (505) 476-3460 Fax: (505) 476-3462

API Number

٢

State of New Mexico Energy, Minerals & Natural Resources Department

> OIL CONSERVATION DIVISION 1220 South St. Francis Dr. Santa Fe, N.M. 87505

Pool Code


Form C-102
Revised August 1, 2011
Submit one copy to appropriate
District Office

☐ AMENDED REPORT

WELL LOCATION AND ACREAGE DEDICATION PLAT

	Al I Humber			root co			7001	Name			
Property C	ode		Property Name ROYAL OAK 25 FED COM								
OGRID N	lo.				*Operator	Name			504H *Elevation 3905		
					10 Surface	Location					
UL or lot no.	Section 25	Township 18 S	Range 33 E	Lot Idn	Feet from the	North/South line	Feet from the	East/West line	County		
			11 Botto	om Hole	Location If	Different Fro	m Surface				

UL or lot no. Section Township Lot Idn Feet from the North/South line Feet from the East/West line 100 36 18 S 33 E SOUTH 990 EAST LEA Dedicated Acres
SECTION 25: E/2; 320 Ac.
SECTION 36: E/2; 320 Ac. 14 Consolidation Code 18 Joint or Infill 15 Order No. TOTAL: 640 Ac.



<u>DISTRICT I</u> 1625 N. French Dr., Hobbs, N.M. 88240 Phone: (575) 393-8161 Fax: (575) 393-0720

<u>DISTRICT II</u> 811 S. First St., Artesia, N.M. 88210 Phone: (575) 748-1283 Fax: (575) 748-9720 <u>DISTRICT III</u> 1000 Rio Brazos Rd., Aztec, N.M. 87410 Phone: (505) 334-8178 Fax: (505) 334-8170

<u>DISTRICT IV</u> 1220 S. St. Francis Dr., Santa Fe, N.M. 87505 Phone: (505) 476-3460 Fax: (505) 476-3462

State of New Mexico Energy, Minerals & Natural Resources Department

> OIL CONSERVATION DIVISION 1220 South St. Francis Dr. Santa Fe, N.M. 87505

Form C-102 Revised August 1, 2011 Submit one copy to appropriate District Office

☐ AMENDED REPORT

WELL LOCATION AND ACREAGE DEDICATION PLAT

API Number	Pool Code	³ Pool Name
⁴ Property Code	ROYAL OAK 25	The second secon
OGRID No.	*Operator N AVANT OPERAT	

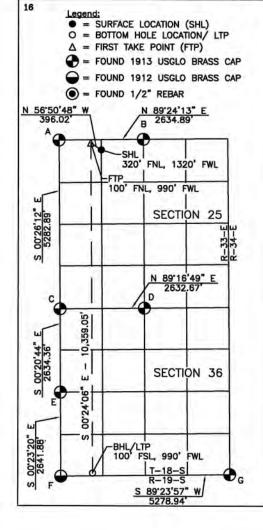
¹⁰ Surface Location

UL or lot no.	Section	Township	Range	Lot Idn	Feet from the	North/South line	Feet from the	East/West line	County
С	25	18 S	33 E		320	NORTH	1320	WEST	LEA

11 Rottom Hole Location If Different From Surface

UL or lot no.	Section	Township	Range	Lot Idn	Feet from the	North/South line	Feet from the	East/West line	County
М	36	18 S	33 E		100	SOUTH	990	WEST	LEA
Dedicated Acres			18 Joint or Infill	14 Consolidation Code	15 Order No.				

NO ALLOWABLE WILL BE ASSIGNED TO THIS COMPLETION UNTIL ALL INTERESTS HAVE BEEN CONSOLIDATED OR A NON-STANDARD UNIT HAS BEEN APPROVED BY THE DIVISION



SCALE: 1"=3000'

SURFACE LOCATION
NAD 83 NME, NMSPC ZONE 3001
Y= 628240.18 N X= 760450.28 E LAT: 32.7250470° N LONG: 103.6208346' W

FIRST TAKE POINT
NAD 83 NME, NMSPC ZONE 3001
100' FNL, 990' FWL
SEC. 25, T18S, R33E
Y= 628456.75 N X= 760118.73 E LAT: 32.7256484' N LONG: 103.6219079' W

LAST TAKE POINT/ BOTTOM HOLE LOCATION NAD 83 NME, NMSPC ZONE 3001 Y= 618097.96 N X= 760191.37 E LAT: 32.6971761' N LONG: 103.6218977' W

CORNER COORDINATES TABLE NAD 83 NME, NMSPC ZONE 3001

A - Y = 628546.44 N, X = 759128.02 E
B - Y = 628573.87 N, X = 761762.76 E
C - Y = 623263.71 N, X = 759168.27 E
D - Y = 623296.78 N, X = 761800.73 E
- Y = 620629.40 N, X = 759184.16 E
F - Y = 617987.58 N, X = 759202.09 E
G - Y = 618042.94 N, X = 764480.74 E

CORNER COORDINATES TABLE NAD 83 NME, NMSPC ZONE 3001

LAT.=32.7259132' N, LONG.=103.6251273' W
LAT.=32.7259398' N, LONG.=103.6165596' W
LAT.=32.7113929' N, LONG.=103.6251112' W
LAT.=32.7114352' N, LONG.=103.625162' W
LAT.=32.7041523' N, LONG.=103.6251165' W
LAT.=32.6968909' N, LONG.=103.6251158' W
LAT.=32.6969450' N, LONG.=103.6079563' W

17 OPERATOR CERTIFICATION

I hereby certify that the information contained herein is true and complete to the best of my knowledge and belief, and that this organization either owns a working interest or unleased mineral interest in the land including the proposed bottom hole location or has a right to drill this well at this location pursuant to a contract with an owner of such a mineral or working interest, or to a voluntary pooling agreement or a compulsory pooling orde heretofore entered by the division.

Su Fr	
Signature	Date
Printed Name	
-mail Address	

18 SURVEYOR CERTIFICATION

I hereby certify that the well location shown on this plat as plotted from field notes of actual surveys made by me under my supervision, and that the same is true and rect to the best of my belief.

	10/28/22
D	ate of Survey
8	ignature and Seed of Protessional Surveyor:
	Wilder XIV -
	1,161,048
	131 0 / /
	17078 TONAL SURVEYOR 12-28-22
	17070 OFONE OUTS
_	17078 JONAL SURVE 12-28-22
C	ertificate Number

<u>DISTRICT I</u> 1625 N. French Dr., Hobbs, N.M. 88240 Phone: (575) 393-6161 Fax: (575) 393-0720

DISTRICT II 811 S. First St., Artesia, N.M. 88210 Phone: (575) 748-1283 Fax: (575) 748-9720

DISTRICT III 1000 Rio Brazos Rd., Aztec, N.M. 87410 Phone: (505) 334-6178 Fax: (505) 334-6170

DISTRICT IV 1220 S. St. Francis Dr., Santa Fe, N.M. 87505 Phone: (505) 476-3460 Fax: (505) 476-3482

State of New Mexico Energy, Minerals & Natural Resources Department

> OIL CONSERVATION DIVISION 1220 South St. Francis Dr. Santa Fe, N.M. 87505

Form C-102 Revised August 1, 2011 Submit one copy to appropriate District Office

☐ AMENDED REPORT

WELL LOCATION AND ACREAGE DEDICATION PLAT

¹ API Number	*Pool Code	Pool Name
⁴ Property Code	Property Name ROYAL OAK 25 FE	D COM 602H
OGRID No.	*Operator Name AVANT OPERATING	Flevation 3869

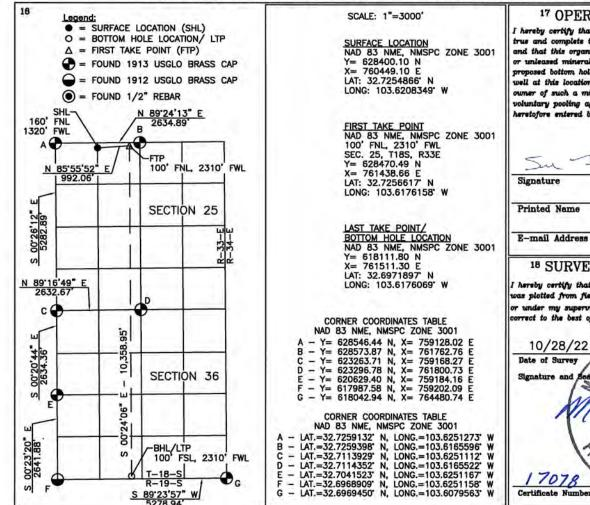
¹⁰ Surface Location

UL or lot no.	Section	Township	Range	Lot Idn	Feet from the	North/South line	Feet from the	East/West line	County
С	25	18 S	33 E		160	NORTH	1320	WEST	LEA

11 Bottom Hole Location If Different From Surface

UL or lot no.	Section	Township	Range	Lot Idn	Feet from the	North/South line	Feet from the	East/West line	County
N	36	18 S	33 E		100	SOUTH	2310	WEST	LEA
Dedicated Acres			18 Joint or Infill	14 Consolidation Code	15 Order No.				

NO ALLOWABLE WILL BE ASSIGNED TO THIS COMPLETION UNTIL ALL INTERESTS HAVE BEEN CONSOLIDATED OR A NON-STANDARD UNIT HAS BEEN APPROVED BY THE DIVISION



17 OPERATOR CERTIFICATION

I hereby certify that the information contained herein is true and complete to the best of my knowledge and belief, and that this organisation either owns a working interest or unleased mineral interest in the land including the proposed bottom hole location or has a right to drill this well at this location pursuant to a contract with an owner of such a mineral or working interest, or to a voluntary pooling agreement or a compulsory pooling order heretofore entered by the division.

Date

18 SURVEYOR CERTIFICATION

I hereby certify that the well location shown on this plat vas plotted from field notes of actual surveys made by me or under my supervision, and that the same is true and correct to the best of my belief.

10/28/22 Date of Survey ROFESSIONAL SUR 7078

DISTRICT I
1625 N. French Dr., Hobbs, N.M. 88240
Phone: (575) 393-6161 Fax: (575) 393-0720
DISTRICT II
811 S. First St., Artesia, N.M. 88210
Phone: (575) 748-1283 Fax: (575) 748-9720
DISTRICT III
1000 Rio Brazos Rd., Aztec, N.M. 87410
Phone: (505) 334-6178 Fax: (505) 334-6170
DISTRICT IV
1220 S. St. Francis Dr., Santa Fe, N.M. 87505
Phone: (505) 476-3460 Fax: (505) 476-3482

State of New Mexico
Energy, Minerals & Natural Resources Department

OIL CONSERVATION DIVISION 1220 South St. Francis Dr. Santa Fe, N.M. 87505 Form C-102
Revised August 1, 2011
Submit one copy to appropriate
District Office

☐ AMENDED REPORT

WELL LOCATION AND ACREAGE DEDICATION PLAT


API Number	Pool Code	³ Pool Name			
Property Code	Property Naz		Well Number		
OGRID No.					

10 Surface Location

UL or lot no.	Section	Township	Range	Lot Idn	Feet from the	North/South line	Feet from the	East/West line	County
В	25	18 S	33 E		320	NORTH	1440	EAST	LEA

11 Bottom Hole Location If Different From Surface

UL or lot no.	Section	Township	Range	Lot Idn	Feet from the	North/South line	e Feet from the	East/West line	County
0	36	18 S	33 E		100	SOUTH	1650	EAST	LEA
Dedicated Acres SECTION 25: E/2; 320 Ac. SECTION 36: E/2; 320 Ac. TOTAL: 640 Ac.						15 Joint or Infill	14 Consolidation Code	15 Order No.	7-1



<u>DISTRICT I</u> 1625 N. French Dr., Hobbs, N.M. 88240 Phone: (575) 393-6161 Fax: (575) 393-0720 DISTRICT II 811 S. First St., Artesia, N.M. 88210 Phone: (575) 748-1283 Fax: (575) 748-9720 DISTRICT III 1000 Rio Brazos Rd., Aztec, N.M. 87410 Phone: (505) 334-6178 Fax: (505) 334-6170 DISTRICT IV 1220 S. St. Francis Dr., Santa Fe, N.M. 87505 Phone: (505) 476-3480 Fax: (505) 476-3482 State of New Mexico
Energy, Minerals & Natural Resources Department

OIL CONSERVATION DIVISION 1220 South St. Francis Dr. Santa Fe, N.M. 87505

Form C-102 Revised August 1, 2011 Submit one copy to appropriate District Office

☐ AMENDED REPORT

WELL LOCATION AND ACREAGE DEDICATION PLAT

API Number	Pool Code	⁹ Pool Name
*Property Code	*Property Nam ROYAL OAK 25 F	The second problem is the second problem in the second problem in the second problem is the second problem in
OGRID No.	*Operator Nam AVANT OPERATII	e Elevation

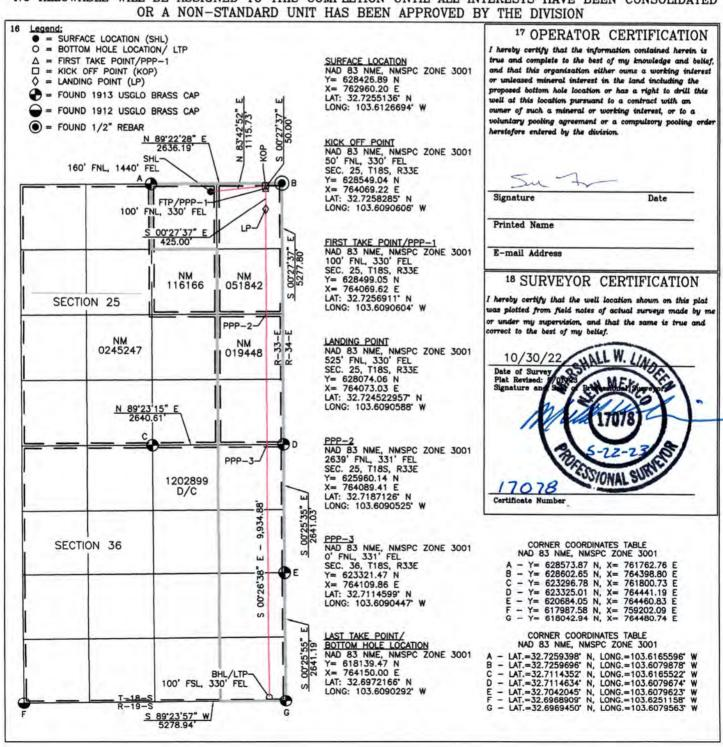
Surface Location

UL or lot no.	Section	Township	Range	Lot Idn	Feet from the	North/South line	Feet from the	East/West line	County
В	25	18 S	33 E		160	NORTH	1440	EAST	LEA
			II Date	am IIala	I analiam If	Diff E	Ct.		

Bottom Hole Location If Different From Surface

UL or lot no.	Section	Township	Range	Lot Idn	Feet from the	North/South line	Feet from the	East/West line	County
P	36	18 S	33 E		100	SOUTH	330	EAST	LEA
Dedicated Acre SECTION 25: SECTION 36:	NW/4 NE/		2; 200 Ac.	TOTAL	: 360 Ac.	18 Joint or Infill	¹⁴ Consolidation Code	15 Order No.	

NO ALLOWABLE WILL BE ASSIGNED TO THIS COMPLETION UNTIL ALL INTERESTS HAVE BEEN CONSOLIDATED OR A NON-STANDARD UNIT HAS BEEN APPROVED BY THE DIVISION

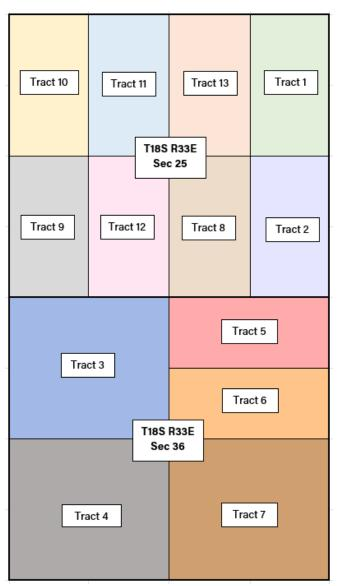


Lease Tract Map

Royal Oak 25 Fed Com #301H-#304H / #501H-#504H / #601H-#604H /#006H-#009H Avant Operating, LLC Case Nos. 24543 & 24544 Exhibit C-3



Lease Tract Map: ALL of Section 25, Township 18 South, Range 33 East, N.M.P.M., & ALL of Section 36, Township 18 South, Range 33 East, N.M.P.M., Lea County, New Mexico



Tract	State/Fed/Fee	Lease	Acres
Tract 1	Fed	NMNM 051842	80.00
Tract 2	Fed	NMNM 019448	80.00
Tract 3	State	LG 2484	160.00
Tract 4	State	LG 2484	160.00
Tract 5	State	V0 697	80.00
Tract 6	State	V0 697	80.00
Tract 7	State	V0 697	160.00
Tract 8	Fed	NMNM 0245247	80.00
Tract 9	Fed	NMNM 0245247	80.00
Tract 10	Fed	NMNM 0245247	80.00
Tract 11	Fed	NMNM 0245247	80.00
Tract 12	Fed	NMNM 0245247	80.00
Tract 13	Fed	NMNM 116166	80.00
·	·	·	

Total Fed and State Acreage: 1280.00



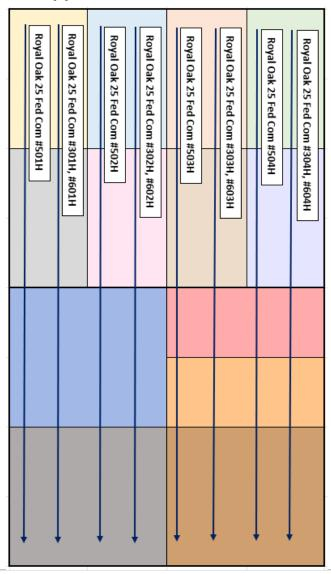
Tract Map - Locations
Royal Oak 25 Fed Com
#301H-#304H / #501H-#504H / #601H-#604H

Avant Operating, LLC Case No. 24544 Exhibit C-3



ALL of Section 25, Township 18 South, Range 33 East, N.M.P.M., & ALL of Section 36, Township 18 South, Range 33 East, N.M.P.M., Lea County, New Mexico

Tract Map with approximate well locations:



Tract	State/Fed/Fee	Lease	Acres
Tract 1	Fed	NMNM 051842	80.00
Tract 2	Fed	NMNM 019448	80.00
Tract 3	State	LG 2484	160.00
Tract 4	State	LG 2484	160.00
Tract 5	State	V0 697	80.00
Tract 6	State	V0 697	80.00
Tract 7	State	V0 697	160.00
Tract 8	Fed	NMNM 0245247	80.00
Tract 9	Fed	NMNM 0245247	80.00
Tract 10	Fed	NMNM 0245247	80.00
Tract 11	Fed	NMNM 0245247	80.00
Tract 12	Fed	NMNM 0245247	80.00
Tract 13	Fed	NMNM 116166	80.00

Total Fed and State Acreage: 1280.00

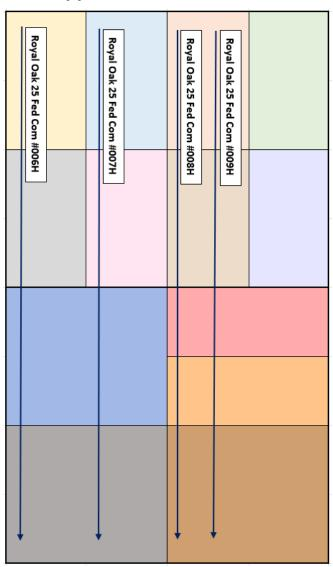


Tract Map - Locations Royal Oak 25 Fed Com #006H-#009H Avant Operating, LLC Case No. 24543 Exhibit C-3



ALL of Section 25, Township 18 South, Range 33 East, N.M.P.M., & ALL of Section 36, Township 18 South, Range 33 East, N.M.P.M., Lea County, New Mexico

Tract Map with approx. well locations:



Tract	State/Fed/Fee	Lease	Acres
Tract 1	Fed	NMNM 051842	80.00
Tract 2	Fed	NMNM 019448	80.00
Tract 3	State	LG 2484	160.00
Tract 4	State	LG 2484	160.00
Tract 5	State	V0 697	80.00
Tract 6	State	V0 697	80.00
Tract 7	State	V0 697	160.00
Tract 8	Fed	NMNM 0245247	80.00
Tract 9	Fed	NMNM 0245247	80.00
Tract 10	Fed	NMNM 0245247	80.00
Tract 11	Fed	NMNM 0245247	80.00
Tract 12	Fed	NMNM 0245247	80.00
Tract 13	Fed	NMNM 116166	80.00

Total Fed and State Acreage: 1280.00



Avant Operating, LLC Case Nos. 24544 Exhibit C-4



ALL of Section 25, Township 18 South, Range 33 East, N.M.P.M., & ALL of Section 36, Township 18 South, Range 33 East, N.M.P.M., Lea County, New Mexico

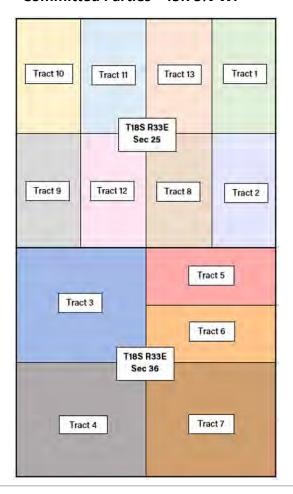
Summary of Interests and Working Interest Owners to be Pooled:

WI OWNER	WI	Net Acres	Tract No	STATUS
Avant Operating, LLC	23.16%	296.50	2-13	Operator
Legion Production Partners, LLC	11.95%	153.01	2-13	JOA - Committed
Double Cabin Minerals, LLC	6.17%	79.01	2-13	JOA - Committed
T.H. McElvain Oil & Gas LLLP	4.13%	52.92	2-13	JOA - Committed
Caroline Hissom Wallace Trust	0.06%	0.82	2-3, 5-6, 8-10, 12	JOA - Committed
Alexandra Carson Hissom Trust	0.06%	0.82	2-3, 5-6, 8-10, 12	JOA - Committed
Iulia Ann Hissom Trust	0.06%	0.82	2-3, 5-6, 8-10, 12	JOA - Committed
Robert Davis Hissom Trust	0.06%	0.82	2-3, 5-6, 8-10	JOA - Committed
Tamra Hissom Budd Trust	0.05%	0.58	2, 8-10	JOA - Committed
Morris Associates II	2.13%	27.21	1	Compulsory Pool
Carlton Beal Family Trust for Kelly Beal	0.33%	4.18	1	Compulsory Pool
Trust #1430-1-09	0.21%	2.70	1	Compulsory Pool
Trust #1430-3-09	0.18%	2.31	1	Compulsory Pool
Trust #1430-4-09	0.18%	2.31	1	Compulsory Pool
Carlton Beal Family Trust for Spencer Beal	0.16%	2.09	1	Compulsory Pool
Scott Evans Beal KBG 2020 GST Gift Trust	0.16%	2.09	1	Compulsory Pool
Lynard Chris Hinojosa, Jr. KBG 2020 GST Gift Trust	0.16%	2.09	11	Compulsory Pool
Bernard E. Alpern Trust	0.16%	2.06	11	Compulsory Pool
Trust #0417-02-03-04	0.12%	1.48	111	Compulsory Pool
Trobaugh Properties	0.96%	12.32	1-2, 12	Compulsory Pool
Trust #1430-2-09	0.09%	1.16	11	Compulsory Pool
Carlton Evans Beal, Jr. Family Trust fbo Carlton Beal,	0.08%	1.07	11	Compulsory Pool
Carlton Evans Beal, Jr. Family Trust fbo Cristina Johnstone	0.08%	1.07	1	Compulsory Pool
Carlton Evans Beal, Jr. Family Trust fbo Helena Pedregon	0.08%	1.07	1	Compulsory Pool
Carlton Evans Beal, Jr. Family Trust fbo Lauren Sherry	0.08%	1.07	11	Compulsory Pool
Barry A. Beal Family Trust fbo Barry Beal, Jr.	0.08%	1.07	11	Compulsory Pool
Barry A. Beal Family Trust fbo Stuart Beal	0.08%	1.07	11	Compulsory Pool
Barry A. Beal Family Trust fbo Elizabeth Beal Davenport	0.08%	1.07	11	Compulsory Pool
Barry A. Beal Family Trust fbo Stephen Beal	0.08%	1.07	11	Compulsory Pool
Glickman Oil and Gas Properties, LLC	0.08%	0.99	1	Compulsory Pool

Avant et al entities = 41.29% WI

*Avant Operating, LLC, Legion Production Partners, LLC and Double Cabin Minerals, LLC are all Avant-controlled entities

Committed Parties = 45.73% WI





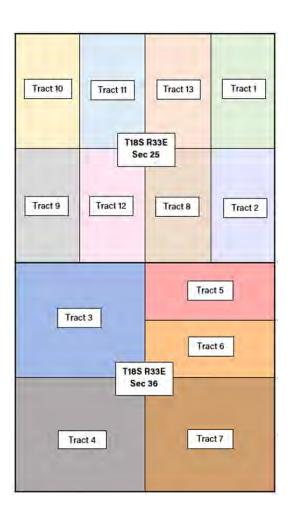
Avant Operating, LLC Case Nos. 24544 Exhibit C-4



ALL of Section 25, Township 18 South, Range 33 East, N.M.P.M., & ALL of Section 36, Township 18 South, Range 33 East, N.M.P.M., Lea County, New Mexico

Summary of Interests and Working Interest Owners to be Pooled (continued):

WI OWNER	WI	Net Acres	Tract No	STATUS
BTA Oil Producers	0.07%	0.95	1	Compulsory Pool
Trust #1430-5-09_	0.06%	0.77	111	Compulsory Pool
Roger P. Palma	0.06%_	0.75	1	Compulsory Pool
Spencer E. Beal, Jr. GST Trust	0.06%	0.74	111	Compulsory Pool
Kimberly E. Beal GST Trust	0.06%	0.74	1	Compulsory Pool
Rebecca G. Beal McClure GST Trust	0.06%	0.74	11	Compulsory Pool
Barry Beal	0.05%	0.68	1	Compulsory Pool
Barry Beal, Jr	0.05%	0.68	11	Compulsory Pool
Forman Energy Corporation	0.05%	0.66	11	Compulsory Pool
Robert M. Davenport, Jr	0.05%	0.65	11	Compulsory Pool
Stuart E. Beal	0.05%	0.65	11	Compulsory Pool
Kelly Beal	0.05%	0.64	1	Compulsory Pool
Spencer Beal	0.04%	0.54	11	Compulsory Pool
MTrustee u/w/o Geral N. Frank fbo Peter Frank	0.04%	0.52	11	Compulsory Pool
Trustee u/w/o Geral N. Frank fbo Lynn Bettman	0.04%	0.52	11	Compulsory Pool
Carlton Beal, Jr	0.05%	0.66	11	Compulsory Pool
Elizabeth W. Murov, LLC (JVI)	0.03%	0.33	11	Compulsory Pool
Blank Living Investment Trust dated 7/24/1989	0.03%	0.33	11	Compulsory Pool
Allan E. Bulley, Jr	0.03%	0.33	11	Compulsory Pool
Cerri Family Trust uta dated 12/6/1988	0.03%	0.33	11	Compulsory Pool
Phyllis Mack	0.03%	0.33	1	Compulsory Pool
Phyllis Mack, Trustee	0.03%	0.33	11	Compulsory Pool
The R Company	0.03%	0.33	11	Compulsory Pool
Sydell Shaw and Gerald Shaw	0.03%	0.33	11	Compulsory Pool
Trione Interest	0.03%	0.33	11	Compulsory Pool
Jane C. Gottschalk, SSP	0.03%	0.33	1	Compulsory Pool
Salvatore Giordano 1990 Irrevocable Family Trust	0.03%	0.33	11	Compulsory Pool
Davenport Conger Properties, LP	0.03%	0.33	11	Compulsory Pool
Currie Family Resources, LP	0.03%	0.33	1	Compulsory Pool
Scott Evans Beal	0.02%	0.19	11	Compulsory Pool
Lynard Chris Hinojosa, Jr. Living Trust	0.02%	0.19	11	Compulsory Pool
Abby R. Bloch aka Abby Spiegelman	0.01%	0.13	11	Compulsory Pool





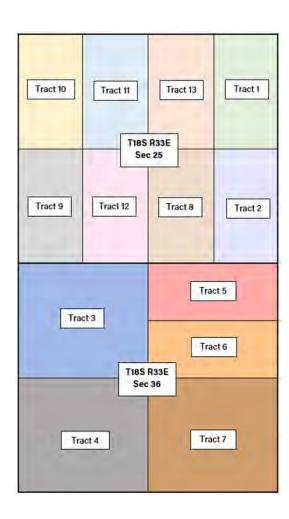
Avant Operating, LLC Case Nos. 24544 Exhibit C-4



ALL of Section 25, Township 18 South, Range 33 East, N.M.P.M., & ALL of Section 36, Township 18 South, Range 33 East, N.M.P.M., Lea County, New Mexico

Summary of Interests and Working Interest Owners to be Pooled (continued):

WI OWNER	WI	Net Acres	Tract No	STATUS
Kathy Spiegelman	0.01%	0.13	1	Compulsory Pool
James Spiegelman	0.01%	0.13	1	Compulsory Pool
Harold E. Henderson Self Trusted Trust dated 8/7/1987	0.01%	0.16	1	Compulsory Pool
			_	
Janet M. Henderson Self Trusted Trust dated 8/7/1987	0.01%	0.16	11	Compulsory Pool
Telco II, A California General Partnership	0.01%	0.16	11	Compulsory Pool
Gisler Family Trust	0.01%	0.16	11	Compulsory Pool
Gregory Ralph Stone 2004 Trust	0.01%	0.16	11	Compulsory Pool
Robert H. McCall aka R. H. McCall	0.01%	0.16	11	Compulsory Pool
Carroll Cartwright, III, SSP	0.01%	0.16	11	Compulsory Pool
Georgette Cartwright Nichols, SSP	0.01%	0.16	1	Compulsory Pool
Trustee uta dated 8/7/1990 of Lawrence Chaffin	0.01%	0.16	1	Compulsory Pool
McKittrick Living Trust dated 12/25/2017	0.01%	0.16	1	Compulsory Pool
Michele J. David Family Trust	0.01%	0.15	1	Compulsory Pool
M. Robert Gallop 1997 Revocable Trust u/a dated 11/12/197	0.01%	0.14	1	Compulsory Pool
Patricia A. Shea Ryan	0.01%	0.11	1	Compulsory Pool
Patricia M. Booth	0.01%	0.11	1	Compulsory Pool
Jonathan Gould_	0.01%	0.11	11	Compulsory Pool
Judson Gould	0.01%	0.11	11	Compulsory Pool
Trust u/w/o May Nora Shea fbo William A. Shea, Jr	0.01%	0.11	11	Compulsory Pool
Andrew Steven Halperin Family Trust dated 1/1/2007_	0.01%	0.09	11	Compulsory Pool_
Seth J. Atlas, SSP	0.01%	0.08	1	Compulsory Pool
Clifford R. Atlas, SSP	0.01%	0.08	1	Compulsory Pool
Robin Stone Smith	0.01%	0.08	11	Compulsory Pool
Matthew P. Portoni and Megan G. Portoni Revocable Family Trust dated 10/8/2018	0.01%	0.08	1	Compulsory Pool
Barbara G. Gilbert 1997 Revocable Trust	0.01%	0.07	1	Compulsory Pool
Andrew L. Klau	0.001%	0.02	1	Compulsory Pool
Edward D. Klau	0.001%	0.02	1	Compulsory Pool
Lisbeth L. Klau	0.001%	0.02	1	Compulsory Pool
Patricia Ann Wolff	0.003%	0.04	1	Compulsory Pool



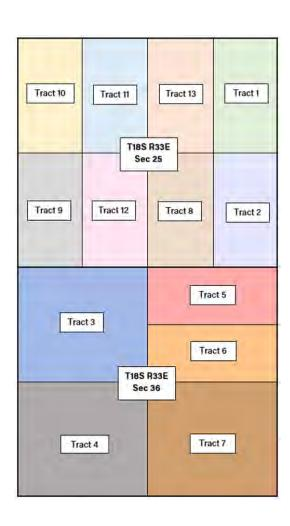


Avant Operating, LLC Case Nos. 24544 Exhibit C-4



ALL of Section 25, Township 18 South, Range 33 East, N.M.P.M., & ALL of Section 36, Township 18 South, Range 33 East, N.M.P.M., Lea County, New Mexico Summary of Interests and Working Interest Owners to be Pooled (continued):

WI OWNER	WI	Net Acres	Tract No	STATUS
Spencer Beal Family Trust fbo Spencer Beal, Jr	0.002%	0.03	11	Compulsory Pool
Spencer Beal Family Trust fbo Kimberly Beal	0.002%	0.03	1	Compulsory Pool
Spencer Beal Family Trust fbo Rebecca Beal	0.002%	0.03	1	Compulsory Pool
Kelly Beal Family Trust fbo Robin Beal	0.002%	0.03	1	Compulsory Pool
Kelly Beal Family Trust fbo Leigh Beal	0.002%	0.03	1	Compulsory Pool
Kelly Beal Family Trust fbo Kelley Beal	0.002%	0.03	1	Compulsory Pool
			_	
Andrew Steven Halperin Family Trust dated 1/1/2007_	0.002%	0.03	1	Compulsory Pool
Roberta H. Brayer Family Trust dated 1/1/2007	0.002%	0.03	111	Compulsory Pool
Alexander E. Fisher Trust u/w/o Dora Fisher	0.002%	0.03	1	Compulsory Pool
Ellen R. Harvey, Individually	0.002%	0.03	1	Compulsory Pool
Steven A. Ruskin, Individually	0.002%	0.03	1	Compulsory Pool
The Kathryn Patricia Beal GST Gift Trust	0.002%	0.02	1	Compulsory Pool
The Cynthia Keleen Beal GST Gift Trust	0.002%	0.02	1	Compulsory Pool
The Ashley Carruth Beal GST Gift Trust	0.002%	0.02	1	Compulsory Pool
The Michael Adams Beal GST Gift Trust	0.002%	0.02	11	Compulsory Pool
Ashley Beal LaFevers	0.002%	0.02	1	Compulsory Pool
Trainer Partners, Ltd.	4.85%	62.12	2-10, 12-13	Compulsory Pool
Community Minerals, LLC	3.56%	45.60	2-6, 8-10, 12-13	Compulsory Pool
Adams Family Living Trust	0.17%	2.16	2, 10, 12-13	Compulsory Pool
Prima Exploration, Inc	2.75%	35.26	2, 10, 12-13	Compulsory Pool
MitchOil, LLC	0.29%	3.70	2, 8-10, 12-13	Compulsory Pool
Val Joe Hill	0.10%	1.27	2, 10, 12	Compulsory Pool
Jerry Kent Phillips	0.15%	1.92	2, 10, 12	Compulsory Pool
Connie Jean Phillips Jackson	0.06%	0.72	2, 10, 12	Compulsory Pool
Kimbrough Working Interests, LLC	0.38%	4.92	2, 10	Compulsory Pool
Stumhoffer Family Partnership, LP	0.84%	10.80	2, 10, 12-13	Compulsory Pool
Terri Jan Smith	0.04%	0.56	13	Compulsory Pool
Jerry Wilbanks	0.17%	2.16	2, 10, 12-13	Compulsory Pool
COG Operating LLC	7.64%	97.83	3-7	Compulsory Pool
Red River Energy Partners	5.06%	64.71	3, 5, 6, 7	Compulsory Pool
Nearburg Exploration Company	1.40%	17.94	3-5	Compulsory Pool
Trust B u/w/o Julie S. Herkenhoff, deceased	0.24%	3.02	3, 5-6	Compulsory Pool





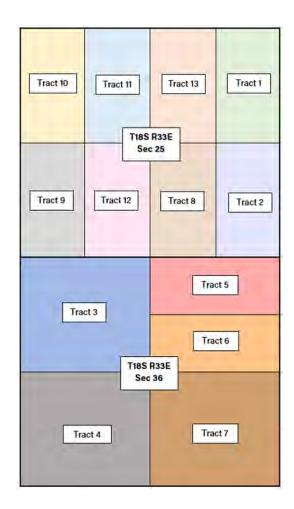
Avant Operating, LLC Case Nos. 24544 Exhibit C-4



ALL of Section 25, Township 18 South, Range 33 East, N.M.P.M., & ALL of Section 36, Township 18 South, Range 33 East, N.M.P.M., Lea County, New Mexico

Summary of Interests and Working Interest Owners to be Pooled (continued):

WI OWNER	WI	Net Acres	Tract No	STATUS
Duran Properties, LLC	0.28%	3.62	3, 5-6	Compulsory Pool
The Ralph E. McElvain, Jr. Trust dated 12/13/2007	0.05%	0.60	3, 5-6	Compulsory Pool
Peggy McElvain	0.05%	0.60	3, 5-6	Compulsory Pool
	0.0370	0.00	3,30	compaisory root
Heirs of Murrell J. Abbott & wife, Barbara Jane Abbott, both deceased	0.09%	1.21	3, 5-6	Compulsory Pool
Budd Living Trust	0.02%	0.24	3, 5-6	Compulsory Pool
Kaiser-Francis Oil Company	6.92%	88.56	3, 5, 6, 7	Compulsory Pool
Earthstone Permian LLC	4.03%	51.59	6, 7	Compulsory Pool
McElvain Oil Company, LP	1.60%	20.46	8-11, 13	Compulsory Pool
Maybole, LLC	0.93%	11.95	8-13	Compulsory Pool
Buckeye Energy Inc.	0.50%	6.40	8-9	Compulsory Pool
Nancy Gillis Sobeck_	0.06%	0.80	9	Compulsory Pool
MATCO 850, Ltd	1.41%	18.00	9-10, 13	Compulsory Pool
Estate of David M. Trainer	0.09%	1.12	10, 12	Compulsory Pool
Taylor Jordan Phillips Wayne	0.01%	0.17	12	Compulsory Pool
Cavalry Energy Partners, LLC	0.68%	8.72	10	Compulsory Pool
John R. Holloway (Life Estate)	0.03%	0.33	10, 12	Compulsory Pool
Moser Revocable Trust, Charles E. Moser and Vicky J. Moser	0.02%	0.26	10	Compulsory Pool
Peggy Runyan	0.02%	0.26	10	Compulsory Pool
Brian Peter McGary 2017 Revocable Trust	0.52%	6.67	11	Compulsory Pool
Mary Jane McGary Trust	0.52%	6.67	11	Compulsory Pool
KM Petro Investments, LLC	0.52%	6.67	11	Compulsory Pool
Jacqueline M. Withers Revocable Trust	0.78%	10.00	11	Compulsory Pool
All-Liberty Energy Co.	0.04%	0.50	13	Compulsory Pool
Estate of Patty Hill Holloway, deceased	0.04%	0.50	13	Compulsory Pool
Ann Kimbrough Irrevocable Trust Share of The Calvin and Ann Kimbrough Revocable Trust	0.12%	1.56	12-13	Compulsory Pool
Ellen Dietz Phillips	0.12%	0.35	10, 13	Compulsory Pool
Krew Family Investments, LLC	0.03%	1.21	3, 5-6	Compulsory Pool
Mew Failing Investments, LLC	100.09%	1390.00	3, 3-0	Compusory Fool





100.00% 1280.00

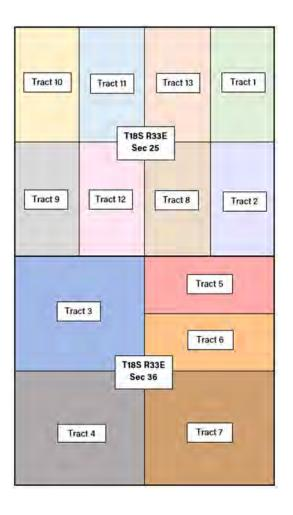
Avant Operating, LLC Case Nos. 24544 Exhibit C-4



ALL of Section 25, Township 18 South, Range 33 East, N.M.P.M., & ALL of Section 36, Township 18 South, Range 33 East, N.M.P.M., Lea County, New Mexico

Summary of ORRI Owners to be Pooled:

ORRI Owner	Tract Number
Kathleen A. Tsibulsky	10-13
Michelle Blum	10-13
Christine A Kelly	10-13
The William and Michelle Marie Ashworth Living Trust	10-13
Gregory Ashworth	10-13
John P. Ashworth	10-13
Sharbro Energy, LLC	10-13
EOG Resources, Inc.	1, 10-13
First National Bank, Trstee of the Mary Anne Berliner Foundation	10-13
HTI Resources, Inc.	10-13
NationsBank of Texas, N.A., Trustee of Sabine Royalty Trust	10-13
Braille Institute of America, Inc.	10-13
Bank of America, N.A., Sole Trustee of the Selma E. Andrews Trust, for the benefit of Peggy Barrett	10-13
Bank of America, N.A., Sole Trustee of the Selma E. Andrews Perpetual Charitable Trust	10-13
T.H. McElvain Oil and Gas LLLP	10, 12-13
Avant Operating, LLC	10, 12-13
Brian Peter McGary 2017 Revocable Trust	10, 12-13
Mary Jane McGary Trust	10, 12-13
McGary Family Trust	10, 12-13
ivically running trust	10, 12 13
Whitney Hopkins as Successor Trustee of the Jacquelin M. Withers Revocable Trust	10, 12-13
McElvain Oil Company, LP	10, 12-13
Maybole, LLC	10, 12-13
Community Minerals, LLC	10, 12-13
Estate of David Trainer, deceased	10, 12
Jane Riddle Lancaster	12
Turner Stagner, LP	12
Kelly Dion Coll	12
Thomaston, LLC	2, 10-11, 13
Kay W. Beck	2
Bruce G. Bumgarner	2
Anne M. Wadill	2
Trustee of Diane Coston Trust	2
Douglas L Schaefer	2
Dorothy Lou Martin	2
Joyce Zynda	2
James D. Jones	2
Trainer Partners, Ltd.	2





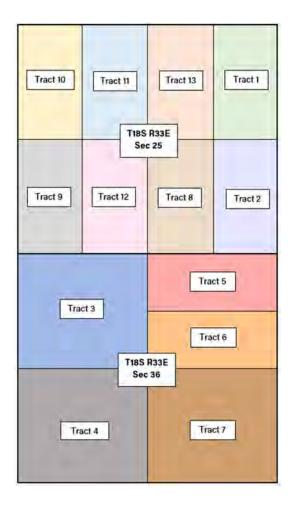
Avant Operating, LLC Case Nos. 24544 Exhibit C-4



ALL of Section 25, Township 18 South, Range 33 East, N.M.P.M., & ALL of Section 36, Township 18 South, Range 33 East, N.M.P.M., Lea County, New Mexico

Summary of ORRI Owners to be Pooled (continued):

ORRI Owner	Tract Number
Sitio Permian, LLC	3, 5-7
Donnie Michael and wife, Karen W. Michael	3-7
Post Oak Mavros II, LLC	3, 5-7
Sortida Resources, LLC	3, 5-7
Oak Valley Minerals and Land, LP	3, 5-7
Platform Energy IV, LLC	3-7
Gary Wyvil Whitlow	3-7
Linda Kay Whitlow	3-7
Gayna Lea Whitlow Smith	3-7
Caroline Free Bagot	3, 5-6
Mary Margery Free	3, 5-6
Casey Trust	3, 5-6
Marion Leone Spears, Life Tenant	3-6
John and Theresa Hillman Family Properties, LP	3
latan Royalty, LLC	3
Roca Exploration Ltd	6, 7
Nearburg Producing Company Employee Fund	6
Terri Jan Smith	13
Walter Beck, III	2
Elizabeth L. Beck	2
Baber Well Servicing Company	3, 5-7
Bovina Limited Liability Company	3, 5-7
Bullet Limited Liability Company	3, 5-7
Mongoose Minerals, LLC	3, 5-7
Roca Exploration, Ltd.	3-7
Mexco Energy Corp.	3-7
MitchOil, LLC	3, 5-7
Wing Resources VI, LLC	5-7
Elk Range Royalties II, LP	5-7
Wing Resources VI, LLC	5-7
Elk Range Royalties II, LP	5-7
The Gary and Seree Whitlow Revocable Mineral Trust	6, 7
Colgate Royalties, LP	6, 7
The William Patrick Ashworth and Michelle Marie Ashworth Living Trust	8, 10-12
KM Petro Investments, LLC	8-10, 12, 13
Cavalry Energy Partners, LLC	10, 13





Summary of Interests Royal Oak 25 Fed Com #006H-#009H

Avant Operating, LLC Case Nos. 24543 Exhibit C-5



ALL of Section 25, Township 18 South, Range 33 East, N.M.P.M., & ALL of Section 36, Township 18 South, Range 33 East, N.M.P.M., Lea County, New Mexico

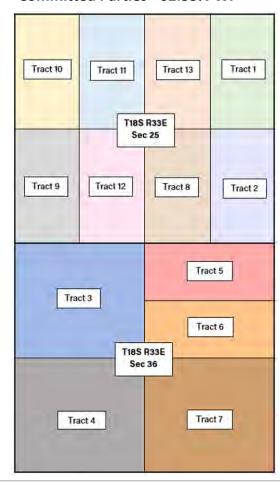
Summary of Interests and Working Interest Owners to be Pooled:

WI OWNER	WI	Net Acres	Tract No	STATUS
Avant Operating, LLC	21.70%	277.82	3-13	Operator
Legion Production Partners, LLC	11.44%	146.41	3-7	JOA-Committed
Double Cabin Minerals, LLC	5.88%	75.22	3-7	JOA-Committed
T.H. McElvain Oil & Gas LLLP	3.84%	49.17	3-13	JOA-Committed
Caroline Hissom Wallace Trust	0.02%	0.24	3, 5-6	JOA-Committed
Alexandra Hissom Trust	0.02%	0.24	3, 5-6	JOA-Committed
Robert Hissom Trust	0.02%	0.24	3, 5-6	JOA-Committed
Julia Ann Hissom Trust	0.02%	0.24	3, 5-6	JOA-Committed
Red River Energy Partners	5.06%	64.71	3, 5-7	JOA-Committed
Kaiser-Francis Oil Company	6.92%	88.56	3-6	JOA-Committed
COG Operating LLC	7.64%	97.83	3-7	JOA - Committed
KM Petro Investments, LLC	3.13%	40.00	8-13	Not being pooled - in deal discussions
EOG Resources Inc.	6.25%	80.00	1	Compulsory Pool
Trainer Partners, Ltd	4.52%	57.80	2-7	Compulsory Pool
Community Minerals, LLC	4.49%	57.49	2-6	Compulsory Pool
Nearburg Exploration Company	1.40%	17.94	3-5	Compulsory Pool
Trust B u/w/o Julie S. Herkenhoff, deceased	0.24%	3.02	3, 5-6	Compulsory Pool
Duran Properties, LLC	0.28%	3.62	3, 5-6	Compulsory Pool
The Ralph E. McElvain, Jr. Trust dated 12/13/2007	0.05%	0.60	3, 5-6	Compulsory Pool
Peggy McElvain	0.05%	0.60	3, 5-6	Compulsory Pool
Heirs of Murrell J. Abbott & wife, Barbara Jane Abbott	0.09%	1.21	3, 5-6	Compulsory Pool
Krew Family Investments, LLC	0.09%	1.21	3, 5-6	Compulsory Pool
Earthstone Permian LLC	4.03%	51.59	6, 7	Compulsory Pool
Maybole, LLC	0.79%	10.11	8-13	Compulsory Pool
McElvain Oil Company, LP	1.08%	13.89	8-13	Compulsory Pool
Budd Living Trust	0.02%	0.24	3, 5-6	Compulsory Pool
Brian Peter McGary 2017 Revocable Trust	3.13%	40.00	8-13	Compulsory Pool
Mary Jane McGary Trust	3.13%	40.00	8-13	Compulsory Pool
Jacqueline M. Withers Trust	4.69%	60.00	8-13	Compulsory Pool
V '	100.00%	1280.00		

Avant et al entities = 39.02% WI

*Avant Operating, LLC, Legion Production Partners, LLC and Double Cabin Minerals, LLC are all Avant-controlled entities

Committed Parties = 62.55% WI





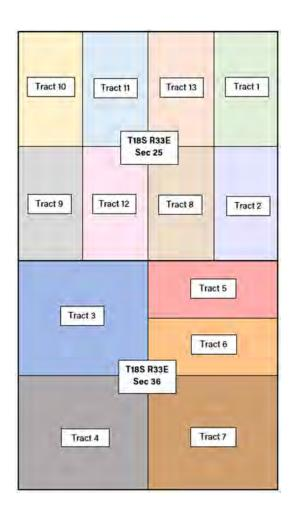
Summary of Interests Royal Oak 25 Fed Com #006H-#009H Avant Operating, LLC Case Nos. 24543 Exhibit C-5



ALL of Section 25, Township 18 South, Range 33 East, N.M.P.M., & ALL of Section 36, Township 18 South, Range 33 East, N.M.P.M., Lea County, New Mexico

Summary of ORRI Owners to be Pooled:

ORRI Owner	Tract Number
Kathleen A. Tsibulsky	10-13
Michelle Blum	10-13
Christine A Kelly	10-13
The William Patrick Ashworth and Michelle Marie Ashworth Living Trust	10-13
Gregory Ashworth	10-13
John P. Ashworth	10-13
Sharbro Energy, LLC	10-13
EOG Resources, Inc.	10-13
The First National Bank, Trustee of the Mary Anne Berliner Foundation Established under Trust Agreement, dated February 1, 2000	10-13
HTI Resources, Inc.	10-13
NationsBank of Texas, N.A., Trustee of Sabine Royalty Trust	10-13
Braille Institute of America, Inc.	10-13
Bank of America, N.A., Sole Trustee of the Selma E. Andrews Trust, for the benefit of Peggy Barrett	10-13
Bank of America, N.A., Sole Trustee of the Selma E. Andrews Perpetual Charitable Trust	10-13
Jane Riddle Lancaster	12
Turner Stagner, LP	12
Kelly Dion Coll	12
Thomaston, LLC	10-13
Kay W. Beck	2
Bruce G. Bumgarner	2
Anne M. Wadill	2
Sitio Permian, LLC	3, 5-7
Donnie Michael and wife, Karen W. Michael	3-7
Post Oak Mavros II, LLC	3, 5-7
Sortida Resources, LLC	3, 5-7
Oak Valley Minerals and Land, LP	3, 5-7
Platform Energy IV, LLC	3-7



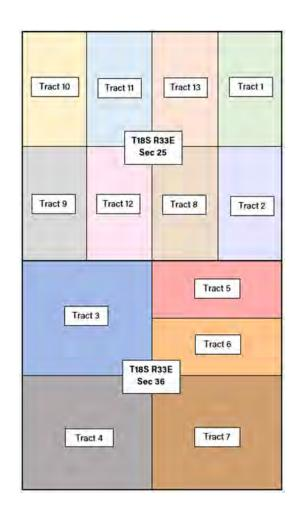


Summary of Interests Royal Oak 25 Fed Com #006H-#009H Avant Operating, LLC Case Nos. 24543 Exhibit C-5



ALL of Section 25, Township 18 South, Range 33 East, N.M.P.M., & ALL of Section 36, Township 18 South, Range 33 East, N.M.P.M., Lea County, New Mexico

ORRI Owner	Tract Number
Gary Wyvil Whitlow	3-7
Linda Kay Whitlow	3-7
Gayna Lea Whitlow Smith	3-7
Caroline Free Bagot	3, 5-6
Mary Margery Free	3, 5-6
Casey Trust	3, 5-6
Marion Leone Spears, Life Tenant	3-6
John and Theresa Hillman Family Properties, LP	3
latan Royalty, LLC	3
Roca Exploration Ltd	6, 7
Nearburg Producing Company Employee Fund	6
Walter Beck, III	2
Elizabeth L. Beck	2
Baber Well Servicing Company	3, 5, 6
Bovina Limited Liability Company	3, 5, 6
Bullet Limited Liability Company	3, 5, 6
Mongoose Minerals, LLC	3, 5, 6
Roca Exploration, Ltd.	3-6
Mexco Energy Corp.	3-6
MitchOil, LLC	3, 5, 6
Wing Resources VI, LLC	5, 6
Elk Range Royalties II, LP	5, 6
Wing Resources VI, LLC	5, 6
Elk Range Royalties II, LP	5, 6
The Gary and Seree Whitlow Revocable Mineral Trust	6
Colgate Royalties, LP	6
The William Patrick Ashworth and Michelle Marie Ashworth Living Trust	8, 10-12





Non-Standard Unit Notice

Royal Oak 25 Fed Com #301H-#304H / #501H-#504H / #601H-#604H / #006H-##009H Avant Operating, LLC Case Nos. 24543 & 24544 Exhibit C-6



ALL of Section 25, Township 18 South, Range 33 East, N.M.P.M., & ALL of Section 36, Township 18 South, Range 33 East, N.M.P.M., Lea County, New Mexico

Notice Sent to Offset Operators and Lessees:

23.	24	L1 37.01 L2 37.14 L3 57.28
26	26 25	
35	36	L1 37.91 L2 37.97 31 L3 38.03 L4 38.09
L4 L3 L2 41 43.86 43.98 44.18 83.3	issuie 1	L4 L7 L2 L1 45.03 L5 39.00 L6 39.02 L7 57.98

Operators/Lessees in Adjacent Tracts Noticed							
Lands	Owner	Last Known Address					
T18S R33E Sec 23: E2	Conoco Phillips	PO Box 2197, Houston, TX 77252					
1185 K33E Sec 23: E2	Seely Oil	815 W. 10th Street, Fort Worth, TX 76102					
T18S R33E Sec 24	Raybaw Operating LLC	2626 Cole Avenue, Suite 300, Dallas, TX 75204					
1103 K33E 3et 24	Seely Oil	815 W. 10th Street, Fort Worth, TX 76102					
T18S R34E Sec 19: W2	Seely Oil	815 W. 10th Street, Fort Worth, TX 76102					
	Seely Oil	815 W. 10th Street, Fort Worth, TX 76102					
	EOG Resources Inc	PO Box 4362, Houston, TX 77210					
	TH McElvain Oil & Gas LLLP	1819 Denver West Dr., Suite 260, Lakewood, CO 80401					
T18S R34E Sec 30: W2	Jacqueline M Withers, Trustee	3429 Devonshire Way, Palm Beach Gardens, FL 33418					
	Brian Peter McGary 2017 Revocable Trust	P. O. Box 830308, Dallas, Texas, 75283					
	Kelly McGary, Trustee	P. O. Box 830308, Dallas, Texas, 75283					
	Mary Jane McGary, Trustee	P. O. Box 830308, Dallas, Texas, 75283					
	Prima Exploration	250 Fillmore St., Suite 500, Denver, CO 80206					
	TH McElvain Oil & Gas LLLP	1819 Denver West Dr., Suite 260, Lakewood, CO 80401					
	Jacqueline M Withers, Trustee	3429 Devonshire Way, Palm Beach Gardens, FL 33418					
	Brian Peter McGary 2017 Revocable Trust	P. O. Box 830308, Dallas, Texas, 75283					
T18S R34E Sec 31: W2	Kelly McGary, Trustee	P. O. Box 830308, Dallas, Texas, 75283					
	Mary Jane McGary, Trustee	P. O. Box 830308, Dallas, Texas, 75283					
	Bethol Corp	2415 1st National Building, Dallas, TX 75202					
	Jacqueline M Withers, Trustee	3429 Devonshire Way, Palm Beach Gardens, FL 33418					
	ZPZ Delaware I LLC	2000 W. Sam Houston Pkwy S., Suite 200, Houston, TX 77042					
T19S R34E Sec 6: W2	Earthstone Permian LLC	300 N. Marienfeld St., Suite 1000, Midland, TX 79701					
1193 K34L 3ec 0. W2	Permian Resources	300 N. Marienfeld St., Suite 1000, Midland, TX 79701					
T19S R33E Sec 1	Permian Resources	300 N. Marienfeld St., Suite 1000, Midland, TX 79701					
T19S R33E Sec 2: E2	Permian Resources	300 N. Marienfeld St., Suite 1000, Midland, TX 79701					
T18S R33E Sec 35: E2	Permian Resources	300 N. Marienfeld St., Suite 1000, Midland, TX 79701					
T18S R33E Sec 26: E2	Permian Resources	300 N. Marienfeld St., Suite 1000, Midland, TX 79701					





April 9, 2024

Sent via USPS

Franklin Mountian Energy 3, LLC 44 Cook Street, Suite 1000 Denver, CO 80206

RE: Well Proposals

Royal Oak 25 Fed Com 301H, 302H, 303H, 304H, 501H, 502H, 503H, 504H 601H, 602H, 603H, 604H, 006H, 007H, 008H, 009H Sections 25 & 36, Township 18 South, Range 33 East Lea County, New Mexico

Ladies and Gentlemen:

Avant Operating, LLC ("Avant") hereby proposes to drill and complete the Royal Oak 25 Fed Com 301H, 302H, 303H, 304H, 501H, 502H, 503H, 604H, 601H, 602H, 603H, 604H, 006H, 007H, 008H and 009H wells in Sections 25 and 36, Township 18 South, Range 33 East, Lea County, New Mexico. Avant is finalizing reports and preliminary title shows you *may* have an interest in the referenced lands.

In connection with the above, please note the following:

- The estimated cost of drilling, testing, completing, and equipping of each proposed well is itemized on the enclosed Authority for Expenditures ("AFE").
- Royal Oak 25 Fed Com #301H: to be drilled from a SHL of 320' FNL & 1,340' FWL of Section 25 and a BHL of 100' FSL & 990' FWL of Section 36. The Well will have a targeted interval within the Bone Springs formation at a depth of approximately 8,550' TVD and will be drilled horizontally to a Measured Depth of approximately 18,873'.
- Royal Oak 25 Fed Com #302H: to be drilled from a SHL of 160' FNL & 1,340' FWL of Section 25 and a BHL of 100' FSL & 2,310' FWL of Section 36. The Well will have a targeted interval within the Bone Springs formation at a depth of approximately 8,550' TVD and will be drilled horizontally to a Measured Depth of approximately 18,873'.
- Royal Oak 25 Fed Com #303H: to be drilled from a SHL of 320' FNL & 1,420' FEL of Section 25 and a BHL of 100' FSL & 990' FEL of Section 36. The Well will have a targeted interval within the Bone Springs formation at a depth of approximately 8,550' TVD and will be drilled horizontally to a Measured Depth of approximately 18,873'.
- Royal Oak 25 Fed Com #304H: to be drilled from a SHL of 160' FNL & 1,420' FEL of Section 25 and a BHL of 100' FSL & 330' FEL of Section 36. The Well will have a targeted interval within the Bone Springs formation at a depth of approximately 8,550' TVD and will be drilled horizontally to a Measured Depth of approximately 18,873'.
- Royal Oak 25 Fed Com #501H: to be drilled from a SHL of 320' FNL & 1,300' FWL of Section 25 and a BHL of 100' FSL & 330' FWL of Section 36. The Well will have a targeted interval within the Bone Springs formation at a depth of approximately 9,650' TVD and will be drilled horizontally to a Measured Depth of approximately 19,973'.



- Royal Oak 25 Fed Com #502H: to be drilled from a SHL of 160' FNL & 1,300' FWL of Section 25 and a BHL of 100' FSL & 1,650' FWL of Section 36. The Well will have a targeted interval within the Bone Springs formation at a depth of approximately 9,650' TVD and will be drilled horizontally to a Measured Depth of approximately 19,973'.
- Royal Oak 25 Fed Com #503H: to be drilled from a SHL of 320' FNL & 1,460' FEL of Section 25 and a BHL of 100' FSL & 2,310' FEL of Section 36. The Well will have a targeted interval within the Bone Springs formation at a depth of approximately 9,650' TVD and will be drilled horizontally to a Measured Depth of approximately 19,973'.
- Royal Oak 25 Fed Com #504H: to be drilled from a SHL of 160' FNL & 1,460' FEL of Section 25 and a BHL of 100' FSL & 990' FEL of Section 36. The Well will have a targeted interval within the Bone Springs formation at a depth of approximately 9,650' TVD and will be drilled horizontally to a Measured Depth of approximately 19,973'.
- Royal Oak 25 Fed Com #601H: to be drilled from a SHL of 320' FNL & 1,320' FWL of Section 25 and a BHL of 100' FSL & 990' FWL of Section 36. The Well will have a targeted interval within the Bone Springs formation at a depth of approximately 10,150' TVD and will be drilled horizontally to a Measured Depth of approximately 20,473'.
- Royal Oak 25 Fed Com #602H: to be drilled from a SHL of 160' FNL & 1,320' FWL of Section 25 and a BHL of 100' FSL & 2,310' FWL of Section 36. The Well will have a targeted interval within the Bone Springs formation at a depth of approximately 10,150' TVD and will be drilled horizontally to a Measured Depth of approximately 20,473'.
- Royal Oak 25 Fed Com #603H: to be drilled from a SHL of 320' FNL & 1,440' FEL of Section 25 and a BHL of 100' FSL & 1,650' FEL of Section 36. The Well will have a targeted interval within the Bone Springs formation at a depth of approximately 10,150' TVD and will be drilled horizontally to a Measured Depth of approximately 20,473'.
- Royal Oak 25 Fed Com #604H: to be drilled from a SHL of 160' FNL & 1,440' FEL of Section 25 and a BHL of 100' FSL & 330' FEL of Section 36. The Well will have a targeted interval within the Bone Springs formation at a depth of approximately 10,150' TVD and will be drilled horizontally to a Measured Depth of approximately 20,473'.
- Royal Oak 25 Fed Com #006H: to be drilled from a SHL of 320' FNL & 1,280' FWL of Section 25 and a BHL of 100' FSL & 330' FWL of Section 36. The Well will have a targeted interval within the Wolfcamp formation at a depth of approximately 10,500' TVD and will be drilled horizontally to a Measured Depth of approximately 21,573'.
- Royal Oak 25 Fed Com #007H: to be drilled from a SHL of 160' FNL & 1,280' FWL of Section 25 and a BHL of 100' FSL & 1,650' FWL of Section 36. The Well will have a targeted interval within the Wolfcamp formation at a depth of approximately 10,500' TVD and will be drilled horizontally to a Measured Depth of approximately 21,573'.
- Royal Oak 25 Fed Com #008H: to be drilled from a SHL of 320' FNL & 1,480' FEL of Section 25 and a BHL of 100' FSL & 2,310' FEL of Section 36. The Well will have a targeted interval within the Wolfcamp formation at a depth of approximately 10,500' TVD and will be drilled horizontally to a Measured Depth of approximately 21,573'.
- Royal Oak 25 Fed Com #009H: to be drilled from a SHL of 160' FNL & 1,480' FEL of Section 25 and a BHL of 100' FSL & 1,950' FEL of Section 36. The Well will have a targeted interval within the Wolfcamp formation at a depth of approximately 10,500' TVD and will be drilled horizontally to a Measured Depth of approximately 21,573'.



Avant reserves the right to modify the locations and drilling plans described above to address topography, cultural or environmental concerns, among other reasons.

Avant is proposing to drill the proposed wells under the terms of a modified 1989 AAPL form of Operating Agreement ("JOA"). This JOA will be sent to you following this proposal with the following general provisions:

- 100%/300%/300% non-consent penalty
- \$10,000/\$1000 drilling and producing monthly overhead rates
- Contract Area of Section 25-T18S-R33E and Section 36-T18S-R33E
- This proposed Operating Agreement will supersede any and all existing Operating Agreements as to all depths
 on all horizontal wells drilled after the effective date of the JOA.

Please indicate your elections in the spaces provided on the following pages. If you elect to participate in the drilling and completion of the wells proposed herein, please sign, and return a copy of this letter along with the enclosed AFEs within thirty (30) days of receipt of this proposal.

If we do not reach an agreement within thirty (30) days of receipt of these well proposals, Avant will file an application(s) with the New Mexico Oil Conservation Division to compulsory pool your interest into a spacing unit(s) for the proposed wells to promote the development of these lands.

In the event you do not wish to participate in this proposed development and would be interested in selling your interest, please let us know. Should you have any questions, please contact the undersigned at sophia@avantnr.com or (303) 519-2870.

Sincerely,

Sophia Guerra Landman

Enclosures



Franklin Mountain Energy 3, LLC elects as follows:

Royal Oak 25 l	Fed Com #301H:
I/We	hereby elect to participate in the Royal Oak 25 Fed Com #301H well.
I/We	hereby elect NOT to participate in the Royal Oak 25 Fed Com #301H well.
Royal Oak 25 I	Fed Com #302H:
I/We	hereby elect to participate in the Royal Oak 25 Fed Com #302H well.
I/We	hereby elect NOT to participate in the Royal Oak 25 Fed Com #302H well.
Royal Oak 25 I	Fed Com #303H:
I/We	hereby elect to participate in the Royal Oak 25 Fed Com #303H well.
I/We	hereby elect NOT to participate in the Royal Oak 25 Fed Com #303H well.
Royal Oak 25 I	Fed Com #304H:
I/We	hereby elect to participate in the Royal Oak 25 Fed Com #304H well.
I/We	hereby elect NOT to participate in the Royal Oak 25 Fed Com #304H well.
Royal Oak 25 I	Fed Com #501H:
I/We	hereby elect to participate in the Royal Oak 25 Fed Com #501H well.
I/We	hereby elect NOT to participate in the Royal Oak 25 Fed Com #501H well.
Royal Oak 25 I	Fed Com #502H:
I/We	hereby elect to participate in the Royal Oak 25 Fed Com #502H well.
I/We	hereby elect NOT to participate in the Royal Oak 25 Fed Com #502H well.
Royal Oak 25 I	Fed Com #503H:
I/We	hereby elect to participate in the Royal Oak 25 Fed Com #503H well.
I/We	hereby elect NOT to participate in the Royal Oak 25 Fed Com #503H well.
Royal Oak 25 I	Fed Com #504H:
I/We	hereby elect to participate in the Royal Oak 25 Fed Com #504H well.
I/We	hereby elect NOT to participate in the Royal Oak 25 Fed Com #504H well.
Royal Oak 25 I	Fed Com #601H:
I/We	hereby elect to participate in the Royal Oak 25 Fed Com #601H well.
I/We	hereby elect NOT to participate in the Royal Oak 25 Fed Com #601H well.
Royal Oak 25 I	Fed Com #602H:
I/We	hereby elect to participate in the Royal Oak 25 Fed Com #602H well.
1/\//a	hereby elect NOT to participate in the Royal Oak 25 Fed Com #602H well.



Royal Oak 25 Fed Com #603H:
I/We hereby elect to participate in the Royal Oak 25 Fed Com #603H well.
I/We hereby elect NOT to participate in the Royal Oak 25 Fed Com #603H well.
Royal Oak 25 Fed Com #604H:
I/We hereby elect to participate in the Royal Oak 25 Fed Com #604H well.
I/We hereby elect NOT to participate in the Royal Oak 25 Fed Com #604H well.
Royal Oak 25 Fed Com #006H:
I/We hereby elect to participate in the Royal Oak 25 Fed Com #006H well.
I/We hereby elect NOT to participate in the Royal Oak 25 Fed Com #006H well.
Royal Oak 25 Fed Com #007H:
I/We hereby elect to participate in the Royal Oak 25 Fed Com #007H well.
I/We hereby elect NOT to participate in the Royal Oak 25 Fed Com #007H well.
Royal Oak 25 Fed Com #008H:
I/We hereby elect to participate in the Royal Oak 25 Fed Com #008H well.
I/We hereby elect NOT to participate in the Royal Oak 25 Fed Com #008H well.
Royal Oak 25 Fed Com #009H:
I/We hereby elect to participate in the Royal Oak 25 Fed Com #009H well.
I/We hereby elect NOT to participate in the Royal Oak 25 Fed Com #009H well.
Franklin Mountain Energy 3, LLC
By:
Printed Name:
Title:
THIC
Date:



Authority for Expenditure

AFE: NM0096	Date:	May 15, 2023
-------------	-------	--------------

Well Name: Royal Oak 25 Fed Com #301H Projected MD/TVD: 18873 / 8550

Spud to TD: 12.8 days Target: Bone Springs County: Lea Lateral Length: 10,000 State: NM Stages: 64

SHL: Sec: 25, T-18S, R-33E; 320 FNL, 1340 FWL Total Proppant (ppf): 2,500 BHL: Sec: 36, T-18S, R-33E; 100 FSL, 990 FWL Total Fluid (gal/ft): 3,000

PROJECT DESCRIPTION:

The proposed AFE is for the Royal Oak 25 Fed Com #301H, a 2 section Bone Springs horizontal well to be drilled in Lea County, NM. The well is a 3 string casing design consisting of the following: 17.5" surface hole drilled on Fresh to 1300' and 13.375" 54.5# J-55 BTC casing will be set and cemented in place; 12.25" hole will then be drilled on Brine to 5300' and a split string of 9.625" 40# J-55 BTC and 9.625" 40# L-80 HC BTC casing will be set and cemented in place; 8.75" production hole will then be drilled on OBM to 18873' and a string of 5.5" 20# P-110 HC GBCD casing will be set and cemented in place. There will be 10000' of treatable lateral and the completions design will consist of +/-64 stages at 2500 lbs/ft & 3000 gals/ft. AFE includes associated costs for initial gas lift installation.

TOTAL

DRILLING: \$3,948,640

COMPLETIONS: \$6,565,661

> **FACILITIES:** \$1,065,027

COMPLETED WELL COST: \$11,579,328

OPERATOR APPROVAL:

Signature:		Date:	
Name:	Jacob Nagy	Title:	Co-C.E.O.
Signature:		Date:	
Name:	Skyler Gary	Title:	Co-C.E.O.
Signature:		Date:	
Name:	Pete Williams	Title:	C.F.O.
Signature:		Date:	
Name:	Braden Harris	Title:	S.V.P. Operations

AFE # NM0096 - Royal Oak 25 Fed Com #301H

	TANGIBLE COSTS	Drilling	С	ompletion	Facilities	Total
Tangible Drilling		\$ 1,153,787	\$	-	\$ -	\$ 1,153,787
8400.301	Surface Casing:	\$ 101,687	\$	-	\$ -	\$ 101,687
8400.302	Intermediate1 Casing:	\$ 317,853	\$	-	\$ -	\$ 317,853
8400.302	Intermediate2 Casing:	\$ -	\$	-	\$ -	\$ -
8400.303	Production Casing:	\$ 677,345	\$	-	\$ -	\$ 677,345
8400.340	Wellhead Equipment:	\$ 56,903	\$	-	\$ -	\$ 56,903
		\$ -	\$	-	\$ -	\$ -
Tangible Completion	i	\$ -	\$	272,460	\$ -	\$ 272,460
8400.308	Tubing:	\$ -	\$	123,523	\$ -	\$ 123,523
8400.340	Wellhead Equip:	\$ -	\$	107,841	\$ -	\$ 107,841
8400.312	Artificial Lift: Gas Lift	\$ -	\$	41,096	\$ -	\$ 41,096
		\$ -	\$	-	\$ -	\$ -
Tangible Facility	•	\$ -	\$	-	\$ 815,651	\$ 815,651
8400.341	Vessels:	\$ -	\$	-	\$ 155,381	\$ 155,381
8400.342	Tanks:	\$ -	\$	-	\$ 71,306	\$ 71,306
8400.343	Flare:	\$ -	\$	-	\$ 19,963	\$ 19,963
8400.344	Compressors:	\$ -	\$	-	\$ 13,912	\$ 13,912
8400.316	Pipe/Valves/Fittings:	\$ -	\$	-	\$ 117,518	\$ 117,518
8400.328	Instrumentation/Meters:	\$ -	\$	-	\$ 36,201	\$ 36,201
8400.345	LACT Unit:	\$ -	\$	-	\$ -	\$ -
8400.346	Electrical Facility:	\$ -	\$	-	\$ -	\$ -
8400.347	Containment:	\$ -	\$	-	\$ 19,231	\$ 19,231
8400.348	Pump/Supplies:	\$ -	\$	-	\$ 29,247	\$ 29,247
8400.349	Pipelines:	\$ 	\$	-	\$ 	\$
8400.315	Flowlines:	\$ 	\$	-	\$ 	\$
8400.350	Instrument/Electrical Panel:	\$ -	\$	-	\$ 352,891	\$ 352,891
		\$ -	\$	-	\$ -	\$
	OTAL TANGIBLE COSTS >>>	\$ 1,153,787	\$	272,460	\$ 815,651	\$ 2,241,898

	INTANGIBLE COSTS	Drilling	Completion	Facilities		Total
ntangible Drilling		\$ 2,794,852	\$ -	\$ -	\$	2,794,852
8200.111	Survey, Stake/Permit:	\$ 5,269	\$ -	\$ -	\$	5,26
8200.113	Damages/ROW:	\$ 7,903	\$ -	\$ -	\$	7,90
8200.149	Legal, Title, Etc.	\$ 10,538	\$ -	\$ -	\$	10,53
8200.152	Well Control Insurance:	\$ 7,903	\$ -	\$ -	\$	7,90
8200.112	Location:	\$ 91,542	\$ -	\$ -	\$	91,54
8200.103	Rig Move:	\$ 79,822	\$ -	\$ -	\$	79,82
8200.102	Drilling Daywork:	\$ 721,953	\$ -	\$ -	\$	721,95
8200.104	Fuel/Power:	\$ 141,219	\$ -	\$ -	\$	141,2
8200.116	Bits & BHA:	\$ 86,326	\$ -	\$ -	\$	86,32
8200.128	Directional:	\$ 212,325	\$ -	\$ -	\$	212,32
8200.117	Mud & Chemicals:	\$ 165,447	\$ -	\$ -	\$	165,44
8200.115	Mud - Drill Water:	\$ 4,864	\$ -	\$ -	\$	4,80
8200.169	Mud Brine:	\$ 23,458	\$ -	\$ -	\$	23,45
8200.170	Mud - Diesel:	\$ 107,021	\$ -	\$ -	\$	107,0
8200.119	Mud - Auxiliary:	\$ 29,169	\$ -	\$ -	\$	29,1
8200.164	Solids Control/Closed Loop:	\$ 96,081	\$ -	\$ -	\$	96,0
8200.158	Disposal:	\$ 181,864	\$ -	\$ -	\$	181,8
8200.124	Equipment Rental:	\$ 99,045	\$ -	\$ -	\$	99,0
8200.146	Mancamp:	\$ 42,061	\$ -	\$ -	\$	42,0
8200.137	Casing Services:	\$ 71,630	\$ -	\$ -	\$	71,6
8200.138	Cementing:	\$ 200,213	\$ -	\$ -	\$	200,2
8200.106	Transportation:	\$ 99,283	\$ -	\$ -	\$	99,2
8200.125	Inspection/Testing:	\$ 45,311	\$ -	\$ -	\$	45,3
8200.144	Company Supervision:	\$ 2,400	\$ -	\$ -	\$	2,4
8200.107	Consulting Services:	\$ 218,746	\$ -	\$ -	\$	218,7
8200.127	Contract Labor:	\$ 27,283	\$ -	\$ -	\$	27,2
8200.168	Roustabout Services:	\$ 2,136	\$ -	\$ -	\$	2,1
8200.136	Mudlogging:	\$ -	\$ -	\$ -	\$	
8200.143	Geo-Steering:	\$ 7,447	\$ -	\$ -	\$	7,4
8200.134	Open Hole Logging:	\$ -	\$ -	\$ -	\$	
8200.135	Coring & Analysis:	\$ -	\$ -	\$ -	\$	
8200.165	Safety & Environmental:	\$ 2,192	\$ -	\$ -	\$	2,1
8200.147	Drilling Overhead:	\$ 4,404	\$ -	\$ -	\$	4,4
8200.148	Miscellaneous:	\$ -		\$ No. 24542-9	\$15	4
8200.153	Contingency:	\$ _	\$ Avant Or	\$ Case Nos. 24543 & earling, LLC - Fish	1.5.04	4

AFE # NM0096 - Royal Oak 25 Fed Com #301H

Intangible Completio	n	\$ -	\$ 6,293,201	\$ -	\$ 6,293,201
8300.205	Location & Roads:	\$ _	\$ 5,294	\$ _	\$ 5,294
8300.216	Cased Hole Logs & Surveys	\$ -	\$ -	\$ -	\$ -
8300.243	Analysis	\$ -	\$ 12,645	\$ -	\$ 12,645
8300.270	Stimulation:	\$ -	\$ 1,483,399	\$ -	\$ 1,483,399
8300.275	Proppant:	\$ -	\$ 1,193,418	\$ -	\$ 1,193,418
8300.207	Water:	\$ -	\$ 932,358	\$ -	\$ 932,358
8300.274	Water Transfer:	\$ -	\$ 82,673	\$ -	\$ 82,673
8300.266	Chemicals:	\$ -	\$ 443,277	\$ -	\$ 443,277
8300.209	Pump Down Services:	\$ -	\$ 110,117	\$ -	\$ 110,117
8300.214	Wireline/Perforating:	\$ -	\$ 399,556	\$ -	\$ 399,556
	Fuel, Power:	\$ -	\$ 700,280	\$ -	\$ 700,280
8300.210	Rental Equipment (Surface):	\$ -	\$ 371,475	\$ -	\$ 371,475
	Mancamp:	\$ -	\$ 18,815	\$ -	\$ 18,815
8300.250	Rental Equipment (Downhole):	\$ -	\$ 43,431	\$ -	\$ 43,431
8300.232	Disposal:	\$ -	\$ 28,704	\$ -	\$ 28,704
8300.276	Safety & Environmental:	\$ -	\$ 6,876	\$ -	\$ 6,876
8300.277	Consulting Services:	\$ -	\$ 200,739	\$ -	\$ 200,739
8300.212	Contract Labor:	\$ -	\$ 30,506	\$ -	\$ 30,506
8300.278	Roustabout Services:	\$ -	\$ 1,581	\$ -	\$ 1,581
8300.220	Company Supervision:	\$ -	\$ 5,058	\$ -	\$ 5,058
	Completions Rig:	\$ -	\$ 39,516	\$ -	\$ 39,516
8300.271	Coil Tubing Unit	\$ -	\$ 110,642	\$ -	\$ 110,642
8300.273	Flowback:	\$ -	\$ 59,201	\$ -	\$ 59,201
8300.229	Transportation:	\$ -	\$ 13,642	\$ -	\$ 13,642
8300.225	Contingency:	\$ -	\$ -	\$ -	\$ -
Intangible Facilities		\$ -	\$ -	\$ 249,376	\$ 249,376
8350.401	Title Work/Permit Fees:	\$ -	\$ -	\$ -	\$ -
8350.402	Damages/ROW:	\$ -	\$ -	\$ -	\$ -
	Location, Roads:	\$ -	\$ -	\$ 499	\$ 499
8350.405	Pipeline/Flowline Labor:	\$ -	\$ -	\$ -	\$ -
8350.406	Automation/Electrical Labor:	\$ -	\$ -	\$ -	\$ -
8350.407	Engineering/Technical Labor:	\$ -	\$ -	\$ 56,823	\$ 56,823
	Civil/Mechanical Labor:	\$ -	\$ -	\$ 115,718	\$ 115,718
	Commissioning Labor:	\$ -	\$ -	\$ -	\$ -
8350.410	Transportation:	\$ -	\$ -	\$ 15,638	\$ 15,638
	Equipment Rentals:	\$ -	\$ -	\$ 9,982	\$ 9,982
8350.411	Safety & Environmental:	\$ -	\$ -	\$ -	\$ -
8350.413	Contingency:	\$ -	\$ -	\$ 50,716	\$ 50,716
	TAL INTANGIBLE COSTS >>>	\$ 2,794,852	\$ 6,293,201	\$ 249,376	\$ 9,337,429

TOTAL DRORE COSTS	\$ 3,948,640	\$ 6,565,661	\$ 1,065,027	\$ 11,579,328
TOTAL D&C&F COSTS >>>	Drilling	Completion	Facilities	Total

This Authority For Expenditure is based on cost estimates only. Billing will reflect your proportionate share of the actual invoice costs.

JOINT INTEREST APPROVAL:

Company:	Working Interest:				
Signature:	Date:				
Bv:					



Authority for Expenditure

AFE: NM0112 Date: May 15, 2023

Well Name: Royal Oak 25 Fed Com #302H Projected MD/TVD: 18873 / 8550
Target: Bone Springs Spud to TD: 12.8 days

County: Lea Lateral Length: 10,000
State: NM Stages: 64

 SHL: Sec: 25, T-18S, R-33E; 160 FNL, 1340 FWL
 Total Proppant (ppf): 2,500

 BHL: Sec: 36, T-18S, R-33E; 100 FSL, 2310 FWL
 Total Fluid (gal/ft): 3,000

PROJECT DESCRIPTION:

The proposed AFE is for the Royal Oak 25 Fed Com #302H, a 2 section Bone Springs horizontal well to be drilled in Lea County, NM. The well is a 3 string casing design consisting of the following: 17.5" surface hole drilled on Fresh to 1300' and 13.375" 54.5# J-55 BTC casing will be set and cemented in place; 12.25" hole will then be drilled on Brine to 5300' and a split string of 9.625" 40# J-55 BTC and 9.625" 40# L-80 HC BTC casing will be set and cemented in place; 8.75" production hole will then be drilled on OBM to 18873' and a string of 5.5" 20# P-110 HC GBCD casing will be set and cemented in place. There will be 10000' of treatable lateral and the completions design will consist of +/-64 stages at 2500 lbs/ft & 3000 gals/ft. AFE includes associated costs for initial gas lift installation.

TOTAL

DRILLING: \$3,948,640

COMPLETIONS: \$6,565,661

FACILITIES: \$1,065,027

COMPLETED WELL COST: \$11,579,328

OPERATOR APPROVAL:

	Date:	
Jacob Nagy	Title:	Co-C.E.O.
	Date:	
Skyler Gary	Title:	Co-C.E.O.
	Date:	
Pete Williams	Title:	C.F.O.
	Date:	
Braden Harris		S.V.P. Operations
	Jacob Nagy Skyler Gary Pete Williams Braden Harris	Jacob Nagy Date: Skyler Gary Date: Pete Williams Title:

AFE # NM0112 - Royal Oak 25 Fed Com #302H

	TANGIBLE COSTS	Drilling	С	ompletion	Facilities	Total
Tangible Drilling		\$ 1,153,787	\$	-	\$ -	\$ 1,153,787
8400.301	Surface Casing:	\$ 101,687	\$	-	\$ -	\$ 101,687
8400.302	Intermediate1 Casing:	\$ 317,853	\$	-	\$ -	\$ 317,853
8400.302	Intermediate2 Casing:	\$ -	\$	-	\$ -	\$ -
8400.303	Production Casing:	\$ 677,345	\$	-	\$ -	\$ 677,345
8400.340	Wellhead Equipment:	\$ 56,903	\$	-	\$ -	\$ 56,903
		\$ -	\$	-	\$ -	\$ -
Tangible Completion		\$ -	\$	272,460	\$ -	\$ 272,460
8400.308	Tubing:	\$ -	\$	123,523	\$ -	\$ 123,523
8400.340	Wellhead Equip:	\$ -	\$	107,841	\$ -	\$ 107,841
8400.312	Artificial Lift: Gas Lift	\$ -	\$	41,096	\$ -	\$ 41,096
		\$ -	\$	-	\$ -	\$ -
Tangible Facility		\$ -	\$	-	\$ 815,651	\$ 815,651
8400.341	Vessels:	\$ -	\$	-	\$ 155,381	\$ 155,381
8400.342	Tanks:	\$ -	\$	-	\$ 71,306	\$ 71,306
8400.343	Flare:	\$ -	\$	-	\$ 19,963	\$ 19,963
8400.344	Compressors:	\$ -	\$	-	\$ 13,912	\$ 13,912
8400.316	Pipe/Valves/Fittings:	\$ -	\$	-	\$ 117,518	\$ 117,518
8400.328	Instrumentation/Meters:	\$ -	\$	-	\$ 36,201	\$ 36,201
8400.345	LACT Unit:	\$ -	\$	-	\$ -	\$ -
8400.346	Electrical Facility:	\$ -	\$	-	\$ -	\$ -
8400.347	Containment:	\$ -	\$	-	\$ 19,231	\$ 19,231
8400.348	Pump/Supplies:	\$ -	\$	-	\$ 29,247	\$ 29,247
8400.349	Pipelines:	\$ 	\$	-	\$ 	\$ -
8400.315	Flowlines:	\$ 	\$	-	\$ 	\$ -
8400.350	Instrument/Electrical Panel:	\$ 	\$	-	\$ 352,891	\$ 352,891
		\$ 	\$	-	\$ 	\$ -
7	OTAL TANGIBLE COSTS >>>	\$ 1,153,787	\$	272,460	\$ 815,651	\$ 2,241,898

	INTANGIBLE COSTS	Drilling	Completion	Facilities		Total
Intangible Drilling		\$ 2,794,852	\$ -	\$ -	\$	2,794,85
8200.111	Survey, Stake/Permit:	\$ 5,269	\$ -	\$ -	\$	5,26
8200.113	Damages/ROW:	\$ 7,903	\$ -	\$ -	\$	7,90
8200.149	Legal, Title, Etc.	\$ 10,538	\$ -	\$ -	\$	10,53
8200.152	Well Control Insurance:	\$ 7,903	\$ -	\$ -	\$	7,90
8200.112	Location:	\$ 91,542	\$ -	\$ -	\$	91,54
8200.103	Rig Move:	\$ 79,822	\$ -	\$ -	\$	79,82
8200.102	Drilling Daywork:	\$ 721,953	\$ -	\$ -	\$	721,95
8200.104	Fuel/Power:	\$ 141,219	\$ -	\$ -	\$	141,21
8200.116	Bits & BHA:	\$ 86,326	\$ -	\$ -	\$	86,32
8200.128	Directional:	\$ 212,325	\$ -	\$ -	\$	212,32
8200.117	Mud & Chemicals:	\$ 165,447	\$ -	\$ -	\$	165,44
8200.115	Mud - Drill Water:	\$ 4,864	\$ -	\$ -	\$	4,86
8200.169	Mud Brine:	\$ 23,458	\$ -	\$ -	\$	23,4
8200.170	Mud - Diesel:	\$ 107,021	\$ -	\$ -	\$	107,02
8200.119	Mud - Auxiliary:	\$ 29,169	\$ -	\$ -	\$	29,1
8200.164	Solids Control/Closed Loop:	\$ 96,081	\$ -	\$ -	\$	96,0
8200.158	Disposal:	\$ 181,864	\$ -	\$ -	\$	181,8
8200.124	Equipment Rental:	\$ 99,045	\$ -	\$ -	\$	99,0
8200.146	Mancamp:	\$ 42,061	\$ -	\$ -	\$	42,0
8200.137	Casing Services:	\$ 71,630	\$ -	\$ -	\$	71,63
8200.138	Cementing:	\$ 200,213	\$ -	\$ -	\$	200,2
8200.106	Transportation:	\$ 99,283	\$ -	\$ -	\$	99,2
8200.125	Inspection/Testing:	\$ 45,311	\$ -	\$ -	\$	45,3
8200.144	Company Supervision:	\$ 2,400	\$ -	\$ -	\$	2,4
8200.107	Consulting Services:	\$ 218,746	\$ -	\$ -	\$	218,7
8200.127	Contract Labor:	\$ 27,283	\$ -	\$ -	\$	27,2
8200.168	Roustabout Services:	\$ 2,136	\$ -	\$ -	\$	2,1
8200.136	Mudlogging:	\$ -	\$ -	\$ -	\$	
8200.143	Geo-Steering:	\$ 7,447	\$ -	\$ -	\$	7,4
8200.134	Open Hole Logging:	\$ -	\$ -	\$ -	\$	
8200.135	Coring & Analysis:	\$ -	\$ -	\$ -	\$	
8200.165	Safety & Environmental:	\$ 2,192	\$ -	\$ -	\$	2,19
8200.147	Drilling Overhead:	\$ 4,404	\$ -	\$ -	\$	4,4
8200.148	Miscellaneous:	\$ -	\$ -	\$ Case Nos. 24543 8 esating, LLC - Fxh	\$1541	
8200.153	Contingency:	\$ -	\$ Avant Or	Soting IIC Evh	: LS+ C 0	

AFE # NM0112 - Royal Oak 25 Fed Com #302H

Intangible Completio	n	\$ -	\$ 6,293,201	\$ -	\$ 6,293,201
8300.205	Location & Roads:	\$ _	\$ 5,294	\$ -	\$ 5,294
8300.216	Cased Hole Logs & Surveys	\$ -	\$ -	\$ -	\$ -
8300.243	Analysis	\$ -	\$ 12,645	\$ -	\$ 12,645
8300.270	Stimulation:	\$ -	\$ 1,483,399	\$ -	\$ 1,483,399
8300.275	Proppant:	\$ -	\$ 1,193,418	\$ -	\$ 1,193,418
8300.207	Water:	\$ -	\$ 932,358	\$ -	\$ 932,358
8300.274	Water Transfer:	\$ -	\$ 82,673	\$ -	\$ 82,673
8300.266	Chemicals:	\$ -	\$ 443,277	\$ -	\$ 443,277
	Pump Down Services:	\$ -	\$ 110,117	\$ -	\$ 110,117
8300.214	Wireline/Perforating:	\$ -	\$ 399,556	\$ -	\$ 399,556
	Fuel, Power:	\$ -	\$ 700,280	\$ -	\$ 700,280
8300.210	Rental Equipment (Surface):	\$ -	\$ 371,475	\$ -	\$ 371,475
	Mancamp:	\$ -	\$ 18,815	\$ -	\$ 18,815
8300.250	Rental Equipment (Downhole):	\$ -	\$ 43,431	\$ -	\$ 43,431
8300.232	Disposal:	\$ -	\$ 28,704	\$ -	\$ 28,704
8300.276	Safety & Environmental:	\$ -	\$ 6,876	\$ -	\$ 6,876
8300.277	Consulting Services:	\$ -	\$ 200,739	\$ -	\$ 200,739
8300.212	Contract Labor:	\$ -	\$ 30,506	\$ -	\$ 30,506
8300.278	Roustabout Services:	\$ -	\$ 1,581	\$ -	\$ 1,581
8300.220	Company Supervision:	\$ -	\$ 5,058	\$ -	\$ 5,058
	Completions Rig:	\$ -	\$ 39,516	\$ -	\$ 39,516
8300.271	Coil Tubing Unit	\$ -	\$ 110,642	\$ -	\$ 110,642
8300.273	Flowback:	\$ -	\$ 59,201	\$ -	\$ 59,201
8300.229	Transportation:	\$ -	\$ 13,642	\$ -	\$ 13,642
8300.225	Contingency:	\$ -	\$ -	\$ -	\$ -
Intangible Facilities		\$ -	\$ •	\$ 249,376	\$ 249,376
8350.401	Title Work/Permit Fees:	\$ -	\$ -	\$ -	\$ -
8350.402	Damages/ROW:	\$ -	\$ -	\$ -	\$ -
	Location, Roads:	\$ -	\$ -	\$ 499	\$ 499
8350.405	Pipeline/Flowline Labor:	\$ -	\$ -	\$ -	\$ -
8350.406	Automation/Electrical Labor:	\$ -	\$ -	\$ -	\$ -
8350.407	Engineering/Technical Labor:	\$ -	\$ -	\$ 56,823	\$ 56,823
	Civil/Mechanical Labor:	\$ -	\$ -	\$ 115,718	\$ 115,718
	Commissioning Labor:	\$ -	\$ -	\$ -	\$ -
8350.410	Transportation:	\$ -	\$ -	\$ 15,638	\$ 15,638
	Equipment Rentals:	\$ -	\$ -	\$ 9,982	\$ 9,982
8350.411	Safety & Environmental:	\$ -	\$ -	\$ -	\$ -
8350.413	Contingency:	\$ -	\$ -	\$ 50,716	\$ 50,716
	TAL INTANGIBLE COSTS >>>	\$ 2,794,852	\$ 6,293,201	\$ 249,376	\$ 9,337,429

TOTAL DRORE COSTS	\$ 3,948,640	\$ 6,565,661	\$ 1,065,027	\$ 11,579,328
TOTAL D&C&F COSTS >>>	Drilling	Completion	Facilities	Total

This Authority For Expenditure is based on cost estimates only. Billing will reflect your proportionate share of the actual invoice costs.

JOINT INTEREST APPROVAL:

Company:	Working Interest:	
Signature:	Date:	
2		
Bv:		



Authority for Expenditure

AFE: NM0116	Date:	May 15, 2023
-------------	-------	--------------

Well Name: Royal Oak 25 Fed Com #303H Projected MD/TVD: 18873 / 8550
Target: Bone Springs Spud to TD: 12.8 days

County: Lea State: NM Stages: 64

SHL: Sec: 25, T-18S, R-33E; 320 FNL, 1420 FEL

BHL: Sec: 36, T-18S, R-33E; 100 FSL, 990 FEL

Total Proppant (ppf): 2,500

Total Fluid (gal/ft): 3,000

PROJECT DESCRIPTION:

The proposed AFE is for the Royal Oak 25 Fed Com #303H, a 2 section Bone Springs horizontal well to be drilled in Lea County, NM. The well is a 3 string casing design consisting of the following: 17.5" surface hole drilled on Fresh to 1300' and 13.375" 54.5# J-55 BTC casing will be set and cemented in place; 12.25" hole will then be drilled on Brine to 5300' and a split string of 9.625" 40# J-55 BTC and 9.625" 40# L-80 HC BTC casing will be set and cemented in place; 8.75" production hole will then be drilled on OBM to 18873' and a string of 5.5" 20# P-110 HC GBCD casing will be set and cemented in place. There will be 10000' of treatable lateral and the completions design will consist of +/-64 stages at 2500 lbs/ft & 3000 gals/ft. AFE includes associated costs for initial gas lift installation.

TOTAL

DRILLING: \$3,948,640

COMPLETIONS: \$6,565,661

FACILITIES: \$1,065,027

COMPLETED WELL COST: \$11,579,328

OPERATOR APPROVAL:

Signature:		Date:	
Name:	Jacob Nagy	Title:	Co-C.E.O.
Signature:		Date:	
Name:	Skyler Gary	Title:	Co-C.E.O.
c: .			
Signature:	Data Williams	Date:	<u> </u>
Name:	Pete Williams	Title:	C.F.O.
Signature:		Date:	
Name:	Braden Harris		S.V.P. Operations
ivaille.	Braden Harris	THE.	S.V.II. Operations

AFE # NM0116 - Royal Oak 25 Fed Com #303H

	TANGIBLE COSTS	Drilling	С	ompletion	Facilities	Total
Tangible Drilling		\$ 1,153,787	\$	-	\$ -	\$ 1,153,787
8400.301	Surface Casing:	\$ 101,687	\$	-	\$ -	\$ 101,687
8400.302	Intermediate1 Casing:	\$ 317,853	\$	-	\$ -	\$ 317,853
8400.302	Intermediate2 Casing:	\$ -	\$	-	\$ -	\$ -
8400.303	Production Casing:	\$ 677,345	\$	-	\$ -	\$ 677,345
8400.340	Wellhead Equipment:	\$ 56,903	\$	-	\$ -	\$ 56,903
		\$ -	\$	-	\$ -	\$ -
Tangible Completio	n	\$ -	\$	272,460	\$ -	\$ 272,460
8400.308	Tubing:	\$ -	\$	123,523	\$ -	\$ 123,523
8400.340	Wellhead Equip:	\$ -	\$	107,841	\$ -	\$ 107,841
8400.312	Artificial Lift: Gas Lift	\$ -	\$	41,096	\$ -	\$ 41,096
		\$ -	\$	-	\$ -	\$ -
Tangible Facility	•	\$ -	\$	-	\$ 815,651	\$ 815,651
8400.341	Vessels:	\$ -	\$	-	\$ 155,381	\$ 155,381
8400.342	Tanks:	\$ -	\$	-	\$ 71,306	\$ 71,306
8400.343	Flare:	\$ -	\$	-	\$ 19,963	\$ 19,963
8400.344	Compressors:	\$ -	\$	-	\$ 13,912	\$ 13,912
8400.316	Pipe/Valves/Fittings:	\$ -	\$	-	\$ 117,518	\$ 117,518
8400.328	Instrumentation/Meters:	\$ -	\$	-	\$ 36,201	\$ 36,201
8400.345	LACT Unit:	\$ -	\$	-	\$ -	\$ -
8400.346	Electrical Facility:	\$ -	\$	-	\$ -	\$ -
8400.347	Containment:	\$ -	\$	-	\$ 19,231	\$ 19,231
8400.348	Pump/Supplies:	\$ -	\$	-	\$ 29,247	\$ 29,247
8400.349	Pipelines:	\$ -	\$	-	\$ -	\$ -
8400.315	Flowlines:	\$ -	\$	-	\$ -	\$ -
8400.350	Instrument/Electrical Panel:	\$ -	\$	-	\$ 352,891	\$ 352,891
		\$ -	\$	-	\$ 	\$
-	TOTAL TANGIBLE COSTS >>>	\$ 1,153,787	\$	272,460	\$ 815,651	\$ 2,241,898

	INTANGIBLE COSTS	Drilling	Completion	Facilities		Total
tangible Drilling		\$ 2,794,852	\$ -	\$ -	\$	2,794,852
8200.111	Survey, Stake/Permit:	\$ 5,269	\$ -	\$ -	\$	5,269
8200.113	Damages/ROW:	\$ 7,903	\$ -	\$ -	\$	7,903
8200.149	Legal, Title, Etc.	\$ 10,538	\$ -	\$ -	\$	10,538
8200.152	Well Control Insurance:	\$ 7,903	\$ -	\$ -	\$	7,903
8200.112	Location:	\$ 91,542	\$ -	\$ -	\$	91,542
8200.103	Rig Move:	\$ 79,822	\$ -	\$ -	\$	79,822
8200.102	Drilling Daywork:	\$ 721,953	\$ -	\$ -	\$	721,953
8200.104	Fuel/Power:	\$ 141,219	\$ -	\$ -	\$	141,219
8200.116	Bits & BHA:	\$ 86,326	\$ -	\$ -	\$	86,326
8200.128	Directional:	\$ 212,325	\$ -	\$ -	\$	212,325
8200.117	Mud & Chemicals:	\$ 165,447	\$ -	\$ -	\$	165,447
8200.115	Mud - Drill Water:	\$ 4,864	\$ -	\$ -	\$	4,864
8200.169	Mud Brine:	\$ 23,458	\$ -	\$ -	\$	23,458
8200.170	Mud - Diesel:	\$ 107,021	\$ -	\$ -	\$	107,02
8200.119	Mud - Auxiliary:	\$ 29,169	\$ -	\$ -	\$	29,169
8200.164	Solids Control/Closed Loop:	\$ 96,081	\$ -	\$ -	\$	96,08
8200.158	Disposal:	\$ 181,864	\$ -	\$ -	\$	181,864
8200.124	Equipment Rental:	\$ 99,045	\$ -	\$ -	\$	99,04
8200.146	Mancamp:	\$ 42,061	\$ -	\$ -	\$	42,06
8200.137	Casing Services:	\$ 71,630	\$ -	\$ -	\$	71,630
8200.138	Cementing:	\$ 200,213	\$ -	\$ -	\$	200,213
8200.106	Transportation:	\$ 99,283	\$ -	\$ -	\$	99,28
8200.125	Inspection/Testing:	\$ 45,311	\$ -	\$ -	\$	45,31
8200.144	Company Supervision:	\$ 2,400	\$ -	\$ -	\$	2,400
8200.107	Consulting Services:	\$ 218,746	\$ -	\$ -	\$	218,74
8200.127	Contract Labor:	\$ 27,283	\$ -	\$ -	\$	27,28
8200.168	Roustabout Services:	\$ 2,136	\$ -	\$ -	\$	2,13
8200.136	Mudlogging:	\$ -	\$ -	\$ -	\$	
8200.143	Geo-Steering:	\$ 7,447	\$ -	\$ -	\$	7,44
8200.134	Open Hole Logging:	\$ -	\$ -	\$ -	\$	
8200.135	Coring & Analysis:	\$ -	\$ -	\$ -	\$	
8200.165	Safety & Environmental:	\$ 2,192	\$ -	\$ -	\$	2,192
8200.147	Drilling Overhead:	\$ 4,404	\$ -	\$ -	\$	4,40
8200.148	Miscellaneous:	\$ -	\$ -,	\$ Case Nos. 24543 8	\$1511	
8200.153	Contingency:	\$ _	\$ Avant Or	pase Nos. 24543 o Berating, LLC - Exh	1 24544 1:181 C 0	

AFE # NM0116 - Royal Oak 25 Fed Com #303H

Intangible Completio	n	\$ -	\$	6,293,201	\$	-	\$ 6,293,201
8300.205	Location & Roads:	\$ -	\$	5,294	\$	-	\$ 5,294
8300.216	Cased Hole Logs & Surveys	\$ -	\$, <u> </u>	\$	-	\$ -
8300.243	Analysis	\$ -	\$	12,645	\$	-	\$ 12,645
8300.270	Stimulation:	\$ -	\$	1,483,399	\$	-	\$ 1,483,399
8300.275	Proppant:	\$ -	\$	1,193,418	\$	-	\$ 1,193,418
8300.207	Water:	\$ -	\$	932,358	\$	-	\$ 932,358
8300.274	Water Transfer:	\$ -	\$	82,673	\$	-	\$ 82,673
8300.266	Chemicals:	\$ -	\$	443,277	\$	-	\$ 443,277
8300.209	Pump Down Services:	\$ -	\$	110,117	\$	-	\$ 110,117
8300.214	Wireline/Perforating:	\$ -	\$	399,556	\$	-	\$ 399,556
8300.203	Fuel, Power:	\$ -	\$	700,280	\$	-	\$ 700,280
8300.210	Rental Equipment (Surface):	\$ -	\$	371,475	\$	-	\$ 371,475
8300.277	Mancamp:	\$ -	\$	18,815	\$	-	\$ 18,815
8300.250	Rental Equipment (Downhole):	\$ -	\$	43,431	\$	-	\$ 43,431
8300.232	Disposal:	\$ -	\$	28,704	\$	-	\$ 28,704
8300.276	Safety & Environmental:	\$ -	\$	6,876	\$	-	\$ 6,876
8300.277	Consulting Services:	\$ -	\$	200,739	\$	-	\$ 200,739
8300.212	Contract Labor:	\$ -	\$	30,506	\$	-	\$ 30,506
8300.278	Roustabout Services:	\$ -	\$	1,581	\$	-	\$ 1,581
8300.220	Company Supervision:	\$ -	\$	5,058	\$	-	\$ 5,058
	Completions Rig:	\$ -	\$	39,516	\$	-	\$ 39,516
8300.271	Coil Tubing Unit	\$ -	\$	110,642	\$	-	\$ 110,642
	Flowback:	\$ -	\$	59,201	\$	-	\$ 59,201
8300.229	Transportation:	\$ -	\$	13,642	\$	-	\$ 13,642
8300.225	Contingency:	\$ -	\$	-	\$	-	\$ -
Intangible Facilities		\$	\$		\$	249,376	\$ 249,376
8350.401	Title Work/Permit Fees:	\$ -	\$	-	\$	-	\$ -
8350.402	Damages/ROW:	\$ -	\$	-	\$	-	\$ -
8350.403	Location, Roads:	\$ -	\$	-	\$	499	\$ 499
	Pipeline/Flowline Labor:	\$ -	\$	-	\$	-	\$ -
8350.406	Automation/Electrical Labor:	\$ -	\$	-	\$	-	\$ -
8350.407	Engineering/Technical Labor:	\$ -	\$	-	\$	56,823	\$ 56,823
8350.408	Civil/Mechanical Labor:	\$ -	\$	-	\$	115,718	\$ 115,718
8350.409	Commissioning Labor:	\$ -	\$	-	\$	-	\$ -
	Transportation:	\$ -	\$	-	\$	15,638	\$ 15,638
	Equipment Rentals:	\$ -	\$	-	\$	9,982	\$ 9,982
8350.411	Safety & Environmental:	\$ -	\$	-	\$	-	\$ -
8350.413	Contingency:	\$ -	\$	-	\$	50,716	\$ 50,716
	TAL INTANGIBLE COSTS >>>	\$ 2,794,852	\$	6,293,201	\$	249,376	\$ 9,337,429
		 _,,	~	-,,	7	,	 -,, .20

TOTAL D&C&F COSTS >>>	\$ 3,948,640	\$ 6,565,661	\$ 1,065,027	\$ 11,579,328
TOTAL DACAF COSTS >>>	Drilling	Completion	Facilities	Total

This Authority For Expenditure is based on cost estimates only. Billing will reflect your proportionate share of the actual invoice costs.

JOINT INTEREST APPROVAL:

Company:	Working Interest:
Signature:	Date:
By:	



Authority for Expenditure

AFE: NM0120 Date: May 15, 2023

Well Name: Royal Oak 25 Fed Com #304H Projected MD/TVD: 18873 / 8550
Target: Bone Springs Spud to TD: 12.8 days

County: Lea State: NM Stages: 64

 SHL: Sec: 25, T-18S, R-33E; 160 FNL, 1420 FEL
 Total Proppant (ppf): 2,500

 BHL: Sec: 36, T-18S, R-33E; 100 FSL, 330 FEL
 Total Fluid (gal/ft): 3,000

PROJECT DESCRIPTION:

The proposed AFE is for the Royal Oak 25 Fed Com #304H, a 2 section Bone Springs horizontal well to be drilled in Lea County, NM. The well is a 3 string casing design consisting of the following: 17.5" surface hole drilled on Fresh to 1300' and 13.375" 54.5# J-55 BTC casing will be set and cemented in place; 12.25" hole will then be drilled on Brine to 5300' and a split string of 9.625" 40# J-55 BTC and 9.625" 40# L-80 HC BTC casing will be set and cemented in place; 8.75" production hole will then be drilled on OBM to 18873' and a string of 5.5" 20# P-110 HC GBCD casing will be set and cemented in place. There will be 10000' of treatable lateral and the completions design will consist of +/-64 stages at 2500 lbs/ft & 3000 gals/ft. AFE includes associated costs for initial gas lift installation.

TOTAL

DRILLING: \$3,948,640

COMPLETIONS: \$6,565,661

FACILITIES: \$1,065,027

COMPLETED WELL COST: \$11,579,328

OPERATOR APPROVAL:

Signature:		Date:	
Name:	Jacob Nagy	Title:	Co-C.E.O.
Signature:		Date:	
Name:	Skyler Gary	Title:	Co-C.E.O.
61		D-1-	
Signature:	Data Williams	Date:	C.F.O.
Name:	Pete Williams	litle:	C.F.O.
Signature:		Date:	
Name:	Braden Harris		S.V.P. Operations
ivame:	Diduell Hailis	ritte:	3. v.r. Operations

AFE # NM0120 - Royal Oak 25 Fed Com #304H

	TANGIBLE COSTS	Drilling	Completion	Facilities	Total
Tangible Drilling		\$ 1,153,787	\$ -	\$ -	\$ 1,153,787
8400.301	Surface Casing:	\$ 101,687	\$ -	\$ -	\$ 101,687
8400.302	Intermediate1 Casing:	\$ 317,853	\$ -	\$ -	\$ 317,853
8400.302	Intermediate2 Casing:	\$ -	\$ -	\$ -	\$ -
8400.303	Production Casing:	\$ 677,345	\$ -	\$ -	\$ 677,345
8400.340	Wellhead Equipment:	\$ 56,903	\$ -	\$ -	\$ 56,903
		\$ -	\$ -	\$ -	\$ -
Tangible Completion	1	\$ -	\$ 272,460	\$ -	\$ 272,460
8400.308	Tubing:	\$ -	\$ 123,523	\$ -	\$ 123,523
8400.340	Wellhead Equip:	\$ -	\$ 107,841	\$ -	\$ 107,841
8400.312	Artificial Lift: Gas Lift	\$ -	\$ 41,096	\$ -	\$ 41,096
		\$ -	\$ -	\$ -	\$ -
Tangible Facility	•	\$ -	\$ -	\$ 815,651	\$ 815,651
8400.341	Vessels:	\$ -	\$ -	\$ 155,381	\$ 155,381
8400.342	Tanks:	\$ -	\$ -	\$ 71,306	\$ 71,306
8400.343	Flare:	\$ -	\$ -	\$ 19,963	\$ 19,963
8400.344	Compressors:	\$ -	\$ -	\$ 13,912	\$ 13,912
8400.316	Pipe/Valves/Fittings:	\$ -	\$ -	\$ 117,518	\$ 117,518
8400.328	Instrumentation/Meters:	\$ -	\$ -	\$ 36,201	\$ 36,201
8400.345	LACT Unit:	\$ -	\$ -	\$ -	\$ -
8400.346	Electrical Facility:	\$ -	\$ -	\$ -	\$ -
8400.347	Containment:	\$ -	\$ -	\$ 19,231	\$ 19,231
8400.348	Pump/Supplies:	\$ -	\$ -	\$ 29,247	\$ 29,247
8400.349	Pipelines:	\$ -	\$ -	\$ -	\$ -
8400.315	Flowlines:	\$ -	\$ -	\$ -	\$ -
8400.350	Instrument/Electrical Panel:	\$ -	\$ -	\$ 352,891	\$ 352,891
		\$ 	\$ -	\$ 	\$
	OTAL TANGIBLE COSTS >>>	\$ 1,153,787	\$ 272,460	\$ 815,651	\$ 2,241,898

	INTANGIBLE COSTS	Drilling	Completion	Facilities		Total
tangible Drilling		\$ 2,794,852	\$ -	\$ -	\$	2,794,852
8200.111	Survey, Stake/Permit:	\$ 5,269	\$ -	\$ -	\$	5,269
8200.113	Damages/ROW:	\$ 7,903	\$ -	\$ -	\$	7,903
8200.149	Legal, Title, Etc.	\$ 10,538	\$ -	\$ -	\$	10,538
8200.152	Well Control Insurance:	\$ 7,903	\$ -	\$ -	\$	7,903
8200.112	Location:	\$ 91,542	\$ -	\$ -	\$	91,542
8200.103	Rig Move:	\$ 79,822	\$ -	\$ -	\$	79,822
8200.102	Drilling Daywork:	\$ 721,953	\$ -	\$ -	\$	721,953
8200.104	Fuel/Power:	\$ 141,219	\$ -	\$ -	\$	141,219
8200.116	Bits & BHA:	\$ 86,326	\$ -	\$ -	\$	86,326
8200.128	Directional:	\$ 212,325	\$ -	\$ -	\$	212,325
8200.117	Mud & Chemicals:	\$ 165,447	\$ -	\$ -	\$	165,447
8200.115	Mud - Drill Water:	\$ 4,864	\$ -	\$ -	\$	4,864
8200.169	Mud Brine:	\$ 23,458	\$ -	\$ -	\$	23,458
8200.170	Mud - Diesel:	\$ 107,021	\$ -	\$ -	\$	107,02
8200.119	Mud - Auxiliary:	\$ 29,169	\$ -	\$ -	\$	29,169
8200.164	Solids Control/Closed Loop:	\$ 96,081	\$ -	\$ -	\$	96,08
8200.158	Disposal:	\$ 181,864	\$ -	\$ -	\$	181,864
8200.124	Equipment Rental:	\$ 99,045	\$ -	\$ -	\$	99,04
8200.146	Mancamp:	\$ 42,061	\$ -	\$ -	\$	42,06
8200.137	Casing Services:	\$ 71,630	\$ -	\$ -	\$	71,630
8200.138	Cementing:	\$ 200,213	\$ -	\$ -	\$	200,213
8200.106	Transportation:	\$ 99,283	\$ -	\$ -	\$	99,28
8200.125	Inspection/Testing:	\$ 45,311	\$ -	\$ -	\$	45,31
8200.144	Company Supervision:	\$ 2,400	\$ -	\$ -	\$	2,400
8200.107	Consulting Services:	\$ 218,746	\$ -	\$ -	\$	218,74
8200.127	Contract Labor:	\$ 27,283	\$ -	\$ -	\$	27,28
8200.168	Roustabout Services:	\$ 2,136	\$ -	\$ -	\$	2,13
8200.136	Mudlogging:	\$ -	\$ -	\$ -	\$	
8200.143	Geo-Steering:	\$ 7,447	\$ -	\$ -	\$	7,44
8200.134	Open Hole Logging:	\$ -	\$ -	\$ -	\$	
8200.135	Coring & Analysis:	\$ -	\$ -	\$ -	\$	
8200.165	Safety & Environmental:	\$ 2,192	\$ -	\$ -	\$	2,192
8200.147	Drilling Overhead:	\$ 4,404	\$ -	\$ -	\$	4,40
8200.148	Miscellaneous:	\$ -	\$ -,	\$ Case Nos. 24543 8	\$1511	
8200.153	Contingency:	\$ _	\$ Avant Or	pase Nos. 24543 o Berating, LLC - Exh	1 24544 1:181 C 0	

AFE # NM0120 - Royal Oak 25 Fed Com #304H

Intangible Completio	n	\$ -	\$ 6,293,201	\$ -	\$ 6,293,201
8300.205	Location & Roads:	\$ -	\$ 5,294	\$ -	\$ 5,294
8300.216	Cased Hole Logs & Surveys	\$ -	\$ -	\$ -	\$ -
8300.243	Analysis	\$ -	\$ 12,645	\$ -	\$ 12,645
8300.270	Stimulation:	\$ -	\$ 1,483,399	\$ -	\$ 1,483,399
8300.275	Proppant:	\$ -	\$ 1,193,418	\$ -	\$ 1,193,418
8300.207	Water:	\$ -	\$ 932,358	\$ -	\$ 932,358
8300.274	Water Transfer:	\$ -	\$ 82,673	\$ -	\$ 82,673
8300.266	Chemicals:	\$ -	\$ 443,277	\$ -	\$ 443,277
8300.209	Pump Down Services:	\$ -	\$ 110,117	\$ -	\$ 110,117
8300.214	Wireline/Perforating:	\$ -	\$ 399,556	\$ -	\$ 399,556
8300.203	Fuel, Power:	\$ -	\$ 700,280	\$ -	\$ 700,280
8300.210	Rental Equipment (Surface):	\$ -	\$ 371,475	\$ -	\$ 371,475
8300.277	Mancamp:	\$ -	\$ 18,815	\$ -	\$ 18,815
8300.250	Rental Equipment (Downhole):	\$ -	\$ 43,431	\$ -	\$ 43,431
8300.232	Disposal:	\$ -	\$ 28,704	\$ -	\$ 28,704
8300.276	Safety & Environmental:	\$ -	\$ 6,876	\$ -	\$ 6,876
8300.277	Consulting Services:	\$ -	\$ 200,739	\$ -	\$ 200,739
8300.212	Contract Labor:	\$ -	\$ 30,506	\$ -	\$ 30,506
8300.278	Roustabout Services:	\$ -	\$ 1,581	\$ -	\$ 1,581
8300.220	Company Supervision:	\$ -	\$ 5,058	\$ -	\$ 5,058
8300.230	Completions Rig:	\$ -	\$ 39,516	\$ -	\$ 39,516
8300.271	Coil Tubing Unit	\$ -	\$ 110,642	\$ -	\$ 110,642
8300.273	Flowback:	\$ -	\$ 59,201	\$ -	\$ 59,201
8300.229	Transportation:	\$ -	\$ 13,642	\$ -	\$ 13,642
8300.225	Contingency:	\$ -	\$ -	\$ -	\$ -
Intangible Facilities		\$ -	\$ -	\$ 249,376	\$ 249,376
8350.401	Title Work/Permit Fees:	\$ -	\$ -	\$ -	\$ -
8350.402	Damages/ROW:	\$ -	\$ -	\$ -	\$ -
8350.403	Location, Roads:	\$ -	\$ -	\$ 499	\$ 499
8350.405	Pipeline/Flowline Labor:	\$ -	\$ -	\$ -	\$ -
8350.406	Automation/Electrical Labor:	\$ -	\$ -	\$ -	\$ -
8350.407	Engineering/Technical Labor:	\$ -	\$ -	\$ 56,823	\$ 56,823
8350.408	Civil/Mechanical Labor:	\$ -	\$ -	\$ 115,718	\$ 115,718
8350.409	Commissioning Labor:	\$ -	\$ -	\$ -	\$ -
8350.410	Transportation:	\$ -	\$ -	\$ 15,638	\$ 15,638
8350.404	Equipment Rentals:	\$ -	\$ -	\$ 9,982	\$ 9,982
8350.411	Safety & Environmental:	\$ -	\$ -	\$ -	\$ -
8350.413	Contingency:	\$ -	\$ -	\$ 50,716	\$ 50,716
	TAL INTANGIBLE COSTS >>>	\$ 2,794,852	\$ 6,293,201	\$ 249,376	\$ 9,337,429

TOTAL D&C&F COSTS >>>	\$ 3,948,640	\$ 6,565,661	\$ 1,065,027	\$ 11,579,328
TOTAL D&C&F COSTS >>>	Drilling	Completion	Facilities	Total

This Authority For Expenditure is based on cost estimates only. Billing will reflect your proportionate share of the actual invoice costs.

JOINT INTEREST APPROVAL:

Company:	Working Interest:	
Signature:	Date:	
Bv:		



AFE:	: NM0097	Date:	May 15, 2023

Well Name: Royal Oak 25 Fed Com #501H Projected MD/TVD: 19973 / 9650

Target: Bone Springs Spud to TD: 13.3 days
County: Lea Lateral Length: 10,000
State: NM Stages: 64

 SHL: Sec: 25, T-18S, R-33E; 320 FNL, 1300 FWL
 Total Proppant (ppf): 2,500

 BHL: Sec: 36, T-18S, R-33E; 100 FSL, 330 FWL
 Total Fluid (gal/ft): 3,000

PROJECT DESCRIPTION:

The proposed AFE is for the Royal Oak 25 Fed Com #501H, a 2 section Bone Springs horizontal well to be drilled in Lea County, NM. The well is a 3 string casing design consisting of the following: 17.5" surface hole drilled on Fresh to 1300' and 13.375" 54.5# J-55 BTC casing will be set and cemented in place; 12.25" hole will then be drilled on Brine to 5300' and a split string of 9.625" 40# J-55 BTC and 9.625" 40# L-80 HC BTC casing will be set and cemented in place; 8.75" production hole will then be drilled on OBM to 19973' and a string of 5.5" 20# P-110 HC GBCD casing will be set and cemented in place. There will be 10000' of treatable lateral and the completions design will consist of +/-64 stages at 2500 lbs/ft & 3000 gals/ft. AFE includes associated costs for initial gas lift installation.

TOTAL

DRILLING: \$4,049,990

COMPLETIONS: \$6,583,684

FACILITIES: \$1,065,027

COMPLETED WELL COST: \$11,698,701

Signature: Name:	Jacob Nagy	Date: Title:	Co-C.E.O.
Signature: Name:	Skyler Gary	Date: Title:	Co-C.E.O.
Signature: Name:	Pete Williams	Date: Title:	C.F.O.
Signature: Name:	Braden Harris	Date: Title:	S.V.P. Operations

AFE # NM0097 - Royal Oak 25 Fed Com #501H

	TANGIBLE COSTS	Drilling	С	ompletion	Facilities	Total
Tangible Drilling		\$ 1,193,082	\$	-	\$ -	\$ 1,193,082
8400.301	Surface Casing:	\$ 101,687	\$	-	\$ -	\$ 101,687
8400.302	Intermediate1 Casing:	\$ 317,853	\$	-	\$ -	\$ 317,853
8400.302	Intermediate2 Casing:	\$ -	\$	-	\$ -	\$ -
8400.303	Production Casing:	\$ 716,639	\$	-	\$ -	\$ 716,639
8400.340	Wellhead Equipment:	\$ 56,903	\$	-	\$ -	\$ 56,903
		\$ -	\$	-	\$ -	\$ -
Tangible Completion		\$ -	\$	288,687	\$ -	\$ 288,687
8400.308	Tubing:	\$ -	\$	139,750	\$ -	\$ 139,750
8400.340	Wellhead Equip:	\$ -	\$	107,841	\$ -	\$ 107,841
8400.312	Artificial Lift: Gas Lift	\$ -	\$	41,096	\$ -	\$ 41,096
		\$ -	\$	-	\$ -	\$ -
Tangible Facility		\$ -	\$	-	\$ 815,651	\$ 815,651
8400.341	Vessels:	\$ -	\$	-	\$ 155,381	\$ 155,381
8400.342	Tanks:	\$ -	\$	-	\$ 71,306	\$ 71,306
8400.343	Flare:	\$ -	\$	-	\$ 19,963	\$ 19,963
8400.344	Compressors:	\$ -	\$	-	\$ 13,912	\$ 13,912
8400.316	Pipe/Valves/Fittings:	\$ -	\$	-	\$ 117,518	\$ 117,518
8400.328	Instrumentation/Meters:	\$ -	\$	-	\$ 36,201	\$ 36,201
8400.345	LACT Unit:	\$ -	\$	-	\$ -	\$ -
8400.346	Electrical Facility:	\$ -	\$	-	\$ -	\$ -
8400.347	Containment:	\$ -	\$	-	\$ 19,231	\$ 19,231
8400.348	Pump/Supplies:	\$ -	\$	-	\$ 29,247	\$ 29,247
8400.349	Pipelines:	\$ -	\$	-	\$ -	\$ -
8400.315	Flowlines:	\$ -	\$	-	\$ -	\$ -
8400.350	Instrument/Electrical Panel:	\$ -	\$	-	\$ 352,891	\$ 352,891
		\$ 	\$		\$ 	\$
7	OTAL TANGIBLE COSTS >>>	\$ 1,193,082	\$	288,687	\$ 815,651	\$ 2,297,420

	INTANGIBLE COSTS	Drilling	Completion	Facilities		Total
tangible Drilling		\$ 2,856,908	\$ -	\$ -	\$	2,856,908
8200.111	Survey, Stake/Permit:	\$ 5,269	\$ -	\$ -	\$	5,269
8200.113	Damages/ROW:	\$ 7,903	\$ -	\$ -	\$	7,903
8200.149	Legal, Title, Etc.	\$ 10,538	\$ -	\$ -	\$	10,538
8200.152	Well Control Insurance:	\$ 7,903	\$ -	\$ -	\$	7,903
8200.112	Location:	\$ 91,542	\$ -	\$ -	\$	91,542
8200.103	Rig Move:	\$ 79,822	\$ -	\$ -	\$	79,822
8200.102	Drilling Daywork:	\$ 747,836	\$ -	\$ -	\$	747,836
8200.104	Fuel/Power:	\$ 147,341	\$ -	\$ -	\$	147,341
8200.116	Bits & BHA:	\$ 86,920	\$ -	\$ -	\$	86,920
8200.128	Directional:	\$ 218,427	\$ -	\$ -	\$	218,427
8200.117	Mud & Chemicals:	\$ 167,419	\$ -	\$ -	\$	167,419
8200.115	Mud - Drill Water:	\$ 4,967	\$ -	\$ -	\$	4,967
8200.169	Mud Brine:	\$ 23,458	\$ -	\$ -	\$	23,458
8200.170	Mud - Diesel:	\$ 107,021	\$ -	\$ -	\$	107,021
8200.119	Mud - Auxiliary:	\$ 29,566	\$ -	\$ -	\$	29,566
8200.164	Solids Control/Closed Loop:	\$ 99,261	\$ -	\$ -	\$	99,261
8200.158	Disposal:	\$ 183,135	\$ -	\$ -	\$	183,135
8200.124	Equipment Rental:	\$ 101,812	\$ -	\$ -	\$	101,812
8200.146	Mancamp:	\$ 42,800	\$ -	\$ -	\$	42,800
8200.137	Casing Services:	\$ 71,888	\$ -	\$ -	\$	71,888
8200.138	Cementing:	\$ 200,213	\$ -	\$ -	\$	200,213
8200.106	Transportation:	\$ 102,761	\$ -	\$ -	\$	102,761
8200.125	Inspection/Testing:	\$ 45,311	\$ -	\$ -	\$	45,311
8200.144	Company Supervision:	\$ 2,400	\$ -	\$ -	\$	2,400
8200.107	Consulting Services:	\$ 227,596	\$ -	\$ -	\$	227,596
8200.127	Contract Labor:	\$ 27,283	\$ -	\$ -	\$	27,283
8200.168	Roustabout Services:	\$ 2,150	\$ -	\$ -	\$	2,150
8200.136	Mudlogging:	\$ -	\$ -	\$ -	\$	
8200.143	Geo-Steering:	\$ 7,544	\$ -	\$ -	\$	7,544
8200.134	Open Hole Logging:	\$ -	\$ -	\$ -	\$	
8200.135	Coring & Analysis:	\$ -	\$ -	\$ -	\$	
8200.165	Safety & Environmental:	\$ 2,258	\$ -	\$ -	\$	2,258
8200.147	Drilling Overhead:	\$ 4,565	\$ -	\$ -	\$	4,565
8200.148	Miscellaneous:	\$ -	\$ -	\$ Case Nos. 24543 8	\$4544	
8200.153	Contingency:	\$ -	\$ Ayant Or	pase Nos. 24545 c refating LLC - Exh	LS C 0	

AFE # NM0097 - Royal Oak 25 Fed Com #501H

Intangible Completion	n	\$ -	\$ 6,294,997	\$ -	\$ 6,294,997
8300.205	Location & Roads:	\$ -	\$ 5,294	\$ -	\$ 5,294
8300.216	Cased Hole Logs & Surveys	\$ -	\$ -	\$ -	\$ -
8300.243	Analysis	\$ -	\$ 12,645	\$ -	\$ 12,645
8300.270	Stimulation:	\$ -	\$ 1,483,399	\$ -	\$ 1,483,399
8300.275	Proppant:	\$ -	\$ 1,193,418	\$ -	\$ 1,193,418
8300.207	Water:	\$ -	\$ 932,358	\$ -	\$ 932,358
8300.274	Water Transfer:	\$ -	\$ 82,673	\$ -	\$ 82,673
8300.266	Chemicals:	\$ -	\$ 443,277	\$ -	\$ 443,277
8300.209	Pump Down Services:	\$ -	\$ 110,117	\$ -	\$ 110,117
8300.214	Wireline/Perforating:	\$ -	\$ 399,556	\$ -	\$ 399,556
8300.203	Fuel, Power:	\$ -	\$ 700,280	\$ -	\$ 700,280
8300.210	Rental Equipment (Surface):	\$ -	\$ 371,475	\$ -	\$ 371,475
8300.277	Mancamp:	\$ -	\$ 18,815	\$ -	\$ 18,815
8300.250	Rental Equipment (Downhole):	\$ -	\$ 43,431	\$ -	\$ 43,431
8300.232	Disposal:	\$ -	\$ 28,704	\$ -	\$ 28,704
8300.276	Safety & Environmental:	\$ -	\$ 6,876	\$ -	\$ 6,876
8300.277	Consulting Services:	\$ -	\$ 200,739	\$ -	\$ 200,739
8300.212	Contract Labor:	\$ -	\$ 30,506	\$ -	\$ 30,506
8300.278	Roustabout Services:	\$ -	\$ 1,581	\$ -	\$ 1,581
8300.220	Company Supervision:	\$ -	\$ 5,058	\$ -	\$ 5,058
8300.230	Completions Rig:	\$ -	\$ 39,516	\$ -	\$ 39,516
8300.271	Coil Tubing Unit	\$ -	\$ 111,338	\$ -	\$ 111,338
8300.273	Flowback:	\$ -	\$ 59,201	\$ -	\$ 59,201
8300.229	Transportation:	\$ -	\$ 14,742	\$ -	\$ 14,742
8300.225	Contingency:	\$ -	\$ -	\$ -	\$ -
Intangible Facilities		\$ -	\$ -	\$ 249,376	\$ 249,376
8350.401	Title Work/Permit Fees:	\$ -	\$ -	\$ -	\$ -
8350.402	Damages/ROW:	\$ -	\$ -	\$ -	\$ -
8350.403	Location, Roads:	\$ -	\$ -	\$ 499	\$ 499
8350.405	Pipeline/Flowline Labor:	\$ -	\$ -	\$ -	\$ -
8350.406	Automation/Electrical Labor:	\$ -	\$ -	\$ -	\$ -
8350.407	Engineering/Technical Labor:	\$ -	\$ -	\$ 56,823	\$ 56,823
8350.408	Civil/Mechanical Labor:	\$ -	\$ -	\$ 115,718	\$ 115,718
8350.409	Commissioning Labor:	\$ -	\$ -	\$ -	\$ -
8350.410	Transportation:	\$ -	\$ -	\$ 15,638	\$ 15,638
8350.404	Equipment Rentals:	\$ -	\$ -	\$ 9,982	\$ 9,982
8350.411	Safety & Environmental:	\$ -	\$ -	\$ -	\$ -
8350.413	Contingency:	\$ -	\$ -	\$ 50,716	\$ 50,716
TC	TAL INTANGIBLE COSTS >>>	\$ 2,856,908	\$ 6,294,997	\$ 249,376	\$ 9,401,281

TOTAL D&C&F COSTS >>>	\$ 4,049,990	\$ 6,583,684	\$ 1,065,027	\$ 11,698,701
TOTAL D&C&F COSTS >>>	Drilling	Completion	Facilities	Total

This Authority For Expenditure is based on cost estimates only. Billing will reflect your proportionate share of the actual invoice costs.

Company:	Working Interest:	
Signature: _	Date:	
Bv:		



AFE:	NM0113	Date:	May 15, 2023
			., ., .

Well Name: Royal Oak 25 Fed Com #502H Projected MD/TVD: 19973 / 9650
Target: Bone Springs Spud to TD: 13.3 days

Target:Bone SpringsSpud to TD:13.3 daysCounty:LeaLateral Length:10,000State:NMStages:64

 SHL: Sec: 25, T-18S, R-33E; 160 FNL, 1300 FWL
 Total Proppant (ppf): 2,500

 BHL: Sec: 36, T-18S, R-33E; 100 FSL, 1650 FWL
 Total Fluid (gal/ft): 3,000

PROJECT DESCRIPTION:

The proposed AFE is for the Royal Oak 25 Fed Com #502H, a 2 section Bone Springs horizontal well to be drilled in Lea County, NM. The well is a 3 string casing design consisting of the following: 17.5" surface hole drilled on Fresh to 1300' and 13.375" 54.5# J-55 BTC casing will be set and cemented in place; 12.25" hole will then be drilled on Brine to 5300' and a split string of 9.625" 40# J-55 BTC and 9.625" 40# L-80 HC BTC casing will be set and cemented in place; 8.75" production hole will then be drilled on OBM to 19973' and a string of 5.5" 20# P-110 HC GBCD casing will be set and cemented in place. There will be 10000' of treatable lateral and the completions design will consist of +/-64 stages at 2500 lbs/ft & 3000 gals/ft. AFE includes associated costs for initial gas lift installation.

TOTAL

DRILLING: \$4,049,990

COMPLETIONS: \$6,583,684

FACILITIES: \$1,065,027

COMPLETED WELL COST: \$11,698,701

Signature: Name:	Jacob Nagy	Date: Title:	Co-C.E.O.
Signature: Name:	Skyler Gary	Date: Title:	Co-C.E.O.
Signature: Name:	Pete Williams	Date: Title:	C.F.O.
Signature:	Braden Harris	Date: Title:	S.V.P. Operations

AFE # NM0113 - Royal Oak 25 Fed Com #502H

	TANGIBLE COSTS	Drilling	Completion	Facilities		Total
Tangible Drilling		\$ 1,193,082	\$ -	\$ -	\$	1,193,082
8400.301	Surface Casing:	\$ 101,687	\$ -	\$ -	\$	101,687
8400.302	Intermediate1 Casing:	\$ 317,853	\$ -	\$ -	\$	317,853
8400.302	Intermediate2 Casing:	\$ -	\$ -	\$ -	\$	-
8400.303	Production Casing:	\$ 716,639	\$ -	\$ -	\$	716,639
8400.340	Wellhead Equipment:	\$ 56,903	\$ -	\$ -	\$	56,903
		\$ -	\$ -	\$ -	\$	-
Tangible Completion	on .	\$ -	\$ 288,687	\$ -	\$	288,687
8400.308	Tubing:	\$ -	\$ 139,750	\$ -	\$	139,750
8400.340	Wellhead Equip:	\$ -	\$ 107,841	\$ -	\$	107,841
8400.312	Artificial Lift: Gas Lift	\$ -	\$ 41,096	\$ -	\$	41,096
		\$ -	\$ -	\$ -	\$	-
Tangible Facility	•	\$ -	\$ -	\$ 815,651	\$	815,651
8400.341	Vessels:	\$ -	\$ -	\$ 155,381	\$	155,381
8400.342	Tanks:	\$ -	\$ -	\$ 71,306	\$	71,306
8400.343	Flare:	\$ -	\$ -	\$ 19,963	\$	19,963
8400.344	Compressors:	\$ -	\$ -	\$ 13,912	\$	13,912
8400.316	Pipe/Valves/Fittings:	\$ -	\$ -	\$ 117,518	\$	117,518
8400.328	Instrumentation/Meters:	\$ -	\$ -	\$ 36,201	\$	36,201
8400.345	LACT Unit:	\$ -	\$ -	\$ -	\$	-
8400.346	Electrical Facility:	\$ -	\$ -	\$ -	\$	-
8400.347	Containment:	\$ -	\$ -	\$ 19,231	\$	19,231
8400.348	Pump/Supplies:	\$ -	\$ -	\$ 29,247	\$	29,247
8400.349	Pipelines:	\$ -	\$ -	\$ -	\$	-
8400.315	Flowlines:	\$ -	\$ -	\$ -	\$	-
8400.350	Instrument/Electrical Panel:	\$ -	\$ -	\$ 352,891	\$	352,891
		\$ -	\$ -	\$ 	\$	
	TOTAL TANGIBLE COSTS >>>	\$ 1,193,082	\$ 288,687	\$ 815,651	\$	2,297,420

	INTANGIBLE COSTS	Drilling	Completion	Facilities		Total
tangible Drilling		\$ 2,856,908	\$ -	\$ -	\$	2,856,908
8200.111	Survey, Stake/Permit:	\$ 5,269	\$ -	\$ -	\$	5,269
8200.113	Damages/ROW:	\$ 7,903	\$ -	\$ -	\$	7,903
8200.149	Legal, Title, Etc.	\$ 10,538	\$ -	\$ -	\$	10,538
8200.152	Well Control Insurance:	\$ 7,903	\$ -	\$ -	\$	7,903
8200.112	Location:	\$ 91,542	\$ -	\$ -	\$	91,542
8200.103	Rig Move:	\$ 79,822	\$ -	\$ -	\$	79,822
8200.102	Drilling Daywork:	\$ 747,836	\$ -	\$ -	\$	747,836
8200.104	Fuel/Power:	\$ 147,341	\$ -	\$ -	\$	147,341
8200.116	Bits & BHA:	\$ 86,920	\$ -	\$ -	\$	86,920
8200.128	Directional:	\$ 218,427	\$ -	\$ -	\$	218,427
8200.117	Mud & Chemicals:	\$ 167,419	\$ -	\$ -	\$	167,419
8200.115	Mud - Drill Water:	\$ 4,967	\$ -	\$ -	\$	4,967
8200.169	Mud Brine:	\$ 23,458	\$ -	\$ -	\$	23,458
8200.170	Mud - Diesel:	\$ 107,021	\$ -	\$ -	\$	107,021
8200.119	Mud - Auxiliary:	\$ 29,566	\$ -	\$ -	\$	29,566
8200.164	Solids Control/Closed Loop:	\$ 99,261	\$ -	\$ -	\$	99,261
8200.158	Disposal:	\$ 183,135	\$ -	\$ -	\$	183,135
8200.124	Equipment Rental:	\$ 101,812	\$ -	\$ -	\$	101,812
8200.146	Mancamp:	\$ 42,800	\$ -	\$ -	\$	42,800
8200.137	Casing Services:	\$ 71,888	\$ -	\$ -	\$	71,888
8200.138	Cementing:	\$ 200,213	\$ -	\$ -	\$	200,213
8200.106	Transportation:	\$ 102,761	\$ -	\$ -	\$	102,761
8200.125	Inspection/Testing:	\$ 45,311	\$ -	\$ -	\$	45,311
8200.144	Company Supervision:	\$ 2,400	\$ -	\$ -	\$	2,400
8200.107	Consulting Services:	\$ 227,596	\$ -	\$ -	\$	227,596
8200.127	Contract Labor:	\$ 27,283	\$ -	\$ -	\$	27,283
8200.168	Roustabout Services:	\$ 2,150	\$ -	\$ -	\$	2,150
8200.136	Mudlogging:	\$ -	\$ -	\$ -	\$	
8200.143	Geo-Steering:	\$ 7,544	\$ -	\$ -	\$	7,544
8200.134	Open Hole Logging:	\$ -	\$ -	\$ -	\$	
8200.135	Coring & Analysis:	\$ -	\$ -	\$ -	\$	
8200.165	Safety & Environmental:	\$ 2,258	\$ -	\$ -	\$	2,258
8200.147	Drilling Overhead:	\$ 4,565	\$ -	\$ -	\$	4,565
8200.148	Miscellaneous:	\$ -	\$ -,	\$ Case Nos. 24543 8	\$1511	
8200.153	Contingency:	\$ _	\$ Avant Or	pase Nos. 24543 o Berating, LLC - Exh	1.5.00	

AFE # NM0113 - Royal Oak 25 Fed Com #502H

Intangible Completio	n	\$	-	\$	6,294,997	\$	-	\$	6,294,997
8300.205	Location & Roads:	\$	-	\$	5,294	\$	-	\$	5,294
8300.216	Cased Hole Logs & Surveys	\$	-	\$		\$	-	\$	-
8300.243	Analysis	\$	-	\$	12,645	\$	-	\$	12,645
8300.270	Stimulation:	\$	-	\$	1,483,399	\$	-	\$	1,483,399
8300.275	Proppant:	\$	-	\$	1,193,418	\$	-	\$	1,193,418
8300.207	Water:	\$	-	\$	932,358	\$	-	\$	932,358
8300.274	Water Transfer:	\$	-	\$	82,673	\$	-	\$	82,673
8300.266	Chemicals:	\$	-	\$	443,277	\$	-	\$	443,277
8300.209	Pump Down Services:	\$	-	\$	110,117	\$	-	\$	110,117
8300.214	Wireline/Perforating:	\$	-	\$	399,556	\$	-	\$	399,556
8300.203	Fuel, Power:	\$	-	\$	700,280	\$	-	\$	700,280
8300.210	Rental Equipment (Surface):	\$	-	\$	371,475	\$	-	\$	371,475
8300.277	Mancamp:	\$	-	\$	18,815	\$	-	\$	18,815
8300.250	Rental Equipment (Downhole):	\$	-	\$	43,431	\$	-	\$	43,431
8300.232	Disposal:	\$	-	\$	28,704	\$	-	\$	28,704
8300.276	Safety & Environmental:	\$	-	\$	6,876	\$	-	\$	6,876
8300.277	Consulting Services:	\$	-	\$	200,739	\$	-	\$	200,739
8300.212	Contract Labor:	\$	-	\$	30,506	\$	-	\$	30,506
8300.278	Roustabout Services:	\$	-	\$	1,581	\$	-	\$	1,581
8300.220	Company Supervision:	\$	-	\$	5,058	\$	-	\$	5,058
	Completions Rig:	\$	-	\$	39,516	\$	-	\$	39,516
8300.271	Coil Tubing Unit	\$	-	\$	111,338	\$	-	\$	111,338
	Flowback:	\$	-	\$	59,201	\$	-	\$	59,201
8300.229	Transportation:	\$	-	\$	14,742	\$	-	\$	14,742
8300.225	Contingency:	\$	-	\$	-	\$	-	\$	-
Intangible Facilities		\$		\$		\$	249,376	\$	249,376
8350.401	Title Work/Permit Fees:	\$	-	\$	-	\$	-	\$	-
8350.402	Damages/ROW:	\$	-	\$	-	\$	-	\$	-
8350.403	Location, Roads:	\$	-	\$	-	\$	499	\$	499
	Pipeline/Flowline Labor:	\$	-	\$	-	\$	-	\$	-
8350.406	Automation/Electrical Labor:	\$	-	\$	-	\$	-	\$	-
8350.407	Engineering/Technical Labor:	\$	-	\$	-	\$	56,823	\$	56,823
8350.408	Civil/Mechanical Labor:	\$	-	\$	-	\$	115,718	\$	115,718
8350.409	Commissioning Labor:	\$	-	\$	-	\$	-	\$	-
8350.410	Transportation:	\$	-	\$	-	\$	15,638	\$	15,638
	Equipment Rentals:	\$	-	\$	-	\$	9,982	\$	9,982
8350.411	Safety & Environmental:	\$	-	\$	-	\$	-	\$	-
8350.413	Contingency:	\$	-	\$	-	\$	50,716	\$	50,716
	TAL INTANGIBLE COSTS >>>	\$	2,856,908	\$	6,294,997	\$	249,376	\$	9,401,281
		, ,	=,==,==	_ ~	-,,	~	,	Ψ_	-, ,

TOTAL DRORE COSTS	\$ 4,049,990	\$ 6,583,684	\$ 1,065,027	\$ 11,698,701
TOTAL D&C&F COSTS >>>	Drilling	Completion	Facilities	Total

This Authority For Expenditure is based on cost estimates only. Billing will reflect your proportionate share of the actual invoice costs.

Company:	Working Interest:	
Signature:	Date:	
By:		



AFE:	NIMO117	Date:	May 15, 202

Well Name: Royal Oak 25 Fed Com #503H Projected MD/TVD: 19973 / 9650
Target: Bone Springs Spud to TD: 13.3 days

Target:Bone SpringsSpud to TD:13.3 daysCounty:LeaLateral Length:10,000State:NMStages:64

 SHL: Sec: 25, T-18S, R-33E; 320 FNL, 1460 FEL
 Total Proppant (ppf): 2,500

 BHL: Sec: 36, T-18S, R-33E; 100 FSL, 2310 FEL
 Total Fluid (gal/ft): 3,000

PROJECT DESCRIPTION:

The proposed AFE is for the Royal Oak 25 Fed Com #503H, a 2 section Bone Springs horizontal well to be drilled in Lea County, NM. The well is a 3 string casing design consisting of the following: 17.5" surface hole drilled on Fresh to 1300' and 13.375" 54.5# J-55 BTC casing will be set and cemented in place; 12.25" hole will then be drilled on Brine to 5300' and a split string of 9.625" 40# J-55 BTC and 9.625" 40# L-80 HC BTC casing will be set and cemented in place; 8.75" production hole will then be drilled on OBM to 19973' and a string of 5.5" 20# P-110 HC GBCD casing will be set and cemented in place. There will be 10000' of treatable lateral and the completions design will consist of +/-64 stages at 2500 lbs/ft & 3000 gals/ft. AFE includes associated costs for initial gas lift installation.

TOTAL

DRILLING: \$4,049,990

COMPLETIONS: \$6,583,684

FACILITIES: \$1,065,027

COMPLETED WELL COST: \$11,698,701

Signature:		Date:	
Name:	Jacob Nagy	Title:	Co-C.E.O.
Signature:		Date:	
	Skyler Gary		Co-C.E.O.
Name:	Skylei daiy	nue:	CO-C.E.O.
Signature:		Date:	
Name:	Pete Williams	Title:	C.F.O.
Signature:		Date:	
Name:	Braden Harris		S.V.P. Operations
ivallic.	Braden Harris	mic.	J. V.II . Operations

AFE # NM0117 - Royal Oak 25 Fed Com #503H

	TANGIBLE COSTS	Drilling	Completion	Facilities	Total
Tangible Drilling		\$ 1,193,082	\$ -	\$ -	\$ 1,193,082
8400.301	Surface Casing:	\$ 101,687	\$ -	\$ -	\$ 101,687
8400.302	Intermediate1 Casing:	\$ 317,853	\$ -	\$ -	\$ 317,853
8400.302	Intermediate2 Casing:	\$ -	\$ -	\$ -	\$ -
8400.303	Production Casing:	\$ 716,639	\$ -	\$ -	\$ 716,639
8400.340	Wellhead Equipment:	\$ 56,903	\$ -	\$ -	\$ 56,903
		\$ -	\$ -	\$ -	\$ -
Tangible Completion	on .	\$ -	\$ 288,687	\$ -	\$ 288,687
8400.308	Tubing:	\$ -	\$ 139,750	\$ -	\$ 139,750
8400.340	Wellhead Equip:	\$ -	\$ 107,841	\$ -	\$ 107,841
8400.312	Artificial Lift: Gas Lift	\$ -	\$ 41,096	\$ -	\$ 41,096
		\$ -	\$ -	\$ -	\$ -
Tangible Facility	•	\$ -	\$ -	\$ 815,651	\$ 815,651
8400.341	Vessels:	\$ -	\$ -	\$ 155,381	\$ 155,381
8400.342	Tanks:	\$ -	\$ -	\$ 71,306	\$ 71,306
8400.343	Flare:	\$ -	\$ -	\$ 19,963	\$ 19,963
8400.344	Compressors:	\$ -	\$ -	\$ 13,912	\$ 13,912
8400.316	Pipe/Valves/Fittings:	\$ -	\$ -	\$ 117,518	\$ 117,518
8400.328	Instrumentation/Meters:	\$ -	\$ -	\$ 36,201	\$ 36,201
8400.345	LACT Unit:	\$ -	\$ -	\$ -	\$ -
8400.346	Electrical Facility:	\$ -	\$ -	\$ -	\$ -
8400.347	Containment:	\$ -	\$ -	\$ 19,231	\$ 19,231
8400.348	Pump/Supplies:	\$ -	\$ -	\$ 29,247	\$ 29,247
8400.349	Pipelines:	\$ -	\$ -	\$ -	\$ -
8400.315	Flowlines:	\$ -	\$ -	\$ -	\$ -
8400.350	Instrument/Electrical Panel:	\$ -	\$ -	\$ 352,891	\$ 352,891
		\$ -	\$ -	\$ 	\$
	TOTAL TANGIBLE COSTS >>>	\$ 1,193,082	\$ 288,687	\$ 815,651	\$ 2,297,420

	INTANGIBLE COSTS	Drilling	Completion	Facilities		Total
tangible Drilling		\$ 2,856,908	\$ -	\$ -	\$	2,856,908
8200.111	Survey, Stake/Permit:	\$ 5,269	\$ -	\$ -	\$	5,269
8200.113	Damages/ROW:	\$ 7,903	\$ -	\$ -	\$	7,903
8200.149	Legal, Title, Etc.	\$ 10,538	\$ -	\$ -	\$	10,538
8200.152	Well Control Insurance:	\$ 7,903	\$ -	\$ -	\$	7,90
8200.112	Location:	\$ 91,542	\$ -	\$ -	\$	91,542
8200.103	Rig Move:	\$ 79,822	\$ -	\$ -	\$	79,82
8200.102	Drilling Daywork:	\$ 747,836	\$ -	\$ -	\$	747,83
8200.104	Fuel/Power:	\$ 147,341	\$ -	\$ -	\$	147,34
8200.116	Bits & BHA:	\$ 86,920	\$ -	\$ -	\$	86,92
8200.128	Directional:	\$ 218,427	\$ -	\$ -	\$	218,42
8200.117	Mud & Chemicals:	\$ 167,419	\$ -	\$ -	\$	167,41
8200.115	Mud - Drill Water:	\$ 4,967	\$ -	\$ -	\$	4,96
8200.169	Mud Brine:	\$ 23,458	\$ -	\$ -	\$	23,45
8200.170	Mud - Diesel:	\$ 107,021	\$ -	\$ -	\$	107,02
8200.119	Mud - Auxiliary:	\$ 29,566	\$ -	\$ -	\$	29,56
8200.164	Solids Control/Closed Loop:	\$ 99,261	\$ -	\$ -	\$	99,26
8200.158	Disposal:	\$ 183,135	\$ -	\$ -	\$	183,13
8200.124	Equipment Rental:	\$ 101,812	\$ -	\$ -	\$	101,81
8200.146	Mancamp:	\$ 42,800	\$ -	\$ -	\$	42,80
8200.137	Casing Services:	\$ 71,888	\$ -	\$ -	\$	71,88
8200.138	Cementing:	\$ 200,213	\$ -	\$ -	\$	200,21
8200.106	Transportation:	\$ 102,761	\$ -	\$ -	\$	102,76
8200.125	Inspection/Testing:	\$ 45,311	\$ -	\$ -	\$	45,31
8200.144	Company Supervision:	\$ 2,400	\$ -	\$ -	\$	2,40
8200.107	Consulting Services:	\$ 227,596	\$ -	\$ -	\$	227,59
8200.127	Contract Labor:	\$ 27,283	\$ -	\$ -	\$	27,28
8200.168	Roustabout Services:	\$ 2,150	\$ -	\$ -	\$	2,15
8200.136	Mudlogging:	\$ -	\$ -	\$ -	\$	
8200.143	Geo-Steering:	\$ 7,544	\$ -	\$ -	\$	7,54
8200.134	Open Hole Logging:	\$ -	\$ -	\$ -	\$	
8200.135	Coring & Analysis:	\$ -	\$ -	\$ -	\$	
8200.165	Safety & Environmental:	\$ 2,258	\$ -	\$ -	\$	2,25
8200.147	Drilling Overhead:	\$ 4,565	\$ -	\$ -	\$	4,56
8200.148	Miscellaneous:	\$ -	\$ -,	\$ Case Nos. 24543 8	\$1511	
8200.153	Contingency:	\$ _	\$ Avent Or	pase Nos. 24543 o perating LLC - Exh	1 24544 1 St O O	

AFE # NM0117 - Royal Oak 25 Fed Com #503H

Intangible Completio	n	\$ -	\$ 6,294,997	\$ -	\$ 6,294,997
8300.205	Location & Roads:	\$ -	\$ 5,294	\$ -	\$ 5.294
8300.216	Cased Hole Logs & Surveys	\$ -	\$ -	\$ -	\$ -
8300.243	Analysis	\$ -	\$ 12,645	\$ -	\$ 12,645
8300.270	Stimulation:	\$ -	\$ 1,483,399	\$ -	\$ 1,483,399
8300.275	Proppant:	\$ -	\$ 1,193,418	\$ -	\$ 1,193,418
8300.207	Water:	\$ -	\$ 932,358	\$ -	\$ 932,358
8300.274	Water Transfer:	\$ -	\$ 82,673	\$ -	\$ 82,673
8300.266	Chemicals:	\$ -	\$ 443,277	\$ -	\$ 443,277
8300.209	Pump Down Services:	\$ -	\$ 110,117	\$ -	\$ 110,117
8300.214	Wireline/Perforating:	\$ -	\$ 399,556	\$ -	\$ 399,556
8300.203	Fuel, Power:	\$ -	\$ 700,280	\$ -	\$ 700,280
8300.210	Rental Equipment (Surface):	\$ -	\$ 371,475	\$ -	\$ 371,475
8300.277	Mancamp:	\$ -	\$ 18,815	\$ -	\$ 18,815
8300.250	Rental Equipment (Downhole):	\$ -	\$ 43,431	\$ -	\$ 43,431
8300.232	Disposal:	\$ -	\$ 28,704	\$ -	\$ 28,704
8300.276	Safety & Environmental:	\$ -	\$ 6,876	\$ -	\$ 6,876
8300.277	Consulting Services:	\$ -	\$ 200,739	\$ -	\$ 200,739
8300.212	Contract Labor:	\$ -	\$ 30,506	\$ -	\$ 30,506
8300.278	Roustabout Services:	\$ -	\$ 1,581	\$ -	\$ 1,581
8300.220	Company Supervision:	\$ -	\$ 5,058	\$ -	\$ 5,058
8300.230	Completions Rig:	\$ -	\$ 39,516	\$ -	\$ 39,516
8300.271	Coil Tubing Unit	\$ -	\$ 111,338	\$ -	\$ 111,338
8300.273	Flowback:	\$ -	\$ 59,201	\$ -	\$ 59,201
8300.229	Transportation:	\$ -	\$ 14,742	\$ -	\$ 14,742
8300.225	Contingency:	\$ -	\$ -	\$ -	\$ -
Intangible Facilities		\$ -	\$ -	\$ 249,376	\$ 249,376
8350.401	Title Work/Permit Fees:	\$ -	\$ -	\$ -	\$ -
8350.402	Damages/ROW:	\$ -	\$ -	\$ -	\$ -
8350.403	Location, Roads:	\$ -	\$ -	\$ 499	\$ 499
8350.405	Pipeline/Flowline Labor:	\$ -	\$ -	\$ -	\$ -
8350.406	Automation/Electrical Labor:	\$ -	\$ -	\$ -	\$ -
8350.407	Engineering/Technical Labor:	\$ -	\$ -	\$ 56,823	\$ 56,823
8350.408	Civil/Mechanical Labor:	\$ -	\$ -	\$ 115,718	\$ 115,718
8350.409	Commissioning Labor:	\$ -	\$ -	\$ -	\$ -
8350.410	Transportation:	\$ -	\$ -	\$ 15,638	\$ 15,638
8350.404	Equipment Rentals:	\$ -	\$ -	\$ 9,982	\$ 9,982
8350.411	Safety & Environmental:	\$ -	\$ -	\$ -	\$ -
8350.413	Contingency:	\$ -	\$ -	\$ 50,716	\$ 50,716
TC	TAL INTANGIBLE COSTS >>>	\$ 2,856,908	\$ 6,294,997	\$ 249,376	\$ 9,401,281

TOTAL D&C&F COSTS >>>	\$ <i>4,049,990</i>	\$ 6,583,684	\$ 1,065,027	\$ 11,698,701
TOTAL D&C&F COSTS >>>	Drilling	Completion	Facilities	Total

This Authority For Expenditure is based on cost estimates only. Billing will reflect your proportionate share of the actual invoice costs.

Company:	Working Interest:	
Signature:	Date:	
By:		



AFE:	NM0121	Date:	May 15, 2023

Well Name: Royal Oak 25 Fed Com #504H Projected MD/TVD: 19973 / 9650
Target: Bone Springs Spud to TD: 13.3 days

Target:Bone SpringsSpud to TD:13.3 daysCounty:LeaLateral Length:10,000State:NMStages:64

 SHL: Sec: 25, T-18S, R-33E; 160 FNL, 1460 FEL
 Total Proppant (ppf): 2,500

 BHL: Sec: 36, T-18S, R-33E; 100 FSL, 990 FEL
 Total Fluid (gal/ft): 3,000

PROJECT DESCRIPTION:

The proposed AFE is for the Royal Oak 25 Fed Com #504H, a 2 section Bone Springs horizontal well to be drilled in Lea County, NM. The well is a 3 string casing design consisting of the following: 17.5" surface hole drilled on Fresh to 1300' and 13.375" 54.5# J-55 BTC casing will be set and cemented in place; 12.25" hole will then be drilled on Brine to 5300' and a split string of 9.625" 40# J-55 BTC and 9.625" 40# L-80 HC BTC casing will be set and cemented in place; 8.75" production hole will then be drilled on OBM to 19973' and a string of 5.5" 20# P-110 HC GBCD casing will be set and cemented in place. There will be 10000' of treatable lateral and the completions design will consist of +/-64 stages at 2500 lbs/ft & 3000 gals/ft. AFE includes associated costs for initial gas lift installation.

TOTAL

DRILLING: \$4,049,990

COMPLETIONS: \$6,583,684

FACILITIES: \$1,065,027

COMPLETED WELL COST: \$11,698,701

Signature:	Jacob Nagy	Date:	Co-C.E.O.
name:	Jacob Nagy	ritie:	CO-C.E.O.
Signature:		Date:	
Name:	Skyler Gary	Title:	Co-C.E.O.
Signature:		Date:	
_	Pete Williams		C.F.O.
Signature:		Date:	
Name:	Braden Harris	Title:	S.V.P. Operations

AFE # NM0121 - Royal Oak 25 Fed Com #504H

	TANGIBLE COSTS	Drilling	С	ompletion	Facilities	Total
Tangible Drilling		\$ 1,193,082	\$	-	\$ -	\$ 1,193,082
8400.30	1 Surface Casing:	\$ 101,687	\$	-	\$ -	\$ 101,687
8400.30	2 Intermediate1 Casing:	\$ 317,853	\$	-	\$ -	\$ 317,853
8400.30	2 Intermediate2 Casing:	\$ -	\$	-	\$ -	\$ -
8400.30	3 Production Casing:	\$ 716,639	\$	-	\$ -	\$ 716,639
8400.34	0 Wellhead Equipment:	\$ 56,903	\$	-	\$ -	\$ 56,903
		\$ -	\$	-	\$ -	\$ -
Tangible Complet	ion	\$ -	\$	288,687	\$ -	\$ 288,687
8400.30	8 Tubing:	\$ -	\$	139,750	\$ -	\$ 139,750
8400.34	0 Wellhead Equip:	\$ -	\$	107,841	\$ -	\$ 107,841
8400.31	2 Artificial Lift: Gas Lift	\$ -	\$	41,096	\$ -	\$ 41,096
		\$ -	\$	-	\$ -	\$ -
Tangible Facility		\$ -	\$	-	\$ 815,651	\$ 815,651
8400.34	1 Vessels:	\$ -	\$	-	\$ 155,381	\$ 155,381
8400.34	2 Tanks:	\$ -	\$	-	\$ 71,306	\$ 71,306
8400.34	3 Flare:	\$ -	\$	-	\$ 19,963	\$ 19,963
8400.34	4 Compressors:	\$ -	\$	-	\$ 13,912	\$ 13,912
8400.31	6 Pipe/Valves/Fittings:	\$ -	\$	-	\$ 117,518	\$ 117,518
8400.32	8 Instrumentation/Meters:	\$ -	\$	-	\$ 36,201	\$ 36,201
8400.34	5 LACT Unit:	\$ -	\$	-	\$ -	\$ -
8400.34	6 Electrical Facility:	\$ -	\$	-	\$ -	\$ -
8400.34	7 Containment:	\$ -	\$	-	\$ 19,231	\$ 19,231
8400.34	8 Pump/Supplies:	\$ -	\$	-	\$ 29,247	\$ 29,247
8400.34	9 Pipelines:	\$ -	\$	-	\$ -	\$ -
8400.31	5 Flowlines:	\$ -	\$	-	\$ -	\$ -
8400.35	0 Instrument/Electrical Panel:	\$ -	\$	-	\$ 352,891	\$ 352,891
		\$ 	\$		\$ 	\$
	TOTAL TANGIBLE COSTS >>>	\$ 1,193,082	\$	288,687	\$ 815,651	\$ 2,297,420

	INTANGIBLE COSTS	Drilling	Completion	Facilities		Total
tangible Drilling		\$ 2,856,908	\$ -	\$ -	\$	2,856,908
8200.111	Survey, Stake/Permit:	\$ 5,269	\$ -	\$ -	\$	5,269
8200.113	Damages/ROW:	\$ 7,903	\$ -	\$ -	\$	7,903
8200.149	Legal, Title, Etc.	\$ 10,538	\$ -	\$ -	\$	10,538
8200.152	Well Control Insurance:	\$ 7,903	\$ -	\$ -	\$	7,903
8200.112	Location:	\$ 91,542	\$ -	\$ -	\$	91,542
8200.103	Rig Move:	\$ 79,822	\$ -	\$ -	\$	79,822
8200.102	Drilling Daywork:	\$ 747,836	\$ -	\$ -	\$	747,836
8200.104	Fuel/Power:	\$ 147,341	\$ -	\$ -	\$	147,341
8200.116	Bits & BHA:	\$ 86,920	\$ -	\$ -	\$	86,920
8200.128	Directional:	\$ 218,427	\$ -	\$ -	\$	218,427
8200.117	Mud & Chemicals:	\$ 167,419	\$ -	\$ -	\$	167,419
8200.115	Mud - Drill Water:	\$ 4,967	\$ -	\$ -	\$	4,967
8200.169	Mud Brine:	\$ 23,458	\$ -	\$ -	\$	23,458
8200.170	Mud - Diesel:	\$ 107,021	\$ -	\$ -	\$	107,021
8200.119	Mud - Auxiliary:	\$ 29,566	\$ -	\$ -	\$	29,566
8200.164	Solids Control/Closed Loop:	\$ 99,261	\$ -	\$ -	\$	99,261
8200.158	Disposal:	\$ 183,135	\$ -	\$ -	\$	183,135
8200.124	Equipment Rental:	\$ 101,812	\$ -	\$ -	\$	101,812
8200.146	Mancamp:	\$ 42,800	\$ -	\$ -	\$	42,800
8200.137	Casing Services:	\$ 71,888	\$ -	\$ -	\$	71,888
8200.138	Cementing:	\$ 200,213	\$ -	\$ -	\$	200,213
8200.106	Transportation:	\$ 102,761	\$ -	\$ -	\$	102,761
8200.125	Inspection/Testing:	\$ 45,311	\$ -	\$ -	\$	45,311
8200.144	Company Supervision:	\$ 2,400	\$ -	\$ -	\$	2,400
8200.107	Consulting Services:	\$ 227,596	\$ -	\$ -	\$	227,596
8200.127	Contract Labor:	\$ 27,283	\$ -	\$ -	\$	27,283
8200.168	Roustabout Services:	\$ 2,150	\$ -	\$ -	\$	2,150
8200.136	Mudlogging:	\$ -	\$ -	\$ -	\$	
8200.143	Geo-Steering:	\$ 7,544	\$ -	\$ -	\$	7,544
8200.134	Open Hole Logging:	\$ -	\$ -	\$ -	\$	
8200.135	Coring & Analysis:	\$ -	\$ -	\$ -	\$	
8200.165	Safety & Environmental:	\$ 2,258	\$ -	\$ -	\$	2,258
8200.147	Drilling Overhead:	\$ 4,565	\$ -	\$ -	\$	4,565
8200.148	Miscellaneous:	\$ -	\$ -,	\$ Case Nos. 24543 8	\$1511	
8200.153	Contingency:	\$ _	\$ Avant Or	pase Nos. 24543 o Berating, LLC - Exh	1.5.00	

AFE # NM0121 - Royal Oak 25 Fed Com #504H

Intangible Completio	n	\$	-	\$	6,294,997	\$	-	\$	6,294,997
8300.205	Location & Roads:	\$	-	\$	5,294	\$	-	\$	5,294
8300.216	Cased Hole Logs & Surveys	\$	-	\$	-	\$	-	\$	-
8300.243	Analysis	\$	-	\$	12,645	\$	-	\$	12,645
8300.270	Stimulation:	\$	-	\$	1,483,399	\$	-	\$	1,483,399
8300.275	Proppant:	\$	-	\$	1,193,418	\$	-	\$	1,193,418
8300.207	Water:	\$	-	\$	932,358	\$	-	\$	932,358
8300.274	Water Transfer:	\$	-	\$	82,673	\$	-	\$	82,673
8300.266	Chemicals:	\$	-	\$	443,277	\$	-	\$	443,277
8300.209	Pump Down Services:	\$	-	\$	110,117	\$	-	\$	110,117
8300.214	Wireline/Perforating:	\$	-	\$	399,556	\$	-	\$	399,556
8300.203	Fuel, Power:	\$	-	\$	700,280	\$	-	\$	700,280
8300.210	Rental Equipment (Surface):	\$	-	\$	371,475	\$	-	\$	371,475
8300.277	Mancamp:	\$	-	\$	18,815	\$	-	\$	18,815
8300.250	Rental Equipment (Downhole):	\$	-	\$	43,431	\$	-	\$	43,431
8300.232	Disposal:	\$	-	\$	28,704	\$	-	\$	28,704
8300.276	Safety & Environmental:	\$	-	\$	6,876	\$	-	\$	6,876
8300.277	Consulting Services:	\$	-	\$	200,739	\$	-	\$	200,739
8300.212	Contract Labor:	\$	-	\$	30,506	\$	-	\$	30,506
8300.278	Roustabout Services:	\$	-	\$	1,581	\$	-	\$	1,581
8300.220	Company Supervision:	\$	-	\$	5,058	\$	-	\$	5,058
8300.230	Completions Rig:	\$	-	\$	39,516	\$	-	\$	39,516
8300.271	Coil Tubing Unit	\$	-	\$	111,338	\$	-	\$	111,338
8300.273	Flowback:	\$	-	\$	59,201	\$	-	\$	59,201
8300.229	Transportation:	\$	-	\$	14,742	\$	-	\$	14,742
8300.225	Contingency:	\$	-	\$	-	\$	-	\$	-
Intangible Facilities	•	\$	-	\$	-	\$	249,376	\$	249,376
8350.401	Title Work/Permit Fees:	\$	-	\$	-	\$	-	\$	-
8350.402	Damages/ROW:	\$	-	\$	-	\$	-	\$	-
8350.403	Location, Roads:	\$	-	\$	-	\$	499	\$	499
8350.405	Pipeline/Flowline Labor:	\$	-	\$	-	\$	-	\$	-
8350.406	Automation/Electrical Labor:	\$	-	\$	-	\$	-	\$	-
8350.407	Engineering/Technical Labor:	\$	-	\$	-	\$	56,823	\$	56,823
8350.408	Civil/Mechanical Labor:	\$	-	\$	-	\$	115,718	\$	115,718
8350.409	Commissioning Labor:	\$	-	\$	-	\$	-	\$	-
8350.410	Transportation:	\$	-	\$	-	\$	15,638	\$	15,638
	Equipment Rentals:	\$	-	\$	-	\$	9,982	\$	9,982
8350.411	Safety & Environmental:	\$	-	\$	-	\$	-	\$	-
8350.413	Contingency:	\$	-	\$	-	\$	50,716	\$	50,716
TC	TAL INTANGIBLE COSTS >>>	\$	2,856,908	\$	6,294,997	\$	249,376	\$	9,401,281
	THE INTRIBULE GOOTO FFF	Ψ	2,000,300	Ψ	0,234,331	Ψ	273,310	Ψ	J, TU 1, 20

TOTAL D&C&F COSTS >>>	\$ <i>4,049,990</i>	\$ 6,583,684	\$ 1,065,027	\$ 11,698,701
TOTAL D&C&F COSTS >>>	Drilling	Completion	Facilities	Total

This Authority For Expenditure is based on cost estimates only. Billing will reflect your proportionate share of the actual invoice costs.

Company:	Working Interest:	
Signature:	Date:	
By:		



AFE:	NM0098	Date:	May 15, 2023

Well Name: Royal Oak 25 Fed Com #601H Projected MD/TVD: 20473 / 10150

Target: Bone Springs Spud to TD: 13.6 days
County: Lea Lateral Length: 10,000
State: NM Stages: 64

 SHL: Sec: 25, T-18S, R-33E; 320 FNL, 1320 FWL
 Total Proppant (ppf): 2,500

 BHL: Sec: 36, T-18S, R-33E; 100 FSL, 990 FWL
 Total Fluid (gal/ft): 3,000

PROJECT DESCRIPTION:

The proposed AFE is for the Royal Oak 25 Fed Com #601H, a 2 section Bone Springs horizontal well to be drilled in Lea County, NM. The well is a 3 string casing design consisting of the following: 17.5" surface hole drilled on Fresh to 1300' and 13.375" 54.5# J-55 BTC casing will be set and cemented in place; 12.25" hole will then be drilled on Brine to 5300' and a split string of 9.625" 40# J-55 BTC and 9.625" 40# L-80 HC BTC casing will be set and cemented in place; 8.75" production hole will then be drilled on OBM to 20473' and a string of 5.5" 20# P-110 HC GBCD casing will be set and cemented in place. There will be 10000' of treatable lateral and the completions design will consist of +/-64 stages at 2500 lbs/ft & 3000 gals/ft. AFE includes associated costs for initial gas lift installation.

TOTAL

DRILLING: \$4,096,197

COMPLETIONS: \$6,591,877

FACILITIES: \$1,065,027

COMPLETED WELL COST: \$11,753,101

Signature:		Date:	
Name:	Jacob Nagy	Title:	Co-C.E.O.
Signature:		Date:	
Name:	Skyler Gary	Title:	Co-C.E.O.
C:t		Data	
Signature:	Pete Williams	Date:	C.F.O.
name:	Pete Williams	ritie:	C.F.O.
Signature:		Date:	
Name:	Braden Harris		S.V.P. Operations
ranne.	Didden Harris	ritic.	or this operations

AFE # NM0098 - Royal Oak 25 Fed Com #601H

	TANGIBLE COSTS	Drilling	С	ompletion	Facilities	Total
Tangible Drilling		\$ 1,210,943	\$	-	\$ -	\$ 1,210,943
8400.301	Surface Casing:	\$ 101,687	\$	-	\$ -	\$ 101,687
8400.302	Intermediate1 Casing:	\$ 317,853	\$	-	\$ -	\$ 317,853
8400.302	Intermediate2 Casing:	\$ -	\$	-	\$ -	\$ -
8400.303	Production Casing:	\$ 734,500	\$	-	\$ -	\$ 734,500
8400.340	Wellhead Equipment:	\$ 56,903	\$	-	\$ -	\$ 56,903
		\$ -	\$	-	\$ -	\$ -
Tangible Completion		\$ -	\$	296,064	\$ -	\$ 296,064
8400.308	Tubing:	\$ -	\$	147,127	\$ -	\$ 147,127
8400.340	Wellhead Equip:	\$ -	\$	107,841	\$ -	\$ 107,841
8400.312	Artificial Lift: Gas Lift	\$ -	\$	41,096	\$ -	\$ 41,096
		\$ -	\$	-	\$ -	\$ -
Tangible Facility		\$ -	\$	-	\$ 815,651	\$ 815,651
8400.341	Vessels:	\$ -	\$	-	\$ 155,381	\$ 155,381
8400.342	Tanks:	\$ -	\$	-	\$ 71,306	\$ 71,306
8400.343	Flare:	\$ -	\$	-	\$ 19,963	\$ 19,963
8400.344	Compressors:	\$ -	\$	-	\$ 13,912	\$ 13,912
8400.316	Pipe/Valves/Fittings:	\$ -	\$	-	\$ 117,518	\$ 117,518
8400.328	Instrumentation/Meters:	\$ -	\$	-	\$ 36,201	\$ 36,201
8400.345	LACT Unit:	\$ -	\$	-	\$ -	\$ -
8400.346	Electrical Facility:	\$ -	\$	-	\$ -	\$ -
8400.347	Containment:	\$ -	\$	-	\$ 19,231	\$ 19,231
8400.348	Pump/Supplies:	\$ -	\$	-	\$ 29,247	\$ 29,247
8400.349	Pipelines:	\$ -	\$	-	\$ -	\$ -
8400.315	Flowlines:	\$ -	\$	-	\$ -	\$ -
8400.350	Instrument/Electrical Panel:	\$ -	\$	-	\$ 352,891	\$ 352,891
		\$ 	\$		\$ 	\$
7	OTAL TANGIBLE COSTS >>>	\$ 1,210,943	\$	296,064	\$ 815,651	\$ 2,322,657

	INTANGIBLE COSTS	Drilling	Completion	Facilities		Total
ntangible Drilling		\$ 2,885,254	\$ -	\$ -	\$	2,885,254
8200.111	Survey, Stake/Permit:	\$ 5,269	\$ -	\$ -	\$	5,269
8200.113	Damages/ROW:	\$ 7,903	\$ -	\$ -	\$	7,903
8200.149	Legal, Title, Etc.	\$ 10,538	\$ -	\$ -	\$	10,538
8200.152	Well Control Insurance:	\$ 7,903	\$ -	\$ -	\$	7,903
8200.112	Location:	\$ 91,542	\$ -	\$ -	\$	91,542
8200.103	Rig Move:	\$ 79,822	\$ -	\$ -	\$	79,822
8200.102	Drilling Daywork:	\$ 759,602	\$ -	\$ -	\$	759,602
8200.104	Fuel/Power:	\$ 150,123	\$ -	\$ -	\$	150,123
8200.116	Bits & BHA:	\$ 87,190	\$ -	\$ -	\$	87,190
8200.128	Directional:	\$ 220,961	\$ -	\$ -	\$	220,961
8200.117	Mud & Chemicals:	\$ 168,315	\$ -	\$ -	\$	168,315
8200.115	Mud - Drill Water:	\$ 5,014	\$ -	\$ -	\$	5,014
8200.169	Mud Brine:	\$ 23,458	\$ -	\$ -	\$	23,458
8200.170	Mud - Diesel:	\$ 107,021	\$ -	\$ -	\$	107,021
8200.119	Mud - Auxiliary:	\$ 29,746	\$ -	\$ -	\$	29,746
8200.164	Solids Control/Closed Loop:	\$ 100,707	\$ -	\$ -	\$	100,707
8200.158	Disposal:	\$ 183,790	\$ -	\$ -	\$	183,790
8200.124	Equipment Rental:	\$ 103,414	\$ -	\$ -	\$	103,414
8200.146	Mancamp:	\$ 43,137	\$ -	\$ -	\$	43,137
8200.137	Casing Services:	\$ 71,962	\$ -	\$ -	\$	71,962
8200.138	Cementing:	\$ 200,213	\$ -	\$ -	\$	200,213
8200.106	Transportation:	\$ 104,341	\$ -	\$ -	\$	104,341
8200.125	Inspection/Testing:	\$ 45,311	\$ -	\$ -	\$	45,311
8200.144	Company Supervision:	\$ 2,400	\$ -	\$ -	\$	2,400
8200.107	Consulting Services:	\$ 231,619	\$ -	\$ -	\$	231,619
8200.127	Contract Labor:	\$ 27,283	\$ -	\$ -	\$	27,283
8200.168	Roustabout Services:	\$ 2,156	\$ -	\$ -	\$	2,156
8200.136	Mudlogging:	\$ -	\$ -	\$ -	\$	
8200.143	Geo-Steering:	\$ 7,589	\$ -	\$ -	\$	7,589
8200.134	Open Hole Logging:	\$ -	\$ -	\$ -	\$	
8200.135	Coring & Analysis:	\$ -	\$ -	\$ -	\$	
8200.165	Safety & Environmental:	\$ 2,288	\$ -	\$ -	\$	2,288
8200.147	Drilling Overhead:	\$ 4,638	\$ -	\$ -	\$	4,638
8200.148	Miscellaneous:	\$ -	\$ -	\$ Case Nos. 24543 ⁻ 8	\$1511	
8200.153	Contingency:	\$ _	\$ Avant Or	pase Nos. 24543 o perating LLC - Exh	1.5.00	

AFE # NM0098 - Royal Oak 25 Fed Com #601H

Intangible Completio	n	\$ -	\$ 6,295,813	\$ -	\$ 6,295,813
8300.205	Location & Roads:	\$ -	\$ 5,294	\$ -	\$ 5,294
8300.216	Cased Hole Logs & Surveys	\$ -	\$ -	\$ -	\$ -
8300.243	Analysis	\$ -	\$ 12,645	\$ -	\$ 12,645
8300.270	Stimulation:	\$ -	\$ 1,483,399	\$ -	\$ 1,483,399
8300.275	Proppant:	\$ -	\$ 1,193,418	\$ -	\$ 1,193,418
8300.207	Water:	\$ -	\$ 932,358	\$ -	\$ 932,358
8300.274	Water Transfer:	\$ -	\$ 82,673	\$ -	\$ 82,673
8300.266	Chemicals:	\$ -	\$ 443,277	\$ -	\$ 443,277
8300.209	Pump Down Services:	\$ -	\$ 110,117	\$ -	\$ 110,117
	Wireline/Perforating:	\$ -	\$ 399,556	\$ -	\$ 399,556
8300.203	Fuel, Power:	\$ -	\$ 700,280	\$ -	\$ 700,280
8300.210	Rental Equipment (Surface):	\$ -	\$ 371,475	\$ -	\$ 371,475
8300.277	Mancamp:	\$ -	\$ 18,815	\$ -	\$ 18,815
8300.250	Rental Equipment (Downhole):	\$ -	\$ 43,431	\$ -	\$ 43,431
8300.232	Disposal:	\$ -	\$ 28,704	\$ -	\$ 28,704
8300.276	Safety & Environmental:	\$ -	\$ 6,876	\$ -	\$ 6,876
8300.277	Consulting Services:	\$ -	\$ 200,739	\$ -	\$ 200,739
8300.212	Contract Labor:	\$ -	\$ 30,506	\$ -	\$ 30,506
8300.278	Roustabout Services:	\$ -	\$ 1,581	\$ -	\$ 1,581
8300.220	Company Supervision:	\$ -	\$ 5,058	\$ -	\$ 5,058
	Completions Rig:	\$ -	\$ 39,516	\$ -	\$ 39,516
8300.271	Coil Tubing Unit	\$ -	\$ 111,654	\$ -	\$ 111,654
8300.273	Flowback:	\$ -	\$ 59,201	\$ -	\$ 59,201
8300.229	Transportation:	\$ -	\$ 15,242	\$ -	\$ 15,242
8300.225	Contingency:	\$ -	\$ -	\$ -	\$ -
Intangible Facilities		\$ -	\$ -	\$ 249,376	\$ 249,376
8350.401	Title Work/Permit Fees:	\$ -	\$ -	\$ -	\$ -
8350.402	Damages/ROW:	\$ -	\$ -	\$ -	\$ -
8350.403	Location, Roads:	\$ -	\$ -	\$ 499	\$ 499
8350.405	Pipeline/Flowline Labor:	\$ -	\$ -	\$ -	\$ -
8350.406	Automation/Electrical Labor:	\$ -	\$ -	\$ -	\$ -
8350.407	Engineering/Technical Labor:	\$ -	\$ -	\$ 56,823	\$ 56,823
	Civil/Mechanical Labor:	\$ -	\$ -	\$ 115,718	\$ 115,718
8350.409	Commissioning Labor:	\$ -	\$ -	\$ -	\$ -
8350.410	Transportation:	\$ -	\$ -	\$ 15,638	\$ 15,638
8350.404	Equipment Rentals:	\$ -	\$ -	\$ 9,982	\$ 9,982
8350.411	Safety & Environmental:	\$ -	\$ -	\$ -	\$ -
8350.413	Contingency:	\$ -	\$ -	\$ 50,716	\$ 50,716
	TAL INTANGIBLE COSTS >>>	\$ 2,885,254	\$ 6,295,813	\$ 249,376	\$ 9,430,443

TOTAL D&C&F COSTS >>>	\$ 4,096,197	\$ 6,591,877	\$ 1,065,027	\$ 11,753,101
TOTAL DACAF COSTS >>>	Drilling	Completion	Facilities	Total

This Authority For Expenditure is based on cost estimates only. Billing will reflect your proportionate share of the actual invoice costs.

Company:	Working Interest:	
Signature:	Date:	
D		



AFE: NM0114	Date:	May 15, 2023
-------------	-------	--------------

Well Name: Royal Oak 25 Fed Com #602H Projected MD/TVD: 20473 / 10150
Target: Bone Springs Spud to TD: 13.6 days

Target: Bone Springs Spud to TD: 13.6 days
County: Lea Lateral Length: 10,000
State: NM Stages: 64

 SHL: Sec: 25, T-18S, R-33E; 160 FNL, 1320 FWL
 Total Proppant (ppf): 2,500

 BHL: Sec: 36, T-18S, R-33E; 100 FSL, 2310 FWL
 Total Fluid (gal/ft): 3,000

PROJECT DESCRIPTION:

The proposed AFE is for the Royal Oak 25 Fed Com #602H, a 2 section Bone Springs horizontal well to be drilled in Lea County, NM. The well is a 3 string casing design consisting of the following: 17.5" surface hole drilled on Fresh to 1300' and 13.375" 54.5# J-55 BTC casing will be set and cemented in place; 12.25" hole will then be drilled on Brine to 5300' and a split string of 9.625" 40# J-55 BTC and 9.625" 40# L-80 HC BTC casing will be set and cemented in place; 8.75" production hole will then be drilled on OBM to 20473' and a string of 5.5" 20# P-110 HC GBCD casing will be set and cemented in place. There will be 10000' of treatable lateral and the completions design will consist of +/-64 stages at 2500 lbs/ft & 3000 gals/ft. AFE includes associated costs for initial gas lift installation.

TOTAL

DRILLING: \$4,096,197

COMPLETIONS: \$6,591,877

FACILITIES: \$1,065,027

COMPLETED WELL COST: \$11,753,101

Signature:		Date:	0.050
Name:	Jacob Nagy	Title:	Co-C.E.O.
Signature:		Date:	
Name:	Skyler Gary	Title:	Co-C.E.O.
Signature:		Date:	
Name:	Pete Williams		C.F.O.
Signature:		Date:	
Name:	Braden Harris	Title:	S.V.P. Operations

AFE # NM0114 - Royal Oak 25 Fed Com #602H

	TANGIBLE COSTS	Drilling	С	ompletion	npletion Facilities		Total
Tangible Drilling		\$ 1,210,943	\$	-	\$	-	\$ 1,210,943
8400.301	Surface Casing:	\$ 101,687	\$	-	\$	-	\$ 101,687
8400.302	Intermediate1 Casing:	\$ 317,853	\$	-	\$	-	\$ 317,853
8400.302	Intermediate2 Casing:	\$ -	\$	-	\$	-	\$ -
8400.303	Production Casing:	\$ 734,500	\$	-	\$	-	\$ 734,500
8400.340	Wellhead Equipment:	\$ 56,903	\$	-	\$	-	\$ 56,903
		\$ -	\$	-	\$	-	\$ -
Tangible Completion		\$ -	\$	296,064	\$	-	\$ 296,064
8400.308	Tubing:	\$ -	\$	147,127	\$	-	\$ 147,127
8400.340	Wellhead Equip:	\$ -	\$	107,841	\$	-	\$ 107,841
8400.312	Artificial Lift: Gas Lift	\$ -	\$	41,096	\$	-	\$ 41,096
		\$ -	\$	-	\$	-	\$ -
Tangible Facility		\$ -	\$	-	\$	815,651	\$ 815,651
8400.341	Vessels:	\$ -	\$	-	\$	155,381	\$ 155,381
8400.342	Tanks:	\$ -	\$	-	\$	71,306	\$ 71,306
8400.343	Flare:	\$ -	\$	-	\$	19,963	\$ 19,963
8400.344	Compressors:	\$ -	\$	-	\$	13,912	\$ 13,912
8400.316	Pipe/Valves/Fittings:	\$ -	\$	-	\$	117,518	\$ 117,518
8400.328	Instrumentation/Meters:	\$ -	\$	-	\$	36,201	\$ 36,201
8400.345	LACT Unit:	\$ -	\$	-	\$	-	\$ -
8400.346	Electrical Facility:	\$ -	\$	-	\$	-	\$ -
8400.347	Containment:	\$ -	\$	-	\$	19,231	\$ 19,231
8400.348	Pump/Supplies:	\$ -	\$	-	\$	29,247	\$ 29,247
8400.349	Pipelines:	\$ -	\$	-	\$	-	\$ -
8400.315	Flowlines:	\$ -	\$	-	\$	-	\$ -
8400.350	Instrument/Electrical Panel:	\$ -	\$	-	\$	352,891	\$ 352,891
		\$ 	\$		\$		\$
7	OTAL TANGIBLE COSTS >>>	\$ 1,210,943	\$	296,064	\$	815,651	\$ 2,322,657

	INTANGIBLE COSTS	Drilling	Completion	Facilities		Total
ntangible Drilling		\$ 2,885,254	\$ -	\$ -	\$	2,885,254
8200.111	Survey, Stake/Permit:	\$ 5,269	\$ -	\$ -	\$	5,269
8200.113	Damages/ROW:	\$ 7,903	\$ -	\$ -	\$	7,903
8200.149	Legal, Title, Etc.	\$ 10,538	\$ -	\$ -	\$	10,538
8200.152	Well Control Insurance:	\$ 7,903	\$ -	\$ -	\$	7,903
8200.112	Location:	\$ 91,542	\$ -	\$ -	\$	91,542
8200.103	Rig Move:	\$ 79,822	\$ -	\$ -	\$	79,822
8200.102	Drilling Daywork:	\$ 759,602	\$ -	\$ -	\$	759,602
8200.104	Fuel/Power:	\$ 150,123	\$ -	\$ -	\$	150,123
8200.116	Bits & BHA:	\$ 87,190	\$ -	\$ -	\$	87,190
8200.128	Directional:	\$ 220,961	\$ -	\$ -	\$	220,961
8200.117	Mud & Chemicals:	\$ 168,315	\$ -	\$ -	\$	168,315
8200.115	Mud - Drill Water:	\$ 5,014	\$ -	\$ -	\$	5,014
8200.169	Mud Brine:	\$ 23,458	\$ -	\$ -	\$	23,458
8200.170	Mud - Diesel:	\$ 107,021	\$ -	\$ -	\$	107,021
8200.119	Mud - Auxiliary:	\$ 29,746	\$ -	\$ -	\$	29,746
8200.164	Solids Control/Closed Loop:	\$ 100,707	\$ -	\$ -	\$	100,707
8200.158	Disposal:	\$ 183,790	\$ -	\$ -	\$	183,790
8200.124	Equipment Rental:	\$ 103,414	\$ -	\$ -	\$	103,414
8200.146	Mancamp:	\$ 43,137	\$ -	\$ -	\$	43,137
8200.137	Casing Services:	\$ 71,962	\$ -	\$ -	\$	71,962
8200.138	Cementing:	\$ 200,213	\$ -	\$ -	\$	200,213
8200.106	Transportation:	\$ 104,341	\$ -	\$ -	\$	104,341
8200.125	Inspection/Testing:	\$ 45,311	\$ -	\$ -	\$	45,311
8200.144	Company Supervision:	\$ 2,400	\$ -	\$ -	\$	2,400
8200.107	Consulting Services:	\$ 231,619	\$ -	\$ -	\$	231,619
8200.127	Contract Labor:	\$ 27,283	\$ -	\$ -	\$	27,283
8200.168	Roustabout Services:	\$ 2,156	\$ -	\$ -	\$	2,156
8200.136	Mudlogging:	\$ -	\$ -	\$ -	\$	
8200.143	Geo-Steering:	\$ 7,589	\$ -	\$ -	\$	7,589
8200.134	Open Hole Logging:	\$ -	\$ -	\$ -	\$	
8200.135	Coring & Analysis:	\$ -	\$ -	\$ -	\$	
8200.165	Safety & Environmental:	\$ 2,288	\$ -	\$ -	\$	2,288
8200.147	Drilling Overhead:	\$ 4,638	\$ -	\$ -	\$	4,638
8200.148	Miscellaneous:	\$ -	\$ -	\$ Case Nos. 24543 ⁻ 8	\$1511	
8200.153	Contingency:	\$ _	\$ Avant Or	pase Nos. 24543 o perating LLC - Exh	1.5.00	

AFE # NM0114 - Royal Oak 25 Fed Com #602H

Intangible Completion	n	\$ -	\$ 6,295,813	\$ -	\$ 6,295,813
8300.205	Location & Roads:	\$ -	\$ 5,294	\$ -	\$ 5,294
8300.216	Cased Hole Logs & Surveys	\$ -	\$ -	\$ -	\$ -
8300.243	Analysis	\$ -	\$ 12,645	\$ -	\$ 12,645
8300.270	Stimulation:	\$ -	\$ 1,483,399	\$ -	\$ 1,483,399
8300.275	Proppant:	\$ -	\$ 1,193,418	\$ -	\$ 1,193,418
8300.207	Water:	\$ -	\$ 932,358	\$ -	\$ 932,358
8300.274	Water Transfer:	\$ -	\$ 82,673	\$ -	\$ 82,673
8300.266	Chemicals:	\$ -	\$ 443,277	\$ -	\$ 443,277
8300.209	Pump Down Services:	\$ -	\$ 110,117	\$ -	\$ 110,117
8300.214	Wireline/Perforating:	\$ -	\$ 399,556	\$ -	\$ 399,556
8300.203	Fuel, Power:	\$ -	\$ 700,280	\$ -	\$ 700,280
8300.210	Rental Equipment (Surface):	\$ -	\$ 371,475	\$ -	\$ 371,475
8300.277	Mancamp:	\$ -	\$ 18,815	\$ -	\$ 18,815
8300.250	Rental Equipment (Downhole):	\$ -	\$ 43,431	\$ -	\$ 43,431
8300.232	Disposal:	\$ -	\$ 28,704	\$ -	\$ 28,704
8300.276	Safety & Environmental:	\$ -	\$ 6,876	\$ -	\$ 6,876
8300.277	Consulting Services:	\$ -	\$ 200,739	\$ -	\$ 200,739
8300.212	Contract Labor:	\$ -	\$ 30,506	\$ -	\$ 30,506
8300.278	Roustabout Services:	\$ -	\$ 1,581	\$ -	\$ 1,581
8300.220	Company Supervision:	\$ -	\$ 5,058	\$ -	\$ 5,058
8300.230	Completions Rig:	\$ -	\$ 39,516	\$ -	\$ 39,516
8300.271	Coil Tubing Unit	\$ -	\$ 111,654	\$ -	\$ 111,654
8300.273	Flowback:	\$ -	\$ 59,201	\$ -	\$ 59,201
8300.229	Transportation:	\$ -	\$ 15,242	\$ -	\$ 15,242
8300.225	Contingency:	\$ -	\$ -	\$ -	\$ -
Intangible Facilities		\$ -	\$ -	\$ 249,376	\$ 249,376
8350.401	Title Work/Permit Fees:	\$ -	\$ -	\$ -	\$ -
8350.402	Damages/ROW:	\$ -	\$ -	\$ -	\$ -
8350.403	Location, Roads:	\$ -	\$ -	\$ 499	\$ 499
8350.405	Pipeline/Flowline Labor:	\$ -	\$ -	\$ -	\$ -
8350.406	Automation/Electrical Labor:	\$ -	\$ -	\$ -	\$ -
8350.407	Engineering/Technical Labor:	\$ -	\$ -	\$ 56,823	\$ 56,823
8350.408	Civil/Mechanical Labor:	\$ -	\$ -	\$ 115,718	\$ 115,718
8350.409	Commissioning Labor:	\$ -	\$ -	\$ -	\$ -
8350.410	Transportation:	\$ -	\$ -	\$ 15,638	\$ 15,638
8350.404	Equipment Rentals:	\$ -	\$ -	\$ 9,982	\$ 9,982
8350.411	Safety & Environmental:	\$ -	\$ -	\$ -	\$ -
8350.413	Contingency:	\$ -	\$ -	\$ 50,716	\$ 50,716
TC	TAL INTANGIBLE COSTS >>>	\$ 2,885,254	\$ 6,295,813	\$ 249,376	\$ 9,430,443

TOTAL D&C&F COSTS >>>	\$ 4,096,197	\$ 6,591,877	\$ 1,065,027	\$ 11,753,101
	Drilling	Completion	Facilities	Total

This Authority For Expenditure is based on cost estimates only. Billing will reflect your proportionate share of the actual invoice costs.

Company:	Working Interest:	
Signature:	Date:	
2		
Bv:		



AFE: NM0118 Date: May 15, 2023

Well Name: Royal Oak 25 Fed Com #603H Projected MD/TVD: 20473 / 10150
Target: Bone Springs Spud to TD: 13.6 days

County: Lea Lateral Length: 10,000
State: NM Stages: 64

 SHL: Sec: 25, T-18S, R-33E; 320 FNL, 1440 FEL
 Total Proppant (ppf): 2,500

 BHL: Sec: 36, T-18S, R-33E; 100 FSL, 1650 FEL
 Total Fluid (gal/ft): 3,000

PROJECT DESCRIPTION:

The proposed AFE is for the Royal Oak 25 Fed Com #603H, a 2 section Bone Springs horizontal well to be drilled in Lea County, NM. The well is a 3 string casing design consisting of the following: 17.5" surface hole drilled on Fresh to 1300' and 13.375" 54.5# J-55 BTC casing will be set and cemented in place; 12.25" hole will then be drilled on Brine to 5300' and a split string of 9.625" 40# J-55 BTC and 9.625" 40# L-80 HC BTC casing will be set and cemented in place; 8.75" production hole will then be drilled on OBM to 20473' and a string of 5.5" 20# P-110 HC GBCD casing will be set and cemented in place. There will be 10000' of treatable lateral and the completions design will consist of +/-64 stages at 2500 lbs/ft & 3000 gals/ft. AFE includes associated costs for initial gas lift installation.

TOTAL

DRILLING: \$4,096,197

COMPLETIONS: \$6,591,877

FACILITIES: \$1,065,027

COMPLETED WELL COST: \$11,753,101

Signature: Name:	Jacob Nagy	Date: Co-C.E.O.	
Signature:		Date:	
Name:	Skyler Gary	Title: Co-C.E.O.	_
Signature: Name:	Pete Williams	Date: Title: C.F.O.	_
Signature:		Date:	
Name:	Braden Harris	Title: S.V.P. Operations	

AFE # NM0118 - Royal Oak 25 Fed Com #603H

	TANGIBLE COSTS	Drilling	Completion		Facilities		Total
Tangible Drilling		\$ 1,210,943	\$	-	\$	-	\$ 1,210,943
8400.301	Surface Casing:	\$ 101,687	\$	-	\$	-	\$ 101,687
8400.302	Intermediate1 Casing:	\$ 317,853	\$	-	\$	-	\$ 317,853
8400.302	Intermediate2 Casing:	\$ -	\$	-	\$	-	\$ -
8400.303	Production Casing:	\$ 734,500	\$	-	\$	-	\$ 734,500
8400.340	Wellhead Equipment:	\$ 56,903	\$	-	\$	-	\$ 56,903
		\$ -	\$	-	\$	-	\$ -
Tangible Completio	1	\$ -	\$	296,064	\$	-	\$ 296,064
8400.308	Tubing:	\$ -	\$	147,127	\$	-	\$ 147,127
8400.340	Wellhead Equip:	\$ -	\$	107,841	\$	-	\$ 107,841
8400.312	Artificial Lift: Gas Lift	\$ -	\$	41,096	\$	-	\$ 41,096
		\$ -	\$	-	\$	-	\$ -
Tangible Facility		\$ -	\$	-	\$	815,651	\$ 815,651
8400.341	Vessels:	\$ -	\$	-	\$	155,381	\$ 155,381
8400.342	Tanks:	\$ -	\$	-	\$	71,306	\$ 71,306
8400.343	Flare:	\$ -	\$	-	\$	19,963	\$ 19,963
8400.344	Compressors:	\$ -	\$	-	\$	13,912	\$ 13,912
8400.316	Pipe/Valves/Fittings:	\$ -	\$	-	\$	117,518	\$ 117,518
8400.328	Instrumentation/Meters:	\$ -	\$	-	\$	36,201	\$ 36,201
8400.345	LACT Unit:	\$ -	\$	-	\$	-	\$ -
8400.346	Electrical Facility:	\$ -	\$	-	\$	-	\$ -
8400.347	Containment:	\$ -	\$	-	\$	19,231	\$ 19,231
8400.348	Pump/Supplies:	\$ -	\$	-	\$	29,247	\$ 29,247
8400.349	Pipelines:	\$ -	\$	-	\$	-	\$ -
8400.315	Flowlines:	\$ -	\$	-	\$	-	\$ -
8400.350	Instrument/Electrical Panel:	\$ -	\$	-	\$	352,891	\$ 352,891
		\$ 	\$	-	\$		\$
	TOTAL TANGIBLE COSTS >>>	\$ 1,210,943	\$	296,064	\$	815,651	\$ 2,322,657

	INTANGIBLE COSTS	Drilling	Completion	Facilities		Total
tangible Drilling		\$ 2,885,254	\$ -	\$ -	\$	2,885,254
8200.111	Survey, Stake/Permit:	\$ 5,269	\$ -	\$ -	\$	5,269
8200.113	Damages/ROW:	\$ 7,903	\$ -	\$ -	\$	7,90
8200.149	Legal, Title, Etc.	\$ 10,538	\$ -	\$ -	\$	10,53
8200.152	Well Control Insurance:	\$ 7,903	\$ -	\$ -	\$	7,90
8200.112	Location:	\$ 91,542	\$ -	\$ -	\$	91,54
8200.103	Rig Move:	\$ 79,822	\$ -	\$ -	\$	79,82
8200.102	Drilling Daywork:	\$ 759,602	\$ -	\$ -	\$	759,60
8200.104	Fuel/Power:	\$ 150,123	\$ -	\$ -	\$	150,12
8200.116	Bits & BHA:	\$ 87,190	\$ -	\$ -	\$	87,19
8200.128	Directional:	\$ 220,961	\$ -	\$ -	\$	220,96
8200.117	Mud & Chemicals:	\$ 168,315	\$ -	\$ -	\$	168,31
8200.115	Mud - Drill Water:	\$ 5,014	\$ -	\$ -	\$	5,01
8200.169	Mud Brine:	\$ 23,458	\$ -	\$ -	\$	23,45
8200.170	Mud - Diesel:	\$ 107,021	\$ -	\$ -	\$	107,02
8200.119	Mud - Auxiliary:	\$ 29,746	\$ -	\$ -	\$	29,74
8200.164	Solids Control/Closed Loop:	\$ 100,707	\$ -	\$ -	\$	100,70
8200.158	Disposal:	\$ 183,790	\$ -	\$ -	\$	183,79
8200.124	Equipment Rental:	\$ 103,414	\$ -	\$ -	\$	103,41
8200.146	Mancamp:	\$ 43,137	\$ -	\$ -	\$	43,13
8200.137	Casing Services:	\$ 71,962	\$ -	\$ -	\$	71,96
8200.138	Cementing:	\$ 200,213	\$ -	\$ -	\$	200,21
8200.106	Transportation:	\$ 104,341	\$ -	\$ -	\$	104,34
8200.125	Inspection/Testing:	\$ 45,311	\$ -	\$ -	\$	45,31
8200.144	Company Supervision:	\$ 2,400	\$ -	\$ -	\$	2,40
8200.107	Consulting Services:	\$ 231,619	\$ -	\$ -	\$	231,61
8200.127	Contract Labor:	\$ 27,283	\$ -	\$ -	\$	27,28
8200.168	Roustabout Services:	\$ 2,156	\$ -	\$ -	\$	2,15
8200.136	Mudlogging:	\$ -	\$ -	\$ -	\$	
8200.143	Geo-Steering:	\$ 7,589	\$ -	\$ -	\$	7,58
8200.134	Open Hole Logging:	\$ -	\$ -	\$ -	\$	
8200.135	Coring & Analysis:	\$ -	\$ -	\$ -	\$	
8200.165	Safety & Environmental:	\$ 2,288	\$ -	\$ -	\$	2,28
8200.147	Drilling Overhead:	\$ 4,638	\$ -	\$ -	\$	4,63
8200.148	Miscellaneous:	\$ -		\$ Case Nos. 24543 8	\$1511	
8200.153	Contingency:	\$ _	\$ Ayant Or	Jase Nos. 24543 o Lerating, LLC - Exh	1 24544 1 \$ 0 0	

AFE # NM0118 - Royal Oak 25 Fed Com #603H

Intangible Completio	n	\$ -	\$ 6,295,813	\$ -	\$ 6,295,813
8300.205	Location & Roads:	\$ -	\$ 5,294	\$ -	\$ 5,294
8300.216	Cased Hole Logs & Surveys	\$ -	\$ -	\$ -	\$ -
8300.243	Analysis	\$ -	\$ 12,645	\$ -	\$ 12,645
8300.270	Stimulation:	\$ -	\$ 1,483,399	\$ -	\$ 1,483,399
8300.275	Proppant:	\$ -	\$ 1,193,418	\$ -	\$ 1,193,418
8300.207	Water:	\$ -	\$ 932,358	\$ -	\$ 932,358
8300.274	Water Transfer:	\$ -	\$ 82,673	\$ -	\$ 82,673
8300.266	Chemicals:	\$ -	\$ 443,277	\$ -	\$ 443,277
8300.209	Pump Down Services:	\$ -	\$ 110,117	\$ -	\$ 110,117
8300.214	Wireline/Perforating:	\$ -	\$ 399,556	\$ -	\$ 399,556
8300.203	Fuel, Power:	\$ -	\$ 700,280	\$ -	\$ 700,280
8300.210	Rental Equipment (Surface):	\$ -	\$ 371,475	\$ -	\$ 371,475
8300.277	Mancamp:	\$ -	\$ 18,815	\$ -	\$ 18,815
8300.250	Rental Equipment (Downhole):	\$ -	\$ 43,431	\$ -	\$ 43,431
8300.232	Disposal:	\$ -	\$ 28,704	\$ -	\$ 28,704
8300.276	Safety & Environmental:	\$ -	\$ 6,876	\$ -	\$ 6,876
8300.277	Consulting Services:	\$ -	\$ 200,739	\$ -	\$ 200,739
8300.212	Contract Labor:	\$ -	\$ 30,506	\$ -	\$ 30,506
8300.278	Roustabout Services:	\$ -	\$ 1,581	\$ -	\$ 1,581
8300.220	Company Supervision:	\$ -	\$ 5,058	\$ -	\$ 5,058
8300.230	Completions Rig:	\$ -	\$ 39,516	\$ -	\$ 39,516
8300.271	Coil Tubing Unit	\$ -	\$ 111,654	\$ -	\$ 111,654
8300.273	Flowback:	\$ -	\$ 59,201	\$ -	\$ 59,201
8300.229	Transportation:	\$ -	\$ 15,242	\$ -	\$ 15,242
8300.225	Contingency:	\$ -	\$ -	\$ -	\$ -
Intangible Facilities		\$ -	\$ -	\$ 249,376	\$ 249,376
8350.401	Title Work/Permit Fees:	\$ -	\$ -	\$ -	\$ -
8350.402	Damages/ROW:	\$ -	\$ -	\$ -	\$ -
8350.403	Location, Roads:	\$ -	\$ -	\$ 499	\$ 499
8350.405	Pipeline/Flowline Labor:	\$ -	\$ -	\$ -	\$ -
8350.406	Automation/Electrical Labor:	\$ -	\$ -	\$ -	\$ -
8350.407	Engineering/Technical Labor:	\$ -	\$ -	\$ 56,823	\$ 56,823
8350.408	Civil/Mechanical Labor:	\$ -	\$ -	\$ 115,718	\$ 115,718
8350.409	Commissioning Labor:	\$ -	\$ -	\$ -	\$ -
8350.410	Transportation:	\$ -	\$ -	\$ 15,638	\$ 15,638
8350.404	Equipment Rentals:	\$ -	\$ -	\$ 9,982	\$ 9,982
8350.411	Safety & Environmental:	\$ -	\$ -	\$ -	\$ -
8350.413	Contingency:	\$ -	\$ -	\$ 50,716	\$ 50,716
TC	TAL INTANGIBLE COSTS >>>	\$ 2,885,254	\$ 6,295,813	\$ 249,376	\$ 9,430,443

TOTAL D&C&F COSTS >>>	\$ 4,096,197	\$ 6,591,877	\$ 1,065,027	\$ 11,753,101
	Drilling	Completion	Facilities	Total

This Authority For Expenditure is based on cost estimates only. Billing will reflect your proportionate share of the actual invoice costs.

Company:	Working Interest:	
Signature:	Date:	
By:		



AFE: NM0122 Date: May 15, 2023

Well Name: Royal Oak 25 Fed Com #604H Projected MD/TVD: 20473 / 10150
Target: Bone Springs Spud to TD: 13.6 days

County: Lea Lateral Length: 10,000
State: NM Stages: 64

 SHL: Sec: 25, T-18S, R-33E; 160 FNL, 1440 FEL
 Total Proppant (ppf): 2,500

 BHL: Sec: 36, T-18S, R-33E; 100 FSL, 330 FEL
 Total Fluid (gal/ft): 3,000

PROJECT DESCRIPTION:

The proposed AFE is for the Royal Oak 25 Fed Com #604H, a 2 section Bone Springs horizontal well to be drilled in Lea County, NM. The well is a 3 string casing design consisting of the following: 17.5" surface hole drilled on Fresh to 1300' and 13.375" 54.5# J-55 BTC casing will be set and cemented in place; 12.25" hole will then be drilled on Brine to 5300' and a split string of 9.625" 40# J-55 BTC and 9.625" 40# L-80 HC BTC casing will be set and cemented in place; 8.75" production hole will then be drilled on OBM to 20473' and a string of 5.5" 20# P-110 HC GBCD casing will be set and cemented in place. There will be 10000' of treatable lateral and the completions design will consist of +/-64 stages at 2500 lbs/ft & 3000 gals/ft. AFE includes associated costs for initial gas lift installation.

TOTAL

DRILLING: \$4,096,197

COMPLETIONS: \$6,591,877

FACILITIES: \$1,065,027

COMPLETED WELL COST: \$11,753,101

Signature: Name:	Jacob Nagy	Date: Title:	Co-C.E.O.
Signature:		Date:	
Name:	Skyler Gary	Title:	Co-C.E.O.
Signature:		Date:	
Name:	Pete Williams	Title:	C.F.O.
Signature:		Date:	
Name:	Braden Harris	Title:	S.V.P. Operations

AFE # NM0122 - Royal Oak 25 Fed Com #604H

	TANGIBLE COSTS	Drilling	С	ompletion	Facilities	Total
Tangible Drilling		\$ 1,210,943	\$	-	\$ -	\$ 1,210,943
8400.301	Surface Casing:	\$ 101,687	\$	-	\$ -	\$ 101,687
8400.302	Intermediate1 Casing:	\$ 317,853	\$	-	\$ -	\$ 317,853
8400.302	Intermediate2 Casing:	\$ -	\$	-	\$ -	\$ -
8400.303	Production Casing:	\$ 734,500	\$	-	\$ -	\$ 734,500
8400.340	Wellhead Equipment:	\$ 56,903	\$	-	\$ -	\$ 56,903
		\$ -	\$	-	\$ -	\$ -
Tangible Completio	1	\$ -	\$	296,064	\$ -	\$ 296,064
8400.308	Tubing:	\$ -	\$	147,127	\$ -	\$ 147,127
8400.340	Wellhead Equip:	\$ -	\$	107,841	\$ -	\$ 107,841
8400.312	Artificial Lift: Gas Lift	\$ -	\$	41,096	\$ -	\$ 41,096
		\$ -	\$	-	\$ -	\$ -
Tangible Facility	•	\$ -	\$	-	\$ 815,651	\$ 815,651
8400.341	Vessels:	\$ -	\$	-	\$ 155,381	\$ 155,381
8400.342	Tanks:	\$ -	\$	-	\$ 71,306	\$ 71,306
8400.343	Flare:	\$ -	\$	-	\$ 19,963	\$ 19,963
8400.344	Compressors:	\$ -	\$	-	\$ 13,912	\$ 13,912
8400.316	Pipe/Valves/Fittings:	\$ -	\$	-	\$ 117,518	\$ 117,518
8400.328	Instrumentation/Meters:	\$ -	\$	-	\$ 36,201	\$ 36,201
8400.345	LACT Unit:	\$ -	\$	-	\$ -	\$ -
8400.346	Electrical Facility:	\$ -	\$	-	\$ -	\$ -
8400.347	Containment:	\$ -	\$	-	\$ 19,231	\$ 19,231
8400.348	Pump/Supplies:	\$ -	\$	-	\$ 29,247	\$ 29,247
8400.349	Pipelines:	\$ -	\$	-	\$ -	\$ -
8400.315	Flowlines:	\$ -	\$	-	\$ -	\$ -
8400.350	Instrument/Electrical Panel:	\$ -	\$	-	\$ 352,891	\$ 352,891
		\$ 	\$	-	\$ 	\$
	TOTAL TANGIBLE COSTS >>>	\$ 1,210,943	\$	296,064	\$ 815,651	\$ 2,322,657

	INTANGIBLE COSTS	Drilling	Completion	Facilities		Total
ntangible Drilling		\$ 2,885,254	\$ -	\$ -		2,885,254
8200.111	Survey, Stake/Permit:	\$ 5,269	\$ -	\$ -	\$	5,269
8200.113	Damages/ROW:	\$ 7,903	\$ -	\$ -	\$	7,903
8200.149	Legal, Title, Etc.	\$ 10,538	\$ -	\$ -	\$	10,538
8200.152	Well Control Insurance:	\$ 7,903	\$ -	\$ -	\$	7,903
8200.112	Location:	\$ 91,542	\$ -	\$ -	\$	91,542
8200.103	Rig Move:	\$ 79,822	\$ -	\$ -	\$	79,822
8200.102	Drilling Daywork:	\$ 759,602	\$ -	\$ -	\$	759,602
8200.104	Fuel/Power:	\$ 150,123	\$ -	\$ -	\$	150,123
8200.116	Bits & BHA:	\$ 87,190	\$ -	\$ -	\$	87,190
8200.128	Directional:	\$ 220,961	\$ -	\$ -	\$	220,961
8200.117	Mud & Chemicals:	\$ 168,315	\$ -	\$ -	\$	168,315
8200.115	Mud - Drill Water:	\$ 5,014	\$ -	\$ -	\$	5,014
8200.169	Mud Brine:	\$ 23,458	\$ -	\$ -	\$	23,458
8200.170	Mud - Diesel:	\$ 107,021	\$ -	\$ -	\$	107,021
8200.119	Mud - Auxiliary:	\$ 29,746	\$ -	\$ -	\$	29,746
8200.164	Solids Control/Closed Loop:	\$ 100,707	\$ -	\$ -	\$	100,707
8200.158	Disposal:	\$ 183,790	\$ -	\$ -	\$	183,790
8200.124	Equipment Rental:	\$ 103,414	\$ -	\$ -	\$	103,414
8200.146	Mancamp:	\$ 43,137	\$ -	\$ -	\$	43,137
8200.137	Casing Services:	\$ 71,962	\$ -	\$ -	\$	71,962
8200.138	Cementing:	\$ 200,213	\$ -	\$ -	\$	200,213
8200.106	Transportation:	\$ 104,341	\$ -	\$ -	\$	104,341
8200.125	Inspection/Testing:	\$ 45,311	\$ -	\$ -	\$	45,311
8200.144	Company Supervision:	\$ 2,400	\$ -	\$ -	\$	2,400
8200.107	Consulting Services:	\$ 231,619	\$ -	\$ -	\$	231,619
8200.127	Contract Labor:	\$ 27,283	\$ -	\$ -	\$	27,283
8200.168	Roustabout Services:	\$ 2,156	\$ -	\$ -	\$	2,156
8200.136	Mudlogging:	\$ -	\$ -	\$ -	\$	
8200.143	Geo-Steering:	\$ 7,589	\$ -	\$ -	\$	7,589
8200.134	Open Hole Logging:	\$ -	\$ -	\$ -	\$	
8200.135	Coring & Analysis:	\$ -	\$ -	\$ -	\$	
8200.165	Safety & Environmental:	\$ 2,288	\$ -	\$ -	\$	2,288
8200.147	Drilling Overhead:	\$ 4,638	\$ -	\$ -	\$	4,638
8200.148	Miscellaneous:	\$ -	\$ -,	\$ Case Nos. 24543 &	\$1511	
8200.153	Contingency:	\$ _		pase Nos. 24543 d Lerating, LLC - Ext	1 24544 1 \$ 0 0	

AFE # NM0122 - Royal Oak 25 Fed Com #604H

Intangible Completio	n	\$ -	\$ 6,295,813	\$ -	\$ 6,295,813
8300.205	Location & Roads:	\$ -	\$ 5,294	\$ -	\$ 5.294
8300.216	Cased Hole Logs & Surveys	\$ -	\$ -	\$ -	\$ -
8300.243	Analysis	\$ -	\$ 12,645	\$ -	\$ 12,645
8300.270	Stimulation:	\$ -	\$ 1,483,399	\$ -	\$ 1,483,399
8300.275	Proppant:	\$ -	\$ 1,193,418	\$ -	\$ 1,193,418
8300.207	Water:	\$ -	\$ 932,358	\$ -	\$ 932,358
8300.274	Water Transfer:	\$ -	\$ 82,673	\$ -	\$ 82,673
8300.266	Chemicals:	\$ -	\$ 443,277	\$ -	\$ 443,277
8300.209	Pump Down Services:	\$ -	\$ 110,117	\$ -	\$ 110,117
8300.214	Wireline/Perforating:	\$ -	\$ 399,556	\$ -	\$ 399,556
8300.203	Fuel, Power:	\$ -	\$ 700,280	\$ -	\$ 700,280
8300.210	Rental Equipment (Surface):	\$ -	\$ 371,475	\$ -	\$ 371,475
8300.277	Mancamp:	\$ -	\$ 18,815	\$ -	\$ 18,815
8300.250	Rental Equipment (Downhole):	\$ -	\$ 43,431	\$ -	\$ 43,431
8300.232	Disposal:	\$ -	\$ 28,704	\$ -	\$ 28,704
8300.276	Safety & Environmental:	\$ -	\$ 6,876	\$ -	\$ 6,876
8300.277	Consulting Services:	\$ -	\$ 200,739	\$ -	\$ 200,739
8300.212	Contract Labor:	\$ -	\$ 30,506	\$ -	\$ 30,506
8300.278	Roustabout Services:	\$ -	\$ 1,581	\$ -	\$ 1,581
8300.220	Company Supervision:	\$ -	\$ 5,058	\$ -	\$ 5,058
8300.230	Completions Rig:	\$ -	\$ 39,516	\$ -	\$ 39,516
8300.271	Coil Tubing Unit	\$ -	\$ 111,654	\$ -	\$ 111,654
8300.273	Flowback:	\$ -	\$ 59,201	\$ -	\$ 59,201
8300.229	Transportation:	\$ -	\$ 15,242	\$ -	\$ 15,242
8300.225	Contingency:	\$ -	\$ -	\$ -	\$ -
Intangible Facilities	•	\$ -	\$ -	\$ 249,376	\$ 249,376
8350.401	Title Work/Permit Fees:	\$ -	\$ -	\$ -	\$ -
8350.402	Damages/ROW:	\$ -	\$ -	\$ -	\$ -
8350.403	Location, Roads:	\$ -	\$ -	\$ 499	\$ 499
8350.405	Pipeline/Flowline Labor:	\$ -	\$ -	\$ -	\$ -
8350.406	Automation/Electrical Labor:	\$ -	\$ -	\$ -	\$ -
8350.407	Engineering/Technical Labor:	\$ -	\$ -	\$ 56,823	\$ 56,823
8350.408	Civil/Mechanical Labor:	\$ -	\$ -	\$ 115,718	\$ 115,718
8350.409	Commissioning Labor:	\$ -	\$ -	\$ -	\$ -
8350.410	Transportation:	\$ -	\$ -	\$ 15,638	\$ 15,638
8350.404	Equipment Rentals:	\$ -	\$ -	\$ 9,982	\$ 9,982
8350.411	Safety & Environmental:	\$ -	\$ -	\$ -	\$ -
8350.413	Contingency:	\$ -	\$ -	\$ 50,716	\$ 50,716
TC	TAL INTANGIBLE COSTS >>>	\$ 2,885,254	\$ 6,295,813	\$ 249,376	\$ 9,430,443

TOTAL D&C&F COSTS >>>	\$ 4,096,197	\$	6,591,877	\$ 1,065,027	\$ 11,753,101
TOTAL DACAF COSTS >>>	Drilling	Co	ompletion	Facilities	Total

This Authority For Expenditure is based on cost estimates only. Billing will reflect your proportionate share of the actual invoice costs.

Company:	Working Interest:					
Signature:	Date:					
Bv:						



AFE: NM0095 Date: May 15, 2023

Well Name: Royal Oak 25 Fed Com #006H Projected MD/TVD: 21573 / 10,500
Target: Wolfcamp Spud to TD: 19.2 days

County: Lea Lateral Length: 10,000
State: NM Stages: 64

 SHL: Sec: 25, T-18S, R-33E; 320 FNL, 1280 FWL
 Total Proppant (ppf): 2,500

 BHL: Sec: 36, T-18S, R-33E; 100 FSL, 330 FWL
 Total Fluid (gal/ft): 3,000

PROJECT DESCRIPTION:

The proposed AFE is for the Royal Oak 25 Fed Com #006H, a 2 section Wolfcamp horizontal well to be drilled in Lea County, NM. The well is a 3 string casing design consisting of the following: 14.75" surface hole drilled on Fresh to 1300' and 10.75" 40.5# J-55 BTC casing will be set and cemented in place; 9.875" hole will then be drilled on Brine to 10500' and a string of 7.625" 29.7# P-110 HC LTC casing will be set and cemented in place; a 6.75" pilot hole will then be drilled on OBM to 12000'. Open hole logs will be ran, and then 6.75" production hole will then be drilled on OBM to 21573' and a string of 5.5" 20# P-110 HC GBCD casing will be set and cemented in place. There will be 10000' of treatable lateral and the completions design will consist of +/-64 stages at 2500 lbs/ft & 3000 gals/ft. AFE includes associated costs for initial gas lift installation.

TOTAL

DRILLING: \$5,301,121

COMPLETIONS: \$6,609,900

FACILITIES: \$1,065,027

COMPLETED WELL COST: \$12,976,048

Signature:		Date:	
Name:	Jacob Nagy	Title:	Co-C.E.O.
Signature:		Date:	
Name:	Skyler Gary	Title:	Co-C.E.O.
Signature:		Date:	
Name:	Pete Williams	Title:	C.F.O.
Signature:		Date:	
Name:	Braden Harris	Title:	S.V.P. Operations
Name: Signature: Name:	Skyler Gary Pete Williams Braden Harris	Title: Date: Title:	C.F.O. S.V.P. Operations

AFE # NM0095 - Royal Oak 25 Fed Com #006H

	TANGIBLE COSTS	Drilling	С	ompletion	Facilities	Total
Tangible Drilling		\$ 1,534,391	\$	-	\$ -	\$ 1,534,391
8400.301	Surface Casing:	\$ 90,728	\$	-	\$ -	\$ 90,728
8400.302	Intermediate1 Casing:	\$ 612,966	\$	-	\$ -	\$ 612,966
8400.302	Intermediate2 Casing:	\$ -	\$	-	\$ -	\$ -
8400.303	Production Casing:	\$ 773,795	\$	-	\$ -	\$ 773,795
8400.340	Wellhead Equipment:	\$ 56,903	\$	-	\$ -	\$ 56,903
		\$ -	\$	-	\$ -	\$ -
Tangible Completion	•	\$ -	\$	312,291	\$ -	\$ 312,291
8400.308	Tubing:	\$ -	\$	163,354	\$ -	\$ 163,354
8400.340	Wellhead Equip:	\$ -	\$	107,841	\$ -	\$ 107,841
8400.312	Artificial Lift: Gas Lift	\$ -	\$	41,096	\$ -	\$ 41,096
		\$ -	\$	-	\$ -	\$ -
Tangible Facility		\$ -	\$	-	\$ 815,651	\$ 815,651
8400.341	Vessels:	\$ -	\$	-	\$ 155,381	\$ 155,381
8400.342	Tanks:	\$ -	\$	-	\$ 71,306	\$ 71,306
8400.343	Flare:	\$ -	\$	-	\$ 19,963	\$ 19,963
8400.344	Compressors:	\$ -	\$	-	\$ 13,912	\$ 13,912
8400.316	Pipe/Valves/Fittings:	\$ -	\$	-	\$ 117,518	\$ 117,518
8400.328	Instrumentation/Meters:	\$ -	\$	-	\$ 36,201	\$ 36,201
8400.345	LACT Unit:	\$ -	\$	-	\$ -	\$ -
8400.346	Electrical Facility:	\$ -	\$	-	\$ -	\$ -
8400.347	Containment:	\$ -	\$	-	\$ 19,231	\$ 19,231
8400.348	Pump/Supplies:	\$ -	\$	-	\$ 29,247	\$ 29,247
8400.349	Pipelines:	\$ -	\$	-	\$ -	\$ -
8400.315	Flowlines:	\$ -	\$	-	\$ -	\$ -
8400.350	Instrument/Electrical Panel:	\$ -	\$	-	\$ 352,891	\$ 352,891
		\$ 	\$	-	\$ 	\$
7	OTAL TANGIBLE COSTS >>>	\$ 1,534,391	\$	312,291	\$ 815,651	\$ 2,662,334

	INTANGIBLE COSTS	Drilling	Completion	Facilities		Total
Intangible Drilling		\$ 3,766,730	\$ -	\$ -	\$	3,766,730
8200.111	Survey, Stake/Permit:	\$ 5,269	\$ -	\$ -	\$	5,26
8200.113	Damages/ROW:	\$ 7,903	\$ -	\$ -	\$	7,90
8200.149	Legal, Title, Etc.	\$ 10,538	\$ -	\$ -	\$	10,53
8200.152	Well Control Insurance:	\$ 7,903	\$ -	\$ -	\$	7,90
8200.112	Location:	\$ 91,542	\$ -	\$ -	\$	91,54
8200.103	Rig Move:	\$ 79,822	\$ -	\$ -	\$	79,82
8200.102	Drilling Daywork:	\$ 992,203	\$ -	\$ -	\$	992,20
8200.104	Fuel/Power:	\$ 203,917	\$ -	\$ -	\$	203,91
8200.116	Bits & BHA:	\$ 96,171	\$ -	\$ -	\$	96,17
8200.128	Directional:	\$ 275,603	\$ -	\$ -	\$	275,60
8200.117	Mud & Chemicals:	\$ 206,955	\$ -	\$ -	\$	206,9
8200.115	Mud - Drill Water:	\$ 4,375	\$ -	\$ -	\$	4,3
8200.169	Mud Brine:	\$ 18,870	\$ -	\$ -	\$	18,8
8200.170	Mud - Diesel:	\$ 63,689	\$ -	\$ -	\$	63,6
8200.119	Mud - Auxiliary:	\$ 33,282	\$ -	\$ -	\$	33,2
8200.164	Solids Control/Closed Loop:	\$ 129,086	\$ -	\$ -	\$	129,0
8200.158	Disposal:	\$ 177,373	\$ -	\$ -	\$	177,3
8200.124	Equipment Rental:	\$ 190,351	\$ -	\$ -	\$	190,3
8200.146	Mancamp:	\$ 49,737	\$ -	\$ -	\$	49,7
8200.137	Casing Services:	\$ 72,220	\$ -	\$ -	\$	72,2
8200.138	Cementing:	\$ 231,825	\$ -	\$ -	\$	231,8
8200.106	Transportation:	\$ 135,216	\$ -	\$ -	\$	135,2
8200.125	Inspection/Testing:	\$ 45,311	\$ -	\$ -	\$	45,3
8200.144	Company Supervision:	\$ 2,400	\$ -	\$ -	\$	2,4
8200.107	Consulting Services:	\$ 272,471	\$ -	\$ -	\$	272,4
8200.127	Contract Labor:	\$ 27,283	\$ -	\$ -	\$	27,2
8200.168	Roustabout Services:	\$ 2,253	\$ -	\$ -	\$	2,2
8200.136	Mudlogging:	\$ -	\$ -	\$ -	\$	
8200.143	Geo-Steering:	\$ 8,084	\$ -	\$ -	\$	8,0
8200.134	Open Hole Logging:	\$ 316,125	\$ -	\$ -	\$	316,1
8200.135	Coring & Analysis:	\$ -	\$ -	\$ -	\$	
8200.165	Safety & Environmental:	\$ 2,877	\$ -	\$ -	\$	2,8
8200.147	Drilling Overhead:	\$ 6,076	\$ -	\$ -	\$	6,0
8200.148	Miscellaneous:	\$ -	\$ -,	\$ Nos 24542	\$1511	
8200.153	Contingency:	\$ _	\$ Avent Or	Se Nos. 24543 8 Letating, LLC - Exh	124044 1154 C 0	

AFE # NM0095 - Royal Oak 25 Fed Com #006H

Intangible Completion	n	\$ -	\$ 6,297,609	\$ -	\$ 6,297,609
8300.205	Location & Roads:	\$ -	\$ 5,294	\$ -	\$ 5,294
8300.216	Cased Hole Logs & Surveys	\$ -	\$ -	\$ -	\$ -
8300.243	Analysis	\$ -	\$ 12,645	\$ -	\$ 12,645
8300.270	Stimulation:	\$ -	\$ 1,483,399	\$ -	\$ 1,483,399
8300.275	Proppant:	\$ -	\$ 1,193,418	\$ -	\$ 1,193,418
8300.207	Water:	\$ -	\$ 932,358	\$ -	\$ 932,358
8300.274	Water Transfer:	\$ -	\$ 82,673	\$ -	\$ 82,673
8300.266	Chemicals:	\$ -	\$ 443,277	\$ -	\$ 443,277
8300.209	Pump Down Services:	\$ -	\$ 110,117	\$ -	\$ 110,117
8300.214	Wireline/Perforating:	\$ -	\$ 399,556	\$ -	\$ 399,556
8300.203	Fuel, Power:	\$ -	\$ 700,280	\$ -	\$ 700,280
8300.210	Rental Equipment (Surface):	\$ -	\$ 371,475	\$ -	\$ 371,475
8300.277	Mancamp:	\$ -	\$ 18,815	\$ -	\$ 18,815
8300.250	Rental Equipment (Downhole):	\$ -	\$ 43,431	\$ -	\$ 43,431
8300.232	Disposal:	\$ -	\$ 28,704	\$ -	\$ 28,704
8300.276	Safety & Environmental:	\$ -	\$ 6,876	\$ -	\$ 6,876
8300.277	Consulting Services:	\$ -	\$ 200,739	\$ -	\$ 200,739
8300.212	Contract Labor:	\$ -	\$ 30,506	\$ -	\$ 30,506
8300.278	Roustabout Services:	\$ -	\$ 1,581	\$ -	\$ 1,581
8300.220	Company Supervision:	\$ -	\$ 5,058	\$ -	\$ 5,058
8300.230	Completions Rig:	\$ -	\$ 39,516	\$ -	\$ 39,516
8300.271	Coil Tubing Unit	\$ -	\$ 112,350	\$ -	\$ 112,350
8300.273	Flowback:	\$ -	\$ 59,201	\$ -	\$ 59,201
8300.229	Transportation:	\$ -	\$ 16,342	\$ -	\$ 16,342
8300.225	Contingency:	\$ -	\$ -	\$ -	\$ -
Intangible Facilities		\$ -	\$ -	\$ 249,376	\$ 249,376
8350.401	Title Work/Permit Fees:	\$ -	\$ -	\$ -	\$ -
8350.402	Damages/ROW:	\$ -	\$ -	\$ -	\$ -
8350.403	Location, Roads:	\$ -	\$ -	\$ 499	\$ 499
8350.405	Pipeline/Flowline Labor:	\$ -	\$ -	\$ -	\$ -
8350.406	Automation/Electrical Labor:	\$ -	\$ -	\$ -	\$ -
8350.407	Engineering/Technical Labor:	\$ -	\$ -	\$ 56,823	\$ 56,823
8350.408	Civil/Mechanical Labor:	\$ -	\$ -	\$ 115,718	\$ 115,718
8350.409	Commissioning Labor:	\$ -	\$ -	\$ -	\$ -
8350.410	Transportation:	\$ -	\$ -	\$ 15,638	\$ 15,638
8350.404	Equipment Rentals:	\$ -	\$ -	\$ 9,982	\$ 9,982
8350.411	Safety & Environmental:	\$ -	\$ -	\$ -	\$ -
8350.413	Contingency:	\$ -	\$ -	\$ 50,716	\$ 50,716
TC	TAL INTANGIBLE COSTS >>>	\$ 3,766,730	\$ 6,297,609	\$ 249,376	\$ 10,313,714

TOTAL D&C&F COSTS >>>	\$ 5,301,121	\$ 6,609,900	\$ 1,065,027	\$ 12,976,048
TOTAL DACAF COSTS >>>	Drilling	Completion	Facilities	Total

This Authority For Expenditure is based on cost estimates only. Billing will reflect your proportionate share of the actual invoice costs.

Company:	Working Interest:					
Signature:	Date:					
Bv:						



AFE: NM0111 Date: May 15, 2023

Well Name: Royal Oak 25 Fed Com #007H Projected MD/TVD: 21573 / 10,500
Target: Wolfcamp Spud to TD: 15.5 days

County: Lea Lateral Length: 10,000 State: NM Stages: 64

 SHL: Sec: 25, T-18S, R-33E; 160 FNL, 1280 FWL
 Total Proppant (ppf): 2,500

 BHL: Sec: 36, T-18S, R-33E; 100 FSL, 1650 FWL
 Total Fluid (gal/ft): 3,000

PROJECT DESCRIPTION:

The proposed AFE is for the Royal Oak 25 Fed Com #007H, a 2 section Wolfcamp horizontal well to be drilled in Lea County, NM. The well is a 3 string casing design consisting of the following: 14.75" surface hole drilled on Fresh to 1300' and 10.75" 40.5# J-55 BTC casing will be set and cemented in place; 9.875" hole will then be drilled on Brine to 10500' and a string of 7.625" 29.7# P-110 HC LTC casing will be set and cemented in place; 6.75" production hole will then be drilled on OBM to 21573' and a string of 5.5" 20# P-110 HC GBCD casing will be set and cemented in place. There will be 10000' of treatable lateral and the completions design will consist of +/-64 stages at 2500 lbs/ft & 3000 gals/ft. AFE includes associated costs for initial gas lift installation.

TOTAL

DRILLING: \$4,619,200

COMPLETIONS: \$6,609,900

FACILITIES: \$1,065,027

COMPLETED WELL COST: \$12,294,127

	Date:	
Jacob Nagy	Title:	Co-C.E.O.
	Date:	
Skyler Gary	Title:	Co-C.E.O.
	Date:	
Pete Williams	Title:	C.F.O.
	Date:	
Braden Harris		S.V.P. Operations
	Jacob Nagy Skyler Gary Pete Williams Braden Harris	Jacob Nagy Date: Skyler Gary Date: Pete Williams Title:

AFE # NM0111 - Royal Oak 25 Fed Com #007H

	TANGIBLE COSTS	Drilling	Co	ompletion	Facilities			Total
Tangible Drilling		\$ 1,534,391	\$	-	\$	-	\$	1,534,391
8400.301	Surface Casing:	\$ 90,728	\$	-	\$	-	\$	90,728
8400.302	Intermediate1 Casing:	\$ 612,966	\$	-	\$	-	\$	612,966
8400.302	Intermediate2 Casing:	\$ -	\$	-	\$	-	\$	-
8400.303	Production Casing:	\$ 773,795	\$	-	\$	-	\$	773,795
8400.340	Wellhead Equipment:	\$ 56,903	\$	-	\$	-	\$	56,903
		\$ -	\$	-	\$	-	\$	-
Tangible Completion		\$ -	\$	312,291	\$	-	\$	312,291
8400.308	Tubing:	\$ -	\$	163,354	\$	-	\$	163,354
8400.340	Wellhead Equip:	\$ -	\$	107,841	\$	-	\$	107,841
8400.312	Artificial Lift: Gas Lift	\$ -	\$	41,096	\$	-	\$	41,096
		\$ -	\$	-	\$	-	\$	-
Tangible Facility		\$ -	\$	-	\$	815,651	\$	815,651
8400.341	Vessels:	\$ -	\$	-	\$	155,381	\$	155,381
8400.342	Tanks:	\$ -	\$	-	\$	71,306	\$	71,306
8400.343	Flare:	\$ -	\$	-	\$	19,963	\$	19,963
8400.344	Compressors:	\$ -	\$	-	\$	13,912	\$	13,912
8400.316	Pipe/Valves/Fittings:	\$ -	\$	-	\$	117,518	\$	117,518
8400.328	Instrumentation/Meters:	\$ -	\$	-	\$	36,201	\$	36,201
8400.345	LACT Unit:	\$ -	\$	-	\$	-	\$	-
8400.346	Electrical Facility:	\$ -	\$	-	\$	-	\$	-
8400.347	Containment:	\$ -	\$	-	\$	19,231	\$	19,231
8400.348	Pump/Supplies:	\$ -	\$	-	\$	29,247	\$	29,247
8400.349	Pipelines:	\$ -	\$	-	\$	-	\$	-
8400.315	Flowlines:	\$ -	\$	-	\$	-	\$	-
8400.350	Instrument/Electrical Panel:	\$ -	\$	-	\$	352,891	\$	352,891
		\$ -	\$	-	\$	-	\$	
T	OTAL TANGIBLE COSTS >>>	\$ 1,534,391	\$	312,291	\$	815,651	\$	2,662,334

	INTANGIBLE COSTS	Drilling	Completion	Facilities		Total
tangible Drilling		\$ 3,084,809	\$ -	\$ -	\$	3,084,809
8200.111	Survey, Stake/Permit:	\$ 5,269	\$ -	\$ -	\$	5,269
8200.113	Damages/ROW:	\$ 7,903	\$ -	\$ -	\$	7,903
8200.149	Legal, Title, Etc.	\$ 10,538	\$ -	\$ -	\$	10,538
8200.152	Well Control Insurance:	\$ 7,903	\$ -	\$ -	\$	7,903
8200.112	Location:	\$ 91,542	\$ -	\$ -	\$	91,542
8200.103	Rig Move:	\$ 79,822	\$ -	\$ -	\$	79,822
8200.102	Drilling Daywork:	\$ 848,787	\$ -	\$ -	\$	848,787
8200.104	Fuel/Power:	\$ 168,375	\$ -	\$ -	\$	168,375
8200.116	Bits & BHA:	\$ 81,571	\$ -	\$ -	\$	81,571
8200.128	Directional:	\$ 239,459	\$ -	\$ -	\$	239,459
8200.117	Mud & Chemicals:	\$ 175,073	\$ -	\$ -	\$	175,073
8200.115	Mud - Drill Water:	\$ 4,375	\$ -	\$ -	\$	4,375
8200.169	Mud Brine:	\$ 18,870	\$ -	\$ -	\$	18,870
8200.170	Mud - Diesel:	\$ 63,689	\$ -	\$ -	\$	63,689
8200.119	Mud - Auxiliary:	\$ 31,110	\$ -	\$ -	\$	31,110
8200.164	Solids Control/Closed Loop:	\$ 111,654	\$ -	\$ -	\$	111,654
8200.158	Disposal:	\$ 176,420	\$ -	\$ -	\$	176,420
8200.124	Equipment Rental:	\$ 165,801	\$ -	\$ -	\$	165,801
8200.146	Mancamp:	\$ 45,683	\$ -	\$ -	\$	45,683
8200.137	Casing Services:	\$ 72,220	\$ -	\$ -	\$	72,220
8200.138	Cementing:	\$ 200,213	\$ -	\$ -	\$	200,213
8200.106	Transportation:	\$ 135,216	\$ -	\$ -	\$	135,216
8200.125	Inspection/Testing:	\$ 45,311	\$ -	\$ -	\$	45,311
8200.144	Company Supervision:	\$ 2,400	\$ -	\$ -	\$	2,400
8200.107	Consulting Services:	\$ 250,332	\$ -	\$ -	\$	250,332
8200.127	Contract Labor:	\$ 27,283	\$ -	\$ -	\$	27,283
8200.168	Roustabout Services:	\$ 2,199	\$ -	\$ -	\$	2,199
8200.136	Mudlogging:	\$ -	\$ -	\$ -	\$	
8200.143	Geo-Steering:	\$ 8,084	\$ -	\$ -	\$	8,084
8200.134	Open Hole Logging:	\$ -	\$ -	\$ -	\$	
8200.135	Coring & Analysis:	\$ -	\$ -	\$ -	\$	-
8200.165	Safety & Environmental:	\$ 2,515	\$ -	\$ -	\$	2,515
8200.147	Drilling Overhead:	\$ 5,193	\$ -	\$ -	\$	5,193
8200.148	Miscellaneous:	\$ -	\$ -,	\$ Case Nos. 24543 ⁻ 8	\$1511	
8200.153	Contingency:	\$ _	\$ Avant Or	pase Nos. 24543 o Berating, LLC - Fxh	1 24 J44	_

AFE # NM0111 - Royal Oak 25 Fed Com #007H

Intangible Completio	n	\$ -	\$ 6,297,609	\$ -	\$ 6,297,609
8300.205	Location & Roads:	\$ -	\$ 5,294	\$ -	\$ 5.294
8300.216	Cased Hole Logs & Surveys	\$ -	\$ -	\$ -	\$ -
8300.243	Analysis	\$ -	\$ 12,645	\$ -	\$ 12,645
8300.270	Stimulation:	\$ -	\$ 1,483,399	\$ -	\$ 1,483,399
8300.275	Proppant:	\$ -	\$ 1,193,418	\$ -	\$ 1,193,418
8300.207	Water:	\$ -	\$ 932,358	\$ -	\$ 932,358
8300.274	Water Transfer:	\$ -	\$ 82,673	\$ -	\$ 82,673
8300.266	Chemicals:	\$ -	\$ 443,277	\$ -	\$ 443,277
8300.209	Pump Down Services:	\$ -	\$ 110,117	\$ -	\$ 110,117
8300.214	Wireline/Perforating:	\$ -	\$ 399,556	\$ -	\$ 399,556
8300.203	Fuel, Power:	\$ -	\$ 700,280	\$ -	\$ 700,280
8300.210	Rental Equipment (Surface):	\$ -	\$ 371,475	\$ -	\$ 371,475
8300.277	Mancamp:	\$ -	\$ 18,815	\$ -	\$ 18,815
8300.250	Rental Equipment (Downhole):	\$ -	\$ 43,431	\$ -	\$ 43,431
8300.232	Disposal:	\$ -	\$ 28,704	\$ -	\$ 28,704
8300.276	Safety & Environmental:	\$ -	\$ 6,876	\$ -	\$ 6,876
8300.277	Consulting Services:	\$ -	\$ 200,739	\$ -	\$ 200,739
8300.212	Contract Labor:	\$ -	\$ 30,506	\$ -	\$ 30,506
8300.278	Roustabout Services:	\$ -	\$ 1,581	\$ -	\$ 1,581
8300.220	Company Supervision:	\$ -	\$ 5,058	\$ -	\$ 5,058
8300.230	Completions Rig:	\$ -	\$ 39,516	\$ -	\$ 39,516
8300.271	Coil Tubing Unit	\$ -	\$ 112,350	\$ -	\$ 112,350
8300.273	Flowback:	\$ -	\$ 59,201	\$ -	\$ 59,201
8300.229	Transportation:	\$ -	\$ 16,342	\$ -	\$ 16,342
8300.225	Contingency:	\$ -	\$ -	\$ -	\$ -
Intangible Facilities		\$ -	\$ -	\$ 249,376	\$ 249,376
8350.401	Title Work/Permit Fees:	\$ -	\$ -	\$ -	\$ -
8350.402	Damages/ROW:	\$ -	\$ -	\$ -	\$ -
8350.403	Location, Roads:	\$ -	\$ -	\$ 499	\$ 499
8350.405	Pipeline/Flowline Labor:	\$ -	\$ -	\$ -	\$ -
8350.406	Automation/Electrical Labor:	\$ -	\$ -	\$ -	\$ -
8350.407	Engineering/Technical Labor:	\$ -	\$ -	\$ 56,823	\$ 56,823
	Civil/Mechanical Labor:	\$ -	\$ -	\$ 115,718	\$ 115,718
8350.409	Commissioning Labor:	\$ -	\$ -	\$ -	\$ -
8350.410	Transportation:	\$ -	\$ -	\$ 15,638	\$ 15,638
8350.404	Equipment Rentals:	\$ -	\$ -	\$ 9,982	\$ 9,982
8350.411	Safety & Environmental:	\$ -	\$ -	\$ -	\$ -
8350.413	Contingency:	\$ -	\$ -	\$ 50,716	\$ 50,716
	TAL INTANGIBLE COSTS >>>	\$ 3,084,809	\$ 6,297,609	\$ 249,376	\$ 9,631,793

TOTAL D&C&F COSTS >>>	\$ 4,619,200	\$ 6,609,900	\$ 1,065,027	\$ 12,294,127
TOTAL D&C&F COSTS >>>	Drilling	Completion	Facilities	Total

This Authority For Expenditure is based on cost estimates only. Billing will reflect your proportionate share of the actual invoice costs.

Company:	Working Interest:					
Signature:	Date:					
Bv:						



AFE: NM0115 Date: May 15, 2023

Well Name: Royal Oak 25 Fed Com #008H Projected MD/TVD: 20823 / 10500
Target: Wolfcamp Spud to TD: 15.5 days

County: Lea Lateral Length: 10,000
State: NM Stages: 64

 SHL: Sec: 25, T-18S, R-33E; 320 FNL, 1480 FEL
 Total Proppant (ppf): 2,500

 BHL: Sec: 36, T-18S, R-33E; 100 FSL, 2310 FEL
 Total Fluid (gal/ft): 3,000

PROJECT DESCRIPTION:

The proposed AFE is for the Royal Oak 25 Fed Com #008H, a 2 section Wolfcamp horizontal well to be drilled in Lea County, NM. The well is a 3 string casing design consisting of the following: 14.75" surface hole drilled on Fresh to 1300' and 10.75" 40.5# J-55 BTC casing will be set and cemented in place; 9.875" hole will then be drilled on Brine to 10500' and a string of 7.625" 29.7# P-110 HC LTC casing will be set and cemented in place; 6.75" production hole will then be drilled on OBM to 21573' and a string of 5.5" 20# P-110 HC GBCD casing will be set and cemented in place. There will be 10000' of treatable lateral and the completions design will consist of +/-64 stages at 2500 lbs/ft & 3000 gals/ft. AFE includes associated costs for initial gas lift installation.

TOTAL

DRILLING: \$4,619,200

COMPLETIONS: \$6,609,900

FACILITIES: \$1,065,027

COMPLETED WELL COST: \$12,294,127

Signature: Name:	Jacob Nagy	Date: Title:	Co-C.E.O.
Signature:		Date:	
Name:	Skyler Gary	Title:	Co-C.E.O.
Signature:		Date:	
Name:	Pete Williams	Title:	C.F.O.
Signature:		Date:	
Name:	Braden Harris	Title:	S.V.P. Operations

AFE # NM0115 - Royal Oak 25 Fed Com #008H

	TANGIBLE COSTS	Drilling Completic		ompletion	npletion Facilities			Total
Tangible Drilling		\$ 1,534,391	\$	-	\$	-	\$	1,534,391
8400.301	Surface Casing:	\$ 90,728	\$	-	\$	-	\$	90,728
8400.302	Intermediate1 Casing:	\$ 612,966	\$	-	\$	-	\$	612,966
8400.302	Intermediate2 Casing:	\$ -	\$	-	\$	-	\$	-
8400.303	Production Casing:	\$ 773,795	\$	-	\$	-	\$	773,795
8400.340	Wellhead Equipment:	\$ 56,903	\$	-	\$	-	\$	56,903
		\$ -	\$	-	\$	-	\$	-
Tangible Completion		\$ -	\$	312,291	\$	-	\$	312,291
8400.308	Tubing:	\$ -	\$	163,354	\$	-	\$	163,354
8400.340	Wellhead Equip:	\$ -	\$	107,841	\$	-	\$	107,841
8400.312	Artificial Lift: Gas Lift	\$ -	\$	41,096	\$	-	\$	41,096
		\$ -	\$	-	\$	-	\$	-
Tangible Facility		\$ -	\$	-	\$	815,651	\$	815,651
8400.341	Vessels:	\$ -	\$	-	\$	155,381	\$	155,381
8400.342	Tanks:	\$ -	\$	-	\$	71,306	\$	71,306
8400.343	Flare:	\$ -	\$	-	\$	19,963	\$	19,963
8400.344	Compressors:	\$ -	\$	-	\$	13,912	\$	13,912
8400.316	Pipe/Valves/Fittings:	\$ -	\$	-	\$	117,518	\$	117,518
8400.328	Instrumentation/Meters:	\$ -	\$	-	\$	36,201	\$	36,201
8400.345	LACT Unit:	\$ -	\$	-	\$	-	\$	-
8400.346	Electrical Facility:	\$ -	\$	-	\$	-	\$	-
8400.347	Containment:	\$ -	\$	-	\$	19,231	\$	19,231
8400.348	Pump/Supplies:	\$ -	\$	-	\$	29,247	\$	29,247
8400.349	Pipelines:	\$ 	\$	-	\$		\$	-
8400.315	Flowlines:	\$ 	\$	-	\$		\$	-
8400.350	Instrument/Electrical Panel:	\$ -	\$	-	\$	352,891	\$	352,891
		\$ -	\$	-	\$	-	\$	-
7	OTAL TANGIBLE COSTS >>>	\$ 1,534,391	\$	312,291	\$	815,651	\$	2,662,334

	INTANGIBLE COSTS	Drilling	Completion	Facilities		Total
Intangible Drilling		\$ 3,084,809	\$ -	\$ -	\$	3,084,809
8200.111	Survey, Stake/Permit:	\$ 5,269	\$ -	\$ -	\$	5,26
8200.113	Damages/ROW:	\$ 7,903	\$ -	\$ -	\$	7,90
8200.149	Legal, Title, Etc.	\$ 10,538	\$ -	\$ -	\$	10,53
8200.152	Well Control Insurance:	\$ 7,903	\$ -	\$ -	\$	7,90
8200.112	Location:	\$ 91,542	\$ -	\$ -	\$	91,54
8200.103	Rig Move:	\$ 79,822	\$ -	\$ -	\$	79,82
8200.102	Drilling Daywork:	\$ 848,787	\$ -	\$ -	\$	848,78
8200.104	Fuel/Power:	\$ 168,375	\$ -	\$ -	\$	168,37
8200.116	Bits & BHA:	\$ 81,571	\$ -	\$ -	\$	81,57
8200.128	Directional:	\$ 239,459	\$ -	\$ -	\$	239,45
8200.117	Mud & Chemicals:	\$ 175,073	\$ -	\$ -	\$	175,07
8200.115	Mud - Drill Water:	\$ 4,375	\$ -	\$ -	\$	4,37
8200.169	Mud Brine:	\$ 18,870	\$ -	\$ -	\$	18,87
8200.170	Mud - Diesel:	\$ 63,689	\$ -	\$ -	\$	63,68
8200.119	Mud - Auxiliary:	\$ 31,110	\$ -	\$ -	\$	31,1
8200.164	Solids Control/Closed Loop:	\$ 111,654	\$ -	\$ -	\$	111,6
8200.158	Disposal:	\$ 176,420	\$ -	\$ -	\$	176,42
8200.124	Equipment Rental:	\$ 165,801	\$ -	\$ -	\$	165,80
8200.146	Mancamp:	\$ 45,683	\$ -	\$ -	\$	45,68
8200.137	Casing Services:	\$ 72,220	\$ -	\$ -	\$	72,22
8200.138	Cementing:	\$ 200,213	\$ -	\$ -	\$	200,2
8200.106	Transportation:	\$ 135,216	\$ -	\$ -	\$	135,2
8200.125	Inspection/Testing:	\$ 45,311	\$ -	\$ -	\$	45,3
8200.144	Company Supervision:	\$ 2,400	\$ -	\$ -	\$	2,40
8200.107	Consulting Services:	\$ 250,332	\$ -	\$ -	\$	250,3
8200.127	Contract Labor:	\$ 27,283	\$ -	\$ -	\$	27,2
8200.168	Roustabout Services:	\$ 2,199	\$ -	\$ -	\$	2,19
8200.136	Mudlogging:	\$ -	\$ -	\$ -	\$	
8200.143	Geo-Steering:	\$ 8,084	\$ -	\$ -	\$	8,08
8200.134	Open Hole Logging:	\$ -	\$ -	\$ -	\$	
8200.135	Coring & Analysis:	\$ -	\$ -	\$ -	\$	
8200.165	Safety & Environmental:	\$ 2,515	\$ -	\$ -	\$	2,5
8200.147	Drilling Overhead:	\$ 5,193	\$ -	\$ -	\$	5,19
8200.148	Miscellaneous:	\$ -	\$ -	Sase Nos. 24543 8 Sase Nos. 24543 8 Sating, LLC - Fxh	\$1511	
8200.153	Contingency:	\$ -	\$ Avant Or	conting IIC Eval	124044 1154 C 0	

AFE # NM0115 - Royal Oak 25 Fed Com #008H

Intangible Completio	n	\$ -	\$ 6,297,609	\$ -	\$ 6,297,609
8300.205	Location & Roads:	\$ -	\$ 5,294	\$ -	\$ 5,294
8300.216	Cased Hole Logs & Surveys	\$ -	\$ · -	\$ -	\$
8300.243	Analysis	\$ -	\$ 12,645	\$ -	\$ 12,645
	Stimulation:	\$ -	\$ 1,483,399	\$ -	\$ 1,483,399
8300.275	Proppant:	\$ -	\$ 1,193,418	\$ -	\$ 1,193,418
8300.207	Water:	\$ -	\$ 932,358	\$ -	\$ 932,358
8300.274	Water Transfer:	\$ -	\$ 82,673	\$ -	\$ 82,673
8300.266	Chemicals:	\$ -	\$ 443,277	\$ -	\$ 443,277
8300.209	Pump Down Services:	\$ -	\$ 110,117	\$ -	\$ 110,117
8300.214	Wireline/Perforating:	\$ -	\$ 399,556	\$ -	\$ 399,556
8300.203	Fuel, Power:	\$ -	\$ 700,280	\$ -	\$ 700,280
8300.210	Rental Equipment (Surface):	\$ -	\$ 371,475	\$ -	\$ 371,475
	Mancamp:	\$ -	\$ 18,815	\$ -	\$ 18,815
8300.250	Rental Equipment (Downhole):	\$ -	\$ 43,431	\$ -	\$ 43,431
8300.232	Disposal:	\$ -	\$ 28,704	\$ -	\$ 28,704
8300.276	Safety & Environmental:	\$ -	\$ 6,876	\$ -	\$ 6,876
8300.277	Consulting Services:	\$ -	\$ 200,739	\$ -	\$ 200,739
8300.212	Contract Labor:	\$ -	\$ 30,506	\$ -	\$ 30,506
8300.278	Roustabout Services:	\$ -	\$ 1,581	\$ -	\$ 1,581
8300.220	Company Supervision:	\$ -	\$ 5,058	\$ -	\$ 5,058
8300.230	Completions Rig:	\$ -	\$ 39,516	\$ -	\$ 39,516
8300.271	Coil Tubing Unit	\$ -	\$ 112,350	\$ -	\$ 112,350
8300.273	Flowback:	\$ -	\$ 59,201	\$ -	\$ 59,201
8300.229	Transportation:	\$ -	\$ 16,342	\$ -	\$ 16,342
8300.225	Contingency:	\$ -	\$ -	\$ -	\$ -
Intangible Facilities		\$ -	\$ -	\$ 249,376	\$ 249,376
8350.401	Title Work/Permit Fees:	\$ -	\$ -	\$ -	\$ -
8350.402	Damages/ROW:	\$ -	\$ -	\$ -	\$ -
8350.403	Location, Roads:	\$ -	\$ -	\$ 499	\$ 499
8350.405	Pipeline/Flowline Labor:	\$ -	\$ -	\$ -	\$ -
8350.406	Automation/Electrical Labor:	\$ -	\$ -	\$ -	\$ -
8350.407	Engineering/Technical Labor:	\$ -	\$ -	\$ 56,823	\$ 56,823
8350.408	Civil/Mechanical Labor:	\$ -	\$ -	\$ 115,718	\$ 115,718
8350.409	Commissioning Labor:	\$ -	\$ -	\$ -	\$
8350.410	Transportation:	\$ -	\$ -	\$ 15,638	\$ 15,638
8350.404	Equipment Rentals:	\$ -	\$ 	\$ 9,982	\$ 9,982
8350.411	Safety & Environmental:	\$ -	\$ 	\$ 	\$
	Contingency:	\$ -	\$ 	\$ 50,716	\$ 50,716
TC	TAL INTANGIBLE COSTS >>>	\$ 3,084,809	\$ 6,297,609	\$ 249,376	\$ 9,631,793

TOTAL D&C&F COSTS >>>	\$ 4,619,200	\$ 6,609,900	\$ 1,065,027	\$ 12,294,127
TOTAL D&C&F COSTS >>>	Drilling	Completion	Facilities	Total

This Authority For Expenditure is based on cost estimates only. Billing will reflect your proportionate share of the actual invoice costs.

Company:	Working Interest:	
Signature:	Date:	
2		
Bv:		



AFE: NM0119 Date: May 15, 2023

Well Name: Royal Oak 25 Fed Com #009H Projected MD/TVD: 20823 / 10500
Target: Wolfcamp Spud to TD: 15.5 days

County: Lea Lateral Length: 10,000 State: NM Stages: 64

 SHL: Sec: 25, T-18S, R-33E; 160 FNL, 1480 FEL
 Total Proppant (ppf): 2,500

 BHL: Sec: 36, T-18S, R-33E; 100 FSL, 1950 FEL
 Total Fluid (gal/ft): 3,000

PROJECT DESCRIPTION:

The proposed AFE is for the Royal Oak 25 Fed Com #009H, a 2 section Wolfcamp horizontal well to be drilled in Lea County, NM. The well is a 3 string casing design consisting of the following: 14.75" surface hole drilled on Fresh to 1300' and 10.75" 40.5# J-55 BTC casing will be set and cemented in place; 9.875" hole will then be drilled on Brine to 10500' and a string of 7.625" 29.7# P-110 HC LTC casing will be set and cemented in place; 6.75" production hole will then be drilled on OBM to 21573' and a string of 5.5" 20# P-110 HC GBCD casing will be set and cemented in place. There will be 10000' of treatable lateral and the completions design will consist of +/-64 stages at 2500 lbs/ft & 3000 gals/ft. AFE includes associated costs for initial gas lift installation.

TOTAL

DRILLING: \$4,619,200

COMPLETIONS: \$6,609,900

FACILITIES: \$1,065,027

COMPLETED WELL COST: \$12,294,127

Signature:		Date:	0.050
Name:	Jacob Nagy	Title:	Co-C.E.O.
Signature:		Date:	
Name:	Skyler Gary	Title:	Co-C.E.O.
Signature:		Date:	
Name:	Pete Williams	Title:	C.F.O.
Signature:		Date:	
Name:	Braden Harris	Title:	S.V.P. Operations

AFE # NM0119 - Royal Oak 25 Fed Com #009H

	TANGIBLE COSTS		Drilling	С	ompletion	Facilities	Total
Tangible Drilling		\$	1,534,391	\$	-	\$ -	\$ 1,534,391
8400.301	Surface Casing:	\$	90,728	\$	-	\$ -	\$ 90,728
8400.302	Intermediate1 Casing:	\$	612,966	\$	-	\$ -	\$ 612,966
8400.302	Intermediate2 Casing:	\$	-	\$	-	\$ -	\$ -
8400.303	Production Casing:	\$	773,795	\$	-	\$ -	\$ 773,795
8400.340	Wellhead Equipment:	\$	56,903	\$	-	\$ -	\$ 56,903
		\$	-	\$	-	\$ -	\$ -
Tangible Completion		\$	-	\$	312,291	\$ -	\$ 312,291
8400.308	Tubing:	\$	-	\$	163,354	\$ -	\$ 163,354
8400.340	Wellhead Equip:	\$	-	\$	107,841	\$ -	\$ 107,841
8400.312	Artificial Lift: Gas Lift	\$	-	\$	41,096	\$ -	\$ 41,096
		\$	-	\$	-	\$ -	\$ -
Tangible Facility		\$	-	\$	-	\$ 815,651	\$ 815,651
8400.341	Vessels:	\$	-	\$	-	\$ 155,381	\$ 155,381
8400.342	Tanks:	\$	-	\$	-	\$ 71,306	\$ 71,306
8400.343	Flare:	\$	-	\$	-	\$ 19,963	\$ 19,963
8400.344	Compressors:	\$	-	\$	-	\$ 13,912	\$ 13,912
8400.316	Pipe/Valves/Fittings:	\$	-	\$	-	\$ 117,518	\$ 117,518
8400.328	Instrumentation/Meters:	\$	-	\$	-	\$ 36,201	\$ 36,201
8400.345	LACT Unit:	\$	-	\$	-	\$ -	\$ -
8400.346	Electrical Facility:	\$	-	\$	-	\$ -	\$ -
8400.347	Containment:	\$	-	\$	-	\$ 19,231	\$ 19,231
8400.348	Pump/Supplies:	\$	-	\$	-	\$ 29,247	\$ 29,247
8400.349	Pipelines:	\$	-	\$	-	\$ -	\$ -
8400.315	Flowlines:	\$	-	\$	-	\$ -	\$ -
8400.350	Instrument/Electrical Panel:	\$	-	\$	-	\$ 352,891	\$ 352,891
		\$		\$		\$ 	\$
TOTAL TANGIBLE COSTS >>>			1,534,391	\$	312,291	\$ 815,651	\$ 2,662,334

	INTANGIBLE COSTS	Drilling	Completion	Facilities		Total
ntangible Drilling		\$ 3,084,809	\$ -	\$ -	\$	3,084,809
8200.111	Survey, Stake/Permit:	\$ 5,269	\$ -	\$ -	\$	5,269
8200.113	Damages/ROW:	\$ 7,903	\$ -	\$ -	\$	7,903
8200.149	Legal, Title, Etc.	\$ 10,538	\$ -	\$ -	\$	10,538
8200.152	Well Control Insurance:	\$ 7,903	\$ -	\$ -	\$	7,903
8200.112	Location:	\$ 91,542	\$ -	\$ -	\$	91,542
8200.103	Rig Move:	\$ 79,822	\$ -	\$ -	\$	79,822
8200.102	Drilling Daywork:	\$ 848,787	\$ -	\$ -	\$	848,787
8200.104	Fuel/Power:	\$ 168,375	\$ -	\$ -	\$	168,375
8200.116	Bits & BHA:	\$ 81,571	\$ -	\$ -	\$	81,571
8200.128	Directional:	\$ 239,459	\$ -	\$ -	\$	239,459
8200.117	Mud & Chemicals:	\$ 175,073	\$ -	\$ -	\$	175,073
8200.115	Mud - Drill Water:	\$ 4,375	\$ -	\$ -	\$	4,375
8200.169	Mud Brine:	\$ 18,870	\$ -	\$ -	\$	18,870
8200.170	Mud - Diesel:	\$ 63,689	\$ -	\$ -	\$	63,689
8200.119	Mud - Auxiliary:	\$ 31,110	\$ -	\$ -	\$	31,110
8200.164	Solids Control/Closed Loop:	\$ 111,654	\$ -	\$ -	\$	111,654
8200.158	Disposal:	\$ 176,420	\$ -	\$ -	\$	176,420
8200.124	Equipment Rental:	\$ 165,801	\$ -	\$ -	\$	165,801
8200.146	Mancamp:	\$ 45,683	\$ -	\$ -	\$	45,683
8200.137	Casing Services:	\$ 72,220	\$ -	\$ -	\$	72,220
8200.138	Cementing:	\$ 200,213	\$ -	\$ -	\$	200,213
8200.106	Transportation:	\$ 135,216	\$ -	\$ -	\$	135,216
8200.125	Inspection/Testing:	\$ 45,311	\$ -	\$ -	\$	45,311
8200.144	Company Supervision:	\$ 2,400	\$ -	\$ -	\$	2,400
8200.107	Consulting Services:	\$ 250,332	\$ -	\$ -	\$	250,332
8200.127	Contract Labor:	\$ 27,283	\$ -	\$ -	\$	27,283
8200.168	Roustabout Services:	\$ 2,199	\$ -	\$ -	\$	2,199
8200.136	Mudlogging:	\$ -	\$ -	\$ -	\$	
8200.143	Geo-Steering:	\$ 8,084	\$ -	\$ -	\$	8,084
8200.134	Open Hole Logging:	\$ -	\$ -	\$ -	\$	
8200.135	Coring & Analysis:	\$ -	\$ -	\$ -	\$	
8200.165	Safety & Environmental:	\$ 2,515	\$ -	\$ -	\$	2,515
8200.147	Drilling Overhead:	\$ 5,193	\$ -	\$ -	\$	5,193
8200.148	Miscellaneous:	\$ -	\$ -,	\$ Case Nos. 24543 ⁻ 8	\$151	
8200.153	Contingency:	\$ _	\$ Avant Or	pase Nos. 24543 o Berating, LLC - Exh	1 Z454	,

AFE # NM0119 - Royal Oak 25 Fed Com #009H

Intangible Completio	n	\$	-	\$ 6,297,609	\$ -	\$ 6,297,609
8300.205	Location & Roads:	\$	-	\$ 5,294	\$ -	\$ 5,294
8300.216	Cased Hole Logs & Surveys	\$	-	\$ -	\$ -	\$ -
8300.243	Analysis	\$	-	\$ 12,645	\$ -	\$ 12,645
8300.270	Stimulation:	\$	-	\$ 1,483,399	\$ -	\$ 1,483,399
8300.275	Proppant:	\$	-	\$ 1,193,418	\$ -	\$ 1,193,418
8300.207	Water:	\$	-	\$ 932,358	\$ -	\$ 932,358
8300.274	Water Transfer:	\$	-	\$ 82,673	\$ -	\$ 82,673
8300.266	Chemicals:	\$	-	\$ 443,277	\$ -	\$ 443,277
8300.209	Pump Down Services:	\$	-	\$ 110,117	\$ -	\$ 110,117
8300.214	Wireline/Perforating:	\$	-	\$ 399,556	\$ -	\$ 399,556
8300.203	Fuel, Power:	\$	-	\$ 700,280	\$ -	\$ 700,280
8300.210	Rental Equipment (Surface):	\$	-	\$ 371,475	\$ -	\$ 371,475
8300.277	Mancamp:	\$	-	\$ 18,815	\$ -	\$ 18,815
8300.250	Rental Equipment (Downhole):	\$	-	\$ 43,431	\$ -	\$ 43,431
8300.232	Disposal:	\$	-	\$ 28,704	\$ -	\$ 28,704
8300.276	Safety & Environmental:	\$	-	\$ 6,876	\$ -	\$ 6,876
8300.277	Consulting Services:	\$	-	\$ 200,739	\$ -	\$ 200,739
8300.212	Contract Labor:	\$	-	\$ 30,506	\$ -	\$ 30,506
8300.278	Roustabout Services:	\$	-	\$ 1,581	\$ -	\$ 1,581
8300.220	Company Supervision:	\$	-	\$ 5,058	\$ -	\$ 5,058
8300.230	Completions Rig:	\$	-	\$ 39,516	\$ -	\$ 39,516
8300.271	Coil Tubing Unit	\$	-	\$ 112,350	\$ -	\$ 112,350
8300.273	Flowback:	\$	-	\$ 59,201	\$ -	\$ 59,201
8300.229	Transportation:	\$	-	\$ 16,342	\$ -	\$ 16,342
8300.225	Contingency:	\$	-	\$ -	\$ -	\$ -
Intangible Facilities		\$	-	\$ -	\$ 249,376	\$ 249,376
8350.401	Title Work/Permit Fees:	\$	-	\$ -	\$ -	\$ -
8350.402	Damages/ROW:	\$	-	\$ -	\$ -	\$ -
8350.403	Location, Roads:	\$	-	\$ -	\$ 499	\$ 499
8350.405	Pipeline/Flowline Labor:	\$	-	\$ -	\$ -	\$ -
8350.406	Automation/Electrical Labor:	\$	-	\$ -	\$ -	\$ -
8350.407	Engineering/Technical Labor:	\$	-	\$ -	\$ 56,823	\$ 56,823
8350.408	Civil/Mechanical Labor:	\$	-	\$ -	\$ 115,718	\$ 115,718
8350.409	Commissioning Labor:	\$	-	\$ -	\$ -	\$ -
8350.410	Transportation:	\$	-	\$ -	\$ 15,638	\$ 15,638
8350.404	Equipment Rentals:	\$	-	\$ -	\$ 9,982	\$ 9,982
8350.411	Safety & Environmental:	\$	-	\$ -	\$ -	\$ -
8350.413	Contingency:	\$	-	\$ -	\$ 50,716	\$ 50,716
TC	TOTAL INTANGIBLE COSTS >>>			\$ 6,297,609	\$ 249,376	\$ 9,631,793

TOTAL D&C&F COSTS >>>	\$ 4,619,200	\$ 6,609,900	\$ 1,065,027	\$ 12,294,127
TOTAL D&C&F COSTS >>>	Drilling	Completion	Facilities	Total

This Authority For Expenditure is based on cost estimates only. Billing will reflect your proportionate share of the actual invoice costs.

Company:	Working Interest:
Signature:	Date:
By:	

Summary of Contacts

Royal Oak 25 Fed Com #301H-#304H / #501H-#504H / #601H-#604H / #006H-##009H Avant Operating, LLC Case Nos. 24543 & 24544 Exhibit C-9



ALL of Section 25, Township 18 South, Range 33 East, N.M.P.M., & ALL of Section 36, Township 18 South, Range 33 East, N.M.P.M., Lea County, New Mexico

- Avant retained a broker who conducted extensive title work to determine the working interest owners and other interest owners.
- Avant searched public records, phone directory, LexisNexis subscription, and conducted various internet searches.
- Avant sent well proposals starting on or around March 7, 2024.
- Avant proposed general terms of a Joint Operating Agreement (JOA) within the well proposal letters sent to working interest owners.
- Avant sent working interest owners a JOA upon request.
- Avant had multiple communications with uncommitted working interest owners, outlined on the following exhibit.
- Avant's counsel sent notices of the force pooling applications to the addresses of record for uncommitted interest owners and overriding royalty owners.
- Avant published notice in a newspaper of general circulation in the county where the wells will be located.



Avant Operating, LLC Case No. 24544 Exhibit C-9



ALL of Section 25, Township 18 South, Range 33 East, N.M.P.M., & ALL of Section 36, Township 18 South, Range 33 East, N.M.P.M., Lea County, New Mexico

Owner Name	% of Interest	Date Proposal Letter Sent	Proposal Letter Received	Follow-Up / Comments				
T.H. McElvain Oil & Gas LLLP	4.13%	3/7/2024	3/11/2024	Multiple conversations with owner to provide spud date and development plans. Owner returned elections to participate and signed JOA.				
Morris Associates II	2.13%	3/11/2024	3/14/2024	Well proposal package received. No further inquiries.				
Carlton Beal Family Trust for Kelly Beal	0.33%	3/11/2024 4/11/2024	3/15/2024 4/11/2024	Sent well proposals to last known address via USPS. Conversations with BTA Oil Producers, LLC indicated they have Power of Attorney for internal investors and will manage all well proposal decisions. BTA provided a list of investor names and indicated all communication will be through BTA. Re-ent BTA well proposals via email on 4/11. BTA indicated their investors will wait until pooling proceedings are completed before entering into a JOA.				
Trust #1430-1-09	0.21%	3/11/2024	Undeliverable	Searched county records and for updated address information.				
Trust #1430-3-09	0.18%	3/11/2024	Undeliverable	Searched county records for updated address information.				
Trust #1430-4-09	0.18%	3/11/2024	Undeliverable	Searched county records for updated address information.				
Carlton Beal Family Trust for Spencer Beal	0.16%	3/11/2024 4/11/2024	3/15/2024 4/11/2024	BTA investor owner - see follow-up comment for Carlton Beal Family Trust for log of communications through BTA.				
Scott Evans Beal KBG 2020 GST Gift Trust	0.16%	3/11/2024 4/11/2024	3/15/2024 4/11/2024	BTA investor owner - see follow-up comment for Carlton Beal Family Trust for log of communications through BTA.				
Lynard Chris Hinojosa, Jr. KBG 2020 GST Gift Trust	0.16%	3/11/2024 4/11/2024	3/15/2024 4/11/2024	BTA investor owner - see follow-up comment for Carlton Beal Family Trust for log of communications through BTA.				
Bernard E. Alpern Trust	0.16%	3/11/2024	Undeliverable	Searched county records for updated address information.				
Trust #0417-02-03-04	0.12%	3/11/2024	Undeliverable	Searched county records for updated address information.				
Trobaugh Properties	0.96%	3/11/2024 4/11/2024	3/15/2024 4/11/2024	BTA investor owner - see follow-up comment for Carlton Beal Family Trust for log of communications through BTA.				
Trust #1430-2-09	0.09%	3/11/2024	Undeliverable	Searched county records for updated address information.				
Carlton Evans Beal, Jr. Family Trust fbo Carlton Beal, III	0.08%	3/11/2024 4/11/2024	Undeliverable 4/11/2024	BTA investor owner - see follow-up comment for Carlton Beal Family Trust for log of communications through BTA.				
Carlton Evans Beal, Jr. Family Trust fbo Cristina Johnstone	0.08%	3/11/2024 4/11/2024	Undeliverable 4/11/2024	BTA investor owner - see follow-up comment for Carlton Beal Family Trust for log of communications through BTA.				
Carlton Evans Beal, Jr. Family Trust fbo Helena Pedregon	0.08%	3/11/2024 4/11/2024	Undeliverable 4/11/2024	BTA investor owner - see follow-up comment for Carlton Beal Family Trust for log of communications through BTA.				
Carlton Evans Beal, Jr. Family Trust fbo Lauren Sherry	0.08%	3/11/2024 4/11/2024	Undeliverable 4/11/2024	BTA investor owner - see follow-up comment for Carlton Beal Family Trust for log of communications through BTA.				
Barry A. Beal Family Trust fbo Barry Beal, Jr.	0.08%	3/11/2024 4/11/2024	Undeliverable 4/11/2024	BTA investor owner - see follow-up comment for Carlton Beal Family Trust for log of communications through BTA.				
Barry A. Beal Family Trust fbo Stuart Beal	0.08%	3/11/2024 4/11/2024	Undeliverable 4/11/2024	BTA investor owner - see follow-up comment for Carlton Beal Family Trust for log of communications through BTA.				
Barry A. Beal Family Trust fbo Elizabeth Beal Davenport	0.08%	3/11/2024 4/11/2024	Undeliverable 4/11/2024	BTA investor owner - see follow-up comment for Carlton Beal Family Trust for log of communications through BTA.				



Avant Operating, LLC Case No. 24544 Exhibit C-9



ALL of Section 25, Township 18 South, Range 33 East, N.M.P.M., & ALL of Section 36, Township 18 South, Range 33 East, N.M.P.M., Lea County, New Mexico

Owner Name	Owner Name % of Interest '		Proposal Letter Received	Follow-Up / Comments
Barry A. Beal Family Trust fbo Stephen Beal	0.08%	3/11/2024 4/11/2024	Undeliverable 4/11/2024	BTA investor owner - see follow-up comment for Carlton Beal Family Trust for log of communications through BTA.
Glickman Oil and Gas Properties, LLC	0.08%	4/10/2024 4/11/2024	4/13/2024 4/11/2024	BTA investor owner - see follow-up comment for Carlton Beal Family Trust for log of communications through BTA.
BTA Oil Producers	0.07%	3/11/2024	3/15/2024	Answered several questions from Rex Barker regarding development timing and target formations. Rex indicated BTA and their investors will wait until pooling proceedings before entering into a JOA.
Trust #1430-5-09	0.06%	3/11/2024	Undeliverable	Searched county records for updated address information.
Roger P. Palma	0.06%	3/11/2024	3/14/2024	Received returned well proposals on 3/20 - owner not participating.
Spencer E. Beal, Jr. GST Trust	0.06%	4/11/2024	4/11/2024	BTA investor owner - see follow-up comment for Carlton Beal Family Trust for log of communications through BTA.
Kimberly E. Beal GST Trust	0.06%	4/11/2024	4/11/2024	BTA investor owner - see follow-up comment for Carlton Beal Family Trust for log of communications through BTA.
Rebecca G. Beal McClure GST Trust	0.06%	4/11/2024	4/11/2024	BTA investor owner - see follow-up comment for Carlton Beal Family Trust for log of communications through BTA.
Barry Beal	0.05%	4/11/2024	4/11/2024	BTA investor owner - see follow-up comment for Carlton Beal Family Trust for log of communications through BTA.
Barry Beal, Jr.	0.05%	4/11/2024	4/11/2024	BTA investor owner - see follow-up comment for Carlton Beal Family Trust for log of communications through BTA.
Forman Energy Corporation	0.05%	3/11/2024	4/16/2024	Well proposal package received. No further inquiries.
Robert M. Davenport, Jr.	0.05%	4/11/2024	4/11/2024	BTA investor owner - see follow-up comment for Carlton Beal Family Trust for log of communications through BTA.
Stuart E. Beal	0.05%	4/11/2024	4/11/2024	BTA investor owner - see follow-up comment for Carlton Beal Family Trust for log of communications through BTA.
Kelly Beal	0.05%	4/11/2024	4/11/2024	BTA investor owner - see follow-up comment for Carlton Beal Family Trust for log of communications through BTA.
Spencer Beal	0.04%	4/11/2024	4/11/2024	BTA investor owner - see follow-up comment for Carlton Beal Family Trust for log of communications through BTA.
Trustee u/w/o Geral N. Frank fbo Peter Frank	3/11/2024 Undelivera		Undeliverable 4/11/2024	BTA investor owner - see follow-up comment for Carlton Beal Family Trust for log of communications through BTA.
Trustee u/w/o Geral N. Frank fbo Lynn Bettman	0.04%	3/11/2024 4/11/2024	Undeliverable 4/11/2024	BTA investor owner - see follow-up comment for Carlton Beal Family Trust for log of communications through BTA.
Carlton Beal, Jr.	0.05%	4/11/2024	4/11/2024	BTA investor owner - see follow-up comment for Carlton Beal Family Trust for log of communications through BTA.
Elizabeth W. Murov, LLC	0.03%	3/11/2024	3/14/2024	Well proposal package received. No further inquiries.
Blank Living Investment Trust dated 7/24/1989	0.03%	4/11/2024	4/11/2024	BTA investor owner - see follow-up comment for Carlton Beal Family Trust for log of communications through BTA.



Avant Operating, LLC Case No. 24544 Exhibit C-9



ALL of Section 25, Township 18 South, Range 33 East, N.M.P.M., & ALL of Section 36, Township 18 South, Range 33 East, N.M.P.M., Lea County, New Mexico

Owner Name	% of Interest	Date Proposal Letter Sent	Proposal Letter Received	Follow-Up / Comments
Allan E. Bulley, Jr.	0.03%	3/11/2024	3/18/2024	Well proposal package received. No further inquiries
Cerri Family Trust uta dated 12/6/1988	0.03%	3/11/2024	3/15/2024	Well proposal package received. No further inquiries.
Phyllis Mack	0.03%	3/11/2024	3/15/2024	Well proposal package received. No further inquiries.
Phyllis Mack, Trustee	0.03%	3/11/2024	3/15/2024	Well proposal package received. No further inquiries.
The R Company	0.03%	4/11/2024	4/11/2024	BTA investor owner - see follow-up comment for Carlton Beal Family Trust for log of communications through BTA.
Sydell Shaw and Gerald Shaw	0.03%	3/11/2024	3/14/2024	Well proposal package received. No further inquiries.
Trione Interest	0.03%	3/11/2024	3/16/2024	Well proposal package received. No further inquiries.
Jane C. Gottschalk	0.03%	3/12/2024 4/11/2024	Undeliverable 4/11/2024	BTA investor owner - see follow-up comment for Carlton Beal Family Trust for log of communications through BTA.
Salvatore Giordano 1990 Irrevocable Family Trust	0.03%	3/12/2024	3/16/2024	Well proposal package received. No further inquiries.
Davenport Conger Properties, LP	0.03%	4/11/2024	4/11/2024	BTA investor owner - see follow-up comment for Carlton Beal Family Trust for log of communications through BTA.
Currie Family Resources, LP	0.03%	3/12/2024	3/15/2024	Well proposal package received. No further inquiries.
Scott Evans Beal	0.02%	4/11/2024	4/11/2024	BTA investor owner - see follow-up comment for Carlton Beal Family Trust for log of communications through BTA.
Lynard Chris Hinojosa, Jr. Living Trust	0.02%	3/12/2024 4/11/2024	3/15/2024 4/11/2024	BTA investor owner - see follow-up comment for Carlton Beal Family Trust for log of communications through BTA.
Abby R. Bloch aka Abby Spiegelman	0.01%	3/12/2024	3/15/2024	Well proposal package received. No further inquiries.
Kathy Spiegelman	0.01%	3/12/2024	3/14/2024	Well proposal package received. No further inquiries.
James Spiegelman	0.01%	3/12/2024	3/15/2024	Well proposal package received. No further inquiries.
Harold E. Henderson Self Trusted Trust dated 8/7/1987	0.01%	3/12/2024	3/15/2024	Well proposal package received. No further inquiries.
Janet M. Henderson Self Trusted Trust dated 8/7/1987	0.01%	3/12/2024	3/15/2024	Well proposal package received. No further inquiries.
Telco II, A California General Partnership	0.01%	3/12/2024	3/15/2024	Well proposal package received. No further inquiries.
Gisler Family Trust	0.01%	3/12/2024	3/14/2024	Well proposal package received. No further inquiries.
Gregory Ralph Stone 2004 Trust	0.01%	3/12/2024 4/11/2024	Undeliverable 4/11/2024	BTA investor owner - see follow-up comment for Carlton Beal Family Trust for log of communications through BTA.
Robert H. McCall aka R. H. McCall	0.01%	3/12/2024	3/15/2024	Spoke with owner on phone 3/19 to provide clarity regarding well proposals and title information.
Carroll Cartwright, III	0.01%	3/12/2024	3/16/2024	Well proposal package received. No further inquiries.
Georgette Cartwright Nichols	0.01%	3/12/2024	3/15/2024	Well proposal package received. No further inquiries.
Trustee uta dated 8/7/1990 of Lawrence Chaffin	0.01%	3/12/2024 4/11/2024	Undeliverable 4/11/2024	BTA investor owner - see follow-up comment for Carlton Beal Family Trust for log of communications through BTA.
McKittrick Living Trust dated 12/25/2017	0.01%	3/12/2024	3/15/2024	Well proposal package received. No further inquiries.
Michele J. David Family Trust	0.01%	3/12/2024	3/15/2024	Well proposal package received. No further inquiries.



Avant Operating, LLC Case No. 24544 Exhibit C-9



ALL of Section 25, Township 18 South, Range 33 East, N.M.P.M., & ALL of Section 36, Township 18 South, Range 33 East, N.M.P.M., Lea County, New Mexico

Owner Name	% of Interest	Date Proposal Letter Sent	Proposal Letter Received	Follow-Up / Comments
M. Robert Gallop 1997 Revocable Trust u/a dated 11/12/197	0.01%	3/12/2024	3/14/2024	Well proposal package received. No further inquiries.
Patricia A. Shea Ryan	0.01%	3/12/2024	3/15/2024	Well proposal package received. No further inquiries.
Patricia M. Booth	0.01%	3/12/2024	3/14/2024	Well proposal package received. No further inquiries.
Jonathan Gould	0.01%	3/12/2024	3/22/2024	Well proposal package received. No further inquiries.
Judson Gould	0.01%	3/12/2024	3/14/2024	Well proposal package received. No further inquiries.
Trust u/w/o May Nora Shea fbo William A. Shea, Jr.	0.01%	3/12/2024	3/21/2024	Well proposal package received. No further inquiries.
Andrew Steven Halperin Family Trust dated 1/1/2007	0.01%	3/12/2024	3/15/2024	Well proposal package received. No further inquiries.
Seth J. Atlas	0.01%	3/12/2024	3/16/2024	Well proposal package received. No further inquiries.
Clifford R. Atlas	0.01%	3/12/2024	3/14/2024	Well proposal package received. No further inquiries.
Robin Stone Smith	0.01%	3/12/2024	3/15/2024	Well proposal package received. No further inquiries.
Matthew P. Portoni and Megan G. Portoni Revocable Family Trust dated 10/8/2018	0.01%	3/12/2024	3/16/2024	Well proposal package received. No further inquiries.
Barbara G. Gilbert 1997 Revocable Trust	0.01%	3/12/2024	3/14/2024	Well proposal package received. No further inquiries.
Andrew L. Klau	0.0014%	3/12/2024	Undeliverable	Searched county records and White Pages for updated address information.
Edward D. Klau	0.0014%	3/12/2024	3/15/2024	Well proposal package received. No further inquiries.
Lisbeth L. Klau	0.0014%	3/12/2024	3/15/2024	Well proposal package received. No further inquiries.
Patricia Ann Wolff	0.0034%	3/12/2024	3/14/2024	Well proposal package received. No further inquiries.
Spencer Beal Family Trust fbo Spencer Beal, Jr.	0.0024%	4/11/2024	4/11/2024	BTA investor owner - see follow-up comment for Carlton Beal Family Trust for log of communications through BTA.
Spencer Beal Family Trust fbo Kimberly Beal	0.0024%	4/11/2024	4/11/2024	BTA investor owner - see follow-up comment for Carlton Beal Family Trust for log of communications through BTA.
Spencer Beal Family Trust fbo Rebecca Beal	0.0024%	4/11/2024	4/11/2024	BTA investor owner - see follow-up comment for Carlton Beal Family Trust for log of communications through BTA.
Kelly Beal Family Trust fbo Robin Beal	0.0024%	4/11/2024	4/11/2024	BTA investor owner - see follow-up comment for Carlton Beal Family Trust for log of communications through BTA.
Kelly Beal Family Trust fbo Leigh Beal	0.0024%	4/11/2024	4/11/2024	BTA investor owner - see follow-up comment for Carlton Beal Family Trust for log of communications through BTA.
Kelly Beal Family Trust fbo Kelley Beal	0.0024%	4/11/2024	4/11/2024	BTA investor owner - see follow-up comment for Carlton Beal Family Trust for log of communications through BTA.
Andrew Steven Halperin Family Trust dated 1/1/2007	0.0024%	3/12/2024	3/15/2024	Well proposal package received. No further inquiries.
Roberta H. Brayer Family Trust dated 1/1/2007	0.0023%	3/12/2024	3/15/2024	Well proposal package received. No further inquiries.
Alexander E. Fisher Trust u/w/o Dora Fisher	0.0023%	3/12/2024 4/11/2024	Undeliverable 4/11/2024	BTA investor owner - see follow-up comment for Carlton Beal Family Trust for log of communications through BTA.



Avant Operating, LLC Case No. 24544 Exhibit C-9



ALL of Section 25, Township 18 South, Range 33 East, N.M.P.M., & ALL of Section 36, Township 18 South, Range 33 East, N.M.P.M., Lea County, New Mexico

Owner Name	% of Interest	Date Proposal Letter Sent	Proposal Letter Received	Follow-Up / Comments
Ellen R. Harvey	0.0021%	3/12/2024	3/15/2024	Well proposal package received. No further inquiries.
Steven A. Ruskin	0.0021%	3/12/2024	3/14/2024	Well proposal package received. No further inquiries.
The Kathryn Patricia Beal GST Gift Trust	0.0018%	4/11/2024	4/11/2024	BTA investor owner - see follow-up comment for Carlton Beal Family Trust for log of communications through BTA.
The Cynthia Keleen Beal GST Gift Trust	0.0018%	4/11/2024	4/11/2024	BTA investor owner - see follow-up comment for Carlton Beal Family Trust for log of communications through BTA.
The Ashley Carruth Beal GST Gift Trust	0.0018%	4/11/2024	4/11/2024	BTA investor owner - see follow-up comment for Carlton Beal Family Trust for log of communications through BTA.
The Michael Adams Beal GST Gift Trust	0.0018%	4/11/2024	4/11/2024	BTA investor owner - see follow-up comment for Carlton Beal Family Trust for log of communications through BTA.
Ashley Beal LaFevers	0.0016%	4/11/2024	4/11/2024	BTA investor owner - see follow-up comment for Carlton Beal Family Trust for log of communications through BTA.
Trainer Partners, Ltd.	4.85%	3/12/2024	3/14/2024	Emailed owner in 2023 when first round of well proposals were sent to provide WI/NRI information. Emailed with owner again 4/25 when new round of proposals were sent.
Community Minerals, LLC	3.56%	3/7/2024	3/9/2024	Emailed owner in 2023 when first round of well proposals were sent to provide WI/NRI information. Emailed with owner again 4/25 when new round of proposals were sent.
Adams Family Living Trust	0.17%	3/11/2024	3/14/2024	Well proposal package received. No further inquiries.
Prima Exploration, Inc	2.75%	3/11/2024	3/13/2024	Emailed with owner on 3/18 to discuss owner WI in proposed wells. Sent email 5/21 asking if they'd like to sell their interest. Spoke with land manager on phone 6/5 to discuss pooling process.
Julia Ann Hissom Trust	0.06%	3/7/2024	3/9/2024	Spoke with owner on phone 4/16 and she provided updated address and sent proposals via email. Spoke with Louis Buffington, the Hissom family rep, many times over time period 5/17 to 6/10 regarding offer to purchase interest and well proposals. Sent Louis and family JOA for their review on 5/30. Owner returned signed JOA.
Robert Davis Hissom Trust	0.06%	3/7/2024	3/9/2024	Spoke with Louis Buffington, the Hissom family rep, many times over time period 5/17 to 6/10 regarding offer to purchase interest and well proposals. Sent Louis and family JOA for their review on 5/30. Owner returned signed JOA.
MitchOil, LLC	0.38%	3/7/2024	3/9/2024	Emailed with owner on 3/18 to provide WI and NRI for owner.
Val Joe Hill	0.10%	3/11/2024	3/14/2024	Well proposal package received. No further inquiries.
Jerry Kent Phillips	0.06%	3/11/2024	3/16/2024	Emailed with owner 3/19 to provide WI and explain options with the well proposals. Received elections not to participate on 4/2.



Summary of Contacts Royal Oak 25 Fed Com

Royal Oak 25 Fed Com #301H-#304H / #501H-#504H / #601H-# Avant Operating, LLC Case No. 24544 Exhibit C-9



ALL of Section 25, Township 18 South, Range 33 East, N.M.P.M., & ALL of Section 36, Township 18 South, Range 33 East, N.M.P.M., Lea County, New Mexico

Owner Name	% of Interest	Date Proposal Letter Sent	Proposal Letter Received	Follow-Up / Comments
Connie Jean Phillips Jackson	0.06%	3/11/2024	3/14/2024	Spoke with owner on 3/20 to explain well proposals. Received elections not to participate on 4/8.
Terry Smith	0.05%	3/11/2024		Sent proposals via USPS. Updated title later showed assignment into Cavalry Energy Partners, LLC.
Larry Smith	0.05%	3/11/2024		Sent proposals via USPS. Updated title later showed assignment into Cavalry Energy Partners, LLC.
Kimbrough Working Interests, LLC	0.38%	3/11/2024	3/14/2024	Spoke with Plains Bank (agent for owner) and answered title and AFE questions. Sent offer to purchase interest and currently working through assignment paperwork to acquire interest.
Stumhoffer Family Partnership, LP	0.84%	3/11/2024	3/14/2024	Well proposal package received. No further inquiries.
Terri Jan Smith	0.14%	3/11/2024	Undeliverable	Searched county records and White Pages for updated address information.
Jerry Wilbanks	0.17%	3/11/2024	3/16/2024	Spoke with representative for owner and provided NRI in unit. Received correspondence from Anthem Oil and Gas on 6/4 to notice us of acquisition of interest. Waiting for assignment to update our records.
Franklin Mountain Energy 3, LLC	15.13%	4/9/2024	4/12/2024	Sent well proposals to Franklin Mountain Energy on 4/9 via email as well as USPS. Entered into acquisition discussions with owner in early June and Avant et al purchased interest.
COG Operating LLC	7.64%	3/7/2024		Emailed COG on 3/27 to answer initial questions regarding development timing and provide WI/NRI. Sent JOA on 4/9. Received feedback via email on 5/29 and working through JOA discussions.
Red River Energy Partners	5.06%	3/7/2024	3/9/2024	Predecessor in title, Baber Well Serving Company, Bovina Limited Liability Company and Bullet Limited Liability Company received well proposals in March. Red River noticed me of acquisition. Sent over JOA for review on 5/1, as well as several deal options.
Nearburg Exploration Company	1.40%	3/7/2024	3/9/2024	Emailed with owner regarding well proposals and title.
Trust B u/w/o Julie S. Herkenhoff, deceased	0.24%	4/10/2024		Searched county records and White Pages for updated address information.
Duran Properties, LLC	0.28%	4/10/2024	4/13/2024	Well proposal package received. No further inquiries.
The Ralph E. McElvain, Jr. Trust dated 12/13/2007	0.05%	4/10/2024	4/12/2024	Well proposal package received. No further inquiries.
Peggy McElvain	0.05%	4/10/2024	Undeliverable	Searched county records and White Pages for updated address information.



Avant Operating, LLC Case No. 24544 Exhibit C-9



ALL of Section 25, Township 18 South, Range 33 East, N.M.P.M., & ALL of Section 36, Township 18 South, Range 33 East, N.M.P.M., Lea County, New Mexico

Owner Name	% of Interest	Date Proposal Letter Sent	Proposal Letter Received	Follow-Up / Comments
Heirs of Murrell J. Abbott & wife, Barbara Jane Abbott,				Emailed heir of Murrell and Barbara, and provided WI/NRI in unit. Sent a few
both deceased	0.09%	4/10/2024	4/15/2024	title questions that need to be cleared up before offer is made.
Budd Living Trust	0.02%	4/10/2024	Undeliverable	Searched county records and White Pages for updated address information.
				Corresponded with Kaiser-Francis from 3/18 to present to discuss well proposals
				and potential deal ideas. Answered questions regarding WI/NRI and development timing. Sent JOA for review. Had technical call with Kaiser Francis
Kaiser-Francis Oil Company	6.92%	3/7/2024	3/9/2024	team on 5/7 to discuss proposed wells. Still negotiating potential deal options.
Earthstone Permian LLC		- /- /	_ ,_ ,	Avant started deal negotiations with Permian Resources in November 2023. Both parties have had productive conversations and deal discussions since that date.
	4.03%	3/7/2024	3/9/2024	Updated deal terms sent to Permian Resources in May 2024.
McElvain Oil Company, LP	1.60%	3/11/2024	3/14/2024	Emailed owner on 2/15 and 5/21 regarding offer to purchase interest.
Maybole, LLC	0.93%	3/11/2024	3/14/2024	Emailed owner on 1/31 to provide WI/NRI in unit. Sent offer to purchase interest on 2/14 and 5/21- owner is reviewing offer.
Buckeye Energy Inc.	0.50%	3/12/2024	3/14/2024	Emailed With owner on 3/25 to provide WI/NRI in unit. Sent offer to purchase interest on 4/12 but offer was declined.
Keith Budd, Trustee of the Tamra Hissom Budd Trust	0.05%	3/11/2024	3/14/2024	Spoke with trustee on 5/8 regarding updated addresses for the trust. Spoke with Louis Buffington, the Hissom family rep, many times over time period 5/17 to 6/10 regarding offer to purchase interest and well proposals. Sent Louis and family JOA for their review on 5/30. Owner returned signed JOA.
Alexandra Carson Hissom, Trustee of the Alexandra	0.050	4/40/2004	4/45/2004	Spoke with Louis Buffington, the Hissom family rep, many times over time period 5/17 to 6/10 regarding offer to purchase interest and well proposals. Sent Louis
Carson Hissom Trust	0.06%	4/10/2024	4/15/2024	and family JOA for their review on 5/30. Owner returned signed JOA.
Nancy Gillis Sobeck	0.06%	4/10/2024	4/15/2024	Well proposal package received. No further inquiries.
MATCO 850, Ltd.	1.41%	4/10/2024	4/15/2024	Well proposal package received. No further inquiries.
Caroline Hissom Wallace, Trustee of the Caroline Hissom Wallace Trust	0.06%	3/11/2024	3/14/2024	Spoke with Louis Buffington, the Hissom family rep, many times over time period 5/17 to 6/10 regarding offer to purchase interest and well proposals. Sent Louis and family JOA for their review on 5/30. Owner returned signed JOA.
Estate of David M. Trainer	0.09%	4/10/2024	Undeliverable	Searched county records and White Pages for updated address information.



Summary of Contacts

Royal Oak 25 Fed Com #301H-#304H / #501H-#504H / #601H-#604H Avant Operating, LLC Case No. 24544 Exhibit C-9



ALL of Section 25, Township 18 South, Range 33 East, N.M.P.M., & ALL of Section 36, Township 18 South, Range 33 East, N.M.P.M., Lea County, New Mexico

Owner Name	% of Interest	Date Proposal Letter Sent	Proposal Letter Received	Follow-Up / Comments
Taylor Jordan Phillips Wayne	0.03%	0.03% 4/11/2024 4/		Received updated owner address from relative to owner. No further inquiries.
Cavalry Energy Partners, LLC	0.57%	4/10/2024	4/13/2024	Well proposal package received. No further inquiries.
John R. Holloway (Life Estate)	0.03%	4/10/2024	Undeliverable	Searched county records and White Pages for updated address information.
Moser Revocable Trust, Charles E. Moser and Vicky J. Moser	0.02%	4/10/2024	Undeliverable	Searched county records and White Pages for updated address information.
Peggy Runyan	0.02%	4/10/2024	4/13/2024	Well proposal package received. No further inquiries.
Brian Peter McGary 2017 Revocable Trust	0.52%	3/11/2024	3/15/2024	Emailed Bank of America (trustee of Trust) on 3/22 with WI for trust. Received emailed on 4/16 with term assignment offer. Negotiating terms of term assignment.
Mary Jane McGary Trust	0.52%	3/11/2024	3/15/2024	Received email 6/7 from agent for trust, regarding well proposals. Provided updated address for owner and discussing potential deal options.
McGary Family Trust	0.52%	3/11/2024	3/15/2024	Well proposal package received. No further inquiries.
Jacqueline M. Withers Revocable Trust	0.78%	3/11/2024	Undeliverable	Emailed agent for trust on 5/24 to discuss proposals and potential deal offers. Last known address is not deliverable.
All-Liberty Energy Co.	0.04%	3/12/2024	3/15/2024	Emailed with owner regarding well proposals on 3/18. Answered questions regarding development timing and AFEs. Received email 5/10 informing me she signed a letter of intent to sell interest but have not received assignment to update our records.
Estate of Patty Hill Holloway, deceased	0.04%	3/11/2024	3/14/2024	Well proposals were sent to last known heirs.
Ann Kimbrough Irrevocable Trust Share of The Calvin and Ann Kimbrough Revocable Trust	0.12%	3/11/2024	3/14/2024	Spoke with Plains Bank (agent for owner) and she provided assignment from owner into Kimbrough Working Interests, LLC. Sent offer to purchase interest and currently working through assignment paperwork to acquire interest.



Summary of Contacts Royal Oak 25 Fed Com #006H-#009H Avant Operating, LLC Case No. 24543 Exhibit C-9



ALL of Section 25, Township 18 South, Range 33 East, N.M.P.M., & ALL of Section 36, Township 18 South, Range 33 East, N.M.P.M., Lea County, New Mexico

Owner Name	% of Interest	Date Proposal Letter Sent	Proposal Letter Received	Follow-Up / Comments
T.H. McElvain Oil & Gas LLLP	3.84%	3/7/2024	3/11/2024	Multiple conversations with owner to provide spud date and development plans. Owner returned elections to participate and signed JOA.
Caroline Hissom Wallace Trust	0.02%	3/11/2024	3/14/2024	Spoke with Louis Buffington, the Hissom family rep, many times over time period 5/17 to 6/10 regarding offer to purchase interest and well proposals. Sent Louis and family JOA for their review on 5/30. Owner returned signed JOA.
Alexandra Hissom Trust	0.02%	4/10/2024	4/15/2024	Spoke with Louis Buffington, the Hissom family rep, many times over time period 5/17 to 6/10 regarding offer to purchase interest and well proposals. Sent Louis and family JOA for their review on 5/30. Owner returned signed JOA.
Julia Ann Hissom Trust	0.02%	3/7/2024	3/9/2024	Spoke with owner on phone 4/16 and she provided updated address and sent proposals via email. Spoke with Louis Buffington, the Hissom family rep, many times over time period 5/17 to 6/10 regarding offer to purchase interest and well proposals. Sent Louis and family JOA for their review on 5/30. Owner returned signed JOA.
Robert Hissom Trust	0.02%	3/7/2024	3/9/2024	Spoke with Louis Buffington, the Hissom family rep, many times over time period 5/17 to 6/10 regarding offer to purchase interest and well proposals. Sent Louis and family JOA for their review on 5/30. Owner returned signed JOA.
Budd Living Trust	0.02%	4/10/2024	Undeliverable	Searched county records and White Pages for updated address information.
EOG Resources Inc.	6.25%	4/10/2024	4/15/2024	Well proposal package received. No further inquiries.
Trainer Partners, Ltd.	4.52%	3/12/2024	3/14/2024	Emailed owner in 2023 when first round of well proposals were sent. Provided WI/NRI information. Emailed with owner again 4/25 when new round of proposals were sent.
Community Minerals, LLC	4.49%	3/7/2024	3/9/2024	Emailed owner in 2023 when first round of well proposals were sent. Provided WI/NRI information. Emailed with owner again 4/25 when new round of proposals were sent.
COG Operating LLC	7.64%	3/7/2024	3/11/2024	Emailed COG on 3/27 to answer initial questions regarding development timing and provide WI/NRI. Sent JOA on 4/9. Received feedback via email on 5/29 and working through JOA discussions.



Summary of Contacts Royal Oak 25 Fed Com #006H-#009H Avant Operating, LLC Case No. 24543 Exhibit C-9



ALL of Section 25, Township 18 South, Range 33 East, N.M.P.M., & ALL of Section 36, Township 18 South, Range 33 East, N.M.P.M., Lea County, New Mexico

Summary of Contacts:

Owner Name	% of Interest	Date Proposal Letter Sent	Proposal Letter Received	Follow-Up / Comments
				Predecessor in title, Baber Well Serving Company, Bovina Limited Liability
				Company and Bullet Limited Liability Company received well proposals in March.
				Red River noticed me of acquisition. Sent over JOA for review on 5/1, as well as
Red River Energy Partners	5.06%	3/7/2024	3/9/2024	several deal options.
Nearburg Exploration Company	1.40%	3/7/2024	3/9/2024	Emailed with owner regarding well proposals and title.
Trust B u/w/o Julie S. Herkenhoff, deceased	0.24%	4/10/2024		Searched county records and White Pages for updated address information.
Duran Properties, LLC	0.28%	4/10/2024	4/13/2024	Well proposal package received. No further inquiries.
The Ralph E. McElvain, Jr. Trust dated				
12/13/2007	0.05%	4/10/2024	4/12/2024	Well proposal package received. No further inquiries.
Peggy McElvain	0.05%	4/10/2024	Undeliverable	Searched county records and White Pages for updated address information.
Heirs of Murrell J. Abbott & wife, Barbara	0.0370	4/10/2024	Ondenverable	Emailed heir of Murrell and Barbara, and provided WI/NRI in unit. Sent a few title
Jane Abbott	0.09%	4/10/2024	4/15/2024	questions that need to be cleared up before offer is made.
MitchOil, LLC	0.09%	3/7/2024	3/9/2024	Emailed with owner on 3/18 to provide WI and NRI for owner.
IVITCHOII, LLC	0.0370	3/1/2024	3/3/2024	Emailed with owner on 3/18 to provide wrand with for owner.
				Corresponded with Kaiser-Francis from 3/18 to present to discuss well proposals
				and potential deal ideas. Answered questions regarding WI/NRI and development
				timing. Sent JOA for review. Had technical call with Kaiser Francis team on 5/7 to
Kaiser-Francis Oil Company	6.92%	3/7/2024	3/9/2024	discuss proposed wells. Still negotiating potential deal.
				Avant started deal negotiations with Permian Resources in November 2023. Both
				parties have had productive conversations and deal discussions since that date.
				Updated deal terms sent to Permian Resources in May 2024.
Earthstone Permian LLC	4.03%	3/7/2024	3/9/2024	
				Emailed owner offer to purchase interest on 2/14 and 5/21- owner is reviewing
Maybole, LLC	0.79%	3/11/2024	3/14/2024	offer.
McElvain Oil Company, LP	1.08%	3/11/2024	3/14/2024	Emailed owner regarding offer to purchase interest on 2/15 and 5/21.
				Emailed Bank of America (trustee) on 3/22 with WI for trust. Received emailed on
Brian Peter McGary 2017 Revocable Trust	3.13%	3/11/2024	3/15/2024	4/16 with term assignment offer. Negotiating terms of term assignment.
				Received email 6/7 from agent for trust, regarding well proposals. Provided
McGary Family Trust	3.13%	3/11/2024	3/15/2024	updated address for owner and discussing potential deal options.
Mary Jane McGary Trust	3.13%	3/11/2024	3/15/2024	Well proposal package received. No further inquiries.
ivially Jane Micdally Hust	3.1370	3/11/2024	3/13/2024	Emailed owner on 5/24 to discuss proposals and potential deal offers. Last known
Jacqueline M. Withers Trust	4.69%	2/11/2024	Undolivorable	address is not deliverable.
pacqueime ivi. withers trust	4.09%	3/11/2024	Unideliverable	audiess is not denverable.



STATE OF NEW MEXICO ENERGY, MINERALS, AND NATURAL RESOURCES DEPARTMENT OIL CONSERVATION DIVISION

APPLICATIONS OF AVANT OPERATING, LLC FOR COMPULSORY POOLING AND APPROVAL OF NON-STANDARD SPACING UNIT, LEA COUNTY, NEW MEXICO

CASE NOS. 24543 & 24544

AFFIDAVIT OF JOHN HARPER

John Harper, being first duly sworn upon oath, deposes and states as follows:

- 1. My name is John Harper, and I am employed by Avant Operating, LLC ("Avant") as the Senior Vice President of Assets and Exploration.
- 2. I have previously testified before the New Mexico Oil Conservation Division ("Division"), and my qualifications as an expert in petroleum geology were accepted and made a matter of record. I have several years of experience in petroleum geological matters, and I have worked directly or in a supervisory role with the properties that are the subject of these matters.
- 3. I am familiar with the applications filed by Avant in these cases and the geology involved.
- 4. I am submitting this affidavit in support of Avant's applications in the above-referenced cases pursuant to 19.15.4.12.(A)(1) NMAC.
- 5. **Avant Exhibit D-1** is a base map of the lands showing the proposed Bone Spring and Wolfcamp formation spacing units and wells.
- 6. **Avant Exhibit D-2** is a structure map showing the depth (subsea) to the top of the Bone Spring formation, a marker that defines the top of the target interval for the proposed wells. Contour interval of 200'. The unit being pooled is outlined in bold, and the proposed wells are

Received by OCD: 7/9/2024 4:11:17 PM

Page 121 of 220

identified. The structure map shows regional down-dip to the south. I do not observe any faulting,

pinchouts, or other geologic impediments to developing this target interval.

7. **Avant Exhibit D-3** is a structure map showing the depth (subsea) to the top of the

Wolfcamp formation, a marker that defines the top of the target interval for the proposed wells.

Contour interval of 200'. The unit being pooled is outlined in bold, and the proposed wells are

identified. The structure map shows regional down-dip to the south. I do not observe any faulting,

pinchouts, or other geologic impediments to developing this target interval.

8. **Avant Exhibit D-4** provides cross section locator maps that identifies wells

penetrating the targeted intervals used to construct a structural cross-section from A to A'. These

wells penetrate the targeted intervals, are of good quality, and are representative of the geology in

the area.

9. **Avant Exhibit D-5** includes stratigraphic cross-sections flattened on the top of each

proposed Bone Spring and Wolfcamp formation. Each well in the cross-section contains a gamma

ray, resistivity, and porosity log. The cross-sections demonstrate continuity and consistent

thickness across the target zone, and the well logs on the cross-section give a representative sample

of the targeted interval. The landing zone is highlighted on the exhibit.

10. Based on the attached exhibits, I hereby conclude as follows:

a. The target formations are present and continuous throughout the lands

subject to the applications.

b. The non-standard horizontal spacing and proration units are justified from

a geologic standpoint.

c. There are no structural impediments or faulting that will interfere with

horizontal development.

Received by OCD: 7/9/2024 4:11:17 PM

Page 122 of 220

d. Each quarter-quarter section in the units will contribute more or less equally

to production, and I can confirm each quarter section along the lateral will also contribute

more or less equally to production.

e. The preferred well orientation in this area is North-South so that the wells

run sub-perpendicular to the inferred orientation of the maximum horizontal stress. The

standup orientation will efficiently and effectively develop the subject acreage.

11. **Exhibit D-1** through **Exhibit D-5** were prepared by me or compiled from Avant's

company business records under my direct supervision.

12. The granting of these applications is in the best interest of conservation, the

prevention of waste, and the protection of correlative rights, and will avoid the drilling of

unnecessary wells.

13. I hereby swear that to the best of my knowledge and belief, all of the matters set

forth herein and in the exhibits are true, correct, and accurate.

[Remainder of page left intentionally blank]

1	FI	IR	Т	H	₹R	Α	FI	ŦL	Δ.	N	Г	S	43	ΥE	ГΗ	N	\mathbf{O}	T	
-		, ,			11	\neg		1 /	ъ.	1.3		L 3 /	•				•		

Dated this 19th day of June, 2024.

John Harper Avant Operating

STATE OF COLORADO

) ss.

CITY OF DENVER

The foregoing instrument was subscribed and sworn to before me this day of ________, 2024, by John Harper, Senior Vice President for Assets and Exploration for Avant Operating, LLC.

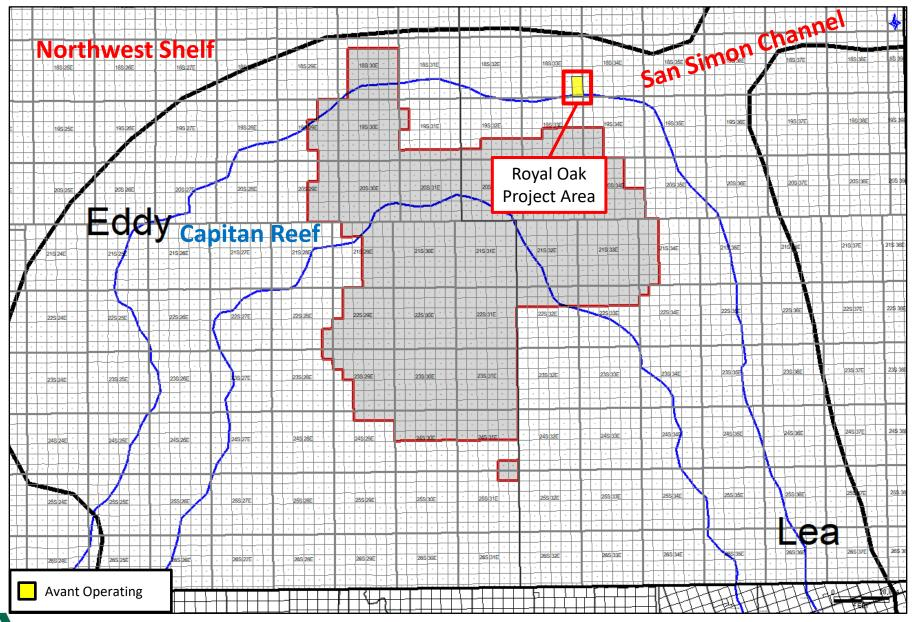
Witness my hand and official seal.

My commission expires: 8/24/2015

KATELYM DICK Notary Public State of Colorado Notary ID # 20214034126 My Commission Expires 08-26-2025 Kately Oil

Regional Locator Map Royal Oak Federal Com #301-304H/501-504H/601-604H/#06H-#009H



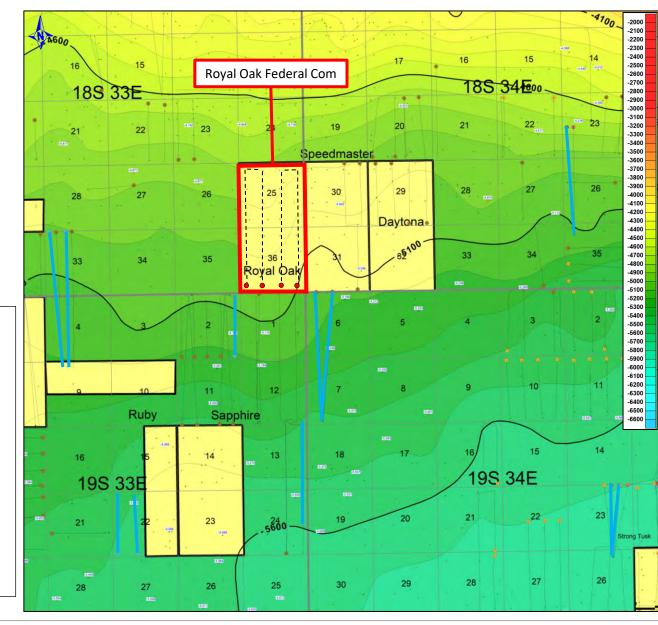




First Bone Spring
Structure Map (TVDSS')
Royal Oak Federal Com #301-304H

Avant Operating, LLC Case Nos. 24544 Exhibit D-2







First Bone Spring Sand Structure (SS)

LEGEND

Avant Planned 1BS

Avant Operating

Royal Oak 25

Fed Com

Fm Color Code (BHL)

1st Bone Spring Sand

2nd Bone Spring Shale

2nd Bone Spring Sand

3rd Bone Spring Shale
 3rd Bone Spring Sand

Wolfcamp Upper

Wolfcamp Lower

Brushy Canyon

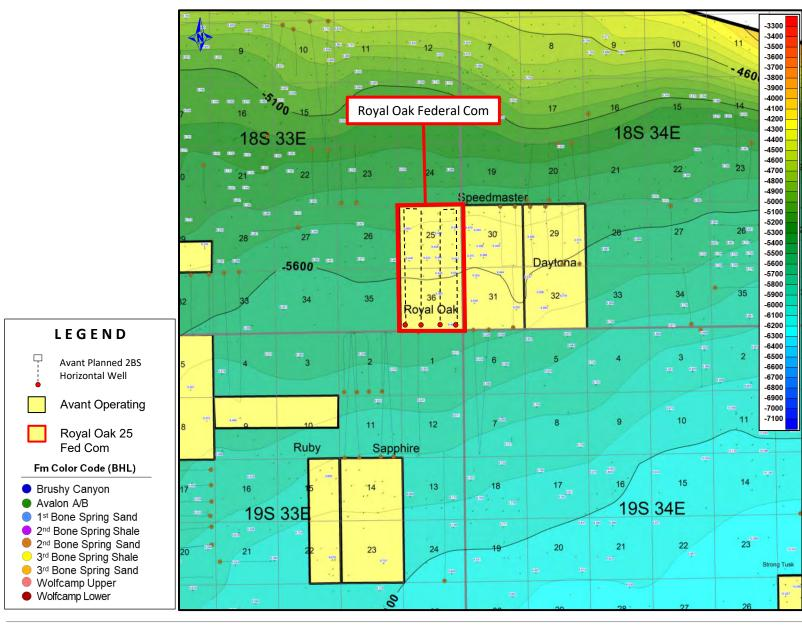
Avalon A/B

Horizontal Well

 \Box

Second Bone Spring Structure Map (TVDSS') Royal Oak Federal Com #501-504H

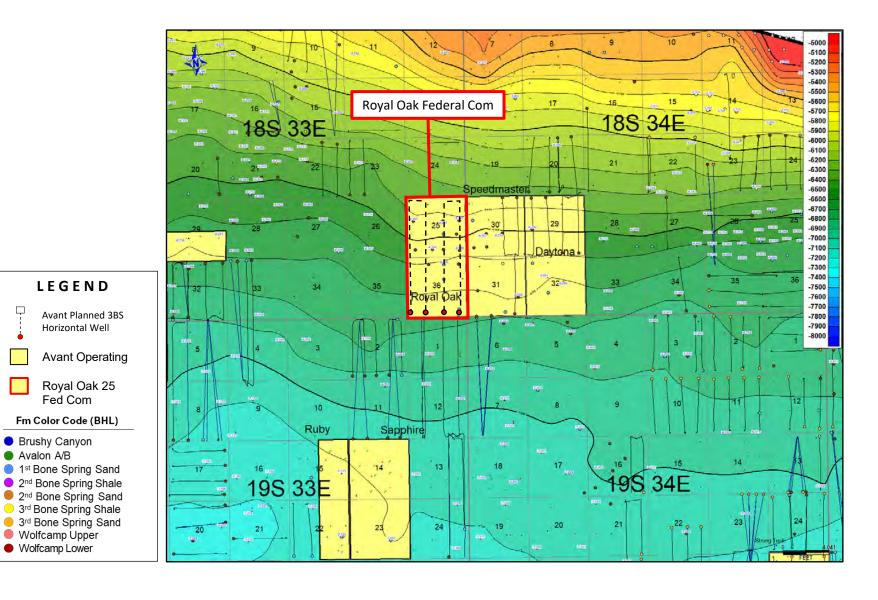






Base of Bone Spring Structure Map (TVDSS') Royal Oak Federal Com #601-604H

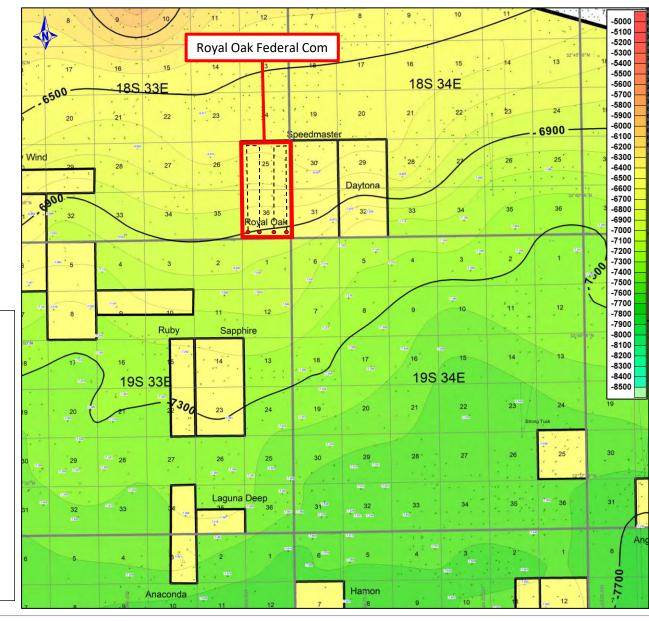






Lower Wolfcamp Structure Map (TVDSS') Royal Oak Federal Com #006H-#009H Avant Operating, LLC Case Nos. 24543 Exhibit D-3







Wolfcamp D Top Structure (SS)

LEGEND

Horizontal Well

Avant Planned WFMP

Avant Operating

Royal Oak 25 Fed Com Fm Color Code (BHL)

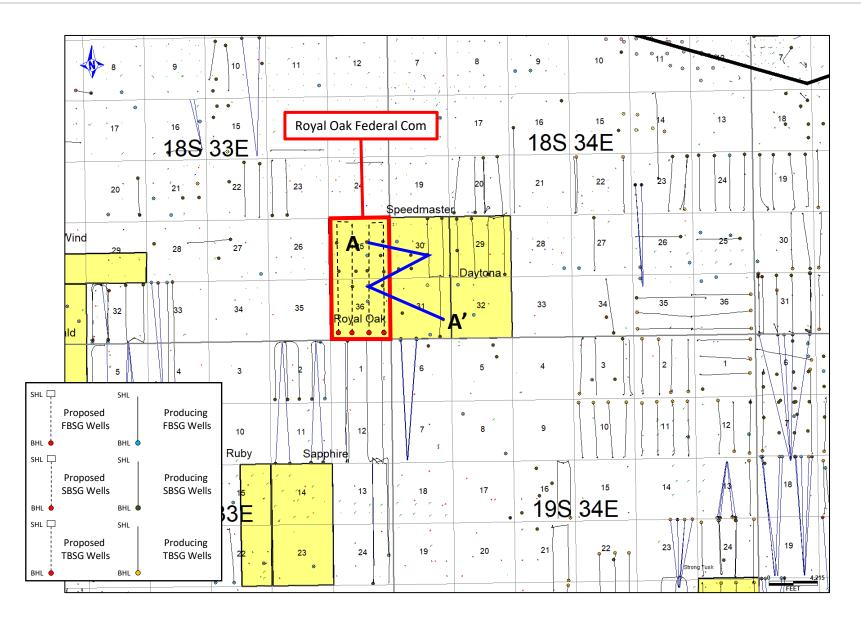
Brushy CanyonAvalon A/B

1st Bone Spring Sand
 2nd Bone Spring Shale
 2nd Bone Spring Sand
 3rd Bone Spring Shale
 3rd Bone Spring Sand
 Wolfcamp Upper
 Wolfcamp Lower

Avant Operating, LLC Case Nos. 24544 Exhibit D-4

Cross-Section Locator Map (A-A') Royal Oak Federal Com #301-304H

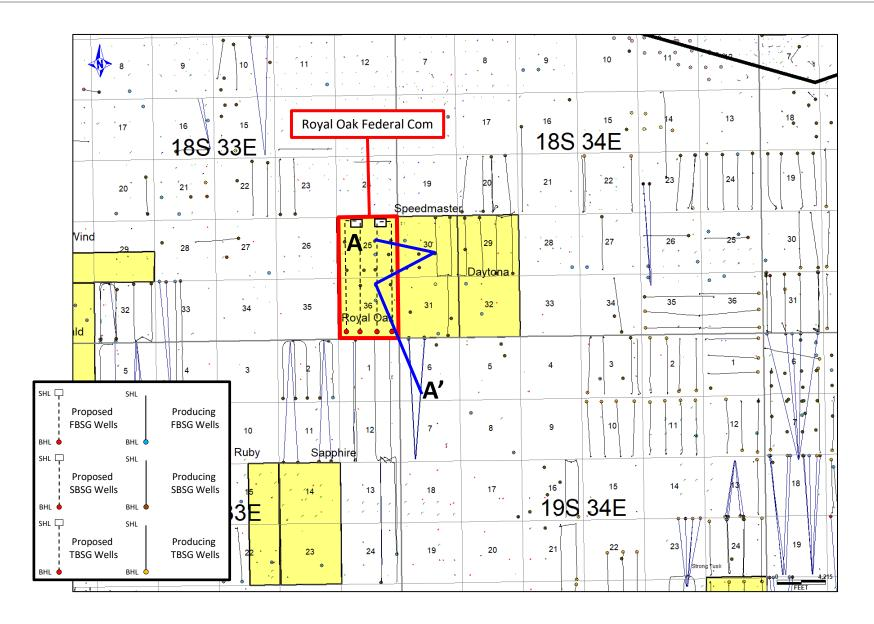






Cross-Section Locator Map (A-A')
Royal Oak Federal Com #501-504H

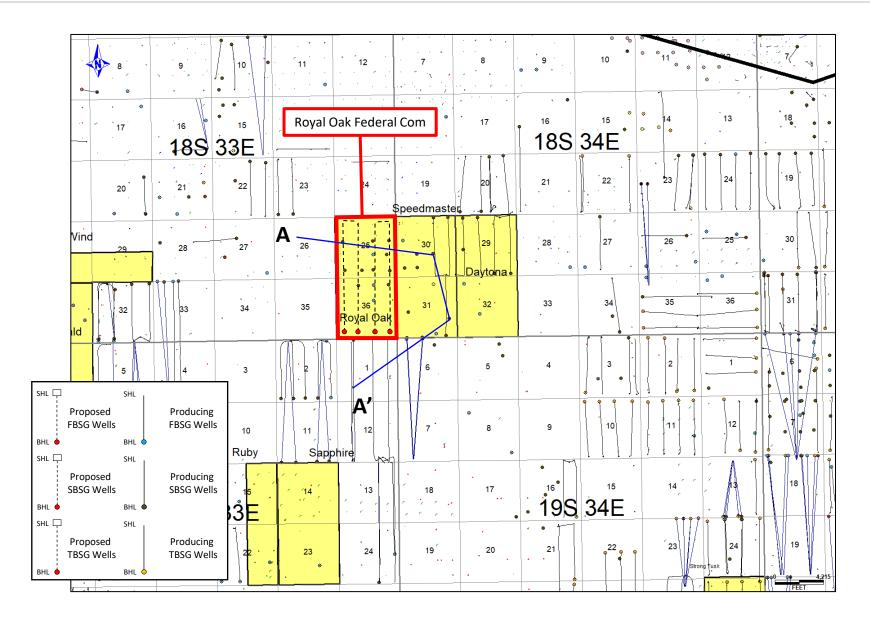






Cross-Section Locator Map (A-A')
Royal Oak Federal Com #601-604H

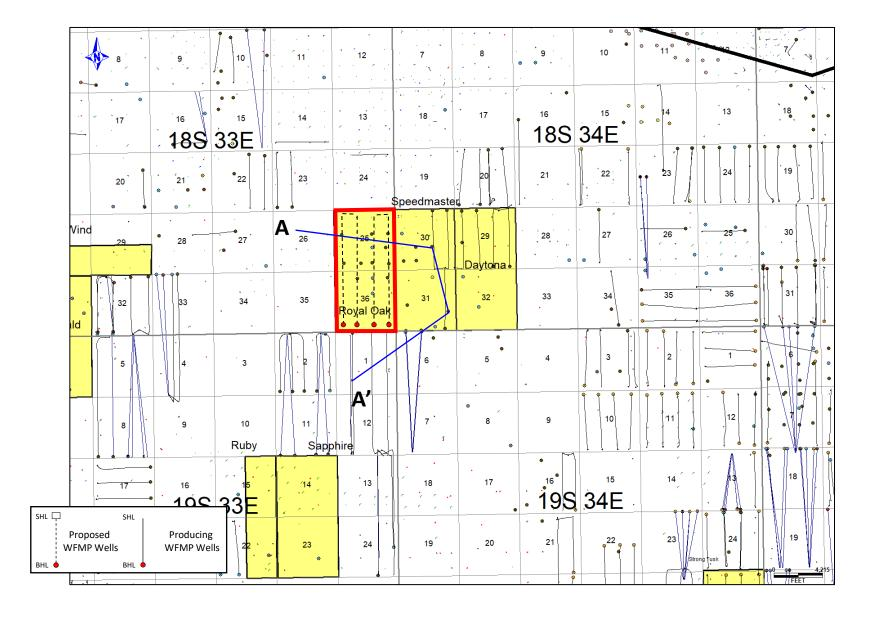






Cross-Section Locator Map (A-A')
Royal Oak Federal Com #006H-#009H



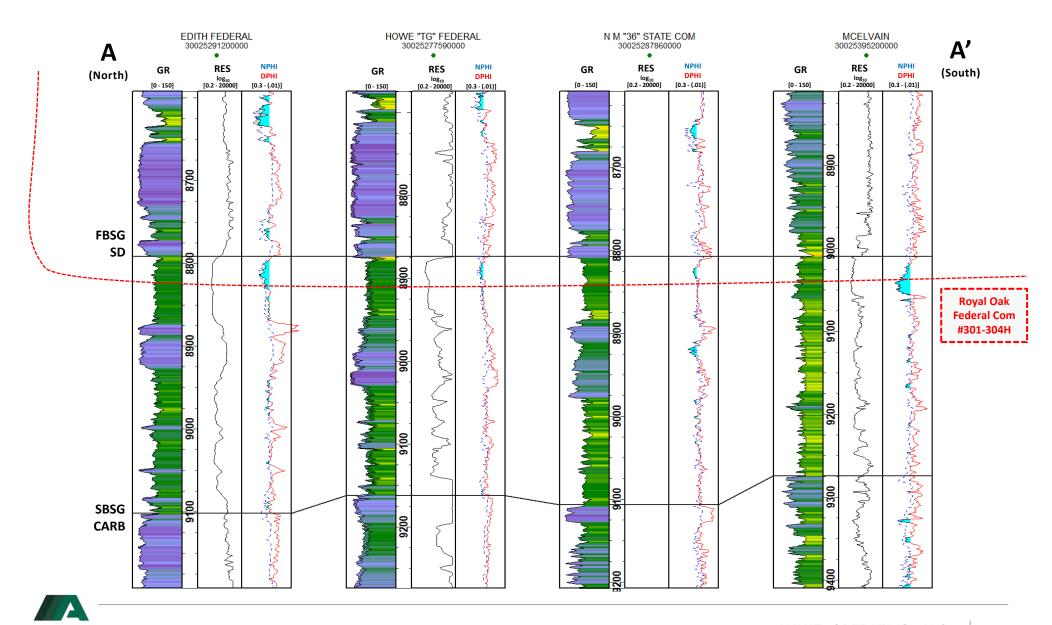




Avant Operating, LLC Case Nos. 24544 Exhibit D-5

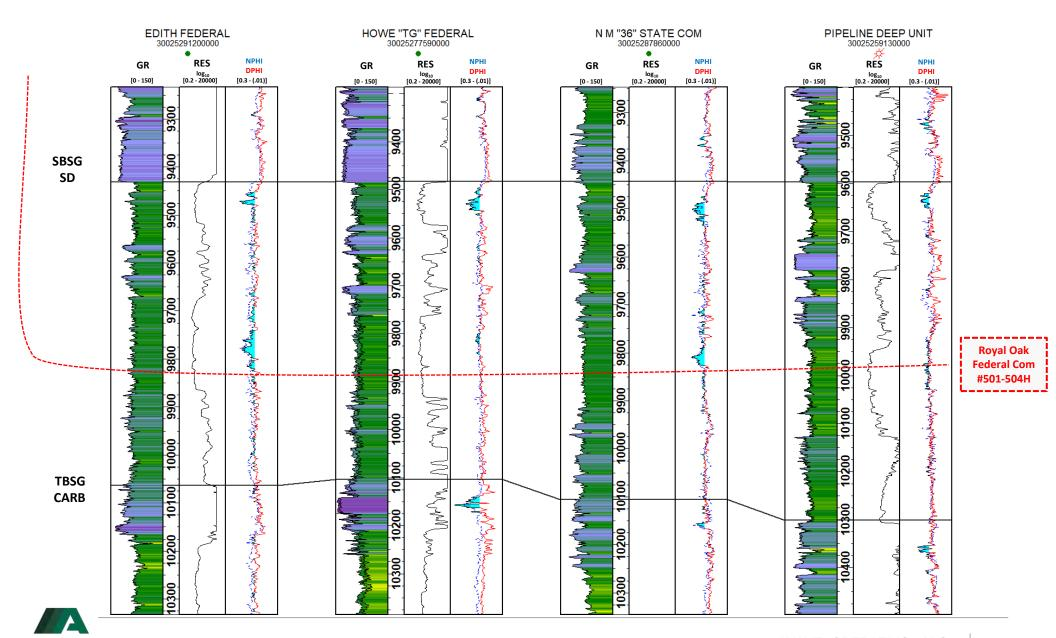
Stratigraphic Cross-Section A-A' Royal Oak Federal Com #301H-#304H





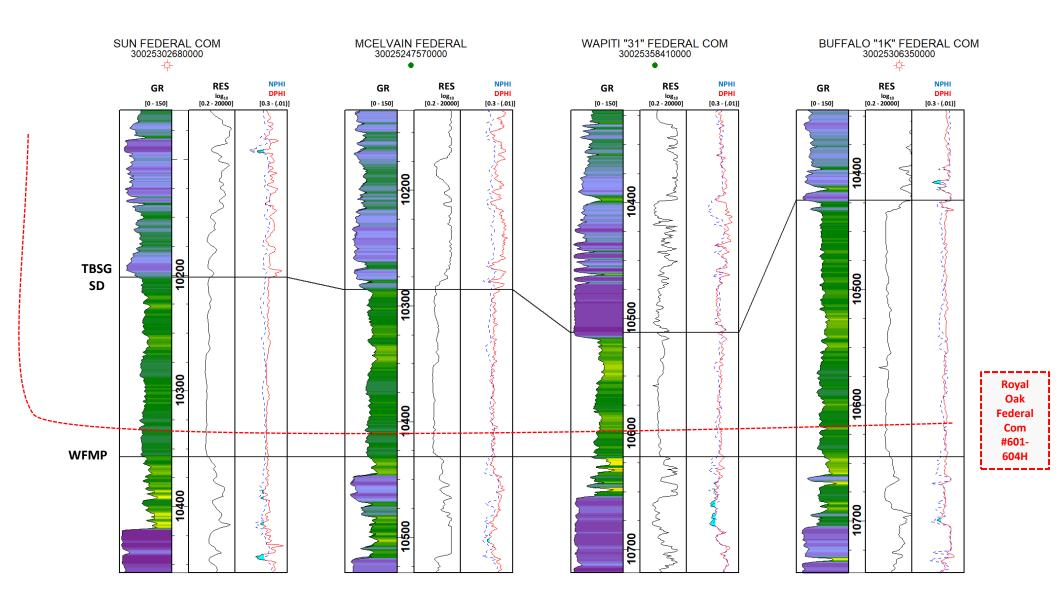
Stratigraphic Cross-Section A-A'
Royal Oak Federal Com #501H-#504H





Stratigraphic Cross-Section A-A'
Royal Oak Federal Com #601H-#604H

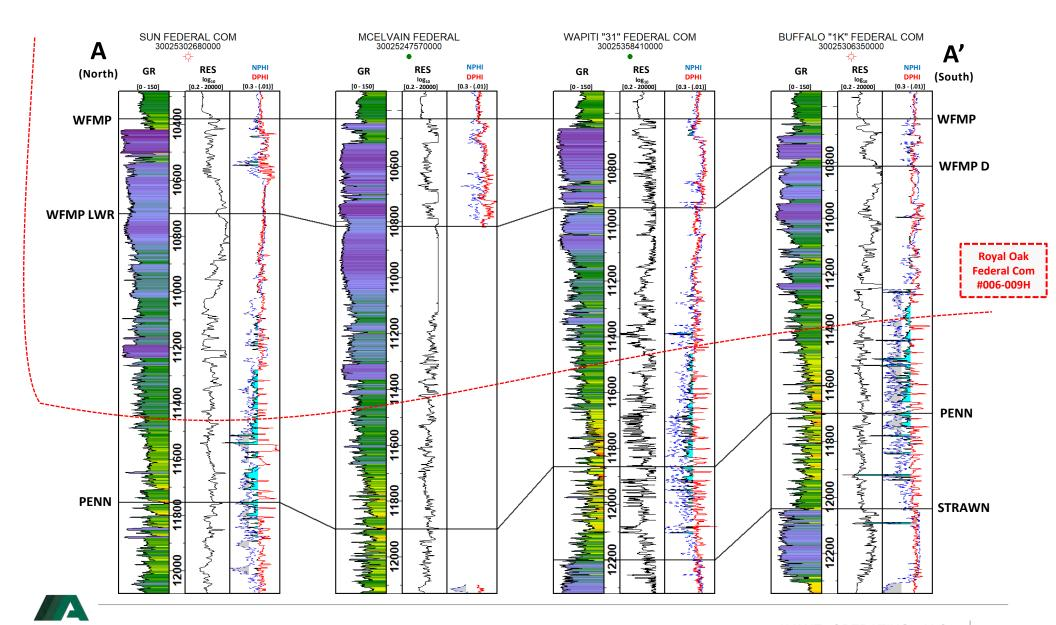






Stratigraphic Cross-Section A-A'
Royal Oak Federal Com #006H-#009H





STATE OF NEW MEXICO ENERGY, MINERALS AND NATURAL RESOURCES DEPARTMENT OIL CONSERVATION DIVISION

APPLICATIONS OF AVANT OPERATING, LLC FOR COMPULSORY POOLING AND APPROVAL OF NON-STANDARD SPACING UNIT, LEA COUNTY, NEW MEXICO

CASE NOS. 24543 & 24544

AFFIDAVIT

STATE OF TEXAS)) ss.
CITY AND COUNTY OF DALLAS)

Sophia A. Graham, attorney in fact and authorized representative of Avant Operating, LLC ("Avant"), the Applicant herein, being first duly sworn, upon oath, states that the above-referenced Application has been provided under Notice Letters dated May 20, 2024, which the Applicant mailed via U.S. Postal Service Certified Mail. Notice was delivered to the interested parties on or about May 28, 2024, as shown on certified mail receipts attached as Exhibit E.

Applicant also published notice of the Application in the Hobbs Daily News-Sun on June 16, 2024. Proof of receipts is shown on Exhibit F.

Sophia A. Graham

SUBSCRIBED AND SWORN to before me on June 20th, 2024 by Sophia A. Graham.

My commission expires: 02/18/2026

DANIEL HUNTER VANDE KAMP Notary ID #133600432 My Commission Expires February 18, 2026 NOTARY PUBLIC

Case Nos. 24543 & 24544 Avant Operating, LLC - Exhibit E

ATTORNEYS AT LAW
1675 BROADWAY, SUITE 600
DENVER, CO 80202
TELEPHONE 303-407-4499
FAX 1-800-886-6566
www.bwenergylaw.com

OFFICE LOCATIONS

COLORADO

NEW MEXICO

WYOMING

JAMES P. PARROT

(303) 407-4458 JPARROT@BWENERGYLAW.COM

May 20, 2024

VIA CERTIFIED MAIL RETURN RECEIPT REQUESTED

TO: ALL INTEREST OWNERS SUBJECT TO SPACING AND POOLING PROCEEDINGS

Re: Application of Avant Operating LLC for Compulsory Pooling and Approval of Non-Standard Spacing Unit in Lea County, New Mexico (Case No. 24543)

Dear Interest Owners:

This letter is to advise you that Avant Operating LLC ("Avant") has filed the enclosed application, Case No. 24543, with the New Mexico Oil Conservation Division for Compulsory Pooling and Approval of Non-Standard Spacing Unit in Lea County, New Mexico.

In Case No. 24543, Avant seeks an Order from the Division to: (1) create a non-standard 1,280-acre, more or less, spacing and proration unit composed of all of Sections 25 and 36, Township 18 South, Range 33 East, N.M.P.M. Lea County, New Mexico; and (2) to pool all uncommitted mineral interests in the Wolfcamp formation, designated as an oil pool, underlying said unit.

A hearing has been requested before a Division Examiner on June 27, 2024, and the status of the hearing can be monitored through the Division's website. Division hearings will commence at 8:15 a.m. and will be conducted in a hybrid fashion, both in-person at the Energy, Minerals, Natural Resources Department, Wendell Chino Building, Pecos Hall, 1220 South St. Francis Drive, 1st Floor, Santa Fe, NM 87505 and via the WebEx virtual meeting platform. To view the hearing docket and to determine how to participate in the electronic hearing, visit the Division's website at: https://www.emnrd.nm.gov/ocd/hearing-info/ or call (505) 476-3441.

You are being notified as an interest owner and are not required to attend this hearing, but as an owner of an interest that may be affected by this application, you may appear and present testimony. Failure to appear at that time and become a party of record will preclude you from contesting the matter at a later date.

Parties appearing in cases who intend to present evidence are required by Division Rule 19.15.4.13.B NMAC to file a Prehearing Statement at least four business days in advance of a scheduled hearing, but in no event later than 5 p.m. mountain time on the Thursday preceding the

April 3, 2024 Case No. 24376 Page 2

scheduled hearing date. This statement must be submitted through the OCD E-Permitting system (https://www.apps.emnrd.nm.gov/ocd/ocdpermitting/) or via e-mail to ocd.hearings@emnrd.nm.gov should include: the names of the parties and their attorneys; a concise statement of the case; the names of all witnesses the party will call to testify at the hearing; the approximate time the party will need to present its case; and identification of any procedural matters that are to be resolved prior to the hearing. The statement must also be provided to the attorney for the applicant, James P. Parrot at jparrot@bwenergylaw.com.

If you have any questions about this matter, please contact Sophia Guerra at (303) 519-2870 or at sophia@avantnr.com.

Sincerely,

James P. Parrot

Attorney for Avant Operating, LLC

ATTORNEYS AT LAW
1675 BROADWAY, SUITE 600
DENVER, CO 80202
TELEPHONE 303-407-4499
FAX 1-800-886-6566
www.bwenergylaw.com

OFFICE LOCATIONS

COLORADO

NEW MEXICO

WYOMING

JAMES P. PARROT

(303) 407-4458 JPARROT@BWENERGYLAW.COM

May 20, 2024

VIA CERTIFIED MAIL RETURN RECEIPT REQUESTED

TO: ALL INTEREST OWNERS SUBJECT TO SPACING AND POOLING PROCEEDINGS

Re: Application of Avant Operating LLC for Compulsory Pooling and Approval of Non-Standard Spacing Unit in Lea County, New Mexico (Case No. 24544)

Dear Interest Owners:

This letter is to advise you that Avant Operating LLC ("Avant") has filed the enclosed application, Case No. 24544, with the New Mexico Oil Conservation Division for Compulsory Pooling and Approval of Non-Standard Spacing Unit in Lea County, New Mexico.

In Case No. 24544, Avant seeks an Order from the Division to: (1) create a non-standard 1,280-acre, more or less, spacing and proration unit composed of all of Sections 25 and 36, Township 18 South, Range 33 East, N.M.P.M. Lea County, New Mexico; and (2) to pool all uncommitted mineral interests in the Bone Spring formation, designated as an oil pool, underlying said unit.

A hearing has been requested before a Division Examiner on June 27, 2024, and the status of the hearing can be monitored through the Division's website. Division hearings will commence at 8:15 a.m. and will be conducted in a hybrid fashion, both in-person at the Energy, Minerals, Natural Resources Department, Wendell Chino Building, Pecos Hall, 1220 South St. Francis Drive, 1st Floor, Santa Fe, NM 87505 and via the WebEx virtual meeting platform. To view the hearing docket and to determine how to participate in the electronic hearing, visit the Division's website at: https://www.emnrd.nm.gov/ocd/hearing-info/ or call (505) 476-3441.

You are being notified as an interest owner and are not required to attend this hearing, but as an owner of an interest that may be affected by this application, you may appear and present testimony. Failure to appear at that time and become a party of record will preclude you from contesting the matter at a later date.

Parties appearing in cases who intend to present evidence are required by Division Rule 19.15.4.13.B NMAC to file a Prehearing Statement at least four business days in advance of a scheduled hearing, but in no event later than 5 p.m. mountain time on the Thursday preceding the

April 3, 2024 Case No. 24376 Page 2

scheduled hearing date. This statement must be submitted through the OCD E-Permitting system (https://www.apps.emnrd.nm.gov/ocd/ocdpermitting/) or via e-mail to ocd.hearings@emnrd.nm.gov should include: the names of the parties and their attorneys; a concise statement of the case; the names of all witnesses the party will call to testify at the hearing; the approximate time the party will need to present its case; and identification of any procedural matters that are to be resolved prior to the hearing. The statement must also be provided to the attorney for the applicant, James P. Parrot at jparrot@bwenergylaw.com.

If you have any questions about this matter, please contact Sophia Guerra at (303) 519-2870 or at sophia@avantnr.com.

Sincerely,

James P. Parrot

Attorney for Avant Operating, LLC

Case Nos. 24543 & 24544 Certified Mailing Status

MAIL DATE	OWNER	ADDRESS	TYPE_INT	MAIL CLASS
		Bone Spring 24544		
May 21, 2024		PO Box 1772	WI	
Way 21, 2024	Baber Well Serving Company	Hobbs, NM 88241	WI	Certified w/ Return Receipt (Signature)
		300 N. Marienfeld Street		
May 21, 2024		Suite 1000	WI	
	Earthstone Permian LLC	Midland, TX 79701		Certified w/ Return Receipt (Signature)
May 21, 2024	D 1 1 1 1 1 1 1 1 1 1 1 1 1 1 1 1 1 1 1	PO Box 1772	WI	
, , .	Bovina Limited Liability Company	Hobbs, NM 88241 PO Box 21468		Certified w/ Return Receipt (Signature)
May 21, 2024	Walter Francis Oil Communi		WI	Contifue Long Bottom Bookint (Cinnetton)
• •	Kaiser-Francis Oil Company	Tulsa, OK 74121-1468 2925 Richmond Ave, Ste 1200		Certified w/ Return Receipt (Signature)
May 21, 2024	Community Minarala II C	Houston, TX 77098	WI	Certified w/ Return Receipt (Signature)
	Community Minerals, LLC	PO Box 823085		Certified w/ Keturn Receipt (Signature)
May 21, 2024	Nearburg Exploration Company	Dallas, TX 75382-3085	WI	Certified w/ Return Receipt (Signature)
	rearourg Exploration Company	600 W Illinois Ave		Certified w/ Return Receipt (Signature)
May 21, 2024	COG Operating LLC	Midland, TX 79701	WI	Certified w/ Return Receipt (Signature)
	cod operating EDC	1015 Christian Lane		Certified w/ Return Receipt (Signature)
May 21, 2024	Adams Family Living Trust	Lucus, TX 75002	WI	Certified w/ Return Receipt (Signature)
	Traume 1 anni j 21 mg 11 abt	511 16th, Suite 700		(eignatur)
May 21, 2024	T.H. McElvain Oil & Gas LLLP	Denver, Colorado 80202	WI	Certified w/ Return Receipt (Signature)
		250 Fillmore Street		1 \ \ \ \ \ \ \ \ \ \ \ \ \ \ \ \ \ \ \
May 21, 2024		Suite 500	WI	
	Prima Exploration	Denver, Colorado 80206		Certified w/ Return Receipt (Signature)
	Caroline Hissom Wallace Trust,			
May 21, 2024	Caroline Hissom Wallace as	541 Lincoln Road	WI	
	Trustee	Grosse Pointe, MI 48230		Certified w/ Return Receipt (Signature)
		<u></u>		
May 21, 2024	Alexandra Carson Hissom Trust,	2084 North Ball Ave.	WI	
	Alexandra Carson Hissom Trustee	Fayetteville, AR 72703		Certified w/ Return Receipt (Signature)
	I 1' A II' TO 4 I 1' A	1040 F		
May 21, 2024	Julia Ann Hissom Trust, Julia Ann	1940 Fountainview Drive, Unit 141	WI	
	Hissom as Trustee Robert Davis Hissom Trust, Robert	Houston, TX 77057		Certified w/ Return Receipt (Signature)
May 21, 2024	Davis Hissom as Truatee	Houston, TX 77057	WI	Cartified w/ Poturn Possint (Signature)
	Tamra Hissom Budd Trust, Keith	1616 South Voss Road, Ste 280		Certified w/ Return Receipt (Signature)
May 21, 2024	Budd as Trustee	Houston, TX 77057	WI	Certified w/ Return Receipt (Signature)
	Budd as Trustee	17878 W 77th Street		Certified w/ Return Receipt (Signature)
May 21, 2024	MitchOil LLC		WI	Certified w/ Return Receipt (Signature)
1viay 21, 2024	MitchOil, LLC	North Haskell, OK 74436	VV 1	Certified w/ Return Receipt (Signature)

May 21, 2024		7212 South Brook Drive	X / I	
	Val Joe Hill	Austin, Texas 78736	WI	Certified w/ Return Receipt (Signature)
May 21, 2024		1808 W. 4th Street	WI	
	Dan Kinnard	Roswell, NM 88201	VV 1	Certified w/ Return Receipt (Signature)
May 21, 2024		903 Cauthen Lane	WI	
	Jerry Kent Phillips	Alamogordo, NM 88130		Certified w/ Return Receipt (Signature)
May 21, 2024		105 Sylvester Dr.	WI	
	Connie Jean Phillips Jackson	Elkins, WV 26241 6906 Fulton Ave.		Certified w/ Return Receipt (Signature)
May 21, 2024	Taylor Jordan Phillips Wayne	Lubbock, TX 79424	WI	Certified w/ Return Receipt (Signature)
May 21, 2024 May 21, 2024	Taylor Jordan Filmps wayne	20 Smokey Trail		Certified w/ Return Receipt (Signature)
	Terry Smith	Artesia, NM 88210	WI	Certified w/ Return Receipt (Signature)
		20 Smokey Trail		Certified w/ Return Receipt (Signature)
	Larry Smith	Artesia, NM 88210	WI	Certified w/ Return Receipt (Signature)
May 21, 2024	Kimbrough Working Interests,	3707 Camp Bowie Boulevard,		Certified w/ rectain receipt (Signature)
		Suite 220	WI	
	*	Fort Worth, Texas 76107		Certified w/ Return Receipt (Signature)
May 21, 2024		P.O. Box 100416	1177	
	Stumhoffer Family Partnership, LP	Fort Worth, TX 76185	WI	Certified w/ Return Receipt (Signature)
May 21, 2024		302 W. 4th Street	WI	
	Terri Jan Smith	Hartford, AR 72938	W1	Certified w/ Return Receipt (Signature)
May 21, 2024		1405 First National Bank Building	WI	Certified w/ Return Receipt (not received yet as of
	Trobaugh Properties	Midland, TX 79701	VV I	6/11/2024)
May 21, 2024		PO Box 847	WI	
	Jerry Wilbanks	Juention, TX 76849	**1	Certified w/ Return Receipt (Signature)
May 21, 2024	'	18 Boardman Avenue	WI	
	Morris Associates II	Manchester, MA 01944 Barry A. Beal, Spencer E. Beal,		Certified w/ Return Receipt (Signature)
May 21, 2024 May 21, 2024		Keleen H. Beal and Kelly Beal, Co-		
		Trustees		
	Coulton Bool Fourily Toyot for	104 S. Pecos Street	WI	
	Carlton Beal Family Trust for			Contification/ Detrom Descript (Signature)
	Kelly Beal	Midland, TX 79701 Bank of America fka NCNB Texas		Certified w/ Return Receipt (Signature)
		National Bank, Trustee for Trust		
		#1430-1-09	WI	
		3030 W. Wall Street	W 1	
		Midland, TX 79705		Certified w/ Return Receipt (Signature)
May 21, 2024	11μσι π1τ30-1-07	Bank of America fka NCNB Texas		Certified w/ Return Receipt (Signature)
		National Bank, Trustee for Trust		
		#1430-3-09	WI	
		3030 W. Wall Street	'' -	
	· · · · · · · · · · · · · · · · · · ·	1	1	

		Bank of America fka NCNB Texas		
May 21, 2024		National Bank, Trustee for Trust		
		#1430-4-09	WI	
		3030 W. Wall Street		Certified w/ Return Receipt (not received yet as of
	Trust #1430-4-09	Midland, TX 79705		6/11/2024)
		Barry A. Beal, Spencer E. Beal and		,
May 21, 2024		Keleen H. Beal, Co-Trustees	WI	
	Carlton Beal Family Trust for	104 S. Pecos Street		
	Spencer Beal	Midland, TX 79701		Certified w/ Return Receipt (Signature)
May 21, 2024	1	Kettleman Trust Company LTA,	WI	1 \ \ \ \ \ \ \ \ \ \ \ \ \ \ \ \ \ \ \
		Trustee		
	Scott Evans Beal KBG 2020 GST	104 S. Pecos Street		
	Gift Trust	Midland, TX 79701		Certified w/ Return Receipt (Signature)
		Kettleman Trust Company LTA,		1 (5 /
		Trustee	WI	
May 21, 2024	Lynard Chris Hinojosa, Jr. KBG	104 S. Pecos Street		
	2020 GST Gift Trust	Midland, TX 79701		Certified w/ Return Receipt (Signature)
May 21, 2024		20 E. 76th Street, Unit 9D		1 \ \ \ \ \ \ \ \ \ \ \ \ \ \ \ \ \ \ \
	Bernard E. Alpern Trust	New York, New York 10021	WI	Certified w/ Return Receipt (Signature)
May 21, 2024	•	First City, Texas - Midland fka		• • •
		First City National Bank, Trustee		
		for Trust #0417-02-03-04	WI	
		500 West Texas Avenue		
	Trust #0417-02-03-04	Midland, TX 79701		Certified w/ Return Receipt (Signature)
		Bank of America fka NCNB Texas		
		National Bank, Trustee for Trust		
May 21, 2024		#1430-2-09	WI	
		3030 W. Wall Street		
	Trust #1430-2-09	Midland, TX 79705		Certified w/ Return Receipt (Returned - Undelivered)
		American State Bank, Trustee		
May 21, 2024	Carlton Evans Beal, Jr. Family	500 W. Wall Street	WI	
	Trust fbo Carlton Beal, III	Midland, TX 79701		Certified w/ Return Receipt (Signature)
May 21, 2024		American State Bank, Trustee		
	Carlton Evans Beal, Jr. Family	500 W. Wall Street	WI	
	Trust fbo Cristina Johnstone	Midland, TX 79701		Certified w/ Return Receipt (Signature)
May 21, 2024		American State Bank, Trustee	WI	
	Carlton Evans Beal, Jr. Family	500 W. Wall Street		
	Trust fbo Helena Pedregon	Midland, TX 79701		Certified w/ Return Receipt (Returned - Undelivered)
May 21, 2024		American State Bank, Trustee		
	Carlton Evans Beal, Jr. Family	500 W. Wall Street	WI	
	Trust fbo Lauren Sherry	Midland, TX 79701		Certified w/ Return Receipt (Signature)

		American State Bank, Trustee		
May 21, 2024	Barry A. Beal Family Trust fbo	500 W. Wall Street	WI	
,	Barry Beal, Jr.	Midland, TX 79701		Certified w/ Return Receipt (Signature)
		American State Bank, Trustee		
May 21, 2024	Barry A. Beal Family Trust fbo	500 W. Wall Street	WI	
•	Stuart Beal	Midland, TX 79701		Certified w/ Return Receipt (Signature)
		American State Bank, Trustee		, , , , , , , , , , , , , , , , , , ,
May 21, 2024	Barry A. Beal Family Trust fbo	500 W. Wall Street	WI	Certified w/ Return Receipt (not received yet as of
•	Elizabeth Beal Davenport	Midland, TX 79701		6/11/2024)
	•	American State Bank, Trustee		,
May 21, 2024	Barry A. Beal Family Trust fbo	500 W. Wall Street	WI	
,	Stephen Beal	Midland, TX 79701		Certified w/ Return Receipt (Signature)
	Glickman Oil and Gas Properties,	6761 N. Montezuma Drive		Certified w/ Return Receipt (not received yet as of
May 21, 2024	LLC	Tucson, AZ 85718	WI	6/11/2024)
3.6 01 0004		104 S. Pecos Street	***	,
May 21, 2024	BTA Oil Producers	Midland, TX 79701	WI	Certified w/ Return Receipt (Signature)
		Bank of America fka NCNB Texas		
		National Bank, Trustee for Trust		
May 21, 2024		#1430-5-09	WI	
3 , -		3030 W. Wall Street		
	Trust #1430-5-09	Midland, TX 79705		Certified w/ Return Receipt (Signature)
		130 East Avenue, Unit 540	WI	
May 21, 2024	Roger P. Palma	Rochester, NY 14604		Certified w/ Return Receipt (Signature)
16 21 2024		104 S. Pecos Street		
May 21, 2024	Spencer E. Beal, Jr. GST Trust	Midland, TX 79701	WI	Certified w/ Return Receipt (Signature)
16 21 2024		104 S. Pecos Street		, , <u>, , , , , , , , , , , , , , , , , </u>
May 21, 2024	Kimberly E. Beal GST Trust	Midland, TX 79701	WI	Certified w/ Return Receipt (Signature)
N. 01 0004	Rebecca G. Beal McClure GST	104 S. Pecos Street	3377	, , , , , , , , , , , , , , , , , , ,
May 21, 2024	Trust	Midland, TX 79701	WI	Certified w/ Return Receipt (Returned - Undelivered)
M 21 2024		104 S. Pecos Street	3371	
May 21, 2024	Barry Beal	Midland, TX 79701	WI	Certified w/ Return Receipt (Signature)
M 21 2024		104 S. Pecos Street	3371	
May 21, 2024	Barry Beal, Jr.	Midland, TX 79701	WI	Certified w/ Return Receipt (Signature)
14 21 2024		214 W. Texas Avenue, Suite 1101	3377	
May 21, 2024	Forman Energy Corporation	Midland, TX 79701	WI	Certified w/ Return Receipt (Signature)
N. 01 0004	er i	104 S. Pecos Street	3377	Certified w/ Return Receipt (not received yet as of
May 21, 2024	Robert M. Davenport, Jr.	Midland, TX 79701	WI	6/11/2024)
		104 S. Pecos Street	***	,
May 21, 2024	Stuart E. Beal	Midland, TX 79701	WI	Certified w/ Return Receipt (Signature)
		104 S. Pecos Street	****	1 \ 5
May 21, 2024	Kelly Beal	Midland, TX 79701	WI	Certified w/ Return Receipt (Signature)
2.5 2.4 202 :	Ť	104 S. Pecos Street		1 (6 /
May 21, 2024	Spencer Beal	Midland, TX 79701	WI	Certified w/ Return Receipt (Signature)

	Morgan Guaranty Trust Company			
	of New York, Trustee u/w/o Geral			
May 21, 2024	N. Frank fbo Peter Frank and his	60 Wall Street	WI	
	Descendants	New York, NY 10260		Certified w/ Return Receipt (Signature)
	Morgan Guaranty Trust Company	10200		Certified w/ Return Receipt (Signature)
	of New York, Trustee u/w/o Geral			
May 21, 2024	N. Frank fbo Lynn Bettman and her	: 60 Wall Street	WI	
	Descendants	New York, NY 10260		Certified w/ Return Receipt (Signature)
	Bescendants	104 S. Pecos Street		Continue W Return Recorpt (Signature)
May 21, 2024	Carlton Beal, Jr.	Midland, TX 79701	WI	Certified w/ Return Receipt (Signature)
	Carton Boar, vr.	2 September Lane		Continue W Return Recorpt (Signature)
May 21, 2024	Elizabeth W. Murov, LLC (JVI)	Glen Cove, NY 11542	WI	Certified w/ Return Receipt (Signature)
	Enductor *** France **, EEC (C+1)	c/o Barry Beal and Spencer Beal		(Signature)
May 21, 2024	Blank Living Investment Trust	104 S. Pecos	WI	
1114, 21, 202 1	dated 7/24/1989	Midland, TX 79701	''	Certified w/ Return Receipt (Signature)
	uated 7/2 h 1909	1755 W. Armitage Avenue		estimos iii restanti (esginiture)
May 21, 2024	Allan E. Bulley, Jr.	Chicago, IL 60622	WI	Certified w/ Return Receipt (Signature)
	Cerri Family Trust uta dated	9369 Langdon Court		
May 21, 2024	12/6/1988	Elk Grove, CA 95624	WI	Certified w/ Return Receipt (Signature)
		1901 Madison Avenue, Unit 521		1 (8)
May 21, 2024	Phyllis Mack	New York, NY 10035	WI	Certified w/ Return Receipt (Signature)
		1901 Madison Avenue, Unit 521		1 (2 /
May 21, 2024	Phyllis Mack, Trustee	New York, NY 10035	WI	Certified w/ Return Receipt (Signature)
		104 S. Pecos Street		1 \ \ \ \ \ \ \ \ \ \ \ \ \ \ \ \ \ \ \
May 21, 2024	The R Company	Midland, TX 79701	WI	Certified w/ Return Receipt (Signature)
16 21 2024		3209 Great Meadow Road	***	1 \ \ \ \ \ \ \ \ \ \ \ \ \ \ \ \ \ \ \
May 21, 2024	Sydell Shaw and Gerald Shaw	Dedham, MA 02026	WI	Certified w/ Return Receipt (Signature)
		C/O Mark Trione		1 0
May 21, 2024	Trione Interest	P. O. Box NN	WI	
	C/O Mark Trione	Santa Rosa, CA 95402		Certified w/ Return Receipt (Signature)
M 21 2024		27 Hurlbut Street	WI	
May 21, 2024	Jane C. Gottschalk, SSP	Cambridge, MA 02138	WI	Certified w/ Return Receipt (Signature)
		Salvatore Giordano, Jr. and Joseph		
M 21 2024		Giordano, Co-Trustees	3371	
May 21, 2024	Salvatore Giordano 1990	65 Peachcroft Drive	WI	
	Irrevocable Family Trust	Bernardsville, NJ 07924		Certified w/ Return Receipt (Signature)
May 21, 2024	,	104 S. Pecos Street	WI	• • •
	Davenport Conger Properties, LP	Midland, TX 79701	WI	Certified w/ Return Receipt (Signature)
		600 N. Marienfeld Street, Suite		
May 21, 2024		1020	WI	
	Currie Family Resources, LP	Midland, TX 79701		Certified w/ Return Receipt (Signature)
May 21 2024		104 S. Pecos Street	WI	
May 21, 2024	Scott Evans Beal	Midland, TX 79701	WI	Certified w/ Return Receipt (Signature)

		Scott Evans Beal, Lynard Chris		
		Hinojosa, Jr., Trustees		
May 21, 2024	Lynard Chris Hinojosa, Jr. Living	104 S. Pecos Street	WI	
	Trust	Midland, TX 79701		Certified w/ Return Receipt (Signature)
M 21 2024	Abby R. Bloch aka Abby	3546 Surfwood Road	3377	
May 21, 2024	Spiegelman	Malibu, CA 90265	WI	Certified w/ Return Receipt (Signature)
Mary 21, 2024		67 Walnut Place	WI	
May 21, 2024	Kathy Spiegelman	Brookline, MA 02445	W1	Certified w/ Return Receipt (Signature)
May 21, 2024		3 E. Lenox Street	WI	
May 21, 2024	James Spiegelman	Chevy Chase, MD 20815	VV I	Certified w/ Return Receipt (Signature)
		Harold E. Henderson, Trustee		
May 21, 2024	Harold E. Henderson Self Trusted	1439 Laamia Street	WI	
	Trust dated 8/7/1987	Honolulu, HI 96821		Certified w/ Return Receipt (Signature)
		Janet M. Henderson, Trustee		
May 21, 2024	Janet M. Henderson Self Trusted	1903 Nuna Place	WI	
	Trust dated 8/7/1987	Honolulu, HI 96821		Certified w/ Return Receipt (Signature)
		C/O Steven Ecoff		
May 21, 2024	Telco II, A California General	1357 Madrone Lane	WI	
	Partnership	San Luis Obispo, CA 93401		Certified w/ Return Receipt (Signature)
		Vincent E. Gisler, Trustee of		
May 21, 2024		Successor Trustee	WI	
Way 21, 2024	Gisler Family Trust-Community	3242 Ludlow Avenue		
	Property uad 1128/2000	Las Vegas, NV 89121		Certified w/ Return Receipt (Signature)
		Gregory Ralph Stone, Trustee		
May 21, 2024		4104 Summit Heights Way, Unit 4	WI	
	Gregory Ralph Stone 2004 Trust	Fairfax, VA 22030		Certified w/ Return Receipt (Signature)
May 21, 2024	Robert H. McCall aka R. H.	4900 SW Humphrey Blvd.	WI	
May 21, 2024	McCall	Portland, OR 97221	VV I	Certified w/ Return Receipt (Signature)
May 21, 2024		4201 Glenalbyn Drive, Unit 3	WI	
May 21, 2024	Carroll Cartwright, III, SSP	Los Angeles, CA 90065	VV I	Certified w/ Return Receipt (Signature)
May 21, 2024		770 Boylston Street, Unit 26H	WI	
May 21, 2024	Georgette Cartwright Nichols, SSP	Boston, MA 02199	VV I	Certified w/ Return Receipt (Signature)
		Lawrence Chaffin, Jr., Trustee		
May 21, 2024	Trustee uta dated 8/7/1990 of	2211 Pane Road, Unit A	WI	
	Lawrence Chaffin	Koloa, HI 96756		Certified w/ Return Receipt (Signature)
May 21, 2024		James McKittrick, Jr., Trustee		
	McKittrick Living Trust dated	2439 SW Vacuna Street	WI	
	12/25/2017	Portland, OR 97219		Certified w/ Return Receipt (Signature)
		Andrew Steven Halperin, Trustee		
May 21, 2024		1200 Ironsmith Drive, Unit 3030	WI	
	Michele J. David Family Trust	Kissimmee, FL 34747		Certified w/ Return Receipt (Signature)

		M. Robert Gallop, Trustee		
	M. Robert Gallop 1997 Revocable	C/O Barbara G. Gilbert		
May 21, 2024	Trust u/a dated 11/12/197	121 Law Road	WI	
		Briarcliff Manor, NY 10510		Certified w/ Return Receipt (Signature)
N. 01 2004		39 Colonial Drive	***	1 ()
May 21, 2024	Patricia A. Shea Ryan	Manhasset, NY 11030	WI	Certified w/ Return Receipt (Signature)
M 21 2024	·	17 E 89th Street	WI	• • •
May 21, 2024	Patricia M. Booth	New York, NY 10128	WI	Certified w/ Return Receipt (Signature)
May 21, 2024		155 Silver Hollow Road	WI	
May 21, 2024	Jonathan Gould	Willow, NY 12495	WI	Certified w/ Return Receipt (Signature)
May 21, 2024		15721 Quince Trace Terrace	WI	
Way 21, 2024	Judson Gould	North Potomac, MD 20878	WI	Certified w/ Return Receipt (Signature)
		William Andrew Shea and Francis		
May 21, 2024		Scott Shea, Trustees	WI	
111ay 21, 2024	Trust u/w/o May Nora Shea fbo	24 Brook Hills Circle	***	
	William A. Shea, Jr.	White Plains, NY 10605		Certified w/ Return Receipt (Signature)
		Andrew Steven Halperin, Trustee		
May 21, 2024	Andrew Steven Halperin Family	1200 Ironsmith Drive, Unit 3030	WI	
	Trust dated 1/1/2007	Kissimmee, FL 34747		Certified w/ Return Receipt (Signature)
May 21, 2024		2 5th Avenue, Unit 3T	WI	
1,14, 21, 202 1	Seth J. Atlas	New York, NY 10011	,,,,	Certified w/ Return Receipt (Signature)
May 21, 2024	SU 00 1 D 1 1	31 Melby Lane	WI	
	Clifford R. Atlas	Roslyn, NY 11576		Certified w/ Return Receipt (Signature)
May 21, 2024		3863 Fenway Circle	WI	
, , .	Robin Stone Smith	Rocklin, CA 95677 Matthew P. and Megan G. Portoni,		Certified w/ Return Receipt (Signature)
	Matthew D. Doutoni and Massa C	Trustees		
May 21, 2024	Matthew P. Portoni and Megan G.		WI	
	Portoni Revocable Family Trust	408 Heather Ridge Court		
	dated 10/8/2018	San Ramon, CA 94582 Barbara G. Gilbert, Trustee		Certified w/ Return Receipt (Signature)
M 21 2024	Barbara G. Gilbert 1997 Revocable	· ·	3371	
May 21, 2024			WI	Contification/ Datama Danaint (Cinnatum)
	Trust	Briarcliff Manor, NY 10510 810 Kennington Road		Certified w/ Return Receipt (Signature)
May 21, 2024	Andrew L. Klau	Reisterstown, MD 21136	WI	Certified w/ Return Receipt (Signature)
	Allulew L. Klau	6125 Warner Drive		Certified w/ Return Receipt (Signature)
May 21, 2024	Edward D. Klau	Los Angeles, CA 90048	WI	Certified w/ Return Receipt (Signature)
	Euwaru D. Klau	4412 Vinton Avenue		Commed w/ Keturii Keccipi (Signature)
May 21, 2024	Lisbeth L. Klau	Culver City, CA 90232	WI	Certified w/ Return Receipt (Signature)
	Elsocui E. Klau	3450 S. Ocean Blvd, Unit 811		Commed w/ Return Receipt (Signature)
May 21, 2024	Patricia Ann Wolff	Palm Beach, FL 33480	WI	Certified w/ Return Receipt (Signature)
	Spencer Beal Family Trust fbo	104 S. Pecos Street		Commed w/ Return Receipt (Signature)
May 21, 2024	Spencer Beal, Jr.	Midland, TX 79701	WI	Certified w/ Return Receipt (Signature)
• •	Spencer Dear, 31.	ivilatia, 17. 77701	<u> </u>	Certified w/ Return Receipt (Signature)

	Spencer Beal Family Trust fbo	104 S. Pecos Street		
May 21, 2024	Kimberly Beal	Midland, TX 79701	WI	Certified w/ Return Receipt (Signature)
3.6 01 0004	Spencer Beal Family Trust fbo	104 S. Pecos Street		
May 21, 2024	Rebecca Beal	Midland, TX 79701	WI	Certified w/ Return Receipt (Signature)
	Kelly Beal Family Trust fbo Robin	104 S. Pecos Street		1 ()
May 21, 2024	Beal	Midland, TX 79701	WI	Certified w/ Return Receipt (Signature)
24 24 2024	Kelly Beal Family Trust fbo Leigh	104 S. Pecos Street		
May 21, 2024	Beal	Midland, TX 79701	WI	Certified w/ Return Receipt (Signature)
24 24 2024	Kelly Beal Family Trust fbo Kelley	104 S. Pecos Street		1 ()
May 21, 2024	Beal	Midland, TX 79701	WI	Certified w/ Return Receipt (Signature)
		Roberta H. Brayer, Trustee		
May 21, 2024	Roberta H. Brayer Family Trust	55 River Front Drive, Unit 219	WI	
,	dated 1/1/2007	Manchester NH 03102		Certified w/ Return Receipt (Signature)
		Alexander Fisher, Trustee		
May 21, 2024	Alexander E. Fisher Trust u/w/o	P. O. Box 277	WI	
,	Dora Fisher	Bridgewater, NJ 06752		Certified w/ Return Receipt (Signature)
16 01 0004		14342 Sports Club Way		, , ,
May 21, 2024	Ellen R. Harvey, Individually	Orlando, FL 32837	WI	Certified w/ Return Receipt (Signature)
16 21 2024		7 Doral Greens Drive W	WI	, , ,
May 21, 2024	Steven A. Ruskin, Individually	Rye Brook, NY 10573		Certified w/ Return Receipt (Signature)
M 21 2024	The Kathryn Patricia Beal GST	104 S. Pecos Street	WI	
May 21, 2024	Gift Trust	Midland, TX 79701		Certified w/ Return Receipt (Signature)
M 21 2024	The Cynthia Keleen Beal GST Gift	104 S. Pecos Street		
May 21, 2024	Trust	Midland, TX 79701	WI	Certified w/ Return Receipt (Signature)
M21 2024	The Ashley Carruth Beal GST Gift	104 S. Pecos Street	WI	
May 21, 2024	Trust	Midland, TX 79701	WI	Certified w/ Return Receipt (Signature)
M 21 2024	The Michael Adams Beal GST Gift	104 S. Pecos Street	3371	
May 21, 2024	Trust	Midland, TX 79701	WI	Certified w/ Return Receipt (Signature)
M21 2024		104 S. Pecos Street	WI	
May 21, 2024	Ashley Beal LaFevers	Midland, TX 79701	WI	Certified w/ Return Receipt (Signature)
		2925 Richmond Avenue, Suite		
May 21, 2024		1200	WI	
	Trainer Partners, Ltd.	Houston, Texas 77098		Certified w/ Return Receipt (Signature)
M21 2024		PO Box 1772	3371	
May 21, 2024	Bullet Limited Liability Company	Hobbs, NM 88241	WI	Certified w/ Return Receipt (Signature)
M21 2024	Trust B u/w/o Julie S. Herkenhoff,	PO Box 1217	3371	
May 21, 2024	deceased	Albuquerque, NM 87103	WI	Certified w/ Return Receipt (Signature)
M 21 2024		430 California Ave	3371	1
May 21, 2024		McFarland, CA 93250	WI	Certified w/ Return Receipt (Signature)
M 21 2024	The Ralph E. McElvain, Jr. Trust	5318 Cottonwood Club Circle	XX71	1
May 21, 2024	dated 12/13/2007	Salt Lake City, UT 84117	WI	Certified w/ Return Receipt (Signature)
M 21 2024		14400 Russell St.		1 \ \ \ \ \ \ \ \ \ \ \ \ \ \ \ \ \ \ \
May 21, 2024	Peggy McElvain	Overland Park, KS 66223	WI	Certified w/ Return Receipt (Signature)

	Heirs of Murrell J. Abbott & wife,			
May 21, 2024	Barbara Jane Abbott, both	1923 W Bender Blvd	WI	
111ay 21, 2021	deceased	Hobbs, NM 88240	''1	Certified w/ Return Receipt (Signature)
		1522 E Rio Mesa Trail		(Signature)
May 21, 2024	Budd Living Trust	Cottonwood, AZ 86326	WI	Certified w/ Return Receipt (Signature)
	g	P. O. Box 563		
May 21, 2024	Nancy Fram Trust A	Roswell, NM 88202-0563	WI	Certified w/ Return Receipt (Signature)
		P. O. Box 563		
May 21, 2024	Nancy Fram	Roswell, NM 88202-0563	WI	Certified w/ Return Receipt (Signature)
M 21 2024		P. O. Box 801888	3371	
May 21, 2024	McElvain Oil Company, LP	Dallas, TX 75380	WI	Certified w/ Return Receipt (Signature)
M21 2024		4005 Euclid Ave.	WI	
May 21, 2024	Maybole, LLC	Dallas, TX 75205	W1	Certified w/ Return Receipt (Signature)
May 21, 2024		PO Box 2040	WI	
May 21, 2024	Buckeye Energy Inc.	Granbury, TX 76048	VV I	Certified w/ Return Receipt (Signature)
May 21, 2024		308 E. Garfield Street	WI	
Way 21, 2024	Nancy Gillis Sobeck	Del Rio, TX 78840	VV I	Certified w/ Return Receipt (Signature)
		3300 North A Street, Bld. 4, Ste.		
May 21, 2024		102	WI	
	MATCO 850, Ltd.	Midland, TX 79705		Certified w/ Return Receipt (Signature)
May 21, 2024		9205 Highway 71 West	WI	
111117 21, 2021	David M. Trainer	Austin, TX 78736	· =	Certified w/ Return Receipt (Signature)
May 21, 2024	Kinnard Family Trust dated June 4,	-	WI	
, , ,	1999	Mesa, AZ 85213	+	Certified w/ Return Receipt (Signature)
May 21, 2024		901 Main St., STE 5500	WI	
• .	Cavalry Energy Partners, LLC	Dallas, TX 75202 1728 N. Sanders Street		Certified w/ Return Receipt (Signature)
May 21, 2024	John R. Holloway (Life Estate)	Helena, MT 59601	WI	Certified w/ Return Receipt (Signature)
<u> </u>	Moser Revocable Trust, Charles E.		_	Certified w/ Return Receipt (Signature)
May 21, 2024	Moser and Vicky J. Moser	Lake Havasu City, AZ 86403	WI	Certified w/ Return Receipt (Signature)
	Wiosci and Vicky J. Wiosci	1289 W. Valley Road	+	Certified w/ Return Receipt (Signature)
May 21, 2024	Peggy Runyan	West Branch, MI 48661	WI	Certified w/ Return Receipt (Signature)
	1 eggy Kunyan	Brian Peter McGary, Trustee		Certified w/ Return Receipt (Signature)
May 21, 2024	Brian Peter McGary 2017	P. O. Box 830308	WI	
May 21, 2024	Revocable Trust	Dallas, Texas, 75283-0308	I***1	Certified w/ Return Receipt (Signature)
	Tre recueite Trust	Mary Jane McGary, Trustee, Bank	+	Continue w rectain recorpt (Signature)
May 21, 2024		of America, N.A., Agent		
		P. O. Box 830308	WI	
	Mary Jane McGary Trust	Dallas, Texas, 75283-0308		Certified w/ Return Receipt (Signature)
		Kelly McGary, Trustee	1	1 (6 /
May 21, 2024		P. O. Box 830308	WI	
,	McGary Family Trust	Dallas, Texas, 75283-0308		Certified w/ Return Receipt (Signature)

		Jacqueline M. Withers, Trustee		
M 21 2024		3429 Devonshire Way	3377	
May 21, 2024	Jacqueline M. Withers Revocable	Palm Beach Gardens, Florida	WI	
	Trust	33418-6881		Certified w/ Return Receipt (Signature)
		Peggy I. Whitaker, Trustee		
May 21, 2024		1001 W. Mesa Verde	WI	
	Whitaker Family Trust	Hobbs, NM 88240		Certified w/ Return Receipt (Signature)
		Keith Budd, Trustee of the Tamra		
May 21, 2024		Hissom Budd Trust	WI	
May 21, 2024	Estate of Ronny J. Hissom,	1616 South Voss Road, Ste 280	W1	
	deceased	Houston, TX 77057		Certified w/ Return Receipt (Signature)
		Robert Davis Hissom, Trustee of		
May 21, 2024		the Robert Davis Hissom Trust	WI	
May 21, 2024	Estate of Ronny J. Hissom,	1616 South Voss Road, Ste 280	VV I	
	deceased	Houston, TX 77057		Certified w/ Return Receipt (Signature)
		Caroline Hissom Wallace, Trustee		
		of the Caroline Hissom Wallace		
May 21, 2024		Trust	WI	
	Estate of Ronny J. Hissom,	541 Lincoln Road		
	deceased	Grosse Pointe, Ml 48230		Certified w/ Return Receipt (Signature)
		Julia A. Hissom, Trustee of the		
May 21, 2024		Julia A. Hissom Trust	WI	
	Estate of Ronny J. Hissom,	1940 Fountainview Drive, Unit 141		
	deceased	Houston, TX 77057		Certified w/ Return Receipt (Signature)
		Alexandra Carson Hissom, Trustee		
		of the Alexandra Carson Hissom		
May 21, 2024		Trust	WI	
	Estate of Ronny J. Hissom,	2084 North Ball Ave.		
	deceased	Fayetteville, AR 72703		Certified w/ Return Receipt (Signature)
		c/o Norma L. Thompson		
May 21, 2024		11000 Anderson Mill Road #108	WI	
	All-Liberty Energy Co.	Austin, Texas 78750		Certified w/ Return Receipt (Signature)
		John R. Holloway		
May 21, 2024	Estate of Patty Hill Holloway,	10213 Rising Smoke Loop	WI	
	deceased	Austin, TX 78736		Certified w/ Return Receipt (Signature)
May 21, 2024	E	Vall Joe Hill		
	Estate of Patty Hill Holloway,	7212 South Brook Drive	WI	
	deceased	Austin, TX 78736		Certified w/ Return Receipt (Signature)
		Ellen Dietz Phillips		
May 21, 2024	E	1326 Yucca Dr.	WI	
	Estate of Gerald Phillips, Deceased	Lovington, NM 88260		Certified w/ Return Receipt (Signature)

		Jerry Kent Phillips		
May 21, 2024		903 Cauthen Ln.	WI	
•	Estate of Gerald Phillips, Deceased			Certified w/ Return Receipt (Signature)
	1 /	Connie Jean Jackson		
May 21, 2024		105 Sylvester Dr.	WI	
11111/ 21, 2021	Estate of Gerald Phillips, Deceased	1		Certified w/ Return Receipt (Signature)
	25000 of ottain 1 minps, 2000usou	Taylor Jordan Phillips		(Signature)
May 21, 2024		6906 Fulton Ave.	WI	
111dy 21, 2021	Estate of Gerald Phillips, Deceased		''1	Certified w/ Return Receipt (Signature)
		C/O PlainsCapital Bank, Agent		(Signature)
May 21, 2024	Share of The Calvin and Ann	3707 Camp Bowie Blvd. Ste 220	WI	
Way 21, 2024	Kimbrough Revocable Trust	Fort Worth, TX 76107	\\\\\\\\\\\\\\\\\\\\\\\\\\\\\\\\\\\\\\	Certified w/ Return Receipt (Signature)
		44 Cook Street, Suite 1000		Certified w/ Return Receipt (Signature)
May 21, 2024		Denver, CO 80206	WI	Certified w/ Return Receipt (Signature)
		3106 Elm Tree Ln.		Certified w/ Return Receipt (Signature)
May 21, 2024	Kathleen A. Tsibulsky	Raleigh, North Carolina 27614	ORRI	Certified w/ Return Receipt (Signature)
	Ratificell A. Tsibuisky	20 Bloomingdale Ave.		Certified w/ Return Receipt (Signature)
May 21, 2024	Michalla Dlum	e e	ORRI	Contified w/ Datum Daggint (Signature)
	Michelle Blum	Akron, New York 14001 10112 Claibourne Pl.		Certified w/ Return Receipt (Signature)
May 21, 2024	Chairting A Valley	Raleigh, North Carolina 27615	ORRI	Contignal vy/ Datawa Danaint (Signature)
	Christine A Kelly The William Patrick Ashworth and	Raieign, North Carolina 2/613		Certified w/ Return Receipt (Signature)
1 21 2024		0610 Store D.J	ODDI	
May 21, 2024		9610 Stage Rd.	ORRI	
	Trust	Arkport, New York 14807		Certified w/ Return Receipt (Signature)
May 21, 2024		33 George St.	ORRI	
, , ,	Gregory Ashworth	Wellsville, New York 14895		Certified w/ Return Receipt (Signature)
May 21, 2024		1577 Yankee Ln.	ORRI	
,,	John P. Ashworth	Hornell, New York 14843		Certified w/ Return Receipt (Signature)
May 21, 2024		505 W. Main St.	ORRI	
	Sharbro Energy, LLC	Artesia, New Mexico 88210	9744	Certified w/ Return Receipt (Signature)
May 21, 2024		PO Box 4362	ORRI	
1114 21, 2021	EOG Resources, Inc.	Houston, Texas 77210	orda	Certified w/ Return Receipt (Signature)
	The First National Bank, Trustee of			
May 21, 2024	the Mary Anne Berliner		ORRI	
	Foundation Established under Trust			
	Agreement, dated February 1, 2000			Certified w/ Return Receipt (Signature)
May 21, 2024		2720 Gregory St.	ORRI	
1v1ay 21, 2027	HTI Resources, Inc.	Savannah, Georgia 31404	OKKI	Certified w/ Return Receipt (Signature)
May 21, 2024		2911 Turtle Creek Blvd., Ste. 850	ORRI	
1v1ay 21, 2024	Trustee of Sabine Royalty Trust	Dallas, Texas 75219	OKKI	Certified w/ Return Receipt (Signature)
May 21, 2024		741 N. Vermont Ave.	ORRI	
Iviay 21, 2024	Braille Institute of America, Inc.	Los Angeles, California 90029	OKKI	Certified w/ Return Receipt (Signature)

	Bank of America, N.A., Sole			
	Trustee of the Selma E. Andrews			
May 21, 2024	Trust, for the benefit of Peggy	PO Box 830308	ORRI	
	Barrett	Dallas, Texas 75283		Certified w/ Return Receipt (Signature)
	Bank of America, N.A., Sole	20100, 10100, 7200	+	common w recomm recompt (engineers)
May 21, 2024	Trustee of the Selma E. Andrews	PO Box 830308	ORRI	
11147 21, 2021	Perpetual Charitable Trust	Dallas, Texas 75283	orac	Certified w/ Return Receipt (Signature)
	r espectati chartaeste stast	1600 Stout Street	+	Colonica W. Rotain recoipt (Signature)
May 21, 2024		Suite 500	ORRI	
111uy 21, 2021	T.H. McElvain Oil and Gas LLLP	Denver, Colorado 80202	ordin	Certified w/ Return Receipt (Signature)
	THE PRODUCTION OF THE GUS ELECT	1515 Wynkoop Street, Ste 700		common we rectain recorpt (signature)
May 21, 2024	Avant Operating, LLC	Denver, Colorado 80202	ORRI	Certified w/ Return Receipt (Signature)
	Brian Peter McGary 2017	Bank of America, N.A., Agent		Continued w/ Notain recorpt (Signature)
May 21, 2024	Revocable Trust	P.O. Box 830308	ORRI	
Way 21, 2024	Brian Peter McGary, Trustee	Dallas, Texas 75283-0308	OKKI	Certified w/ Return Receipt (Signature)
	Mary Jane McGary Trust	4925 Greenville Avenue, Suite		certified w/ Return Receipt (Signature)
May 21, 2024	Mary Jane McGary, Trustee	1110	ORRI	
May 21, 2024	c/o Blue Barrel consulting	Dallas, Texas 75206-4022	OKKI	Certified w/ Return Receipt (Signature)
	McGary Family Trust	4925 Greenville Avenue, Suite		certified w/ Return Receipt (Signature)
May 21, 2024	Mary Jane McGary, Trustee	1110	ORRI	
May 21, 2024	c/o Blue Barrel consulting	Dallas, Texas 75206-4022	OKKI	Certified w/ Return Receipt (Signature)
	Whitney Hopkins as Successor	Dallas, Texas /3200-4022	+	Certified w/ Return Receipt (Signature)
	Trustee of the	3429 Devonshire Way		
May 21, 2024	Jacquelin M. Withers Revocable	Palm Beach Gardens, Florida	ORRI	
	-	33418		Certified w/ Return Receipt (Signature)
	Trust	P.O. Box 801888	<u> </u>	Certified w/ Return Receipt (Signature)
May 21, 2024	MaElania Oil Commons LD	Dallas, Texas 75380	ORRI	Contification/ Datases Danaint (Signature)
•	McElvain Oil Company, LP	4005 Euclid Avenue		Certified w/ Return Receipt (Signature)
May 21, 2024	Mark de III C		ORRI	Contiguity Details Descript (Circulture)
• '	Maybole, LLC	Dallas, Texas 75205 2925 Richmond Avenue, Ste 1200		Certified w/ Return Receipt (Signature)
May 21, 2024	Comment Minimal II C	•	ORRI	Contist 1/ Datasa Danist (Sissatas)
•	Community Minerals, LLC Ronald A. Janes as Independent	Houston, Texas 77098		Certified w/ Return Receipt (Signature)
N. 01 0004	Executor of the Estate David	615 Dawer Ct	ODDI	
May 21, 2024		615 Perry St.	ORRI	
	Trainer, deceased	Marlin, Texas 76661 4952 Briarwood Pl.	1	Certified w/ Return Receipt (Signature)
May 21, 2024	7 P. 111 7		ORRI	
, , ,	Jane Riddle Lancaster	Dallas, Texas 75209		Certified w/ Return Receipt (Signature)
May 21, 2024	T 0. ID	500 W. Illinois, Ste. 1100	ORRI	
	Turner Stagner, LP	Midland, Texas 79701	ļ -	Certified w/ Return Receipt (Signature)
May 21, 2024	W II D: 6 "	3096 Frandoras St.	ORRI	
J, ·	Kelly Dion Coll	Oakley, California 94561	ļ	Certified w/ Return Receipt (Signature)
May 21, 2024	m1	1819 Denver West Dr., Ste. 260	ORRI	
	Thomaston, LLC	Lakewood, Colorado 80401		Certified w/ Return Receipt (Signature)

		2816 W. 67th Street		
May 21, 2024		Mission Hills	ORRI	
	Kay W. Beck	Kansas, 66208		Certified w/ Return Receipt (Signature)
M 21 2024		7320E Rose Lane	ODDI	, , <u>,</u> ,
May 21, 2024	Bruce G. Bumgarner	Scottsdale, Arizona 85250	ORRI	Certified w/ Return Receipt (Signature)
M 21 2024		7307 Rockwood Rd.	ODDI	
May 21, 2024	Anne M. Wadill	Wichita, Kansas 67206	ORRI	Certified w/ Return Receipt (Signature)
May 21, 2024		416 Viale Bond Street	ORRI	
May 21, 2024	Trustee of Diane Coston Trust	Roswell, NM 88201	OKKI	Certified w/ Return Receipt (Signature)
May 21, 2024		PO Box 358	ORRI	
May 21, 2024	Douglas L Schaefer	Roswell, NM 88203	OKKI	Certified w/ Return Receipt (Signature)
May 21, 2024		1407 Berrendo Rd.	ORRI	
May 21, 2024	Dorothy Lou Martin	Roswell, NM 88201	OKKI	Certified w/ Return Receipt (Signature)
May 21, 2024		4946 N Sherman Ave. Unit H	ORRI	
May 21, 2024	Joyce Zynda	Madison, Wisconsin 53704	OKKI	Certified w/ Return Receipt (Signature)
May 21, 2024		2613 Coolidge Street	ORRI	
May 21, 2024	James D. Jones	Madison, Wisconsin 53704	OKKI	Certified w/ Return Receipt (Signature)
May 21, 2024		2925 Richmond Ave., Suite 1200	ORRI	
Way 21, 2024	Trainer Partners, Ltd.	Houston, Texas 77098	OKKI	Certified w/ Return Receipt (Signature)
May 21, 2024		1401 Lawrence St., Suite 1750	ORRI	
1viay 21, 2024	Sitio Permian, LLC	Denver, Colorado 80202		Certified w/ Return Receipt (Signature)
May 21, 2024		338 Wicker Way	ORRI	
1VIay 21, 2024	W. Michael	Fredericksburg, Texas 78624	Oldd	Certified w/ Return Receipt (Signature)
May 21, 2024		34 S. Wyden Dr. Ste. 210	ORRI	
1viay 21, 2024		Houston, Texas 77056	Oldd	Certified w/ Return Receipt (Signature)
May 21, 2024		P. O. Box 50820	ORRI	
171dy 21, 2021	Sortida Resources, LLC	Midland, Texas 79710	oraa	Certified w/ Return Receipt (Signature)
May 21, 2024		P. O. Box 50820	ORRI	
171dy 21, 2021	Oak Valley Minerals and Land, LP		oraa	Certified w/ Return Receipt (Signature)
May 21, 2024		P. O. Box 2078	ORRI	
171dy 21, 2021	Platform Energy IV, LLC	Abilene, Texas 79604	oraa	Certified w/ Return Receipt (Signature)
May 21, 2024		P. O. Box 410	ORRI	
141dy 21, 2021	Gary Wyvil Whitlow	Hawkins, Texas 75765	oraa	Certified w/ Return Receipt (Signature)
May 21, 2024		315 John Prince	ORRI	
Widy 21, 2024	Linda Kay Whitlow	Blanco, Texas 78606	Oldd	Certified w/ Return Receipt (Signature)
May 21, 2024		13095 Fieldstone Loop	ORRI	
21, 2021	Gayna Lea Whitlow Smith	Austin, Texas 78737	o ruu	Certified w/ Return Receipt (Signature)
May 21, 2024		3310 Fairmount St., Apt 11a	ORRI	
1710 21, 2027	Caroline Free Bagot	Dallas, Texas, 75201	Jidd	Certified w/ Return Receipt (Signature)
May 21, 2024		1300 Eldorado Pkwy Apt 301	ORRI	
111ay 21, 2027	Mary Margery Free	McKinney, Texas, 75069		Certified w/ Return Receipt (Signature)

		Annette I. Casey, Trustee	T	<u></u>
M21 2024		4010 Dunkirk St.	ORRI	
May 21, 2024	Casey Trust	Midland, Texas 79707	ORKI	Cartification/ Datama Dagaint (Cianatana)
	Marion Leone Spears, Life Tenant			Certified w/ Return Receipt (Signature)
May 21, 2024	Warron Leone Spears, Life Tenant	Kerrville, Texas 78029	ORRI	Certified w/ Return Receipt (Signature)
	John and Theresa Hillman Family	Kerryllie, Texas 78029		Certified w/ Return Receipt (Signature)
M21 2024	Properties, LP	P. O. Box 50187	ODDI	
May 21, 2024	Properties, Lr		ORRI	Contified vy/ Datum Daggint (Signature)
		Midland, Texas 79710 P. O. Box 9065		Certified w/ Return Receipt (Signature)
May 21, 2024	Later Describer LLC		ORRI	Continued Design (Cinumber)
	Iatan Royalty, LLC	Midland, Texas 79708 P. O. Box 1981		Certified w/ Return Receipt (Signature)
May 21, 2024	D F1 1.4.1		ORRI	Continued Design (Cinumber)
	Roca Exploration Ltd	Midland, Texas 79702-1981 3300 North A Street Bld #2, Ste.		Certified w/ Return Receipt (Signature)
1 21 2024	Nasahara Das dasina Camanana	120	ODDI	
May 21, 2024	Nearburg Producing Company		ORRI	
	Employee Fund	Midland, Texas 79705		Certified w/ Return Receipt (Signature)
May 21, 2024	T		ORRI	
	Terri Jan Smith	Hartford, AR 72938 PO Box 2197		Certified w/ Return Receipt (Signature)
May 21, 2024	G PI III		0.00	
	Conoco Phillips	Houston, TX 77252 815 W. 10th Street	Offset Operator	Certified w/ Return Receipt (Signature)
May 21, 2024	g 1 0'1		0.00	
3	Seely Oil	Fort Worth, TX 76102	Offset Operator	Certified w/ Return Receipt (Signature)
May 21, 2024		2626 Cole Avenue, Suite 300	0.00	
3	Raybaw Operating LLC	Dallas, TX 75204	Offset Operator	Certified w/ Return Receipt (Signature)
May 21, 2024		250 Fillmore St., Suite 500	0.00	
3 , -	Prima Exploration	Denver, CI 80206	Offset Operator	Certified w/ Return Receipt (Signature)
May 21, 2024		6101 Holiday Hill Rd		
	Fasken Oil & Ranch	Midland, TX 79707	Offset Operator	Certified w/ Return Receipt (Signature)
May 21, 2024		815 W. 10th Street		
	Seely Oil	Fort Worth, TX 76102	Offset Operator	Certified w/ Return Receipt (Signature)
May 21, 2024		300 N. Marienfeld St., Suite 1000		
	Permian Resources	Midland, TX 79701	Offset Operator	Certified w/ Return Receipt (Signature)
May 21, 2024	EOG Resources Inc	PO Box 4362		
		Houston, TX 77210	Offset Lessee	Certified w/ Return Receipt (Signature)
May 21, 2024	TH McElvain Oil & Gas LLLP	1819 Denver West Dr., Suite 260		
11111 21, 2021	TIT MELITAM ON CO GUS ELLI	Lakewood, CO 80401	Offset Lessee	Certified w/ Return Receipt (Signature)
May 21, 2024	Jacqueline M Withers, Trustee	3429 Devonshire Way		
	· ·	Palm Beach Gardens, FL 33418	Offset Lessee	Certified w/ Return Receipt (Signature)
May 21, 2024	Brian Peter McGary 2017	P. O. Box 830308		
21, 2021	Revocable Trust	Dallas, Texas, 75283-0308	Offset Lessee	Certified w/ Return Receipt (Signature)
May 21, 2024	Kelly McGary, Trustee	P. O. Box 830308		
21, 2021	Tiony medaly, made	Dallas, Texas, 75283-0308	Offset Lessee	Certified w/ Return Receipt (Signature)
May 21, 2024	Mary Jane McGary, Trustee	P. O. Box 830308		
11111 21, 202 1	- Interest of the second	Dallas, Texas, 75283-0308	Offset Lessee	Certified w/ Return Receipt (Signature)

16 21 2024	D 1 1 G	2415 1st National Building		
May 21, 2024	Bethol Corp	Dallas, TX 75202	Offset Lessee	Certified w/ Return Receipt (Signature)
		2000 W. Sam Houston Pkwy S.,		
May 21, 2024	ZPZ Delaware I LLC	Suite 200		
		Houston, TX 77042	Offset Lessee	Certified w/ Return Receipt (Signature)
May 21, 2024	Chisholm Energy Operating LLC	300 N. Marienfeld St., Suite 1000		
May 21, 2024	Chisholii Energy Operating ELC	Midland, TX 79701	Offset Lessee	Certified w/ Return Receipt (Signature)
May 21, 2024	Earthstone Permian LLC	300 N. Marienfeld St., Suite 1000		
Way 21, 2024	Lartistone Termian ELC	Midland, TX 79701	Offset Lessee	Certified w/ Return Receipt (Signature)
May 21, 2024		815 W. 10th Street		
141dy 21, 2021	Seely Oil	Fort Worth, TX 76102	Operator	Certified w/ Return Receipt (Signature)
May 21, 2024		250 Fillmore St., Suite 500		
141dy 21, 2021	Prima Exploration	Denver, CI 80206	Operator	Certified w/ Return Receipt (Signature)
May 21, 2024		104 S. Pecos		
11107 21, 202 .	BTA Oil Producers	Midland, TX 79701	Operator	Certified w/ Return Receipt (Signature)
May 21, 2024		PO Box 1981	_	
11107 21, 202 1	Roca Operating Inc	Midland, TX 79702	Operator	Certified w/ Return Receipt (Signature)
		Wolfcamp 24543		
		PO Box 1772		
May 21, 2024	Baber Well Serving Company	Hobbs, NM 88241	WI	Certified w/ Return Receipt (Signature)
	Buoti win serving company	300 N. Marienfeld Street	***	(Signature)
May 21, 2024		Suite 1000		
1114 21, 202 1	Earthstone Permian LLC	Midland, TX 79701	WI	Certified w/ Return Receipt (Signature)
		PO Box 1772		
May 21, 2024	Bovina Limited Liability Company	Hobbs, NM 88241	WI	Certified w/ Return Receipt (Signature)
		PO Box 21468		1 (5)
May 21, 2024	Kaiser-Francis Oil Company	Tulsa, OK 74121-1468	WI	Certified w/ Return Receipt (Signature)
24 2024		2925 Richmond Ave, Ste 1200		1 (5)
May 21, 2024	Community Minerals, LLC	Houston, TX 77098	WI	Certified w/ Return Receipt (Signature)
M 21 2024		PO Box 823085		, , ,
May 21, 2024	Nearburg Exploration Company	Dallas, TX 75382-3085	WI	Certified w/ Return Receipt (Signature)
M 21 2024		600 W Illinois Ave		
May 21, 2024	COG Operating LLC	Midland, TX 79701	WI	Certified w/ Return Receipt (Signature)
M 21 2024		511 16th, Suite 700		
May 21, 2024	T.H. McElvain Oil & Gas LLLP	Denver, Colorado 80202	WI	Certified w/ Return Receipt (Signature)
May 21, 2024	Caroline Hissom Wallace Trust,			
	Caroline Hissom Wallace as	541 Lincoln Road		
	Trustee	Grosse Pointe, MI 48230	WI	Certified w/ Return Receipt (Signature)
May 21, 2024	Alexandra Carson Hissom Trust,	2084 North Ball Ave.		
	Alexandra Carson Hissom Trustee	Fayetteville, AR 72703	WI	Certified w/ Return Receipt (Signature)

May 21, 2024	Julia Ann Hissom Trust, Julia Ann	1940 Fountainview Drive, Unit 141		
•	Hissom as Trustee	Houston, TX 77057	WI	Certified w/ Return Receipt (Signature)
M 21 2024	Robert Davis Hissom Trust, Robert	1616 South Voss Road, Ste 280		-
May 21, 2024	Davis Hissom as Truatee	Houston, TX 77057	WI	Certified w/ Return Receipt (Signature)
M21 2024		17878 W 77th Street		
May 21, 2024	MitchOil, LLC	North Haskell, OK 74436	WI	Certified w/ Return Receipt (Signature)
		2925 Richmond Avenue, Suite		
May 21, 2024		1200		
	Trainer Partners, Ltd.	Houston, Texas 77098	WI	Certified w/ Return Receipt (Signature)
May 21, 2024		PO Box 1772		
May 21, 2024	Bullet Limited Liability Company	Hobbs, NM 88241	WI	Certified w/ Return Receipt (Signature)
May 21, 2024	Trust B u/w/o Julie S. Herkenhoff,	PO Box 1217		
May 21, 2024	deceased	Albuquerque, NM 87103	WI	Certified w/ Return Receipt (Signature)
May 21, 2024		430 California Ave		
Way 21, 2024	Duran Properties, LLC	McFarland, CA 93250	WI	Certified w/ Return Receipt (Signature)
May 21, 2024	The Ralph E. McElvain, Jr. Trust	5318 Cottonwood Club Circle		
Way 21, 2024	dated 12/13/2007	Salt Lake City, UT 84117	WI	Certified w/ Return Receipt (Signature)
May 21, 2024		14400 Russell St.		
Widy 21, 2024	Peggy McElvain	Overland Park, KS 66223	WI	Certified w/ Return Receipt (Signature)
	Heirs of Murrell J. Abbott & wife,			
May 21, 2024	Barbara Jane Abbott, both	1923 W Bender Blvd		
	deceased	Hobbs, NM 88240	WI	Certified w/ Return Receipt (Signature)
May 21, 2024		1522 E Rio Mesa Trail		
171dy 21, 2021	Budd Living Trust	Cottonwood, AZ 86326	WI	Certified w/ Return Receipt (Signature)
May 21, 2024		P. O. Box 563		
171dy 21, 2021	Nancy Fram Trust A	Roswell, NM 88202-0563	WI	Certified w/ Return Receipt (Signature)
May 21, 2024		P. O. Box 563		
171dy 21, 2021	Nancy Fram	Roswell, NM 88202-0563	WI	Certified w/ Return Receipt (Signature)
May 21, 2024		P. O. Box 801888		
, =1, =0= .	McElvain Oil Company, LP	Dallas, TX 75380	WI	Certified w/ Return Receipt (Signature)
May 21, 2024		4005 Euclid Ave.		
,,	Maybole, LLC	Dallas, TX 75205	WI	Certified w/ Return Receipt (Signature)
	D: D: MG 2015	Brian Peter McGary, Trustee		
May 21, 2024	Brian Peter McGary 2017	P. O. Box 830308		
	Revocable Trust	Dallas, Texas, 75283-0308	WI	Certified w/ Return Receipt (Signature)
		Mary Jane McGary, Trustee, Bank		
May 21, 2024		of America, N.A., Agent		
, , -	W. J. W.C. T.	P. O. Box 830308	***	
	Mary Jane McGary Trust	Dallas, Texas, 75283-0308	WI	Certified w/ Return Receipt (Signature)
34 21 2024		Kelly McGary, Trustee		
May 21, 2024	M.C. F. T. T.	P. O. Box 830308	33.71	
·	McGary Family Trust	Dallas, Texas, 75283-0308	WI	Certified w/ Return Receipt (Signature)

		Jacqueline M. Withers, Trustee		
		3429 Devonshire Way		
May 21, 2024	Jacqueline M. Withers Revocable	Palm Beach Gardens, Florida		
	Trust	33418-6881	WI	Certified w/ Return Receipt (Signature)
Mary 21, 2024		44 Cook Street, Suite 1000		
May 21, 2024	Franklin Mountian Energy 3, LLC	Denver, CO 80206	WI	Certified w/ Return Receipt (Signature)
May 21, 2024		Po Box 4362		
Way 21, 2024	EOG Resources Inc.	Houston, TX 77210	WI	Certified w/ Return Receipt (Signature)
May 21, 2024		3106 Elm Tree Ln.		
1Viay 21, 2024	Kathleen A. Tsibulsky	Raleigh, North Carolina 27614	ORRI	Certified w/ Return Receipt (Signature)
May 21, 2024		20 Bloomingdale Ave.		
	Michelle Blum	Akron, New York 14001	ORRI	Certified w/ Return Receipt (Signature)
May 21, 2024		10112 Claibourne Pl.	OPPI	
, , ,	Christine A Kelly The William Patrick Ashworth and	Raleigh, North Carolina 27615	ORRI	Certified w/ Return Receipt (Signature)
N. 6 21 2024		0610 Stans D.J		
May 21, 2024	Michelle Marie Ashworth Living	9610 Stage Rd.	ODDI	Contification/ Datama Danaint (Signature)
	Trust	Arkport, New York 14807 33 George St.	ORRI	Certified w/ Return Receipt (Signature)
May 21, 2024	Gregory Ashworth	Wellsville, New York 14895	ORRI	Certified w/ Return Receipt (Signature)
	Gregory Ashworth	1577 Yankee Ln.	OKKI	Certified w/ Return Receipt (Signature)
May 21, 2024	John P. Ashworth	Hornell, New York 14843	ORRI	Certified w/ Return Receipt (Signature)
	John 1 . Ashworth	505 W. Main St.	OKKI	Certified w/ Return Receipt (Signature)
May 21, 2024	Sharbro Energy, LLC	Artesia, New Mexico 88210	ORRI	Certified w/ Return Receipt (Signature)
	Sharoro Energy, ELC	PO Box 4362	Oldd	Ceremon w recent receipt (Signature)
May 21, 2024	EOG Resources, Inc.	Houston, Texas 77210	ORRI	Certified w/ Return Receipt (Signature)
	·	,		1 \ 2
	The First National Bank, Trustee of	Ì		
May 21, 2024	the Mary Anne Berliner			
	Foundation Established under Trust			
	Agreement, dated February 1, 2000		ORRI	Certified w/ Return Receipt (Signature)
May 21, 2024		2720 Gregory St.		
Way 21, 2024	HTI Resources, Inc.	Savannah, Georgia 31404	ORRI	Certified w/ Return Receipt (Signature)
May 21, 2024	NationsBank of Texas, N.A.,	2911 Turtle Creek Blvd., Ste. 850		
141dy 21, 2021	Trustee of Sabine Royalty Trust	Dallas, Texas 75219	ORRI	Certified w/ Return Receipt (Signature)
May 21, 2024		741 N. Vermont Ave.		
<i>y ==, ===</i> .	Braille Institute of America, Inc. Bank of America, N.A., Sole	Los Angeles, California 90029	ORRI	Certified w/ Return Receipt (Signature)
	Trustee of the Selma E. Andrews			
May 21, 2024		DO D av. 920209		
	Trust, for the benefit of Peggy	PO Box 830308	ODDI	Contiguity (Circumstance)
	Barrett Bank of America, N.A., Sole	Dallas, Texas 75283	ORRI	Certified w/ Return Receipt (Signature)
Mars 21 2024	Trustee of the Selma E. Andrews	PO Box 830308		
May 21, 2024	Perpetual Charitable Trust	Dallas, Texas 75283	ORRI	Cortified w/ Poturn Passint (Signature)
	rerpetual Charitable Trust	Dallas, Texas /3283	UKKI	Certified w/ Return Receipt (Signature)

		4952 Briarwood Pl.		
May 21, 2024	Jane Riddle Lancaster	Dallas, Texas 75209	ORRI	Certified w/ Return Receipt (Signature)
May 21, 2024		500 W. Illinois, Ste. 1100		
May 21, 2024	Turner Stagner, LP	Midland, Texas 79701	ORRI	Certified w/ Return Receipt (Signature)
May 21 2024		3096 Frandoras St.		
May 21, 2024	Kelly Dion Coll	Oakley, California 94561	ORRI	Certified w/ Return Receipt (Signature)
May 21, 2024		1819 Denver West Dr., Ste. 260		
May 21, 2024	Thomaston, LLC	Lakewood, Colorado 80401	ORRI	Certified w/ Return Receipt (Signature)
		2816 W. 67th Street		
May 21, 2024		Mission Hills		
	Kay W. Beck	Kansas, 66208	ORRI	Certified w/ Return Receipt (Signature)
May 21, 2024		7320E Rose Lane		
Way 21, 2024	Bruce G. Bumgarner	Scottsdale, Arizona 85250	ORRI	Certified w/ Return Receipt (Signature)
May 21, 2024		7307 Rockwood Rd.		
1Viay 21, 2024	Anne M. Wadill	Wichita, Kansas 67206	ORRI	Certified w/ Return Receipt (Signature)
May 21, 2024		1401 Lawrence St., Suite 1750		
1Viay 21, 2024	Sitio Permian, LLC	Denver, Colorado 80202	ORRI	Certified w/ Return Receipt (Signature)
May 21, 2024	Donnie Michael and wife, Karen	338 Wicker Way		
1Viay 21, 2021	W. Michael	Fredericksburg, Texas 78624	ORRI	Certified w/ Return Receipt (Signature)
May 21, 2024		34 S. Wyden Dr. Ste. 210		
1Viuy 21, 2021	Post Oak Mavros II, LLC	Houston, Texas 77056	ORRI	Certified w/ Return Receipt (Signature)
May 21, 2024		P. O. Box 50820		
	Sortida Resources, LLC	Midland, Texas 79710	ORRI	Certified w/ Return Receipt (Signature)
May 21, 2024		P. O. Box 50820		
	Oak Valley Minerals and Land, LP	Midland, Texas 79710	ORRI	Certified w/ Return Receipt (Signature)
May 21, 2024		P. O. Box 2078		
	Platform Energy IV, LLC	Abilene, Texas 79604	ORRI	Certified w/ Return Receipt (Signature)
May 21, 2024		P. O. Box 410		
1114 21, 2021	Gary Wyvil Whitlow	Hawkins, Texas 75765	ORRI	Certified w/ Return Receipt (Signature)
May 21, 2024		315 John Prince		
	Linda Kay Whitlow	Blanco, Texas 78606	ORRI	Certified w/ Return Receipt (Signature)
May 21, 2024		13095 Fieldstone Loop		
,,	Gayna Lea Whitlow Smith	Austin, Texas 78737	ORRI	Certified w/ Return Receipt (Signature)
May 21, 2024		3310 Fairmount St., Apt 11a	0.00.0	
	Caroline Free Bagot	Dallas, Texas, 75201	ORRI	Certified w/ Return Receipt (Signature)
May 21, 2024		1300 Eldorado Pkwy Apt 301	opp.	
· • · ·	Mary Margery Free	McKinney, Texas, 75069	ORRI	Certified w/ Return Receipt (Signature)
1.6		Annette I. Casey, Trustee		
May 21, 2024	G T	4010 Dunkirk St.	opp.	
	Casey Trust	Midland, Texas 79707	ORRI	Certified w/ Return Receipt (Signature)
May 21, 2024	Marion Leone Spears, Life Tenant	P. O. Box 293384	opp.	
J,		Kerrville, Texas 78029	ORRI	Certified w/ Return Receipt (Signature)


	John and Theresa Hillman Family		I	
May 21, 2024	Properties, LP	P. O. Box 50187		
111111 21, 2021	1 ,	Midland, Texas 79710	ORRI	Certified w/ Return Receipt (Signature)
		P. O. Box 9065		
May 21, 2024	Iatan Royalty, LLC	Midland, Texas 79708	ORRI	Certified w/ Return Receipt (Signature)
	3,	P. O. Box 1981		1 \ 5
May 21, 2024	Roca Exploration Ltd	Midland, Texas 79702-1981	ORRI	Certified w/ Return Receipt (Signature)
		3300 North A Street Bld #2, Ste.		1 \ 5
May 21, 2024	Nearburg Producing Company	120		
•	Employee Fund	Midland, Texas 79705	ORRI	Certified w/ Return Receipt (Signature)
16 21 2024		PO Box 2197		
May 21, 2024	Conoco Phillips	Houston, TX 77252	Offset Operator	Certified w/ Return Receipt (Signature)
16 21 2024	•	815 W. 10th Street		, , ,
May 21, 2024	Seely Oil	Fort Worth, TX 76102	Offset Operator	Certified w/ Return Receipt (Signature)
N. 01 0004		2626 Cole Avenue, Suite 300	Î	, , ,
May 21, 2024	Raybaw Operating LLC	Dallas, TX 75204	Offset Operator	Certified w/ Return Receipt (Signature)
16 21 2024	, , , , , , , , , , , , , , , , , , ,	250 Fillmore St., Suite 500		, , ,
May 21, 2024	Prima Exploration	Denver, CI 80206	Offset Operator	Certified w/ Return Receipt (Signature)
N. 01 0004	•	6101 Holiday Hill Rd	Î	, , ,
May 21, 2024	Fasken Oil & Ranch	Midland, TX 79707	Offset Operator	Certified w/ Return Receipt (Signature)
M 21 2024		815 W. 10th Street		
May 21, 2024	Seely Oil	Fort Worth, TX 76102	Offset Operator	Certified w/ Return Receipt (Signature)
M 21 2024		300 N. Marienfeld St., Suite 1000		
May 21, 2024	Permian Resources	Midland, TX 79701	Offset Operator	Certified w/ Return Receipt (Signature)
Mary 21, 2024	EOG Resources Inc	PO Box 4362		
May 21, 2024	EOG Resources Inc	Houston, TX 77210	Offset Lessee	Certified w/ Return Receipt (Signature)
May 21, 2024	TH McElvain Oil & Gas LLLP	1819 Denver West Dr., Suite 260		
May 21, 2024	TH MCEIVAIII OII & Gas LLLP	Lakewood, CO 80401	Offset Lessee	Certified w/ Return Receipt (Signature)
May 21, 2024	Jacqueline M Withers, Trustee	3429 Devonshire Way		
May 21, 2024	Jacqueime W withers, Trustee	Palm Beach Gardens, FL 33418	Offset Lessee	Certified w/ Return Receipt (Signature)
May 21, 2024	Brian Peter McGary 2017	P. O. Box 830308		
May 21, 2024	Revocable Trust	Dallas, Texas, 75283-0308	Offset Lessee	Certified w/ Return Receipt (Signature)
May 21, 2024	Kelly McGary, Trustee	P. O. Box 830308		
May 21, 2024	Keny McGary, Trustee	Dallas, Texas, 75283-0308	Offset Lessee	Certified w/ Return Receipt (Signature)
May 21, 2024	Mary Jane McGary, Trustee	P. O. Box 830308		
May 21, 2024	Mary Jane Medary, Trustee	Dallas, Texas, 75283-0308	Offset Lessee	Certified w/ Return Receipt (Signature)
May 21, 2024	Bethol Corp	2415 1st National Building		
1v1ay 21, 2024	Demoi Corp	Dallas, TX 75202	Offset Lessee	Certified w/ Return Receipt (Signature)
		2000 W. Sam Houston Pkwy S.,		
May 21, 2024	ZPZ Delaware I LLC	Suite 200		
		Houston, TX 77042	Offset Lessee	Certified w/ Return Receipt (Signature)
May 21, 2024	Chisholm Energy Operating LLC	300 N. Marienfeld St., Suite 1000		
1viay 21, 2027	Chishomi Energy Operating LEC	Midland, TX 79701	Offset Lessee	Certified w/ Return Receipt (Signature)

M 21 2024	E-viliation - Dominion LLC	300 N. Marienfeld St., Suite 1000		
May 21, 2024	Earthstone Permian LLC	Midland, TX 79701	Offset Lessee	Certified w/ Return Receipt (Signature)
M21 2024		815 W. 10th Street		
May 21, 2024	Seely Oil	Fort Worth, TX 76102	Operator	Certified w/ Return Receipt (Signature)
M21 2024		250 Fillmore St., Suite 500	-	
May 21, 2024	Prima Exploration	Denver, CI 80206	Operator	Certified w/ Return Receipt (Signature)
Mary 21, 2024		104 S. Pecos		
May 21, 2024	BTA Oil Producers	Midland, TX 79701	Operator	Certified w/ Return Receipt (Signature)
Mars 21 2024		PO Box 1981		
May 21, 2024	Roca Operating Inc	Midland, TX 79702	Operator	Certified w/ Return Receipt (Signature)















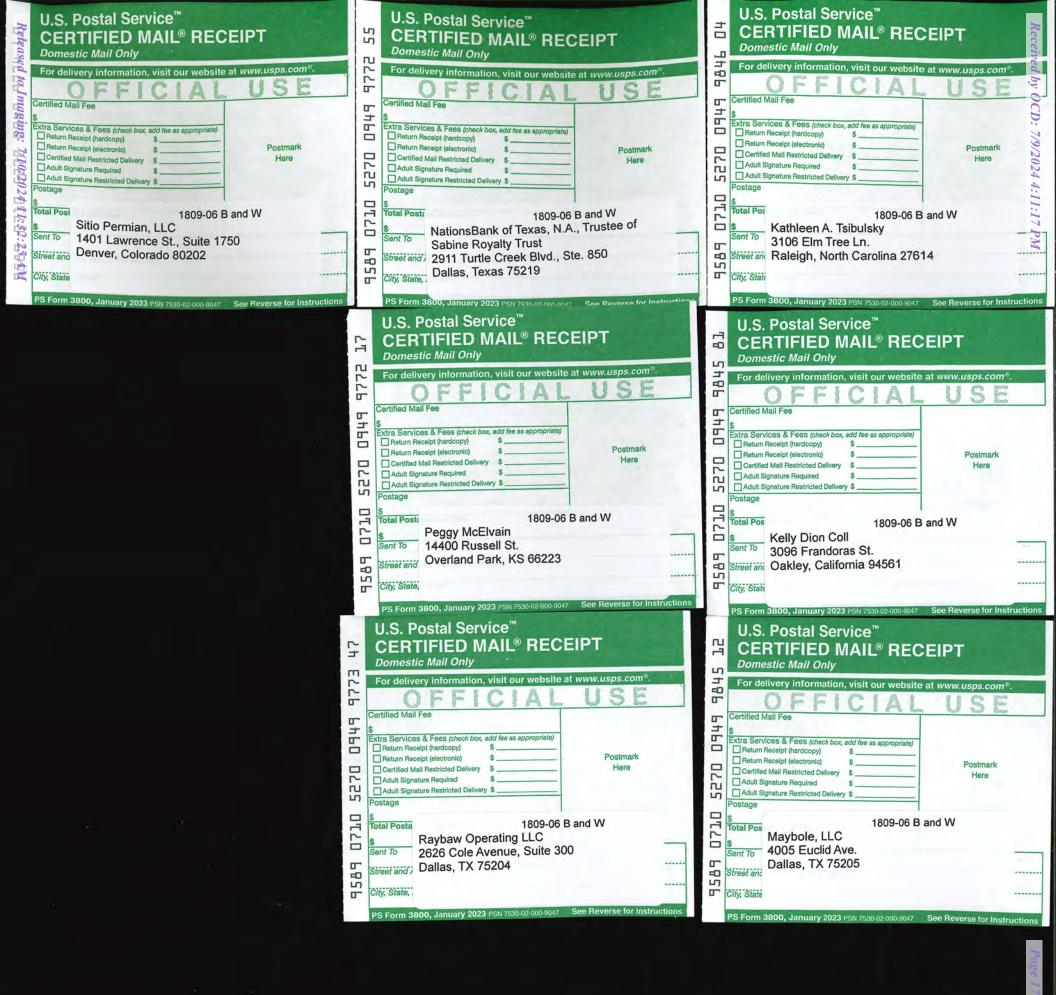
A. Signature A signature C printer signature A sig	B) OCD: 7/9/2024 4:11:17 DM: anation relation by
That we can return the card to you. Addressee	B) OCD: 7/9/2024 4:11:17 DM: anation relation by
### Attach this card to the back of the mailpiece, or on the front if space permits. Attach this card to the back of the mailpiece, or on the front if space permits. Attach this card to the back of the mailpiece, or on the front if space permits. B. Received by (Printed Name) C. Date of Develory or on the front if space permits. D. Is delivery address different from item 17 Yes if YES, enter delivery address below: B. Received by (Printed Name) C. Date of Develory or on the front if space permits. D. Is delivery address different from item 17 Yes if YES, enter delivery address below: D. Is delivery address different from item 17 Yes if YES, enter delivery address below: D. Is delivery address different from item 17 Yes if YES, enter delivery address below: D. Is delivery address different from item 17 Yes if YES, enter delivery address below: D. Is delivery address different from item 17 Yes if YES, enter delivery address below: D. Is delivery address different from item 17 Yes if YES, enter delivery address below: D. Is delivery address different from item 17 Yes if YES, enter delivery address below: D. Is delivery address different from item 17 Yes if YES, enter delivery address below: D. Is delivery address different from item 17 Yes if YES, enter delivery address below: D. Is delivery address different from item 17 Yes if YES, enter delivery address delivery D. Is delivery address different from item 17 Yes if YES, enter delivery address delivery D. Is delivery D	CD: 7/9/2024 4:11:17 PM
D. Is delivery address different from item 17 Yes 1809-06 B and W 1809-06 B an	nation y
1809-06 B and W Donnie Michael and wife, Karen W. Michael 338 Wicker Way Fredericksburg, Texas 78624 Priority Mail Express® Registered Mail** Registered Mail** Registered Mail** Registered Mail** Signature Restricted Delivery Certified Mail** Priority Mail Express® Registered Mail** Registered Mail** Registered Mail** Signature Confirmation** Signature Confirmation** Signature Confirmation** Signature Confirmation** Registered Mail** Registered Ma	nation y
33. Service Type Adult Signature Adult Signature Registered Mail Mail Restricted Delivery Signature Confirmation Signature Confirmation Restricted Delivery Signature Confirmation Signature Restricted Delivery Signature Confirmation Restrict	nation y
Service Type	nation y
Adult Signature Registered Mail™ Registered Mail™ Registered Mail Restricted Delivery Signature Confirmation™ Signature Confirmation Signature	nation y
Adult Signature Registered Mail™ Registered Mail™ Registered Mail Restricted Delivery Signature Confirmation™ Signature Confirmation Signature	nation y
Adult Signature Restricted Delivery Registered Mail Restricted Delivery Signature Confirmation Restricted Delivery Signatur	nation™ nation y
9590 9402 8686 3310 9426 17 Collect on Delivery Collect on Delivery Collect on Delivery Restricted Delivery 3 Article Number (Transfer from service label) 9590 9402 8686 3310 9496 23 Certified Mail Restricted Delivery Signature Confirmation Restricted Delivery Collect on Delivery Restricted Delivery 1 Insured Mail Restricted Delivery P589 0710 5270 0949 9402 8686 3310 9496 23 Certified Mail Restricted Delivery Collect on Delivery Restricted Delivery Collect on Delivery Restricted Delivery P589 0710 5270 0949 9760 50 1 Insured Mail Restricted Delivery P589 0710 5270 0949 9760 50 1 Insured Mail Restricted Delivery P589 0710 5270 0949 9760 50 1 Insured Mail Restricted Delivery P589 0710 5270 0949 9760 50 1 Insured Mail Restricted Delivery P589 0710 5270 0949 9760 50 1 Insured Mail Restricted Delivery P589 0710 5270 0949 9760 50 1 Insured Mail Restricted Delivery P589 0710 5270 0949 9760 50 2 Insured Mail Restricted Delivery P589 0710 5270 0949 9760 50 2 Insured Mail Restricted Delivery P589 0710 5270 0949 9760 50 2 Insured Mail Restricted Delivery P589 0710 5270 0949 9760 9760 9760 9760 9760 9760 9760 976	nation
9589 0710 5270 0949 9846 59 (all Restricted Delivery 1) (1) Service label) 9589 0710 5270 0949 9760 50 (all Restricted Delivery 1) (1) Service label)	_
010 010 011 1010 01	ecals !
5 11 OUT 1, OUT 2020 FOR 1000 02 000 0000	
SENDER: COMPLETE THIS SECTION COMPLETE THIS SECTION ON DELIVERY SENDER: COMPLETE THIS SECTION COMPLETE THIS SECTION ON DELIVERY	
Complete items 1, 2, and 3. A. Signature A. Signature	
Print your name and address on the reverse so that we can return the card to you. Agent Print your name and address on the reverse so that we can return the card to you.	
Attach this card to the back of the mailpiece, B. Received by Printed Name) C. Date of Delivery Attach his card to the back of the mailpiece, C. Date of Delivery Attach his card to the back of the mailpiece,	ivery
or on the front if space permits. D. Is delivery address different from item 1? Yes 1. Article Addressed to: D. Is delivery address different from item 1? Yes	
If YES, enter delivery address below: No No If YES, enter delivery address below: No	
ZPZ Delaware I LLC 2000 W. Sam Houston Pkwy S., Suite 200 Sharbro Energy, LLC	
Houston, TX 77042 505 W. Main St. Artesia, New Mexico 88210	
Artesia, New Mexico 66210	
3. Service Type ☐ Priority Mail Express® ☐ Adujt Signature ☐ Registered Mail™ ☐ Adujt Signature ☐ Registered Mail™ ☐ Adujt Signature ☐ Registered Mail™	
□ Adult Signature Restricted Delivery □ Registered Mail Restricted Delivery □ Delivery	
9590 9402 8686 3310 9435 53 Certified Mail Restricted Delivery Signature Confirmation Signa	ation
9589 0710 5270 0949 9773 54 ail Restricted Delivery 9589 0710 5270 0949 9772 93 Mail Restricted Delivery	
PS Form 3811, July 2020 PSN 7530-02-000-9053 Domestic Return Receipt PS Form 3811, July 2020 PSN 7530-02-000-9053 Domestic Return Receipt	ceipt
ENDER: COMPLETE THIS SECTION COMPLETE THIS SECTION ON DELIVERY SENDER: COMPLETE THIS SECTION COMPLETE THIS SECTION ON DELIVERY	
Complete items 1, 2, and 3. A. Signature Complete items 1, 2, and 3. A. Signature	
Print your name and address on the reverse so that we can return the card to you. Agent Addressee Addressee Print your name and address on the reverse so that we can return the card to you.	
Attach this card to the back of the mailpiece, B. Received by (Printed Name) C. Date of Delivery Attach this card to the back of the mailpiece,	1
Article Addressed to: D. Is delivery address different from item 1? Yes 1. Article Addressed to:	07
If YES, enter delivery address below: No 1809-06 B and W	
The First National Bank, Trustee of the Mary 7307 Rockwood Rd	
Anne Berliner Foundation Established under Frust Agreement, dated February 1, 2000 Wichita, Kansas 67206	
PO Box Aa	
Artesia, New Mexico 88211 3. Service Type	s®
☐ Adult Signature Restricted Delivery ☐ Registered Mail Restricted ☐ Adult Signature Restricted Delivery ☐ Registered Mail Restricted ☐ Delivery ☐ Registered Mail Re	
9590 9402 8686 3310 9426 55 In Collect on Delivery Signature Confirmation Signature Confirmation	tion
9589 0710 5270 0949 9771 56 all Restricted Delivery	age
S Form 3811, July 2020 PSN 7530-02-000-9053 Domestic Return Receipt PS Form 3811, July 2020 PSN 7530-02-000-9053 Domestic Return Receipt PS Form 3811, July 2020 PSN 7530-02-000-9053	169 eigh
Case Nos. 24543 & 24544	

II de man m

ER: COMPLETE THIS SECTION	COMPLETE THIS SECTION ON DELIVERY	SENDER: COMPLETE THIS SECTION	COMPLETE THIS SECTION ON DELIVERY
Complete items 1, 2, and 3. Post your name and address on the reverse so that we can return the card to you. Attach this card to the back of the mailpiece, com the front if space permits.	A. Signature X. Lana Mattrz	 Complete items 1, 2, and 3. Print your name and address on the reverse so that we can return the card to you. Attach this card to the back of the mailpiece, or on the front if space permits. 	A. Signature X Law Motor Agent a Agent a Address B. Received by (Printed Name) C. Date of Delivery 3-39-36 D. Is delivery address different from Item 1? Yes
1809-06 B and W Bona Limited Liability Company PGBox 1772 Hobs, NM 88241	D. Is delivery address different from item 1?	1. Article Addressed to: 1809-06 B and W Baber Well Serving Company PO Box 1772 Hobbs, NM 88241	If YES, enter delivery address below: No
9590 9402 8686 3310 9499 13 Article Number (Transfer from service label) 9589 0710 5270 0949 9771	3. Service Type □ Adult Signature □ Adult Signature Restricted Delivery □ Certified Mail® □ Certified Mail® □ Collect on Delivery □ Collect on Delivery □ Collect on Delivery □ I all Restricted Delivery	9590 9402 8686 3310 9492 10	3. Service Type □ Adult Signature □ Adult Signature Restricted Delivery □ Certified Mail® □ Certified Mail Restricted Delivery □ Collect on Delivery □ Collect on Delivery □ Collect on Delivery □ Registered Mail Restricted Delivery □ Signature Confirmation™ □ Signature Confirmation Restricted Delivery □ Restricted Delivery
PS Form 3811, July 2020 PSN 7530-02-000-9053	Domestic Return Receipt	PS Form 3811, July 2020 PSN 7530-02-000-9053	Domestic Return Receipt
SENDER: COMPLETE THIS SECTION	COMPLETE THIS SECTION ON DELIVERY	SENDER: COMPLETE THIS SECTION	COMPLETE THIS SECTION ON DELIVERY
 Complete items 1, 2, and 3. Print your name and address on the reverse so that we can return the card to you. Attach this card to the back of the mailpiece, 	A signature	 Complete items 1, 2, and 3. Print your name and address on the reverse so that we can return the card to you. Attach this card to the back of the mailpiece, 	A. Signature X
or on the front if space permits. Article Addressed to: 1809-06 B and W Roca Exploration Ltd P. O. Box 1981 Midland, Texas 79702-1981	D. Is delivery address different from item 1? Yes If YES, enter delivery address below: No	or on the front if space permits. 1. Article Addressed to: 1809-06 B and W Braille Institute of America, Inc. 741 N. Vermont Ave. Los Angeles, California 90029	D. Is delivery address different from item 1? ☐ Yes If YES, enter delivery address below: ☐ No
9590 9402 8686 3310 9435 15 Article Number (Transfer from service label) 9589 0710 5270 0949 9773	3. Service Type	9590 9402 8686 3310 9498 90 2. Article Number (Transfer from service lebel) 9589 0710 5270 0949 9770	3. Service Type □ Adult Signature □ Adult Signature Restricted Delivery □ Certified Mail Restricted Delivery □ Collect on Delivery □ Collect on Delivery □ Collect on Delivery □ Collect on Delivery □ Signature Confirmation □ Signature Confirmation □ Signature Confirmation □ Restricted Delivery □ Signature Confirmation □ Restricted Delivery
PS Form 3811, July 2020 PSN 7530-02-000-9053	Domestic Return Receipt	PS Form 3811, July 2020 PSN 7530-02-000-9053	(over \$500) Domestic Return Receipt
		7	
ENDER: COMPLETE THIS SECTION Complete items 1, 2, and 3. Print your name and address on the reverse so that we can return the card to you. Attach this card to the back of the mailpiece, or on the front if space permits. Article Addressed to:	A. Signature A. Signature A. Signature Agent Addressee B. Received by (Printed Name) C. Date of Delivery Solve Mahana 5-29 D. Is delivery address different from item 1? Yes	Complete items 1, 2, and 3. Print your name and address on the reverse so that we can return the card to you. Attach this card to the back of the mailpiece, or on the front if space permits.	A. Signature A. Signature A. Signature Addressee B. Received by (Printed Name) C. Date of Delivery
1809-06 B and W COG Operating LLC 600 W Illinois Ave Midland, TX 79701	If YES, enter delivery address below:	1. Article Addressed to: 1809-06 B and W Roca Operating Inc PO Box 1981 Midland, TX 79702	D. Is delivery address different from item 1? Yes If YES, enter delivery address below: No
9590 9402 8686 3310 9492 65	3. Service Type □ Adult Signature □ Adult Signature Restricted Delivery □ Certified Mail® □ Certified Mail Restricted Delivery □ Collect on Delivery Restricted Delivery □ Collect on Delivery Restricted Delivery □ Ill Restricted Delivery	9590 9402 8686 3310 9435 08 2 Article Number (Transfer from service label) 9589 0710 5270 0949 9773	3. Service Type
S Form 3811, July 2020 PSN 7530-02-000-9053	Domestic Return Receipt	PS Form 3811, July 2020 PSN 7530-02-000-9053	Domestic Return Recept
	*	70 1 01111 00 1 1, duly 2020 F314 1330-02-000-9033	Case Nos. 24543 & 24544









E O ER ON DELIVERY	SENDER: COMPLETE THIS SECTION COMPLETE THIS SECTION ON DELIVERY
Complete items 1, 2, and 3. First your name and address on the reverse so that we can return the cond to	Print your name and address on the reverse
Asiach this card to the card to you.	or on the front if space part of the mailpiece, B. Bedeived by (Prioted Name) 5/28/20
1809-06 B Spancer E. Beal, Jr. GST Trust 184 S. Pecos Street Mislland, TX 79701	1. Article 1. Space permits. 1809-06 B Spencer Beal Family Trust fbo Rebecca Beal 104 S. Pecos Street Midland, TX 79701 1809-06 B If YES, enter delivery address below: No No No No No No No No No N
3. Service Type Adult Signature Priority Mail Express® Registered Mail TM Registered Mail Restricted Delivery Registered Mail Restricted Delivery Registered Mail Restricted Delivery Signature Confirmation Signature Confirmation Signature Confirmation Signature Confirmation Signature Confirmation Restricted Delivery Signature Confirmation Restricted Delivery Signature Confirmation Restricted Delivery Signature Confirmation Restricted Delivery Signature Confirmation Signature Confirmation Signature Confirmation Restricted Delivery Signature Confirmation Signature Conf	3. Service Type Priority Mail Express Registered Mail TM Registered Mail TM Registered Mail Restricted Delivery Registered Mail Restricted Mail Restricted Delivery Registered Mail Restricted Mail Restricted Delivery Registered Mail Restricted Delivery Registered Mail Restricted Mail Restricted Delivery Registered Mail Restricted Mail Restricted Delivery Restricted Delivery
S Form 3811, July 2020 PSN 7530-02-000-9053 Domestic Return Receipt	PS Form 3811, July 2020 PSN 7530-02-000-9053 Domestic Return Receipt
SENDER: COMPLETE THIS SECTION COMPLETE THIS SECTION ON DELIVERY	SENDER: COMPLETE THIS SECTION COMPLETE THIS SECTION ON DELIVERY
Complete items 1, 2, and 3. Print your name and address on the reverse A. Signature A Agent	Complete items 1, 2, and 3. Print your name and address on the reverse so that we can return the conditions of the cond
So that we can return the card to you. R. Socilyed by (Printed Name) C. Date of Delivery	Attach this card to the back of the mall-in-
or on the front if space permits.	1. Article Addressed by
1809-06 B McKittrick Living Trust dated 12/25/2017 James McKittrick, Jr., Trustee 2439 SW Vacuna Street Portland, OR 97219 D. Is delivery address different from item 1? If YES, enter delivery address below: □ No	1809-06 B Robert M. Davenport, Jr. 104 S. Pecos Street Midland, TX 79701
3. Service Type □ Adult Signature □ Adult Signature Restricted Delivery □ Certified Mail® □ Signature Confirmation™ □ Signature Confirmation™ □ Signature Confirmation Restricted Delivery □ Signature Confirmation Restricted Delivery	Service Type Adult Signature Adult Signature Restricted Delivery 9590 9402 8686 3310 9427 54 Article Number (Transfer from service label) Service Type Adult Signature Restricted Delivery Certified Mail® Certified Mail® Estricted Delivery Collect on Delivery Collect on Delivery Collect on Delivery Restricted Delivery Collect on Delivery Restricted Delivery
9589 0710 5270 0949 9837 99 all Restricted Delivery	4589 0710 5270 0949 9839 28 Iail Restricted Delivery
PS Form 3811, July 2020 PSN 7530-02-000-9053 Domestic Return Receipt	PS Form 3811. July 2020 PSN 7530-02-000-9053 Domestic Return Receipt
	SENDER: COMPLETE THIS SECTION COMPLETE THIS SECTION ON DELIVERY
SENDER: COMPLETE THIS SECTION COMPLETE THIS SECTION ON DELIVERY A. Signature	■ Complete items 1, 2, and 3. A. Signature
Print your name and address on the reverse	Print your name and address on the reverse so that we can return the card to you. Attach this card to the back of the maileless.
so that we can return the card to you. Addressee Attach this card to the back of the mailpiece,	or on the front if space permits.
or on the front if space permits. Caylor Ca	1. Article Addressed to: D. Is delivery address different from item 1? Yes
1809-06 B The Cynthia Keleen Beal GST Gift Trust 104 S. Pecos Street Midland, TX 79701	Stuart E. Beal 104 S. Pecos Street Midland, TX 79701
3. Service Type Adult Signature Adult Signature Restricted Delivery Gertified Mail® Certified Mail® Certified Mail Restricted Delivery Collect on Delivery Restricted Delivery Restricted Delivery	ervice Type Adult Signature Restricted Delivery Priority Mail Express® Registered Mail Teacher
2 Article Number (Iransier Horn Scribts Bellivery	all Restricted Delivery (over \$500)
PS Form 3811, July 2020 PSN 7530-02-000-9053 Domestic Return Receipt	PS Form 3811, July 2020 PSN 7530-02-000-9053

0

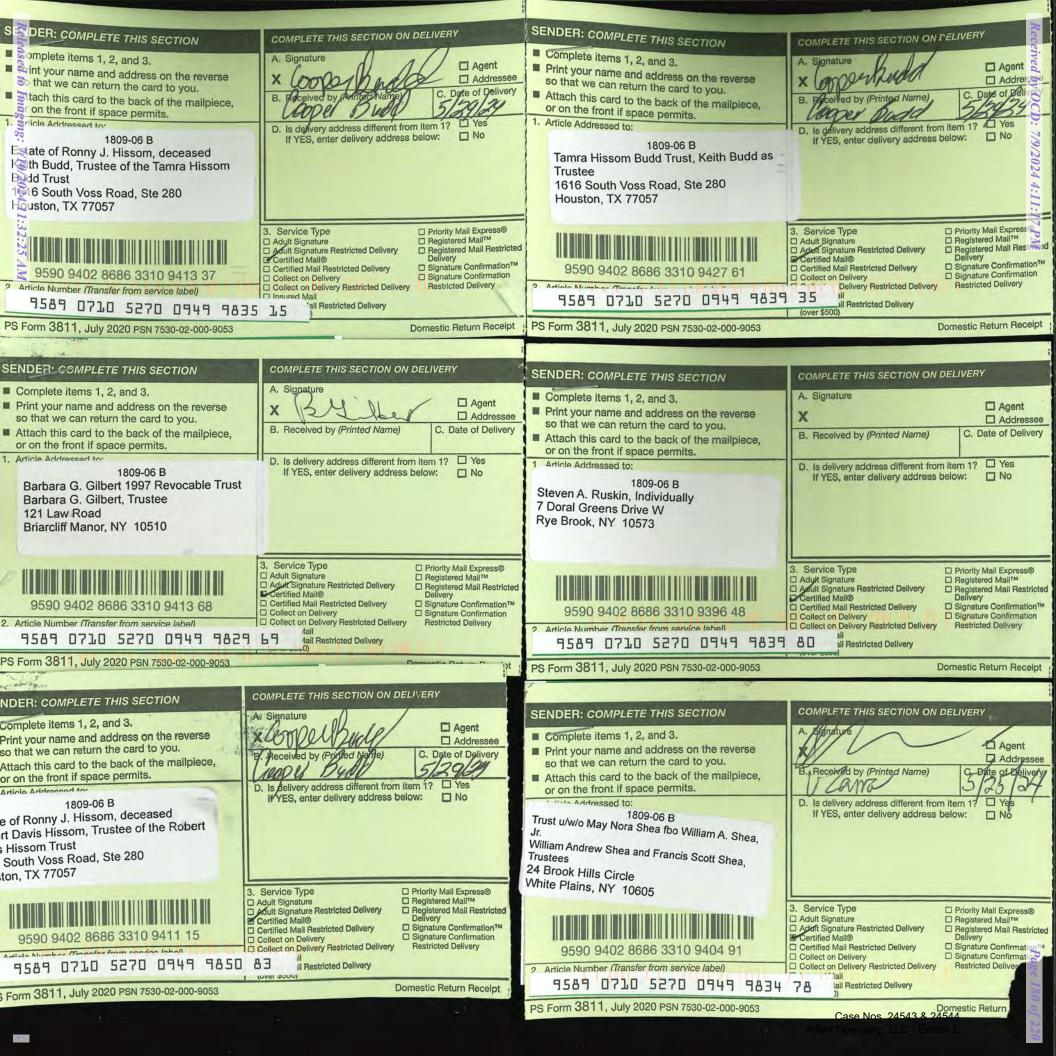
Case Nos. 24543 & 24544 Avant Operating, LLC - Exhibit E

SESDER: COMPLETE THIS SECTION			
	COMPLETE THIS SECTION ON DELIVERY	SENDER: COMPLETE THIS SECTION	COMPLETE THIS SECTION ON DELIVERY
mplete items 1, 2, and 3.		Complete items 1, 2, and 3.	The state of the s
It vour name and add	A. Signature And Agent	Print your name and a distance of the state	A. Signature
	X Addressee	Print your name and address on the reverse so that we can return the card to you. Attach this card	X /w/ D Address
additional to the book of the	B Received by (Printed Name) C. Date of Delivery	Attach this card to the back of the	B. Received by (Printed Name) C. Date of Delivery
- Marie II Space Dermite	Table Mitauah S/00	or on the front if space permits.	10 1 10 1 10 10
1. Ashcle Addressed to:	D. Is delivery address different from item 1? Yes	1. Artis Addressed to:	D. Id delivery address different from item 1? Yes
1809-06 B	If YES, enter delivery address below:	The Kathra D 1809-06 B	D. Is delivery address different from item 1. No If YES, enter delivery address below:
The R Company		The Kathryn Patricia Beal GST Gift Trust	20
\$ 104 S. Pecos Street		104 S. Pecos Street Midland TV	24
Midland, TX 79701		Midland, TX 79701	₹
4			
22	3. Service Type Priority Mail Express®	Hamilton and the second	3. Service Type
	□ Adur Signature □ Registered Mail™ □ Registered Mail Restricted □ Regist		Adult Signature Restricted Delivery
9500 0400 0000	C Signature Confirmation		Certified Mail® Delivery
9590 9402 8686 3310 9392 42	☐ Collect on Delivery ☐ Signature Confirmation	9590 9402 8686 3310 9427 47	Collect on Delivery
Article Number (Transfer from service label)	Collect on De"	2. Article Number (Transfer from service label)	Collect of Delivery Restricted Politics
9589 0710 5270 0949 9837	137 all 1	9589 0710 5270 0949 983	all Restricted Delivery
PS Form 3811, July 2020 PSN 7530-02-000-9053		PS Form 3811, July 2020 PSN 7530-02-000-9053	Domestic Return Receipt
10 11 10 11 10 10 10 10 10 10 10 10 10 1		11, 0dly 2020 P3N 7330-02-000-9053	
APPENDING AND ADDRESS OF THE APPENDING TO A PERSON OF THE APPENDING TO A P	THE WEST		
SENDER: COMPLETE THIS SECTION	COMPLETE THIS SECTION ON DELIVERY	SENDER: COMPLETE THIS SECTION	COMPLETE THIS SECTION ON DELIVERY
■ Complete items 1, 2, and 3.	A. Signature	Complete Items 1, 2, and 3.	A. Signature
■ Print your name and address on the reverse	X Jack W Addressee	The Physical account of the state of the sta	Agent
so that we can return the card to you.		so that we can return the card to you.	X Clay to May Addressee
Attach this card to the back of the mailpiece,	B. Received by (Printed Name) C. Date of Delivery	Attach this card to the back of the mailpiece,	B. Received by (Printed Name) C. Date of Delivery
or on the front if space permits.	D is delivery address different from item 1? Yes	or on the front if space permits.	1 100/101 / 2.00
Article Addressed to:	D. Is delivery address different from item 1? Yes If YES, enter delivery address below: No	Article Addressed to:	D. Is delivery address different from item 1? Yes
1809-06 B	in 120, and don't y addices some	1809-06 B	If YES, enter delivery address below: No
Scott Evans Beal KBG 2020 GST Gift Tru	ust	Rebecca G. Beal McClure GST Trust	
Kettleman Trust Company LTA, Trustee		104 S. Pecos Street	
104 S. Pecos Street		Midland, TX 79701	
Midland, TX 79701			
	Service Type		
	☐ Adult Signature ☐ Registered Mail™		3. Service Type ☐ Priority Mail Express® ☐ Registered Mail™
	☐ Adent Signature Restricted Delivery ☐ Registered Mail Restricted Delivery ☐ Delivery		☐ Addit Signature Restricted Delivery ☐ Registered Mail Restricted Delivery
9590 9402 8686 3310 9391 36	☐ Certified Mail Restricted Delivery ☐ Signature Confirmation™	9590 9402 8686 3310 9391 67	☐ Certified Mall Restricted Delivery ☐ Signature Confirmation™
2. Article Number (Transfer from service label)	☐ Collect on Delivery ☐ Signature Confirmation ☐ Collect on Delivery Restricted Delivery ☐ Restricted Delivery	2 Article Number (Transfer from consists to to 1)	☐ Collect on Delivery ☐ Signature Confirmation ☐ Collect on Delivery Restricted Delivery ☐ Restricted Delivery
9589 0710 5270 0949 983	L 14 lall Restricted Delivery	9589 0710 5270 0949 9836	1 45 Iall Restricted Delivery
130 1 81 28 62 1	(Voce 1040)		(over \$500)
PS Form 3811, July 2020 PSN 7530-02-000-9053	Domestic Return Receipt	PS Form 3811, July 2020 PSN 7530-02-000-9053	
			Domestic Return Receipt
			Domestic Heturn Heceipt
SENDED COMPLETE THIS SECTION	COMPLETE THIS SECTION ON DELIVERY		
BENDER: COMPLETE THIS SECTION	COMPLETE THIS SECTION ON DELIVERY	SENDER: COMPLETE THIS SECTION	COMPLETE THIS SECTION ON DELIVERY
Complete items 1, 2, and 3.	A. Signature	SENDER: COMPLETE THIS SECTION Complete items 1, 2, and 3.	COMPLETE THIS SECTION ON DELIVERY A. Signature
Complete items 1, 2, and 3. Print your name and address on the reverse	A. Signature Agent	SENDER: COMPLETE THIS SECTION Complete items 1, 2, and 3. Print your name and address on the reverse	COMPLETE THIS SECTION ON DELIVERY A. Signature A Agent
Complete items 1, 2, and 3. Print your name and address on the reverse so that we can return the card to you.	A. Signature X Agent Addressee	SENDER: COMPLETE THIS SECTION Complete items 1, 2, and 3. Print your name and address on the reverse so that we can return the card to you.	A. Signature X Addressee
Complete items 1, 2, and 3. Print your name and address on the reverse so that we can return the card to you. Attach this card to the back of the mailpiece,	A. Signature X	SENDER: COMPLETE THIS SECTION Complete items 1, 2, and 3. Print your name and address on the reverse so that we can return the card to you. Attach this card to the back of the mailpiece,	A. Signature A. Signature A. Signature Addressee D. Received by (Printed Name) C. Date of Delivery
 Complete items 1, 2, and 3. Print your name and address on the reverse so that we can return the card to you. Attach this card to the back of the mailpiece, or on the front if space permits. 	A. Signature X Agent Addressee B. Received by (Printed Name) C. Date of Delivery D. Is delivery address different from item 12 Yes	SENDER: COMPLETE THIS SECTION Complete items 1, 2, and 3. Print your name and address on the reverse so that we can return the card to you.	COMPLETE THIS SECTION ON DELIVERY A. Signature Agent Addressee B. Received by (Printed Name) C. Date of Delivery A Value S. C. S.
Complete items 1, 2, and 3. Print your name and address on the reverse so that we can return the card to you. Attach this card to the back of the mailpiece, or on the front if space permits. Article Addressed to:	A. Signature X Agent Addressee B. Received by (Printed Name) C. Date of Delivery C. Date of Delivery	SENDER: COMPLETE THIS SECTION Complete items 1, 2, and 3. Print your name and address on the reverse so that we can return the card to you. Attach this card to the back of the mailpiece, or on the front if space permits.	A. Signature A. Signature A. Signature Addressee B. Received by (Printed Name) C. Date of Delivery C. Date of Delivery D. Is delivery address different from item 1? Yes
Complete items 1, 2, and 3. Print your name and address on the reverse so that we can return the card to you. Attach this card to the back of the mailpiece, or on the front if space permits. Article Addressed to: 1809-06 B	A. Signature X Agent Addressee B. Beceived by (Printed Name) C. Date of Delivery	SENDER: COMPLETE THIS SECTION Complete items 1, 2, and 3. Print your name and address on the reverse so that we can return the card to you. Attach this card to the back of the mailpiece, or on the front if space permits. 1. Article Addressed to: 1809-06 B The Michael Adams Beal GST Gift Trust	A. Signature A. Signature A. Signature Addressee B. Seceived by (Printed Name) C. Date of Delivery A. Signature Addressee D. Seceived by (Printed Name) D. Is delivery address different from item 12 Vas
Complete items 1, 2, and 3. Print your name and address on the reverse so that we can return the card to you. Attach this card to the back of the mailpiece, or on the front if space permits. Article Addressed to: 1809-06 B Kelly Beal Family Trust fbo Leigh Beal	A. Signature X Agent Addressee B. Beceived by (Printed Name) C. Date of Delivery	SENDER: COMPLETE THIS SECTION Complete items 1, 2, and 3. Print your name and address on the reverse so that we can return the card to you. Attach this card to the back of the mailpiece, or on the front if space permits. Article Addressed to: 1809-06 B The Michael Adams Beal GST Gift Trust 104 S. Pecos Street	A. Signature A. Signature A. Signature Addressee B. Received by (Printed Name) C. Date of Delivery C. Date of Delivery D. Is delivery address different from item 1? Yes
Complete items 1, 2, and 3. Print your name and address on the reverse so that we can return the card to you. Attach this card to the back of the mailpiece, or on the front if space permits. Article Addressed to: 1809-06 B Kelly Beal Family Trust fbo Leigh Beal 104 S. Pecos Street	A. Signature X Agent Addressee B. Beceived by (Printed Name) C. Date of Delivery	SENDER: COMPLETE THIS SECTION Complete items 1, 2, and 3. Print your name and address on the reverse so that we can return the card to you. Attach this card to the back of the mailpiece, or on the front if space permits. 1. Article Addressed to: 1809-06 B The Michael Adams Beal GST Gift Trust	A. Signature A. Signature A. Signature Addressee B. Received by (Printed Name) C. Date of Delivery C. Date of Delivery D. Is delivery address different from item 1? Yes
Complete items 1, 2, and 3. Print your name and address on the reverse so that we can return the card to you. Attach this card to the back of the mailpiece, or on the front if space permits. Article Addressed to: 1809-06 B Kelly Beal Family Trust fbo Leigh Beal	A. Signature X Agent Addressee B. Beceived by (Printed Name) C. Date of Delivery	SENDER: COMPLETE THIS SECTION Complete items 1, 2, and 3. Print your name and address on the reverse so that we can return the card to you. Attach this card to the back of the mailpiece, or on the front if space permits. Article Addressed to: 1809-06 B The Michael Adams Beal GST Gift Trust 104 S. Pecos Street	A. Signature A. Signature A. Signature Addressee B. Received by (Printed Name) C. Date of Delivery C. Date of Delivery D. Is delivery address different from item 1? Yes
Complete items 1, 2, and 3. Print your name and address on the reverse so that we can return the card to you. Attach this card to the back of the mailpiece, or on the front if space permits. Article Addressed to: 1809-06 B Kelly Beal Family Trust fbo Leigh Beal 104 S. Pecos Street	A. Signature X Agent Addressee B. Received by (Printed Jame) D. Is delivery address different from item 1? Yes If YES, enter delivery address below: No	SENDER: COMPLETE THIS SECTION Complete items 1, 2, and 3. Print your name and address on the reverse so that we can return the card to you. Attach this card to the back of the mailpiece, or on the front if space permits. Article Addressed to: 1809-06 B The Michael Adams Beal GST Gift Trust 104 S. Pecos Street	A. Signature A. Signature A. Signature Addressee B. Received by (Printed Name) C. Date of Delivery C. Date of Delivery D. Is delivery address different from item 1? Yes
Complete items 1, 2, and 3. Print your name and address on the reverse so that we can return the card to you. Attach this card to the back of the mailpiece, or on the front if space permits. Article Addressed to: 1809-06 B Kelly Beal Family Trust fbo Leigh Beal 104 S. Pecos Street	A. Signature X B. Received by (Printed Name) D. Is delivery address different from item 1? Priority Mail Express Service Type Priority Mail Express Priority Mail Express Priority Mail Express Priority Mail Express	SENDER: COMPLETE THIS SECTION Complete items 1, 2, and 3. Print your name and address on the reverse so that we can return the card to you. Attach this card to the back of the mailpiece, or on the front if space permits. Article Addressed to: 1809-06 B The Michael Adams Beal GST Gift Trust 104 S. Pecos Street	A. Signature A. Signature A. Signature Addressee B. Received by (Printed Name) C. Date of Delivery A Ua L C. Date of Delivery
Complete items 1, 2, and 3. Print your name and address on the reverse so that we can return the card to you. Attach this card to the back of the mailpiece, or on the front if space permits. Article Addressed to: 1809-06 B Kelly Beal Family Trust fbo Leigh Beal 104 S. Pecos Street	A. Signature X Agent Addressee Addressee Addressee B. Beceived by (Printed Name) C. Date of Delivery Service C. Date of Delivery Addressee C. Date of Delivery Service Yes If YES, enter delivery address below: No No No No No Registered Mail Express® Registered Mail Restricted Registered Registe	SENDER: COMPLETE THIS SECTION Complete items 1, 2, and 3. Print your name and address on the reverse so that we can return the card to you. Attach this card to the back of the mailpiece, or on the front if space permits. 1. Article Addressed to: 1809-06 B The Michael Adams Beal GST Gift Trust 104 S. Pecos Street Midland, TX 79701	A. Signature A. Signature Addressee B. Received by (Printed Name) D. Is delivery address different from item 1? Yes If YES, enter delivery address below: No 3. Service Type Adjut Signature Priority Mail Express® Registered Mail M. Registered
Complete items 1, 2, and 3. Print your name and address on the reverse so that we can return the card to you. Attach this card to the back of the mailpiece, or on the front if space permits. Article Addressed to: 1809-06 B Kelly Beal Family Trust fbo Leigh Beal 104 S. Pecos Street Midland, TX 79701	A. Signature X B. Beceived by (Printed Name) D. Is delivery address different from item 1? Yes If YES, enter delivery address below: No Priority Mail Express® Registered Mail Mail Restricted Delivery Certified Mail® Certified Mail® Signature Confirmative TM Signature CM Signat	SENDER: COMPLETE THIS SECTION Complete items 1, 2, and 3. Print your name and address on the reverse so that we can return the card to you. Attach this card to the back of the mailpiece, or on the front if space permits. 1. Article Addressed to: 1809-06 B The Michael Adams Beal GST Gift Trust 104 S. Pecos Street Midland, TX 79701	COMPLETE THIS SECTION ON DELIVERY A. Signature A. Signature Addressee B. Received by (Printed Name) C. Date of Delivery C. Date of Delivery Certified Mali® Priority Mall Express® Registered Mail Restricted Priority Mall Express® Registered Mail Restricted Priority Mall Express® Registered Mail Restricted Registered Mail Restricted
Complete items 1, 2, and 3. Print your name and address on the reverse so that we can return the card to you. Attach this card to the back of the mailpiece, or on the front if space permits. Article Addressed to: 1809-06 B Kelly Beal Family Trust fbo Leigh Beal 104 S. Pecos Street Midland, TX 79701	A. Signature X Agent Addressee Add	SENDER: COMPLETE THIS SECTION Complete items 1, 2, and 3. Print your name and address on the reverse so that we can return the card to you. Attach this card to the back of the mailpiece, or on the front if space permits. 1. Article Addressed to: 1809-06 B The Michael Adams Beal GST Gift Trust 104 S. Pecos Street Midland, TX 79701	A. Signature X. Low
Complete items 1, 2, and 3. Print your name and address on the reverse so that we can return the card to you. Attach this card to the back of the mailpiece, or on the front if space permits. Article Addressed to: 1809-06 B Kelly Beal Family Trust fbo Leigh Beal 104 S. Pecos Street Midland, TX 79701	A. Signature X Agent Addressee Addressee Addressee Addressee Addressee Addressee Addressee Addressee C. Date of Delivery Friority Mail Express® Registered Mail Express® Registered Mail Restricted Delivery Certified Mail® Certified Mail® Certified Mail® Collect on Delivery	SENDER: COMPLETE THIS SECTION Complete items 1, 2, and 3. Print your name and address on the reverse so that we can return the card to you. Attach this card to the back of the mailpiece, or on the front if space permits. 1. Article Addressed to: 1809-06 B The Michael Addressed to: 104 S. Pecos Street Midland, TX 79701	A. Signature X
Complete items 1, 2, and 3. Print your name and address on the reverse so that we can return the card to you. Attach this card to the back of the mailpiece, or on the front if space permits. Article Addressed to: 1809-06 B Kelly Beal Family Trust fbo Leigh Beal 104 S. Pecos Street Midland, TX 79701 9590 9402 8686 3310 9422 11 Article Number (Transfer from service label) 9589 0710 5270 0949 9827	A. Signature X Agent Addressee Addressee Addressee Addressee Addressee Addressee Addressee Addressee C. Date of Delivery Friority Mail Express® Registered Mail Express® Registered Mail Restricted Delivery Certified Mail® Certified Mail® Certified Mail® Collect on Delivery	SENDER: COMPLETE THIS SECTION Complete items 1, 2, and 3. Print your name and address on the reverse so that we can return the card to you. Attach this card to the back of the mailpiece, or on the front if space permits. 1. Article Addressed to: 1809-06 B The Michael Adams Beal GST Gift Trust 104 S. Pecos Street Midland, TX 79701	A. Signature X
Complete items 1, 2, and 3. Print your name and address on the reverse so that we can return the card to you. Attach this card to the back of the mailpiece, or on the front if space permits. Article Addressed to: 1809-06 B Kelly Beal Family Trust fbo Leigh Beal 104 S. Pecos Street Midland, TX 79701 9590 9402 8686 3310 9422 11 Article Number (Transfer from service label) 9589 0710 5270 0949 9827	A. Signature X B. Beceived by (Printed Name) D. Is delivery address different from item 1? Yes If YES, enter delivery address below: No Service Type Adult Signature Adult Signature Restricted Delivery Certified Mail® Certified Mail® Certified Mail Restricted Delivery Collect on Delivery Collect on Delivery Collect on Delivery Restricted Delivery Signature Confirmation Restricted Delivery Signature Confirmation Restricted Delivery Restricted Delivery Signature Confirmation Restricted Delivery III Restricted Delivery III Restricted Delivery Restricted Delivery Adult Signature Confirmation Restricted Delivery III Restricted Delivery	SENDER: COMPLETE THIS SECTION Complete items 1, 2, and 3. Print your name and address on the reverse so that we can return the card to you. Attach this card to the back of the mailpiece, or on the front if space permits. 1. Article Addressed to: 1809-06 B The Michael Adams Beal GST Gift Trust 104 S. Pecos Street Midland, TX 79701 9590 9402 8686 3310 9433 62 2. Article Number (Transfer from service label) 9589 0710 5270 0949 9837	A. Signature X
Complete items 1, 2, and 3. Print your name and address on the reverse so that we can return the card to you. Attach this card to the back of the mailpiece, or on the front if space permits. Article Addressed to: 1809-06 B Kelly Beal Family Trust fbo Leigh Beal 104 S. Pecos Street Midland, TX 79701	A. Signature X Agent Addressee Addressee Addressee Addressee Addressee Addressee Addressee Addressee C. Date of Delivery Friority Mail Express® Registered Mail Express® Registered Mail Restricted Delivery Certified Mail® Certified Mail® Certified Mail® Collect on Delivery	SENDER: COMPLETE THIS SECTION Complete items 1, 2, and 3. Print your name and address on the reverse so that we can return the card to you. Attach this card to the back of the mailpiece, or on the front if space permits. 1. Article Addressed to: 1809-06 B The Michael Addressed to: 104 S. Pecos Street Midland, TX 79701	A. Signature X

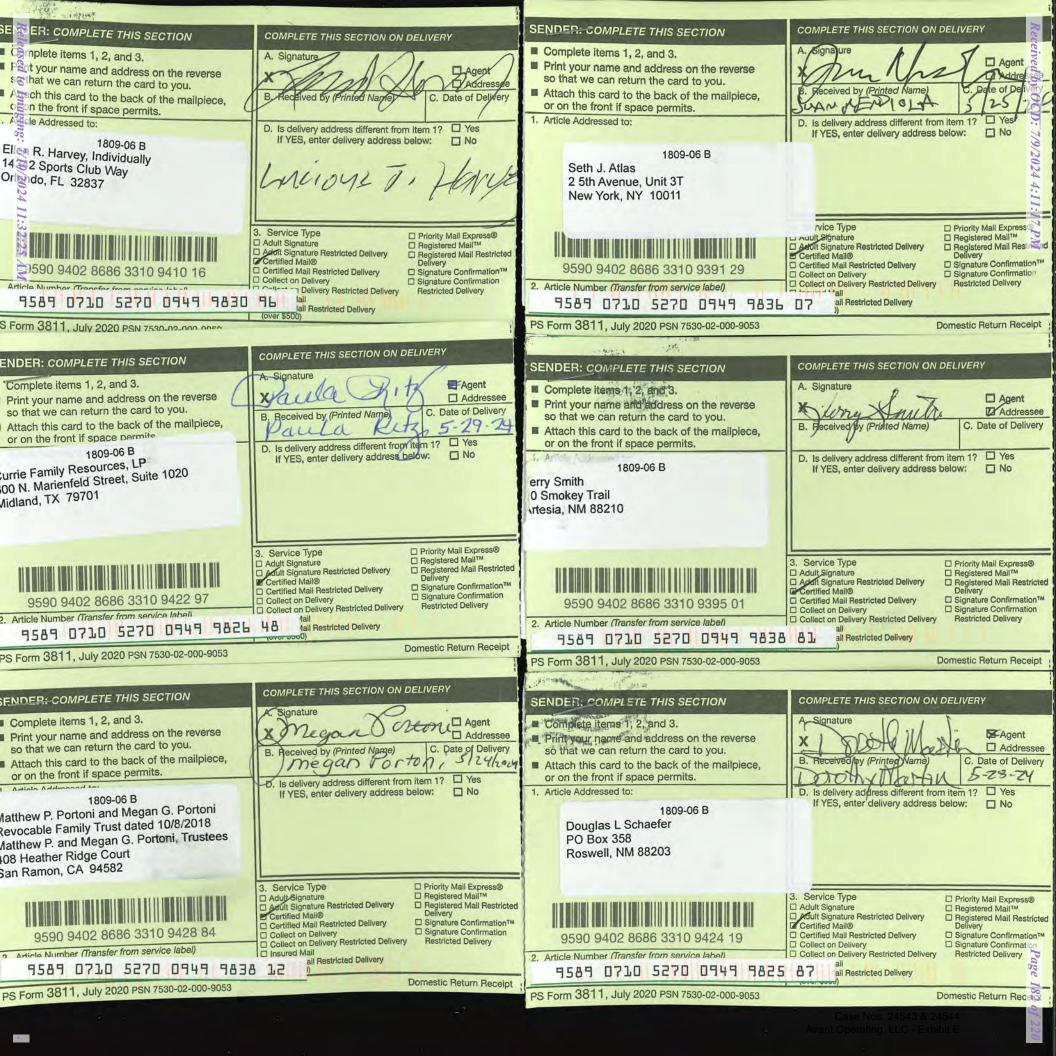




EDER: COMPLETE THIS SECTION	COMPLETE THIS SECTION ON DEL!VERY	SENDER: COMPLETE THIS SECTION	A. Signature
mplete items 1, 2, and 3. That your name and address on the reverse that we can return the card to you. That has card to the back of the mailpiece, on the front if space permits.	A. Signature X	 Complete items 1, 2, and 3. Print your name and address on the reverse so that we can return the card to you. Attach this card to the back of the mailpiece, or on the front if space permits. 	B. Received by (ArInted Name) Agent Address: C. Date of Delivery
1809-06 B Tynard Chris Hinojosa, Jr. KBG 2020 GST Settleman Trust Company LTA, Trustee 104 S. Pecos Street Midland, TX 79701	D. Is delivery address different from item 1?	1809-06 B Connie Jean Phillips Jackson 105 Sylvester Dr. Elkins, WV 26241	D. Is delivery address different from item 1? Yes If YES, enter delivery address below: No 19/2024 4:11:
9590 9402 8686 3310 9412 21 Article Number (Transfer from service label) 9589 0710 5270 0949 9832	(0.00000)	9590 9402 8686 3310 9422 73 2. Article Number (Transfer from service label) 9589 0710 5270 0949 9826	3. Service Type □ Adult Signature □ Adult Signature Restricted Delivery □ Certified Mail® □ Certified Mail® □ Certified Mail Restricted Delivery □ Collect on Delivery Restricted Delivery □ Insured Mail 1 all Restricted Delivery □ Domestic Return Receipt
S Form 3811, July 2020 PSN 7530-02-000-9053	Domestic Return Receipt	PS Form 3811. July 2020 PSN 7530-02-000-9053	Domestic Return Receipt
Complete items 1, 2, and 3. Print your name and address on the reverse so that we can return the card to you. Attach this card to the back of the mallpiece, or on the front if space permits. Addressed to: 1809-06 B Patricia A. Shea Ryan 39 Colonial Drive Manhasset, NY 11030	D. Is delivery address different from Item 1? Yes If YES, enter delivery address below:	SENDER: COMPLETE THIS SECTION Complete items 1, 2, and 3. Print your name and address on the reverse so that we can return the card to you. Attach this card to the back of the mailpiece, or on the front if space permits. 1. Office Addressed to 1809-06 B Ashley Beal LaFevers 104 S. Pecos Street Midland, TX 79701	A. Signature X. Addressee B. Received by (Pancer Name) D. Is delivery address different from item 1? Yes If YES, enter delivery address below:
9590 9402 8686 3310 9429 69	3. Service Type □ Adult Signature □ Adult Signature Restricted Delivery □ Certified Mail® □ Collect on Delivery □ Delivery Restricted Delivery □ all Restricted Delivery (over \$500) □ Priority Mail Express® □ Registered Mail™ □ Signature Confirmation™ □ Signature Confirmation □ Restricted Delivery	9590 9402 8686 3310 9413 99	3. Service Type □ Adult Signature □ Adult Signature Restricted Delivery □ Certified Mail Restricted Delivery □ Collect on Delivery Restricted Delivery □ Lail sall Restricted Delivery lail setricted Delivery setricted Delivery lail setricted Delivery setricted
Form 3811, July 2020 PSN 7530-02-000-9053	Domestic Return Receipt	PS Form 3811, July 2020 PSN 7530-02-000-9053	Domestic Return Receipt
Complete items 1, 2, and 3. Print your name and address on the reverse so that we can return the card to you. Attach this card to the back of the mailpiece, or on the front if space permits. Article Addressed to: 1809-06 B Phyllis Mack, Trustee 1901 Madison Avenue, Unit 521 New York, NY 10035	A. Signature A. Signature A. Signature A. Signature Addressee B. Received by (Printed Name) C. Date of Delivery S. J.	SENDER: COMPLETE THIS SECTION Complete items 1, 2, and 3. Print your name and address on the reverse so that we can return the card to you. Attach this card to the back of the mailpiece, or on the front if space permits. 1. Article Addressed to: 1809-06 B The Ashley Carruth Beal GST Gift Trust 104 S. Pecos Street Midland, TX 79701	A. Signature X
9590 9402 8686 3310 9391 81	Hestricted Delivery	9590 9402 8686 3310 9427 23 2. Article Number Transfer from service John 9838	3. Service Type ☐ Adult Signature ☐ Adult Signature Restricted Delivery ☐ Certified Mail® ☐ Certified Mail Restricted Delivery ☐ Collect on Delivery ☐ Collect on Delivery ☐ Bail Restricted Delivery ☐ Bail Restricted Delivery ☐ Collect On Delivery ☐ Collect On Delivery ☐ Collect On Delivery ☐ Collect On Delivery ☐ Bail Restricted Delivery ☐ Collect On Delivery ☐ Collect
Form 3811, July 2020 PSN 7530-02-000-9053	(over \$500) Domestic Return Receipt	PS Form 3811, July 2020 PSN 7530-02-000-9053	Domestic Return Receipt
	,		THE COLOR



SEDER: COMPLETE THIS SECTION	COMPLETE THIS SECTION ON DELIVERY	SENDER: COMPLETE THIS SECTION	COMPLETE THIS SECTION ON DELIVERY
 Somplete items 1, 2, and 3. Print your name and address on the reverse 	A. Signature	Gempiete items 1, 2, and 3.	A. Signature
that we can return the card to you.	B. Received by (Printed Name) C. Date of Delivery	Print your name and address on the reverse so that we can return the card to you.	X teg lunge DAddres
attach this card to the back of the mailpiece, or on the front if space permits.	B. Received by (Printed Name) C. Date of Delvery	Attach this card to the back of the mailpiece, or on the front if space permits.	B. Received by (Printed Name) C. Date of Delivery
1809-06 B	D. Is delivery address different from item 1? Yes If YES, enter delivery address below: No	1 Article Addressed to:	D. Is delivery address different from item 1? Yes
Etward D. Klau 6t25 Warner Drive	and the state of t	1809-06 B Peggy Runyan	If YES, enter delivery address below: No 19
L Angeles, CA 90048		1289 W. Valley Road	024
024		West Branch, MI 48661	4:1
11:			
	3. Service Type □ Adult Signature □ Idult Signature Restricted Delivery □ Registered Mail™ □ Registered Mail Restricted	HARMA INC. AND ADDRESS OF THE PARTY OF THE P	3. Service Type □ Priority Mail Express: P Registered Mail™ □ Registered Mail™ □ Registered Mail Resimed
9590 9402 8686 3310 9424 33	☐ Certified Mail® Delivery ☐ Certified Mail Restricted Delivery ☐ Signature Confirmation™		□ Admit Signature Restricted Delivery □ Certified Mail® □ Certified Mail Restricted Delivery □ Signature Confirmation™
2 Article Number (Transfer from service label)	☐ Collect on Delivery ☐ Signature Confirmation ☐ Collect on Delivery Restricted Delivery Restricted Delivery	2. Article Number (Transfer from apprise Jabal)	☐ Collect on Delivery ☐ Signature Confirmation ☐ Collect on Delivery Restricted Delivery ☐ Restricted Delivery
9589 0710 5270 0949 982	Discret Mail Discrete Delivery Discrete Delivery	Dese	Mail fail Restricted Delivery
PS Form 3811, July 2020 PSN 7530-02-000-9053	Domestic Return Receipt	PS Form 3811, July 2020 PSN 7530-02-000-9053	Domestic Return Receipt
		. Jen V. Committee	
SENDER: COMPLETE THIS SECTION	COMPLETE THIS SECTION ON DELIVERY	SENDER: COMPLETE THIS SECTION	COMPLETE THIS SECTION ON DELIVERY
Complete items 1, 2, and 3. Print your name and address on the reverse	A. Signature	Complete items 1, 2, and 3. Print your name and address on the reverse	A. Signature
so that we can return the card to you.	X ☐ Addressee B. Received by (Printed Name) C. Date of Delivery	so that we can return the card to you.	B. Received by (Printed Name) C. Date of Delivery
Attach this card to the back of the mailpiece, or on the front if space permits.	B. Hoddred by P. Milee Harry	Attach this card to the back of the mailpiece, or on the front if space permits.	
1. Article Addressed to:	D. Is delivery address different from item 1? ☐ Yes If YES, enter delivery address below: ☐ No	Article Addressed to: 1809-06 B	D. Is delivery address different from item 1? ☐ Yes If YES, enter delivery address below: ☐ No
1809-06 B Estate of Gerald Phillips, Deceased	-	Estate of Gerald Phillips, Deceased	
Jerry Kent Phillips		Connie Jean Jackson 105 Sylvester Dr.	
903 Cauthen Ln. Alamogordo, NM 88130		Elkins, WV 26241	
Alamogora	12 Conjec Tipo		3. Service Type □ Priority Mall Express®
	3. Service Type		☐ Adult Signature ☐ Registered Mail™ ☐ Registered Mail™ ☐ Registered Mail Restricted ☐ Registered Mail Restricted
9590 9402 8686 3310 9417 40	☐ Certified Mail® Delivery ☐ Certified Mail Restricted Delivery ☐ Signature Confirmation™	9590 9402 8686 3310 9417 33	☐ Certified Mail® Delivery ☐ Certified Mail Restricted Delivery ☐ Signature Confirmation™
Article Number (Transfer from service label)	☐ Collect on Delivery ☐ Signature Confirmation ☐ Collect on Delivery Restricted Delivery ☐ Restricted Delivery	2 Article Number (Transfer from service label)	☐ Collect on Delivery ☐ Signature Confirmation ☐ Collect on Delivery Restricted Delivery ☐ Restricted Delivery
9589 0710 5270 0949 9830	72 Iail Restricted Delivery	9589 0710 5270 0949 9830	all Restricted Delivery
PS Form 3811, July 2020 PSN 7530-02-000-9053	Domestic Return Receipt	PS Form 3811, July 2020 PSN 7530-02-000-9053	Domestic Return Receipt
NDER: COMPLETE THIS SECTION	COMPLETE THIS SECTION ON DELIVERY	SENDER: COMPLETE THIS SECTION	COMPLETE THIS SECTION ON DELIVERY A. Signature
Complete items 1, 2, and 3. Print your name and address on the reverse	A. Signature X About The graft And Addresses	Complete items 1, 2, and 3. Print your name and address on the reverse	Agent
so that we can return the card to you. Attach this card to the back of the mailpiece,	B. Received by (Printed Warne) O. Date of Delivery	so that we can return the card to you. Attach this card to the back of the mailpiece,	B. Received by (Printed Name) C. Date of Delivery
or on the front if space permits.	U	or on the front if space permits.	Hagen Broswell &
Article Addressed to:	D. Is delivery address different from item 1? If YES, enter delivery address below: No	1. Article Addressed to: 1809-06 B	D. Is delivery address different from item 1? Yes If YES, enter delivery address below: No
1809-06 B All-Liberty Energy Co.		Jerry Wilbanks	
c/o Norma L. Thompson 11000 Anderson Mill Road #108		PO Box 847 Jucntion, TX 76849	
Austin, Texas 78750		Sucrition, 174 voc.s	
	3. Service Type ☐ Priority Mail Express®		3. Service Type ☐ Priority Mail Express®
SU THE SUIT OF THE	□ Adult Signature □ Registered Mail™ □ Registered Mail™ □ Registered Mail Restricted □ Registered Mail Restricted □ Registered Mail Restricted □ Registered Mail Restricted		□ Adult Signature □ Adult Signature Restricted Delivery □ Registered Mail™ □ Registered Mail Restricted
590 9402 8686 3310 9422 42	☐ Certified Mail Restricted Delivery ☐ Signature Confirmation™ ☐ Signature Confirmation ☐ Signature Confirmation	9590 9402 8686 3310 9412 07	☐ Certified Mail Restricted Delivery ☐ Signature Confirmation TM
City, \$ Tumber (Transfer from service label)	Collect on Delivery Restricted Delivery Restricted Delivery	2. Article Number (Transfer from service label) 9589 0710 5270 0949 9851	□ Collect on Delivery Restricted Delivery Restricted Delivery
	lail Restricted Delivery Domestic Return Receipt	PS Form 3811, July 2020 PSN 7530-02-000-9053	18
1, July 2020 PSN 7530-02-000-9053	Domestic Return Receipt	F3 F6111 90 F1, 66.9 2020 F314 7330-02-000-9053	Domes 19
			Avant Operating LLC Exhibit E

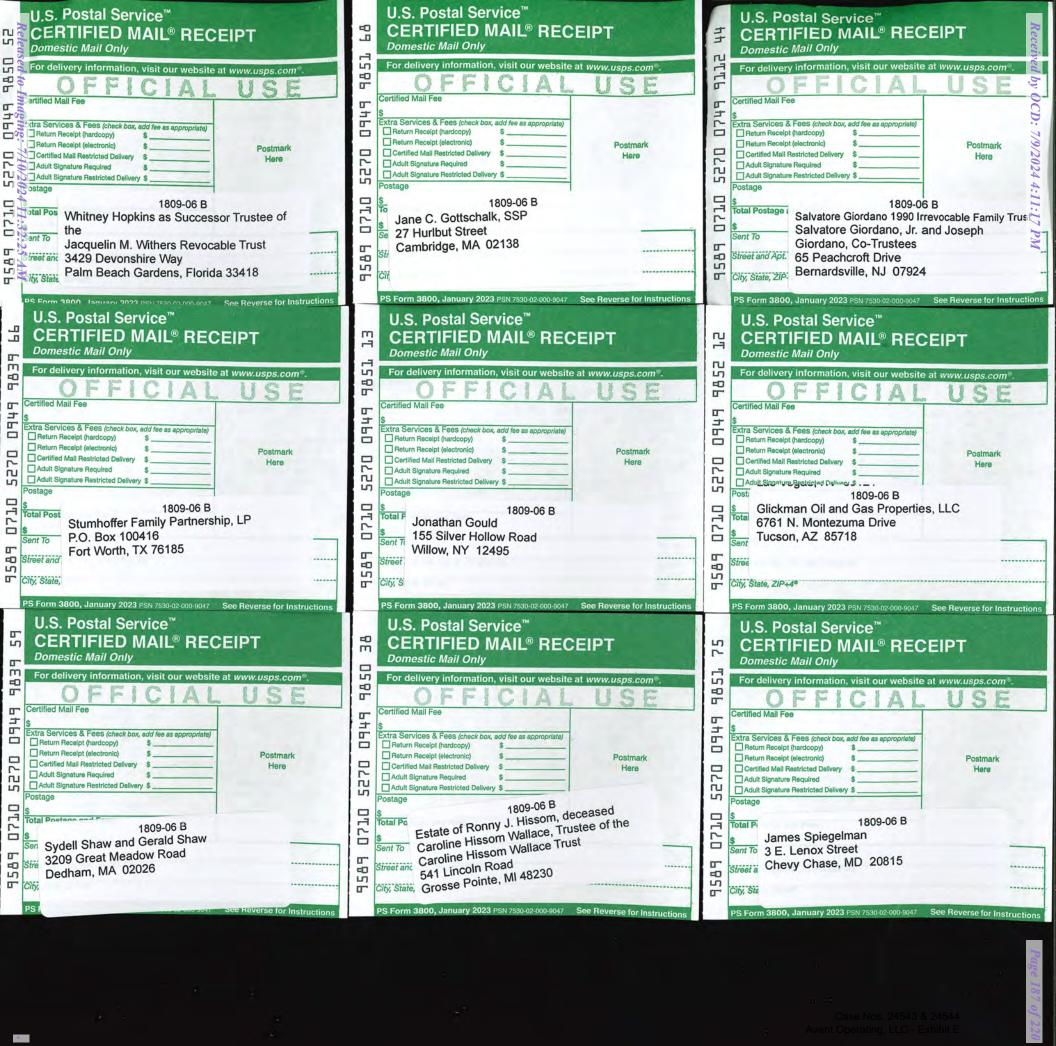


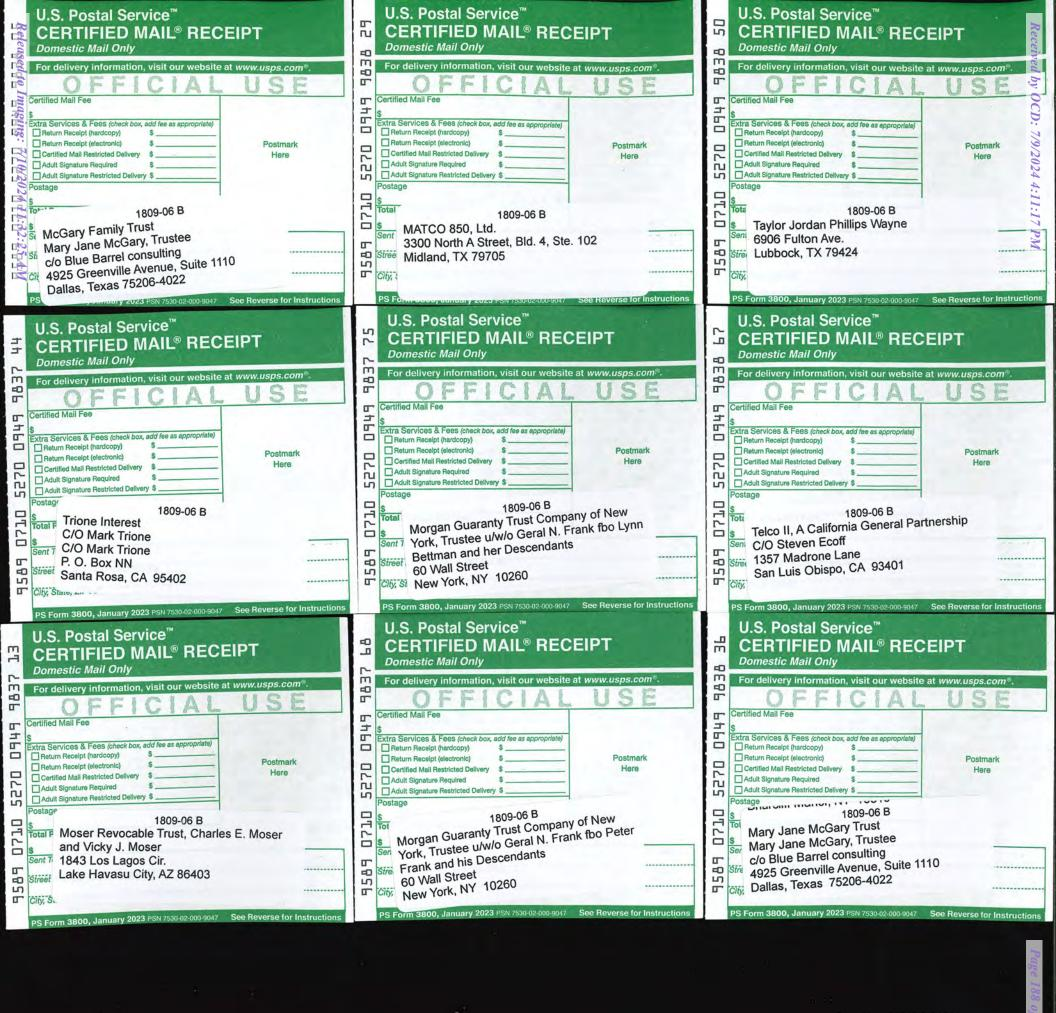
















U.S. Postal Service [™] CERTIFIED MAIL [®] RECEIPT Domestic Mail Only	U.S. Postal Service™ CERTIFIED MAIL® RECEIPT Domestic Mail Only
For delivery information, visit our website at www.usps.com*. Certified Mail Fee Extra Services & Fees (check box, add fee as appropriate) Return Receipt (hardcopy) Return Receipt (electronic) Certified Mail Restricted Delivery \$ Adult Signature Required Adult Signature Restricted Delivery \$ Postage 1809-06 B Dan Kinnard 1808 W. 4th Street Roswell, NM 88201	For delivery information, visit our website at www.usps.com? Certified Mail Fee \$ Extra Services & Fees (check box, add fee as appropriate) Return Receipt (nardcopy) Return Receipt (electronic) Certified Mail Restricted Delivery Adult Signature Required Adult Signature Restricted Delivery Postage \$ Tota 1809-06 B Kathy Spiegelman 67 Walnut Place Brookline, MA 02445
PS Form 3800, January 2023 PSN 7530-02-000-9047 U.S. Postal Service CERTIFIED MAIL® RECEIPT Domestic Mail Only For delivery information, visit our website at www.usps.com Certifled Mail Fee \$ Extra Services & Fees (check box, add fee as appropriate) Return Receipt (nardcopy) Return Receipt (electronic) Certifled Mail Restricted Delivery \$ Adult Signature Restricted Delivery \$ Postan 1809-06 B Total Dorothy Lou Martin 1407 Berrendo Rd. Sent Roswell, NM 88201 Stree City, 1 PS Form 3800, January 2023 PSN 7530-02-000-9047 See Reverse for Instructions	U.S. Postal Service CERTIFIED MAIL® RECEIPT Domestic Mail Only For delivery information, visit our website at www.usps.com®. Certified Mail Fee S Extra Services & Fees (check box, add fee as appropriate) Return Receipt (nardoopy) Return Receipt (electronic) Return Receipt (electronic) Certified Mail Restricted Delivery Adult Signature Required Adult Signature Restricted Delivery \$ Postage Total Por Sent To 9369 Langdon Court Street an Elk Grove, CA 95624
	U.S. Postal Service CERTIFIED MAIL® RECEIPT Domestic Mail Only For delivery information, visit our website at www.usps.com. Certified Mail Fee \$ Extra Services & Fees (check box, add fee as appropriate) Return Receipt (hardcopy) Return Receipt (hardcopy) Adult Signature Required Adult Signature Restricted Delivery \$ Adult Signature Restricted Delivery \$ Clifford R. Atlas 31 Melby Lane Roslyn, NY 11576

PS Form 3800, January 2023 PSN 7530-02-000-9047 See Reverse for Instructions

Certified Mail Fee \$ Extra Services & Fees (check box, add fee as appropriate) Return Receipt (hardcopy) Return Receipt (hardcopy) Return Receipt (electronic) Certified Mail Restricted Delivery Adult Signature Required Adult Signature Restricted Delivery \$ Postage Total Posta Trust B u/w/o Julie S. Herkenhoff, deceased PO Box 1217 Sireet and A Albuquerque, NM 87103	92	U.S. Postal Service™ CERTIFIED MAIL® RECEIPT Domestic Mail Only	
SExtra Services & Fees (check box, add fee as appropriate) Return Receipt (hardcopy)	F773	For delivery information, visit our website at www.usps.com®.	
Street and A Albuquerque, NM 87103	PPO 075	\$ Extra Services & Fees (check box, add fee as appropriate) Return Receipt (Inardcopy) Return Receipt (electronic) Certified Mall Restricted Delivery \$ Adult Signature Required Adult Signature Restricted Delivery \$	
	89	Trust B u/w/o Julie S. Herkenhoff, deceased PO Box 1217 Street and A Albuquerque, NM 87103	-



CERTIFIED MAIL®

9589 0710 5270 0949 9773 78







RETURN TO VACA UNABLE TO RETURN TO

SENDER	
NT	8840
FORWARD	PQ2
SENDER	数 数
	LOK.

SENDER: COMPLETE THIS SECTION	COMPLETE THIS SECTION ON DELIVERY
 Complete items 1, 2, and 3. Print your name and address on the reverse so that we can return the card to you. Attach this card to the back of the mailpiece, or on the front if space permits. 	A. Signature X
1. Article Addressed to: 1809-06 B and W Trust B u/w/o Julie S. Herkenhoff, deceased PO Box 1217 Albuquerque, NM 87103	D. Is delivery address different from item 1? ☐ Yes If YES, enter delivery address below: ☐ No
9590 9402 8686 3310 9435 60 2. Article Number (Transfer from service label) 9589 0710 5270 0949 9773	3. Service Type □ Adult Signature □ Adult Signature Restricted Delivery □ Certified Mail® □ Collect on Delivery □ Signature Confirmation Restricted Delivery 7

7/17	U.S. Postal Service™ CERTIFIED MAIL® REC Domestic Mail Only	EIPT
1926	For delivery information, visit our website	at www.usps.com®.
47	OFFICIAL	USE
5270 0949	Certified Mail Fee \$ Extra Services & Fees (check box, add fee as appropriate) Return Receipt (hardcopy) Return Receipt (electronic) Certified Mail Restricted Delivery Adult Signature Restricted Delivery Postage	Postmark Here
밁	\$ Total 1809-06 B an	d W
9589 0710	Casey Trust Street Annette I. Casey, Trustee 4010 Dunkirk St. Midland, Texas 79707	
-	PS Form 3800, January 2023 PSN 7530-02-000-9047	See Reverse for Instructions







First-Class - IMI

05/21/2024

S

RETURN NOT DELIVERAL BLBANU

FET F

NIXIE

Casey Trust
Annette I. Casey, Trustee
4010 Dunkirk St.
Midland, Texas 79707

1809-06 B and W

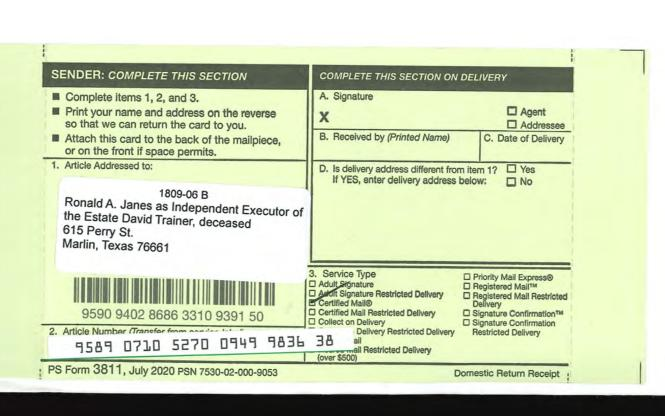
RETURN TO SENDER NOT at this address

If YES, enter delivery address below: No 1809-06 B and W Casey Trust Annette I. Casey, Trustee 4010 Dunkirk St. Midland, Texas 79707 3. Service Type Addit Signature Addit Signature Registered Mail Restricted Delivery Certified Mail® Certified Mail® Restricted Delivery Collect on Delivery Signature S	ENDER: COMPLETE THIS SECTION	COMPLETE THIS SECTION ON	DELIVERY
D. Is delivery address different from item 1? Yes If YES, enter delivery address below: No 1809-06 B and W Casey Trust Annette I. Casey, Trustee 4010 Dunkirk St. Midland, Texas 79707 3. Service Type Addit Signature Addit Signature Restricted Delivery 9590 9402 8686 3310 9497 22 Acticle Number (Transfer from service label) D. Is delivery address different from item 1? Yes If YES, enter delivery address below: No Priority Mail Express® Registered Mail Restricted Delivery Signature Confirmation™ Signature Restricted Delivery Insured Mail	Print your name and address on the reverse so that we can return the card to you. Attach this card to the back of the mailpiece,	x	☐ Addressee
Advit Signature Advit Signature Registered Mail™ Registered Mail Restricted Delivery Certified Mail® Certified Mail® Cellect on Delivery Collect on Delivery	. Article Addressed to: 1809-06 B and W Casey Trust Annette I. Casey, Trustee 4010 Dunkirk St.		ii iioiii i i
	9590 9402 8686 3310 9497 22 Article Number (Transfer from service label)	□ Adult Signature □ Adult Signature Restricted Delivery □ Certified Mall® □ Certified Mall Restricted Delivery □ Collect on Delivery □ Collect on Delivery Restricted Delivery	□ Registered Mail™ □ Registered Mail Restricted □ Delivery □ Signature Confirmation™ □ Signati

b 38	U.S. Postal Service [™] CERTIFIED MAIL® RECEIPT Domestic Mail Only	
83	For delivery information, visit our website at www.usps.com®.	8
98	OFFICIAL USE	
6460	Certified Mail Fee \$ Extra Services & Fees (check box, add fee as appropriate) Return Receipt (hardcopy) Return Receipt (electronic) Postmark	
5270	Certified Mail Restricted Delivery \$ Here Adult Signature Required \$ Adult Signature Restricted Delivery \$	
9589 0710	Postage 1809-06 B Total Ronald A. Janes as Independent Executor of the Estate David Trainer, deceased 615 Perry St. Marlin, Texas 76661	
1	PS Form 3800, January 2023 PSN 7530-02-000-9047 See Reverse for Instruction	ns











1809-06 B Ronald A. Janes as Independent Executor of the Estate David Trainer, deceased 615 Perry St. Marlin, Texas 76661

4 63	U.S. Postal Service [™] CERTIFIED MAIL [®] REC Comestic Mail Only	EIPT
m	For delivery information, visit our website	at www.usps.com®.
98	OFFICIAL	USE
9589 0710 5270 0949	Certified Mail Fee \$ Extra Services & Fees (check box, add fee as appropriate) Return Receipt (hardcopy)	
	PS Form 3800, January 2023 PSN 7530-02-000-9047	See Reverse for instructions



9589 0710 5270 0949 9834 61





1809-06 B Trust #0417-02-03-04 First City, Texas - Midland fka First City National Bank, Trustee for Trust #0417-02-03-04 500 West Texas Avenue Midland, TX 79701 COMPLETE THIS SECTION ON DELIVERY ☐ Agent ☐ Addressee C. Date of Delivery If YES, enter delivery address below: No

SENDER: COMPLETE THIS SECTION

- Complete items 1, 2, and 3.
- Print your name and address on the reverse so that we can return the card to you.
- Attach this card to the back of the mailpiece, or on the front if space permits.
- 1. Article Addressed to:

1809-06 B

Trust #0417-02-03-04 First City, Texas - Midland fka First City National Bank, Trustee for Trust #0417-02-03-04 500 West Texas Avenue

Midland, TX 79701

9590 9402 8686 3310 9405 07

2. Article Number (Transfer from service label)

PS Form 3811, July 2020 PSN 7530-02-000-9053

9589 0710 5270 0949 9834 61

☐ Certified Mail Restricted Delivery ☐ Collect on Delivery Restricted Delivery ail Restricted Delivery

☐ Adult Signature
☐ adult Signature Restricted Delivery
☐ Certified Mail®

Service Type

Collect on Delivery

B. Received by (Printed Name)

A. Signature

☐ Priority Mail Express® □ Registered Mail™
□ Registered Mail Restricts Delivery ☐ Signature Confirmation™

☐ Signature Confirmation Restricted Delivery

Domestic Return Rece

731 D2 1 0006/01/24

RETURN TO SENDER ATTEMPTED - NOT KNOWN UNABLE TO FORWARD

RE: SUSUESTED SEERIES



9589 0710 5270 0949 9838 74



First-Class - IMI ZIP 80202

1809-06 B Terri Jan Smith 302 W. 4th Street Hartford, AR 72938

SENDER: COMPLETE THIS SECTION	COMPLETE THIS SECTION ON DE	LIVERY
 Complete items 1, 2, and 3. Print your name and address on the reverse so that we can return the card to you. Attach this card to the back of the mailpiece, or on the front if space permits. 	A. Signature X B. Received by (Printed Name)	☐ Agent ☐ Addressee C. Date of Delivery
1809-06 B Terri Jan Smith 302 W. 4th Street Hartford, AR 72938	D. Is delivery address different from ite If YES, enter delivery address below the second secon	
	Adult Signature	Priority Mail Express® Registered Mail™ Registered Mail Restricte Delivery

	.18	104	
IXIE	731 CC :	1 0105/30/24	
NOT	RETURN TO	SENDER AS ADDRESSED	
1.13111.1.1	nn zagi, njihano	.jj.mnj.r.n.ur	

NIXIE

1 71	U.S. Postal Service [™] CERTIFIED MAIL® REC Domestic Mail Only	EIPT	
83	For delivery information, visit our website at www.usps.com®.		
6	OFFICIAL	USE	
9589 0710 5270 0949	Certified Mail Fee \$ Extra Services & Fees (check box, add fee as appropriate) Return Receipt (nardcopy) Return Receipt (electronic) Certified Mail Restricted Delivery Adult Signature Required Trustee uta dated 8/7/1990 of L Chaffin Lawrence Chaffin, Jr., Trustee 2211 Pane Road, Unit A Koloa, HI 96756 City, State, ZiP+45	Postmark Here	
	PS Form 3800, January 2023 PSN 7530-02-000-9047	See Reverse for Instruction	



9589 0710 5270 0949 9831 71





First-Class - IMI ZIP 80202

05/21/2024 034A 0081801095



M

-R-T-S-

1809-06 B Trustee uta dated 8/7/1990 of Lawrence Chaffin

Lawrence Chaffin, Jr., Trustee

05/30/24

RETURN TO SENDER
NO MAIL RECEPTACLE
UNABLE TO FORWARD
RETURN TO SENDER

իշխարկաշուրկերկիութիրուկապիսերբից

SENDER: COMPLETE THIS SECTION	COMPLETE THIS SECTION ON DELIVERY
 Complete items 1, 2, and 3. Print your name and address on the reverse so that we can return the card to you. Attach this card to the back of the mailpiece, or on the front if space permits. 	A. Signature X
1809-06 B Trustee uta dated 8/7/1990 of Lawrence Chaffin Lawrence Chaffin, Jr., Trustee 2211 Pane Road, Unit A Koloa, HI 96756	D. Is delivery address different from item 1? ☐ Yes If YES, enter delivery address below: ☐ No
9590 9402 8686 3310 9411 77 2. Article Number (Transfer from service label)	Service Type □ Adult Signature □ Adult Signature Restricted Delivery □ Certified Mail® □ Certified Mail Restricted Delivery □ Collect on Delivery □ Registered Mail Restricted Delivery □ Signature Confirmation □ Restricted Delivery □ Registered Mail Restricted Delivery □ Signature Confirmation □ Restricted Delivery
9589 0710 5270 0949 9831	ail Restricted Delivery
PS Form 3811, July 2020 PSN 7530-02-000-9053	Domestic Return Receipt



U.S. Postal Service™ CERTIFIED MAIL® RECE Domestic Mail Only	and the
For delivery information, visit our website at	USE
Certified Mail Fee \$ Extra Services & Fees (check box, add fee as appropriate) Return Receipt (hardcopy) Return Receipt (electronic) Certified Mail Restricted Delivery Adult Signature Required Adult Signature Restricted Delivery \$ Postage \$ 1809-06 B Alexander E. Fisher Trust u/w/o Dor Alexander Fisher, Trustee P. O. Box 277 Bridgewater, NJ 06752	
PS Form 3800, January 2023 PSN 7530-02-000-9047	See Reverse for Instruction



9589 0710 5270 0949 9830 34



First-Class - IMI ZIP 80202

05/21/2024 034A 0081801095

R15

JIF

1809-06 B
Alexander E. Fisher Trust u/w/o Dora Fisher
Alexander Fisher, Trustee
P. O. Box 277
Bridgewater, № 06752

01

SENDER: COMPLETE THIS SECTION	COMPLETE THIS SECTION ON I	DELIVERY
 Complete items 1, 2, and 3. Print your name and address on the reverse so that we can return the card to you. Attach this card to the back of the mailpiece, or on the front if space permits. 	A. Signature X B. Received by (Printed Name)	☐ Agent ☐ Addressee C. Date of Delivery
1 Article Addressed to: 1809-06 B Alexander E. Fisher Trust u/w/o Dora Fisher Alexander Fisher, Trustee P. O. Box 277 Bridgewater, No. 06752	D. Is delivery address different from If YES, enter delivery address to	
	3. Service Type Adult Signature Adult Signature Restricted Delivery	☐ Priority Mail Express® ☐ Registered Mail™ ☐ Registered Mail Restricte Delivery

NIXIE 061 F2 1 0005/25/24

RETURN TO SENDER
NOT DELIVERABLE AS ADDRESSED
UNABLE TO FORWARD

PS Form 3800, January 2023 PSN 7530-02-000-9047

9852

6460

0770

9589

9589 0710 5 KEY RETURN ZIP CODE™ Losos7 5



FP[©] US POSTAGE \$009.92⁹

ZIP 80202

05/21/2024 034A 0081801095

Gregory Ralph Stone Gregory Ralph Stor 4104 Summit Heig' Fairfax, VA 22030

NDER: COMPLETE THIS SECTION	COMPLETE THIS SECTION ON DELIVERY
Complete items 1, 2, and 3. Print your name and address on the reverse so that we can return the card to you. Attach this card to the back of the mailpiece, or on the front if space permits.	A. Signature X
Article Addressed to: 1809-06 B Gregory R RETURN TO SENDER 4104 Sumi Fairfax, VA	D. Is delivery address different from item 1? ☐ Yes If YES, enter delivery address below: ☐ No
KEY RETURN ZIP CODE US 887 9590 94UZ ODOU 331U 34U4 TU	3. Service Type □ Adult Signature □ Adult Signature Restricted Delivery □ Certified Mail Restricted Delivery □ Collect on Delivery □ Collect on Delivery □ Collect on Delivery Restricted Delivery □ Collect on Delivery Restricted Delivery □ Registered Mail Restricted Delivery □ Signature Confirmation Restricted Delivery □ Restricted Delivery
9589 0710 5270 0949 9852	LI 5 fail Restricted Delivery
Form 3811, July 2020 PSN 7530-02-000-9053	Domestic Return Receipt

11111111111111111111111111

	*95 06/03/24 RE	
	*95 E	
	030-RES CENDER	2
	22030-RES-IN S SENDER TO SENDER *	
-R-T-S-	22030-RES-IN RETURN TO SENDER UNCLAIMED WARD UNABLE TO SENDER UNABLE TO SENDER UNABLE TO SENDER	
-K	NABLE TO SILLILINI	
	DETURN L.J.III.	
	an Jullillinia	
	. Holy Illian	
1111	RETURN TO SEED RETURN TO AIMED UNCLAIMED UNCLAIMED UNCLAIMED FORWARD UNABLE TO SENDER RETURN RETURN RETURN RETURN RETURN RETURN	

7 85	Domestic Mail Only	
유	For delivery information, visit our website at www.usps	s.com®.
9.6	OFFICIAL US	E
5270 0949		mark ere
0	1809-06 B Tota Carlton Evans Beal, Jr. Family Trust fbo Cristina Johnstone American State Bank, Trustee Total Street Midland TX 79701	
	PS Form 3800, January 2023 PSN 7530-02-000-9047 See Reverse	for Instructions



9589 0710 5270 0949 9827 85



1809-06 B Carlton Evans Beal, Jr. Family Trust fbo Cristina Johnstone American State Bank, Trustee 500 W. Wall Street Midland, TX 79701

COMPLETE THIS SECTION ON DELIVERY A. Signature ☐ Agent X ☐ Addressee B. Received by (Printed Name) C. Date of Delivery D. Is delivery address different from item 1? Yes If YES, enter delivery address below:

No

NIXIE 731 D2 1

0106/02/24

NOT DELIVERABLE AS ADDRESSED UNABLE TO FORWARD

9589 0710 5270 0949 9827 85 PS Form 3811, July 2020 PSN 7530-02-000-9053

9590 9402 8686 3310 9414 81

SENDER: COMPLETE THIS SECTION

■ Print your name and address on the reverse

Attach this card to the back of the mailpiece,

1809-06 B Carlton Evans Beal, Jr. Family Trust fbo

so that we can return the card to you.

or on the front if space permits.

American State Bank, Trustee

2. Article Number (Transfer from service label)

■ Complete items 1, 2, and 3.

Cristina Johnstone

500 W. Wall Street Midland, TX 79701

☐ Collect on Delivery Restricted Delivery *fail fail Restricted Delivery 0)

☐ Adult Signature
☐ Adult Signature Restricted Delivery
☐ Certified Mail®

☐ Certified Mail Restricted Delivery ☐ Collect on Delivery

3. Service Type

Domestic Return Receipt

☐ Priority Mail Express® ☐ Registered Mail™

☐ Registered Mail Restrict Delivery ☐ Signature Confirmation
☐ Signature Confirmation

Restricted Delivery

ገ ተዐ	U.S. Postal Service CERTIFIED M		EIPT
83	For delivery information,	visit our website	at www.usps.com®.
16	OFFI	CIAL	USE
6460	Certified Mail Fee \$ Extra Services & Fees (check box,	add fee as appropriate)	
	Return Receipt (hardcopy)	\$	
믾	Return Receipt (electronic) Certified Mail Restricted Delivery	\$	Postmark Here
디	Adult Signature Required	\$	LIEIA
5	Adult Signature Restricted Delivery	\$	
0770	Postage \$ 18	09-06 B	
7	Trust #1430-3-09 Bank of America fka	NONE Texas	Vational
	Book of America fka	NCND 1020-3-09)
5	Bank of America fka Bank, Trustee for T	rust # 1450 s	*************
58	Bank, Trustee Street 3030 W. Wall Street	et	
-	3030 VV. Wall 500 Midland, TX 7970	5	
	PS Form 3800, January 2023	PSN 7530-02-000-9047	See Reverse for Instructions

CERTIFIED MAIL



9589 0710 5270 0949 9831 40



1809-06 B Trust #1430-3-09 Bank of America fka NCNB Texas National Bank, Trustee for Trust #1430-3-09 3030 W. Wall Street Midland, TX 79705

1		
SENDER: COMPLETE THIS SECTION	COMPLETE THIS SECTION ON DELIVERY	
■ Complete items 1, 2, and 3. ■ Print your name and address on the reverse so that we can return the card to you. ■ Attach this card to the back of the mailpiece, or on the front if space permits. 1809-06 B Trust #1430-3-09 Bank of America fka NCNB Texas National Bank, Trustee for Trust #1430-3-09 3030 W. Wall Street Midland, TX 79705	A. Signature X	NIXIE 731 DE 1 0006/01/24
9590 9402 8686 3310 9411 08 2 Article Number (Transfer from service label) 9589 0710 5270 0949 983	3. Service Type Adult Signature Adult Signature Adult Signature Restricted Delivery Certified Mail® Certified Mail Restricted Delivery Collect on Delivery Collect on Delivery Restricted Delivery Insured Mail All Restricted Delivery Insured Mail All Restricted Delivery	RETURN TO SENDER UNCLAIMED UNABLE TO FORWARD
PS Form 3811, July 2020 PSN 7530-02-000-9053	Domestic Return Rec.,	That is a second of the second

RETURN TO SENDER ATTEMPTED - NOT KNOWN UNABLE TO FORWARD

#Z/TT/90ZL

1675 Broadway, Suite 600

Denver, CO 80202

9589 0710

BEATTY&WOZNIAK, P.C. ENERGY IN THE LAW

808 T. 05

NIXIE



9589 0710 5270 0949 9851 20





First-Class - IMI ZIP 80202

U.S. Postal Service™ 5270 0949 9851 20

r delivery information, visit our website at	www.usps.com®.
Sta Services & Fees (check box, add fee as appropriate) Leturn Receipt (hardcopy) Leturn Receipt (electronic) Sertified Mail Restricted Delivery Adult Signature Required Signature Restricted Delivery Signature Restricted Delivery Adult Signature Restricted Delivery Signature Restricted Delivery Leture Restricted Delivery Adult Signature Restricted Delivery Signature Restricted Delivery Leture Restricted Delivery Leture Restricted Delivery Signature Restricted Delivery Leture Restricted	Postmark Here

John R. Holloway (Life Estate) 1728 N. Sanders Street
Helena, MT 59601

1809-06 B

SENDER: COMPLETE THIS SECTION	COMPLETE THIS SECTION ON DELIVERY
 Complete items 1, 2, and 3. Print your name and address on the reverse so that we can return the card to you. Attach this card to the back of the mailpiece, or on the front if space permits. 	A. Signature X
1. Article Addressed to: 1809-06 B John R. Holloway (Life Estate)	D. Is delivery address different from item 1? ☐ Yes If YES, enter delivery address below: ☐ No
1728 N. Sanders Street Helena, MT 59601	

T DG TEL

MIXIE



710 5270 0949 9826 17



\$009.929

First-Class - IMI

U.S. Postal Service™ **CERTIFIED MAIL® RECEIPT** Domestic Mail Only 982 5 Certified Mail Fee 160 Return Receipt (electronic) Postmark Certified Mail Restricted Delivery \$ Here Adult Signature Required Adult Signature Restricted Delivery \$ _ 0770 1809-06 B Sent To David M. Trainer 9205 Highway 71 West
Street a Austin TX 78736 Austin, TX 78736 City, Sta

ENERG \$2/40/9000

BEATTYS

Denver, CO 80202

1675 Broadway, Suite 600

1809-06 B David M. Trainer 9205 Highway 71 West Austin, TX 78736

ENDER: COMPLETE THIS SECTION	COMPLETE THIS SECTION ON D	ELIVERY
Complete items 1, 2, and 3. Print your name and address on the reverse so that we can return the card to you. Attach this card to the back of the mailpiece, or on the front if space permits.	A. Signature X B. Received by (Printed Name)	☐ Agent ☐ Addressee C. Date of Delivery
1809-06 B David M. Trainer 9205 Highway 71 West Austin, TX 78736	D. Is delivery address different from If YES, enter delivery address be	

FIED MAIL

9589 0710 5270 0949 9850 76



**DO9.929

First-Class - IMI ZIP 80202

05/21/2024

ANK

Val Joe Hill 7212 South Brook Drive Austin, Texas 78736

SENDER: COMPLETE THIS SECTION	COMPLETE THIS SECTION ON D	ELIVERY
 Complete items 1, 2, and 3. Print your name and address on the reverse so that we can return the card to you. 	A. Signature	☐ Agent ☐ Addressee
Attach this card to the back of the mailpiece, or on the front if space permits.	B. Received by (Printed Name)	C. Date of Delivery
Val Joe Hill 7212 South Brook Drive Austin, Texas 78736	D. Is delivery address different from If YES, enter delivery address be	
9590 9402 8686 3310 9410 85	Adult Signature Certified Mail® Certified Mail® Certified Mail Restricted Delivery	☐ Priority Mall Express®☐ Registered Mail™☐ Registered Mail Restricte Delivery☐ Registered Confirmation™☐ Signature Confirmation™☐ Signature Confirmation™☐
9590 9402 8686 3310 9410 85 2 Article Number (Transfer from service label) 9589 0710 5270 0949 9850	□ Adult Signature □ Adult Signature Restricted Delivery □ Certified Mail □ Certified Mail Restricted Delivery □ Collect on Delivery □ Collect on Delivery	☐ Registered Mail™☐ ☐ Registered Mail Restricte ☐ Delivery

37 PH	U.S. Postal Service™ CERTIFIED MAIL® REC Comestic Mail Only	Martin Lan
983	For delivery information, visit our website	at www.usps.com®.
п	UTTILIAL	USE
5270 0949	Certified Mail Fee \$ Extra Services & Fees (check box, add fee as appropriate) Return Receipt (hardcopy) Return Receipt (electronic) Certified Mail Restricted Delivery Adult Signature Required Adult Signature Restricted Delivery \$	Postmark Here
9589 0710 9	Postace 1809-06 B Trust #1430-5-09 Bank of America fka NCNB Texas Bank, Trustee for Trust #1430-5-0 Street Midland, TX 79705	



9589 0710 5270 0949 9831 64



First-Class - IMI ZIP 80202

05/21/2024 034A 0081801095

1809-06 B

Trust #1430-5-09
Bank of America fka NCNB Texas National
Bank, Trustee for Trust #1430-5-09
3030 W. Wall Street
Midland, TX 79705

SENDER: COMPLETE THIS SECTION	COMPLETE THIS SECTION ON D	ELIVERY
 Complete items 1, 2, and 3. Print your name and address on the reverse so that we can return the card to you. Attach this card to the back of the mailpiece, or on the front if space permits. 	A. Signature X B. Received by (Printed Name)	☐ Agent ☐ Addressee C. Date of Delivery
1. Article Addressed to: 1809-06 B Trust #1430-5-09 Bank of America fka NCNB Texas National Bank, Trustee for Trust #1430-5-09	D. Is delivery address different from If YES, enter delivery address be	
3030 W. Wall Street Midland, TX 79705		

NIXIE 731 DE 1 0106/02/24

RETURN TO SENDER
UNDELIVERABLE AS ADDRESSED
UNABLE TO FORWARD

BC: 80202469250 2266N154090-00103

CERTIFIED MAIL® RECEIPT Domestic Mail Only	
For delivery information, visit our website at www.	usps.com®.
OFFICIAL U	SE
Certified Mail Fee \$ Extra Services & Fees (check box, add fee as appropriate)	
Extra Services & Fees (check box, add fee as appropriate) Return Receipt (hardcopy)	
☐ Return Receipt (electronic) \$	Postmark
Certified Mail Restricted Delivery \$	Here
□ Adult Signature Required \$ □ Adult Signature Restricted Delivery \$	
Postage 1809-06 B	
1809-06 B Trust #1430-2-09	
Bank of America fka NCNB Texas	National
Sent To Bank, Trustee for Trust #1430-2-0	9
Street and A 3030 VV. Wall Street	
Midland, TX 79705	1
City, State, Zir	
PS Form 3800, January 2023 PSN 7530-02-000-9047 See Rev	verse for Instructions

CERTIFIED MAIL 9589 0710 5270 0949 9831 33





1809-06 B Trust #1430-2-09
Bank of America fka NCNB Texas National
Bank, Trustee for Trust #1430-2-09
3030 W. Wall Street
Midland, TX 79705

A Classitus				
A. Signature	☐ Agent ☐ Addressee			
B. Received by (Printed Name)	C. Date of Delivery			
		NIX	TE 731 D9 1	0006/01/24
☐ Adult Signature ☐ ☐ ☐ ☐ ☐ ☐ ☐ ☐ ☐ ☐ ☐ ☐ ☐ ☐ ☐ ☐ ☐ ☐ ☐	Registered Mail™ Registered Mail Restricte Delivery Signature Confirmation™		RETURN TO SENDE	ARD
Collect on Delivery Restricted Delivery	Signature Confirmation Restricted Delivery	BC:		153193-01026
	3. Service Type Adult Signature Certified Mail® Certified Mail Restricted Delivery Collect on Delivery Collect on Delivery Restricted Delivery Insurad Mail Restricted Delivery Restricted Delivery	B. Received by (Printed Name) C. Date of Delivery D. Is delivery address different from item 1? Yes If YES, enter delivery address below: No 3. Service Type Adult Signature Adult Signature Restricted Delivery Certified Mail® Certified Mail® Certified Mail Restricted Delivery Collect on Delivery Restricted Delivery	B. Received by (Printed Name) C. Date of Delivery D. Is delivery address different from item 1? Yes If YES, enter delivery address below: No NIXI 3. Service Type Adult Signature Adult Signature Restricted Delivery Certified Mail@Restricted Delivery Collect on Delivery Collect on Delivery Collect on Delivery Restricted Delivery	B. Received by (Printed Name) C. Date of Delivery D. Is delivery address different from item 1? Yes If YES, enter delivery address below: NO NIXIE 731 D0 1 3. Service Type Adult Signature Adult Signature Adult Signature Restricted Delivery Certified Mail® Certified Mail Restricted Delivery Collect on Delivery Collect on Delivery Collect on Delivery Restricted Delivery Registered Mail Restricted Delivery

T ,57	U.S. Postal Service [™] CERTIFIED MAIL [®] RECI	EIPT
83	For delivery information, visit our website a	at www.usps.com®.
0	OFFICIAL	USE
6460	Certified Mail Fee \$ Extra Services & Fees (check box, add fee as appropriate) Return Receipt (hardcopy) \$	
5270	□ Return Receipt (electronic) □ Certified Mail Restricted Delivery □ Adult Signature Required □ Adult Signature Restricted Delivery \$ □ Postage	Postmark Here
9589 0710	Trust #1430-4-09 Bank of America fka NCNB Texas Bank, Trustee for Trust #1430-4-0 3030 W. Wall Street City, Midland, TX 79705	s National
	PS Form 3800, January 2023 PSN 7530-02-000-9047	See Reverse for Instructions



9589 0710 5270 0949 9831 57



First-Class - IMI ZIP 80202

05/21/2024 034A 0081801095

1809-06 B
Trust #1430-4-09
Bank of America fka NCNB Texas National
Bank, Trustee for Trust #1430-4-09
3030 W. Wall Street
Midland, TX 79705

SENDER: COMPLETE THIS SECTION	COMPLETE THIS SECTION OF	DELIVERY
 Complete items 1, 2, and 3. Print your name and address on the reverse so that we can return the card to you. Attach this card to the back of the mailpiece, or on the front if space permits. 	A. Signature X B. Received by (Printed Name)	☐ Agent ☐ Addresse C. Date of Deliver
1. Article Addressed to: 1809-06 B	D. Is delivery address different from If YES, enter delivery address	
Trust #1430-4-09 Bank of America fka NCNB Texas Nationa Bank, Trustee for Trust #1430-4-09 3030 W. Wall Street Midland, TX 79705		
Trust #1430-4-09 Bank of America fka NCNB Texas Nationa Bank, Trustee for Trust #1430-4-09 3030 W. Wall Street	Service Type Adult Signature Certified Mail® Certified Mail Restricted Delivery Collect on Delivery Collect on Delivery all	☐ Priority Mall Express®☐ Registered Mail™☐ Registered Mail Restrict Delivery☐ Signature Confirmation☐☐ Signature Confirmation☐☐

NIXIE	731	D2 1	0006/01/24
	\$1 M	N TO SE	
RC: 892	0246925 	88 ZZ	66N153193-01014
	lı	1,1111,11,11111	իրությունը այդ

13 26	U.S. Postal Service [™] CERTIFIED MAIL [®] RECEIPT Domestic Mail Only
83	For delivery information, visit our website at www.usps.com®.
9.6	OFFICIAL USE
9589 0710 5270 0949	Certified Mail Fee \$ Extra Services & Fees (check box, add fee as appropriate) Return Receipt (hardcopy) Postmark Certified Mail Restricted Delivery Postmark Adult Signature Required Restricted Delivery Postage, natural 1/2 1809-06 B Trust #1430-1-09 Bank of America fka NCNB Texas National Bank, Trustee for Trust #1430-1-09 Bank, Trustee for Trust #1430-1-09 Bank of America fka NCNB Texas National Bank of America
	PS Form 3800, January 2023 PSN 7530-02-000-9047 See Reverse for Instructions



9589 0710 5270 0949 9831 26



1809-06 B

1809-06 B

Trust #1430-1-09

Bank of America fka NCNB Texas National
Bank, Trustee for Trust #1430-1-09
3030 W. Wall Street
Midland, TX 79705

SENDER: COMPLETE THIS SECTION	COMPLETE THIS SECTION ON DELIVERY	
 Complete items 1, 2, and 3. Print your name and address on the reverse so that we can return the card to you. 	A. Signature X	
Attach this card to the back of the mailpiece,	B. Received by (Printed Name) C. Date of Delivery	
1809-06 B Trust #1430-1-09 Bank of America fka NCNB Texas National Bank, Trustee for Trust #1430-1-09 3030 W. Wall Street Midland, TX 79705	D. Is delivery address different from item 1? ☐ Yes If YES, enter delivery address below: ☐ No	NIXIE 731 5E 1 0106/01/24
9590 9402 8686 3310 9410 61	3. Service Type □ Adult Signature □ Adult Signature Restricted Delivery □ Certified Mail® □ Certified Mail Restricted Delivery □ Collect on Delivery □ Signature Confirmation □ Signature Confirmation	RETURN TO SENDER UNCLAIMED UNABLE TO FORWARD
2 Article Number (Transfer from service label) 9589 0710 5270 0949 9831	Collect on Delivery Restricted Delivery Restricted Delivery	

9 52	U.S. Postal Service™ CFRTIFIED MAIL® RECEIPT Domestic Mail Only	
982	For delivery information, visit our website at www.usps.com®.	
5270 0949	Certified Mall Fee \$ Extra Services & Fees (check box, add fee as appropriate) Return Recelpt (hardcopy) Return Recelpt (electronic) Certified Mall Restricted Delivery Adult Signature Required Adult Signature Restricted Delivery \$ Postage	9.
9589 0710	Sent To Street a 1809-06 B Barry A. Beal Family Trust fbo Barry Beal, Jr. American State Bank, Trustee 500 W. Wall Street Midland, TX 79701	
1	PS Form Sout, January 2023 PSN 7530-02-000-9047 See Reverse for Instruction	ons

■ Complete items 1, 2, and 3.

500 W. Wall Street Midland, TX 79701

1. Arti - 1-1-mond to

9589 0710 5270 0949



1809-06 B Barry A. Beal Family Trust fbo Barry Beal, Jr. American State Bank, Trustee 500 W. Wall Street Midland, TX 79701

NIXIE 731 FE 1

0005/01/24

RETURN TO SENDER NOT DELIVERABLE AS ADDRESSED UNABLE TO FORWARD

BC: 80202469250 2266N153190-00917

Domestic Return Receipt

98 6	U.S. Postal Service [™] CERTIFIED MAIL [®] RECE Domestic Mail Only	EIPT
LI.	For delivery information, visit our website a	t www.usps.com®.
982	OFFICIAL	USE
5	Certified Mail Fee \$ Extra Services & Fees (check box, add fee as appropriate) Return Receipt (hardcopy) Return Receipt (electronic) Certified Mail Restricted Delivery Adult Signature Required Adult Signature Restricted Delivery See	Postmark Here
	PS Form 3800 January 2023 PSN 7530-02-000-0047	See Reverse for Instructions

9589 0710 5270 0949 9829 38





First-Class - IMI ZIP 80202

05/21/2024 034A 0081801095



1809-06 B
Barry A. Beal Family Trust fbo Stephen Beal
American State Bank, Trustee
500 W. Wall Street
Midland, TX 79701

COMPLETE THIS SECTION ON DELIVERY SENDER: COMPLETE THIS SECTION A. Signature ■ Complete items 1, 2, and 3. ☐ Agent Print your name and address on the reverse X ☐ Addressee so that we can return the card to you. B. Received by (Printed Name) C. Date of Delivery Attach this card to the back of the mailpiece, or on the front if space permits. 1. Article Addressed to: If YES, enter delivery address below: 1809-06 B Barry A. Beal Family Trust fbo Stephen Beal American State Bank, Trustee 500 W. Wall Street Midland, TX 79701 Service Type ☐ Priority Mail Express® ☐ Registered Mail™ J Adult Signature Adult Signature Restricted Delivery
 Certified Mail®
 Certified Mail Restricted Delivery Registered Mail Restricted Delivery ☐ Signature Confirmation™ 9590 9402 8686 3310 9424 64 ☐ Collect on Delivery ☐ Signature Confirmation Restricted Delivery Delivery Restricted Delivery 9589 0710 5270 0949 9829 38 ail Restricted Delivery PS Form 3811, July 2020 PSN 7530-02-000-9053 Domestic Return Receipt

NIXIE 731 7E 1 0106/01/24

RETURN TO SENDER
NOT DELIVERABLE AS ADDRESSED
UNABLE TO FORWARD

BC: 80202469250 2266N153190-00909



9589 0710 5270 0949 9829 45



First-Class - IMI ZIP 80202

1809-06 B Barry A. Beal Family Trust fbo Elizabeth Beal Davenport American State Bank, Trustee 500 W. Wall Street Midland, TX 79701

	Complete items 1, 2, and 3. Print your name and address on the reverse so that we can return the card to you.	A. Signature	☐ Agent☐ Addres
	Attach this card to the back of the mailpiece, or on the front if space permits.	B. Received by (Printed Name)	C. Date of Deliv
1. /	Article Addressed to:	D. Is delivery address different from iter If YES, enter delivery address below	m 1? Yes
	1809-06 B Barry A. Beal Family Trust the Flizabeth		

Beal Davenport American State Bank, Trustee 500 W. Wall Street Midland, TX 79701

PS Form 3811, July 2020 PSN 7530-02-000-9053

SENDER: COMPLETE THIS SECTION

☐ Collect on Delivery ☐ Collect on Delivery Restricted Delivery

9589 0710 5270 0949 9829 45

ail Restricted Delivery

☐ Adult Signature
☐ Addit Signature Restricted Delivery
☐ Certified Mail®

☐ Certified Mail Restricted Delivery

Service Type

COMPLETE THIS SECTION ON DELIVERY

Domestic Return Receipt

☐ Priority Mail Express® ☐ Registered Mail™

☐ Registered Mail Restricted Delivery ☐ Signature Confirmation™

☐ Signature Confirmation

Restricted Delivery

731 DZ 1 NIXIE

0106/02/24

NOT DELIVERABLE AS ADDRESSED UNABLE TO FORWARD

2266N154085-00863 BC: 80202469250

Postmark

Here

05Z69+Z0Z08 :3

RETURN TO SENDER NOT DELIVERABLE AS ADDRESSED UNABLE TO FORWARD

tz/90/90Z0

U.S. Postal Service™

Extra Services & Fees (check box, add fee as appropriate)

Andrew Steven Halperin, Trustee
1200 Ironsmith Drive, Unit 3030

City, S. Kissimmee, FL 34747

Domestic Mail Only

Return Receipt (hardcopy)

Return Receipt (electronic)

Sent 7 1/1/2007

Certified Mail Restricted Delivery Adult Signature Required Adult Signature Restricted Delivery \$

982

-

5270

0770

CERTIFIED MAIL® RECEIPT

1809-06 B Andrew Steven Halperin Family Trust dated

PS Form 3800, January 2023 PSN 7530-02-000-9047 See Reverse for Inc.

T Z5 \$2Z



9589 0710 5270 0949 9829 90

US POSTAGE \$009.929

First-Class - IMI ZIP 80202

1809-06 B Andrew Steven Halperin Family Trust dated 1/1/2007 Andrew Steven Halperin, Trustee 1200 Ironsmith Drive, Unit 3030

Kissimmee, FL 34747

SI	NDER: COMPLETE THIS SECTION	COMPLETE THIS SECTION ON	DELIVERY
	Complete items 1, 2, and 3. Print your name and address on the reverse so that we can return the card to you. Attach this card to the back of the mailpiece, or on the front if space permits.	A. Signature X B. Received by (Printed Name)	☐ Agent ☐ Addressed
1.	1809-06 B Andrew Steven Halperin Family Trust dated	D. Is delivery address different from If YES, enter delivery address	m item 1? Yes below: No
	1/1/2007 Andrew Steven Halperin, Trustee 1200 Ironsmith Drive, Unit 3030 Kissimmee, FL 34747		

-	1	1		11	1	ļ	1	1	11	1	1		1	1	1	1	1	1		1	1	1	1	1	1	1	1	1	}	1	1	1	1	-		H	1	,		1			
21	ž	1:	i		ţ		1 1				t	13		1	1		H		1	1	1	ţ	1		0	Г	I	3			1		Ц		1	1	Ц	Ц	1	٠.		IJ	Т



9589 0710 5270 0949 9829 07

First-Class - IMI ZIP 80202

05/21/2024 034A 0081801095

1809-06 B
Barry A. Beal Family Trust fbo Stuart Beal
American State Bank, Trustee
500 W. Wall Street
Midland, TX 79701

COMPLETE THIS SECTION ON DELIVERY SENDER: COMPLETE THIS SECTION A. Signature Complete items 1, 2, and 3. ☐ Agent Print your name and address on the reverse ☐ Addressee so that we can return the card to you. B. Received by (Printed Name) C. Date of Delivery Attach this card to the back of the mailpiece, or on the front if space permits. 1. Article Addressed to: If YES, enter delivery address below:

No 1809-06 B Barry A. Beal Family Trust fbo Stuart Beal American State Bank, Trustee 500 W. Wall Street Midland, TX 79701 Service Type ☐ Priority Mail Express® ☐ Registered Mail™

☐ Adult Signature Restricted Delivery ☐ Certified Mail®

☐ Collect on Delivery Restricted Delivery

ail Restricted Delivery

☐ Certified Mail Restricted Delivery

☐ Collect on Delivery

9589 0710 5270 0949 9829 07

PS Form 3811, July 2020 PSN 7530-02-000-9053

☐ Registered Mail Restricted Delivery

☐ Signature Confirmation™

Domestic Return Receip.

☐ Signature Confirma

Restricted Delivery

NIXIE 731 FZ 1
NOT DE RETURE 7925

Case Nos. 24543 & 24544

Avant Operating, LLC - Exhibit E

19, 21,	U.S. Postal Service™ CERTIFIED MAIL® REC Domestic Mail Only	
82	For delivery information, visit our website	at www.usps.com®.
-	OFFICIAL	USE
9589 OZZO 9889	Certified Mail Fee \$ Extra Services & Fees (check box, add fee as appropriate) Return Receipt (hardcopy) S Return Receipt (lefectronic) S Certified Mail Restricted Delivery Adult Signature Required S Adult Signature Required S Adult Signature Restricted Delivery T809-06 B Total Carlton Evans Beal, Jr. Family Trace Carlton Beal, III American State Bank, Trustee Sires Midland, TX 79701 Total Carlton Evans Beal Trustee Tru	Postmark Here
-	PS Form 3800, January 2023 PSN 7530-02-000-9047	See Reverse for Instructions

9589 0710 5270 0949





1809-06 B Carlton Evans Beal, Jr. Family Trust fbo Carlton Beal, III American State Bank, Trustee 500 W. Wall Street Midland TX 79701

SENDER: COMPLETE THIS SECTION

- Complete items 1, 2, and 3.
- Print your name and address on the reverse so that we can return the card to you.
- Attach this card to the back of the mailpiece, or on the front if space permits.
- 1. Article Addressed to

1809-06 B

Carlton Evans Beal, Jr. Family Trust fbo Carlton Beal, III American State Bank, Trustee 500 W. Wall Street

Midland, TX 79701

9590 9402 8686 3310 9424 40

2. Article Number (Transfer from service label)

PS Form 3811, July 2020 PSN 7530-02-000-9053

9589 0710 5270 0949 9829 21

3. Service Type

B. Received by (Printed Name)

- ☐ Adult Signature
 ☐ Adult Signature Restricted Delivery
 ☐ Certified Mail®
- ☐ Certified Mail Restricted Delivery ☐ Collect on Delivery
- ☐ Collect on Delivery Restricted Delivery

COMPLETE THIS SECTION ON DELIVERY

D. Is delivery address different from item 1? ☐ Yes

If YES, enter delivery address below:

A. Signature

ail Restricted Delivery

Domestic Return Receipt

☐ Priority Mail Express®

☐ Signature Confirmation™

☐ Signature Confirmation Restricted Delivery

☐ Registered Mail™ ☐ Registered Mail Restricted Delivery

☐ Agent

C. Date of Delivery

☐ Addressee

NIXIE

7E 1 732

0105/01/24

NOT DELIVERABLE AS ADDRESSED UNABLE TO FORWARD

BC: 80202469250 2266N153190-00913

0.8	U.S. Postal Service™ CERTIFIED MAIL® RECE	
-0	For delivery information, visit our website at	www.usps.com®.
982	OFFICIAL	USE
5270 0949	Certified Mail Fee \$ Extra Services & Fees (check box, add fee as appropriate) Return Receipt (leardcopy) Return Receipt (electronic) Certified Mail Restricted Delivery Adult Signature Required Postage	Postmark Here
0770	Total P S Carlton Evans Beal, Jr. Family	Trust fbo
9589	American State Balling 500 W. Wall Street 500 W. 70701	See Reverse for Instructi

9589 0710 5270 0949 9828 08





First-Class - IMI ZIP 80202

05/21/2024 034A 0081801095

Carlton Evans Beal, Jr. Family Trust fbo
Lauren Sherry
American State Bank, Trustee
500 W. Wall Street
Midland, TX 79701

SENDER: COMPLETE THIS SECTION	COMPLETE THIS SECTION ON D	ELIVERY
 Complete items 1, 2, and 3. Print your name and address on the reverse so that we can return the card to you. Attach this card to the back of the mailpiece or on the front if space permits 	A. Signature X B. Received by (Printed Name)	Agent Addressee C. Date of Delivery
1. Article Address 1809-06 B Carlton Evans Beal, Jr. Family Trust fbo Carlton Sherry	D. Is delivery address different from If YES, enter delivery address be	
Carlton Evans Device Lauren Sherry Lauren Sherry American State Bank, Trustee 500 W. Wall Street Midland, TX 79701		
American State Bank, Trustos	☐ Adult Signature ☐ Adult Signature Restricted Delivery ☐ Certified Mail® ☐ Certified Mail Restricted Delivery	☐ Priority Mail Express®☐ Registered Mail™ ☐ Registered Mail Restrictec Delivery☐ Signature Confirmation™ ☐ Signature Confirmation ☐ Restricted Delivery

NIXIE 731 5C 1 9106/01/24

RETURN TO SENDER
NOT DELIVERABLE AS ADDRESSED
UNABLE TO FORWARD

BC: 80202469250 2266N153190-00933

827 92	U.S. Postal Service™ CERTIFIED MAIL® RECE Demestic Mail Only For delivery information, visit our website a	
P C	OFFICIAL Certified Mail Fee	UJE
5270	xtra Services & Fees (check box, add fee as appropriate) Return Receipt (hardcopy) Return Receipt (electronic) Certified Mail Restricted Delivery Adult Signature Required Adult Signature Restricted Delivery Postage	Postmark Here
1 0730	Sent Helena Pedregon American State Bank, Trustee 500 W. Wall Street Midland, TX 79701	rust fbo
	PS Form 3800, January 2023 PSN 7530-02-000-9047	See Reverse for Instructions

9589 0710 5270 0949 9827 92



First-Class - IMI ZIP 80202

05/21/2024 0344 0081801095

Carlton Evans Beal, Jr. Family Trust fbo
Helena Pedregon
American State Bank, Trustee
500 W. Wall Street
Midland, TX 79701

SENDER: COMPLETE THIS SECTION	COMPLETE THIS SECTION ON I	DELIVERY
 Complete items 1, 2, and 3. Print your name and address on the reverse so that we can return the card to you. Attach this card to the back of the mailpiece, or on the front if space permits. 	A. Signature X B. Received by (Printed Name)	☐ Agent ☐ Addressee C. Date of Delivery
1. Article Addressed to: 1809-06 B Carlton Evans Beal, Jr. Family Trust fbo Helena Pedregon American State Bank, Trustee 500 W. Wall Street Midland, TX 79701	Is delivery address different from If YES, enter delivery address to the second s	
9590 9402 8686 3310 9414 67 2 Article Number (Transfer from service label) 9589 0710 5270 0949 9827	3. Service Type Adult Signature Adult Signature Adult Signature Restricted Delivery Certified Mail® Certified Mail® Collect on Delivery Collect on Delivery Indexed Mail All Restricted Delivery	□ Priority Mail Express® □ Registered Mail™ □ Registered Mail Restricted Delivery □ Signature Confirmation™ □ Signature Confirmation Restricted Delivery

NIXIE 731 52 1

NOT DELIVERABLE AS ADDRESSED UNABLE TO FORWARD

BC: 80202469250 2266N153190-00929

0106/01/24

852 36	U.S. Postal Service [™] CERTIFIED MAIL [®] RECE Domestic Mail Only For delivery information, visit our website a	
5270 0949 9	Certified Mail Fee \$ Extra Services & Fees (check box, add fee as appropriate) Return Receipt (hardcopy) \$ Return Receipt (electronic) \$ Certified Mail Restricted Delivery \$ Adult Signature Required \$ Adult Signature Restricted Delivery \$ Postage	Postmark Here
589 0710	1809-06 B Forman Energy Corporation 214 W. Texas Avenue, Suite 1101 Midland, TX 79701	
	PS Form 3800, January 2023 PSN 7530-02-000-9047	See Reverse for Instructions



9589 0710 5270 0949 9852 36





ZIP 80202

05/21/2024 034A 0081801095

1809-06 B Forman Energy Corporation 214 W. Texas Avenue, Suite 1101 Midland, TX 79701

SENDER: COMPLETE THIS SECTION	COMPLETE THIS SECTION ON DELIVERY	
 Complete items 1, 2, and 3. Print your name and address on the reverse so that we can return the card to you. 	A. Signature X	
Attach this card to the back of the mailpiece, or on the front if space permits.	B. Received by (Printed Name) C. Date of Delivery	
Article Addressed to:	D. Is delivery address different from item 1? ☐ Yes If YES, enter delivery address below: ☐ No	
1809-06 B Forman Energy Corporation 214 W. Texas Avenue, Suite 1101 Midland, TX 79701		NIXIE 731 52 1 0106/01/24
0500 0400 0000 0040 0440 40	3. Service Type □ Adult Signature □ Adult Signature Restricted Delivery □ Certified Mail® □ Certified Mail Restricted Delivery □ Signature Confirmation Signat	RETURN TO SENDER UNCLAIMED UNABLE TO FORWARD
9590 9402 8686 3310 9413 13	☐ Collect on Delivery ☐ Signature Confirmation	BC: 80202469250 2266N153193-01190
9589 0710 5270 0949 9852	Collect on Delivery Restricted Delivery Iall Iall Restricted Delivery	

իրիների հերարի անհերի իրիների իրիների հերև 8C: 80202469250

RETURN TO SENDER DELIVERABLE AS ADDRESSED UNABLE TO FORWARD

BEATTY& 2/80/9000

1675 Broadway, Suite 600

PS Form 3800, January 2023 PSN 7530-02-000-9047

Denver, CO 80202

9837

326 DC 1

NIXIE



70 0949 9837 82





U.S. Postal Service™ CERTIFIED MAIL® RECEIPT Domestic Mail Only Certified Mail Fee 1460 Extra Services & Fees (check box, add fee as appropriate) Riturn Receipt (nardcopy)

Return Receipt (electronic)

Certified Mail Restricted Delivery

Adelt Signature Required Adult Signature Restricted Delivery \$ 0770 1809-06 B Michele J. David Family Trust Andrew Steven Halperin, Trustee E Sti 1200 Ironsmith Drive, Unit 3030 Kissimmee, FL 34747

SENDER: COMPLETE THIS SECTION	COMPLETE THIS SECTION ON DE	LIVERY
 Complete items 1, 2, and 3. Print your name and address on the reverse so that we can return the card to you. Attach this card to the back of the mailpiece, or on the front if space permits. 	A. Signature X B. Received by (Printed Name)	☐ Agent ☐ Addressee C. Date of Delivery
1809-06 B Michele J. David Family Trust Andrew Steven Halperin, Trustee 1200 Ironsmith Drive, Unit 3030 Kissimmee, FL 34747	D. Is delivery address different from it If YES, enter delivery address bel	em 1? ☐ Yes ow: ☐ No
9590 9402 8686 3310 9428 53 2 Article Number (Transfer from service label) 9589 0710 5270 0949 983	Adult-Signature Odult Signature Restricted Delivery Certified Mail® Certified Mail Restricted Delivery Collect on Delivery Collect on Delivery	Priority Mail Express® Registered Mail™ Registered Mail Restricted Delivery Signature Confirmation™ Signature Confirmation Restricted Delivery
PS Form 3811, July 2020 PSN 7530-02-000-9053	Dor	mestic Return Receipt

1809-06 B Michele J. David Family Trust Andrew Steven Halperin, Trustee 1200 Ironsmith Drive, Unit 3030 Kissimmee, FL 34747

Affidavit of Publication

STATE OF NEW MEXICO COUNTY OF LEA

I, Daniel Russell, Publisher of the Hobbs News-Sun, a newspaper published at Hobbs, New Mexico, solemnly swear that the clipping attached hereto was publishe in the regular and entire issue of said newspaper, and not a supplement thereof for a period of 1 issue(s).

STATE OF NEW MEXICO ENERGY, MINERALS, AND NATURAL RESOURCES DEPARTMENT OIL CONSERVATION DIVISION, SANTA FE, NEW MEXICO

The State of New Mexico, Energy Minerals and Natural Resources Department, Oil Conservation Division ("Division") hereby gives notice that the Division will hold public hearings before a hearing examiner on the following case.

The hearing will be conducted on Thursday, June 27, 2024, beginning at 8:15 A.M. In a hybrid fashion, both in-person at the Energy, Minerals, Natural Resources Department, Wendell Chino Building, Pecos Hall, 1220 South St. Francis Drive, 1st Floor, Santa Fe, NM 87505 and via the WebEx virtual meeting platform. To view the hearing docket and to determine how to participate in the electronic hearing, visit the Division's website at: http://www.emnrd.state.nm.us/OCD/hearing-info/ or contact Sheila Apodaca at Sheila Apodaca@emnrd.nm.gov. Documents filed in the case may also be viewed at https://ocdimage.emnrd.state.nm.us/imaging/CaseFileCriteria.aspx. If you are an individual with a disability who needs a reader, amplifier, qualified sign language interpreter, or other form of auxiliary aid or service to attend or participate in the hearing, contact Sheila Apodaca or the New Mexico Relay Network at 1-800-659-1779, no later than June 17, 2024.

STATE OF NEW MEXICO TO:
All named parties and persons having any right, title, interest or claim in the following case and notice to the public.

(NOTE: All land descriptions herein refer to the New Mexico Principal Meridian whether or not so stated.)

An interest expulser and entire issue of said newspaper, and not a supplement thereof for a period of 1 issue(s).

No. 21 interested parties, including: Seely Oil: Primar Exploration, Bridge Microbian Market Primary (Seely Oil: Primar Exploration, Bridge) (Seel) (Seel)

Affidavit of Publication

STATE OF NEW MEXICO COUNTY OF LEA

I, Daniel Russell, Publisher of the Hobbs News-Sun, a newspaper published at Hobbs, New Mexico, solemnly swear that the clipping attached hereto was published in the regular and entire issue of said newspaper, and not a supplement thereof for a period of 1 issue(s).

> Beginning with the issue dated June 16, 2024 and ending with the issue dated June 16, 2024.

Publisher

Sworn and subscribed to before me this 16th day of June 2024.

Business Manager

My commission expires January 29, 2027

(Seal)

STATE OF NEW MEXICO NOTARY PUBLIC GUSSIE RUTH BLACK COMMISSION # 1087526

COMMISSION EXPIRES 01/29/2027blis legal notices or advertisements within the meaning of Section 3, Chapter 167, Laws of 1937 and payment of fees for said publication has been made.

LEGAL NOTICE June 16, 2024

STATE OF NEW MEXICO
ENERGY, MINERALS, AND NATURAL RESOURCES DEPARTMENT OIL CONSERVATION DIVISION,
SANTA FE, NEW MEXICO

The State of New Mexico, Energy Minerals and Natural Resources Department, Oil Conservation Division ("Division") hereby gives notice that the Division will hold public hearings before a hearing examiner on the

The hearing will be conducted on Thursday, June 27, 2024, beginning at 8:15 A.M. in a hybrid fashion, both in-person at the Energy, Minerals, Natural Resources Department, Wendell Chino Building, Pecos Hall, 1220 South St. Francis Drive, 1st Floor, Santa Fe, NM 87505 and via the WebEx virtual meeting platform. To view the hearing docket and to determine how to participate in the electronic hearing, visit the Division's website at: http://www.emnrd.state.nm.us/OCD/hearing-Info/ or contact Sheila Apodaca at Sheila Apodaca emnrd.nm.gov. Documents filed in the case may also be viewed at https://ocdimage.emnrd.state.nm.us/imaging/CaseFileCriteria.aspx. If you are an individual with a disability who needs a reader, amplifier, qualified sign language interpreter, or other form of auxiliary aid or service to attend or participate in the hearing, contact Sheila Apodaca or the New Mexico Relay Network at 1-800-659-1779, no later than June 17, 2024.

STATE OF NEW MEXICO TO:
All named parties and persons having any right, title, interest or claim in the following case and notice to the public.

(NOTE: All land descriptions herein refer to the New Mexico Principal Meridian whether or not so stated.)

(NOTE: All land descriptions herein refer to the New Mexico Principal Meridian whether or not so stated.)

TO: All Interested parties, including: Baber Well Serving Company; Earthstone Permian LL; Bovina Limited Liability Company; Kaiser-Francis Oil Company; Community Minerals, LLC; Nearburg Exploration Company; COG Operating LLC; T.H. McElvain Oil & Gas LLLP; Caroline Hissom Wallace Trust, Caroline Hissom Wallace as Trustee; Alexandra Carson Hissom Trust, Alexandra Carson Hissom Trust, Caroline Hissom Trust, Julia Ann Hissom as Trustee; Robert Davis Hissom Trust, Robert Davis Hissom as Trustee; MitchOil, LLC; Trainer Partners, Ltd.; Bullet Limited Liability Company; Trust B u/w/o Julie S. Herkenhoff, deceased; Duran Properties, LLC; The Ralph E. McElvain, Jr. Trust dated 12/13/2007; Peggy McElvain, Heirs of Murrell J. Abbott & wife, Barbara Jane Abbott, both deceased; Budd Living Trust; Nancy Fram Trust A; Nancy Fram; McElvain Oil Company, LP; Maybole, LLC; Brian Peter McGary 2017 Revocable Trust; Mary Jane McGary Trust; McGary Family Trust; Jacqueline M. Withers Revocable Trust; Franklin Mountian Energy, J. LLC; EOG Resources Inc.; Kathleen A. Tsibulsky; Michelle Blum; Christine A Kelly; The William Patrick Ashworth and Michelle Marie Ashworth Living Trust; Gregory Ashworth; John P. Ashworth; Sharbro Energy, LLC; The First National Bank, Trustee of the Mary Anne Berliner Foundation Established under Trust Agreement, dated February 1, 2000; HTI Resources, Inc.; PanklonsBank of Texas, N.A., Trustee of Sabine Royalty Trust; Braille Institute of America, Inc.; Bank of America, N.A., Sole Trustee of the Selma E. Andrews Trust, for the benefit of Peggy Barrett; Bank of America, N.A., Sole Trustee of the Selma E. Andrews Trust, for the benefit of Peggy Barrett; Bank of America, N.A., Sole Trustee of the Selma E. Andrews Trust, For the benefit of Peggy Barrett; Bank of America, N.A., Sole Trustee of the Selma E. Andrews Trust, For the benefit of Peggy Barrett; Bank of America, N.A., Sole Trustee of the Selma E. Andre

CASE NO. 24543: Application of Avant Natural Resources, LLC for Compulsory Pooling and Approval of a Non-Standard Horizontal Spacing Unit, Lea County, New Mexico. Applicant in the above-styled cause seeks an order from the Division: (1) approving a 1,280-acre, more or less, non-standard horizontal spacing and proration unit composed of all of Sections 25 and 36, Township 18 South, Range 33 East, N.M.P.M.; and (2) pooling all uncommitted mineral interests in the Wolfcamp Formation, designated as an oil pool, underlying said unit. The proposed wells to be dedicated to the horizontal spacing unit are the Royal Oak 25 Fed Com #006H, which is an oil well that will be horizontally drilled from a surface location in the NW/4NW/4 (Unit D) of Section 25 to a bottom hole location in the Wolfcamp Formation in the SW/4SW/4 (Unit M) of Section 36; the Royal Oak 25 Fed Com #007H, which is an oil well that will be horizontally drilled from a surface location in the NW/4NW/4 (Unit B) of Section 25 to a bottom hole location in the SE/4SW/4 (Unit N) of Section 36; the Royal Oak 25 Fed Com #008H, which is an oil well that will be horizontally drilled from a surface location in the Wolfcamp Formation in the SE/4SW/4 (Unit N) of Section 36; and the Royal Oak 25 Fed Com #009H, which is an oil well that will be horizontally drilled from a surface location in the NW/4NE/4 (Unit B) of Section 25 to a bottom hole location in the Wolfcamp Formation in the SE/4SE/4 (Unit P) of Section 36. The wells are orthodox in location, and the take points and laterals comply with Statewide Rules for setbacks. Also to be considered will be the cost of drilling and completing the wells and the allocation of the costs thereof; actual operating costs and charges for supervision; the designation of the Applicant as Operator of the wells and unit; and a 200% charge for the risk involved in drilling and completing the wells. The wells and lands are located approximately 28 miles west from Hobbs, New Mexico.

67112105

00291381

MARY FINNEY BEATTY & WOZNIAK, P.C. 1675 BROADWAY, SUITE 600 DENVER, CO 80202