APPLICATION OF PERMIAN RESOURCES OPERATING, LLC TO EXTEND TIME TO COMMENCE DRILLING OPERATIONS, EDDY COUNTY, NEW MEXICO.

CASE NO. 24823 ORDER NO. R-22927

HEARING EXHIBITS

Exhibit A	Self-Affirmed Statement of Ryan Curry	
A-1	Application & Proposed Notice	
A-2	Order No. R-22927	
Exhibit B	Self-Affirmed Statement of Dana S. Hardy	
B-1	Sample Notice Letter to All Interested Parties	
B-2	Notice Letter Chart	
B-3	Copies of Certified Mail Receipts and Returns	
B-4	Affidavit of Publication for September 17, 2024	

APPLICATION OF PERMIAN RESOURCES OPERATING, LLC TO EXTEND TIME TO COMMENCE DRILLING OPERATIONS, EDDY COUNTY, NEW MEXICO.

CASE NO. 24823 ORDER NO. R-22927

SELF-AFFIRMED STATEMENT OF RYAN CURRY

- 1. I am a Senior Landman with Permian Resources Operating, LLC ("Permian Resources" or "Applicant"). I am over 18 years of age, have personal knowledge of the matters addressed herein, and am competent to provide this Self-Affirmed Statement. I have previously testified before the New Mexico Oil Conservation Division ("Division") and my qualifications as an expert in petroleum land matters were accepted and made a matter of record.
- 2. I am familiar with the land matters involved in the above-reference case. Copies of Permian Resources' application and proposed hearing notice are attached as **Exhibit A-1**.
- 3. The Division issued Order No. R-22927 in Case No. 23759 on October 20, 2023, approving a 320-acre, more or less, standard horizontal spacing unit comprised of the N/2 S/2 of Sections 35 and 36, Township 19 South, Range 29 East, Eddy County, New Mexico ("Unit"), and designating Applicant as operator of the Unit. A copy of the Order is attached as **Exhibit A-2**.
- 4. The Order further pooled all uncommitted interests within the Third Bone Spring interval of the Bone Spring Formation underlying the Unit and dedicated the Unit to the Silver Bar 35-36 Fed State Com 133H well ("Well").

Permian Resources Operating, LLC Case No. 24823 Exhibit A

- The Order requires Permian Resources to commence drilling the Well within one
 year of the date of the Order unless Permian Resources obtains a time extension from the
 Division Director for good cause shown.
- 6. Permian Resources' ability to commence drilling the Well has been impacted by changes in its development plan and the need to co-develop this unit with offset acreage to prevent waste. Co-development reduces the risk of parent-child effects and also reduces drilling and completion costs by avoiding the need to dispatch multiple teams at different times.
- 7. Permian Resources plans to codevelop the acreage included in Case Nos. 24823, 24824, 24825, 24821, 24822, 24819 and 24818, which are currently pending before the Division and involve units located in Sections 35 and 36, Township 19 South, Range 29 East. Case Nos. 24818 and 24819 involve new pooling applications, while the remainder of the cases involve extension requests. Permian Resources' ability to co-develop the acreage depends on the issuance of pooling orders in Case Nos. 24818 and 24819. Therefore, good cause exists for an extension of the deadline to commence drilling.
- Permian Resources requests that the Division extend the deadline to commence drilling the Well to October 20, 2025.
- Permian Resources further requests the other provisions of the Order remain in force and effect.
 - 10. Permian Resources is in good standing under the statewide rules and regulations.
- 11. In my opinion, the granting of Permian Resources' application would best serve the interests of conservation, the protection of correlative rights, and the prevention of waste.
 - 12. I understand this Self-Affirmed Statement will be used as written testimony in this

case. I affirm that my testimony above is true and correct and is made under penalty of perjury under the laws of the State of New Mexico. My testimony is made as of the date handwritten next to my signature below.

Ryan Curry

9/18/24 Date

APPLICATION OF PERMIAN RESOURCES OPERATING, LLC TO EXTEND TIME TO COMMENCE DRILLING OPERATIONS, EDDY COUNTY, NEW MEXICO.

Case No. 24823 Order No. R-22927

APPLICATION

Permian Resources Operating, LLC (OGRID No. 372165) ("Permian Resources" or "Applicant") files this application with the Oil Conservation Division ("Division") requesting a one-year extension of time to commence drilling the well authorized by Order No. R-22927. In support of its application, Applicant states the following.

- 1. The Division issued Order No. R-22927 in Case No. 23759 on October 20, 2023, approving a 320-acre, more or less, standard horizontal spacing unit comprised of the N/2 S/2 of Sections 35 and 36, Township 19 South, Range 29 East, Eddy County, New Mexico ("Unit"), and designating Applicant as operator of the Unit.
- 2. The Order further pooled all uncommitted interests within the Third Bone Spring interval of the Bone Spring Formation underlying the Unit and dedicated the Unit to the Silver Bar 35-36 Fed State Com 133H well ("Well").
- 3. The Order requires Permian Resources to commence drilling the Well within one (1) year of the date of the Order unless Permian Resources obtains a time extension from the Division Director for good cause shown.
- 4. Applicant's ability to commence drilling the Well has been impacted by changes in its development plan and the need to co-develop this unit with offset acreage.
 - 5. Good cause exists for the requested extension.

Permian Resources Operating, LLC Case No. 24823 Exhibit A-1 6. Accordingly, Applicant requests that the Division extend the deadline to commence drilling the Well to October 20, 2025.

WHEREFORE, Permian Resources requests that this application be set for hearing on October 3, 2024, and after notice and hearing, the Division extend the deadline for Permian Resources to commence drilling the Well until October 20, 2025.

Respectfully submitted,

HINKLE SHANOR LLP

/s/ Dana S. Hardy

Dana S. Hardy Jaclyn M. McLean Dylan Villescas P.O. Box 2068

Santa Fe, NM 87504-2068 Phone: (505) 982-4554

Facsimile: (505) 982-8623 dhardy@hinklelawfirm.com jmclean@hinklelawfirm.com dvillescas@hinklelawfirm.com

Counsel for Permian Resources Operating, LLC **Application of Permian Resources Operating, LLC to Extend Time to Commence Drilling Operations, Eddy County, New Mexico.** The Division issued Order No. R-22927 ("Order") on October 20, 2023. The Order: approved a 320-acre, more or less, standard horizontal spacing unit comprised of the N/2 S/2 of Sections 35 and 36, Township 19 South, Range 29 East, Eddy County, New Mexico ("Unit"); dedicated the Unit to the Silver Bar 35-36 Fed State Com 133H well ("Well"); and designated Applicant as the operator of the Unit and the Well. The Order requires Applicant to commence drilling the Well within one year of the date of the Order. Applicant requests that the Division extend the deadline to commence drilling the Well until October 20, 2025. The Well is located approximately 13 miles northeast of Carlsbad, New Mexico.

STATE OF NEW MEXICO ENERGY, MINERALS AND NATURAL RESOURCES DEPARTMENT OIL CONSERVATION DIVISION

IN THE MATTER OF APPLICATION FOR COMPULSORY POOLING SUBMITTED BY PERMIAN RESOURCES OPERATING, LLC

CASE NO. 23759 ORDER NO. R-22927

ORDER

The Director of the New Mexico Oil Conservation Division ("OCD"), having heard this matter through a Hearing Examiner on October 5, 2023, and after considering the testimony, evidence, and recommendation of the Hearing Examiner, issues the following Order.

FINDINGS OF FACT

- 1. Permian Resources Operating, LLC ("Operator") submitted an application ("Application") to compulsory pool the uncommitted oil and gas interests within the spacing unit ("Unit") described in Exhibit A. Operator seeks to be designated the operator of the Unit.
- 2. Operator will dedicate the well(s) described in Exhibit A ("Well(s)") to the Unit.
- 3. Operator proposes the supervision and risk charges for the Well(s) described in Exhibit A.
- 4. Operator identified the owners of uncommitted interests in oil and gas minerals in the Unit and provided evidence that notice was given.
- 5. The Application was heard by the Hearing Examiner on the date specified above, during which Operator presented evidence through affidavits in support of the Application. No other party presented evidence at the hearing.

CONCLUSIONS OF LAW

- 6. OCD has jurisdiction to issue this Order pursuant to NMSA 1978, Section 70-2-17.
- 7. Operator is the owner of an oil and gas working interest within the Unit.
- 8. Operator satisfied the notice requirements for the Application and the hearing as required by 19.15.4.12 NMAC.
- 9. OCD satisfied the notice requirements for the hearing as required by 19.15.4.9 NMAC.
- 10. Operator has the right to drill the Well(s) to a common source of supply at the depth(s) and location(s) in the Unit described in Exhibit A.

Permian Resources Operating, LLC Case No. 24823 Exhibit A-2

- 11. The Unit contains separately owned uncommitted interests in oil and gas minerals.
- 12. Some of the owners of the uncommitted interests have not agreed to commit their interests to the Unit.
- 13. The pooling of uncommitted interests in the Unit will prevent waste and protect correlative rights, including the drilling of unnecessary wells.
- 14. This Order affords to the owner of an uncommitted interest the opportunity to produce his just and equitable share of the oil or gas in the pool.

ORDER

- 15. The uncommitted interests in the Unit are pooled as set forth in Exhibit A.
- 16. The Unit shall be dedicated to the Well(s) set forth in Exhibit A.
- 17. Operator is designated as operator of the Unit and the Well(s).
- 18. If the location of a well will be unorthodox under the spacing rules in effect at the time of completion, Operator shall obtain the OCD's approval for a non-standard location in accordance with 19.15.16.15(C) NMAC.
- 19. If the Unit is a non-standard horizontal spacing unit which has not been approved under this Order, Operator shall obtain the OCD's approval for a non-standard horizontal spacing unit in accordance with 19.15.16.15(B)(5) NMAC.
- 20. The Operator shall commence drilling the Well(s) within one year after the date of this Order, and complete each Well no later than one (1) year after the commencement of drilling the Well.
- 21. This Order shall terminate automatically if Operator fails to comply with Paragraph 20 unless Operator obtains an extension by amending this Order for good cause shown.
- 22. The infill well requirements in 19.15.13.9 NMAC through 19.15.13.12 NMAC shall be applicable.
- 23. Operator shall submit each owner of an uncommitted working interest in the pool ("Pooled Working Interest") an itemized schedule of estimated costs to drill, complete, and equip the well ("Estimated Well Costs").
- 24. No later than thirty (30) days after Operator submits the Estimated Well Costs, the owner of a Pooled Working Interest shall elect whether to pay its share of the Estimated Well Costs or its share of the actual costs to drill, complete and equip the well ("Actual Well Costs") out of production from the well. An owner of a Pooled Working Interest who elects to pay its share of the Estimated Well Costs shall

CASE NO. 23759 ORDER NO. R-22927

Page 2 of 7

render payment to Operator no later than thirty (30) days after the expiration of the election period, and shall be liable for operating costs, but not risk charges, for the well. An owner of a Pooled Working Interest who fails to pay its share of the Estimated Well Costs or who elects to pay its share of the Actual Well Costs out of production from the well shall be considered to be a "Non-Consenting Pooled Working Interest."

- 25. No later than one hundred eighty (180) days after Operator submits a Form C-105 for a well, Operator shall submit to each owner of a Pooled Working Interest an itemized schedule of the Actual Well Costs. The Actual Well Costs shall be considered to be the Reasonable Well Costs unless an owner of a Pooled Working Interest files a written objection no later than forty-five (45) days after receipt of the schedule. If an owner of a Pooled Working Interest files a timely written objection, OCD shall determine the Reasonable Well Costs after public notice and hearing.
- 26. No later than sixty (60) days after the expiration of the period to file a written objection to the Actual Well Costs or OCD's order determining the Reasonable Well Costs, whichever is later, each owner of a Pooled Working Interest who paid its share of the Estimated Well Costs shall pay to Operator its share of the Reasonable Well Costs that exceed the Estimated Well Costs, or Operator shall pay to each owner of a Pooled Working Interest who paid its share of the Estimated Well Costs its share of the Estimated Well Costs that exceed the Reasonable Well Costs.
- 27. The reasonable charges for supervision to drill and produce a well ("Supervision Charges") shall not exceed the rates specified in Exhibit A, provided however that the rates shall be adjusted annually pursuant to the COPAS form entitled "Accounting Procedure-Joint Operations."
- 28. No later than within ninety (90) days after Operator submits a Form C-105 for a well, Operator shall submit to each owner of a Pooled Working Interest an itemized schedule of the reasonable charges for operating and maintaining the well ("Operating Charges"), provided however that Operating Charges shall not include the Reasonable Well Costs or Supervision Charges. The Operating Charges shall be considered final unless an owner of a Pooled Working Interest files a written objection no later than forty-five (45) days after receipt of the schedule. If an owner of a Pooled Working Interest files a timely written objection, OCD shall determine the Operating Charges after public notice and hearing.
- 29. Operator may withhold the following costs and charges from the share of production due to each owner of a Pooled Working Interest who paid its share of the Estimated Well Costs: (a) the proportionate share of the Supervision Charges; and (b) the proportionate share of the Operating Charges.
- 30. Operator may withhold the following costs and charges from the share of production due to each owner of a Non-Consenting Pooled Working Interest: (a)

CASE NO. 23759 ORDER NO. R-22927

Page 3 of 7

the proportionate share of the Reasonable Well Costs; (b) the proportionate share of the Supervision and Operating Charges; and (c) the percentage of the Reasonable Well Costs specified as the charge for risk described in Exhibit A.

- 31. Operator shall distribute a proportionate share of the costs and charges withheld pursuant to paragraph 29 to each Pooled Working Interest that paid its share of the Estimated Well Costs.
- 32. Each year on the anniversary of this Order, and no later than ninety (90) days after each payout, Operator shall provide to each owner of a Non-Consenting Pooled Working Interest a schedule of the revenue attributable to a well and the Supervision and Operating Costs charged against that revenue.
- 33. Any cost or charge that is paid out of production shall be withheld only from the share due to an owner of a Pooled Working Interest. No cost or charge shall be withheld from the share due to an owner of a royalty interests. For the purpose of this Order, an unleased mineral interest shall consist of a seven-eighths (7/8) working interest and a one-eighth (1/8) royalty interest.
- 34. Except as provided above, Operator shall hold the revenue attributable to a well that is not disbursed for any reason for the account of the person(s) entitled to the revenue as provided in the Oil and Gas Proceeds Payment Act, NMSA 1978, Sections 70-10-1 *et seq.*, and relinquish such revenue as provided in the Uniform Unclaimed Property Act, NMSA 1978, Sections 7-8A-1 *et seq.*
- 35. The Unit shall terminate if (a) the owners of all Pooled Working Interests reach a voluntary agreement; or (b) the well(s) drilled on the Unit are plugged and abandoned in accordance with the applicable rules. Operator shall inform OCD no later than thirty (30) days after such occurrence.
- 36. OCD retains jurisdiction of this matter for the entry of such orders as may be deemed necessary.

STATE OF NEW MEXICO
OIL CONSERVATION DIVISION

DYLAMM F#GE DIRECTOR

DMF/hat

Date: 10/20/2023

Exhibit A

ALL INFORMATION IN THE APPLICATION MUST BE S	SUPPORTED BY SIGNED AFFIDAVITS
Case: 23759	APPLICANT'S RESPONSE
Hearing Date	October 5, 2023
Applicant	Permian Resources Operating, LLC
Designated Operator & OGRID (affiliation if applicable)	OGRID No. 372165
Applicant's Counsel:	Hinkle Shanor LLP
Case Title:	Application of Permian Resources Operating, LLC for Compuls Pooling, Eddy County, New Mexico.
Entries of Appearance/Intervenors:	None.
Well Family	Silver Bar
Formation/Pool	
Formation Name(s) or Vertical Extent:	Bone Spring
Primary Product (Oil or Gas):	Oil
Pooling this vertical extent:	Bone Spring
Pool Name and Pool Code:	Parkway, Bone Spring pool (Code 49622)
Well Location Setback Rules:	Statewide
Spacing Unit	
Type (Horizontal/Vertical)	Horizontal
Size (Acres)	320-acres
Building Blocks:	Quarter-quarter
Orientation:	West to East
Description: TRS/County	N/2 S/2 of Sections 35 and 36, Township 19 South, Range 29 East, Eddy County, New Mexico.
Standard Horizontal Well Spacing Unit (Y/N), If No, describe and is	Yes
approval of non-standard unit requested in this application?	
Other Situations	
Depth Severance: Y/N. If yes, description	Yes. There is a depth severance in the Bone Spring formation within in the Unit and Applicant seeks to pool interests in the Third Bone Spring Formation from the stratiagrphic equivalent of approximately 8,205' TVD to the base of the Bone Spring Formation as shown on the Osage Federal 10 well log (API #30-015-26178).
Proximity Tracts: If yes, description	N/A
Proximity Defining Well: if yes, description	N/A
Applicant's Ownership in Each Tract	Exhibit A-3
Well(s)	
Name & API (if assigned), surface and bottom hole location, footages, completion target, orientation, completion status (standard or non-standard)	Add wells as needed

Released to Imaging: 10/3/2023 4:38:20 PM

Received by OCD: 10/3/2023 4:01:46 PM	Silver Bar 35-36 Fed State Com 133H (API #) SHL: 1,029' FSL & 359' FEL (Unit P), Section 34, T19S, R29E
	BHL: 2,310' FSL & 100' FEL (Unit 1), Section 36, T19S, R29E Completion Target: Third Bone Spring (9,196' TVD)
Horizontal Well First and Last Take Points	Exhibit A-2
Completion Target (Formation, TVD and MD)	Exhibit A-4
AFE Capex and Operating Costs	
Drilling Supervision/Month \$	\$10,000.00
Production Supervision/Month \$	\$1,000.00
Justification for Supervision Costs	Exhibit A
Requested Risk Charge	200%
Notice of Hearing	
Proposed Notice of Hearing	Exhibit A-1
Proof of Mailed Notice of Hearing (20 days before hearing)	Exhibit C-1, Exhibit C-2, Exhibit C-3
Proof of Published Notice of Hearing (10 days before hearing)	Exhibit C-4
Ownership Determination	
Land Ownership Schematic of the Spacing Unit	Exhibit A-3
Tract List (including lease numbers and owners)	Exhibit A-3
If approval of Non-Standard Spacing Unit is requested, Tract List (including lease numbers and owners) of Tracts subject to notice	
requirements.	N/A
Pooled Parties (including ownership type)	Exhibit A-3
Unlocatable Parties to be Pooled	N/A
Ownership Depth Severance (including percentage above & below)	Exhibit A-3
Joinder	
Sample Copy of Proposal Letter	Exhibit A-4
List of Interest Owners (ie Exhibit A of JOA)	Exhibit A-3
Chronology of Contact with Non-Joined Working Interests	Exhibit A-5
Overhead Rates In Proposal Letter	Exhibit A-4
Cost Estimate to Drill and Complete	Exhibit A-4
Cost Estimate to Equip Well	Exhibit A-4
Cost Estimate for Production Facilities	Exhibit A-4
Geology	
Summary (including special considerations)	Exhibit B
Spacing Unit Schematic	Exhibit B-1
Gunbarrel/Lateral Trajectory Schematic	Exhibit B-5
Well Orientation (with rationale)	Exhibit B
Target Formation	Exhibit B
HSU Cross Section	Exhibit B-2
Depth Severance Discussion	N/A
Forms, Figures and Tables	DV CS

Received by OCD: 10/3/2023 4:01:46 PM	Page 4 of 97	
C-102	Exhibit A-2	
Tracts	Exhibit A-3	
Summary of Interests, Unit Recapitulation (Tracts)	Exhibit A-3	
General Location Map (including basin)	Exhibit B-1	
Well Bore Location Map	Exhibit B-2	
Structure Contour Map - Subsea Depth	Exhibit B-3	
Cross Section Location Map (including wells)	Exhibit B-2	
Cross Section (including Landing Zone)	Exhibit B-5	
Additional Information		
Special Provisions/Stipulations	N/A	
CERTIFICATION: I hereby certify that the information provided in this checklist is complete and accurate.		
Printed Name (Attorney or Party Representative):	Dana S. Hardy	
Signed Name (Attorney or Party Representative):	/s/ Dana S. Hardy	
Date:	10/3/2023	

Released to Imaging: 10/3/2023 4:38:20 PM

APPLICATION OF PERMIAN RESOURCES OPERATING, LLC TO EXTEND TIME TO COMMENCE DRILLING OPERATIONS, EDDY COUNTY, NEW MEXICO.

CASE NO. 24823 ORDER NO. R-22927

SELF-AFFIRMED STATEMENT OF DANA S. HARDY

- I am attorney in fact and authorized representative of Permian Resources Operating,
 LLC, the Applicant herein.
- 2. I am familiar with the Notice Letter attached as **Exhibit B-1** and caused the Notice Letter, along with the Application in this case, to be sent to the parties set out in the chart attached as **Exhibit B-2**.
- 3. Exhibit B-2 also provides the date each Notice Letter was sent and the date each return was received.
- 4. Copies of the certified mail green cards and white slips are attached as **Exhibit B-3** as supporting documentation for proof of mailing and the information provided on Exhibit B-2.
- 5. On September 17, 2024, I caused a notice to be published to all interested parties in the Carlsbad Current-Argus. An Affidavit of Publication from the Legal Clerk of the Carlsbad Current-Argus along with a copy of the notice publication, is attached as **Exhibit B-4**.
- 6. I understand this Self-Affirmed Statement will be used as written testimony in the subject cases. I affirm that my testimony above is true and correct and is made under penalty of perjury under the laws of the State of New Mexico. My testimony is made as of the date handwritten next to my signature below.

/s/ Dana S. Hardy
Dana S. Hardy

<u>September 25, 2024</u>

Date

Permian Resources Operating, LLC Case No. 24823 Exhibit B



HINKLE SHANOR LLP

P.O. BOX 2068

SANTA FE, NEW MEXICO 87504 505-982-4554 (FAX) 505-982-8623

WRITER: Dana S. Hardy, Partner dhardy@hinklelawfirm.com

September 11, 2024

<u>VIA CERTIFIED MAIL</u> RETURN RECEIPT REQUESTED

TO ALL PARTIES ENTITLED TO NOTICE

Re: Case Nos. 24823 & 24824 – Applications of Permian Resources Operating, LLC to Extend Time to Commence Drilling Operations, Eddy County, New Mexico.

To whom it may concern:

This letter is to advise you that the enclosed application was filed with the New Mexico Oil Conservation Division. The hearing will be conducted on **October 3, 2024**, beginning at 8:15 a.m.

The hearing will be conducted in a hybrid fashion, both virtually and in-person at the Energy, Minerals, Natural Resources Department, Wendell Chino Building, Pecos Hall, 1220 South St. Francis Drive, 1st Floor, Santa Fe, NM 87505. To participate virtually, see the instructions posted on the OCD Hearings website: https://www.emnrd.nm.gov/ocd/hearing-info/. You are not required to attend this hearing, but as an owner of an interest that may be affected by this application, you may appear and present testimony. Failure to appear at that time and become a party of record will preclude you from challenging the matter at a later date.

Pursuant to Division Rule 19.15.4.13.B, a party who intends to present evidence at the hearing shall file a pre-hearing statement and serve copies on other parties, or the attorneys of parties who are represented by counsel, at least four business days in advance of a scheduled hearing, but in no event later than 5:00 p.m. Mountain Time, on the Thursday preceding the scheduled hearing date. The must submitted through **OCD** E-Permitting statement be the (https://wwwapps.emnrd.nm.gov/ocd/ocdpermitting/) or via e-mail to ocd.hearings@emnrd.nm.gov and should include: the names of the parties and their attorneys, a concise statement of the case, the names of all witnesses the party will call to testify at the hearing, the approximate time the party will need to present its case, and identification of any procedural matters that are to be resolved prior to the hearing.

If you have any questions about this application, please contact Ryan Curry, Senior Landman at Permian Resources Operating, LLC, via e-mail at.ryan.curry@permianres.com if you have any questions regarding this matter.

Sincerely,	
/s/ Dana S. Hardy	
Dana S. Hardy	D

Enclosure

Permian Resources Operating, LLC Case No. 24823 Exhibit B-1

APPLICATION OF PERMIAN RESOURCES OPERATING, LLC TO EXTEND TIME TO COMMENCE DRILLING OPERATIONS, EDDY COUNTY, NEW MEXICO.

CASE NOS. 24823 & 24824 ORDER NO. R-22927 & 22928

NOTICE LETTER CHART

PARTY	NOTICE LETTER SENT	RETURN RECEIVED
3SD Holdings, LLC	09/12/24	USPS Tracking
221 Doran Road	9589 0710 5270 1152 5475 70	09/25/2024: Item delivered
Lovington, NM 88260		09/23/2024
Alpha Energy Partners, LLC	09/12/24	09/19/2024
PO Box 10701	9589 0710 5270 1152 5476 31	
Midland, TX 79702		
Borica Oil, Inc.	09/12/24	09/18/2024
PO Drawer H	9589 0710 5270 1152 5476 24	
Ft. Sumner, NM 88119		
Byron Bachschmid	09/12/24	09/18/2024
1800 Hereford Blvd.	9589 0710 5270 1152 5476 17	
Midland, TX 79705		
Marilyn Burcham	09/12/24	USPS Tracking
665 La Melodia Dr.	9589 0710 5270 1152 5476 00	09/25/2024: Item was
Las Cruces, NM 88011-7097		returned to sender on
		09/14/2024
Chisos, Ltd.	09/12/24	09/20/2024
3355 W. Alabama	9589 0710 5270 1152 5476 79	
Ste 1200-B		
Houston, TX 77098		
Drusilla C. Cieszinski, Trustee of the	09/12/24	09/19/2024
Cieszinski Trust UA dated May 15,	9589 0710 5270 1152 5476 62	
2007		
2737 81st Street		
Lubbock, TX 79423		
Jonathan M. Cieszinski	09/12/24	09/19/2024
2737 81 st Street	9589 0710 5270 1152 5476 55	
Lubbock, TX 79423		
Ashley Dean Crow	09/12/24	USPS Tracking
PO Box 97	9589 0710 5270 1152 5476 48	09/24/2024: Item delivered
Quanah, TX 79252		09/23/2024

Permian Resources Operating, LLC Case No. 24823 Exhibit B-2

APPLICATION OF PERMIAN RESOURCES OPERATING, LLC TO EXTEND TIME TO COMMENCE DRILLING OPERATIONS, EDDY COUNTY, NEW MEXICO.

CASE NOS. 24823 & 24824 ORDER NO. R-22927 & 22928

NOTICE LETTER CHART

Robert Levers Dale and Patricia Joan	09/12/24	09/20/2024
Dale, Co-Trustees of the Robert	9589 0710 5270 1152 5477 09	
Levers Dale and Patricia Joan Dale		
Trust		
15419 Peach Hill Rd.		
Saratoga, CA 95070		
DeVargas Street, LLC	09/12/24	09/18/2024
4613 Los Poblanos Cir NW	9589 0710 5270 1152 5477 23	
Albuquerque, NM 87107		
Devon Energy CO LP	09/12/24	09/23/2024
333 W. Sheridan Avenue	9589 0710 5270 1152 5477 16	
Oklahoma City, OK 73102		
Foundation Energy Fund V-B	09/12/24	09/23/2024
Holding, LLC	9589 0710 5270 1152 5457 43	
5057 Keller Springs Road		
Suite 650		
Addison, TX 75001		
Fredda C. Blair personal	09/12/24	USPS Tracking
representative of the Estate of L. Neil	9589 0710 5270 1152 5457 36	09/24/2024: Item delivered
Burcham		09/14/2024
6765 Brahman Rd.		
Las Cruces, NM 88012		
Hanson Operating Company, Inc.	09/12/24	09/19/2024
PO Box 1515	9589 0710 5270 1152 5457 29	
Roswell, NM 88202-1515		
T.Z. Jennings	09/12/24	09/19/2024
3968 Cottonwood Ln.	9589 0710 5270 1152 5457 67	
Roswell, NM 88203		
Charles J. Kinsolving, as separate	09/12/24	09/18/2024
property	9589 0710 5270 1152 5457 50	
HC 65 Box 209		
Crossroads, NM 88114		
Francis G. Tracey, III	09/12/24	09/19/2024
PO Box 868	9589 0710 5270 1152 5479 69	
Carlsbad, NM 88221-0868		

APPLICATION OF PERMIAN RESOURCES OPERATING, LLC TO EXTEND TIME TO COMMENCE DRILLING OPERATIONS, EDDY COUNTY, NEW MEXICO.

CASE NOS. 24823 & 24824 ORDER NO. R-22927 & 22928

NOTICE LETTER CHART


Patrick J. Morello and Alice M.	09/12/24	USPS Tracking
Morello, Trustees of the Patrick J.	9589 0710 5270 1152 5458 04	09/25/2024: Item delivered
Morello and Alice M. Morello Trust		09/16/2024
3534 Gettysburg Place		
Jefferson City, MO 65109		
Penroc Oil Corporation	09/12/24	09/19/2024
PO Box 2769	9589 0710 5270 1152 5457 76	
Hobbs, NM 88241		
Northern Oil and Gas, Inc.	09/12/24	09/23/2024
4350 Baker Rd.	9589 0710 5270 1152 5476 93	
Suite 400		
Minnetonka, MN 55343		
Rockport Oil and Gas, LLC	09/12/24	09/24/2024
800 Berring Dr.	9589 0710 5270 1152 5476 86	Returned to Sender
Suite 305		
Houston, TX 77057		
Jose E. Rodriguez	09/12/24	USPS Tracking 09/25/2024
PO Box 691284	9589 0710 5270 1152 5477 30	Item will be returned to
Houston, TX 77269-1284		sender

F 31	U.S. Postal Service™ CERTIFIED MAIL® RECEIPT Domestic Mail Only
547b	For delivery information, visit our website at www.usps.com*.
5270 1152	Certified Mail Fee \$ Extra Services & Fees (check box, add fee as appropriate) Return Receipt (hardcopy)
0770	Postage \$ Total Postage and Fees \$ Sent To
9589	Street and A, Alpha Energy Partners, LLC PO Box 10701 Midland, TX 79702 24823-24 PRO Silver Bar Ext
	PS Form 3800, January 2023 PSN 7530-02-000-9047 See Reverse for Instructions



Permian Resources Operating, LLC Case No. 24823 Exhibit B-3

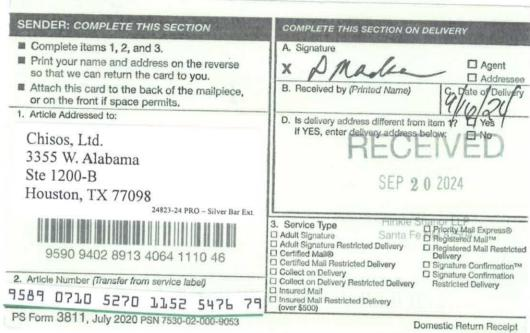
5476 24	U.S. Postal Service [™] CERTIFIED MAIL [®] RECEIPT Domestic Mail Only For delivery information, visit our website at www.usps.com [®] .
54	OFFICIANTISE
1152	Certified Mail Fee \$ Extra Services & Fees (check box, add fee as appropriate) Return Receipt (hardcopy)
5270	Return Receipt (electronic) \$ Cortified Mail Restricted Delivery \$ Adult Signature Required \$ Adult Signature Restricted Delivery \$ Postage
07.70	S Total Postage and Fees S
9589	Sent To Borica Oil, Inc. Street an PO Drawer H Ft. Sumner, NM 88119 City, Stat 24823-24 PRO Silver Bar Ext
	PS Form 3800, January 2023 PSN 7530-02-000-9047 See Reverse for Instructions



17	U.S. Postal Service [™] CERTIFIED MAIL [®] RECEIPT Domestic Mail Only
547b	For delivery information, visit our website at www.usps.com*.
5270 11.52	Certified Mail Fee \$ Extra Services & Fees (check box, add fee as appropriate) Return Receipt (nardcopy) Return Receipt (electronic) Certified Mail Restricted Delivery Adult Signature Required Adult Signature Restricted Delivery \$ Postage
9589 0710	City, State, 24823-24 PRO Silver Bar Ex
	PS Form 3800, January 2023 PSN 7530-02-000-9047 See Reverse for Instructions







55	U.S. Postal Service [™] CERTIFIED MAIL [®] RECEIPT Domestic Mail Only
5476	For delivery information, visit our website at www.usps.com®
12	OFFICIAL ASTE
57	Certified Mail Fee
17	SExtra Services & Fees (check box, add fee as appropriate) Return Receipt (thardcopy) \$
	Return Receipt (electronic) 5 Postmark Certified Mail Rastricted Delivery 5 Herei
5270	Adult Signature Required \$
	Postage
9	\$ Total Postage and Fees
0770	s
589	Sent To Jonathan M. Cieszinski 2737 81" Street Lubbock, TX 79423
5	Čity, Štate, Ži 24823-24 PRO Silver Bar Ext
	PS Form 3800, January 2023 PSN 7530-02-000-0047 See Reverse for Instructions

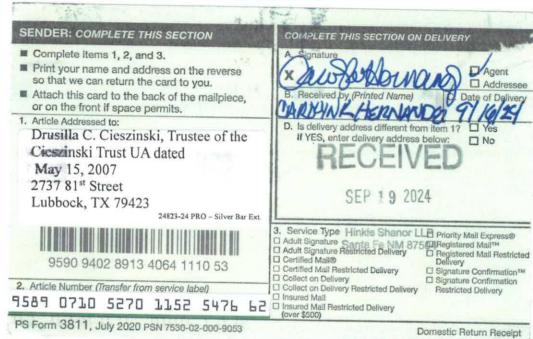










민의	CER	Postal Ser TIFIED N ic Mail Only	vice [™] IAIL® REC	CEIPT
76			visit our website	e at www.usps.com .
2	(FFI	CIAL	HIS MES
52	Certified Mail	Fee		100
11,	Return Rec	eipt (hardoopy)	add fee as appropriate) \$	
		eipt (electronic) all Restricted Delivery	\$	Postmark C Rere 2
527	A STATE OF THE PARTY OF THE PAR	sture Required sture Restricted Deliver	\$ y \$	JEI 1 2 2001
	Postage			/
7	Total Postag	e and Fees		1
1770	\$			100
88	Sent To Street and	UA dated May 15, 2007 2737 81 st Street	Trustee of the Cieszinski Tr	ust
95	City, State,	Lubbock, TX 79423	24823-24 PRO Silver Bar	Ext
	PS Form 38	00, January 2023	PSN 7530-02-000-0047	See Reverse for Instructions



F + 3	U.S. Postal Service™ CERTIFIED MAIL® RECEIPT Domestic Mail Only
2	For delivery information, visit our website at www.usps.com".
5457	OFFICIAL/SUSE
гu	Certified Mail Fee
115	Extra Services & Fees (check box, add fee as appropriate) [] Return Receipt (hardcopy) S. Destmark
	Return Receipt (electronic) \$ Postmark
5270	Adult Signature Required \$
L	Adult Signature Restricted Delivery \$
	s MAIN P
0770	Total Postage and Fees
	Sent To
589	Foundation Energy Fund V-B Holding, LLC Street and Apt Street and Apt Suite 650
0	City, State, ZIF 24823-24 PRO Silver bal Ext
	PS Form 3800, January 2023 PSN 7550 02-000-9047 See Reverse for Instructions



2 50	U.S. Postal Service [™] CERTIFIED MAIL [®] RECEIPT Domestic Mail Only
5457	For delivery information, visit our website at www.usps.com.
1152	Certified Mail Fee \$ Extra Services & Fees (check box, add fee as appropriate) Return Receipt (hardcopy) \$
5270	Return Receipt (electronic) \$ Certified Mail Restricted Delivery \$ Adult Signature Required \$ Adult Signature Restricted Delivery \$ Adult Signature Restricted Delivery \$
0770	Total Postage and Fees \$
9589	Sent To Charles J. Kinsolving, as separate property HC 65 Box 209 Crossroads, NM 88114 24823-24 PRO Silver Bar Ext
	PS Form 3800, January 2023 PSN 7530-07-000-9047 See Reverse for Instructions




n 1	U.S. Postal Service™ CERTIFIED MAIL® RECEIPT Domestic Mail Only		
5457	For delivery information, visit our website at www.usps.com*.		
54	OFFICIALZIVSE		
52	Certified Mail Fee		
115	Extra Services & Fees (check box, edd fee as appropriate) Return Receipt (hardcopy) \$		
5270	Return Receipt (electronic) \$ Postmark Certified Mail Restricted Delivery \$ Here Adult Signature Required \$		
	Postage \$ Total Postage and Fees		
0770	Total Postage and Fees		
0 69	Sent To Hanson Operating Company, Inc. Street a PO Box 1515		
95	Roswell, NM 88202-1515 City, Size 24823-24 PRO Silver Bar Ext		
	PS Form 3800, January 2023 PSN 7530-02-000-9047 See Reverse for Instructions		











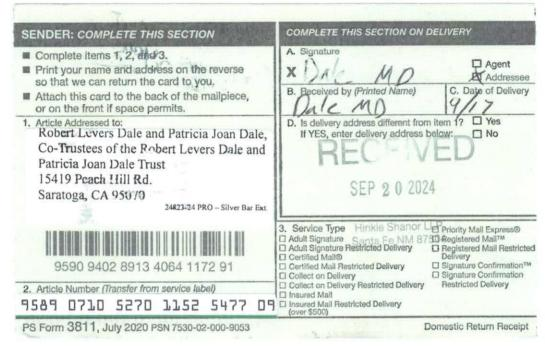




29 2	U.S. Postal Service™ CERTIFIED MAIL® RECEIPT Domestic Mail Only			
25	For delivery information, visit our website at www.usps.com .			
54	OFFICIALISE			
57	Certified Mail Fee			
17	Extra Services & Fees (check box, and fee as appropriate) Return Receipt (hardcopy) SEP 12 2024			
20	Return Receipt (electronic) \$ Postmark Certified Mail Restricted Delivery \$ Here			
5270	Adult Signature Required \$ Adult Signature Restricted Delivery \$			
0770	Adult Signature Restricted Delivery \$ Postage Total Postage and Fees			
	Total Postage and Fees			
	\$ Sent To			
589	Street and Apt. No., 3968 Cottonwood Ln. Roswell, NM 88203			
5	City, State, ZIP+48 24823-24 PRO Silver Bar Ext			
	PS Form 3800, January 2023 PSN 7530-02-000-9047 See Reverse for Instructions			



60	U.S. Postal Service™ CERTIFIED MAIL® RECEIPT Domestic Mail Only
5477	For delivery information, visit our website at www.usps.com".
5	OFFICIALDSES
152	Certified Mail Fee \$ Extra Services & Fees (sheck box, add fee as apdropriate)
Ä	Extra Services & Fees (check box, add fee as appropriate) Return Receipt (hardcopy) Return Receipt (electronic) SEP Postmark
5270	Certified Mail Restricted Delivery \$ Here Adult Signature Required \$ Adult Signature Restricted Delivery \$
	Postage \$
0770	Total Postage and Fees
	Sent To
589	Robert Levers Dale and Patricia Joan Dale, Co-Trustees of the Robert Levers Dale and Patricia Joan Dale Trust 15419 Peach Hill Rd. Saratoga, CA 95070
0	City, State 24823-24 PRO Silver Bar Ext
	PS Form 3800, January 2023 PSN 7530-02-000-9047 See Reverse for Instructions





HINKLE SHANOR LLP

ATTORNEYS AT LAW

POST OFFICE BOX 2068 SANTA FE. NEW MEXICO 87504



9589 0710 5270 1152 5476 86

DUERQUE NM 870



SEP 24 2024

Hinkle Shanor LLP Santa Fe NM 8/504

NIXIE FE 1 0009/19/24

RETURN TO SENDER NOT DELIVERABLE AS ADDRESSED

BC: 87504206868 *0768-02928-12-44 րեննարիիներիայներիների բարիայներին ինկի

Rockport Oil and Gas, LLC 800 Berring Dr. Suite 305 Houston, TX 77057

24823-24 PRO - Silver Bar Ext.



3180

Կլենեն թվում թվել Միկի արկվիլ եմ բկանուրկութե



USPS Tracking®

FAQs >

Tracking Number: Remove X

9589071052701152547730

Copy Add to Informed Delivery (https://informeddelivery.usps.com/)

Latest Update

This is a reminder to pick up your item before September 30, 2024 or your item will be returned on October 1, 2024. Please pick up the item at the HOUSTON, TX 77269 Post Office.

Get More Out of USPS Tracking:

USPS Tracking Plus®

Delivery Attempt

Reminder to pick up your item before September 30, 2024

HOUSTON, TX 77269 September 21, 2024

Available for Pickup

WILLOW PLACE 12955 WILLOW PLACE DR W HOUSTON TX 77070-9998 M-F 0730-1700; SAT 0730-1200 September 16, 2024, 1:08 pm

Arrived at USPS Regional Facility

SOUTH HOUSTON PROCESSING CENTER September 15, 2024, 3:41 am

In Transit to Next Facility

September 14, 2024

Departed USPS Facility

ALBUQUERQUE, NM 87101

Feedba



USPS Tracking®

FAQs >

Tracking Number:

Remove X

9589071052701152545804

Copy Add to Informed Delivery (https://informeddelivery.usps.com/)

Latest Update

Your item was delivered to an individual at the address at 2:35 pm on September 16, 2024 in JEFFERSON CITY, MO 65109.

Get More Out of USPS Tracking:

USPS Tracking Plus®

Delivered

Delivered, Left with Individual

JEFFERSON CITY, MO 65109 September 16, 2024, 2:35 pm

Arrived at USPS Regional Facility

COLUMBIA MO DISTRIBUTION CENTER September 15, 2024, 12:58 pm

In Transit to Next Facility

September 14, 2024

Departed USPS Facility

ALBUQUERQUE, NM 87101 September 12, 2024, 9:24 pm

Arrived at USPS Facility

ALBUQUERQUE, NM 87101 September 12, 2024, 9:12 pm =eedback



USPS Tracking®

FAQs >

Tracking Number:

Remove X

9589071052701152545736

Copy Add to Informed Delivery (https://informeddelivery.usps.com/)

Latest Update

Your item was delivered to an individual at the address at 1:03 pm on September 14, 2024 in LAS CRUCES, NM 88012.

Get More Out of USPS Tracking:

USPS Tracking Plus®

Delivered

Delivered, Left with Individual

LAS CRUCES, NM 88012 September 14, 2024, 1:03 pm

Arrived at USPS Regional Facility

EL PASO TX DISTRIBUTION CENTER September 13, 2024, 12:07 pm

Departed USPS Facility

ALBUQUERQUE, NM 87101 September 12, 2024, 9:24 pm

Arrived at USPS Facility

ALBUQUERQUE, NM 87101 September 12, 2024, 9:11 pm

Hide Tracking History

What Do USPS Tracking Statuses Mean? (https://faq.usps.com/s/article/Where-is-my-package)

Released to Imaging: 9/26/2024 8:55:39 AM

=eedback



USPS Tracking®

FAQs >

Tracking Number:

Remove X

9589071052701152547600

Copy Add to Informed Delivery (https://informeddelivery.usps.com/)

Latest Update

Your item was returned to the sender on September 14, 2024 at 12:30 pm in LAS CRUCES, NM 88011 because the addressee was not known at the delivery address noted on the package.

Get More Out of USPS Tracking:

USPS Tracking Plus®

Alert

Addressee Unknown

LAS CRUCES, NM 88011 September 14, 2024, 12:30 pm

Notice Left (No Authorized Recipient Available)

LAS CRUCES, NM 88011 September 14, 2024, 12:29 pm

Arrived at USPS Regional Facility

EL PASO TX DISTRIBUTION CENTER September 13, 2024, 12:07 pm

Departed USPS Facility

ALBUQUERQUE, NM 87101 September 12, 2024, 9:24 pm

Arrived at USPS Facility

ALBUQUERQUE, NM 87101

Feedbac



USPS Tracking®

FAQs >

Tracking Number:

Remove X

9589071052701152547570

Copy Add to Informed Delivery (https://informeddelivery.usps.com/)

Latest Update

Your item was picked up at the post office at 8:02 am on September 23, 2024 in LOVINGTON, NM 88260.

Get More Out of USPS Tracking:

USPS Tracking Plus®

Delivered

Delivered, Individual Picked Up at Post Office

LOVINGTON, NM 88260 September 23, 2024, 8:02 am

Reminder to Schedule Redelivery of your item

September 22, 2024

Notice Left (No Authorized Recipient Available)

LOVINGTON, NM 88260 September 17, 2024, 3:52 pm

In Transit to Next Facility

September 16, 2024

Held at Post Office, At Customer Request

LOVINGTON, NM 88260 September 16, 2024, 5:37 pm

Departed USPS Regional Facility

LUBBOCK TX DISTRIBUTION CENTER

Released to Imaging: 9/26/2024 8:55:39 AM

-eedback



USPS Tracking®

FAQs >

Tracking Number:

Remove X

9589071052701152547648

Copy Add to Informed Delivery (https://informeddelivery.usps.com/)

Latest Update

Your item was picked up at the post office at 3:54 pm on September 23, 2024 in QUANAH, TX 79252.

Get More Out of USPS Tracking:

USPS Tracking Plus®

Delivered

Delivered, Individual Picked Up at Post Office

QUANAH, TX 79252 September 23, 2024, 3:54 pm

Reminder to pick up your item before September 30, 2024

QUANAH, TX 79252 September 21, 2024

Available for Pickup

QUANAH 219 W 3RD ST QUANAH TX 79252-9998 M-F 0845-1600 September 20, 2024, 10:08 am

Available for Pickup

QUANAH 219 W 3RD ST QUANAH TX 79252-9998 M-F 0845-1600 Feedback

September 18, 2024, 11:03 am

Available for Pickup

QUANAH 219 W 3RD ST QUANAH TX 79252-9998 M-F 0845-1600 September 16, 2024, 1:51 pm

Arrived at Post Office

QUANAH, TX 79252 September 16, 2024, 1:50 pm

Available for Pickup

QUANAH 219 W 3RD ST QUANAH TX 79252-9998 M-F 0845-1600 September 16, 2024, 8:25 am

In Transit to Next Facility

September 15, 2024

Arrived at USPS Regional Facility

AMARILLO TX DISTRIBUTION CENTER September 14, 2024, 12:30 pm

Departed USPS Facility

ALBUQUERQUE, NM 87101 September 13, 2024, 8:10 am

Arrived at USPS Facility

ALBUQUERQUE, NM 87101 September 12, 2024, 10:11 pm

Hide Tracking History

What Do USPS Tracking Statuses Mean? (https://faq.usps.com/s/article/Where-is-my-package)

Text & Email Updates	~
USPS Tracking Plus®	~

AFFIDAVIT OF PUBLICATION

CARLSBAD CURRENT-ARGUS PO BOX 507 HUTCHINSON, KS 67504-0507

STATE OF NEW MEXICO } SS

Account Number: 94
Ad Number: 14

14190

Description:

Case #24823

Ad Cost:

\$101.17

Nicole Bitton, being first duly sworn, says:

That she is the Agent of the the Carlsbad Current-Argus, a Weekly newspaper of general circulation, printed and published in Carlsbad, Eddy County, New Mexico; that the publication, a copy of which is attached hereto, was published in said newspaper on the following dates:

September 17, 2024

That said newspaper was regularly issued and circulated on those dates.
SIGNED:

N Bitton

Agent

Subscribed to and sworn to me this 17th day of September

sete of NM Count

My commission expires:

& UNION

LATISHA ROMINE
Notary Public, State of New Mexico
Commission No. 1076333
My Commission Expires
05-12-2527

CARA DOUGLAS HINKLE SHANOR, LLP PO BOX 2068 Santa Fe, NM 87504

LEGAL NOTICE

This is to notify all interested parties, including3SD Holdings; Alpha Energy Partners: Borica Oil. Inc.; Byron Bachschmid; Marilyn Burcham; Chisos. Ltd.; Drusilla C. Cieszinski, Trustee of the Cieszinski Trust UA dated May 15. 2007; Jonathan M. Cieszinski; Ashley Dean Crow; Robert Levers Dale and Patricia John Dale, Co-Trustees of the Robert Levers Dale and Patricia John Dale, Co-Trustees of the Robert Levers Dale and Patricia Joan Dale Trust; DeVargas Street, LLC; Devon Energy CO LP; Foundation Energy Fund V-B Holding, LLC; Fredda C. Blair personal representative of the Estate of L. Neil Burcham; Hanson Operating Company, Inc.; T.Z. Jennings; Charles J. Kinsolving, as separate property; Francis G. Tracey, III; Patrick J. Morello and Alice M. Morello, Trustees of the Patrick J. Morello and Alice M.Morello Trust; Penroc Oil Corporation; Northern Oil & Gas, Inc.; Rockport Oil & Gas, LLC; Jose E. Rodriguez; and their successors and assigns, that the New Mexico Oil Conservation Division will conduct a hearing on an application submitted by Permian Resources Operating, LLC (Case No. 24823). The hearing will be conducted on October 3, 2024, in a hybrid fashion, both virtually and in-person at the Energy Minerals, Natural Resources Department, Wendell Chino Building, Pecos Hall, 1220 South St. Francis Drive, 1st Floor, Santa Fe, NM 87505. To participate virtually, see the instructions posted on the OCD Hearings website: https://www.emnrd.nm.gov/ocd/hearing-info/. The Division issued Order No. R-22927 (Order) on October 20, 2023. The Order: approved a 320-acre, more or less, standard horizontal spacing unit comprised of the N/2 S/2 of Sections 35 and 36. Township 19 South, Range 29 East, Eddy County, New Mexico (Unit); dedicated the Unit to the Silver Bar 35-36 Fed State Com 133H well (Weil); and designated Applicant as the operator of the Unit and the Well within one year of the date of the Order. Applicant requests that the Division extend the deadline to commence drilling the Well until October 20, 2025. The Well i

14190-Published in the Carlsbad Current-Argus on Sep 17, 2024.

Permian Resources Operating, LLC Case No. 24823 Exhibit B-4