State of New Mexico Incident ID

Incident ID	nAPP2104360123
District RP	
Facility ID	
Application ID	

Page 1 of 12

Site Assessment/Characterization

This information must be provided to the appropriate district office no later than 90 days after the release discovery date.

What is the shallowest depth to groundwater beneath the area affected by the release?	_50 (ft bgs)	
Did this release impact groundwater or surface water?	☐ Yes ⊠ No	
Are the lateral extents of the release within 300 feet of a continuously flowing watercourse or any other significant watercourse?		
Are the lateral extents of the release within 200 feet of any lakebed, sinkhole, or playa lake (measured from the ordinary high-water mark)?	☐ Yes ⊠ No	
Are the lateral extents of the release within 300 feet of an occupied permanent residence, school, hospital, institution, or church?		
Are the lateral extents of the release within 500 horizontal feet of a spring or a private domestic fresh water well used by less than five households for domestic or stock watering purposes?	☐ Yes ⊠ No	
Are the lateral extents of the release within 1000 feet of any other fresh water well or spring?	☐ Yes ⊠ No	
Are the lateral extents of the release within incorporated municipal boundaries or within a defined municipal fresh water well field?	☐ Yes ⊠ No	
Are the lateral extents of the release within 300 feet of a wetland?	☐ Yes ⊠ No	
Are the lateral extents of the release overlying a subsurface mine?	☐ Yes ⊠ No	
Are the lateral extents of the release overlying an unstable area such as karst geology?	⊠ Yes □ No	
Are the lateral extents of the release within a 100-year floodplain?		
Did the release impact areas not on an exploration, development, production, or storage site?	☐ Yes ⊠ No	
Attach a comprehensive report (electronic submittals in .pdf format are preferred) demonstrating the lateral and vertical extents of soil contamination associated with the release have been determined. Refer to 19.15.29.11 NMAC for specifics.		
Characterization Report Checklist: Each of the following items must be included in the report.		
Scaled site map showing impacted area, surface features, subsurface features, delineation points, and monitoring wells. Field data Data table of soil contaminant concentration data Depth to water determination Determination of water sources and significant watercourses within ½-mile of the lateral extents of the release Boring or excavation logs Photographs including date and GIS information Topographic/Aerial maps Laboratory data including chain of custody		

If the site characterization report does not include completed efforts at remediation of the release, the report must include a proposed remediation plan. That plan must include the estimated volume of material to be remediated, the proposed remediation technique, proposed sampling plan and methods, anticipated timelines for beginning and completing the remediation. The closure criteria for a release are contained in Table 1 of 19.15.29.12 NMAC, however, use of the table is modified by site- and release-specific parameters.

Received by OCD: 3/8/2021 11:19:17 AM Form C-141 State of New Mexico Page 4 Oil Conservation Division Incident ID nAPP2104360123
District RP
Facility ID
Application ID

I hereby certify that the information given above is true and complete to the best of my knowledge and understand that pursuant to OCD rules and regulations all operators are required to report and/or file certain release notifications and perform corrective actions for releases which may endanger public health or the environment. The acceptance of a C-141 report by the OCD does not relieve the operator of liability should their operations have failed to adequately investigate and remediate contamination that pose a threat to groundwater, surface water, human health or the environment. In addition, OCD acceptance of a C-141 report does not relieve the operator of responsibility for compliance with any other federal, state, or local laws and/or regulations.				
Printed Name: Laci Luig	Title: ESH Specialist			
Signature: Qac'	Date: 3/8/2021			
email: lluig@cimarex.com	Telephone: (432) 208-3035			
OCD Only				
Received by: Cristina Eads	Date: 03/08/2021			

Page 3 of 12

Incident ID	nAPP2104360123
District RP	
Facility ID	
Application ID	

Closure

The responsible party must attach information demonstrating they have complied with all applicable closure requirements and any conditions or directives of the OCD. This demonstration should be in the form of a comprehensive report (electronic submittals in .pdf format are preferred) including a scaled site map, sampling diagrams, relevant field notes, photographs of any excavation prior to backfilling, laboratory data including chain of custody documents of final sampling, and a narrative of the remedial activities. Refer to 19.15.29.12 NMAC.

Closure Report Attachment Checklist: Each of the following in	•			
☐ A scaled site and sampling diagram as described in 19.15.29.11 NMAC				
Photographs of the remediated site prior to backfill or photos of the liner integrity if applicable (Note: appropriate OCD District office must be notified 2 days prior to liner inspection)				
Laboratory analyses of final sampling (Note: appropriate ODC	C District office must be notified 2 days prior to final sampling)			
☐ Description of remediation activities				
and regulations all operators are required to report and/or file certain may endanger public health or the environment. The acceptance of	ations. The responsible party acknowledges they must substantially anditions that existed prior to the release or their final land use in			
Printed Name: Laci Luig	Title: ESH Specialist			
Signature:	Date: 3/8/2021			
email: lluig@cimarex.com	Telephone: (432) 208-3035			
OCD Only				
Received by: Cristina Eads	ved by:Cristina Eads Date:03/08/2021			
	of liability should their operations have failed to adequately investigate and water, human health, or the environment nor does not relieve the responsible for regulations.			
Closure Approved by:	Date:06/30/2021			
Printed Name: Cristina Eads	Title: Environmental Specialist			

From: <u>Laci Luig</u>

To: Hamlet, Robert, EMNRD; Cristina.Eads@state.nm.us; BLM SPILL (blm nm cfo spill@blm.gov);

"mike.bratcher@state.nm.us"

Cc: Gloria Garza

Subject: Liner Inspection - nAPP2102146660 Crescent Hale 10 Battery

Date: Friday, February 26, 2021 11:22:34 AM

Attachments: <u>image001.jpq</u>

A liner inspection is scheduled for the Crescent Hale 10 Battery on Tuesday, March 2nd at 4pm (MST).

Incident ID: nAPP2102146660

Thank you,

Laci Luig (432) 208-3035

From: Gloria Garza <ggarza@cimarex.com>
Sent: Wednesday, January 20, 2021 8:14 PM

To: Hamlet, Robert, EMNRD <Robert.Hamlet@state.nm.us>; Cristina.Eads@state.nm.us; BLM SPILL (blm_nm_cfo_spill@blm.gov) <blm_nm_cfo_spill@blm.gov>; 'mike.bratcher@state.nm.us' <mike.bratcher@state.nm.us>

Cc: Laci Luig < lluig@cimarex.com>

Subject: Cimarex Reportable Spill - Crescent Hale 10 Fed Battery

We had a release at the Crescent Hale 10 Fed Battery. A leak developed on a **4" IPC dump line due to corrosion causing a** release of 20 barrels of produced water onto a lined containment, all fluids were recovered. The line has been replaced and the containment is scheduled to be cleaned.



A c-141 will be submitted online.

Please call with any questions.


Thank you,

Gloria Garza


Cimarex Energy Co.














































District I
1625 N. French Dr., Hobbs, NM 88240
Phone: (575) 393-6161 Fax: (575) 393-0720

District II 811 S. First St., Artesia, NM 88210 Phone: (575) 748-1283 Fax: (575) 748-9720

District III 1000 Rio Brazos Rd., Aztec, NM 87410 Phone:(505) 334-6178 Fax:(505) 334-6170

1220 S. St Francis Dr., Santa Fe, NM 87505 Phone:(505) 476-3470 Fax:(505) 476-3462

State of New Mexico Energy, Minerals and Natural Resources Oil Conservation Division 1220 S. St Francis Dr. **Santa Fe, NM 87505**

CONDITIONS

Action 20002

CONDITIONS

Operator:	OGRID:
CIMAREX ENERGY CO.	215099
600 N. Marienfeld Street	Action Number:
Midland, TX 79701	20002
	Action Type:
	[C-141] Release Corrective Action (C-141)

CONDITIONS

Created By	Condition	Condition Date
ceads	None	6/30/2021