Page 6

Oil Conservation Division

Incident ID	NRM2023059703
District RP	
Facility ID	
Application ID	

Page 1 of 98

# Closure

The responsible party must attach information demonstrating they have complied with all applicable closure requirements and any conditions or directives of the OCD. This demonstration should be in the form of a comprehensive report (electronic submittals in .pdf format are preferred) including a scaled site map, sampling diagrams, relevant field notes, photographs of any excavation prior to backfilling, laboratory data including chain of custody documents of final sampling, and a narrative of the remedial activities. Refer to 19.15.29.12 NMAC.

 Closure Report Attachment Checklist: Each of the following items must be included in the closure report.

 ✓
 A scaled site and sampling diagram as described in 19.15.29.11 NMAC

 ✓
 Photographs of the remediated site prior to backfill or photos of the liner integrity if applicable (Note: appropriate OCD District office must be notified 2 days prior to liner inspection)

 ✓
 Laboratory analyses of final sampling (Note: appropriate ODC District office must be notified 2 days prior to final sampling)

 $\square$  Description of remediation activities

I hereby certify that the information given above is true and complete to the best of my knowledge and understand that pursuant to OCD rules and regulations all operators are required to report and/or file certain release notifications and perform corrective actions for releases which may endanger public health or the environment. The acceptance of a C-141 report by the OCD does not relieve the operator of liability should their operations have failed to adequately investigate and remediate contamination that pose a threat to groundwater, surface water, human health or the environment. In addition, OCD acceptance of a C-141 report does not relieve the operator of responsibility for compliance with any other federal, state, or local laws and/or regulations. The responsible party acknowledges they must substantially restore, reclaim, and re-vegetate the impacted surface area to the conditions that existed prior to the release or their final land use in accordance with 19.15.29.13 NMAC including notification to the OCD when reclamation and re-vegetation are complete.

Printed Name: Chase Settle	Title: Rep Safety & Environmental Sr
Signature: <u>Chase Settle</u>	Date: 06/30/2022
email: Chase Settle	Telephone: 575-748-1471
OCD Only	
Received by: <u>Robert Hamlet</u>	Date: <u>11/2/2022</u>
	of liability should their operations have failed to adequately investigate and water, human health, or the environment nor does not relieve the responsible or regulations.
Closure Approved by: <u><i>Robert Hamlet</i></u>	Date: <u>11/2/2022</u>
Printed Name: Robert Hamlet	Title: Environmental Specialist - Advanced



EOG Resources, Inc. Artesia Division Office 104 S. 4<sup>th</sup> Street Artesia, N. M. 88210

June 30, 2022

NMOCD District II

Re: Jackson B #5 Battery P-1-17S-30E Eddy County, NM Incident #NRM2023059703 Incident #NAB1733430085/2RP-4495

EOG Resources, Inc. is submitting the enclosed Closure Report for the above referenced site. The report is being submitted in reference to Incident #NRM2023059703 and #NAB173340085, and although the report addresses both sites as they were inadvertently remediated simultaneously, each will have a separate submission of the C-141 Closure Form in the NMOCD system.

If you have any questions, feel free to contact me at (575) 748-1471.

Respectfully,

Chase Settle

Chase Settle Rep Safety & Environmental Sr EOG Resources, Inc.

Jackson B #5 Battery Remediation Work Plan #NRM2023059703 & #NAB1733430085



June 30, 2022

Jackson B #5 Battery

eog resources

**Closure Report** 

P-1-17S-30E

Eddy County, NM

June 30, 2022

NRM2023059703

NAB1733430085



	5 Battery <b>(Decog resources</b> ) n Work Plan 059703 & #NAB1733430085	June 3	0, 2022
I.	Table of Contents	1	
II.	NAB1733430085 Background	1	
III.	Depth to Groundwater Investigation	1	
IV.	Remedial Activities Completed	1	

#### Appendices:

Appendix A: C-141 Closure

- Appendix B: 2021 Status Update
- Appendix C: Confirmation Summary Reports
- Appendix D: Historical Burnett Release Documents
- Appendix E: NMOCD Correspondence and Notifications



June 30, 2022

## #NRM2023059703 & #NAB1733430085

### I. Location

Jackson B #5 Battery

Remediation Work Plan

From the intersection of US HWY 82 and Square Lake Road (CR 220), head north on Square Lake Road for 3.2 miles, then turn east on the lease road for a quarter of mile, then turn south for an 1/8<sup>th</sup> of a mile to the location.

### II. NAB1733430085 Background

During facility maintenance, historical impaction was discovered under the oil tanks that were located in the unlined portion of the battery. EOG initially had no knowledge of a previous Incident at the facility, however during the divestiture process of wells within the area, it was discovered that a release within the battery had been attributed to a well which produced to that facility. Therefore, the Incident had not been discovered during the initial searches when the historical impacts were discovered. The Incident was identified as NAB1733430085, which only had a C-141 Initial on file with NMOCD. We also received no further documentation from Burnett Oil Co. after correspondence with their environmental representative.

#### III. Depth to Groundwater Investigation

As discussed within the 2021 Status Update (Appendix B) which was submitted through email to NMOCD, EOG performed a depth to groundwater exploratory boring to confirm that groundwater was indeed beyond 100 feet deep. This stipulation was part of the approval of the Remediation Plan approval received from NMOCD in January of 2021, or to use the most stringent guidelines of Table 1.

#### IV. Remedial Actions Completed

Prior to submission of the Characterization/Remediation Plan in November 2020, the excavated area within the tank battery had been remediated to Table 1 standards. Therefore, the remaining activities to be conducted was the bioremediation of the stockpiled soils in the lined treatment cells on the adjacent production pad. These soils were treated the final time as discussed in the 2021 Status Update document, then additional water was added as needed to keep the microbes functioning to continue with the breakdown of the hydrocarbons.

EOG had the treated soil sampled on two separate occasions by a third-party environmental consultant, in September of 2021 and April of 2022. The Confirmation Summary Reports are included as Appendix C. During both events, cells within the treatment areas continued to show signs of TPH impaction above the reclamation standards of New Mexico Administrative Code (NMAC) 19.15.29.13, specifically DRO and MRO.

Due to this battery, and the wells which produced to it, being procured by another operator at the end of 2021, it was imperative to get the open excavation at the facility backfilled. This would reduce any ongoing safety risks as well as allow full access for the new operator to their facility, including to the lact unit. It was determined that the best course of action was to send the stockpiled soil to a NMOCD approved disposal facility after it had not completed bioremediation by the April 2022 confirmation sampling event. The open excavation within the battery was backfilled with clean, non-contaminated material and the liner was extended as far south as possible where a new berm was built at an existing power pole. These activities are documented in Appendix C as the third-party environmental consultant oversaw the completion of the project.

Due to the disposal of all the excavated soil, and completed backfill of the excavation, EOG hereby requests Closure of Incidents NRM2023059703 and NAB1733430085.

Jackson B #5 Battery

Remediation Work Plan

#NRM2023059703 & #NAB1733430085

Page 6 of 98

June 30, 2022

# Appendix A C-141 Closure

Page 6

Oil Conservation Division

Incident ID	NRM2023059703
District RP	
Facility ID	
Application ID	

Page 7 of 98

## Closure

The responsible party must attach information demonstrating they have complied with all applicable closure requirements and any conditions or directives of the OCD. This demonstration should be in the form of a comprehensive report (electronic submittals in .pdf format are preferred) including a scaled site map, sampling diagrams, relevant field notes, photographs of any excavation prior to backfilling, laboratory data including chain of custody documents of final sampling, and a narrative of the remedial activities. Refer to 19.15.29.12 NMAC.

 Closure Report Attachment Checklist: Each of the following items must be included in the closure report.

 ✓
 A scaled site and sampling diagram as described in 19.15.29.11 NMAC

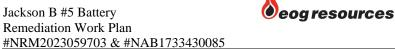
 ✓
 Photographs of the remediated site prior to backfill or photos of the liner integrity if applicable (Note: appropriate OCD District office must be notified 2 days prior to liner inspection)

 ✓
 Laboratory analyses of final sampling (Note: appropriate ODC District office must be notified 2 days prior to final sampling)

 ✓
 Description of remediation activities

I hereby certify that the information given above is true and complete to the best of my knowledge and understand that pursuant to OCD rules and regulations all operators are required to report and/or file certain release notifications and perform corrective actions for releases which may endanger public health or the environment. The acceptance of a C-141 report by the OCD does not relieve the operator of liability should their operations have failed to adequately investigate and remediate contamination that pose a threat to groundwater, surface water, human health or the environment. In addition, OCD acceptance of a C-141 report does not relieve the operator of responsibility for compliance with any other federal, state, or local laws and/or regulations. The responsible party acknowledges they must substantially restore, reclaim, and re-vegetate the impacted surface area to the conditions that existed prior to the release or their final land use in accordance with 19.15.29.13 NMAC including notification to the OCD when reclamation and re-vegetation are complete.

Printed Name: Chase Settle	Title: Rep Safety & Environmental Sr						
Signature: Chase Settle	Date: 06/30/2022						
email: Chase Settle	Telephone: 575-748-1471						
OCD Only							
Received by: Date:							
Closure approval by the OCD does not relieve the responsible party of liability should their operations have failed to adequately investigate and remediate contamination that poses a threat to groundwater, surface water, human health, or the environment nor does not relieve the responsible party of compliance with any other federal, state, or local laws and/or regulations.							
Closure Approved by:	Date:						
Printed Name:	Title:						



June 30, 2022

# Appendix B 2021 Status Update

From:	Katie Jamison
То:	Eads, Cristina, EMNRD
Cc:	Chase Settle
Subject:	EOG Resources: Jackson B #5 Battery Update (nRM2023059703)
Date:	Wednesday, August 4, 2021 9:05:12 AM
Attachments:	JacksonB #5 Battery Update nRM2023059703.pdf
	image002.png

Ms. Eads,

I wanted to provide an update on the Jackson B #5 Battery (nRM2023059703) bioremediation project. EOG appreciates NMOCD working with us as we develop new methods and procedures to cut our carbon footprint while still accomplishing environmental remediations so we want to keep NMOCD up to date with the progress of these projects. I've attached the update to this email, but if it needs to go through the submission portal please let me know and I'll submit it through there. We will be sending some more updates on some other sites within the next week or two, so we wanted to determine the correct process. If there are any questions or suggestions don't hesitate to contact to me.

Thank you,

Katie Jamison

Safety & Environmental Manager EOG Resources, Inc – Artesia NM Division 105 S. Fourth Street Artesia, NM 88210

Cell: 575-513-9915 Office: 575-748-4193





EOG Resources, Inc. Artesia Division Office 104 S. 4<sup>th</sup> Street Artesia, N. M. 88210

July 27, 2021

NMOCD District II 811 S. First St. Artesia, NM 88210

Re: Jackson B #5 Battery P-1-17S-30E Eddy County, NM Incident #NRM2023059703

EOG Resources, Inc. is submitting the enclosed remediation work plan UPDATE for the above referenced site. The update is being submitted in reference to the work plan approved on January 21, 2021.

If you have any questions, feel free to call me at (575) 748-1471.

Respectfully,

- Sittle

Chase Settle Rep Safety & Environmental Sr EOG Resources, Inc.



July 27, 2021

Jackson B #5 Battery

**Remediation Work Plan Update** 

P-1-17S-30E

Eddy County, NM

July 27, 2021

NRM2023059703

energy opportunity growth

Released to Imaging: 11/2/2022 11:06:00 AM

Jackson B # Remediation #NRM2023	n Work Plan Update July	27,
	Table of Contents	
I.	Original Scope of Work	1
II.	Updated Actions Completed	.1
III.	Ground Water	1

Appendix A: Map

Appendix B: Driller Log

Received by OCD: 6/30/2022 9:35:58 AM

2021



### I. Original Scope of Work (submitted November 13, 2020)

Stockpiled soils have already begun bioremediation procedures with a microbial product (Liquid Remediact). The bioremediation product was administered to the stockpiled material on September 23, 2020. This consisted of mixing 50 gallons of the product with 500 gallons of water and applying the mixture to the soil within the lined and bermed treatment cells. The impacted material is in approximately a 1-1 ½ foot lift. In order to create greater contact with the mixture, the soil was lightly disked with a tractor and plow the day after application. Based on the treatment date, EOG proposes to perform the first confirmation sampling of the bioremediated soil in January 2021. 5 point composite samples will be collected with 1 sample representative of 100 cubic yards of soil. Once all samples confirm that soils are below the requirements of NMAC 19.15.29.13, they will be used to backfill the excavation. If the soils have not remediated by the January 2021 sampling, another application of the microbial product will be applied in March 2021 with sampling to occur in June 2021.

#### II. Updated Actions Completed

The initial plan submitted called to have confirmation samples taken in January of 2021, however with approval of the plan not occurring until January 21st of that month, and with the stipulation of drilling for depth to water or using the most stringent levels in Table 1, it was decided to determine the depth to water information before further actions were taken. Also, no additional application of Liquid Remediact was completed in March 2021. The only actions taken on the site was the agitation of soil and application of fresh water, 500 gallons when needed, to keep the microbes performing the bioremediation process, this was completed twice monthly beginning the first of March 2021 and continued until the week of July 9th. On July 15, 2021, a preliminary site visit was conducted in which hydrocarbon impacts were still evidenced in the treated soil by olfactory and visual methods, although much milder than at the time of initial excavation. With impacts remaining, EOG decided to apply another treatment of Liquid Remediact. On July 23, 2021, 30 gallons of Liquid Remediact was added to 300 gallons of fresh water and applied across the soils within the treatment cell. The amount of Liquid Remediact was reduced due to information we had received from the product representative, the reduction in hydrocarbon concentration after the initial treatment, and the available supply on-hand. During conversations with the product representative, it was mentioned that the product does not need to be applied more than once because the microorganisms never die and disappear but simply dry up or slow down, but always remain, so to reinvigorate them all that has to be done is the reapplication of moisture. With that knowledge and the stockpile on-hand, it was decided to treat the cell with the 30 available gallons.

The plan post July treatment is to continue agitating the soil on a bi-weekly basis and applying fresh water (500 gallons) when needed to keep the microbes from drying out. After 45 days, perform another visual/olfactory assessment of the site, and if the soils appear to have bioremediated then perform soil sampling at the stipulated sampling frequency of one sample representing no greater than 25 yards. If the visual/olfactory assessment still show signs of hydrocarbon impaction, fewer samples over a broader range may still need to be collected so current levels can be determined.

#### III. Ground Water

EOG already had a similar in situ bioremediation project with established treatment wells at depths greater than 50 feet below grade surface within 3/10ths of a mile, so depth to groundwater was known to be greater than 50 feet. However, with the concern raised by NMOCD in the approval stipulations for the Jackson B #5 Battery, EOG decided to contract Talon LPE to perform an exploratory boring within a half mile of the site. Talon LPE mobilized on May 18, 2021, at a site within a half mile of the Jackson B #5 Battery, where they extended a soil boring to 125 feet below surface grade. The boring remained open for a minimum of 72 hours, at which time Talon performed an inspection and determined that no groundwater was present or had been encountered.

Jackson B #5 Battery Remediation Work Plan Update #NRM2023059703



July 27, 2021

# Appendix A Map

energy opportunity growth

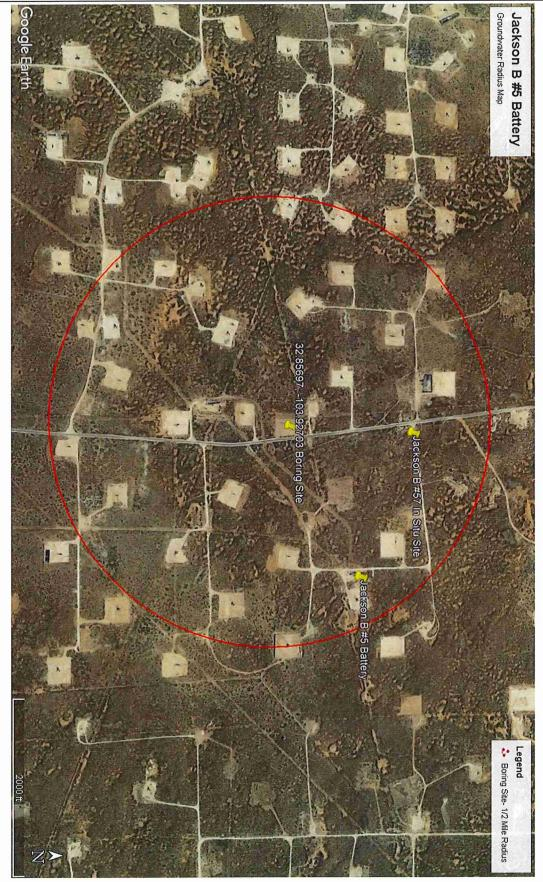
Released to Imaging: 11/2/2022 11:06:00 AM

Received by OCD: 6/30/2022 9:35:58 AM

Jackson B #5 Battery Remediation Work Plan Update #NRM2023059703



July 27, 2021



Jackson B #5 Battery Remediation Work Plan Update #NRM2023059703



July 27, 2021

# Appendix B Driller Log

Released to Imaging: 11/2/2022 11:06:00 AM

TALON	
3 (LPE	

Project No.: 700438.238.01

Site Name: Jackson B #59

Location: Eddy County, New Mexico

Date: 5/18/2021

Boring Number: B-1

# **BORING LOG**

Weather: Clear, Temp.: 75°F Logger: D. Adkins Field Instrument: NA

Latitude: 32.85697 N

Longitude: -103.92703 W

Driller: D. Londagin **Rig Type: Reich Drill** Bit Size: 5-7/8" Drilling Method: Air Rotary

Sample Retrieval Method: Drill Cuttings

Time	Lab Sample Collected	Sample Interval (ft)	Sample Recovery (ft)	nscs	Composition (%)	Sample Material/Comments Include composition, color, grain size, moisture, hardness, plasticity, density	Hydrocarbon Odor	PID (ppm)
		0-30'				Red/brown fine Sand (SP)	<u>None</u> Slight Mod. Strong	
		30-40'				Red/brown fine Sand (SP) with varying amounts of silt and caliche	Mod. Strong	
		40-80'				Dry, dark red/brown sandy Silts (SM)	<u>None</u> Slight Mod. Strong	
		80-125'				Red/brown fine Sand (SP)	<u>None</u> Slight Mod. Strong	
						TD 125'	None Slight Mod. Strong	
							None Slight Mod. Strong	
							None Slight Mod. Strong	
							None Slight Mod. Strong	
							None Slight Mod. Strong	
							None Slight Mod. Strong	
							None Slight Mod. Strong	
							None Slight Mod. Strong	
Surfac	e Eleva	tion:		1				

Received by OCD: 6/30/2022 9:35:58 AM

Logger Initials: DJA

Page of Jackson B #5 Battery Remediation Work Plan #NRM2023059703 & #NAB1733430085

June 30, 2022

# **Appendix C** Confirmation Summary Reports

eoq resources



June 2, 2022

Chase Settle EOG Resources, Inc. 105 South 4<sup>th</sup> Street Artesia, New Mexico 88210

#### Re: Site Summary Jackson B 5 Battery Incident Number NRM2023059703 & NAB1733430085 Confirmation Sampling and Backfill Summary

Mr. Settle:

Ensolum, LLC (Ensolum) presents the following Site Summary to EOG Resources, Inc. (EOG) detailing soil sampling activities of the previously bioremediated stockpile at the Jackson B 5 Battery (Site) to determine if the stockpile is suitable for use as backfill material at the Site for Incident Number NRM2023059703 & NAB173430085. The Site is located in Unit P, Section 1, Township 17 South, Range 30 East in Eddy County, New Mexico (Figure 1).

On April 12, 2022, Ensolum personnel collected 20 composite soil samples, C1 through C20, within the locations presented on Figure 1. The 5- point composite soil samples were collected at depths ranging from the surface of the stockpile to 1 foot below ground surface (bgs), immediately above the poly liner. The 5-point composite samples were collected by placing five equivalent aliquots of soil into a 1-gallon, resealable plastic bag and homogenizing the samples by thoroughly mixing. Soil from the composite soil samples was field screened for volatile aromatic hydrocarbons, utilizing a calibrated photo-ionization detector (PID), and chloride, using Hach<sup>®</sup> chloride QuanTab<sup>®</sup> test strips.

The soil samples were placed directly into pre-cleaned glass jars, labeled with the location, date, time, sampler name, method of analysis, and immediately placed on ice. The soil samples were transported via courier at or below 4 degrees Celsius (°C) under strict chain-of-custody (COC) procedures to Hall Environmental Analysis Laboratories (HEAL) in Albuquerque, New Mexico, for analysis of benzene, tolune, ethylbenzene, and total xylenes (BTEX) following United States Environmental Protection Agency (EPA) Method 8021B; total petroleum hydrocarbsons (TPH)-gasoline range organics (GRO), TPH-diesel range organics (DRO), and TPH-oil range organics (ORO) following EPA Method 8015M/D; and chloride following EPA Method 300.0.

All composite soil samples indicated benzene, BTEX, and chloride concentrations were compliant with the New Mexico Oil Conservation Division (NMOCD) Table 1 Closure Criteria and the reclamation standard applied in the top 4 feet of soil; however, TPH concentrations exceeded the Site Closure Criteria and TPH concentrations exceed the reclamation requirment for the top 4 feet of soil. The soil sample results are summarized in Table 1 and laboratory analytical reports are included in Appendix A.

Following a review of the data, EOG determined the stockpile was not suitable for backfill. As such the soil was transported to Lea Land disposal facility. The excavation within the battery at the Site was backfilled with locally procured backfill material, recontoured to match Site conditions, and the poly liner was installed for completion of the battery liner. Photographic documentation was completed and a photographic log is included in Appedix B.

Ensolum, LLC | Environmental, Engineering & Hydrogeologic Consultants 705 W. Wadley, Suite 210 | Midland, TX 78209 | ensolum.com Texas PG Firm No. 50588 | Texas PE Firm No. F-21843 Received by OCD: 6/30/2022 9:35:58 AM

Jackson B 5 Battery

If you have any questions or comments, please contact Ms. Ashley Ager at (970) 946-1093 or aager@ensolum.com.

Sincerely, Ensolum, LLC

Nouissey

Tacoma Morrissey Senior Geologist

Ashley L. ager


Ashley Ager, M.S., P.G. Program Director

Appendices:

Figure 1Site and Sample Location MapTable 1Soil Analytical ResultsAppendix ALaboratory Analytical Report and Chain of Custody DocumentationAppendix BPhotographic Log



FIGURES





# TABLES

.

Released to Imaging: 11/2/2022 11:06:00 AM

# **ENSOLUM**

TABLE 1 SOIL SAMPLE ANALYTICAL RESULTS Jackson B 5 Battery EOG Resources, Inc. Eddy County, New Mexico										
Sample I.D.	Sample Date	Sample Depth (feet bgs)	Benzene (mg/kg)	Total BTEX (mg/kg)	TPH GRO (mg/kg)	TPH DRO (mg/kg)	TPH ORO (mg/kg)	GRO+DRO (mg/kg)	Total TPH (mg/kg)	Chloride (mg/kg)
NMOCD Table 1 C	losure Criteria (	NMAC 19.15.29)	10	50	NE	NE	NE	1,000	2,500	20,000
				Ass	essment Soil Sar	nples	1	I	1	
C1	04/12/2022	0.5-1	<0.024	<0.09	<4.7	280	460	280	740	200
C2	04/12/2022	0.5-1	<0.023	<0.09	<4.7	420	590	420	1,010	420
C3	04/12/2022	0.5-1	<0.024	<0.10	<4.8	770	1,100	770	1,870	270
C4	04/12/2022	0.5-1	<0.024	<0.10	<4.8	1,600	470	1,600	2,070	330
C5	04/12/2022	0.5-1	<0.023	<0.09	<4.7	2,100	2,900	2,100	5,000	320
C6	04/12/2022	0.5-1	<0.024	<0.10	<4.9	800	1,500	800	2,300	200
C7	04/12/2022	0.5-1	<0.024	<0.10	<4.9	700	1,300	700	2,000	300
C8	04/12/2022	0.5-1	<0.023	<0.09	<4.6	810	1,400	810	2,210	160
C9	04/12/2022	0.5-1	<0.025	<0.10	<5.0	740	1,400	740	2,140	170
C10	04/12/2022	0.5-1	<0.024	<0.10	<4.8	830	1,500	830	2,330	180
C11	04/12/2022	0.5-1	<0.025	<0.10	<4.9	570	1,000	570	1,570	160
C12	04/12/2022	0.5-1	<0.024	<0.10	<4.8	1,100	1,600	1,100	2,700	280
C13	04/12/2022	0.5-1	<0.025	<0.10	<5.0	1,500	2,100	1,500	3,600	480
C14	04/12/2022	0.5-1	<0.024	<0.10	<4.8	910	1,500	910	2,410	160
C15	04/12/2022	0.5-1	<0.024	<0.10	<4.8	1,000	1,600	1,000	2,600	330
C16	04/12/2022	0.5-1	<0.024	<0.10	<4.9	680	1,200	680	1,880	250
C17	04/12/2022	0.5-1	<0.025	<0.10	<5.0	720	1,100	720	1,820	520
C18	04/12/2022	0.5-1	<0.025	<0.10	<4.9	710	1,200	710	1,910	320
C19	04/12/2022	0.5-1	<0.023	<0.09	<4.6	530	870	530	1,400	370
C20	04/12/2022	0.5-1	<0.023	<0.09	<4.7	42.0	99.0	42.0	141	95.0

Notes:

bgs: below ground surface

mg/kg: milligrams per kilogram

NMOCD: New Mexico Oil Conservation Division

BTEX: Benzene, Toluene, Ethylbenzene, and Xylenes

Concentrations in bold exceed the NMOCD Table 1 Closure Criteria or reclamation standard where applicable.

GRO: Gasoline Range Organics DRO: Diesel Range Organics ORO: Oil Range Organics TPH: Total Petroleum Hydrocarbon



## APPENDIX A Laboratory Analytical Report and Chain of Custody Documentation



April 27, 2022

Chase Settle EOG 105 South Fourth Street Artesia, NM 88210 TEL: FAX:

RE: Jackson B 5 Battery

OrderNo.: 2204724

Hall Environmental Analysis Laboratory

TEL: 505-345-3975 FAX: 505-345-4107

Website: www.hallenvironmental.com

4901 Hawkins NE

Albuquerque, NM 87109

Dear Chase Settle:

Hall Environmental Analysis Laboratory received 20 sample(s) on 4/15/2022 for the analyses presented in the following report.

These were analyzed according to EPA procedures or equivalent. To access our accredited tests please go to www.hallenvironmental.com or the state specific web sites. In order to properly interpret your results, it is imperative that you review this report in its entirety. See the sample checklist and/or the Chain of Custody for information regarding the sample receipt temperature and preservation. Data qualifiers or a narrative will be provided if the sample analysis or analytical quality control parameters require a flag. When necessary, data qualifiers are provided on both the sample analysis report and the QC summary report, both sections should be reviewed. All samples are reported, as received, unless otherwise indicated. Lab measurement of analytes considered field parameters that require analysis within 15 minutes of sampling such as pH and residual chlorine are qualified as being analyzed outside of the recommended holding time.

Please don't hesitate to contact HEAL for any additional information or clarifications.

ADHS Cert #AZ0682 -- NMED-DWB Cert #NM9425 -- NMED-Micro Cert #NM0901

Sincerely,

ander

Andy Freeman Laboratory Manager 4901 Hawkins NE Albuquerque, NM 87109

### Hall Environmental Analysis Laboratory, Inc.

Lab Order 2204724

Date Reported: 4/27/2022

CLIENT: EOG		Cli	ient Sample II	<b>D:</b> C1	l	
Project: Jackson B 5 Battery		(	Collection Dat	<b>e:</b> 4/1	12/2022 9:15:00 AM	
Lab ID: 2204724-001	Matrix: SOIL		<b>Received Dat</b>	<b>e:</b> 4/1	15/2022 8:00:00 AM	
Analyses	Result	RL	Qual Units	DF	Date Analyzed	Batch
EPA METHOD 300.0: ANIONS					Analys	t: CAS
Chloride	200	60	mg/Kg	20	4/21/2022 3:34:57 AM	66958
EPA METHOD 8015M/D: DIESEL RANGE	ORGANICS				Analys	t: <b>ED</b>
Diesel Range Organics (DRO)	280	9.9	mg/Kg	1	4/20/2022 8:32:52 PM	66891
Motor Oil Range Organics (MRO)	460	50	mg/Kg	1	4/20/2022 8:32:52 PM	66891
Surr: DNOP	76.8	51.1-141	%Rec	1	4/20/2022 8:32:52 PM	66891
EPA METHOD 8015D: GASOLINE RANGE	E				Analys	t: BRM
Gasoline Range Organics (GRO)	ND	4.7	mg/Kg	1	4/18/2022 1:53:00 PM	66887
Surr: BFB	105	37.7-212	%Rec	1	4/18/2022 1:53:00 PM	66887
EPA METHOD 8021B: VOLATILES					Analys	t: BRM
Benzene	ND	0.024	mg/Kg	1	4/18/2022 1:53:00 PM	66887
Toluene	ND	0.047	mg/Kg	1	4/18/2022 1:53:00 PM	66887
Ethylbenzene	ND	0.047	mg/Kg	1	4/18/2022 1:53:00 PM	66887
Xylenes, Total	ND	0.095	mg/Kg	1	4/18/2022 1:53:00 PM	66887
Surr: 4-Bromofluorobenzene	86.4	70-130	%Rec	1	4/18/2022 1:53:00 PM	66887

Refer to the QC Summary report and sample login checklist for flagged QC data and preservation information.

**Qualifiers:** 

- \* Value exceeds Maximum Contaminant Level. D Sample Diluted Due to Matrix
- Н Holding times for preparation or analysis exceeded
- ND Not Detected at the Reporting Limit
- PQL Practical Quanitative Limit
- % Recovery outside of range due to dilution or matrix interference S
- В Analyte detected in the associated Method Blank
- Е Estimated value
- J Analyte detected below quantitation limits
- Р Sample pH Not In Range
- RL Reporting Limit

Page 1 of 24

Analytical Report Lab Order 2204724

Date Reported: 4/27/2022

CLIENT: EOG		Cl	ient Sample II	<b>D:</b> C2	2					
Project: Jackson B 5 Battery	Collection Date: 4/12/2022 9:25:00 AM									
Lab ID: 2204724-002	Matrix: SOIL         Received Date: 4/15/2022 8:00:00 A									
Analyses	Result	RL	Qual Units	DF	Date Analyzed	Batch				
EPA METHOD 300.0: ANIONS					Analyst	: CAS				
Chloride	420	60	mg/Kg	20	4/21/2022 3:47:22 AM	66958				
EPA METHOD 8015M/D: DIESEL RANGE	ORGANICS				Analyst	: ED				
Diesel Range Organics (DRO)	420	49	mg/Kg	5	4/20/2022 10:06:58 PM	66891				
Motor Oil Range Organics (MRO)	590	250	mg/Kg	5	4/20/2022 10:06:58 PM	66891				
Surr: DNOP	114	51.1-141	%Rec	5	4/20/2022 10:06:58 PM	66891				
EPA METHOD 8015D: GASOLINE RANGE	E				Analyst	: BRM				
Gasoline Range Organics (GRO)	ND	4.7	mg/Kg	1	4/18/2022 2:13:00 PM	66887				
Surr: BFB	101	37.7-212	%Rec	1	4/18/2022 2:13:00 PM	66887				
EPA METHOD 8021B: VOLATILES					Analyst	: BRM				
Benzene	ND	0.023	mg/Kg	1	4/18/2022 2:13:00 PM	66887				
Toluene	ND	0.047	mg/Kg	1	4/18/2022 2:13:00 PM	66887				
Ethylbenzene	ND	0.047	mg/Kg	1	4/18/2022 2:13:00 PM	66887				
Xylenes, Total	ND	0.094	mg/Kg	1	4/18/2022 2:13:00 PM	66887				
Surr: 4-Bromofluorobenzene	82.7	70-130	%Rec	1	4/18/2022 2:13:00 PM	66887				

Refer to the QC Summary report and sample login checklist for flagged QC data and preservation information.

Qualifiers:

- \* Value exceeds Maximum Contaminant Level.D Sample Diluted Due to Matrix
- H Holding times for preparation or analysis exceeded
- ND Not Detected at the Reporting Limit
- PQL Practical Quanitative Limit
- S % Recovery outside of range due to dilution or matrix interference
- B Analyte detected in the associated Method Blank
- E Estimated value
- J Analyte detected below quantitation limits
- P Sample pH Not In Range
- RL Reporting Limit

Page 2 of 24

## Hall Environmental Analysis Laboratory, Inc.

Lab Order 2204724

Date Reported: 4/27/2022

CLIENT: EOG	Client Sample ID: C3									
<b>Project:</b> Jackson B 5 Battery	Collection Date: 4/12/2022 9:40:00 AM									
Lab ID: 2204724-003	Matrix: SOIL		Recei	ved Dat	<b>e:</b> 4/1	5/2022 8:00:00 AM				
Analyses	Result	RL	Qual	Units	DF	Date Analyzed	Batch			
EPA METHOD 300.0: ANIONS						Analyst	: CAS			
Chloride	270	60		mg/Kg	20	4/21/2022 3:59:46 AM	66958			
EPA METHOD 8015M/D: DIESEL RANGE	ORGANICS					Analyst	: ED			
Diesel Range Organics (DRO)	770	94		mg/Kg	10	4/19/2022 1:57:18 AM	66891			
Motor Oil Range Organics (MRO)	1100	470		mg/Kg	10	4/19/2022 1:57:18 AM	66891			
Surr: DNOP	0	51.1-141	S	%Rec	10	4/19/2022 1:57:18 AM	66891			
EPA METHOD 8015D: GASOLINE RANGE	E					Analyst	: BRM			
Gasoline Range Organics (GRO)	ND	4.8		mg/Kg	1	4/18/2022 2:32:00 PM	66887			
Surr: BFB	101	37.7-212		%Rec	1	4/18/2022 2:32:00 PM	66887			
EPA METHOD 8021B: VOLATILES						Analyst	BRM			
Benzene	ND	0.024		mg/Kg	1	4/18/2022 2:32:00 PM	66887			
Toluene	ND	0.048		mg/Kg	1	4/18/2022 2:32:00 PM	66887			
Ethylbenzene	ND	0.048		mg/Kg	1	4/18/2022 2:32:00 PM	66887			
Xylenes, Total	ND	0.097		mg/Kg	1	4/18/2022 2:32:00 PM	66887			
Surr: 4-Bromofluorobenzene	84.3	70-130		%Rec	1	4/18/2022 2:32:00 PM	66887			

Refer to the QC Summary report and sample login checklist for flagged QC data and preservation information.

**Qualifiers:** 

- \* Value exceeds Maximum Contaminant Level. D Sample Diluted Due to Matrix
- Н Holding times for preparation or analysis exceeded
- ND Not Detected at the Reporting Limit
- PQL Practical Quanitative Limit
- % Recovery outside of range due to dilution or matrix interference S
- Analyte detected in the associated Method Blank В
- Е Estimated value
- J Analyte detected below quantitation limits
- Р Sample pH Not In Range
- RL Reporting Limit

Page 3 of 24

### Hall Environmental Analysis Laboratory, Inc.

Lab Order 2204724

Date Reported: 4/27/2022

CLIENT: EOG	Client Sample ID: C4									
<b>Project:</b> Jackson B 5 Battery	Collection Date: 4/12/2022 9:55:00 AM									
Lab ID: 2204724-004	Matrix: SOIL		Recei	ved Dat	<b>e:</b> 4/1	15/2022 8:00:00 AM				
Analyses	Result	RL	Qual	Units	DF	Date Analyzed	Batch			
EPA METHOD 300.0: ANIONS						Analys	t: CAS			
Chloride	330	60		mg/Kg	20	4/21/2022 4:37:01 AM	66958			
EPA METHOD 8015M/D: DIESEL RANG	E ORGANICS					Analys	t: ED			
Diesel Range Organics (DRO)	1600	94		mg/Kg	10	4/19/2022 2:21:35 AM	66891			
Motor Oil Range Organics (MRO)	1900	470		mg/Kg	10	4/19/2022 2:21:35 AM	66891			
Surr: DNOP	0	51.1-141	S	%Rec	10	4/19/2022 2:21:35 AM	66891			
EPA METHOD 8015D: GASOLINE RANG	GE					Analys	t: BRM			
Gasoline Range Organics (GRO)	ND	4.8		mg/Kg	1	4/18/2022 2:52:00 PM	66887			
Surr: BFB	107	37.7-212		%Rec	1	4/18/2022 2:52:00 PM	66887			
EPA METHOD 8021B: VOLATILES						Analys	t: BRM			
Benzene	ND	0.024		mg/Kg	1	4/18/2022 2:52:00 PM	66887			
Toluene	ND	0.048		mg/Kg	1	4/18/2022 2:52:00 PM	66887			
Ethylbenzene	ND	0.048		mg/Kg	1	4/18/2022 2:52:00 PM	66887			
Xylenes, Total	ND	0.096		mg/Kg	1	4/18/2022 2:52:00 PM	66887			
Surr: 4-Bromofluorobenzene	87.2	70-130		%Rec	1	4/18/2022 2:52:00 PM	66887			

Refer to the QC Summary report and sample login checklist for flagged QC data and preservation information.

**Qualifiers:** 

- \* Value exceeds Maximum Contaminant Level. D Sample Diluted Due to Matrix
- Н Holding times for preparation or analysis exceeded
- ND Not Detected at the Reporting Limit
- PQL Practical Quanitative Limit
- % Recovery outside of range due to dilution or matrix interference S
- Analyte detected in the associated Method Blank В
- Е Estimated value
- J Analyte detected below quantitation limits
- Р Sample pH Not In Range
- RL Reporting Limit

Page 4 of 24

## Hall Environmental Analysis Laboratory, Inc.

Lab Order 2204724

Date Reported: 4/27/2022

CLIENT: EOG		Client Sample ID: C5								
Project: Jackson B	5 Battery		(	Collec	tion Dat	<b>e:</b> 4/1	2/2022 10:10:00 AM			
Lab ID: 2204724-0	05	Matrix: SOIL		Rece	ived Dat	<b>e:</b> 4/1	5/2022 8:00:00 AM			
Analyses		Result	RL	Qua	l Units	DF	Date Analyzed	Batch		
EPA METHOD 300.0	: ANIONS						Analys	t: MRA		
Chloride		320	60		mg/Kg	20	4/21/2022 3:13:39 PM	66958		
EPA METHOD 8015	M/D: DIESEL RAN	IGE ORGANICS					Analys	t: ED		
Diesel Range Organics	s (DRO)	2100	98		mg/Kg	10	4/19/2022 2:46:00 AM	66891		
Motor Oil Range Organ	nics (MRO)	2900	490		mg/Kg	10	4/19/2022 2:46:00 AM	66891		
Surr: DNOP		0	51.1-141	S	%Rec	10	4/19/2022 2:46:00 AM	66891		
EPA METHOD 8015	D: GASOLINE RA	NGE					Analys	t: BRM		
Gasoline Range Organ	ics (GRO)	ND	4.7		mg/Kg	1	4/18/2022 3:12:00 PM	66887		
Surr: BFB		102	37.7-212		%Rec	1	4/18/2022 3:12:00 PM	66887		
EPA METHOD 8021	B: VOLATILES						Analys	t: BRM		
Benzene		ND	0.023		mg/Kg	1	4/18/2022 3:12:00 PM	66887		
Toluene		ND	0.047		mg/Kg	1	4/18/2022 3:12:00 PM	66887		
Ethylbenzene		ND	0.047		mg/Kg	1	4/18/2022 3:12:00 PM	66887		
Xylenes, Total		ND	0.093		mg/Kg	1	4/18/2022 3:12:00 PM	66887		
Surr: 4-Bromofluorok	penzene	86.7	70-130		%Rec	1	4/18/2022 3:12:00 PM	66887		

Refer to the QC Summary report and sample login checklist for flagged QC data and preservation information.

**Qualifiers:** 

- \* Value exceeds Maximum Contaminant Level. D Sample Diluted Due to Matrix
- Н Holding times for preparation or analysis exceeded
- ND Not Detected at the Reporting Limit
- PQL Practical Quanitative Limit
- % Recovery outside of range due to dilution or matrix interference S
- Analyte detected in the associated Method Blank В
- Е Estimated value
- J Analyte detected below quantitation limits
- Р Sample pH Not In Range
- RL Reporting Limit

Page 5 of 24

## Hall Environmental Analysis Laboratory, Inc.

Lab Order 2204724

Date Reported: 4/27/2022

CLIENT: EOG	Client Sample ID: C6							
Project: Jackson B 5 Battery		(	Collec	tion Dat	<b>e:</b> 4/1	12/2022 10:20:00 AM		
Lab ID: 2204724-006	Matrix: SOIL		Recei	ved Dat	e: 4/1	15/2022 8:00:00 AM		
Analyses	Result	RL	Qual	Units	DF	Date Analyzed	Batch	
EPA METHOD 300.0: ANIONS						Analys	t: MRA	
Chloride	200	60		mg/Kg	20	4/21/2022 4:15:41 PM	66958	
EPA METHOD 8015M/D: DIESEL RAN	GE ORGANICS					Analys	t: <b>ED</b>	
Diesel Range Organics (DRO)	800	100		mg/Kg	10	4/19/2022 3:10:17 AM	66891	
Motor Oil Range Organics (MRO)	1500	500		mg/Kg	10	4/19/2022 3:10:17 AM	66891	
Surr: DNOP	0	51.1-141	S	%Rec	10	4/19/2022 3:10:17 AM	66891	
EPA METHOD 8015D: GASOLINE RAI	NGE					Analys	t: BRM	
Gasoline Range Organics (GRO)	ND	4.9		mg/Kg	1	4/18/2022 3:32:00 PM	66887	
Surr: BFB	99.3	37.7-212		%Rec	1	4/18/2022 3:32:00 PM	66887	
EPA METHOD 8021B: VOLATILES						Analys	t: BRM	
Benzene	ND	0.024		mg/Kg	1	4/18/2022 3:32:00 PM	66887	
Toluene	ND	0.049		mg/Kg	1	4/18/2022 3:32:00 PM	66887	
Ethylbenzene	ND	0.049		mg/Kg	1	4/18/2022 3:32:00 PM	66887	
Xylenes, Total	ND	0.097		mg/Kg	1	4/18/2022 3:32:00 PM	66887	
Surr: 4-Bromofluorobenzene	83.5	70-130		%Rec	1	4/18/2022 3:32:00 PM	66887	

Refer to the QC Summary report and sample login checklist for flagged QC data and preservation information.

**Qualifiers:** 

- \* Value exceeds Maximum Contaminant Level. D Sample Diluted Due to Matrix
- Н Holding times for preparation or analysis exceeded
- ND Not Detected at the Reporting Limit
- PQL Practical Quanitative Limit
- % Recovery outside of range due to dilution or matrix interference S
- В Analyte detected in the associated Method Blank
- Е Estimated value
- J Analyte detected below quantitation limits
- Р Sample pH Not In Range
- RL Reporting Limit

Page 6 of 24

## Hall Environmental Analysis Laboratory, Inc.

Lab Order 2204724

Date Reported: 4/27/2022

CLIENT: EOG	Client Sample ID: C7								
<b>Project:</b> Jackson B 5 Battery		(	Collec	tion Dat	<b>e:</b> 4/1	2/2022 10:35:00 AM			
Lab ID: 2204724-007	Matrix: SOIL		Recei	ved Dat	<b>e:</b> 4/1	5/2022 8:00:00 AM			
Analyses	Result	RL	Qual	Units	DF	Date Analyzed	Batch		
EPA METHOD 300.0: ANIONS						Analys	t: MRA		
Chloride	300	60		mg/Kg	20	4/21/2022 4:28:05 PM	66958		
EPA METHOD 8015M/D: DIESEL RANG	GE ORGANICS					Analys	t: <b>ED</b>		
Diesel Range Organics (DRO)	700	96		mg/Kg	10	4/19/2022 3:34:43 AM	66891		
Motor Oil Range Organics (MRO)	1300	480		mg/Kg	10	4/19/2022 3:34:43 AM	66891		
Surr: DNOP	0	51.1-141	S	%Rec	10	4/19/2022 3:34:43 AM	66891		
EPA METHOD 8015D: GASOLINE RAN	IGE					Analys	t: BRM		
Gasoline Range Organics (GRO)	ND	4.9		mg/Kg	1	4/18/2022 4:50:00 PM	66887		
Surr: BFB	103	37.7-212		%Rec	1	4/18/2022 4:50:00 PM	66887		
EPA METHOD 8021B: VOLATILES						Analys	t: BRM		
Benzene	ND	0.024		mg/Kg	1	4/18/2022 4:50:00 PM	66887		
Toluene	ND	0.049		mg/Kg	1	4/18/2022 4:50:00 PM	66887		
Ethylbenzene	ND	0.049		mg/Kg	1	4/18/2022 4:50:00 PM	66887		
Xylenes, Total	ND	0.097		mg/Kg	1	4/18/2022 4:50:00 PM	66887		
Surr: 4-Bromofluorobenzene	83.8	70-130		%Rec	1	4/18/2022 4:50:00 PM	66887		

Refer to the QC Summary report and sample login checklist for flagged QC data and preservation information.

**Qualifiers:** 

- \* Value exceeds Maximum Contaminant Level. D Sample Diluted Due to Matrix
- Н Holding times for preparation or analysis exceeded
- ND Not Detected at the Reporting Limit
- PQL Practical Quanitative Limit
- % Recovery outside of range due to dilution or matrix interference S
- В Analyte detected in the associated Method Blank
- Е Estimated value
- J Analyte detected below quantitation limits
- Р Sample pH Not In Range
- RL Reporting Limit

Page 7 of 24

## Hall Environmental Analysis Laboratory, Inc.

Lab Order 2204724

Date Reported: 4/27/2022

CLIENT: EOG	Client Sample ID: C8									
Project: Jackson B 5 Battery	Collection Date: 4/12/2022 11:45:00 AM									
Lab ID: 2204724-008	Matrix: SOIL		Recei	ved Dat	<b>e:</b> 4/1	15/2022 8:00:00 AM				
Analyses	Result	RL	Qual	Units	DF	Date Analyzed	Batch			
EPA METHOD 300.0: ANIONS						Analys	t: MRA			
Chloride	160	60		mg/Kg	20	4/21/2022 4:40:30 PM	66958			
EPA METHOD 8015M/D: DIESEL RAN	GE ORGANICS					Analys	t: ED			
Diesel Range Organics (DRO)	810	95		mg/Kg	10	4/19/2022 3:59:10 AM	66891			
Motor Oil Range Organics (MRO)	1400	480		mg/Kg	10	4/19/2022 3:59:10 AM	66891			
Surr: DNOP	0	51.1-141	S	%Rec	10	4/19/2022 3:59:10 AM	66891			
EPA METHOD 8015D: GASOLINE RAM	NGE					Analys	t: BRM			
Gasoline Range Organics (GRO)	ND	4.6		mg/Kg	1	4/18/2022 5:10:00 PM	66887			
Surr: BFB	99.8	37.7-212		%Rec	1	4/18/2022 5:10:00 PM	66887			
EPA METHOD 8021B: VOLATILES						Analys	t: BRM			
Benzene	ND	0.023		mg/Kg	1	4/18/2022 5:10:00 PM	66887			
Toluene	ND	0.046		mg/Kg	1	4/18/2022 5:10:00 PM	66887			
Ethylbenzene	ND	0.046		mg/Kg	1	4/18/2022 5:10:00 PM	66887			
Xylenes, Total	ND	0.092		mg/Kg	1	4/18/2022 5:10:00 PM	66887			
Surr: 4-Bromofluorobenzene	84.4	70-130		%Rec	1	4/18/2022 5:10:00 PM	66887			

Refer to the QC Summary report and sample login checklist for flagged QC data and preservation information.

**Qualifiers:** 

- \* Value exceeds Maximum Contaminant Level. D Sample Diluted Due to Matrix
- Н Holding times for preparation or analysis exceeded
- ND Not Detected at the Reporting Limit
- PQL Practical Quanitative Limit
- % Recovery outside of range due to dilution or matrix interference S
- В Analyte detected in the associated Method Blank
- Е Estimated value
- J Analyte detected below quantitation limits
- Р Sample pH Not In Range
- RL Reporting Limit

Page 8 of 24

## Hall Environmental Analysis Laboratory, Inc.

Lab Order 2204724

Date Reported: 4/27/2022

CLIENT: EOG		Cl	ient S	ample I	<b>D:</b> C9	)	
<b>Project:</b> Jackson B 5 Battery		(	Collec	tion Dat	<b>e:</b> 4/1	12/2022 11:00:00 AM	
Lab ID: 2204724-009	Matrix: SOIL	15/2022 8:00:00 AM					
Analyses	Result	RL	Qual	Units	DF	Date Analyzed	Batch
EPA METHOD 300.0: ANIONS						Analys	t: MRA
Chloride	170	60		mg/Kg	20	4/21/2022 4:52:54 PM	66958
EPA METHOD 8015M/D: DIESEL RANGE	ORGANICS					Analys	t: <b>ED</b>
Diesel Range Organics (DRO)	740	95		mg/Kg	10	4/19/2022 4:23:21 AM	66891
Motor Oil Range Organics (MRO)	1400	470		mg/Kg	10	4/19/2022 4:23:21 AM	66891
Surr: DNOP	0	51.1-141	S	%Rec	10	4/19/2022 4:23:21 AM	66891
EPA METHOD 8015D: GASOLINE RANG	E					Analys	t: BRM
Gasoline Range Organics (GRO)	ND	5.0		mg/Kg	1	4/18/2022 5:29:00 PM	66887
Surr: BFB	101	37.7-212		%Rec	1	4/18/2022 5:29:00 PM	66887
EPA METHOD 8021B: VOLATILES						Analys	t: BRM
Benzene	ND	0.025		mg/Kg	1	4/18/2022 5:29:00 PM	66887
Toluene	ND	0.050		mg/Kg	1	4/18/2022 5:29:00 PM	66887
Ethylbenzene	ND	0.050		mg/Kg	1	4/18/2022 5:29:00 PM	66887
Xylenes, Total	ND	0.10		mg/Kg	1	4/18/2022 5:29:00 PM	66887
Surr: 4-Bromofluorobenzene	83.7	70-130		%Rec	1	4/18/2022 5:29:00 PM	66887

Refer to the QC Summary report and sample login checklist for flagged QC data and preservation information.

**Qualifiers:** 

- \* Value exceeds Maximum Contaminant Level. D Sample Diluted Due to Matrix
- Н Holding times for preparation or analysis exceeded
- ND Not Detected at the Reporting Limit
- PQL Practical Quanitative Limit
- % Recovery outside of range due to dilution or matrix interference S
- Analyte detected in the associated Method Blank В
- Е Estimated value
- J Analyte detected below quantitation limits
- Р Sample pH Not In Range
- RL Reporting Limit

Page 9 of 24

Hall Environmental Analysis Laboratory, Inc.

Analytical Report Lab Order 2204724

Date Reported: 4/27/2022

CLIENT: EOG	Client Sample ID: C10								
Project: Jackson B 5 Battery	Collection Date: 4/12/2022 11:20:00 AM								
Lab ID: 2204724-010	Matrix: SOIL         Received Date: 4/15/2022 8:00:00 AM								
Analyses	Result	RL	Qual	Units	DF	Date Analyzed	Batch		
EPA METHOD 300.0: ANIONS						Analyst	: MRA		
Chloride	180	61		mg/Kg	20	4/21/2022 5:05:18 PM	66958		
EPA METHOD 8015M/D: DIESEL RANGE	ORGANICS					Analyst	ED:		
Diesel Range Organics (DRO)	830	96		mg/Kg	10	4/19/2022 4:47:38 AM	66891		
Motor Oil Range Organics (MRO)	1500	480		mg/Kg	10	4/19/2022 4:47:38 AM	66891		
Surr: DNOP	0	51.1-141	S	%Rec	10	4/19/2022 4:47:38 AM	66891		
EPA METHOD 8015D: GASOLINE RANGE	E					Analyst	BRM		
Gasoline Range Organics (GRO)	ND	4.8		mg/Kg	1	4/18/2022 5:49:00 PM	66887		
Surr: BFB	108	37.7-212		%Rec	1	4/18/2022 5:49:00 PM	66887		
EPA METHOD 8021B: VOLATILES						Analyst	BRM		
Benzene	ND	0.024		mg/Kg	1	4/18/2022 5:49:00 PM	66887		
Toluene	ND	0.048		mg/Kg	1	4/18/2022 5:49:00 PM	66887		
Ethylbenzene	ND	0.048		mg/Kg	1	4/18/2022 5:49:00 PM	66887		
Xylenes, Total	ND	0.097		mg/Kg	1	4/18/2022 5:49:00 PM	66887		
Surr: 4-Bromofluorobenzene	86.2	70-130		%Rec	1	4/18/2022 5:49:00 PM	66887		

Refer to the QC Summary report and sample login checklist for flagged QC data and preservation information.

Qualifiers: \* Value exceeds Maximum Contaminant Level.

- D Sample Diluted Due to Matrix
- H Holding times for preparation or analysis exceeded
- ND Not Detected at the Reporting Limit
- PQL Practical Quanitative Limit
- S % Recovery outside of range due to dilution or matrix interference
- B Analyte detected in the associated Method Blank
- E Estimated value
- J Analyte detected below quantitation limits
- P Sample pH Not In Range
- RL Reporting Limit

Page 10 of 24

## Hall Environmental Analysis Laboratory, Inc.

Lab Order 2204724

Date Reported: 4/27/2022

CLIENT: EOG		Cli	ient Sa	ample II	<b>D:</b> C1	1		
Project: Jackson B 5 Battery	Collection Date: 4/12/2022 11:35:00 AM							
Lab ID: 2204724-011	Matrix: SOIL Received Date: 4/15/20							
Analyses	Result	RL	Qual	Units	DF	Date Analyzed	Batch	
EPA METHOD 300.0: ANIONS						Analys	t: MRA	
Chloride	160	61		mg/Kg	20	4/21/2022 5:17:42 PM	66958	
EPA METHOD 8015M/D: DIESEL RANGE	ORGANICS					Analys	t: <b>ED</b>	
Diesel Range Organics (DRO)	570	91		mg/Kg	10	4/19/2022 5:11:41 AM	66891	
Motor Oil Range Organics (MRO)	1000	460		mg/Kg	10	4/19/2022 5:11:41 AM	66891	
Surr: DNOP	0	51.1-141	S	%Rec	10	4/19/2022 5:11:41 AM	66891	
EPA METHOD 8015D: GASOLINE RANGE	E					Analys	t: BRM	
Gasoline Range Organics (GRO)	ND	4.9		mg/Kg	1	4/18/2022 6:09:00 PM	66887	
Surr: BFB	103	37.7-212		%Rec	1	4/18/2022 6:09:00 PM	66887	
EPA METHOD 8021B: VOLATILES						Analys	t: BRM	
Benzene	ND	0.025		mg/Kg	1	4/18/2022 6:09:00 PM	66887	
Toluene	ND	0.049		mg/Kg	1	4/18/2022 6:09:00 PM	66887	
Ethylbenzene	ND	0.049		mg/Kg	1	4/18/2022 6:09:00 PM	66887	
Xylenes, Total	ND	0.099		mg/Kg	1	4/18/2022 6:09:00 PM	66887	
Surr: 4-Bromofluorobenzene	85.5	70-130		%Rec	1	4/18/2022 6:09:00 PM	66887	

Refer to the QC Summary report and sample login checklist for flagged QC data and preservation information.

**Qualifiers:** 

- \* Value exceeds Maximum Contaminant Level. D Sample Diluted Due to Matrix
- H Holding times for preparation or analysis exceeded
- ND Not Detected at the Reporting Limit
- PQL Practical Quanitative Limit
- % Recovery outside of range due to dilution or matrix interference S
- В Analyte detected in the associated Method Blank
- Е Estimated value
- J Analyte detected below quantitation limits
- Р Sample pH Not In Range RL Reporting Limit
- Page 11 of 24

## Hall Environmental Analysis Laboratory, Inc.

Lab Order 2204724

Date Reported: 4/27/2022

CLIENT: EOG		Cl	ient S	ample II	<b>D:</b> C1	2			
Project: Jackson B 5 Battery		Collection Date: 4/12/2022 12:35:00 PM							
Lab ID: 2204724-012	Matrix: SOIL		Recei	ived Dat	<b>e:</b> 4/1	5/2022 8:00:00 AM			
Analyses	Result	RL	Qual	Units	DF	Date Analyzed	Batch		
EPA METHOD 300.0: ANIONS						Analys	t: MRA		
Chloride	280	60		mg/Kg	20	4/21/2022 5:30:06 PM	66958		
EPA METHOD 8015M/D: DIESEL RAM	NGE ORGANICS					Analys	t: <b>ED</b>		
Diesel Range Organics (DRO)	1100	98		mg/Kg	10	4/19/2022 5:35:59 AM	66891		
Motor Oil Range Organics (MRO)	1600	490		mg/Kg	10	4/19/2022 5:35:59 AM	66891		
Surr: DNOP	0	51.1-141	S	%Rec	10	4/19/2022 5:35:59 AM	66891		
EPA METHOD 8015D: GASOLINE RA	NGE					Analys	t: BRM		
Gasoline Range Organics (GRO)	ND	4.8		mg/Kg	1	4/18/2022 6:28:00 PM	66887		
Surr: BFB	105	37.7-212		%Rec	1	4/18/2022 6:28:00 PM	66887		
EPA METHOD 8021B: VOLATILES						Analys	t: BRM		
Benzene	ND	0.024		mg/Kg	1	4/18/2022 6:28:00 PM	66887		
Toluene	ND	0.048		mg/Kg	1	4/18/2022 6:28:00 PM	66887		
Ethylbenzene	ND	0.048		mg/Kg	1	4/18/2022 6:28:00 PM	66887		
Xylenes, Total	ND	0.096		mg/Kg	1	4/18/2022 6:28:00 PM	66887		
Surr: 4-Bromofluorobenzene	86.0	70-130		%Rec	1	4/18/2022 6:28:00 PM	66887		

Refer to the QC Summary report and sample login checklist for flagged QC data and preservation information.

**Qualifiers:** 

- \* Value exceeds Maximum Contaminant Level. D Sample Diluted Due to Matrix
- Н Holding times for preparation or analysis exceeded
- ND Not Detected at the Reporting Limit
- PQL Practical Quanitative Limit
- % Recovery outside of range due to dilution or matrix interference S
- Analyte detected in the associated Method Blank В
- Е Estimated value
- J Analyte detected below quantitation limits
- Р Sample pH Not In Range
- RL Reporting Limit

Page 12 of 24

## Hall Environmental Analysis Laboratory, Inc.

Lab Order 2204724

Date Reported: 4/27/2022

CLIENT: EOG		Cl	ient S	ample II	<b>D:</b> C1	3			
Project: Jackson B 5 Battery		Collection Date: 4/12/2022 12:50:00 PM							
Lab ID: 2204724-013	Matrix: SOIL	5/2022 8:00:00 AM							
Analyses	Result	RL	Qua	l Units	DF	Date Analyzed	Batch		
EPA METHOD 300.0: ANIONS						Analys	t: MRA		
Chloride	480	61		mg/Kg	20	4/21/2022 5:42:31 PM	66958		
EPA METHOD 8015M/D: DIESEL RAM	NGE ORGANICS					Analys	t: <b>ED</b>		
Diesel Range Organics (DRO)	1500	93		mg/Kg	10	4/19/2022 6:00:08 AM	66891		
Motor Oil Range Organics (MRO)	2100	470		mg/Kg	10	4/19/2022 6:00:08 AM	66891		
Surr: DNOP	0	51.1-141	S	%Rec	10	4/19/2022 6:00:08 AM	66891		
EPA METHOD 8015D: GASOLINE RA	NGE					Analys	t: BRM		
Gasoline Range Organics (GRO)	ND	5.0		mg/Kg	1	4/18/2022 6:48:00 PM	66887		
Surr: BFB	98.8	37.7-212		%Rec	1	4/18/2022 6:48:00 PM	66887		
EPA METHOD 8021B: VOLATILES						Analys	t: BRM		
Benzene	ND	0.025		mg/Kg	1	4/18/2022 6:48:00 PM	66887		
Toluene	ND	0.050		mg/Kg	1	4/18/2022 6:48:00 PM	66887		
Ethylbenzene	ND	0.050		mg/Kg	1	4/18/2022 6:48:00 PM	66887		
Xylenes, Total	ND	0.10		mg/Kg	1	4/18/2022 6:48:00 PM	66887		
Surr: 4-Bromofluorobenzene	83.8	70-130		%Rec	1	4/18/2022 6:48:00 PM	66887		

Refer to the QC Summary report and sample login checklist for flagged QC data and preservation information.

**Qualifiers:** 

- \* Value exceeds Maximum Contaminant Level. D Sample Diluted Due to Matrix
- Н Holding times for preparation or analysis exceeded
- ND Not Detected at the Reporting Limit
- PQL Practical Quanitative Limit
- % Recovery outside of range due to dilution or matrix interference S
- Analyte detected in the associated Method Blank В
- Е Estimated value
- J Analyte detected below quantitation limits
- Р Sample pH Not In Range
- RL Reporting Limit

Page 13 of 24

## Hall Environmental Analysis Laboratory, Inc.

Lab Order 2204724

Date Reported: 4/27/2022

CLIENT: EOG		Cl	ient Sa	ample I	<b>D:</b> C1	4		
Project: Jackson B 5 Battery	Collection Date: 4/12/2022 1:05:00 PM							
Lab ID: 2204724-014	Matrix: SOIL		Recei	ved Dat	e: 4/1	15/2022 8:00:00 AM		
Analyses	Result	RL	Qual	Units	DF	Date Analyzed	Batch	
EPA METHOD 300.0: ANIONS						Analys	t: MRA	
Chloride	160	60		mg/Kg	20	4/21/2022 5:54:55 PM	66958	
EPA METHOD 8015M/D: DIESEL RANG	E ORGANICS					Analys	t: <b>ED</b>	
Diesel Range Organics (DRO)	910	100		mg/Kg	10	4/19/2022 6:24:25 AM	66891	
Motor Oil Range Organics (MRO)	1500	500		mg/Kg	10	4/19/2022 6:24:25 AM	66891	
Surr: DNOP	0	51.1-141	S	%Rec	10	4/19/2022 6:24:25 AM	66891	
EPA METHOD 8015D: GASOLINE RANG	GE					Analys	t: BRM	
Gasoline Range Organics (GRO)	ND	4.8		mg/Kg	1	4/18/2022 7:08:00 PM	66887	
Surr: BFB	100	37.7-212		%Rec	1	4/18/2022 7:08:00 PM	66887	
EPA METHOD 8021B: VOLATILES						Analys	t: BRM	
Benzene	ND	0.024		mg/Kg	1	4/18/2022 7:08:00 PM	66887	
Toluene	ND	0.048		mg/Kg	1	4/18/2022 7:08:00 PM	66887	
Ethylbenzene	ND	0.048		mg/Kg	1	4/18/2022 7:08:00 PM	66887	
Xylenes, Total	ND	0.097		mg/Kg	1	4/18/2022 7:08:00 PM	66887	
Surr: 4-Bromofluorobenzene	81.5	70-130		%Rec	1	4/18/2022 7:08:00 PM	66887	

Refer to the QC Summary report and sample login checklist for flagged QC data and preservation information.

**Qualifiers:** 

- \* Value exceeds Maximum Contaminant Level. D Sample Diluted Due to Matrix
- Н Holding times for preparation or analysis exceeded
- ND Not Detected at the Reporting Limit
- PQL Practical Quanitative Limit
- % Recovery outside of range due to dilution or matrix interference S
- Analyte detected in the associated Method Blank В
- Е Estimated value
- J Analyte detected below quantitation limits
- Р Sample pH Not In Range
- RL Reporting Limit

Page 14 of 24

## Hall Environmental Analysis Laboratory, Inc.

Lab Order 2204724

Date Reported: 4/27/2022

CLIENT: EOG		Cl	ient S	ample II	<b>D:</b> C1	5		
Project: Jackson B 5 Battery	Collection Date: 4/12/2022 1:15:00 PM							
Lab ID: 2204724-015	Matrix: SOIL	5/2022 8:00:00 AM						
Analyses	Result	RL	Qual	Units	DF	Date Analyzed	Batch	
EPA METHOD 300.0: ANIONS						Analys	t: MRA	
Chloride	330	60		mg/Kg	20	4/21/2022 6:32:09 PM	66958	
EPA METHOD 8015M/D: DIESEL RAN	IGE ORGANICS					Analys	t: <b>ED</b>	
Diesel Range Organics (DRO)	1000	100		mg/Kg	10	4/19/2022 6:48:43 AM	66891	
Motor Oil Range Organics (MRO)	1600	500		mg/Kg	10	4/19/2022 6:48:43 AM	66891	
Surr: DNOP	0	51.1-141	S	%Rec	10	4/19/2022 6:48:43 AM	66891	
EPA METHOD 8015D: GASOLINE RA	NGE					Analys	t: BRM	
Gasoline Range Organics (GRO)	ND	4.8		mg/Kg	1	4/18/2022 7:27:00 PM	66887	
Surr: BFB	101	37.7-212		%Rec	1	4/18/2022 7:27:00 PM	66887	
EPA METHOD 8021B: VOLATILES						Analys	t: BRM	
Benzene	ND	0.024		mg/Kg	1	4/18/2022 7:27:00 PM	66887	
Toluene	ND	0.048		mg/Kg	1	4/18/2022 7:27:00 PM	66887	
Ethylbenzene	ND	0.048		mg/Kg	1	4/18/2022 7:27:00 PM	66887	
Xylenes, Total	ND	0.095		mg/Kg	1	4/18/2022 7:27:00 PM	66887	
Surr: 4-Bromofluorobenzene	82.8	70-130		%Rec	1	4/18/2022 7:27:00 PM	66887	

Refer to the QC Summary report and sample login checklist for flagged QC data and preservation information.

**Qualifiers:** 

- \* Value exceeds Maximum Contaminant Level. D Sample Diluted Due to Matrix
- H Holding times for preparation or analysis exceeded
- ND Not Detected at the Reporting Limit
- PQL Practical Quanitative Limit
- % Recovery outside of range due to dilution or matrix interference S
- Analyte detected in the associated Method Blank В
- Е Estimated value
- J Analyte detected below quantitation limits
- Р Sample pH Not In Range RL Reporting Limit
- Page 15 of 24

## Hall Environmental Analysis Laboratory, Inc.

Lab Order 2204724

Date Reported: 4/27/2022

CLIENT: EOG		Cl	ient S	ample II	D: C1	6		
Project: Jackson B 5 Battery	Collection Date: 4/12/2022 1:30:00 PM							
Lab ID: 2204724-016	Matrix: SOIL		Recei	ived Dat	<b>e:</b> 4/1	5/2022 8:00:00 AM		
Analyses	Result	RL	Qual	Units	DF	Date Analyzed	Batch	
EPA METHOD 300.0: ANIONS						Analys	t: MRA	
Chloride	250	60		mg/Kg	20	4/21/2022 9:37:08 PM	66985	
EPA METHOD 8015M/D: DIESEL RAN	IGE ORGANICS					Analys	t: <b>ED</b>	
Diesel Range Organics (DRO)	680	93		mg/Kg	10	4/19/2022 7:13:04 AM	66891	
Motor Oil Range Organics (MRO)	1200	470		mg/Kg	10	4/19/2022 7:13:04 AM	66891	
Surr: DNOP	0	51.1-141	S	%Rec	10	4/19/2022 7:13:04 AM	66891	
EPA METHOD 8015D: GASOLINE RA	NGE					Analys	t: BRM	
Gasoline Range Organics (GRO)	ND	4.9		mg/Kg	1	4/18/2022 7:47:00 PM	66887	
Surr: BFB	102	37.7-212		%Rec	1	4/18/2022 7:47:00 PM	66887	
EPA METHOD 8021B: VOLATILES						Analys	t: BRM	
Benzene	ND	0.024		mg/Kg	1	4/18/2022 7:47:00 PM	66887	
Toluene	ND	0.049		mg/Kg	1	4/18/2022 7:47:00 PM	66887	
Ethylbenzene	ND	0.049		mg/Kg	1	4/18/2022 7:47:00 PM	66887	
Xylenes, Total	ND	0.097		mg/Kg	1	4/18/2022 7:47:00 PM	66887	
Surr: 4-Bromofluorobenzene	84.0	70-130		%Rec	1	4/18/2022 7:47:00 PM	66887	

Refer to the QC Summary report and sample login checklist for flagged QC data and preservation information.

**Qualifiers:** 

- \* Value exceeds Maximum Contaminant Level. D Sample Diluted Due to Matrix
- Н Holding times for preparation or analysis exceeded
- ND Not Detected at the Reporting Limit
- PQL Practical Quanitative Limit
- % Recovery outside of range due to dilution or matrix interference S
- В Analyte detected in the associated Method Blank
- Е Estimated value
- J Analyte detected below quantitation limits
- Р Sample pH Not In Range
- RL Reporting Limit

Page 16 of 24

## Hall Environmental Analysis Laboratory, Inc.

Lab Order 2204724

Date Reported: 4/27/2022

CLIENT: EOG		Cl	ient Sa	ample I	D: C1	17		
Project: Jackson B 5 Battery	Collection Date: 4/12/2022 1:45:00 PM							
Lab ID: 2204724-017	Matrix: SOIL	15/2022 8:00:00 AM						
Analyses	Result	RL	Qual	Units	DF	Date Analyzed	Batch	
EPA METHOD 300.0: ANIONS						Analyst	MRA	
Chloride	520	60		mg/Kg	20	4/21/2022 9:49:32 PM	66985	
EPA METHOD 8015M/D: DIESEL RANGE	EORGANICS					Analyst	: ED	
Diesel Range Organics (DRO)	720	97		mg/Kg	10	4/19/2022 12:53:35 PM	66893	
Motor Oil Range Organics (MRO)	1100	490		mg/Kg	10	4/19/2022 12:53:35 PM	66893	
Surr: DNOP	0	51.1-141	S	%Rec	10	4/19/2022 12:53:35 PM	66893	
EPA METHOD 8015D: GASOLINE RANG	E					Analyst	BRM	
Gasoline Range Organics (GRO)	ND	5.0		mg/Kg	1	4/19/2022 1:02:00 AM	66890	
Surr: BFB	101	37.7-212		%Rec	1	4/19/2022 1:02:00 AM	66890	
EPA METHOD 8021B: VOLATILES						Analyst	BRM	
Benzene	ND	0.025		mg/Kg	1	4/19/2022 1:02:00 AM	66890	
Toluene	ND	0.050		mg/Kg	1	4/19/2022 1:02:00 AM	66890	
Ethylbenzene	ND	0.050		mg/Kg	1	4/19/2022 1:02:00 AM	66890	
Xylenes, Total	ND	0.10		mg/Kg	1	4/19/2022 1:02:00 AM	66890	
Surr: 4-Bromofluorobenzene	85.0	70-130		%Rec	1	4/19/2022 1:02:00 AM	66890	

Refer to the QC Summary report and sample login checklist for flagged QC data and preservation information.

**Qualifiers:** 

- \* Value exceeds Maximum Contaminant Level. D Sample Diluted Due to Matrix
- Н Holding times for preparation or analysis exceeded
- ND Not Detected at the Reporting Limit
- PQL Practical Quanitative Limit
- % Recovery outside of range due to dilution or matrix interference S
- Analyte detected in the associated Method Blank В
- Е Estimated value
- J Analyte detected below quantitation limits
- Р Sample pH Not In Range
- RL Reporting Limit

Page 17 of 24

## Hall Environmental Analysis Laboratory, Inc.

Lab Order 2204724

Date Reported: 4/27/2022

CLIENT: EOG		Cl	ient S	ample II	D: C1	8		
Project: Jackson B 5 Battery	Collection Date: 4/12/2022 2:00:00 PM							
Lab ID: 2204724-018	Matrix: SOIL		Recei	ved Dat	<b>e:</b> 4/1	15/2022 8:00:00 AM		
Analyses	Result	RL	Qual	Units	DF	Date Analyzed	Batch	
EPA METHOD 300.0: ANIONS						Analys	t: MRA	
Chloride	320	60		mg/Kg	20	4/21/2022 10:26:47 PM	66985	
EPA METHOD 8015M/D: DIESEL RAN	IGE ORGANICS					Analys	t: <b>ED</b>	
Diesel Range Organics (DRO)	710	97		mg/Kg	10	4/19/2022 1:17:54 PM	66893	
Motor Oil Range Organics (MRO)	1200	480		mg/Kg	10	4/19/2022 1:17:54 PM	66893	
Surr: DNOP	0	51.1-141	S	%Rec	10	4/19/2022 1:17:54 PM	66893	
EPA METHOD 8015D: GASOLINE RA	NGE					Analys	t: BRM	
Gasoline Range Organics (GRO)	ND	4.9		mg/Kg	1	4/19/2022 2:01:00 AM	66890	
Surr: BFB	104	37.7-212		%Rec	1	4/19/2022 2:01:00 AM	66890	
EPA METHOD 8021B: VOLATILES						Analys	t: BRM	
Benzene	ND	0.025		mg/Kg	1	4/19/2022 2:01:00 AM	66890	
Toluene	ND	0.049		mg/Kg	1	4/19/2022 2:01:00 AM	66890	
Ethylbenzene	ND	0.049		mg/Kg	1	4/19/2022 2:01:00 AM	66890	
Xylenes, Total	ND	0.099		mg/Kg	1	4/19/2022 2:01:00 AM	66890	
Surr: 4-Bromofluorobenzene	83.2	70-130		%Rec	1	4/19/2022 2:01:00 AM	66890	

Refer to the QC Summary report and sample login checklist for flagged QC data and preservation information.

**Qualifiers:** 

- \* Value exceeds Maximum Contaminant Level. D Sample Diluted Due to Matrix
- Н Holding times for preparation or analysis exceeded
- ND Not Detected at the Reporting Limit
- PQL Practical Quanitative Limit
- % Recovery outside of range due to dilution or matrix interference S
- Analyte detected in the associated Method Blank В
- Е Estimated value
- J Analyte detected below quantitation limits
- Р Sample pH Not In Range RL Reporting Limit
- Page 18 of 24

## Hall Environmental Analysis Laboratory, Inc.

Lab Order 2204724

Date Reported: 4/27/2022

CLIENT: EOG		Cl	ient Sa	ample I	<b>D:</b> C1	9		
Project: Jackson B 5 Battery	Collection Date: 4/12/2022 2:15:00 PM							
Lab ID: 2204724-019	Matrix: SOIL		Recei	ved Dat	<b>e:</b> 4/1	15/2022 8:00:00 AM		
Analyses	Result	RL	Qual	Units	DF	Date Analyzed	Batch	
EPA METHOD 300.0: ANIONS						Analyst	MRA	
Chloride	370	60		mg/Kg	20	4/21/2022 10:39:11 PM	66985	
EPA METHOD 8015M/D: DIESEL RANGE	ORGANICS					Analyst	ED	
Diesel Range Organics (DRO)	530	92		mg/Kg	10	4/19/2022 1:42:28 PM	66893	
Motor Oil Range Organics (MRO)	870	460		mg/Kg	10	4/19/2022 1:42:28 PM	66893	
Surr: DNOP	0	51.1-141	S	%Rec	10	4/19/2022 1:42:28 PM	66893	
EPA METHOD 8015D: GASOLINE RANG	E					Analyst	BRM	
Gasoline Range Organics (GRO)	ND	4.6		mg/Kg	1	4/19/2022 2:21:00 AM	66890	
Surr: BFB	102	37.7-212		%Rec	1	4/19/2022 2:21:00 AM	66890	
EPA METHOD 8021B: VOLATILES						Analyst	BRM	
Benzene	ND	0.023		mg/Kg	1	4/19/2022 2:21:00 AM	66890	
Toluene	ND	0.046		mg/Kg	1	4/19/2022 2:21:00 AM	66890	
Ethylbenzene	ND	0.046		mg/Kg	1	4/19/2022 2:21:00 AM	66890	
Xylenes, Total	ND	0.092		mg/Kg	1	4/19/2022 2:21:00 AM	66890	
Surr: 4-Bromofluorobenzene	85.6	70-130		%Rec	1	4/19/2022 2:21:00 AM	66890	

Refer to the QC Summary report and sample login checklist for flagged QC data and preservation information.

**Qualifiers:** 

- \* Value exceeds Maximum Contaminant Level. D Sample Diluted Due to Matrix
- H Holding times for preparation or analysis exceeded
- ND Not Detected at the Reporting Limit
- PQL Practical Quanitative Limit
- % Recovery outside of range due to dilution or matrix interference S
- Analyte detected in the associated Method Blank В
- Е Estimated value
- J Analyte detected below quantitation limits Sample pH Not In Range
- Р RL Reporting Limit
- Page 19 of 24

## Hall Environmental Analysis Laboratory, Inc.

Lab Order 2204724

Date Reported: 4/27/2022

CLIENT: EOG		Cl	ient Sample II	<b>D:</b> C2	20			
Project: Jackson B 5 Battery	Collection Date: 4/12/2022 2:30:00 PM							
Lab ID: 2204724-020	Matrix: SOIL		<b>Received Dat</b>	<b>e:</b> 4/1	15/2022 8:00:00 AM			
Analyses	Result	RL	Qual Units	DF	Date Analyzed	Batch		
EPA METHOD 300.0: ANIONS					Analys	: MRA		
Chloride	95	60	mg/Kg	20	4/21/2022 10:51:36 PM	66985		
EPA METHOD 8015M/D: DIESEL RANG	E ORGANICS				Analys	: ED		
Diesel Range Organics (DRO)	42	9.1	mg/Kg	1	4/19/2022 2:06:56 PM	66893		
Motor Oil Range Organics (MRO)	99	46	mg/Kg	1	4/19/2022 2:06:56 PM	66893		
Surr: DNOP	98.1	51.1-141	%Rec	1	4/19/2022 2:06:56 PM	66893		
EPA METHOD 8015D: GASOLINE RANG	ε				Analys	: BRM		
Gasoline Range Organics (GRO)	ND	4.7	mg/Kg	1	4/19/2022 2:41:00 AM	66890		
Surr: BFB	105	37.7-212	%Rec	1	4/19/2022 2:41:00 AM	66890		
EPA METHOD 8021B: VOLATILES					Analys	BRM		
Benzene	ND	0.023	mg/Kg	1	4/19/2022 2:41:00 AM	66890		
Toluene	ND	0.047	mg/Kg	1	4/19/2022 2:41:00 AM	66890		
Ethylbenzene	ND	0.047	mg/Kg	1	4/19/2022 2:41:00 AM	66890		
Xylenes, Total	ND	0.094	mg/Kg	1	4/19/2022 2:41:00 AM	66890		
Surr: 4-Bromofluorobenzene	86.7	70-130	%Rec	1	4/19/2022 2:41:00 AM	66890		

Refer to the QC Summary report and sample login checklist for flagged QC data and preservation information.

**Qualifiers:** 

- \* Value exceeds Maximum Contaminant Level. D Sample Diluted Due to Matrix
- Н Holding times for preparation or analysis exceeded
- ND Not Detected at the Reporting Limit
- PQL Practical Quanitative Limit
- % Recovery outside of range due to dilution or matrix interference S
- В Analyte detected in the associated Method Blank
- Е Estimated value
- J Analyte detected below quantitation limits
- Р Sample pH Not In Range
- RL Reporting Limit

Page 20 of 24

## **QC SUMMARY REPORT** Hall Env

vironmental Analysis Laboratory, Inc.	WO#:	2204724 27-Apr-22
		r

Client: Project:	EOG Jackson	B 5 Battery
		-
Sample ID:	MB-66958	SampType: mblk TestCode: EPA Method 300.0: Anions
Client ID:	PBS	Batch ID: 66958 RunNo: 87394
Prep Date:	4/20/2022	Analysis Date: 4/21/2022 SeqNo: 3091542 Units: mg/Kg
Analyte		Result PQL SPK value SPK Ref Val %REC LowLimit HighLimit %RPD RPDLimit Qual
Chloride		ND 1.5
Sample ID:	LCS-66958	SampType: Ics TestCode: EPA Method 300.0: Anions
Client ID:	LCSS	Batch ID: 66958 RunNo: 87394
Prep Date:	4/20/2022	Analysis Date: 4/21/2022 SeqNo: 3091543 Units: mg/Kg
Analyte		Result PQL SPK value SPK Ref Val %REC LowLimit HighLimit %RPD RPDLimit Qual
Chloride		14 1.5 15.00 0 93.7 90 110
Sample ID:	MB-66985	SampType: mblk TestCode: EPA Method 300.0: Anions
Client ID:	PBS	Batch ID: 66985 RunNo: 87437
Prep Date:	4/21/2022	Analysis Date: 4/21/2022 SeqNo: 3093356 Units: mg/Kg
Analyte		Result PQL SPK value SPK Ref Val %REC LowLimit HighLimit %RPD RPDLimit Qual
Chloride		ND 1.5
Sample ID:	LCS-66985	SampType: Ics TestCode: EPA Method 300.0: Anions
Client ID:	LCSS	Batch ID: 66985 RunNo: 87437
Prep Date:	4/21/2022	Analysis Date: 4/21/2022 SeqNo: 3093357 Units: mg/Kg
Analyte		Result PQL SPK value SPK Ref Val %REC LowLimit HighLimit %RPD RPDLimit Qual
Chloride		14 1.5 15.00 0 95.9 90 110

#### **Qualifiers:**

- Value exceeds Maximum Contaminant Level. \*
- D Sample Diluted Due to Matrix
- Н Holding times for preparation or analysis exceeded
- ND Not Detected at the Reporting Limit
- PQL Practical Quanitative Limit
- % Recovery outside of range due to dilution or matrix interference S
- Analyte detected in the associated Method Blank В
- Е Estimated value
- J Analyte detected below quantitation limits
- Р Sample pH Not In Range
- RL Reporting Limit

Page 21 of 24

EOG

**Client:** 

## **QC SUMMARY REPORT** Hall E

	WO#:	2204724	
Environmental Analysis Laboratory, Inc.		27-Apr-22	

Project: Jackson	B 5 Battery								
Sample ID: LCS-66893	SampType: LC	s	Tes	tCode: EP	A Method	8015M/D: Die:	sel Range	Organics	
Client ID: LCSS	Batch ID: 668	93	F	RunNo: <b>87</b>	361				
Prep Date: 4/15/2022	Analysis Date: 4/1	19/2022	S	SeqNo: <b>30</b>	90508	Units: mg/K	g		
Analyte	Result PQL	SPK value	SPK Ref Val	%REC	LowLimit	HighLimit	%RPD	RPDLimit	Qual
Diesel Range Organics (DRO)	45 10	50.00	0	90.8	68.9	135			
Surr: DNOP	4.3	5.000		86.1	51.1	141			
Sample ID: MB-66893	SampType: MB	LK	Tes	tCode: EP	A Method	8015M/D: Die:	sel Range	Organics	
Client ID: PBS	Batch ID: 668	93	F	RunNo: <b>87</b>	361				
Prep Date: 4/15/2022	Analysis Date: 4/1	19/2022	S	SeqNo: <b>30</b>	90511	Units: mg/K	g		
Analyte	Result PQL	SPK value	SPK Ref Val	%REC	LowLimit	HighLimit	%RPD	RPDLimit	Qual
Diesel Range Organics (DRO)	ND 10								
Motor Oil Range Organics (MRO)	ND 50								
Surr: DNOP	10	10.00		102	51.1	141			
Sample ID: MB-66891	SampType: MB	LK	Tes	tCode: EP	A Method	8015M/D: Die:	sel Range	Organics	
Client ID: PBS	Batch ID: 668	891	F	RunNo: <b>87</b>	372				
Prep Date: 4/15/2022	Analysis Date: 4/2	20/2022	S	SeqNo: <b>30</b>	90970	Units: mg/K	g		
Analyte	Result PQL	SPK value	SPK Ref Val	%REC	LowLimit	HighLimit	%RPD	RPDLimit	Qual
Diesel Range Organics (DRO)	ND 10								
Motor Oil Range Organics (MRO)	ND 50								
Surr: DNOP	7.1	10.00		70.7	51.1	141			
Sample ID: LCS-66891	SampType: LC	s	Tes	tCode: EP	A Method	8015M/D: Die:	sel Range	Organics	
Client ID: LCSS	Batch ID: 668	891	F	RunNo: <b>87</b>	372				
Prep Date: 4/15/2022	Analysis Date: 4/2	20/2022	S	SeqNo: 30	90971	Units: mg/K	g		
Analyte	Result PQL	SPK value	SPK Ref Val	%REC	LowLimit	HighLimit	%RPD	RPDLimit	Qual
Diesel Range Organics (DRO)	56 10	50.00	0	112	68.9	135			
Surr: DNOP	3.0	5.000		60.5	51.1	141			

**Qualifiers:** 

- Value exceeds Maximum Contaminant Level. \*
- D Sample Diluted Due to Matrix
- Н Holding times for preparation or analysis exceeded

ND Not Detected at the Reporting Limit

PQL Practical Quanitative Limit

- % Recovery outside of range due to dilution or matrix interference S
- В Analyte detected in the associated Method Blank

Е Estimated value

J Analyte detected below quantitation limits

Р Sample pH Not In Range

RL Reporting Limit Page 22 of 24

EOG

**Client:** 

## QC SUMMARY REPORT Hall Environmental Analysis Laboratory, Inc

1	WO#:	2204724	
Laboratory, Inc.		27-Apr-22	

Project: Jackson	B 5 Battery	
Sample ID: Ics-66887	SampType: LCS	TestCode: EPA Method 8015D: Gasoline Range
Client ID: LCSS	Batch ID: 66887	RunNo: 87322
Prep Date: 4/15/2022	Analysis Date: 4/18/2022	SeqNo: 3088051 Units: mg/Kg
Analyte	Result PQL SPK value	SPK Ref Val %REC LowLimit HighLimit %RPD RPDLimit Qual
Gasoline Range Organics (GRO)	26 5.0 25.00	0 104 72.3 137
Surr: BFB	2400 1000	236 37.7 212 S
Sample ID: mb-66887	SampType: MBLK	TestCode: EPA Method 8015D: Gasoline Range
Client ID: PBS	Batch ID: 66887	RunNo: 87322
Prep Date: 4/15/2022	Analysis Date: 4/18/2022	SeqNo: 3088052 Units: mg/Kg
Analyte	Result PQL SPK value	SPK Ref Val %REC LowLimit HighLimit %RPD RPDLimit Qual
Gasoline Range Organics (GRO)	ND 5.0	
Surr: BFB	1000 1000	103 37.7 212
Sample ID: Ics-66890	SampType: LCS	TestCode: EPA Method 8015D: Gasoline Range
Client ID: LCSS	Batch ID: 66890	RunNo: 87322
Prep Date: 4/15/2022	Analysis Date: 4/18/2022	SeqNo: 3088075 Units: mg/Kg
Analyte	Result PQL SPK value	SPK Ref Val %REC LowLimit HighLimit %RPD RPDLimit Qual
Gasoline Range Organics (GRO)	28 5.0 25.00	0 110 72.3 137
Surr: BFB	2300 1000	233 37.7 212 S
Sample ID: mb-66890	SampType: MBLK	TestCode: EPA Method 8015D: Gasoline Range
Client ID: PBS	Batch ID: 66890	RunNo: 87322
Prep Date: 4/15/2022	Analysis Date: 4/18/2022	SeqNo: 3088076 Units: mg/Kg
Analyte	Result PQL SPK value	SPK Ref Val %REC LowLimit HighLimit %RPD RPDLimit Qual
Gasoline Range Organics (GRO) Surr: BFB	ND 5.0 1100 1000	108 37.7 212

#### Qualifiers:

- \* Value exceeds Maximum Contaminant Level.
- D Sample Diluted Due to Matrix
- H Holding times for preparation or analysis exceeded
- ND Not Detected at the Reporting Limit
- PQL Practical Quanitative Limit
- S % Recovery outside of range due to dilution or matrix interference
- B Analyte detected in the associated Method Blank
- E Estimated value
- J Analyte detected below quantitation limits
- P Sample pH Not In Range
- RL Reporting Limit

Page 23 of 24

.

## QC SUMMARY REPORT Hall Environmental Analysis Laboratory, Inc.

WO#:	2204724
	27-Apr-22

Client: Project:	EOG Jackson	B 5 Battery	I								
		-									
Sample ID:	lcs-66887	SampT	ype: LC	S	Tes	stCode: EF	PA Method	8021B: Volati	les		
Client ID:	LCSS	Batcl	n ID: 668	387	F	RunNo: 87	7322				
Prep Date:	4/15/2022	Analysis [	Date: 4/	18/2022	\$	SeqNo: 3	088091	Units: mg/K	g		
Analyte		Result	PQL	SPK value	SPK Ref Val	%REC	LowLimit	HighLimit	%RPD	RPDLimit	Qual
Benzene		0.85	0.025	1.000	0	84.7	80	120			
Toluene		0.87	0.050	1.000	0	86.8	80	120			
Ethylbenzene		0.87	0.050	1.000	0	87.3	80	120			
Xylenes, Total		2.6	0.10	3.000	0	87.3	80	120			
Surr: 4-Bron	nofluorobenzene	0.88		1.000		88.4	70	130			
Sample ID:	mb-66887	SampT	ype: ME	BLK	Tes	stCode: EF	PA Method	8021B: Volati	les		
Client ID:	PBS	Batcl	n ID: 668	387	F	RunNo: 87	7322				
Prep Date:	4/15/2022	Analysis [	Date: 4/	18/2022	S	SeqNo: 30	088092	Units: mg/K	g		
Analyte		Result	PQL	SPK value	SPK Ref Val	%REC	LowLimit	HighLimit	%RPD	RPDLimit	Qual
Benzene		ND	0.025								
Toluene		ND	0.050								
Ethylbenzene		ND	0.050								
Xylenes, Total		ND	0.10								
Surr: 4-Bron	nofluorobenzene	0.86		1.000		85.6	70	130			
Sample ID:	lcs-66890	Samp	ype: LC	S	Tes	stCode: EF	PA Method	8021B: Volati	les		
Client ID:	LCSS	Batcl	n ID: 668	390	F	RunNo: 87	7322				
Prep Date:	4/15/2022	Analysis [	Date: 4/	18/2022	5	SeqNo: 30	088117	Units: mg/K	g		
Analyte		Result	PQL	SPK value	SPK Ref Val	%REC	LowLimit	HighLimit	%RPD	RPDLimit	Qual
Benzene		0.91	0.025	1.000	0	90.9	80	120			
Toluene		0.93	0.050	1.000	0	92.7	80	120			
Ethylbenzene		0.93	0.050	1.000	0	93.5	80	120			
Xylenes, Total		2.8	0.10	3.000	0	93.4	80	120			
Surr: 4-Bron	nofluorobenzene	0.87		1.000		87.0	70	130			
Sample ID:	mb-66890	Samp	ype: ME	BLK	Tes	stCode: EF	PA Method	8021B: Volati	les		
Client ID:	PBS	Batcl	n ID: 668	390	F	RunNo: <b>8</b> 7	7322				
Prep Date:	4/15/2022	Analysis [	Date: 4/	18/2022	5	SeqNo: 3	088118	Units: mg/K	g		
Analyte		Result	PQL	SPK value	SPK Ref Val	%REC	LowLimit	HighLimit	%RPD	RPDLimit	Qual
Benzene		ND	0.025								
Toluene		ND	0.050								
Ethylbenzene		ND	0.050								
Xylenes, Total		ND	0.10								
-	nofluorobenzene	0.87		1.000		86.9	70	130			
50											

#### Qualifiers:

- \* Value exceeds Maximum Contaminant Level.
- D Sample Diluted Due to Matrix
- H Holding times for preparation or analysis exceeded
- ND Not Detected at the Reporting Limit
- PQL Practical Quanitative Limit
- S % Recovery outside of range due to dilution or matrix interference
- B Analyte detected in the associated Method Blank
- E Estimated value
- J Analyte detected below quantitation limits
- P Sample pH Not In Range
- RL Reporting Limit

	0/2022 9:35:58 AM ONMENTAL SIS ATORY	TEL: 505-345-	eental Analysis Labo 4901 Hawki Albuquerque, NM 3975 FAX: 505-345 ww.hallenvironmenta	ns NE 87109 Sar -4107	mple Log-In Chec	Page 5. k List
Client Name:	EOG	Work Order Nur	nber: 2204724		RcptNo: 1	
Received By:	Sean Livingston	4/15/2022 8:00:00	• AM	5-6	mata	
Completed By:	Sean Livingston	4/15/2022 8:42:01	AM	5 /	izata-	
Reviewed By:	J	4/15/22		)~L	1) al	
Chain of Cust	<u>ody</u>					
1. Is Chain of Cu	stody complete?		Yes 🔽	No 🗌	Not Present	
2. How was the s	ample delivered?		Courier			
<u>Log In</u>						
3. Was an attemp	t made to cool the samp	les?	Yes 🔽	No 🗌	NA 🗌	
4. Were all sample	es received at a tempera	ture of >0° C to 6.0°C	Yes 🔽	No 🗌		
5. Sample(s) in pr	oper container(s)?		Yes 🔽	No 🗌		
6. Sufficient sampl	e volume for indicated te	st(s)?	Yes 🔽	No 🗌		
7. Are samples (ex	cept VOA and ONG) pro	perly preserved?	Yes 🔽	No 🗌		
8. Was preservativ	e added to bottles?		Yes 🗌	No 🔽	NA 🗌	
9. Received at least	st 1 vial with headspace <	<1/4" for AQ VOA?	Yes	No 🗌	NA 🔽	
	le containers received br		Yes	No 🗹 🛛		
	match bottle labels?		Yes 🔽	No 🗌	# of preserved bottles checked for pH:	
	cies on chain of custody) rectly identified on Chain				(<2 or >12 unl Adjusted?	ess noted)
	nalyses were requested?		Yes ✔ Yes ✔	No 🗌	Adjusted?	
14. Were all holding	times able to be met? omer for authorization.)		Yes 🗹		Checked by:	4-15-22
Special Handlin	g (if applicable)				2	
	ed of all discrepancies w	ith this order?	Yes	No 🗌	NA 🔽	
Person No		Construction of the development of the second of the secon	NEL COLOR			
By Whom:	2	Date: Via:	P			
Regarding	inc.	vid.	📋 eMail 📋 Pl	none 🗌 Fax	In Person	
Client Instr	ructions:			olene og til til tek storer, som er Står de er	an an ann an tha an	
16. Additional rema	rks:					
	Temp °C Condition	Seal Intact Seal No	Seal Date	Signed By		
1 5	.7 Good					

•

Page 1 of 1

			www.hall	4901 Hawkins NE - Albuqu	1el. 505-345-3975 Fax 505-345-4107		SN SN SN	РО, ИІЗО ОЧ	1 DK 10 <sup>2</sup> , 107, 107, 107, 107, 107, 107, 107, 107	07 08/25 001 1 (5 2 2 2 2 2 2 2 2 2 2 2 2 2 2 2 2 2 2 2	(GI bid bid bid bid bid bid bid bid bid bid	15D etho 8 83 9 Me 7 00 10 0 0 0 0 1 1 0 0	211 211 211 211 211 211 211 211 211 211	L10 85 85 87 87 87 87 87 87 87 87 87 87 87 87 87		700										le Remarks:			×. ם C	If necessary, samples submitted to Hall Environmental may be subcontracted to other accredited laboratories. This serves as notice of this nossibility. Any sub-contracted data will be defined and an an an accredited to a contracted the serves as notice of this necessary.
Turn-Around Time:	R Standard H, Rush S-Davy		Jerkson B#5 Rotton	Project #:	020,200002	Project Manager:	Tarama Manzzou	Coccura 1 marmi	E	Unice: Tytes Div	# of Coolers: \	Cooler Temp(including CF): 5 - +0.1 = 5	Container Preservativ HEAL No. Type and # le Type	- 1077 - CCC4	4	ð	3	3	500	02.0	400			000		Received by: Via: Date Time	~~~ 4/1422	y: Via: Date	Sa count ellistic si	acted to other accredited laboratories. This serves as not
Chain-of-Custody Record	client: EOG	38210	1 - How With	E.	Phone #: 505-345- 3975	1	8	Standard    Level 4 (Full Validation)	Accreditation:				Date Time Matrix Sample Name	2		37	0940 63	Og55 C4	1010 CS	1020 Cu	1035 67	N045 C8	1000 Cg		 1 N35 V	Relinquished by:	0014-2019	Date: Time: Relinquished by: Re	2 120 alum	If necessary, samples submitted to Hall Environmental may be subcontr

•

- Received by OCD: 6/30/2022 9:35:58 AM

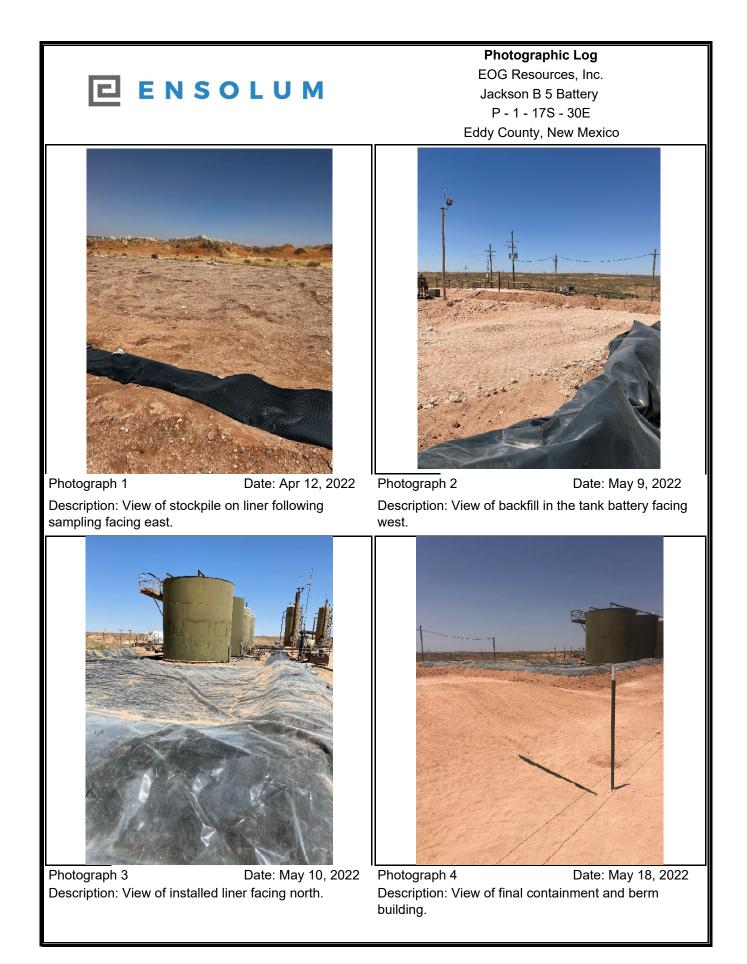
	HALL ENVIRONMENTAL	ANALYSIS LABORATORY		7109	7																						ander. Settle Ceogresources. Um Amber, Grippin Ceogresources. and	
	NO	ABO	www.hallenvironmental.com	Albuquerque, NM 87109	Fax 505-345-4107	est t	uəs			<u>)</u>	es wu	p.v.c	ME	2	$\langle$	-		4	+	_	-	≥		$\pm$	$\perp$	1	mural	>
	IR		nenta	uque,	505-3	Analysis Kequest						məZ			+	+	-	+	+	+	_	_	_	+	+	-	00	
	Ž	SIS	ironn	andne	ax	SIS					-	AOV)			+	+	+	+	+	+	-	+		+-	╀		5.E	
	Ш	×	llenv	- Alb		Vnaly	)S '	*0d	10 <sup>5</sup> ' 1	<sup>۲</sup> ا	ON	Br,	'H'	0	+	$\top$	+	+	1		+		-	+	+	1	支管	
	T		w.ha	Ч	3975						_	M 8 /								-			+	+	+	1 ;	3 5	
	E I	A N	MM .	kins	345-3		S	NIS	0728															+	$\uparrow$			
				4901 Hawkins NE	505-345-3975							ttəM)													$\square$		1	
				1001	Tel.	-			8082																		Z	
				4		10.00			אם /						<-		+	-	-	-		>				Remarks:	CMAR	
Г		1		Т			-00	0/ 5	amt	/ =		,				+	-		-	+	2	>				Rer	د	
Turn-Around Time:	of Standard while S Dave		TOWNER B#5 Rolling	Project #:	036200002	. Com Project Manager:	M.	1 acoma 1 "10hrissey	E ::	Un Ice: TYes DNo			Type and # e Type	T:202						60	<b>N</b>	0 / 6				Received by: Via: Date Time	Received by: Via: 0 Date Time	
Chain-of-Custody Record	5	4th St. Artosia, NM 82210	- 10	AN	345 - 3975	nutronmental	adac Package: Chuse-Settle Decepterinces. (Om	□ Level 4 (Full Validation)	Az Compliance     Othor				Matrix Sample Name	S Cu	1 Cref	C.15	1.16	(1)		(19	(12)					UNAU-	Relinquished by:	moles submitted to Hall Environmental may be sub-
-uie	209	4	dress	RAL	505-	で ま V	age: (				122			0	5	J	1330	345	8	5	2			+		-		Irv. sam
Š		Ś	ig Ad	nbnz	;;	or Fa	: Pack	Indarc	ditatic				Time	32	1305	1315	3	13	1400	1415	1430				Time:	130	Time: 190	necess
	Client:	105	Mailir	Albuquence	Phone #:	email	QA/QC	□ Standard	Accreditation:				Date	09/11/12 1250	-	~~~~					>			-	Date:	alla	Under Time:	1

Released to Imaging: 11/2/2022 11:06:00 AM



# APPENDIX B

Photographic Log





Our ref: 12562188

September 30, 2021

Chase Settle EOG Resources 105 S. 4<sup>th</sup> Street Artesia, NM 88210

#### Jackson B #55: Stockpile Confirmation Sampling Summary

On September 15, 2021, GHD Services Inc., on behalf of EOG Resources, collected twenty (20) composite samples within the lined stockpile at the site, with each composite sample consisting of five (5) hand borings spaced evenly within each sample cell. Figure 1 depicts the sample locations which represent no more than 25 cubic yards. Soil samples (C1 through C20) were collected from surface to the top of the liner, approximately one (1) foot below the surface of the stockpile lifts. Soil samples were collected by GHD personnel utilizing clean/decontaminated equipment. Equipment was decontaminated between soil samples utilizing an environmental detergent (e.g., Alconox) and deionized water. Personnel wore nitrile gloves at all times, along with changing gloves between samples to avoid cross contamination. Soil samples collected were put into laboratory provided containers, logged on a laboratory chain of custody form, and placed on ice in an insulated cooler to maintain a temperature of approximately 40° F (4°- 6° C). GHD concluded work after all soil samples were sealed and taken to Hall Environmental Analysis Laboratory in Albuquerque, New Mexico for analytical testing of BTEX by EPA method 8021B, TPH by Method 8015B Modified and Chloride by EPA Method 300 by Hall Environmental Analysis Laboratory in Albuquerque, New Mexico.

Please contact us at (432) 686-0086 if you require further information or clarification.

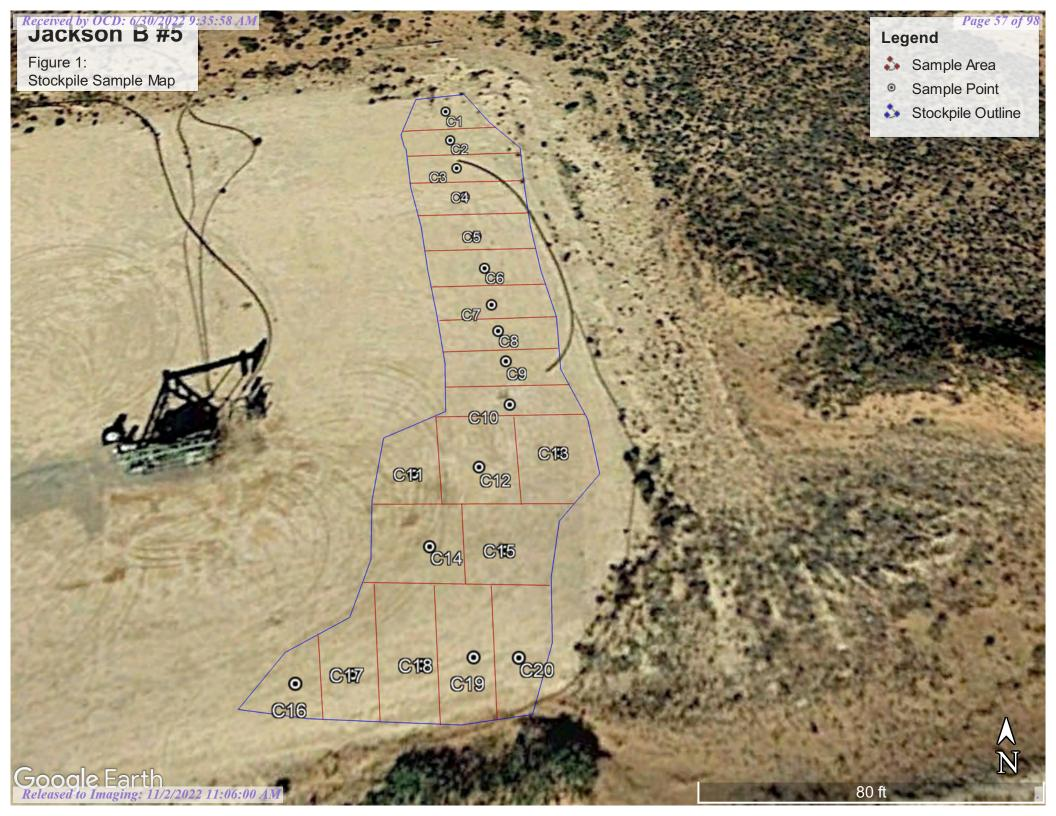
Sincerely,

GHD

Rebecca Haskell

Becky Haskell Senior Project Manager

CC: Tom Larson / Zach Comino





September 29, 2021

Tom Larson GHD Midland 2135 S Loop 250 W Midland, TX 79703 TEL: (432) 686-0086 FAX Hall Environmental Analysis Laboratory 4901 Hawkins NE Albuquerque, NM 87109 TEL: 505-345-3975 FAX: 505-345-4107 Website: clients.hallenvironmental.com

RE: Jackson B 5

OrderNo.: 2109816

Dear Tom Larson:

Hall Environmental Analysis Laboratory received 20 sample(s) on 9/16/2021 for the analyses presented in the following report.

These were analyzed according to EPA procedures or equivalent. To access our accredited tests please go to www.hallenvironmental.com or the state specific web sites. In order to properly interpret your results, it is imperative that you review this report in its entirety. See the sample checklist and/or the Chain of Custody for information regarding the sample receipt temperature and preservation. Data qualifiers or a narrative will be provided if the sample analysis or analytical quality control parameters require a flag. When necessary, data qualifiers are provided on both the sample analysis report and the QC summary report, both sections should be reviewed. All samples are reported, as received, unless otherwise indicated. Lab measurement of analytes considered field parameters that require analysis within 15 minutes of sampling such as pH and residual chlorine are qualified as being analyzed outside of the recommended holding time.

Please don't hesitate to contact HEAL for any additional information or clarifications.

ADHS Cert #AZ0682 -- NMED-DWB Cert #NM9425 -- NMED-Micro Cert #NM0901

Sincerely,

andy

Andy Freeman Laboratory Manager 4901 Hawkins NE Albuquerque, NM 87109

## Hall Environmental Analysis Laboratory, Inc.

Lab Order 2109816

Date Reported: 9/29/2021

CLIENT: GHD Midland		Cli	ent Sample II	<b>D:</b> C1	l	
<b>Project:</b> Jackson B 5		C	collection Date	e:9/1	15/2021 8:30:00 AM	
Lab ID: 2109816-001	Matrix: SOIL		Received Date	e: 9/1	16/2021 8:10:00 AM	
Analyses	Result	RL	Qual Units	DF	Date Analyzed	Batch
EPA METHOD 300.0: ANIONS					Analyst	: VP
Chloride	170	60	mg/Kg	20	9/21/2021 10:00:10 PM	62712
EPA METHOD 8015M/D: DIESEL RANGE	ORGANICS				Analyst	JME
Diesel Range Organics (DRO)	150	48	mg/Kg	5	9/17/2021 3:41:07 PM	62629
Motor Oil Range Organics (MRO)	440	240	mg/Kg	5	9/17/2021 3:41:07 PM	62629
Surr: DNOP	97.0	70-130	%Rec	5	9/17/2021 3:41:07 PM	62629
EPA METHOD 8015D: GASOLINE RANG	E				Analyst	: NSB
Gasoline Range Organics (GRO)	ND	4.9	mg/Kg	1	9/18/2021 5:54:02 AM	62628
Surr: BFB	105	70-130	%Rec	1	9/18/2021 5:54:02 AM	62628
EPA METHOD 8021B: VOLATILES					Analyst	: NSB
Benzene	ND	0.025	mg/Kg	1	9/18/2021 5:54:02 AM	62628
Toluene	ND	0.049	mg/Kg	1	9/18/2021 5:54:02 AM	62628
Ethylbenzene	ND	0.049	mg/Kg	1	9/18/2021 5:54:02 AM	62628
Xylenes, Total	ND	0.099	mg/Kg	1	9/18/2021 5:54:02 AM	62628
Surr: 4-Bromofluorobenzene	91.4	70-130	%Rec	1	9/18/2021 5:54:02 AM	62628

Refer to the QC Summary report and sample login checklist for flagged QC data and preservation information.

**Qualifiers:** 

- \* Value exceeds Maximum Contaminant Level. D Sample Diluted Due to Matrix
- Н Holding times for preparation or analysis exceeded
- ND Not Detected at the Reporting Limit
- PQL Practical Quanitative Limit
- % Recovery outside of range due to dilution or matrix S

- В Analyte detected in the associated Method Blank
- Е Value above quantitation range
- J Analyte detected below quantitation limits
- Р Sample pH Not In Range
- RL Reporting Limit

Page 1 of 26

## Hall Environmental Analysis Laboratory, Inc.

Lab Order 2109816

Date Reported: 9/29/2021

CLIENT: GHD Midland Project: Jackson B 5	Client Sample ID: C2 Collection Date: 9/15/2021 8:35:00 AM												
Lab ID: 2109816-002	Matrix: SOIL		<b>Received Dat</b>	<b>e:</b> 9/1	16/2021 8:10:00 AM								
Analyses	Result	RL	Qual Units	DF	Date Analyzed	Batch							
EPA METHOD 300.0: ANIONS					Analyst	: VP							
Chloride	200	60	mg/Kg	20	9/21/2021 10:12:35 PM	62712							
EPA METHOD 8015M/D: DIESEL RANGE	ORGANICS				Analyst	: JME							
Diesel Range Organics (DRO)	260	49	mg/Kg	5	9/17/2021 3:53:27 PM	62629							
Motor Oil Range Organics (MRO)	590	250	mg/Kg	5	9/17/2021 3:53:27 PM	62629							
Surr: DNOP	89.9	70-130	%Rec	5	9/17/2021 3:53:27 PM	62629							
EPA METHOD 8015D: GASOLINE RANGE					Analyst	: NSB							
Gasoline Range Organics (GRO)	ND	4.7	mg/Kg	1	9/18/2021 6:17:22 AM	62628							
Surr: BFB	107	70-130	%Rec	1	9/18/2021 6:17:22 AM	62628							
EPA METHOD 8021B: VOLATILES					Analyst	: NSB							
Benzene	ND	0.024	mg/Kg	1	9/18/2021 6:17:22 AM	62628							
Toluene	ND	0.047	mg/Kg	1	9/18/2021 6:17:22 AM	62628							
Ethylbenzene	ND	0.047	mg/Kg	1	9/18/2021 6:17:22 AM	62628							
Xylenes, Total	ND	0.094	mg/Kg	1	9/18/2021 6:17:22 AM	62628							
Surr: 4-Bromofluorobenzene	92.8	70-130	%Rec	1	9/18/2021 6:17:22 AM	62628							

Refer to the QC Summary report and sample login checklist for flagged QC data and preservation information.

**Qualifiers:** 

- \* Value exceeds Maximum Contaminant Level. D Sample Diluted Due to Matrix
- Н Holding times for preparation or analysis exceeded
- ND Not Detected at the Reporting Limit
- PQL Practical Quanitative Limit
- % Recovery outside of range due to dilution or matrix S

- В Analyte detected in the associated Method Blank
- Е Value above quantitation range
- J Analyte detected below quantitation limits
- Р Sample pH Not In Range
- RL Reporting Limit

Page 2 of 26

.

## Hall Environmental Analysis Laboratory, Inc.

Lab Order 2109816

Date Reported: 9/29/2021

CLIENT: GHD Midland Project: Jackson B 5	Client Sample ID: C3 Collection Date: 9/15/2021 8:40:00 AM												
Lab ID: 2109816-003	Matrix: SOIL		Recei	ved Dat	e: 9/1	6/2021 8:10:00 AM							
Analyses	Result	RL	Qual	Units	DF	Date Analyzed	Batch						
EPA METHOD 300.0: ANIONS						Analyst	: VP						
Chloride	150	60		mg/Kg	20	9/21/2021 10:49:48 PM	62712						
EPA METHOD 8015M/D: DIESEL RANGE	ORGANICS					Analyst	: JME						
Diesel Range Organics (DRO)	1100	190		mg/Kg	20	9/17/2021 3:35:04 PM	62629						
Motor Oil Range Organics (MRO)	1700	950		mg/Kg	20	9/17/2021 3:35:04 PM	62629						
Surr: DNOP	0	70-130	S	%Rec	20	9/17/2021 3:35:04 PM	62629						
EPA METHOD 8015D: GASOLINE RANGE	E					Analyst	NSB						
Gasoline Range Organics (GRO)	ND	4.7		mg/Kg	1	9/18/2021 6:40:59 AM	62628						
Surr: BFB	105	70-130		%Rec	1	9/18/2021 6:40:59 AM	62628						
EPA METHOD 8021B: VOLATILES						Analyst	: NSB						
Benzene	ND	0.024		mg/Kg	1	9/18/2021 6:40:59 AM	62628						
Toluene	ND	0.047		mg/Kg	1	9/18/2021 6:40:59 AM	62628						
Ethylbenzene	ND	0.047		mg/Kg	1	9/18/2021 6:40:59 AM	62628						
Xylenes, Total	ND	0.095		mg/Kg	1	9/18/2021 6:40:59 AM	62628						
Surr: 4-Bromofluorobenzene	90.1	70-130		%Rec	1	9/18/2021 6:40:59 AM	62628						

Refer to the QC Summary report and sample login checklist for flagged QC data and preservation information.

**Qualifiers:** 

- \* Value exceeds Maximum Contaminant Level. D Sample Diluted Due to Matrix
- Н Holding times for preparation or analysis exceeded
- ND Not Detected at the Reporting Limit
- PQL Practical Quanitative Limit
- % Recovery outside of range due to dilution or matrix S

- В Analyte detected in the associated Method Blank
- Е Value above quantitation range
- J Analyte detected below quantitation limits
- Р Sample pH Not In Range
- RL Reporting Limit

Page 3 of 26

.

## Hall Environmental Analysis Laboratory, Inc.

Lab Order 2109816

Date Reported: 9/29/2021

CLIENT: GHD Midland		Cl	ient Sa	ample II	<b>D:</b> C4	Ļ	
<b>Project:</b> Jackson B 5		(	Collect	ion Dat	<b>e:</b> 9/1	5/2021 8:45:00 AM	
Lab ID: 2109816-004	Matrix: SOIL		Recei	ved Dat	<b>e:</b> 9/1	6/2021 8:10:00 AM	
Analyses	Result	RL	Qual	Units	DF	Date Analyzed	Batch
EPA METHOD 300.0: ANIONS						Analyst:	VP
Chloride	160	60		mg/Kg	20	9/21/2021 11:02:13 PM	62712
EPA METHOD 8015M/D: DIESEL RANGE	ORGANICS					Analyst	JME
Diesel Range Organics (DRO)	1700	200		mg/Kg	20	9/17/2021 1:48:19 PM	62629
Motor Oil Range Organics (MRO)	2400	990		mg/Kg	20	9/17/2021 1:48:19 PM	62629
Surr: DNOP	0	70-130	S	%Rec	20	9/17/2021 1:48:19 PM	62629
EPA METHOD 8015D: GASOLINE RANGE	E					Analyst	NSB
Gasoline Range Organics (GRO)	ND	4.9		mg/Kg	1	9/18/2021 7:04:34 AM	62628
Surr: BFB	101	70-130		%Rec	1	9/18/2021 7:04:34 AM	62628
EPA METHOD 8021B: VOLATILES						Analyst	NSB
Benzene	ND	0.024		mg/Kg	1	9/18/2021 7:04:34 AM	62628
Toluene	ND	0.049		mg/Kg	1	9/18/2021 7:04:34 AM	62628
Ethylbenzene	ND	0.049		mg/Kg	1	9/18/2021 7:04:34 AM	62628
Xylenes, Total	ND	0.098		mg/Kg	1	9/18/2021 7:04:34 AM	62628
Surr: 4-Bromofluorobenzene	88.2	70-130		%Rec	1	9/18/2021 7:04:34 AM	62628

Refer to the QC Summary report and sample login checklist for flagged QC data and preservation information.

**Qualifiers:** 

- \* Value exceeds Maximum Contaminant Level. D Sample Diluted Due to Matrix
- Н Holding times for preparation or analysis exceeded
- ND Not Detected at the Reporting Limit
- PQL Practical Quanitative Limit
- % Recovery outside of range due to dilution or matrix S

- В Analyte detected in the associated Method Blank
- Е Value above quantitation range
- J Analyte detected below quantitation limits
- Р Sample pH Not In Range
- RL Reporting Limit

Page 4 of 26

## Hall Environmental Analysis Laboratory, Inc.

Lab Order 2109816

Date Reported: 9/29/2021

CLIENT: GHD Midland		Cl	ient Sa	ample II	<b>D:</b> C5	5	
<b>Project:</b> Jackson B 5		(	Collect	ion Dat	<b>e:</b> 9/1	15/2021 8:50:00 AM	
Lab ID: 2109816-005	Matrix: SOIL		Recei	ved Dat	<b>e:</b> 9/1	16/2021 8:10:00 AM	
Analyses	Result	RL	Qual	Units	DF	Date Analyzed	Batch
EPA METHOD 300.0: ANIONS						Analys	t: VP
Chloride	150	59		mg/Kg	20	9/21/2021 11:14:37 PM	1 62712
EPA METHOD 8015M/D: DIESEL RANG	E ORGANICS					Analys	t: JME
Diesel Range Organics (DRO)	1600	190		mg/Kg	20	9/17/2021 1:57:59 PM	62629
Motor Oil Range Organics (MRO)	2200	970		mg/Kg	20	9/17/2021 1:57:59 PM	62629
Surr: DNOP	0	70-130	S	%Rec	20	9/17/2021 1:57:59 PM	62629
EPA METHOD 8015D: GASOLINE RANG	<b>BE</b>					Analys	t: NSB
Gasoline Range Organics (GRO)	ND	4.7		mg/Kg	1	9/18/2021 7:28:07 AM	62628
Surr: BFB	102	70-130		%Rec	1	9/18/2021 7:28:07 AM	62628
EPA METHOD 8021B: VOLATILES						Analys	t: NSB
Benzene	ND	0.024		mg/Kg	1	9/18/2021 7:28:07 AM	62628
Toluene	ND	0.047		mg/Kg	1	9/18/2021 7:28:07 AM	62628
Ethylbenzene	ND	0.047		mg/Kg	1	9/18/2021 7:28:07 AM	62628
Xylenes, Total	ND	0.094		mg/Kg	1	9/18/2021 7:28:07 AM	62628
Surr: 4-Bromofluorobenzene	88.5	70-130		%Rec	1	9/18/2021 7:28:07 AM	62628

Refer to the QC Summary report and sample login checklist for flagged QC data and preservation information.

**Qualifiers:** 

- \* Value exceeds Maximum Contaminant Level. D Sample Diluted Due to Matrix
- Н Holding times for preparation or analysis exceeded
- ND Not Detected at the Reporting Limit
- PQL Practical Quanitative Limit
- % Recovery outside of range due to dilution or matrix S

- В Analyte detected in the associated Method Blank
- Е Value above quantitation range
- J Analyte detected below quantitation limits
- Р Sample pH Not In Range
- RL Reporting Limit

Page 5 of 26

## Hall Environmental Analysis Laboratory, Inc.

Lab Order 2109816

Date Reported: 9/29/2021

CLIENT: GHD Midland		Cl	ient Sa	ample II	D: C6	5			
Project: Jackson B 5		(	Collect	ion Dat	<b>e:</b> 9/1	15/2021 9:05:00 AM			
Lab ID: 2109816-006	Matrix: SOIL	Received Date: 9/16/2021 8:10:00 AM							
Analyses	Result	RL	Qual	Units	DF	Date Analyzed	Batch		
EPA METHOD 300.0: ANIONS						Analyst	VP		
Chloride	110	60		mg/Kg	20	9/21/2021 11:27:02 PM	62712		
EPA METHOD 8015M/D: DIESEL RANGE	ORGANICS					Analyst	JME		
Diesel Range Organics (DRO)	750	200		mg/Kg	20	9/17/2021 2:07:42 PM	62629		
Motor Oil Range Organics (MRO)	1600	990		mg/Kg	20	9/17/2021 2:07:42 PM	62629		
Surr: DNOP	0	70-130	S	%Rec	20	9/17/2021 2:07:42 PM	62629		
EPA METHOD 8015D: GASOLINE RANG	E					Analyst	NSB		
Gasoline Range Organics (GRO)	ND	4.9		mg/Kg	1	9/18/2021 8:38:47 AM	62628		
Surr: BFB	100	70-130		%Rec	1	9/18/2021 8:38:47 AM	62628		
EPA METHOD 8021B: VOLATILES						Analyst	NSB		
Benzene	ND	0.024		mg/Kg	1	9/18/2021 8:38:47 AM	62628		
Toluene	ND	0.049		mg/Kg	1	9/18/2021 8:38:47 AM	62628		
Ethylbenzene	ND	0.049		mg/Kg	1	9/18/2021 8:38:47 AM	62628		
Xylenes, Total	ND	0.097		mg/Kg	1	9/18/2021 8:38:47 AM	62628		
Surr: 4-Bromofluorobenzene	87.1	70-130		%Rec	1	9/18/2021 8:38:47 AM	62628		

Refer to the QC Summary report and sample login checklist for flagged QC data and preservation information.

**Qualifiers:** 

- \* Value exceeds Maximum Contaminant Level. D Sample Diluted Due to Matrix
- Н Holding times for preparation or analysis exceeded
- ND Not Detected at the Reporting Limit
- PQL Practical Quanitative Limit
- % Recovery outside of range due to dilution or matrix S

- В Analyte detected in the associated Method Blank
- Е Value above quantitation range
- J Analyte detected below quantitation limits
- Р Sample pH Not In Range
- RL Reporting Limit

Page 6 of 26

## Hall Environmental Analysis Laboratory, Inc.

Lab Order 2109816

Date Reported: 9/29/2021

CLIENT: GHD Midland		Cl	ient Sa	ample II	<b>D:</b> C7	7	
<b>Project:</b> Jackson B 5		(	Collect	ion Dat	<b>e:</b> 9/1	5/2021 9:10:00 AM	
Lab ID: 2109816-007	Matrix: SOIL		Recei	ved Dat	<b>e:</b> 9/1	6/2021 8:10:00 AM	
Analyses	Result	RL	Qual	Units	DF	Date Analyzed	Batch
EPA METHOD 300.0: ANIONS						Analys	t: VP
Chloride	280	59		mg/Kg	20	9/21/2021 11:39:27 PM	1 62712
EPA METHOD 8015M/D: DIESEL RANG	GE ORGANICS					Analys	t: JME
Diesel Range Organics (DRO)	860	200		mg/Kg	20	9/17/2021 2:17:25 PM	62629
Motor Oil Range Organics (MRO)	1600	980		mg/Kg	20	9/17/2021 2:17:25 PM	62629
Surr: DNOP	0	70-130	S	%Rec	20	9/17/2021 2:17:25 PM	62629
EPA METHOD 8015D: GASOLINE RAN	IGE					Analys	t: NSB
Gasoline Range Organics (GRO)	ND	4.7		mg/Kg	1	9/18/2021 9:02:21 AM	62628
Surr: BFB	101	70-130		%Rec	1	9/18/2021 9:02:21 AM	62628
EPA METHOD 8021B: VOLATILES						Analys	t: NSB
Benzene	ND	0.023		mg/Kg	1	9/18/2021 9:02:21 AM	62628
Toluene	ND	0.047		mg/Kg	1	9/18/2021 9:02:21 AM	62628
Ethylbenzene	ND	0.047		mg/Kg	1	9/18/2021 9:02:21 AM	62628
Xylenes, Total	ND	0.093		mg/Kg	1	9/18/2021 9:02:21 AM	62628
Surr: 4-Bromofluorobenzene	87.4	70-130		%Rec	1	9/18/2021 9:02:21 AM	62628

Refer to the QC Summary report and sample login checklist for flagged QC data and preservation information.

**Qualifiers:** 

- \* Value exceeds Maximum Contaminant Level. D Sample Diluted Due to Matrix
- Н Holding times for preparation or analysis exceeded
- ND Not Detected at the Reporting Limit
- PQL Practical Quanitative Limit
- % Recovery outside of range due to dilution or matrix S

- В Analyte detected in the associated Method Blank
- Е Value above quantitation range
- J Analyte detected below quantitation limits
- Р Sample pH Not In Range
- RL Reporting Limit

Page 7 of 26

## Hall Environmental Analysis Laboratory, Inc.

Lab Order 2109816

Date Reported: 9/29/2021

CLIENT: GHD Midland		Cl	ient Sa	ample II	<b>D:</b> C8				
Project: Jackson B 5		(	Collect	tion Dat	<b>e:</b> 9/1	5/2021 9:15:00 AM			
Lab ID: 2109816-008	Matrix: SOIL	<b>Received Date:</b> 9/16/2021 8:10:00 AM							
Analyses	Result	RL	Qual	Units	DF	Date Analyzed	Batch		
EPA METHOD 300.0: ANIONS						Analyst	: VP		
Chloride	140	60		mg/Kg	20	9/21/2021 11:51:51 PM	62712		
EPA METHOD 8015M/D: DIESEL RANGE	ORGANICS					Analyst	: SB		
Diesel Range Organics (DRO)	580	99		mg/Kg	10	9/21/2021 5:22:11 PM	62653		
Motor Oil Range Organics (MRO)	1400	500		mg/Kg	10	9/21/2021 5:22:11 PM	62653		
Surr: DNOP	0	70-130	S	%Rec	10	9/21/2021 5:22:11 PM	62653		
EPA METHOD 8015D: GASOLINE RANGE	E					Analyst	: NSB		
Gasoline Range Organics (GRO)	ND	4.8		mg/Kg	1	9/18/2021 9:25:47 AM	62628		
Surr: BFB	104	70-130		%Rec	1	9/18/2021 9:25:47 AM	62628		
EPA METHOD 8021B: VOLATILES						Analyst	: NSB		
Benzene	ND	0.024		mg/Kg	1	9/18/2021 9:25:47 AM	62628		
Toluene	ND	0.048		mg/Kg	1	9/18/2021 9:25:47 AM	62628		
Ethylbenzene	ND	0.048		mg/Kg	1	9/18/2021 9:25:47 AM	62628		
Xylenes, Total	ND	0.095		mg/Kg	1	9/18/2021 9:25:47 AM	62628		
Surr: 4-Bromofluorobenzene	90.0	70-130		%Rec	1	9/18/2021 9:25:47 AM	62628		

Refer to the QC Summary report and sample login checklist for flagged QC data and preservation information.

**Qualifiers:** 

- \* Value exceeds Maximum Contaminant Level. D Sample Diluted Due to Matrix
- Н Holding times for preparation or analysis exceeded
- ND Not Detected at the Reporting Limit
- PQL Practical Quanitative Limit
- % Recovery outside of range due to dilution or matrix S

- В Analyte detected in the associated Method Blank
- Е Value above quantitation range
- J Analyte detected below quantitation limits
- Р Sample pH Not In Range
- RL Reporting Limit

Page 8 of 26

## Hall Environmental Analysis Laboratory, Inc.

Lab Order 2109816

Date Reported: 9/29/2021

CLIENT: GHD Midland Project: Jackson B 5 Lab ID: 2109816-009	Client Sample ID: C9           Collection Date: 9/15/2021 9:20:00 AM           Matrix: SOIL         Received Date: 9/16/2021 8:10:00 AM							
Analyses	Result	RL	Qual	Units	DF	Date Ana	lyzed	Batch
EPA METHOD 300.0: ANIONS							Analyst:	VP
Chloride	75	60		mg/Kg	20	9/22/2021	12:04:15 AM	62712
EPA METHOD 8015M/D: DIESEL RANG	E ORGANICS						Analyst:	SB
Diesel Range Organics (DRO)	330	94		mg/Kg	10	9/21/2021	5:34:50 PM	62653
Motor Oil Range Organics (MRO)	1200	470		mg/Kg	10	9/21/2021	5:34:50 PM	62653
Surr: DNOP	0	70-130	S	%Rec	10	9/21/2021	5:34:50 PM	62653
EPA METHOD 8015D: GASOLINE RANG	GE						Analyst:	mb
Gasoline Range Organics (GRO)	ND	4.6		mg/Kg	1	9/17/2021	10:24:00 AM	62631
Surr: BFB	94.2	70-130		%Rec	1	9/17/2021	10:24:00 AM	62631
EPA METHOD 8021B: VOLATILES							Analyst:	mb
Benzene	ND	0.023		mg/Kg	1	9/17/2021	10:24:00 AM	62631
Toluene	ND	0.046		mg/Kg	1	9/17/2021	10:24:00 AM	62631
Ethylbenzene	ND	0.046		mg/Kg	1	9/17/2021	10:24:00 AM	62631
Xylenes, Total	ND	0.091		mg/Kg	1	9/17/2021	10:24:00 AM	62631
Surr: 4-Bromofluorobenzene	80.6	70-130		%Rec	1	9/17/2021	10:24:00 AM	62631

Refer to the QC Summary report and sample login checklist for flagged QC data and preservation information.

**Qualifiers:** 

- \* Value exceeds Maximum Contaminant Level. D Sample Diluted Due to Matrix
- Н Holding times for preparation or analysis exceeded
- ND Not Detected at the Reporting Limit
- PQL Practical Quanitative Limit
- % Recovery outside of range due to dilution or matrix S

- В Analyte detected in the associated Method Blank
- Е Value above quantitation range
- J Analyte detected below quantitation limits
- Р Sample pH Not In Range
- RL Reporting Limit

Page 9 of 26

.

## Hall Environmental Analysis Laboratory, Inc.

Lab Order 2109816

Date Reported: 9/29/2021

CLIENT: GHD Midland				ample II					
<b>Project:</b> Jackson B 5		(	Collect	tion Dat	<b>e:</b> 9/1	5/2021 9:25:00 AM			
Lab ID: 2109816-010	Matrix: SOIL	<b>Received Date:</b> 9/16/2021 8:10:00 AM							
Analyses	Result	RL	Qual	Units	DF	Date Analyzed	Batch		
EPA METHOD 300.0: ANIONS						Analyst	VP		
Chloride	150	61		mg/Kg	20	9/22/2021 12:16:40 AM	62712		
EPA METHOD 8015M/D: DIESEL RANGE	ORGANICS					Analyst	SB		
Diesel Range Organics (DRO)	340	98		mg/Kg	10	9/21/2021 5:47:27 PM	62653		
Motor Oil Range Organics (MRO)	1100	490		mg/Kg	10	9/21/2021 5:47:27 PM	62653		
Surr: DNOP	0	70-130	S	%Rec	10	9/21/2021 5:47:27 PM	62653		
EPA METHOD 8015D: GASOLINE RANG	E					Analyst	mb		
Gasoline Range Organics (GRO)	ND	4.6		mg/Kg	1	9/17/2021 11:23:00 AM	62631		
Surr: BFB	91.4	70-130		%Rec	1	9/17/2021 11:23:00 AM	62631		
EPA METHOD 8021B: VOLATILES						Analyst	mb		
Benzene	ND	0.023		mg/Kg	1	9/17/2021 11:23:00 AM	62631		
Toluene	ND	0.046		mg/Kg	1	9/17/2021 11:23:00 AM	62631		
Ethylbenzene	ND	0.046		mg/Kg	1	9/17/2021 11:23:00 AM	62631		
Xylenes, Total	ND	0.091		mg/Kg	1	9/17/2021 11:23:00 AM	62631		
Surr: 4-Bromofluorobenzene	78.5	70-130		%Rec	1	9/17/2021 11:23:00 AM	62631		

Refer to the QC Summary report and sample login checklist for flagged QC data and preservation information.

**Qualifiers:** 

- \* Value exceeds Maximum Contaminant Level. D Sample Diluted Due to Matrix
- Н Holding times for preparation or analysis exceeded
- ND Not Detected at the Reporting Limit
- PQL Practical Quanitative Limit
- % Recovery outside of range due to dilution or matrix S

- в Analyte detected in the associated Method Blank
- Е Value above quantitation range
- J Analyte detected below quantitation limits
- Р Sample pH Not In Range
- RL Reporting Limit

Page 10 of 26

## Hall Environmental Analysis Laboratory, Inc.

Lab Order 2109816

Date Reported: 9/29/2021

CLIENT: GHD Midland		Cl	ient Sample II	<b>D:</b> C1	11				
<b>Project:</b> Jackson B 5		(	Collection Dat	<b>e: 9</b> /1	15/2021 9:45:00 AM				
Lab ID: 2109816-011	Matrix: SOIL	Received Date: 9/16/2021 8:10:00 AM							
Analyses	Result	RL	Qual Units	DF	Date Analyzed	Batch			
EPA METHOD 300.0: ANIONS					Analyst:	VP			
Chloride	ND	60	mg/Kg	20	9/22/2021 12:29:05 AM	62712			
EPA METHOD 8015M/D: DIESEL RANGE	ORGANICS				Analyst:	SB			
Diesel Range Organics (DRO)	170	48	mg/Kg	5	9/23/2021 10:07:49 AM	62653			
Motor Oil Range Organics (MRO)	400	240	mg/Kg	5	9/23/2021 10:07:49 AM	62653			
Surr: DNOP	87.0	70-130	%Rec	5	9/23/2021 10:07:49 AM	62653			
EPA METHOD 8015D: GASOLINE RANGE	E				Analyst:	mb			
Gasoline Range Organics (GRO)	ND	4.7	mg/Kg	1	9/17/2021 12:22:00 PM	62631			
Surr: BFB	97.3	70-130	%Rec	1	9/17/2021 12:22:00 PM	62631			
EPA METHOD 8021B: VOLATILES					Analyst:	mb			
Benzene	ND	0.023	mg/Kg	1	9/17/2021 12:22:00 PM	62631			
Toluene	ND	0.047	mg/Kg	1	9/17/2021 12:22:00 PM	62631			
Ethylbenzene	ND	0.047	mg/Kg	1	9/17/2021 12:22:00 PM	62631			
Xylenes, Total	ND	0.094	mg/Kg	1	9/17/2021 12:22:00 PM	62631			
Surr: 4-Bromofluorobenzene	82.2	70-130	%Rec	1	9/17/2021 12:22:00 PM	62631			

Refer to the QC Summary report and sample login checklist for flagged QC data and preservation information.

**Qualifiers:** 

- \* Value exceeds Maximum Contaminant Level. D Sample Diluted Due to Matrix
- Н Holding times for preparation or analysis exceeded
- ND Not Detected at the Reporting Limit
- PQL Practical Quanitative Limit
- % Recovery outside of range due to dilution or matrix S

- в Analyte detected in the associated Method Blank
- Е Value above quantitation range
- J Analyte detected below quantitation limits
- Р Sample pH Not In Range
- RL Reporting Limit

Page 11 of 26

## Hall Environmental Analysis Laboratory, Inc.

Lab Order 2109816

Date Reported: 9/29/2021

CLIENT: GHD Midland		Cl	ient Sa	ample II	D: C1	2			
<b>Project:</b> Jackson B 5	<b>Collection Date:</b> 9/15/2021 9:50:00 AM								
Lab ID: 2109816-012	Matrix: SOIL		Received Date: 9/16/2021 8:10:00 AM						
Analyses	Result	RL	Qual	Units	DF	Date Analyzed	Batch		
EPA METHOD 300.0: ANIONS						Analyst:	VP		
Chloride	200	60		mg/Kg	20	9/22/2021 12:41:30 AM	62712		
EPA METHOD 8015M/D: DIESEL RANGE	ORGANICS					Analyst:	SB		
Diesel Range Organics (DRO)	400	100		mg/Kg	10	9/21/2021 6:12:30 PM	62653		
Motor Oil Range Organics (MRO)	950	500		mg/Kg	10	9/21/2021 6:12:30 PM	62653		
Surr: DNOP	0	70-130	S	%Rec	10	9/21/2021 6:12:30 PM	62653		
EPA METHOD 8015D: GASOLINE RANGE	E					Analyst:	mb		
Gasoline Range Organics (GRO)	ND	4.7		mg/Kg	1	9/17/2021 12:42:00 PM	62631		
Surr: BFB	94.8	70-130		%Rec	1	9/17/2021 12:42:00 PM	62631		
EPA METHOD 8021B: VOLATILES						Analyst:	mb		
Benzene	ND	0.023		mg/Kg	1	9/17/2021 12:42:00 PM	62631		
Toluene	ND	0.047		mg/Kg	1	9/17/2021 12:42:00 PM	62631		
Ethylbenzene	ND	0.047		mg/Kg	1	9/17/2021 12:42:00 PM	62631		
Xylenes, Total	ND	0.094		mg/Kg	1	9/17/2021 12:42:00 PM	62631		
Surr: 4-Bromofluorobenzene	81.0	70-130		%Rec	1	9/17/2021 12:42:00 PM	62631		

Refer to the QC Summary report and sample login checklist for flagged QC data and preservation information.

**Qualifiers:** 

- \* Value exceeds Maximum Contaminant Level. D Sample Diluted Due to Matrix
- Н Holding times for preparation or analysis exceeded
- ND Not Detected at the Reporting Limit
- PQL Practical Quanitative Limit
- % Recovery outside of range due to dilution or matrix S

- В Analyte detected in the associated Method Blank
- Е Value above quantitation range
- J Analyte detected below quantitation limits
- Р Sample pH Not In Range
- RL Reporting Limit

Page 12 of 26

## Hall Environmental Analysis Laboratory, Inc.

Lab Order 2109816

Date Reported: 9/29/2021

CLIENT: GHD Midland		Cl	ient Sa	ample Il	<b>D:</b> C1	3			
Project: Jackson B 5		(	Collect	tion Dat	<b>e:</b> 9/1	5/2021 9:55:00 AM			
Lab ID: 2109816-013	Matrix: SOIL	<b>Received Date:</b> 9/16/2021 8:10:00 AM							
Analyses	Result	RL	Qual	Units	DF	Date Analyzed	Batch		
EPA METHOD 300.0: ANIONS						Analys	: JMT		
Chloride	170	60		mg/Kg	20	9/22/2021 4:00:30 AM	62717		
EPA METHOD 8015M/D: DIESEL RANG	GE ORGANICS					Analys	: SB		
Diesel Range Organics (DRO)	790	90		mg/Kg	10	9/21/2021 6:25:06 PM	62653		
Motor Oil Range Organics (MRO)	1400	450		mg/Kg	10	9/21/2021 6:25:06 PM	62653		
Surr: DNOP	0	70-130	S	%Rec	10	9/21/2021 6:25:06 PM	62653		
EPA METHOD 8015D: GASOLINE RAN	IGE					Analys	t: mb		
Gasoline Range Organics (GRO)	ND	4.6		mg/Kg	1	9/17/2021 1:01:00 PM	62631		
Surr: BFB	95.0	70-130		%Rec	1	9/17/2021 1:01:00 PM	62631		
EPA METHOD 8021B: VOLATILES						Analys	t: mb		
Benzene	ND	0.023		mg/Kg	1	9/17/2021 1:01:00 PM	62631		
Toluene	ND	0.046		mg/Kg	1	9/17/2021 1:01:00 PM	62631		
Ethylbenzene	ND	0.046		mg/Kg	1	9/17/2021 1:01:00 PM	62631		
Xylenes, Total	ND	0.093		mg/Kg	1	9/17/2021 1:01:00 PM	62631		
Surr: 4-Bromofluorobenzene	82.3	70-130		%Rec	1	9/17/2021 1:01:00 PM	62631		

Refer to the QC Summary report and sample login checklist for flagged QC data and preservation information.

**Qualifiers:** 

- \* Value exceeds Maximum Contaminant Level. D Sample Diluted Due to Matrix
- Н Holding times for preparation or analysis exceeded
- ND Not Detected at the Reporting Limit
- PQL Practical Quanitative Limit
- % Recovery outside of range due to dilution or matrix S

- в Analyte detected in the associated Method Blank
- Е Value above quantitation range
- J Analyte detected below quantitation limits
- Р Sample pH Not In Range

RL Reporting Limit

Page 13 of 26

## Hall Environmental Analysis Laboratory, Inc.

Lab Order 2109816

Date Reported: 9/29/2021

CLIENT: GHD Midland		Cl	ient Sa	ample II	D: C1	4				
<b>Project:</b> Jackson B 5		(	Collect	ion Dat	<b>e:</b> 9/1	5/2021 10:00:00 AM				
Lab ID: 2109816-014	Matrix: SOIL	Received Date: 9/16/2021 8:10:00 AM								
Analyses	Result	RL	Qual	Units	DF	Date Analyzed	Batch			
EPA METHOD 300.0: ANIONS						Analyst	JMT			
Chloride	100	60		mg/Kg	20	9/22/2021 4:12:54 AM	62717			
EPA METHOD 8015M/D: DIESEL RANGE	E ORGANICS					Analyst	SB			
Diesel Range Organics (DRO)	160	98		mg/Kg	10	9/21/2021 6:37:52 PM	62653			
Motor Oil Range Organics (MRO)	780	490		mg/Kg	10	9/21/2021 6:37:52 PM	62653			
Surr: DNOP	0	70-130	S	%Rec	10	9/21/2021 6:37:52 PM	62653			
EPA METHOD 8015D: GASOLINE RANG	Ε					Analyst	mb			
Gasoline Range Organics (GRO)	ND	4.7		mg/Kg	1	9/17/2021 1:21:00 PM	62631			
Surr: BFB	93.2	70-130		%Rec	1	9/17/2021 1:21:00 PM	62631			
EPA METHOD 8021B: VOLATILES						Analyst	mb			
Benzene	ND	0.024		mg/Kg	1	9/17/2021 1:21:00 PM	62631			
Toluene	ND	0.047		mg/Kg	1	9/17/2021 1:21:00 PM	62631			
Ethylbenzene	ND	0.047		mg/Kg	1	9/17/2021 1:21:00 PM	62631			
Xylenes, Total	ND	0.095		mg/Kg	1	9/17/2021 1:21:00 PM	62631			
Surr: 4-Bromofluorobenzene	81.9	70-130		%Rec	1	9/17/2021 1:21:00 PM	62631			

Refer to the QC Summary report and sample login checklist for flagged QC data and preservation information.

**Qualifiers:** 

- \* Value exceeds Maximum Contaminant Level. D Sample Diluted Due to Matrix
- Н Holding times for preparation or analysis exceeded
- ND Not Detected at the Reporting Limit
- PQL Practical Quanitative Limit
- % Recovery outside of range due to dilution or matrix S

- В Analyte detected in the associated Method Blank
- Е Value above quantitation range
- J Analyte detected below quantitation limits
- Р Sample pH Not In Range RL Reporting Limit

Page 14 of 26

### Hall Environmental Analysis Laboratory, Inc.

Lab Order 2109816

Date Reported: 9/29/2021

CLIENT: GHD Midland	Client Sample ID: C15										
Project: Jackson B 5	Collection Date: 9/15/2021 10:05:00 AM										
Lab ID: 2109816-015	Matrix: SOIL		6/2021 8:10:00 AM								
Analyses	Result	RL	Qual	Units	DF	Batch					
EPA METHOD 300.0: ANIONS						Analyst	JMT				
Chloride	160	61		mg/Kg	20	9/22/2021 4:25:18 AM	62717				
EPA METHOD 8015M/D: DIESEL RANG	<b>SE ORGANICS</b>					Analyst	SB				
Diesel Range Organics (DRO)	550	96		mg/Kg	10	9/21/2021 6:50:32 PM	62653				
Motor Oil Range Organics (MRO)	1300	480		mg/Kg	10	9/21/2021 6:50:32 PM	62653				
Surr: DNOP	0	70-130	S	%Rec	10	9/21/2021 6:50:32 PM	62653				
EPA METHOD 8015D: GASOLINE RAN	GE					Analyst	mb				
Gasoline Range Organics (GRO)	ND	5.0		mg/Kg	1	9/17/2021 1:41:00 PM	62631				
Surr: BFB	98.5	70-130		%Rec	1	9/17/2021 1:41:00 PM	62631				
EPA METHOD 8021B: VOLATILES						Analyst	mb				
Benzene	ND	0.025		mg/Kg	1	9/17/2021 1:41:00 PM	62631				
Toluene	ND	0.050		mg/Kg	1	9/17/2021 1:41:00 PM	62631				
Ethylbenzene	ND	0.050		mg/Kg	1	9/17/2021 1:41:00 PM	62631				
Xylenes, Total	ND	0.099		mg/Kg	1	9/17/2021 1:41:00 PM	62631				
Surr: 4-Bromofluorobenzene	84.7	70-130		%Rec	1	9/17/2021 1:41:00 PM	62631				

Refer to the QC Summary report and sample login checklist for flagged QC data and preservation information.

**Qualifiers:** 

- \* Value exceeds Maximum Contaminant Level. D Sample Diluted Due to Matrix
- Н Holding times for preparation or analysis exceeded
- ND Not Detected at the Reporting Limit
- PQL Practical Quanitative Limit
- % Recovery outside of range due to dilution or matrix S

- В Analyte detected in the associated Method Blank
- Е Value above quantitation range
- J Analyte detected below quantitation limits
- Р Sample pH Not In Range RL
  - Reporting Limit

Page 15 of 26

## Hall Environmental Analysis Laboratory, Inc.

Lab Order 2109816

Date Reported: 9/29/2021

CLIENT: GHD Midland Project: Jackson B 5	Client Sample ID: C16 Collection Date: 9/15/2021 10:25:00 AM									
Lab ID: 2109816-016	Matrix: SOIL	,	Received Date: 9/16/2021 8:10:00 AM							
Analyses	Result RL Qual Units				DF	Date Analyzed	Batch			
EPA METHOD 300.0: ANIONS						Analyst	: JMT			
Chloride	77	60		mg/Kg	20	9/22/2021 4:37:42 AM	62717			
EPA METHOD 8015M/D: DIESEL RANGE	ORGANICS					Analyst	SB			
Diesel Range Organics (DRO)	100	100		mg/Kg	10	9/21/2021 7:03:22 PM	62653			
Motor Oil Range Organics (MRO)	720	500		mg/Kg	10	9/21/2021 7:03:22 PM	62653			
Surr: DNOP	0	70-130	S	%Rec	10	9/21/2021 7:03:22 PM	62653			
EPA METHOD 8015D: GASOLINE RANGI	E					Analyst	: mb			
Gasoline Range Organics (GRO)	ND	4.6		mg/Kg	1	9/17/2021 2:01:00 PM	62631			
Surr: BFB	95.7	70-130		%Rec	1	9/17/2021 2:01:00 PM	62631			
EPA METHOD 8021B: VOLATILES						Analyst	: mb			
Benzene	ND	0.023		mg/Kg	1	9/17/2021 2:01:00 PM	62631			
Toluene	ND	0.046		mg/Kg	1	9/17/2021 2:01:00 PM	62631			
Ethylbenzene	ND	0.046		mg/Kg	1	9/17/2021 2:01:00 PM	62631			
Xylenes, Total	ND	0.092		mg/Kg	1	9/17/2021 2:01:00 PM	62631			
Surr: 4-Bromofluorobenzene	81.9	70-130		%Rec	1	9/17/2021 2:01:00 PM	62631			

Refer to the QC Summary report and sample login checklist for flagged QC data and preservation information.

**Qualifiers:** 

- \* Value exceeds Maximum Contaminant Level. D Sample Diluted Due to Matrix
- Н Holding times for preparation or analysis exceeded
- ND Not Detected at the Reporting Limit
- PQL Practical Quanitative Limit
- % Recovery outside of range due to dilution or matrix S

- В Analyte detected in the associated Method Blank
- Е Value above quantitation range
- J Analyte detected below quantitation limits
- Р Sample pH Not In Range RL Reporting Limit

Page 16 of 26

### Hall Environmental Analysis Laboratory, Inc.

Lab Order 2109816

Date Reported: 9/29/2021

CLIENT: GHD Midland	Client Sample ID: C17										
<b>Project:</b> Jackson B 5	<b>Collection Date:</b> 9/15/2021 10:30:00 AM										
Lab ID: 2109816-017	Matrix: SOIL		Recei	ved Dat	<b>e:</b> 9/1	16/2021 8:10:00 AM					
Analyses	Result	RL	Qual	Units	DF	Date Analyzed	Batch				
EPA METHOD 300.0: ANIONS						Analyst:	ЈМТ				
Chloride	280	60		mg/Kg	20	9/22/2021 4:50:07 AM	62717				
EPA METHOD 8015M/D: DIESEL RANGE	ORGANICS					Analyst	SB				
Diesel Range Organics (DRO)	520	96		mg/Kg	10	9/21/2021 7:16:12 PM	62653				
Motor Oil Range Organics (MRO)	1200	480		mg/Kg	10	9/21/2021 7:16:12 PM	62653				
Surr: DNOP	0	70-130	S	%Rec	10	9/21/2021 7:16:12 PM	62653				
EPA METHOD 8015D: GASOLINE RANGE						Analyst	mb				
Gasoline Range Organics (GRO)	ND	4.8		mg/Kg	1	9/17/2021 2:21:00 PM	62631				
Surr: BFB	94.9	70-130		%Rec	1	9/17/2021 2:21:00 PM	62631				
EPA METHOD 8021B: VOLATILES						Analyst	mb				
Benzene	ND	0.024		mg/Kg	1	9/17/2021 2:21:00 PM	62631				
Toluene	ND	0.048		mg/Kg	1	9/17/2021 2:21:00 PM	62631				
Ethylbenzene	ND	0.048		mg/Kg	1	9/17/2021 2:21:00 PM	62631				
Xylenes, Total	ND	0.096		mg/Kg	1	9/17/2021 2:21:00 PM	62631				
Surr: 4-Bromofluorobenzene	81.2	70-130		%Rec	1	9/17/2021 2:21:00 PM	62631				

Refer to the QC Summary report and sample login checklist for flagged QC data and preservation information.

**Qualifiers:** 

- \* Value exceeds Maximum Contaminant Level. D Sample Diluted Due to Matrix
- Н Holding times for preparation or analysis exceeded
- ND Not Detected at the Reporting Limit
- PQL Practical Quanitative Limit
- % Recovery outside of range due to dilution or matrix S

- в Analyte detected in the associated Method Blank
- Е Value above quantitation range
- J Analyte detected below quantitation limits
- Р Sample pH Not In Range
- RL Reporting Limit

Page 17 of 26

### Hall Environmental Analysis Laboratory, Inc.

Lab Order 2109816

Date Reported: 9/29/2021

CLIENT: GHD Midland	Client Sample ID: C18 Collection Date: 9/15/2021 10:35:00 AM									
Project: Jackson B 5										
Lab ID: 2109816-018	Matrix: SOIL		<b>Received Date</b>	<b>e: 9</b> /1	16/2021 8:10:00 AM					
Analyses	Result	RL	RL Qual Units		Date Analyzed	Batch				
EPA METHOD 300.0: ANIONS					Analyst	JMT				
Chloride	130	60	mg/Kg	20	9/22/2021 5:02:32 AM	62717				
EPA METHOD 8015M/D: DIESEL RANGE	ORGANICS				Analyst	SB				
Diesel Range Organics (DRO)	140	10	mg/Kg	1	9/21/2021 4:44:28 PM	62653				
Motor Oil Range Organics (MRO)	260	50	mg/Kg	1	9/21/2021 4:44:28 PM	62653				
Surr: DNOP	91.3	70-130	%Rec	1	9/21/2021 4:44:28 PM	62653				
EPA METHOD 8015D: GASOLINE RANGE	E				Analyst	mb				
Gasoline Range Organics (GRO)	ND	4.6	mg/Kg	1	9/17/2021 2:40:00 PM	62631				
Surr: BFB	96.9	70-130	%Rec	1	9/17/2021 2:40:00 PM	62631				
EPA METHOD 8021B: VOLATILES					Analyst	mb				
Benzene	ND	0.023	mg/Kg	1	9/17/2021 2:40:00 PM	62631				
Toluene	ND	0.046	mg/Kg	1	9/17/2021 2:40:00 PM	62631				
Ethylbenzene	ND	0.046	mg/Kg	1	9/17/2021 2:40:00 PM	62631				
Xylenes, Total	ND	0.091	mg/Kg	1	9/17/2021 2:40:00 PM	62631				
Surr: 4-Bromofluorobenzene	81.9	70-130	%Rec	1	9/17/2021 2:40:00 PM	62631				

Refer to the QC Summary report and sample login checklist for flagged QC data and preservation information.

**Qualifiers:** 

- \* Value exceeds Maximum Contaminant Level. D Sample Diluted Due to Matrix
- Н Holding times for preparation or analysis exceeded
- ND Not Detected at the Reporting Limit
- PQL Practical Quanitative Limit
- % Recovery outside of range due to dilution or matrix S

- В Analyte detected in the associated Method Blank
- Е Value above quantitation range
- J Analyte detected below quantitation limits
- Р Sample pH Not In Range RL
  - Reporting Limit

Page 18 of 26

## Hall Environmental Analysis Laboratory, Inc.

Lab Order 2109816

Date Reported: 9/29/2021

CLIENT: GHD Midland	Client Sample ID: C19 Collection Date: 9/15/2021 10:40:00 AM									
<b>Project:</b> Jackson B 5										
Lab ID: 2109816-019	Matrix: SOIL		6/2021 8:10:00 AM							
Analyses	Result	RL	Qual	Units	DF	Date Analyzed	Batch			
EPA METHOD 300.0: ANIONS						Analyst	: JMT			
Chloride	120	61		mg/Kg	20	9/22/2021 5:14:56 AM	62717			
EPA METHOD 8015M/D: DIESEL RANG	E ORGANICS					Analyst	SB			
Diesel Range Organics (DRO)	170	97		mg/Kg	10	9/21/2021 7:29:09 PM	62653			
Motor Oil Range Organics (MRO)	810	490		mg/Kg	10	9/21/2021 7:29:09 PM	62653			
Surr: DNOP	0	70-130	S	%Rec	10	9/21/2021 7:29:09 PM	62653			
EPA METHOD 8015D: GASOLINE RANG	GE					Analyst	: mb			
Gasoline Range Organics (GRO)	ND	4.7		mg/Kg	1	9/17/2021 3:40:00 PM	62631			
Surr: BFB	95.3	70-130		%Rec	1	9/17/2021 3:40:00 PM	62631			
EPA METHOD 8021B: VOLATILES						Analyst	: mb			
Benzene	ND	0.023		mg/Kg	1	9/17/2021 3:40:00 PM	62631			
Toluene	ND	0.047		mg/Kg	1	9/17/2021 3:40:00 PM	62631			
Ethylbenzene	ND	0.047		mg/Kg	1	9/17/2021 3:40:00 PM	62631			
Xylenes, Total	ND	0.094		mg/Kg	1	9/17/2021 3:40:00 PM	62631			
Surr: 4-Bromofluorobenzene	81.9	70-130		%Rec	1	9/17/2021 3:40:00 PM	62631			

Refer to the QC Summary report and sample login checklist for flagged QC data and preservation information.

**Qualifiers:** 

- \* Value exceeds Maximum Contaminant Level. D Sample Diluted Due to Matrix
- Н Holding times for preparation or analysis exceeded
- ND Not Detected at the Reporting Limit
- PQL Practical Quanitative Limit
- % Recovery outside of range due to dilution or matrix S

- В Analyte detected in the associated Method Blank
- Е Value above quantitation range
- J Analyte detected below quantitation limits
- Р Sample pH Not In Range RL
  - Reporting Limit

Page 19 of 26

## Hall Environmental Analysis Laboratory, Inc.

Lab Order 2109816

Date Reported: 9/29/2021

CLIENT: GHD Midland		Cl	ient Sa	ample II	<b>D:</b> C2	20				
<b>Project:</b> Jackson B 5	Collection Date: 9/15/2021 10:45:00 AM									
Lab ID: 2109816-020	Matrix: SOIL		16/2021 8:10:00 AM							
Analyses	Result	RL	<b>RL Qual Units</b>		DF	Batch				
EPA METHOD 300.0: ANIONS						Analys	t: JMT			
Chloride	260	60		mg/Kg	20	9/22/2021 5:27:20 AM	62717			
EPA METHOD 8015M/D: DIESEL RANGE	ORGANICS					Analys	t: <b>SB</b>			
Diesel Range Organics (DRO)	150	97		mg/Kg	10	9/21/2021 7:41:46 PM	62653			
Motor Oil Range Organics (MRO)	730	480		mg/Kg	10	9/21/2021 7:41:46 PM	62653			
Surr: DNOP	0	70-130	S	%Rec	10	9/21/2021 7:41:46 PM	62653			
EPA METHOD 8015D: GASOLINE RANGE	E					Analys	t: mb			
Gasoline Range Organics (GRO)	ND	4.6		mg/Kg	1	9/17/2021 3:59:00 PM	62631			
Surr: BFB	95.7	70-130		%Rec	1	9/17/2021 3:59:00 PM	62631			
EPA METHOD 8021B: VOLATILES						Analys	t: mb			
Benzene	ND	0.023		mg/Kg	1	9/17/2021 3:59:00 PM	62631			
Toluene	ND	0.046		mg/Kg	1	9/17/2021 3:59:00 PM	62631			
Ethylbenzene	ND	0.046		mg/Kg	1	9/17/2021 3:59:00 PM	62631			
Xylenes, Total	ND	0.093		mg/Kg	1	9/17/2021 3:59:00 PM	62631			
Surr: 4-Bromofluorobenzene	79.9	70-130		%Rec	1	9/17/2021 3:59:00 PM	62631			

Refer to the QC Summary report and sample login checklist for flagged QC data and preservation information.

**Qualifiers:** 

- \* Value exceeds Maximum Contaminant Level. D Sample Diluted Due to Matrix
- Н Holding times for preparation or analysis exceeded
- ND Not Detected at the Reporting Limit
- PQL Practical Quanitative Limit
- % Recovery outside of range due to dilution or matrix S

- В Analyte detected in the associated Method Blank
- Е Value above quantitation range
- J Analyte detected below quantitation limits
- Р Sample pH Not In Range RL
  - Reporting Limit

Page 20 of 26

Client: GHD	Midland			
Project: Jackso	on B 5			
Sample ID: MB-62712	SampType: MBLK	TestCode: EPA Method	300.0: Anions	
Client ID: PBS	Batch ID: 62712	RunNo: 81415		
Prep Date: 9/21/2021	Analysis Date: 9/21/2021	SeqNo: 2877567	Units: mg/Kg	
Analyte Chloride	ResultPQLSPK valueND1.5	SPK Ref Val %REC LowLimit	HighLimit %RPD	RPDLimit Qual
Sample ID: LCS-62712	SampType: LCS	TestCode: EPA Method	300.0: Anions	
Client ID: LCSS	Batch ID: 62712	RunNo: 81415		
Prep Date: 9/21/2021	Analysis Date: 9/21/2021	SeqNo: 2877568	Units: mg/Kg	
Analyte	Result PQL SPK value	SPK Ref Val %REC LowLimit	HighLimit %RPD	RPDLimit Qual
Chloride	15 1.5 15.00	0 98.0 90	110	
Sample ID: MB-62717	SampType: mblk	TestCode: EPA Method	300.0: Anions	
Client ID: PBS	Batch ID: 62717	RunNo: 81455		
Prep Date: 9/21/2021	Analysis Date: 9/22/2021	SeqNo: 2877750	Units: <b>mg/Kg</b>	
Analyte	Result PQL SPK value	SPK Ref Val %REC LowLimit	HighLimit %RPD	RPDLimit Qual
Chloride	ND 1.5			
Sample ID: LCS-62717	SampType: Ics	TestCode: EPA Method	300.0: Anions	
Client ID: LCSS	Batch ID: 62717	RunNo: 81455		
Prep Date: 9/21/2021	Analysis Date: 9/22/2021	SeqNo: 2877751	Units: mg/Kg	
Analyte	Result PQL SPK value	SPK Ref Val %REC LowLimit	HighLimit %RPD	RPDLimit Qual
Chloride	14 1.5 15.00	0 96.5 90	110	

Qualifiers:

- \* Value exceeds Maximum Contaminant Level.
- D Sample Diluted Due to Matrix
- H Holding times for preparation or analysis exceeded
- ND Not Detected at the Reporting Limit
- PQL Practical Quanitative Limit
- S % Recovery outside of range due to dilution or matrix

- B Analyte detected in the associated Method Blank
- E Value above quantitation range
- J Analyte detected below quantitation limits
- P Sample pH Not In Range
- RL Reporting Limit

Page 21 of 26

2109816

29-Sep-21

Page 79 of 98

Client: GHD I Project: Jackso	Midland on B 5
Sample ID: MB-62629	SampType: MBLK TestCode: EPA Method 8015M/D: Diesel Range Organics
Client ID: PBS	Batch ID: 62629 RunNo: 81352
Prep Date: 9/16/2021	Analysis Date: 9/17/2021 SeqNo: 2873417 Units: mg/Kg
Analyte Diesel Range Organics (DRO)	Result PQL SPK value SPK Ref Val %REC LowLimit HighLimit %RPD RPDLimit Qual ND 10
Motor Oil Range Organics (MRO) Surr: DNOP	ND 50 11 10.00 106 70 130
Sample ID: LCS-62629	SampType: LCS TestCode: EPA Method 8015M/D: Diesel Range Organics
Client ID: LCSS	Batch ID: 62629 RunNo: 81352
Prep Date: 9/16/2021	Analysis Date: 9/17/2021 SeqNo: 2873420 Units: mg/Kg
Analyte	Result PQL SPK value SPK Ref Val %REC LowLimit HighLimit %RPD RPDLimit Qual
Diesel Range Organics (DRO)	50 10 50.00 0 99.6 68.9 135
Surr: DNOP	5.7 5.000 114 70 130
Sample ID: MB-62653	SampType: MBLK TestCode: EPA Method 8015M/D: Diesel Range Organics
Client ID: PBS	Batch ID: 62653 RunNo: 81393
Prep Date: 9/17/2021	Analysis Date: 9/20/2021 SeqNo: 2877053 Units: mg/Kg
Analyte	Result PQL SPK value SPK Ref Val %REC LowLimit HighLimit %RPD RPDLimit Qual
Diesel Range Organics (DRO)	ND 10
Motor Oil Range Organics (MRO)	ND 50
Surr: DNOP	8.9 10.00 89.0 70 130
Sample ID: LCS-62653	SampType: LCS TestCode: EPA Method 8015M/D: Diesel Range Organics
Client ID: LCSS	Batch ID: 62653 RunNo: 81393

Prep Date: 9/17/2021	Analysis D	ate: 9/	20/2021	S	eqNo: 2	877054	Units: mg/k	٢g	
Analyte	Result	PQL	SPK value	SPK Ref Val	%REC	LowLimit	HighLimit	%RPD	RPDLimit
Diesel Range Organics (DRO)	49	10	50.00	0	99.0	68.9	135		
Surr: DNOP	5.1		5.000		102	70	130		

Qualifiers:

- Value exceeds Maximum Contaminant Level. \*
- D Sample Diluted Due to Matrix
- Н Holding times for preparation or analysis exceeded
- Not Detected at the Reporting Limit ND
- PQL Practical Quanitative Limit
- % Recovery outside of range due to dilution or matrix S

- в Analyte detected in the associated Method Blank
- Е Value above quantitation range
- J Analyte detected below quantitation limits
- Р Sample pH Not In Range

RL Reporting Limit Qual

2109816

29-Sep-21

Client:GHD MiProject:Jackson I									
Sample ID: mb-62631	SampType: MI	BLK	Test	tCode: EF	PA Method	8015D: Gasc	line Rang	e	
Client ID: PBS	Batch ID: 62	631	R	unNo: <b>8</b> ′	1375				
Prep Date: 9/16/2021	Analysis Date: 9/	17/2021	S	eqNo: 2	873975	Units: mg/K	٤g		
Analyte	Result PQL	SPK value	SPK Ref Val	%REC	LowLimit	HighLimit	%RPD	RPDLimit	Qual
Gasoline Range Organics (GRO) Surr: BFB	ND 5.0 970	1000		96.9	70	130			
Sample ID: Ics-62631	SampType: LC	s	Test	tCode: EF	PA Method	8015D: Gasc	line Rang	e	
Client ID: LCSS	Batch ID: 62	631	R	unNo: <b>8</b>	1375				
Prep Date: 9/16/2021	Analysis Date: 9/	/17/2021	S	eqNo: 2	873978	Units: mg/K	٢g		
Analyte	Result PQL	SPK value	SPK Ref Val	%REC	LowLimit	HighLimit	%RPD	RPDLimit	Qual
Gasoline Range Organics (GRO)	32 5.0	25.00	0	129	78.6	131			
Surr: BFB	1100	1000		109	70	130			
Sample ID: 2109816-009ams	SampType: M	S	Tes	tCode: EF	PA Method	8015D: Gasc	line Rang	e	
Client ID: C9	Batch ID: 62	631	R	lunNo: <b>8</b> /	1375				
Prep Date: 9/16/2021	Analysis Date: 9/	/17/2021	S	eqNo: 2	873980	Units: mg/K	٢g		
Analyte	Result PQL	SPK value	SPK Ref Val	%REC	LowLimit	HighLimit	%RPD	RPDLimit	Qual
Gasoline Range Organics (GRO)	30 4.8	24.15	0	123	61.3	114			S
Surr: BFB	1100	966.2		112	70	130			
Sample ID: 2109816-009amso	d SampType: M	SD	Tes	tCode: EF	PA Method	8015D: Gasc	line Rang	e	
Client ID: C9	Batch ID: 62	631	R	tunNo: <b>8</b> 4	1375				
Prep Date: 9/16/2021	Analysis Date: 9/	/17/2021	S	eqNo: 2	873983	Units: mg/K	ζg		
Analyte	Result PQL	SPK value	SPK Ref Val	%REC	LowLimit	HighLimit	%RPD	RPDLimit	Qual
Gasoline Range Organics (GRO)	30 4.7	23.34	0	127	61.3	114	0.162	20	S
Surr: BFB	1100	933.7		113	70	130	0	0	
Sample ID: mb-62628	SampType: MI	BLK	Tes	tCode: EF	PA Method	8015D: Gaso	line Rang	e	
Client ID: PBS	Batch ID: 62	628	R	tunNo: <b>8</b> 4	1363				
Prep Date: 9/16/2021	Analysis Date: 9/	/18/2021	S	eqNo: 2	874049	Units: <b>mg/K</b>	٢g		
Analyte	Result PQL	SPK value	SPK Ref Val	%REC	LowLimit	HighLimit	%RPD	RPDLimit	Qual
Gasoline Range Organics (GRO) Surr: BFB	ND 5.0 1100	1000		107	70	130			
Sample ID: Ics-62628	SampType: LC	s	Tes	tCode: EF	PA Method	8015D: Gasc	line Rang	e	
Client ID: LCSS	Batch ID: 62	628	R	unNo: <b>8</b> ′	1363		_		
Dran Data: 0/40/0004		47/0004	- -		074050	Units: mg/K	(a		
Prep Date: 9/16/2021	Analysis Date: 9/	17/2021	2	SeqNo: 28	874050	Units. Ing/r	y		

Qualifiers:

- \* Value exceeds Maximum Contaminant Level.
- D Sample Diluted Due to Matrix
- H Holding times for preparation or analysis exceeded

ND Not Detected at the Reporting Limit

- PQL Practical Quanitative Limit
- S % Recovery outside of range due to dilution or matrix

- B Analyte detected in the associated Method Blank
- E Value above quantitation range
- J Analyte detected below quantitation limits
- P Sample pH Not In Range

RL Reporting Limit

Page 23 of 26

2109816

29-Sep-21

	GHD Midland Jackson B 5									
Sample ID: Ics-6262	8 Sam	oType: LC	S	Tes	tCode: EF	PA Method	8015D: Gasc	line Rang	e	
Client ID: LCSS	Bat	628	F	RunNo: <b>8</b> 4	1363					
Prep Date: 9/16/20	Analysis	Date: 9/	17/2021	S	SeqNo: 28	374050	Units: mg/#	٢g		
Analyte	Result	PQL	SPK value	SPK Ref Val	%REC	LowLimit	HighLimit	%RPD	RPDLimit	Qual
Gasoline Range Organics	(GRO) 29	5.0	25.00	0	116	78.6	131			
Surr: BFB	1200		1000		115	70	130			

Qualifiers:

- \* Value exceeds Maximum Contaminant Level.
- D Sample Diluted Due to Matrix
- H Holding times for preparation or analysis exceeded
- ND Not Detected at the Reporting Limit
- PQL Practical Quanitative Limit
- S % Recovery outside of range due to dilution or matrix

- B Analyte detected in the associated Method Blank
- E Value above quantitation range
- J Analyte detected below quantitation limits
- P Sample pH Not In Range
- RL Reporting Limit

2109816

29-Sep-21

Client: Project:	GHD Mic Jackson E										
Sample ID:	mb-62631	SampT	Гуре: <b>МЕ</b>	BLK	Tes	tCode: El	PA Method	8021B: Vola	iles		
Client ID:	PBS	Batc	h ID: 620	631	F	RunNo: 81375					
Prep Date:	9/16/2021	Analysis E	Date: <b>9/</b>	17/2021	5	SeqNo: 2	874036	Units: <b>mg/#</b>	g		
Analyte		Result	PQL	SPK value	SPK Ref Val	%REC	LowLimit	HighLimit	%RPD	RPDLimit	Qual
Benzene		ND	0.025								
Toluene		ND	0.050								
Ethylbenzene		ND	0.050								
Xylenes, Total		ND	0.10								
Surr: 4-Brom	ofluorobenzene	0.80		1.000		80.4	70	130			
Sample ID:	lcs-62631	SampT	Type: LC	S	Tes	tCode: El	PA Method	8021B: Volat	iles		
Client ID:	LCSS	Batc	h ID: 620	631	F	RunNo: <b>8</b>	1375				
Prep Date:	9/16/2021	Analysis E	Date: <b>9/</b>	17/2021	5	SeqNo: 2	874039	Units: mg/k	(g		
Analyte		Result	PQL	SPK value	SPK Ref Val	%REC	LowLimit	HighLimit	%RPD	RPDLimit	Qual
Benzene		0.91	0.025	1.000	0	91.3	80	120			
Toluene		0.92	0.050	1.000	0	91.6	80	120			
Ethylbenzene		0.93	0.050	1.000	0	92.7	80	120			
Xylenes, Total		2.8	0.10	3.000	0	93.1	80	120			
Surr: 4-Brom	ofluorobenzene	0.83		1.000		82.7	70	130			
Sample ID:	2109816-010ams	SampT	Гуре: МS	;	Tes	tCode: El	PA Method	8021B: Volat	iles		
Client ID:	C10	Batc	h ID: 620	631	RunNo: 81375						
Prep Date:	9/16/2021	Analysis E	Date: <b>9/</b>	17/2021	S	SeqNo: 2	874043	Units: mg/k	(g		
Analyte		Result	PQL	SPK value	SPK Ref Val	%REC	LowLimit	HighLimit	%RPD	RPDLimit	Qual
Benzene		0.91	0.024	0.9615	0	94.6	80	120			
Toluene		0.93	0.048	0.9615	0	96.3	80	120			
Ethylbenzene		0.94	0.048	0.9615	0	97.5	80	120			
Xylenes, Total		2.8	0.096	2.885	0	98.0	80	120			
Surr: 4-Brom	ofluorobenzene	0.78		0.9615		81.1	70	130			
Sample ID:	2109816-010amsd	SampT	Гуре: <b>МS</b>	SD	Tes	tCode: El	PA Method	8021B: Volat	iles		
Client ID:	C10	Batc	h ID: 620	631	F	RunNo: <b>8</b>	1375				
Prep Date:	9/16/2021	Analysis E	Date: 9/	17/2021	5	SeqNo: 2	874047	Units: mg/k	(g		
Analyte		Result	PQL		SPK Ref Val	%REC	LowLimit	HighLimit	%RPD	RPDLimit	Qual
Benzene		0.91	0.024	0.9524	0	95.6	80	120	0.154	20	
Toluene		0.92	0.048	0.9524	0	96.6	80	120	0.657	20	
Ethylbenzene		0.95	0.048	0.9524	0	99.5	80	120	1.12	20	
Xylenes, Total		2.8	0.095	2.857	0	99.7	80	120	0.679	20	
Surr: 4-Brom	ofluorobenzene	0.78		0.9524		81.5	70	130	0	0	

#### Qualifiers:

- \* Value exceeds Maximum Contaminant Level.
- D Sample Diluted Due to Matrix
- H Holding times for preparation or analysis exceeded
- ND Not Detected at the Reporting Limit
- PQL Practical Quanitative Limit
- S % Recovery outside of range due to dilution or matrix

- B Analyte detected in the associated Method Blank
- E Value above quantitation range
- J Analyte detected below quantitation limits
- P Sample pH Not In Range
- RL Reporting Limit

WO#: 2109816 29-Sep-21

# **QC SUMMARY REPORT** Hall

Page a	84 d	of 9	8
--------	------	------	---

	WO#:	2109816	
l Environmental Analysis Laboratory, Inc.		29-Sep-21	

	Midland son B 5									
Sample ID: mb-62628	Samp	Гуре: МЕ	BLK	Tes	tCode: EF	PA Method	8021B: Volat	iles		
Client ID: PBS	Batc	h ID: 62	628	F	RunNo: <b>8</b> 4	1363				
Prep Date: 9/16/2021	Analysis [	Date: <b>9/</b>	18/2021	5	SeqNo: 28	874132	Units: mg/k	(g		
Analyte	Result	PQL	SPK value	SPK Ref Val	%REC	LowLimit	HighLimit	%RPD	RPDLimit	Qual
Benzene	ND	0.025								
Toluene	ND	0.050								
Ethylbenzene	ND	0.050								
Xylenes, Total	ND	0.10								
Surr: 4-Bromofluorobenzene	0.93		1.000		93.4	70	130			
Sample ID: LCS-62628	Samp	Гуре: <b>LC</b>	S	Tes	tCode: EF	PA Method	8021B: Volat	iles		
Client ID: LCSS	Batc	h ID: 62	628	F	RunNo: <b>8</b> 4	1363				
Prep Date: 9/16/2021	Analysis [	Date: <b>9/</b>	17/2021	5	SeqNo: 28	874133	Units: mg/k	íg		
Analyte	Result	PQL	SPK value	SPK Ref Val	%REC	LowLimit	HighLimit	%RPD	RPDLimit	Qual
Benzene	0.97	0.025	1.000	0	97.2	80	120			
Toluene	0.99	0.050	1.000	0	98.9	80	120			
Ethylbenzene	0.98	0.050	1.000	0	97.9	80	120			
Xylenes, Total	2.9	0.10	3.000	0	97.1	80	120			
Surr: 4-Bromofluorobenzene	0.93		1.000		92.8	70	130			

**Qualifiers:** 

- Value exceeds Maximum Contaminant Level. \*
- D Sample Diluted Due to Matrix
- Н Holding times for preparation or analysis exceeded
- ND Not Detected at the Reporting Limit
- PQL Practical Quanitative Limit
- % Recovery outside of range due to dilution or matrix S

- Analyte detected in the associated Method Blank В
- Е Value above quantitation range
- J Analyte detected below quantitation limits
- Р Sample pH Not In Range
- RL Reporting Limit

Page 26 of 26

Page	85	0	f 98

.

HALL ENVIRONMENT ANALYSIS LABORATORY	AL	TEI	.: 505-345-3	ttal Analysis 4901 H Albuquerque, 975 FAX: 502 s.hallenvironi	lawkins NE NM 87109 5-345-4107	Pa Sample Log-In Check List					
Client Name: GHD Midla	and	Work	Order Numl	ber: 210981	6		RcptN	lo: 1			
Received By: Kasandra	a Payan	9/16/202	21 8:10:00 /	٩M	K	ifl-					
Completed By: Sean Livi	ngston	9/16/202	21 9:35:37	AM	<	$\leq$ /	not				
Reviewed By: KPG	9/10/	21				)~~_	Jor				
Chain of Custody											
1. Is Chain of Custody comp	olete?			Yes 🗸	2	No 🗌	Not Present				
2. How was the sample deliv	vered?			<u>Courier</u>							
Log In 3. Was an attempt made to	cool the same	252		Yes 🗸		No 🗌					
o. Was an allempt made to	cool the sample	357		res 💌	1 1	NO []	NA				
4. Were all samples received	l at a temperati	ure of >0° C t	o 6.0°C	Yes 🗹	]	No 🗌	NA 🗌				
5. Sample(s) in proper conta	iner(s)?			Yes 🗸	]	No 🗌					
6. Sufficient sample volume t	for indicated test	st(s)?		Yes 🗹	٢	10 🗌					
7. Are samples (except VOA	and ONG) prop	perly preserve	d?	Yes 🗹	Ν	lo 🗌					
8. Was preservative added to	bottles?			Yes 🗌	Ν	lo 🔽	NA 🗌				
9. Received at least 1 vial wit	h headspace <	1/4" for AQ V	CA?	Yes	٢	lo 🗌	NA 🔽				
10. Were any sample containe	ers received bro	oken?		Yes	I	No 🗸	# of preserved				
11. Does paperwork match bo (Note discrepancies on cha				Yes 🗹	٢	10 🗌	bottles checked for pH:	or >12 unless noted			
2. Are matrices correctly iden		of Custody?		Yes 🗸	Ν	lo 🗌	Adjusted?	, .			
3. Is it clear what analyses w				Yes 🗹		lo 🗌		NA			
4. Were all holding times able (If no, notify customer for a				Yes 🖌	Ν	lo 🗌	Checked by:	(HU)			
Special Handling (if app								G.16-2			
15. Was client notified of all d		ith this order?		Yes	1	No 🗌	NA 🗹				
Person Notified:			Date:	real and the second sec		ana ana amin'ny sora ana a					
By Whom:			Via:	eMail	Phone	🗌 Fax	In Person				
Regarding:		al corrected to be a corrected	ימים הי הוא איז איז אוראוי אוראויי א								
Client Instructions:				1974 and an order of the second state from		adaya baseda carga	na provinský kranitik za doku skri skrihované kravné kravné kraviteľku.				
16. Additional remarks:											
17. Cooler Information											
Cooler No Temp °C	Condition	Seal Intact	Seal No	Seal Date	Signe	ed By					
1 5.9	Good										
2 4.8	Good										


Page 1 of 1

Recei	ived b	y 00	C <b>D:</b> 6	5/30/	202	2 9:	35:5	8 A	<i>M</i> –						Ι		1								1	Τ		P	age	86 of 98
2 10	AALL ENVIRONMENTAL		www.rraiieiniieiniieinieinieinieineineineineine	10	Anal	46	bsen MS MS MR	bC IISC bC	и <u>DR</u> 10 <sub>2</sub> , 10 <sub>2</sub> ,	<pre>60 / 604 604 604 6 7 7 7 7 7 7 8 7 8 7 8 8 8 8 8 8 8 8 8</pre>	-VC 103 103 103 103 103 103 103 103 103 103	atic stroc 83 9 83 83 83 83 83 8 8 8 8 8 8 8 8 8 8	PH:801 PH:801 PH:801 PB (Md PHs b) CRA 8 I, F, Bl CRA 8 I, F, Bl CRA 8 CRA 8 C													Remarks: Please email: Chase_Settle@eogresources.com;	I om.Larson@ghd.com; Zach.Comino@ghd.com Matthew.Laughlin@ghd.com: Along with Becky Haskell	listed above.	Direct Bill to EOG Chase Settle	This serves as notice of this possibility. Any sub-contracted data will be clearly notated on the analytical report.
ound Time:	ndard 🗆 Rush <u> </u>	Name:	Jercleson B # 5	#:	12562188				Zach Comino	X Yes 🗆 No	2 Kill 9/16/21	ding CF): 5.9 + 0 - 5.9 4.8 +0 -4.8	Preservative HEAL No.	100	200	600	CON	Seu	000	C07	200	500	CV0	110	0	Via:	ulsilp or		Carrier a light Bild	other accredited laboratories. This serves as notice of this pos
Chain-of-Custody Record Turn-Around	AD Standard	Project Name:		Suite 108, Artesia NM 88210 Project #:	(505)377-4218	Becky. Haskell@ghd.com		Level 4 (Full Validation) Tom Larson	Az Compliance	Other     Other	# of Coolers:	Cooler T	Matrix Sample Name Type and #	21	1 22 1	63	51	S	66	57	CS S	63	C/O	2 CII	612	Relinquished by: Received by:	Tech Carlino / Il Warman	uy.	Wuun	If necessary, samples submitted to Hall Environmental may be subcontracted to other accredited laboratories.
Chain-c	Client: GHD		Mailing Address:	324 W. Main St. S	Phone #: (5	email or Fax#: B	QA/QC Package:	Standard	:uo	NELAC	EDD (Type)	ι.	Date Time N	0830	1 0835	0840	08 K	0850	0905	0160	SHO	0320	0925	1 0945	CSPS	Date: Time: Re	DIS24 (200 2		1 001/ 12/ sil	If necessary, sa

<

Receive	d by	, 00	C <b>D:</b> (	6/30/	/202	29	:35:58	8 A	M										_									Page	87 0
	ANALYSIS LABORATORY	www hallanvironmental com	4901 Hawkins NF - Alburuerue NM 82100	10	Inal	((	SW SB,2 WB,2 SB,2 SB,2 SB,2 SB,2 SB,2 SB,2 SB,2 S		0 <sup>5,</sup> 352( 085 085	001 (0) 1004 1007 (0 10 10 10 10 10 10 10 10 10 10 10 10 10	03 10 9 9 9 9 9 9 9 9 9 9 9 9 9 9 9 9 9 9	stici etici 83 Me 83 Me 83 Me 7 Me	TEX / 11:201 11:201 12:202 14:207	85 85 85 67 80 80 £	2											Remarks: Please email: Chase_Settle@eogresources.com; Tom Larson@ahd.com: Zach.Comino@ahd.com	Matthew.Laughlin@ghd.com: Along with Becky Haskell	listed above. Direct Bill to EOG Chase Settle	If necessary, samples submitted to Hall Environmental may be subcontracted to other accredited laboratories. This serves as notice of this possibility. Any sub-contracted data will be clearly notated on the analytical report.
Time:	Standard 🗆 Rush > - X	Project Name:	Jackson R #S	Project #:	12562188		ell	Tom Larson	omino	es 🗆 No	olers: 2 Kalieles	(including CF): 5. 9 +0 -5. 9 +3 -0 -6.3	Container Preservative HEAL No.	- Abe	Jev OI3 2	014	015	010	4)0	013	019					Date Al I	Received by: Via: Date Time	W/2 carriera/16/21 8:10	utracted to other accredited laboratories. This serves as notice of this pos
Client: GHD			Mailing Address:	324 W. Main St. Suite 108, Artesia NM 88210	Phone #: (505)377-4218	email or Fax#: Becky Haskell@ghd.com	age:	Standard Devel 4 (Full Validation)	on: 🗆 Az Compliance	NELAC Dther	EDD (Type)		Date Time Matrix Sample Name		OMSZI 0755 5 213	1 1000 1 217	LOUS CIS	1025 616	1030 617	1035 618	1040 219	7 lots & C20	*		Deliterational leve		Date: Time: Relinquished by:		If necessary, samples submitted to Hall Environmental may be subcer

Released to Imaging: 11/2/2022 11:06:00 AM



June 30, 2022

# Appendix D Historical Burnett Release Documents

eog resources

energy opportunity growth

1625 N. French Dr., Hobbs, NM 88240

District III 1000 Rio Brazos Road, Aztec, NM 87410

1220 S. St. Francis Dr., Santa Fe, NM 87505

811 S. First St., Artesia, NM 88210

District I

District II

District IV

## NM OIL CONSERVATION

ARTESIA DISTRICT NOV 20 2017

Form C-141

NOV 2 0 2017 Revised August 8, 2011 Submit 1 Copy to appropriate District Office in RECEIVED

Oil Conservation Division 1220 South St. Francis Dr.

State of New Mexico

**Energy Minerals and Natural Resources** 

Santa Fe, NM 87505

## **Release Notification and Corrective Action**

	OPERATOR	Х	Initial Report	Final Report
Name of Company: Burnett Oil Co., Inc. 3080	Contact: Johnny Titsworth			
Address: Burnett Plaza-Ste 1500, 801 Cherry St-Unit 9, Fort Worth, TX 76102	Telephone No. (432) 425-2891			
Facility Name Jackson B 5 TB	Facility Type Tank Battery			

Surface Ow	ner: BLM	[		Mineral C		API No	. 30-015-36145	
				LOCA	ATION OF RE	LEASE	J	30.015-4/191 ACKSON B 65
Unit Letter	Section	Township	Range	Feet from the	North/South Line	Feet from the	East/West Line	County
Р	1	175	30E	1145	FSL	1283	FEL	Eddy

Latitude: 32.85965 Longitude: -103.92107

#### NATURE OF RELEASE

Type of Release: oil/pw	Volume of Release: 8/47	Volume Recovered: 5/45
Source of Release: Flare Stack	Date and Hour of Occurrence:	Date and Hour of Discovery
	11/17/17 6:00 am	11/17/17 7:00 am
Was Immediate Notice Given?	If YES, To Whom?	
X Yes 🔲 No 🔲 Not Required	BLM – S. Tucker NMOCD – M.	Bratcher
By Whom? Johnny Titsworth	Date and Hour: 10/20/17 2:30 pm	
Was a Watercourse Reached?	If YES, Volume Impacting the Wat	ercourse.
🗋 Yes X No		
If a Watercourse was Impacted, Describe Fully.*		
N/A		
Describe Cause of Problem and Remedial Action Taken.*		
Describe Cause of Frobeni and Remedial Action Taken.		
Steel pipe running from water tanks to transfer pump corroded and releas	ed oil and produced water. The pipe h	as been replaced and is back in service
Describe Area Affected and Cleanup Action Taken.*		
The release area is approximately 65'x2' and 40'x 25'. The footprint is c	ompletely within the facility berm. The	e area will be remediated to regulatory
standards		
I hereby certify that the information given above is true and complete to	the best of my knowledge and understa	nd that pursuant to NMOCD rules and
regulations all operators are required to report and/or file certain release		
public health or the environment. The acceptance of a C-141 report by the		
should their operations have failed to adequately investigate and remedia		
or the environment. In addition, NMOCD acceptance of a C-141 report		
federal, state, or local laws and/or regulations.		, , , , , , , , , , , , , , , , , , ,
	OIL CONSERV	ATION DIVISION
		1.
Signature:	ai in the	
	Approved by Environmichal Specialis	6 Drangentesse
Printed Name Johnny Titsworth		
Title: HSE Coordinator	Approval Date: 11/28/17	Expiration Date: NIA
E-mail Address: jtitsworth@burnettoil.com	Conditions of Approval:	Attached
	9 5AA11	Huchen a DD 11105
Date: 11/20/17 Phone: (432) 425-2891	- Mi	AKP-4440

\* Attach Additional Sheets If Necessary

11/27/17AB

## SERVATION Page 89 of 98

#### Operator/Responsible Party,

The OCD has received the form C-141 you provided on 11/20/2017 regarding an unauthorized release. The information contained on that form has been entered into our incident database and remediation case number 249445 has been assigned. Please refer to this case number in all future correspondence.

It is the Division's obligation under both the Oil & Gas Act and Water Quality Act to provide for the protection of public health and the environment. Our regulations (19.15.29.11 NMAC) state the following,

The responsible person shall complete <u>division-approved corrective action</u> for releases that endanger public health or the environment. The responsible person shall address releases in accordance with a remediation plan submitted to and approved by the division or with an abatement plan submitted in accordance with 19.15.30 NMAC. [emphasis added]

Release characterization is the first phase of corrective action unless the release is ongoing or is of limited volume and all impacts can be immediately addressed. Proper and cost-effective remediation typically cannot occur without adequate characterization of the impacts of any release. Furthermore, the Division has the ability to impose reasonable conditions upon the efforts it oversees. As such, the Division is requiring a workplan for the characterization of impacts associated with this release be submitted to the OCD District 2 office in <u>ARTESIA</u> on or before <u>12/20/2017</u>. If and when the release characterization workplan is approved, there will be an associated deadline for submittal of the resultant investigation report. Modest extensions of time to these deadlines may be granted, but only with acceptable justification.

The goals of a characterization effort are: 1) determination of the lateral and vertical extents along with the magnitude of soil contamination. 2) determine if groundwater or surface waters have been impacted. 3) If groundwater or surface waters have been impacted, what are the extents and magnitude of that impact. 4) The characterization of any other adverse impacts that may have occurred (examples: impacts on vegetation, impacts on wildlife, air quality, loss of use of property, etc.). To meet these goals as quickly as possible, the following items must, at a minimum, be addressed in the release characterization workplan and subsequent reporting:

• Horizontal delineation of soil impacts in each of the four cardinal compass directions. Adsorbed soil contamination must be characterized for the following constituents using the associated laboratory methods: benzene, toluene, ethylbenzene, and total xylenes by either Method 8260 or 8021, total petroleum hydrocarbons by Method 8015 extended range (GRO+DRO+MRO; C<sub>6</sub> thru C<sub>36</sub>), and for chloride by Method 300. This is not an exclusive list of potential contaminants. Analyzed parameters should be modified based on the nature of the released substance(s). Soil sampling must be both within the impacted area and beyond.

• Vertical delineation of soil impacts. Adsorbed soil contamination must be characterized for the following constituents using the associated laboratory methods: benzene, toluene, ethylbenzene, and total xylenes by either Method 8260 or 8021, total petroleum hydrocarbons by Method 8015 extended range (GRO+DRO+MRO; C<sub>6</sub> thru C<sub>36</sub>), and for chloride by Method 300. As above, this is not an exclusive list of potential contaminants and can be modified. Vertical characterization samples should be taken at depth intervals no greater than five feet apart. Lithologic description of encountered soils must also be provided. At least ten vertical feet of soils with contaminant concentrations at or below these values must be demonstrated as existing above the water table.

• Nominal detection limits for field and laboratory analyses must be provided.

• Composite sampling is not generally allowed.

• Field screening and assessment techniques are acceptable (headspace, titration, EC [include algorithm for validation purposes], EM, etc.), but the sampling and assay procedures must be clearly defined. Copies of field notes are highly desirable. A statistically significant set of split samples must be submitted for confirmatory laboratory analysis, including the laterally farthest and vertically deepest sets of soil samples. Make sure there are at least two soil samples submitted

for laboratory analysis from each borehole or test pit (highest observed contamination and deepest depth investigated). Copies of the actual laboratory results must be provided including chain of custody documentation.

•Probable depth to shallowest protectable groundwater and lateral distance to nearest surface water. If there is an estimate of groundwater depth, the information used to arrive at that estimate must be provided. If there is a reasonable assumption that the depth to protectable water is 50 feet or less, the responsible party should anticipate the need for at least one groundwater monitoring well to be installed in the area of likely maximum contamination.

• If groundwater contamination is encountered, an additional investigation workplan may be required to determine the extents of that contamination. Groundwater and/or surface water samples, if any, must be analyzed by a competent laboratory for volatile organic hydrocarbons (typically Method 8260 full list), total dissolved solids, pH, major anions and cations including chloride and sulfate, dissolved iron, and dissolved manganese. The investigation workplan must provide the groundwater sampling method(s) and sample handling protocols. To the fullest extent possible, aqueous analyses must be undertaken using nominal method detection limits. As with the soil analyses, copies of the actual laboratory results must be provided including chain of custody documentation.

• Accurately scaled and well-drafted site maps must be provided providing the location of borings, test pits, monitoring wells, potentially impacted areas, and significant surface features including roads and site infrastructure that might limit either the release characterization or remedial efforts. Field sketches may be included in subsequent reporting, but should not be considered stand-alone documentation of the site's layout. Digital photographic documentation of the location and fieldwork is recommended, especially if unusual circumstances are encountered.

Nothing herein should be interpreted to preclude emergency response actions or to imply immediate remediation by removal cannot proceed as warranted. Nonetheless, characterization of impacts and confirmation of the effectiveness of remedial efforts must still be provided to the OCD before any release incident will be closed.

Jim Griswold OCD Environmental Bureau Chief 1220 South St. Francis Drive Santa Fe, New Mexico 87505 505-476-3465 jim.griswold@state.nm.us

#### Bratcher, Mike, EMNRD

From:	Johnny Titsworth <jtitsworth@burnettoil.com></jtitsworth@burnettoil.com>
Sent:	Monday, November 20, 2017 11:29 AM
То:	Tucker, Shelly; Bratcher, Mike, EMNRD; Weaver, Crystal, EMNRD
Cc:	Kyle Adams; Leslie Garvis
Subject:	Jackson B 5 Tank Battery
Attachments:	JB 5 initial C-141 11.17.17.doc

All

Attached is the C-141 for the Jackson B 5 TB release. I am unable to send in a signed copy at this time, I am having printer difficulties. Once we have collected samples, a work plan will be submitted. If there are any questions or concerns, feel free to contact us. thanks

**Johnny Titsworth** HSE COORDINATOR

## **BURNETT OIL CO., INC.**

P.O. Box 188 CR 220 North Loco Hills, NM 88255 MOBILE: (432)-425-2891 EMAIL: jtitsworth@burnettoil.com

This message is intended only for the person(s) to which it is addressed and may contain privileged, confidential and/or insider information. If you have received this communication in error, please notify us immediately by replying to the message and deleting it from your computer. Any disclosure, copying, distribution, or the taking of any action concerning the contents of this message and any attachment(s) by anyone other than the named recipient(s) is strictly prohibited.

#### Bratcher, Mike, EMNRD

From:	Johnny Titsworth <jtitsworth@burnettoil.com></jtitsworth@burnettoil.com>
Sent:	Monday, November 20, 2017 9:50 AM
То:	Bratcher, Mike, EMNRD; Weaver, Crystal, EMNRD; Tucker, Shelly
Cc:	Kyle Adams; Leslie Garvis
Subject:	Jackson B 5 TB

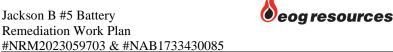
#### All

On 11/17/17, we had a release at the Jackson B 5 TB. The release was 100% contained within the facility berm. Once the release footprint has been sampled a work plan will be submitted for approval. If there are any questions or concerns, feel free to contact us. Thank you.

#### Johnny Titsworth HSE COORDINATOR

BURNETT OIL CO., INC. P.O. Box 188 CR 220 North Loco Hills, NM 88255 MOBILE: (432)-425-2891 EMAIL: jtitsworth@burnettoil.com

This message is intended only for the person(s) to which it is addressed and may contain privileged, confidential and/or insider information. If you have received this communication in error, please notify us immediately by replying to the message and deleting it from your computer. Any disclosure, copying, distribution, or the taking of any action concerning the contents of this message and any attachment(s) by anyone other than the named recipient(s) is strictly prohibited.



June 30, 2022

# Appendix E NMOCD Correspondence and Notifications

energy opportunity growth

From: OCDOnline@state.nm.us <OCDOnline@state.nm.us>
Sent: Thursday, January 21, 2021 1:06 PM
To: Katie Jamison <Katie\_Jamison@eogresources.com>
Subject: The Oil Conservation Division (OCD) has approved the application PO: GEPBH-201120-C-1410.

**CAUTION:** This email originated from outside of the organization. Do not click links or open attachments unless you recognize the sender and know the content is safe.

To whom it may concern (c/o Katie Jamison for EOG RESOURCES INC),

The OCD has approved the submitted *Application for administrative approval of a release notification and corrective action* (C-141), for incident ID (n#) nRM2023059703, with the following conditions:

- Each sample should be representative of no more than 25 cubic yards.
- Please provide sample updates to the OCD if additional in situ remediation treatment and sampling is necessary.
- Evidence of the depth to groundwater determination is insufficient. When nearby wells are used to determine depth to groundwater, the wells should be no further than ½ mile away from the site, the data should be no more than 25 years old, and well construction information should be provided. The responsible party may choose to remediate the affected area to the most stringent levels listed in Table 1 in lieu of drilling to determine the depth to groundwater.

The signed C-141 can be found in the OCD Online: Imaging under the incident ID (n#).

If you have any questions regarding this application, please contact me.

Thank you, Cristina Eads Environmental Scientist and Specialist 505-670-5601 <u>Cristina.Eads@state.nm.us</u>

**New Mexico Energy, Minerals and Natural Resources Department** 1220 South St. Francis Drive Santa Fe, NM 87505

From:	<u>Tina Huerta</u>
То:	Robert.Hamlet@state.nm.us
Cc:	Artesia Regulatory; Chase Settle; Yvette Moore; Ashley Bravo
Subject:	Jackson B 5 Battery (nRM2023059703) Sampling Notification
Date:	Thursday, September 9, 2021 9:54:52 AM
Attachments:	image001.png

Good Morning,

EOG Resources, Inc. respectfully submits notification of sampling activities to be conducted at the below location.

Jackson B 5 Battery P-1-17S-30E Eddy County, NM nRM2023059703

Sampling will begin at 8:00 a.m. on Wednesday, September 15, 2021.

Thank you,

Tina Huerta Regulatory Specialist Direct: 575.748.4168 Cell: 575.703.3121 Email: <u>tina\_huerta@eogresources.com</u>



From:	Tina Huerta
То:	Robert.Hamlet@state.nm.us; blm nm cfo spill@blm.gov
Cc:	Artesia S&E Spill Remediation; Artesia Regulatory
Subject:	Jackson B 5 Battery (nRM2023059703) Sampling Notification
Date:	Thursday, April 7, 2022 3:17:03 PM
Attachments:	image001.png

Good Afternoon,

EOG Resources, Inc. respectfully submits notification of sampling to be conducted at the below location.

Jackson B 5 Battery P-1-17S-30E Eddy County, NM nRM2023059703

Sampling will begin at 9:00 a.m. on Tuesday, April 12, 2022.

Thank you,

Tina Hverta Regulatory Specialist Direct: 575.748.4168 Cell: 575.703.3121 Email: tina\_huerta@eogresources.com

**deog resources** Artesia Division

District I 1625 N. French Dr., Hobbs, NM 88240 Phone: (575) 393-6161 Fax: (575) 393-0720 District II

811 S. First St., Artesia, NM 88210 Phone:(575) 748-1283 Fax:(575) 748-9720

District III

1000 Rio Brazos Rd., Aztec, NM 87410 Phone:(505) 334-6178 Fax:(505) 334-6170

District IV 1220 S. St Francis Dr., Santa Fe, NM 87505 Phone:(505) 476-3470 Fax:(505) 476-3462

## **State of New Mexico Energy, Minerals and Natural Resources Oil Conservation Division** 1220 S. St Francis Dr. Santa Fe, NM 87505

CONDITIONS

Operator:	OGRID:
EOG RESOURCES INC	7377
P.O. Box 2267	Action Number:
Midland, TX 79702	121848
	Action Type:
	[C-141] Release Corrective Action (C-141)

#### CONDITIONS

Created By Condition

We have received your closure report and final C-141 for Incident #NRM2023059703 JACKSON B 5 BATTERY, thank you. This closure is approved. 11/2/2022 rhamlet

CONDITIONS

Action 121848

Condition Date