Page 1 of 80

Incident ID	nAPP2206234416
District RP	
Facility ID	fAPP2202780782
Application ID	

## Closure

The responsible party must attach information demonstrating they have complied with all applicable closure requirements and any conditions or directives of the OCD. This demonstration should be in the form of a comprehensive report (electronic submittals in .pdf format are preferred) including a scaled site map, sampling diagrams, relevant field notes, photographs of any excavation prior to backfilling, laboratory data including chain of custody documents of final sampling, and a narrative of the remedial activities. Refer to 19.15.29.12 NMAC.

Closure Report Attachment Checklist: Each of the following in	tems must be included in the closure report.					
A scaled site and sampling diagram as described in 19.15.29.1	1 NMAC					
Photographs of the remediated site prior to backfill or photos of the liner integrity if applicable (Note: appropriate OCD District office must be notified 2 days prior to liner inspection)						
☐ Laboratory analyses of final sampling (Note: appropriate ODC District office must be notified 2 days prior to final sampling)						
Description of remediation activities						
may endanger public health or the environment. The acceptance of should their operations have failed to adequately investigate and renhuman health or the environment. In addition, OCD acceptance of a compliance with any other federal, state, or local laws and/or regula restore, reclaim, and re-vegetate the impacted surface area to the conaccordance with 19.15.29.13 NMAC including notification to the O	ations. The responsible party acknowledges they must substantially inditions that existed prior to the release or their final land use in CD when reclamation and re-vegetation are complete.  Title: ESH Specialist					
OCD Only						
Received by: Robert Hamlet	Date:11/4/2022					
Closure approval by the OCD does not relieve the responsible party of liability should their operations have failed to adequately investigate and remediate contamination that poses a threat to groundwater, surface water, human health, or the environment nor does not relieve the responsible party of compliance with any other federal, state, or local laws and/or regulations.						
Closure Approved by: <u>Robert Hamlet</u>	Date:11/4/2022					
Printed Name: Robert Hamlet	Title: Environmental Specialist - Advanced					





## **Remediation and Closure Report**

Parkway 17 State Com 4H-7H Battery Eddy County, New Mexico Incident # nAPP2206234416

## **Prepared For:**

Cimarex Energy Company of Colorado 600 N. Marienfeld Street, Ste. 600 Midland, TX 79701

## **Prepared By:**

Talon/LPE 408 W. Texas Avenue Artesia, New Mexico 88210

July 11, 2022



NMOCD Mike Bratcher NMOCD 1301 W. Grand Avenue Artesia, NM 88210

Subject: Remediation and Closure Report

Parkway 17 State Com 4H-7H
Battery Eddy County, New Mexico
Incident #nAPP2206234416

Dear Mr. Bratcher.

Cimarex Energy, Co. of Colorado contracted Talon/LPE (Talon) to perform soil assessment and remediation services at the above referenced location. The incident description, soil sampling results, remedial actions and work variance request is presented herein.

#### Site Information

The Parkway 17 State Com 4H-7H Battery is located approximately twenty-two (22) miles southeast of Artesia, New Mexico. The legal location for this release is Unit Letter M, Section 17, Township 19 South and Range 29 East in Eddy County, New Mexico. More specifically the latitude and longitude for the release are 32.65554 and -104.10416. A Site Location Map is presented in Appendix I.

According to the soil survey provided by the United States Department of Agriculture National Resources Conservation Services, the soil in this area is made up of Simona-Bippus complex with 0-5 percent slopes. The referenced soil data is presented in Appendix II. Per the New Mexico Bureau of Geology and Mineral Resources, the local surface and shallow geology consists of mixed alluvium and/or eolian sands from sedimentary rock, Alluvial Piedmont in age. This area has slight natural salinity. Drainage courses in this area are typically well drained.

#### **Ground Water and Site Characterization**

The New Mexico Office of the State Engineer Database indicates the nearest reported depth to groundwater is 55-feet below ground surface (bgs). See Appendix II for the referenced groundwater depth. Further research of the Bureau of Land Management Karst data indicates that this site is situated within a high potential Karst area.

If a release occurs within the following areas, the responsible party must treat the release as if it occurred in an area where the groundwater is less than 50 feet bgs in Table I, New Mexico Oil Conservation Division (NMOCD) Rule 19.15.29 NMAC.

#### **Approximate Depth to Groundwater** 55 Feet/bgs ☐Yes ⊠No Within 300 feet of any continuously flowing watercourse or any other significant watercourse ☐Yes ⊠No Within 200 feet of any lakebed, sinkhole or a playa lake ☐Yes ⊠No Within 300 feet from an occupied permanent residence, school, hospital, institution or church ☐Yes ⊠No Within 500 feet of a spring or a private, domestic fresh water well used by less than five households for domestic or stock watering purposes ☐Yes ⊠No Within 1000 feet of any freshwater well or spring ☐Yes ⊠No Within incorporated municipal boundaries or within a defined municipal freshwater well field covered under a municipal ordinance adopted pursuant to Section 3-2703 NMSA 1978 ☐Yes ⊠No Within 300 feet of a wetland ☐Yes ⊠No Within the area overlying a subsurface mine ⊠Yes □No Within an unstable area ☐Yes ⊠No Within a 100-year floodplain

Because the release occurred in an area where the referenced groundwater exceeds .5-mile radius, is potential high Karst, therefore the cleanup criteria for this site is as follows.

Table I Closure Criteria for Soils Impacted by a Release								
Depth below horizontal extents of release to ground water less than 10,000 mg/l TDS	Constituent	Method	Limit					
≤ 50 feet	Total Chlorides	EPA 300.0 or SM4500 CI B	600 mg/kg					
	TPH (GRO+DRO+MRO)	EPA SW-846 Method 8015M	100 mg/kg					
	BTEX	EPA SW-846 Method 8021B or 8260B	50 mg/kg					
	Benzene	EPA SW-846 Method 8021B or 8260B	10 mg/kg					

#### **Incident Description**

According to the C-141 Release Notification, on March 02, 2022 a release occurred due to the fire tube gasket on the heater treater failing. 4 bbl of oil were released inside the lined containment and 12 bbl on to the well pad. No fluids traversed to the pasture area. A Hydro Vac was dispatched to recover fluid from inside the containment. A liner inspection was conducted and no breaches were found in the liner (Appendix III). The site map is presented in Appendix I.

#### Site Assessment

On March 03, 2022, Talon mobilized equipment and personnel to the site and conducted an initial site assessment, mapping the impacted area and sampling the soil for purposes of delineation. Auger refusal was encountered in all sample positions. All soil samples were properly retrieved, contained, preserved, and transported via chain of custody to Cardinal Laboratories for analysis of Total Chlorides (Method SM4500Cl-B), TPH (EPA Method 8015M), and BTEX (EPA Method 8021B). Sample locations for the containment area are shown on the attached site plan and the results of our sampling event are presented on the following data table.

**Table I** 03-09-22

Soil Sample Laboratory Results

Sample ID	Sample Date	Depth (BGS)	BTEX mg/kg	Benzene mg/kg	GRO mg/kg	DRO mg/kg	MRO mg/kg	Total TPH mg/kg	Cl mg/kg
NMOCD Table 1 Closure Criteria 19.15.29 NMAC		50 mg/kg	10 mg/kg	DRO + GRO +	MRO combined	l = 100 mg/kg	100 mg/kg	600 mg/kg	
S-1	3/3/2022	0-1' R	315	2.56	6540	13800	1950	22290	1710
S-2	3/3/2022	0-1' R	186	1.5	3820	8310	1200	13330	2080
S-3	3/3/2022	0-1' R	194	1.35	4310	11000	1560	16870	2520
S-4	3/3/2022	0-1' R	257	3.2	6290	12100	1580	19970	496
BG-1	3/3/2022	0'	1.18	0.157	16.4	15	11.2	42.6	16
BG-2	3/3/2022	0'	1.08	0.104	16.4	ND	ND	16.4	ND
			ND = Analyte	e Not Detected	R = Refusal with	Hand Auger			

ND=Analyte Not Detected BG=Background Sample R=Auger Refusal See Appendix V for the complete report of laboratory results.

On June 07, 2022, Talon mobilized personnel and equipment to the site and conducted a site safety walk with Cimarex Energy personnel. A Hydro Vac was utilized to spot electrical lines around the panel box. Due to infrastructure and safety concerns, hand excavation was conducted near high pressure lines and containment to depths of 2.5 feet bgs. Field titration data was utilized to guide excavation activities. Soil remediation activities ensued over the course of the following weeks. Additional sidewall soil samples were retrieved in order to comply with the 200 sq. feet composite sampling requirement. The NMOCD was notified of confirmation sampling events (Appendix III) All soil samples were properly packaged, preserved, and transported to Cardinal Laboratories via chain of custody for analysis of Total Chlorides, TPH and BTEX. Sample locations are shown on the attached site plan (Appendix I) Figure II. and the results of our sampling event are presented on the following data table.

**Table II**Confirmation Soil Sample Laboratory Results

Sample ID	Sample Date	Depth (BGS)	BTEX mg/kg	Benzene mg/kg	GRO mg/kg	DRO mg/kg	MRO mg/kg	Total TPH mg/kg	Chlorides mg/kg
NMOCD Table 1 Closure Criteria 19.15.29 NMAC		50 mg/kg	10 mg/kg	DRO + GRO +	MRO combined	= 100 mg/kg	100 mg/kg	600 mg/kg	
S-1A	6/16/2022	2'	ND	ND	ND	18.6	ND	18.6	64
S-2A	6/16/2022	2'	ND	ND	ND	129	22.4	151.4	96
S-2B	6/23/2022	2.5'	ND	ND	ND	ND	ND	-	16
S-3A	6/20/2022	2'	ND	ND	ND	43.5	ND	43.5	80
S-4A	6/20/2022	2'	ND	ND	ND	86.9	19.4	106.3	64
S-4B	6/23/2022	2.5'	ND	ND	ND	ND	ND	-	16
S-5A	6/20/2022	2'	ND	ND	ND	75.5	16.2	91.7	48
S-6A	6/20/2022	2'	ND	ND	ND	1490	322	1812	128
S-6B	6/23/2022	2.5'	ND	ND	ND	ND	ND	-	48
S-7A	6/20/2022	2'	ND	ND	ND	34.7	ND	34.7	48
S-8A	6/24/2022	2'	ND	ND	ND	ND	ND	-	48
S-9A	6/24/2022	2'	ND	ND	ND	ND	ND	-	32
SW-1	6/16/2022	2'	ND	ND	ND	30.5	ND	30.5	112
244-1	6/23/2022	2'	ND	ND	ND	13.4	ND	13.4	128
CW 2	6/16/2022	2'	ND	ND	ND	13.6	ND	13.6	48
SW-2	6/23/2022	2.5'	ND	ND	ND	ND	ND	-	48
CW 2	6/20/2022	2'	ND	ND	ND	ND	ND	-	64
SW-3	6/23/2022	2'	ND	ND	ND	ND	ND	-	48
SW-4	6/20/2022	2'	ND	ND	ND	ND	ND	-	32
3VV-4	6/23/2022	2'	ND	ND	ND	ND	ND	-	32
_			ND =	Analyte Not Det	ected SW = Side	Wall			_

ND=Analyte Not Detected SW=Sidewall Sample See Appendix V for the complete report of laboratory results.

#### **Remedial Actions**

- Cimarex Energy personnel took proactive measures by immediately dispatching A
  Hydro-vac and removing all free-standing fluid, thus minimizing the impact to
  surface area.
- The impacted area was excavated from depth of 2 feet to 2.5 feet Bgs. All samples were collected on a composite basis. Laboratory analysis confirms that NMOCD remediation guidelines for soil remediation were achieved in these areas.
- Sidewall and background samples were obtained in order to confirm horizontal delineation.
- The impacted area was vertically and horizontally remediated as is documented in photographic documentation (Appendix IV).
- The excavated area was backfilled with clean caliche, compacted and restored to grade.
- A liner inspection was conducted on July 05, 2022, and no breaches were observed in the liner.
- All contaminated soil was transported to Lea Land, LLC, a NMOCD approved disposal facility.

#### Closure

Based on this site characterization, remedial actions completed, and analytical results, we respectfully request that no further actions be required and that closure with regard to this incident be granted.

Should you have any questions or if further information is required, please do not hesitate to contact our office at 575-746-8768.

Respectfully submitted,

Talon/LPE

Rebecca S. Pons Senior Environmental Project Manager

Attachments:

Appendix I Site Plans

Appendix II Groundwater Data, Soil Survey, Karst Map, FEMA Map

Appendix III C-141 Forms, NMOCD Correspondence

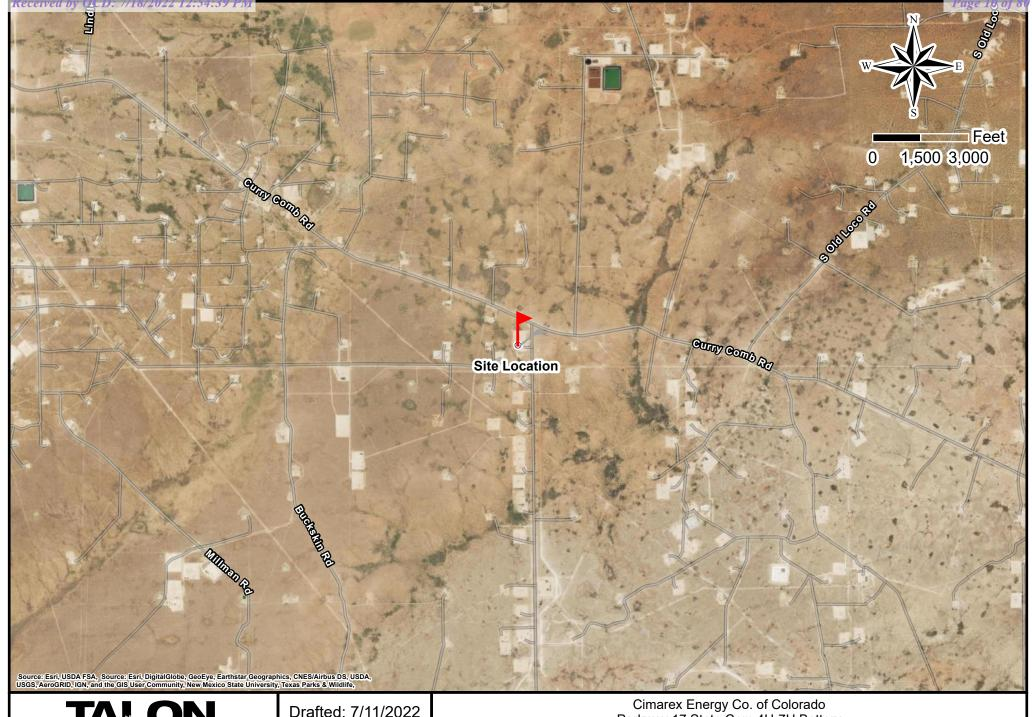
Appendix IV Photographic Documentation

Appendix V Laboratory Data



## **Appendix I**

Site Maps





Drafted: 7/11/2022

1 in = 3,000 ft

Drafted By: JAI

Cimarex Energy Co. of Colorado Parkway 17 State Com 4H-7H Battery Incident #nAPP2206234416 Eddy County, NM Figure 3 - Location Map



TALON LPE

Released to Imaging: 11/4/2022 2:11:00 PM

Drafted: 7/11/2022 1 in = 30 ft

Drafted By: JAI

Cimarex Energy Co. of Colorado Parkway 17 State Com 4H-7H Battery Incident #nAPP2206234416 Eddy County, NM Figure 1 - Assessment Map



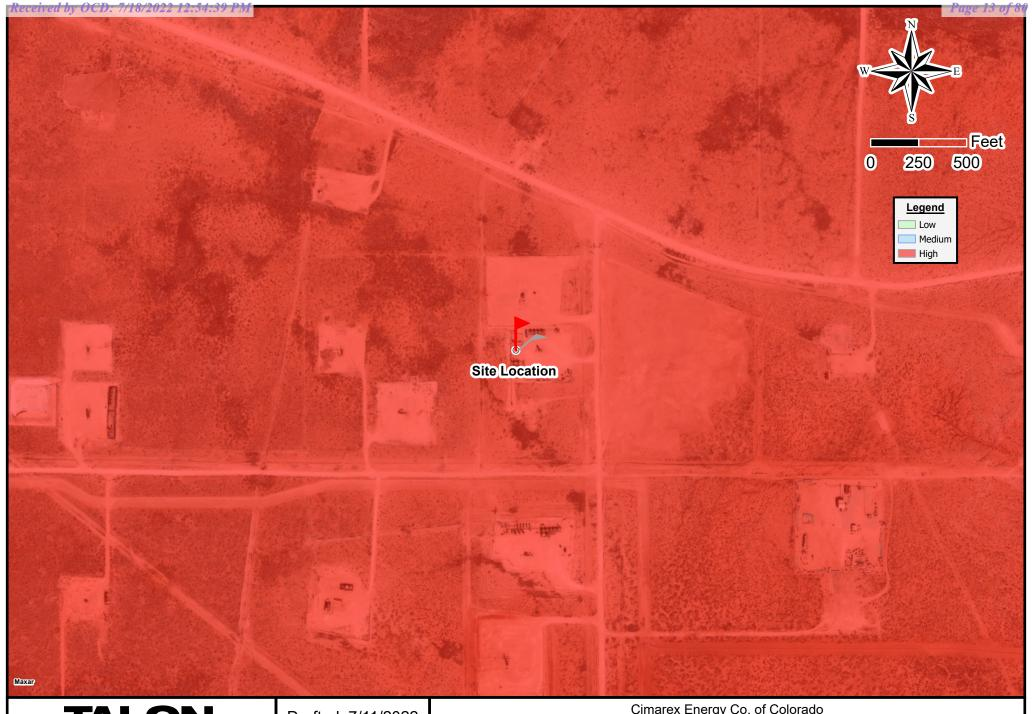
TALON
LPE

Released to Imaging: 11/4/2022 2:11:00 PM

Drafted: 7/11/2022 1 in = 30 ft

Drafted By: JAI

Cimarex Energy Co. of Colorado Parkway 17 State Com 4H-7H Battery Incident #nAPP2206234416 Eddy County, NM Figure 2 - Confirmation Map



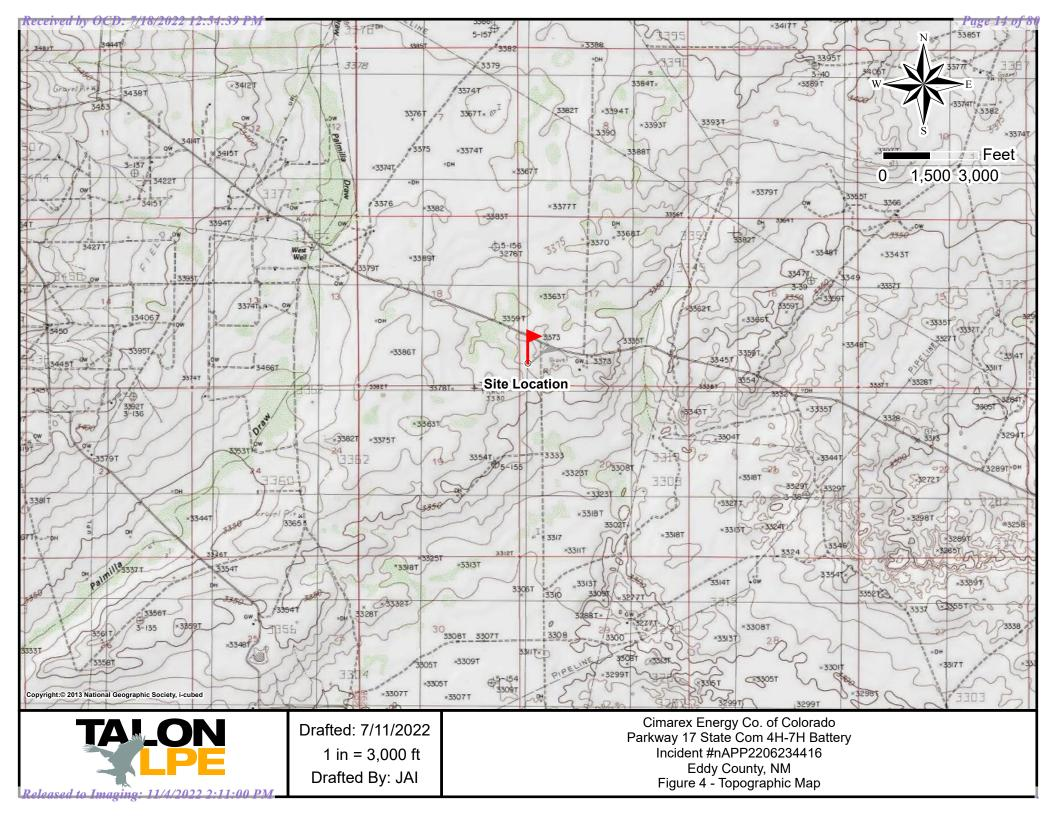


Drafted: 7/11/2022

1 in = 500 ft

Drafted By: JAI

Cimarex Energy Co. of Colorado Parkway 17 State Com 4H-7H Battery Incident #nAPP2206234416 Eddy County, NM Figure 5 - Karst Map



## National Flood Hazard Layer FIRMette

**FEMA** 

104°6'36"W 32°39'35"N AREA OF MINIMAL FLOOD HAZARD Eddy County 350120

Legend

SEE FIS REPORT FOR DETAILED LEGEND AND INDEX MAP FOR FIRM PANEL LAYOUT

Without Base Flood Elevation (BFE) With BFE or Depth Zone AE, AO, AH, VE, AR SPECIAL FLOOD HAZARD AREAS Regulatory Floodway

> of 1% annual chance flood with average depth less than one foot or with drainage areas of less than one square mile Zone X **Future Conditions 1% Annual** Chance Flood Hazard Zone X Area with Reduced Flood Risk due to

0.2% Annual Chance Flood Hazard, Areas

Levee. See Notes. Zone X OTHER AREAS OF Area with Flood Risk due to Levee Zone D FLOOD HAZARD

NO SCREEN Area of Minimal Flood Hazard Zone X

Effective LOMRs OTHER AREAS Area of Undetermined Flood Hazard Zone D

GENERAL - - - Channel, Culvert, or Storm Sewer STRUCTURES | LILLIL Levee, Dike, or Floodwall

> 20.2 Cross Sections with 1% Annual Chance 17.5 Water Surface Elevation **Coastal Transect**

Base Flood Elevation Line (BFE) Limit of Study Jurisdiction Boundary

-- Coastal Transect Baseline OTHER **Profile Baseline FEATURES** Hydrographic Feature

MAP PANELS

Digital Data Available No Digital Data Available

Unmapped

an authoritative property location.

The pin displayed on the map is an approximate point selected by the user and does not represent

This map complies with FEMA's standards for the use of digital flood maps if it is not void as described below. The basemap shown complies with FEMA's basemap accuracy standards

The flood hazard information is derived directly from the authoritative NFHL web services provided by FEMA. This map was exported on 3/3/2022 at 5:24 PM and does not reflect changes or amendments subsequent to this date and time. The NFHL and effective information may change or become superseded by new data over time.

This map image is void if the one or more of the following map elements do not appear: basemap imagery, flood zone labels, legend, scale bar, map creation date, community identifiers, FIRM panel number, and FIRM effective date. Map images for unmapped and unmodernized areas cannot be used for regulatory purposes.

Feet

2.000



## **Appendix II**

Groundwater Data, & Soil Survey



## New Mexico Office of the State Engineer

## Water Column/Average Depth to Water

(A CLW##### in the POD suffix indicates the POD has been replaced & no longer serves a water right file.)

(R=POD has been replaced, O=orphaned, C=the file is

closed)

(quarters are 1=NW 2=NE 3=SW 4=SE)

(quarters are smallest to largest) (NAD83 UTM in meters)

(In feet)

POD

		Sub-		Q	Q (	)							V	Vater
POD Number	Code	basin	County	64	16 4	Sec	Tws	Rng	X	$\mathbf{Y}$	DistanceDep	thWellDep	thWater Co	olumn
<u>CP 00646</u>		CP	ED	1	1 4	07	19S	29E	583155	3615551 🌑	2250	199	150	49
CP 01858 POD1		CP	ED	4	1 4	01	19S	28E	581872	3617163 🌍	4259	55		
<u>CP 01231 POD1</u>		CP	ED	4	4 2	2 36	19S	28E	582311	3609372	4401	300	75	225

Average Depth to Water:

112 feet

Minimum Depth:

75 feet

Maximum Depth:

150 feet

#### **Record Count:** 3

UTMNAD83 Radius Search (in meters):

**Easting (X):** 583963.59 **Northing (Y):** 3613451.87 **Radius:** 5000

The data is furnished by the NMOSE/ISC and is accepted by the recipient with the expressed understanding that the OSE/ISC make no warranties, expressed or implied, concerning the accuracy, completeness, reliability, usability, or suitability for any particular purpose of the data.

3/3/22 3:03 PM

WATER COLUMN/ AVERAGE DEPTH TO WATER



## New Mexico Office of the State Engineer

## **Point of Diversion Summary**

(quarters are 1=NW 2=NE 3=SW 4=SE)

(quarters are smallest to largest)

(NAD83 UTM in meters)

Well Tag **POD Number** Q64 Q16 Q4 Sec Tws Rng

 $\mathbf{X}$ 

NA CP 01858 POD1 4 01 19S 28E

581872 3617163

**Driller License:** 1249 **Driller Company:** 

ATKINS ENGINEERING ASSOC. INC.

**Driller Name:** 

11/17/2020

JACKIE D ATKINS

**Drill Finish Date:** 

11/17/2020 Plug Date:

11/30/2020

**Drill Start Date: Log File Date:** 

01/22/2021

**PCW Rcv Date:** 

Source:

Pump Type:

Pipe Discharge Size:

Depth Water:

Estimated Yield: 0 GPM

**Casing Size: Depth Well:** 55 feet

The data is furnished by the NMOSE/ISC and is accepted by the recipient with the expressed understanding that the OSE/ISC make no warranties, expressed or implied, concerning the accuracy, completeness, reliability, usability, or suitability for any particular purpose of the data.

3/3/22 3:03 PM

POINT OF DIVERSION SUMMARY



**VRCS** 

Natural Resources Conservation Service A product of the National Cooperative Soil Survey, a joint effort of the United States Department of Agriculture and other Federal agencies, State agencies including the Agricultural Experiment Stations, and local participants

# Custom Soil Resource Report for Eddy Area, New Mexico





#### This product is generated from the USDA-NRCS certified data as distance and area. A projection that preserves area, such as the contrasting soils that could have been shown at a more detailed Maps from the Web Soil Survey are based on the Web Mercator Date(s) aerial images were photographed: Feb 27, 2020—Feb The orthophoto or other base map on which the soil lines were Enlargement of maps beyond the scale of mapping can cause misunderstanding of the detail of mapping and accuracy of soil compiled and digitized probably differs from the background projection, which preserves direction and shape but distorts Soil map units are labeled (as space allows) for map scales imagery displayed on these maps. As a result, some minor Source of Map: Natural Resources Conservation Service Albers equal-area conic projection, should be used if more The soil surveys that comprise your AOI were mapped at 1:20,000. line placement. The maps do not show the small areas of Please rely on the bar scale on each map sheet for map accurate calculations of distance or area are required Coordinate System: Web Mercator (EPSG:3857) MAP INFORMATION Warning: Soil Map may not be valid at this scale. shifting of map unit boundaries may be evident. Version 17, Sep 12, 2021 Soil Survey Area: Eddy Area, New Mexico of the version date(s) listed below. Web Soil Survey URL: Survey Area Data: 1:50,000 or larger measurements. 28, 2020 Special Line Features Streams and Canals Interstate Highways Aerial Photography Very Stony Spot Major Roads Local Roads Stony Spot Spoil Area **US Routes** Wet Spot Other Rails Nater Features **Transportation 3ackground** MAP LEGEND W Ī Soil Map Unit Polygons Severely Eroded Spot Area of Interest (AOI) Soil Map Unit Points Miscellaneous Water Soil Map Unit Lines Closed Depression Marsh or swamp Perennial Water Mine or Quarry Special Point Features **Gravelly Spot** Rock Outcrop Saline Spot Sandy Spot Slide or Slip Gravel Pit Sodic Spot **Borrow Pit** Lava Flow Clay Spot Area of Interest (AOI) Sinkhole Blowout Landfill 9 Soils

#### Custom Soil Resource Report

### **Eddy Area, New Mexico**

#### SM—Simona-Bippus complex, 0 to 5 percent slopes

#### **Map Unit Setting**

National map unit symbol: 1w5x Elevation: 1,800 to 5,000 feet

Mean annual precipitation: 8 to 24 inches

Mean annual air temperature: 57 to 70 degrees F

Frost-free period: 180 to 230 days

Farmland classification: Not prime farmland

#### **Map Unit Composition**

Simona and similar soils: 55 percent Bippus and similar soils: 30 percent Minor components: 15 percent

Estimates are based on observations, descriptions, and transects of the mapunit.

#### **Description of Simona**

#### Setting

Landform: Plains, alluvial fans

Landform position (three-dimensional): Rise

Down-slope shape: Convex, linear

Across-slope shape: Linear

Parent material: Mixed alluvium and/or eolian sands

#### Typical profile

H1 - 0 to 19 inches: gravelly fine sandy loam

H2 - 19 to 23 inches: indurated

#### **Properties and qualities**

Slope: 0 to 3 percent

Depth to restrictive feature: 7 to 20 inches to petrocalcic

Drainage class: Well drained Runoff class: Very high

Capacity of the most limiting layer to transmit water (Ksat): Very low to moderately

low (0.00 to 0.06 in/hr)

Depth to water table: More than 80 inches

Frequency of flooding: None Frequency of ponding: None

Calcium carbonate, maximum content: 15 percent

Maximum salinity: Nonsaline to very slightly saline (0.0 to 2.0 mmhos/cm)

Sodium adsorption ratio, maximum: 1.0

Available water supply, 0 to 60 inches: Very low (about 2.1 inches)

#### Interpretive groups

Land capability classification (irrigated): None specified

Land capability classification (nonirrigated): 7e

Hydrologic Soil Group: D

Ecological site: R042XC002NM - Shallow Sandy

Hydric soil rating: No

#### Custom Soil Resource Report

#### **Description of Bippus**

#### Setting

Landform: Flood plains, alluvial fans

Landform position (three-dimensional): Talf, rise

Down-slope shape: Convex, linear Across-slope shape: Linear Parent material: Mixed alluvium

#### Typical profile

H1 - 0 to 37 inches: silty clay loam H2 - 37 to 60 inches: clay loam

#### **Properties and qualities**

Slope: 0 to 5 percent

Depth to restrictive feature: More than 80 inches

Drainage class: Well drained Runoff class: Very low

Capacity of the most limiting layer to transmit water (Ksat): Moderately high to high

(0.60 to 2.00 in/hr)

Depth to water table: More than 80 inches Frequency of flooding: OccasionalNone

Frequency of ponding: None

Calcium carbonate, maximum content: 40 percent

Maximum salinity: Nonsaline to very slightly saline (0.0 to 2.0 mmhos/cm)

Sodium adsorption ratio, maximum: 1.0

Available water supply, 0 to 60 inches: Moderate (about 8.7 inches)

#### Interpretive groups

Land capability classification (irrigated): 2e Land capability classification (nonirrigated): 3e

Hydrologic Soil Group: B

Ecological site: R042XC017NM - Bottomland

Hydric soil rating: No

#### **Minor Components**

#### Simona

Percent of map unit: 8 percent

Ecological site: R042XC002NM - Shallow Sandy

Hydric soil rating: No

#### **Bippus**

Percent of map unit: 7 percent

Ecological site: R042XC017NM - Bottomland

Hydric soil rating: No



## **Appendix III**

C-141 Forms, NMOCD Correspondence, Liner Inspection Certification District I
1625 N. French Dr., Hobbs, NM 88240
District II
811 S. First St., Artesia, NM 88210
District III
1000 Rio Brazos Road, Aztec, NM 87410
District IV
1220 S. St. Francis Dr., Santa Fe, NM 87505

State of New Mexico Energy Minerals and Natural Resources Department

Oil Conservation Division 1220 South St. Francis Dr. Santa Fe, NM 87505 Form C-141 Revised August 24, 2018 Submit to appropriate OCD District office

Incident ID	nAPP2206234416
District RP	
Facility ID	fAPP2202780782
Application ID	

## **Release Notification**

#### **Responsible Party**

				1					
Responsible	Party: Cima	rex Energy Co. o	f Colorado		OGRID: 162683				
Contact Nan	ne: Laci Luiş	g			Contact Telephone: (432) 571-7800				
Contact ema	il: laci.luig@	coterra.com			Incident #	# (assigned by OCD) nAPP2206234416			
Contact mail Midland, TX		600 N Marienfel	d Street, Ste. 600	0					
			Locatio	n of Re	elease S	Source			
Latitude 32.6	5554			1	Longitude .	-104.10416			
Latitude 52.0			(NAD 83 in 6	decimal deg	rees to 5 decir	imal places)			
Site Name: P	arkway 17 S	State Com 4H-7H	Battery		Site Type:	:: Battery			
Date Release	Discovered	: 3/2/2022			API# (if app	pplicable)			
II '4 I 44	C 4:	T - 1:	l p						
Unit Letter	Section	Township	Range	T 44	Cour	inty			
M	17	19S	29E	Eddy					
Surface Owne			Nature ar	nd Vol	ume of l	Release  To justification for the volumes provided below)			
Crude Oi		Volume Release		acii caicaiaii	ons or specific	Volume Recovered (bbls) 5			
Produced	Water	Volume Releas	ed (bbls)			Volume Recovered (bbls)			
		Is the concentrate produced water	ation of dissolved >10,000 mg/l?	d chloride	in the	☐ Yes ☐ No			
Condensa	ate	Volume Release	ed (bbls)			Volume Recovered (bbls)			
Natural C	das	Volume Releas	ed (Mcf)			Volume Recovered (Mcf)			
Other (de	Other (describe) Volume/Weight Released (provide units					Volume/Weight Recovered (provide units)			
hydro vac wa will be instal	gasket on the as called to led on the fi	ne heater treater fa	r the product insi vironmental com	ide the line	ed containn	te lined containment and 12 barrels onto the well pad. A ament and begin removing impacted soil. A new gasket ted to remediate impacted soils. A liner inspection will			

Page 26 of 80

Incident ID	nAPP2206234416
District RP	
Facility ID	fAPP2202780782
Application ID	

Was this a major release as defined by 19.15.29.7(A) NMAC?	If YES, for what reason(s) does the re-	sponsible party consider this a major release?					
☐ Yes ⊠ No							
If YES, was immediate no By: Laci Luig To: OCD Enviro, Ryan M By: Email		whom? When and by what means (phone, email, etc)?					
Initial Response							
The responsible p	party must undertake the following actions immed	liately unless they could create a safety hazard that would result in injury					
The source of the rele	ease has been stopped.						
∑ The impacted area ha	s been secured to protect human health	and the environment.					
Released materials ha	we been contained via the use of berms	or dikes, absorbent pads, or other containment devices.					
All free liquids and re	ecoverable materials have been removed	l and managed appropriately.					
If all the actions described	d above have <u>not</u> been undertaken, expla	ain why:					
has begun, please attach	a narrative of actions to date. If remed	ce remediation immediately after discovery of a release. If remediation lial efforts have been successfully completed or if the release occurred C), please attach all information needed for closure evaluation.					
I hereby certify that the information given above is true and complete to the best of my knowledge and understand that pursuant to OCD rules and regulations all operators are required to report and/or file certain release notifications and perform corrective actions for releases which may endanger public health or the environment. The acceptance of a C-141 report by the OCD does not relieve the operator of liability should their operations have failed to adequately investigate and remediate contamination that pose a threat to groundwater, surface water, human health or the environment. In addition, OCD acceptance of a C-141 report does not relieve the operator of responsibility for compliance with any other federal, state, or local laws and/or regulations.							
Printed Name: Laci Luig_		Title: ESH Specialist					
Signature: <u>a c</u>		Title: ESH Specialist  Date: 3/3/2022					
email: laci.luig@coterra.c	com						
OCD Only							
Received by:Jocely	n Harimon	Date: 07/18/2022					

Page 27 of 80

Incident ID	nAPP2206234416
District RP	
Facility ID	fAPP2202780782
Application ID	

## Site Assessment/Characterization

This information must be provided to the appropriate district office no later than 90 days after the release discovery date.

What is the shallowest depth to groundwater beneath the area affected by the release?	55 (ft bgs)	
Did this release impact groundwater or surface water?	Yes No	
Are the lateral extents of the release within 300 feet of a continuously flowing watercourse or any other significant watercourse?	Yes No	
Are the lateral extents of the release within 200 feet of any lakebed, sinkhole, or playa lake (measured from the ordinary high-water mark)?	☐ Yes ⊠ No	
Are the lateral extents of the release within 300 feet of an occupied permanent residence, school, hospital, institution, or church?	☐ Yes ⊠ No	
Are the lateral extents of the release within 500 horizontal feet of a spring or a private domestic fresh water well used by less than five households for domestic or stock watering purposes?	☐ Yes ⊠ No	
Are the lateral extents of the release within 1000 feet of any other fresh water well or spring?	☐ Yes ⊠ No	
Are the lateral extents of the release within incorporated municipal boundaries or within a defined municipal fresh water well field?	☐ Yes ⊠ No	
Are the lateral extents of the release within 300 feet of a wetland?		
Are the lateral extents of the release overlying a subsurface mine?	Yes No	
Are the lateral extents of the release overlying an unstable area such as karst geology?	Yes No	
Are the lateral extents of the release within a 100-year floodplain?	Yes No	
Did the release impact areas <b>not</b> on an exploration, development, production, or storage site?	☐ Yes ⊠ No	
	☐ Yes ⊠ No	
Attach a comprehensive report (electronic submittals in .pdf format are preferred) demonstrating the lateral and ver contamination associated with the release have been determined. Refer to 19.15.29.11 NMAC for specifics.	tical extents of so	oil

Characterization Report Checklist: Each of the following items must be included in the report.
Scaled site map showing impacted area, surface features, subsurface features, delineation points, and monitoring wells.
Field data
Data table of soil contaminant concentration data
Depth to water determination
Determination of water sources and significant watercourses within ½-mile of the lateral extents of the release
Boring or excavation logs
Photographs including date and GIS information
☐ Topographic/Aerial maps
I aboratory data including chain of custody

If the site characterization report does not include completed efforts at remediation of the release, the report must include a proposed remediation plan. That plan must include the estimated volume of material to be remediated, the proposed remediation technique, proposed sampling plan and methods, anticipated timelines for beginning and completing the remediation. The closure criteria for a release are contained in Table 1 of 19.15.29.12 NMAC, however, use of the table is modified by site- and release-specific parameters.

Received by OCD: 7/18/2022 12:54:39 PM Form C-141 State of New Mexico Page 4 Oil Conservation Division

	Page 28 of 8	80
Incident ID	nAPP2206234416	
District RP		
Facility ID	fAPP2202780782	

Application ID

I hereby certify that the information given above is true and complete to the best of my knowledge and understand that pursuant to OCD rules and regulations all operators are required to report and/or file certain release notifications and perform corrective actions for releases which may endanger public health or the environment. The acceptance of a C-141 report by the OCD does not relieve the operator of liability should their operations have failed to adequately investigate and remediate contamination that pose a threat to groundwater, surface water, human health or the environment. In addition, OCD acceptance of a C-141 report does not relieve the operator of responsibility for compliance with any other federal, state, or local laws and/or regulations.		
Printed Name: Laci Luig	Title: ESH Specialist	
Signature:	Date: 6/30/2022	
email: laci.luig@coterra.com	Telephone: (432) 208-3035	
OCD Only		
Received by:	Date:	

Page 29 of 80

Incident ID	nAPP2206234416
District RP	
Facility ID	fAPP2202780782
Application ID	

## Closure

The responsible party must attach information demonstrating they have complied with all applicable closure requirements and any conditions or directives of the OCD. This demonstration should be in the form of a comprehensive report (electronic submittals in .pdf format are preferred) including a scaled site map, sampling diagrams, relevant field notes, photographs of any excavation prior to backfilling, laboratory data including chain of custody documents of final sampling, and a narrative of the remedial activities. Refer to 19.15.29.12 NMAC.

Closure Report Attachment Checklist: Each of the following items must be included in the closure report.

A scaled site and sampling diagram as described in 19.15.29.11 NMAC			
Photographs of the remediated site prior to backfill or photos of the liner integrity if applicable (Note: appropriate OCD District office must be notified 2 days prior to liner inspection)			
☐ Laboratory analyses of final sampling (Note: appropriate ODC District office must be notified 2 days prior to final sampling)			
Description of remediation activities			
and regulations all operators are required to report and/or file certain may endanger public health or the environment. The acceptance of	nediate contamination that pose a threat to groundwater, surface water, a C-141 report does not relieve the operator of responsibility for tions. The responsible party acknowledges they must substantially nditions that existed prior to the release or their final land use in		
	Title: ESH Specialist		
Signature:	Date: 7/11/2022		
email: laci.luig@coterra.com	Telephone: (432) 208-3035		
OCD Only			
Received by:	Date:		
Closure approval by the OCD does not relieve the responsible party of liability should their operations have failed to adequately investigate and remediate contamination that poses a threat to groundwater, surface water, human health, or the environment nor does not relieve the responsible party of compliance with any other federal, state, or local laws and/or regulations.			
Closure Approved by:	Date:		
Printed Name:	Title:		
<del>_</del>			

From: <u>Laci Luig</u>

To: NMOCD Spill Notifications; Ryan Mann - NM SLO

Cc: Rebecca Pons

**Subject:** nAPP2206234416 Parkway 17 State Com Battery confirmation sampling

**Date:** Thursday, June 16, 2022 5:11:39 PM

Attachments: <u>image003.jpg</u>

This message originated from an **External Source**. Please use proper judgment and caution when opening attachments, clicking links, or responding to this email.

Good afternoon,

This email serves as notification for confirmation sampling on the Parkway 17 State Com Battery. Sampling is scheduled to begin June 20<sup>th</sup> at 8am (MST). Talon will be onsite for field and confirmation sampling.

#### Thank you,



Laci Luig | Environmental Safety & Health Specialist
T: 432.571.7810 | M: 432.208.3035 | laci.luig@coterra.com | www.coterra.com
Coterra Energy Inc. | 600 N. Marienfeld Street, Suite 600 | Midland, TX 79701

Coterra Energy Inc. is the result of the merger of Cimarex Energy Co. and Cabot Oil & Gas Corporation on October 1, 2021.

This message may contain confidential and/or privileged information. If you are not the addressee or authorized to receive this for the addressee, you must not use, copy, disclose or take any action based on this message or any information herein. If you have received this message in error, please advise the sender immediately by reply e-mail and delete this message.

#### **Rebecca Pons**

From: Laci Luig <Laci.Luig@coterra.com>
Sent: Thursday, June 30, 2022 3:46 PM

**To:** NMOCD Spill Notifications; Ryan Mann - NM SLO

**Cc:** Rebecca Pons

**Subject:** nAPP2206234416 Parkway 17 State Com Battery liner inspection

This message originated from an **External Source**. Please use proper judgment and caution when opening attachments, clicking links, or responding to this email.

Good afternoon,

A liner inspection at the Cimarex, Parkway 17 State Com Battery has been scheduled for Tuesday, July 5<sup>th</sup> at 8am (MST).

Incident ID: nAPP2206234416 Coordinates: 32.65554, -104.10416

Thank you,



Laci Luig | Environmental Safety & Health Specialist
T: 432.571.7810 | M: 432.208.3035 | <u>laci.luig@coterra.com</u> | <u>www.coterra.com</u>
Coterra Energy Inc. | 600 N. Marienfeld Street, Suite 600 | Midland, TX 79701

Coterra Energy Inc. is the result of the merger of Cimarex Energy Co. and Cabot Oil & Gas Corporation on October 1, 2021.

This message may contain confidential and/or privileged information. If you are not the addressee or authorized to receive this for the addressee, you must not use, copy, disclose or take any action based on this message or any information herein. If you have received this message in error, please advise the sender immediately by reply e-mail and delete this message.

# Liner Integrity Certification

The following serves to verify that the affected liner has been inspected and found to be in serviceable condition in accordance with 19.15.29.11 A.(5)(a)(i-ii) of the New Mexico Administrative Code.

Facility ID: fAPP2202780782

Date: July 5, 2022

Incident ID(s): nAPP2206234416

- ☑ Responsible Party has visually inspected the liner.
- ☑ Liner remains intact and was able to contain the leak in question.
- At least two business days' notice was given to the appropriate division district office before conducting the liner inspection.
- Photographs illustrating liner integrity are included.





**Photograph No.1 Description:** 

South side of liner



**Photograph No.2 Description:** 

Liner under source of release



**Photograph No.3 Description:** 

West side of liner



**Photograph No.4 Description:** 


North side of liner



## Appendix IV


Photographic Documentation






**Photograph No.1 Description:** 

Excavation of former containment area.



**Photograph No.2 Description:** 

Impacted Area around utility panel.



**Photograph No.3 Description:** 

Surface staining Pad area.



**Photograph No.4 Description:** 

Hydro-vacked electrical line.





**Photograph No.5 Description:** 

Aerial photo of excavated area.



**Photograph No.6 Description:** 

Site restored to grade.



### Appendix V

Laboratory Data



March 09, 2022

**REBECCA PONS** 

TALON LPE

408 W. TEXAS AVE.

ARTESIA, NM 88210

RE: PARKWAY 17

Enclosed are the results of analyses for samples received by the laboratory on 03/07/22 17:00.

Cardinal Laboratories is accredited through Texas NELAP under certificate number T104704398-21-14. Accreditation applies to drinking water, non-potable water and solid and chemical materials. All accredited analytes are denoted by an asterisk (\*). For a complete list of accredited analytes and matrices visit the TCEQ website at <a href="https://www.tceq.texas.gov/field/ga/lab">www.tceq.texas.gov/field/ga/lab</a> accred certif.html.

Cardinal Laboratories is accreditated through the State of Colorado Department of Public Health and Environment for:

Method EPA 552.2 Haloacetic Acids (HAA-5)
Method EPA 524.2 Total Trihalomethanes (TTHM)
Method EPA 524.4 Regulated VOCs (V1, V2, V3)

Accreditation applies to public drinking water matrices.

Celey D. Keene

This report meets NELAP requirements and is made up of a cover page, analytical results, and a copy of the original chain-of-custody. If you have any questions concerning this report, please feel free to contact me.

Sincerely,

Celey D. Keene

Lab Director/Quality Manager



### Analytical Results For:

TALON LPE REBECCA PONS 408 W. TEXAS AVE. ARTESIA NM, 88210

Fax To: (575) 745-8905

Received: 03/07/2022 Sampling Date: 03/03/2022

Reported: 03/09/2022 Sampling Type: Soil

Project Name: PARKWAY 17 Sampling Condition: Cool & Intact
Project Number: 701162.115.01 Sample Received By: Tamara Oldaker

A ... - I. ... - - I D. .. MC\

Project Location: CIMAREX - EDDY CO NM

### Sample ID: S - 1 0-1' R (H220895-01)

BTEX 8021B	mg,	'kg	Analyze	d By: MS\					S-04
Analyte	Result	Reporting Limit	Analyzed	Method Blank	BS	% Recovery	True Value QC	RPD	Qualifier
Benzene*	2.56	0.500	03/08/2022	ND	2.04	102	2.00	5.38	
Toluene*	64.3	0.500	03/08/2022	ND	2.04	102	2.00	4.53	
Ethylbenzene*	33.6	0.500	03/08/2022	ND	2.05	102	2.00	5.17	
Total Xylenes*	215	1.50	03/08/2022	ND	6.30	105	6.00	5.37	
Total BTEX	315	3.00	03/08/2022	ND					
Surrogate: 4-Bromofluorobenzene (PID	215	% 69.9-14	0						
Chloride, SM4500Cl-B	mg,	'kg	Analyze	d By: AC					
Analyte	Result	Reporting Limit	Analyzed	Method Blank	BS	% Recovery	True Value QC	RPD	Qualifier
Chloride	1710	16.0	03/08/2022	ND	400	100	400	3.92	
TPH 8015M	mg,	/kg	Analyze	d By: MS					S-06
Analyte	Result	Reporting Limit	Analyzed	Method Blank	BS	% Recovery	True Value QC	RPD	Qualifier
GRO C6-C10*	6540	50.0	03/08/2022	ND	223	112	200	1.46	
DRO >C10-C28*	13800	50.0	03/08/2022	ND	185	92.6	200	0.611	
EXT DRO >C28-C36	1950	50.0	03/08/2022	ND					
Surrogate: 1-Chlorooctane	715	% 66.9-13	6						
Surrogate: 1-Chlorooctadecane	543	% 59.5-14	2						

Cardinal Laboratories \*=Accredited Analyte

PLEASE NOTE: Liability and Damages. Cardinal's liability and client's exclusive remedy for any claim arising, whether based in contract or tort, shall be limited to the amount paid by client for analyses. All claims, including those for negligence and any other cause whistoever shall be deemed waived unless made in writing and received by Cardinal within thirty (30) days after completion of the applicable service. In no event shall Cardinal be liable for incidental or consequential damages, including, without limitation, business interruptions, loss of use, or loss of profits incurred by client, its subsidiaries, affiliates or successors arising out of or related to the performance of the services hereunder by Cardinal, regardless of whether such claim is based upon any of the above stated reasons or otherwise. Results relate only to the samples identified above. This report shall not be reproduced except in full with written approval of Cardinal Laboratories.

Celey D. Keene



PHONE (575) 393-2326 ° 101 E. MARLAND ° HOBBS, NM 88240

### Analytical Results For:

TALON LPE **REBECCA PONS** 408 W. TEXAS AVE. ARTESIA NM, 88210 Fax To: (575) 745-8905

Received: 03/07/2022 Sampling Date: 03/03/2022

Reported: 03/09/2022 Sampling Type: Soil

Project Name: PARKWAY 17 Sampling Condition: Cool & Intact Sample Received By: Tamara Oldaker Project Number: 701162.115.01

Project Location: CIMAREX - EDDY CO NM

### Sample ID: S - 2 0-1' R (H220895-02)

BTEX 8021B	mg	/kg	Analyze	d By: MS\					S-04
Analyte	Result	Reporting Limit	Analyzed	Method Blank	BS	% Recovery	True Value QC	RPD	Qualifier
Benzene*	1.50	0.500	03/08/2022	ND	2.04	102	2.00	5.38	
Toluene*	36.4	0.500	03/08/2022	ND	2.04	102	2.00	4.53	
Ethylbenzene*	18.6	0.500	03/08/2022	ND	2.05	102	2.00	5.17	
Total Xylenes*	130	1.50	03/08/2022	ND	6.30	105	6.00	5.37	
Total BTEX	186	3.00	03/08/2022	ND					
Surrogate: 4-Bromofluorobenzene (PID	175	% 69.9-14	0						
Chloride, SM4500Cl-B	mg,	/kg	Analyze	d By: AC					
Analyte	Result	Reporting Limit	Analyzed	Method Blank	BS	% Recovery	True Value QC	RPD	Qualifier
Chloride	2080	16.0	03/08/2022	ND	400	100	400	3.92	
TPH 8015M	mg	/kg	Analyze	d By: MS					S-06
Analyte	Result	Reporting Limit	Analyzed	Method Blank	BS	% Recovery	True Value QC	RPD	Qualifier
GRO C6-C10*	3820	50.0	03/08/2022	ND	223	112	200	1.46	
DRO >C10-C28*	8310	50.0	03/08/2022	ND	185	92.6	200	0.611	
EXT DRO >C28-C36	1200	50.0	03/08/2022	ND					
Surrogate: 1-Chlorooctane	417	% 66.9-13	6						
Surrogate: 1-Chlorooctadecane	329	% 59 5-14	2						

Surrogate: 1-Chlorooctadecane 329 % 59.5-142

Cardinal Laboratories \*=Accredited Analyte

PLEASE NOTE: Liability and Damages. Cardinal's liability and client's exclusive remedy for any claim arising, whether based in contract or tort, shall be limited to the amount paid by client for analyses. All claims, including those for negligence and any other cause whatsoever shall be deemed waived unless made in writing and received by Cardinal within thirty (30) days after completion of the applicable service. In no event shall Cardinal be liable for incidental or consequential damages, including, without limitation, business interruptions, loss of use, or loss of profits incurred by client, its subsidiaries, affiliates or successors arising out of or related to the performance of the services hereunder by Cardinal, regardless of whether such claim is based upon any of the above stated reasons or otherwise. Results relate only to the samples identified above. This report shall not be reproduced except in full with written approval of Cardinal Laboratories.

Celey D. Keine

C-04



### PHONE (575) 393-2326 ° 101 E. MARLAND ° HOBBS, NM 88240

### Analytical Results For:

TALON LPE
REBECCA PONS
408 W. TEXAS AVE.
ARTESIA NM, 88210
Fax To: (575) 745-8905

Received: 03/07/2022 Sampling Date: 03/03/2022

Reported: 03/09/2022 Sampling Type: Soil

Project Name: PARKWAY 17 Sampling Condition: Cool & Intact
Project Number: 701162.115.01 Sample Received By: Tamara Oldaker

Applyzod By: MC\

Project Location: CIMAREX - EDDY CO NM

### Sample ID: S - 3 0-1' R (H220895-03)

RTFY 8021R

B1EX 8021B	mg	/кд	Anaiyze	a By: MS\					5-04
Analyte	Result	Reporting Limit	Analyzed	Method Blank	BS	% Recovery	True Value QC	RPD	Qualifier
Benzene*	1.35	0.500	03/08/2022	ND	2.04	102	2.00	5.38	
Toluene*	36.3	0.500	03/08/2022	ND	2.04	102	2.00	4.53	
Ethylbenzene*	19.8	0.500	03/08/2022	ND	2.05	102	2.00	5.17	
Total Xylenes*	137	1.50	03/08/2022	ND	6.30	105	6.00	5.37	
Total BTEX	194	3.00	03/08/2022	ND					
Surrogate: 4-Bromofluorobenzene (PID	184	% 69.9-14	0						
Chloride, SM4500CI-B	mg,	/kg	Analyze	ed By: AC					
Analyte	Result	Reporting Limit	Analyzed	Method Blank	BS	% Recovery	True Value QC	RPD	Qualifier
Chloride	2520	16.0	03/08/2022	ND	432	108	400	0.00	QM-07
TPH 8015M	mg,	/kg	Analyze	ed By: MS					S-06
Analyte	Result	Reporting Limit	Analyzed	Method Blank	BS	% Recovery	True Value QC	RPD	Qualifier
GRO C6-C10*	4310	50.0	03/08/2022	ND	223	112	200	1.46	
DRO >C10-C28*	11000	50.0	03/08/2022	ND	185	92.6	200	0.611	
EXT DRO >C28-C36	1560	50.0	03/08/2022	ND					
Surrogate: 1-Chlorooctane	529	% 66.9-13	6						
Surrogate: 1-Chlorooctadecane	486	% 59.5-14	2						

Cardinal Laboratories \*=Accredited Analyte

PLEASE NOTE: Liability and Damages. Cardinal's liability and client's exclusive remedy for any claim arising, whether based in contract or tort, shall be limited to the amount paid by client for analyses. All claims, including those for negligence and any other cause whistoever shall be deemed waived unless made in writing and received by Cardinal within thirty (30) days after completion of the applicable service. In no event shall Cardinal be liable for incidental or consequential damages, including, without limitation, business interruptions, loss of use, or loss of profits incurred by client, its subsidiaries, affiliates or successors arising out of or related to the performance of the services hereunder by Cardinal, regardless of whether such claim is based upon any of the above stated reasons or otherwise. Results relate only to the samples identified above. This report shall not be reproduced except in full with written approval of Cardinal Laboratories.

Celey D. Kreene



PHONE (575) 393-2326 ° 101 E. MARLAND ° HOBBS, NM 88240

### Analytical Results For:

TALON LPE **REBECCA PONS** 408 W. TEXAS AVE. ARTESIA NM, 88210 Fax To: (575) 745-8905

Received: 03/07/2022 Sampling Date: 03/03/2022

Reported: 03/09/2022 Sampling Type: Soil

Project Name: PARKWAY 17 Sampling Condition: Cool & Intact Sample Received By: Project Number: 701162.115.01 Tamara Oldaker

Project Location: CIMAREX - EDDY CO NM

### Sample ID: S - 4 0-1' R (H220895-04)

BTEX 8021B	mg	/kg	Analyze	d By: MS\					S-04
Analyte	Result	Reporting Limit	Analyzed	Method Blank	BS	% Recovery	True Value QC	RPD	Qualifier
Benzene*	3.20	0.500	03/09/2022	ND	2.04	102	2.00	5.38	
Toluene*	58.1	0.500	03/09/2022	ND	2.04	102	2.00	4.53	
Ethylbenzene*	25.9	0.500	03/09/2022	ND	2.05	102	2.00	5.17	
Total Xylenes*	169	1.50	03/09/2022	ND	6.30	105	6.00	5.37	
Total BTEX	257	3.00	03/09/2022	ND					
Surrogate: 4-Bromofluorobenzene (PID	193	% 69.9-14	0						
Chloride, SM4500Cl-B	mg	/kg	Analyze	d By: AC					
Analyte	Result	Reporting Limit	Analyzed	Method Blank	BS	% Recovery	True Value QC	RPD	Qualifier
Chloride	496	16.0	03/08/2022	ND	432	108	400	0.00	
TPH 8015M	mg,	/kg	Analyze	d By: MS					S-06
Analyte	Result	Reporting Limit	Analyzed	Method Blank	BS	% Recovery	True Value QC	RPD	Qualifier
GRO C6-C10*	6290	100	03/09/2022	ND	223	112	200	1.46	
DRO >C10-C28*	12100	100	03/09/2022	ND	185	92.6	200	0.611	
EXT DRO >C28-C36	1580	100	03/09/2022	ND					
Surrogate: 1-Chlorooctane	608	% 66.9-13	6						
Surrogate: 1-Chlorooctadecane	452	% 59.5-14	2						

Cardinal Laboratories \*=Accredited Analyte

PLEASE NOTE: Liability and Damages. Cardinal's liability and client's exclusive remedy for any claim arising, whether based in contract or tort, shall be limited to the amount paid by client for analyses. All claims, including those for negligence and any other cause whatsoever shall be deemed waived unless made in writing and received by Cardinal within thirty (30) days after completion of the applicable service. In no event shall Cardinal be liable for incidental or consequential damages, including, without limitation, business interruptions, loss of use, or loss of profits incurred by client, its subsidiaries, affiliates or successors arising out of or related to the performance of the services hereunder by Cardinal, regardless of whether such claim is based upon any of the above stated reasons or otherwise. Results relate only to the samples identified above. This report shall not be reproduced except in full with written approval of Cardinal Laboratories.

Celey D. Keene



### Analytical Results For:

TALON LPE
REBECCA PONS
408 W. TEXAS AVE.
ARTESIA NM, 88210
Fax To: (575) 745-8905

Received: 03/07/2022 Sampling Date: 03/03/2022

Reported: 03/09/2022 Sampling Type: Soil

Project Name: PARKWAY 17 Sampling Condition: Cool & Intact
Project Number: 701162.115.01 Sample Received By: Tamara Oldaker

Project Location: CIMAREX - EDDY CO NM

### Sample ID: BG - 1 0' (H220895-05)

BTEX 8021B	mg	/kg	Analyze	d By: MS\					
Analyte	Result	Reporting Limit	Analyzed	Method Blank	BS	% Recovery	True Value QC	RPD	Qualifier
Benzene*	0.157	0.050	03/08/2022	ND	2.04	102	2.00	5.38	
Toluene*	0.572	0.050	03/08/2022	ND	2.04	102	2.00	4.53	
Ethylbenzene*	0.082	0.050	03/08/2022	ND	2.05	102	2.00	5.17	
Total Xylenes*	0.371	0.150	03/08/2022	ND	6.30	105	6.00	5.37	
Total BTEX	1.18	0.300	03/08/2022	ND					
Surrogate: 4-Bromofluorobenzene (PID	107	% 69.9-14	10						
Chloride, SM4500Cl-B	mg,	/kg	Analyze	d By: AC					
Analyte	Result	Reporting Limit	Analyzed	Method Blank	BS	% Recovery	True Value QC	RPD	Qualifier
Chloride	16.0	16.0	03/08/2022	ND	432	108	400	0.00	
TPH 8015M	mg,	/kg	Analyze	d By: MS					
Analyte	Result	Reporting Limit	Analyzed	Method Blank	BS	% Recovery	True Value QC	RPD	Qualifier
GRO C6-C10*	16.4	10.0	03/09/2022	ND	223	112	200	1.46	
DRO >C10-C28*	15.0	10.0	03/09/2022	ND	185	92.6	200	0.611	
EXT DRO >C28-C36	11.2	10.0	03/09/2022	ND					
Surrogate: 1-Chlorooctane	85.9	% 66.9-13	26						
Surrogate: 1-Chlorooctadecane	81.4	% 59.5-14	12						

### Cardinal Laboratories \*=Accredited Analyte

PLEASE NOTE: Liability and Damages. Cardinal's liability and client's exclusive remedy for any claim arising, whether based in contract or tort, shall be limited to the amount paid by client for analyses. All claims, including those for negligence and any other cause whistoever shall be deemed waived unless made in writing and received by Cardinal within thirty (30) days after completion of the applicable service. In no event shall Cardinal be liable for incidental or consequential damages, including, without limitation, business interruptions, loss of use, or loss of profits incurred by client, its subsidiaries, affiliates or successors arising out of or related to the performance of the services hereunder by Cardinal, regardless of whether such claim is based upon any of the above stated reasons or otherwise. Results related only to the samples identified above. This report shall not be reproduced except in full with written approval of Cardinal Laboratories.

Celey D. Keine



### Analytical Results For:

TALON LPE
REBECCA PONS
408 W. TEXAS AVE.
ARTESIA NM, 88210
Fax To: (575) 745-8905

Received: 03/07/2022 Sampling Date: 03/03/2022

Reported: 03/09/2022 Sampling Type: Soil

Project Name: PARKWAY 17 Sampling Condition: Cool & Intact
Project Number: 701162.115.01 Sample Received By: Tamara Oldaker

Project Location: CIMAREX - EDDY CO NM

### Sample ID: BG - 2 0' (H220895-06)

BTEX 8021B	mg	/kg	Analyze	d By: MS\					
Analyte	Result	Reporting Limit	Analyzed	Method Blank	BS	% Recovery	True Value QC	RPD	Qualifier
Benzene*	0.104	0.050	03/08/2022	ND	2.04	102	2.00	5.38	
Toluene*	0.541	0.050	03/08/2022	ND	2.04	102	2.00	4.53	
Ethylbenzene*	0.086	0.050	03/08/2022	ND	2.05	102	2.00	5.17	
Total Xylenes*	0.347	0.150	03/08/2022	ND	6.30	105	6.00	5.37	
Total BTEX	1.08	0.300	03/08/2022	ND					
Surrogate: 4-Bromofluorobenzene (PID	106	% 69.9-14	0						
Chloride, SM4500CI-B	mg,	/kg	Analyze	d By: AC					
Analyte	Result	Reporting Limit	Analyzed	Method Blank	BS	% Recovery	True Value QC	RPD	Qualifier
Chloride	<16.0	16.0	03/08/2022	ND	432	108	400	0.00	
TPH 8015M	mg,	/kg	Analyze	d By: MS					
Analyte	Result	Reporting Limit	Analyzed	Method Blank	BS	% Recovery	True Value QC	RPD	Qualifier
GRO C6-C10*	16.4	10.0	03/08/2022	ND	223	112	200	1.46	
DRO >C10-C28*	<10.0	10.0	03/08/2022	ND	185	92.6	200	0.611	
EXT DRO >C28-C36	<10.0	10.0	03/08/2022	ND					
Surrogate: 1-Chlorooctane	82.5	% 66.9-13	6						
Surrogate: 1-Chlorooctadecane	77.5	% 59.5-14	22						

### Cardinal Laboratories \*=Accredited Analyte

PLEASE NOTE: Liability and Damages. Cardinal's liability and client's exclusive remedy for any claim arising, whether based in contract or tort, shall be limited to the amount paid by client for analyses. All claims, including those for negligence and any other cause whistoever shall be deemed waived unless made in writing and received by Cardinal within thirty (30) days after completion of the applicable service. In no event shall Cardinal be liable for incidental or consequential damages, including, without limitation, business interruptions, loss of use, or loss of profits incurred by client, its subsidiaries, affiliates or successors arising out of or related to the performance of the services hereunder by Cardinal, regardless of whether such claim is based upon any of the above stated reasons or otherwise. Results related only to the samples identified above. This report shall not be reproduced except in full with written approval of Cardinal Laboratories.

Celeg & Freene



PHONE (575) 393-2326 ° 101 E. MARLAND ° HOBBS, NM 88240

### **Notes and Definitions**

S-06	The recovery of this surrogate is outside control limits due to sample dilution required from high analyte concentration and/or matrix interference's.
S-04	The surrogate recovery for this sample is outside of established control limits due to a sample matrix effect.
QR-03	The RPD value for the sample duplicate or MS/MSD was outside of QC acceptance limits due to matrix interference. QC batch accepted based on LCS and/or LCSD recovery and/or RPD values.
QM-07	The spike recovery was outside acceptance limits for the MS and/or MSD. The batch was accepted based on acceptable LCS recovery.
ND	Analyte NOT DETECTED at or above the reporting limit
RPD	Relative Percent Difference
**	Samples not received at proper temperature of 6°C or below.
***	Insufficient time to reach temperature.
-	Chloride by SM4500Cl-B does not require samples be received at or below 6°C
	Samples reported on an as received basis (wet) unless otherwise noted on report

Cardinal Laboratories \*=Accredited Analyte

PLEASE NOTE: Liability and Damages. Cardinal's liability and client's exclusive remedy for any claim arising, whether based in contract or tort, shall be limited to the amount paid by client for analyses. All claims, including those for negligence and any other cause whatsoever shall be deemed waived unless made in writing and received by Cardinal within thirty (30) days after competent of the applicable service. In no event shall Cardinal be liable for incidental or consequential damages, including, without limitation, business interruptions, loss of use, or loss of profits incurred by client, its subsidiaries, affiliates or successors arising out of or related to the performance of the services hereunder by Cardinal, regardless of whether such claim is based upon any of the above stated reasons or otherwise. Results relate only to the samples identified above. This report shall not be reproduced except in full with written approval of Cardinal Laboratories.

Celeg D. Kreene

Reinquished By:

Time:

Received By

REMARKS:

Enail results jearnes@talon pe.com

Delivered By: (Circle One)
Sampler - UPS - Bus - Other:

† Cardinal cannot accept verbal changes. Please fax written changes to (575) 393-2326

Sample Condition
Cool Intact
Yes Yes
No No

CHECKED BY: (Initials)

2-Day



### CHAIN-OF-CUSTODY AND ANALYSIS REQUEST

101 East Marland, Hobbs, NM 88240 (575) 393-2326 FAX (575) 393-2476

	(0.0) 000 -0-0 (0.0) 000						1
Company Name	Company Name: Talon LPE		BILL TO		A	ANALYSIS REQUEST	_
Project Manager: R. Pons	r: R. Pons		P.O. #:				
Address: 408	Address: 408 W. Texas Ave		Company:				
city: Artesia		State: NM Zip: 88210	Attn:				
Phone #: 575.746.8768	.746.8768 Fax #:		Address:				
Project #: 701	Project #: 701162.115.01 Project Owner: Cimarex	<sub>r:</sub> Cimarex	City:				-
Project Name:	Project Name: Parkway 17		State: Zip:				
Project Locatio	Project Location: Eddy County, NM		Phone #:				
Sampler Name:	Sampler Name: J. Carnes A. Parra		Fax #:				
FOR LAB USE ONLY		MATRIX	PRESERV. SAMPLING				
Lab I.D.	Sample I.D.	(G)RAB OR (C)OMP. # CONTAINERS GROUNDWATER WASTEWATER SOIL OIL	SLUDGE OTHER: ACID/BASE: ICE / COOL OTHER:	Chloride.	BTEX		
-	S-1 0-1'R	×	y 3-3-12 11:00	ilion X X	X		
N-	S-2 0-1'R		_	11:15	_		
N	S-3 0-1'R			11:30			
7	S-4 0-1'R			1:2			
V <sub>1</sub> -	BG-1 0'			12:30			
6	BG-2 0'			12:40	_		
PLEASE NOTE: Liability a analyses. All claims includi service. In no event shall of	PLEASE NOTE: Liability and Damages. Cardinal's liability and client's exclusive remedy for any claim arising whether based in contract or tort, shall be limited to the amount paid by the client for the analyses. All claims including those for negligence and any other cause whatsoever shall be deemed waived unless made in writing and received by Cardinal within 30 days after completion of the applicable service. In no event shall Cardinal be liable for incidental or consequental damages, including without limitation, business interruptions, loss of use, or loss of profits incurred by client, its subsidiaries,	any claim arising whether based in considering whether based in considering deemed waived unless made in writing without limitation, business interrupting	tract or tort, shall be limited to the amount p g and received by Cardinal within 30 days at ons, loss of use, or loss of profits incurred by	aid by the client for the ter completion of the applicable client, its subsidiaries,			L
affiliates or successors arising Relinquished By:	iffiliales or successors arising out of or related to the performance of services hereunder by the Relinquished By:  Date:	Cardinal, regardless of whether such o	reunder by Cardinal, regardless of whether such claim is based upon any of the above stated real Received By:	Phone Result:  Yes	□ No	Add'l Phone #:	
- during	ループ・ルン				□ No	Add'l Fax #:	

Page 9 of 9



June 22, 2022

**REBECCA PONS** 

TALON LPE

408 W. TEXAS AVE.

ARTESIA, NM 88210

RE: PARKWAY 17

Enclosed are the results of analyses for samples received by the laboratory on 06/17/22 15:44.

Cardinal Laboratories is accredited through Texas NELAP under certificate number T104704398-21-14. Accreditation applies to drinking water, non-potable water and solid and chemical materials. All accredited analytes are denoted by an asterisk (\*). For a complete list of accredited analytes and matrices visit the TCEQ website at <a href="https://www.tceq.texas.gov/field/ga/lab\_accred\_certif.html">www.tceq.texas.gov/field/ga/lab\_accred\_certif.html</a>.

Cardinal Laboratories is accreditated through the State of Colorado Department of Public Health and Environment for:

Method EPA 552.2 Haloacetic Acids (HAA-5)
Method EPA 524.2 Total Trihalomethanes (TTHM)
Method EPA 524.4 Regulated VOCs (V1, V2, V3)

Accreditation applies to public drinking water matrices.

Celey D. Keene

This report meets NELAP requirements and is made up of a cover page, analytical results, and a copy of the original chain-of-custody. If you have any questions concerning this report, please feel free to contact me.

Sincerely,

Celey D. Keene

Lab Director/Quality Manager



### Analytical Results For:

TALON LPE **REBECCA PONS** 408 W. TEXAS AVE. ARTESIA NM, 88210 Fax To: (575) 745-8905

06/17/2022 Sampling Date: 06/16/2022 Reported: 06/22/2022 Sampling Type: Soil

Project Name: PARKWAY 17 Sampling Condition: Cool & Intact Project Number: 701162.115.01 Sample Received By: Tamara Oldaker

Project Location: CIMAREX - EDDY CO NM

### Sample ID: S - 1 A 2' (H222611-01)

Received:

BTEX 8021B	mg,	/kg	Analyze	d By: JH					
Analyte	Result	Reporting Limit	Analyzed	Method Blank	BS	% Recovery	True Value QC	RPD	Qualifier
Benzene*	<0.050	0.050	06/21/2022	ND	1.86	93.0	2.00	3.29	
Toluene*	<0.050	0.050	06/21/2022	ND	1.87	93.4	2.00	3.27	
Ethylbenzene*	<0.050	0.050	06/21/2022	ND	1.79	89.5	2.00	3.19	
Total Xylenes*	<0.150	0.150	06/21/2022	ND	5.59	93.1	6.00	3.61	
Total BTEX	<0.300	0.300	06/21/2022	ND					
Surrogate: 4-Bromofluorobenzene (PID	99.0	% 69.9-14	0						
Chloride, SM4500CI-B	mg,	/kg	Analyze	d By: GM					
Analyte	Result	Reporting Limit	Analyzed	Method Blank	BS	% Recovery	True Value QC	RPD	Qualifier
Chloride	64.0	16.0	06/21/2022	ND	416	104	400	3.92	
TPH 8015M	mg,	/kg	Analyze	d By: MS					
Analyte	Result	Reporting Limit	Analyzed	Method Blank	BS	% Recovery	True Value QC	RPD	Qualifier
GRO C6-C10*	<10.0	10.0	06/21/2022	ND	173	86.6	200	3.87	
DRO >C10-C28*	18.6	10.0	06/21/2022	ND	167	83.7	200	9.72	
EXT DRO >C28-C36	<10.0	10.0	06/21/2022	ND					
Surrogate: 1-Chlorooctane	100	% 66.9-13	6						
Surrogate: 1-Chlorooctadecane	114 9	% 59.5-14	2						

### Cardinal Laboratories \*=Accredited Analyte

PLEASE NOTE: Liability and Damages. Cardinal's liability and client's exclusive remedy for any claim arising, whether based in contract or tort, shall be limited to the amount paid by client for analyses. All claims, including those for negligence and any other cause whatsoever shall be deemed waived unless made in writing and received by Cardinal within thirty (30) days after completion of the applicable service. In no event shall Cardinal be liable for incidental or consequential damages, including, without limitation, business interruptions, loss of use, or loss of profits incurred by client, its subsidiaries, affiliates or successors arising out of or related to the performance of the services hereunder by Cardinal, regardless of whether such claim is based upon any of the above stated reasons or otherwise. Results relate only to the samples identified above. This report shall not be reproduced except in full with written approval of Cardinal Laboratories.

Celey D. Keene



### Analytical Results For:

TALON LPE
REBECCA PONS
408 W. TEXAS AVE.
ARTESIA NM, 88210
Fax To: (575) 745-8905

Received: 06/17/2022 Sampling Date: 06/16/2022

Reported: 06/22/2022 Sampling Type: Soil

Project Name: PARKWAY 17 Sampling Condition: Cool & Intact
Project Number: 701162.115.01 Sample Received By: Tamara Oldaker

Applyzod By: 14

Project Location: CIMAREX - EDDY CO NM

ma/ka

### Sample ID: S - 2 A 2' (H222611-02)

RTFY 8021R

BIEX 8021B	mg	/кд	Anaiyze	a By: JH					
Analyte	Result	Reporting Limit	Analyzed	Method Blank	BS	% Recovery	True Value QC	RPD	Qualifier
Benzene*	<0.050	0.050	06/21/2022	ND	1.86	93.0	2.00	3.29	
Toluene*	<0.050	0.050	06/21/2022	ND	1.87	93.4	2.00	3.27	
Ethylbenzene*	<0.050	0.050	06/21/2022	ND	1.79	89.5	2.00	3.19	
Total Xylenes*	<0.150	0.150	06/21/2022	ND	5.59	93.1	6.00	3.61	
Total BTEX	<0.300	0.300	06/21/2022	ND					
Surrogate: 4-Bromofluorobenzene (PID	99.2	% 69.9-14	0						
Chloride, SM4500Cl-B	mg,	/kg	Analyze	d By: GM					
Analyte	Result	Reporting Limit	Analyzed	Method Blank	BS	% Recovery	True Value QC	RPD	Qualifier
Chloride	96.0	16.0	06/21/2022	ND	416	104	400	3.92	
TPH 8015M	mg,	/kg	Analyze	d By: MS					
Analyte	Result	Reporting Limit	Analyzed	Method Blank	BS	% Recovery	True Value QC	RPD	Qualifier
GRO C6-C10*	<10.0	10.0	06/21/2022	ND	173	86.6	200	3.87	
DRO >C10-C28*	129	10.0	06/21/2022	ND	167	83.7	200	9.72	
EXT DRO >C28-C36	22.4	10.0	06/21/2022	ND					
Surrogate: 1-Chlorooctane	95.2	% 66.9-13	6						
Surrogate: 1-Chlorooctadecane	115	% 59.5-14	2						

Cardinal Laboratories \*=Accredited Analyte

PLEASE NOTE: Liability and Damages. Cardinal's liability and client's exclusive remedy for any claim arising, whether based in contract or tort, shall be limited to the amount paid by client for analyses. All claims, including those for negligence and any other cause whistoever shall be deemed waived unless made in writing and received by Cardinal within thirty (30) days after completion of the applicable service. In no event shall Cardinal be liable for incidental or consequential damages, including, without limitation, business interruptions, loss of use, or loss of profits incurred by client, its subsidiaries, affiliates or successors arising out of or related to the performance of the services hereunder by Cardinal, regardless of whether such claim is based upon any of the above stated reasons or otherwise. Results related only to the samples identified above. This report shall not be reproduced except in full with written approval of Cardinal Laboratories.

Celey D. Keine



### Analytical Results For:

TALON LPE
REBECCA PONS
408 W. TEXAS AVE.
ARTESIA NM, 88210
Fax To: (575) 745-8905

Received: 06/17/2022 Sampling Date: 06/16/2022

Reported: 06/22/2022 Sampling Type: Soil

Project Name: PARKWAY 17 Sampling Condition: Cool & Intact
Project Number: 701162.115.01 Sample Received By: Tamara Oldaker

Project Location: CIMAREX - EDDY CO NM

### Sample ID: SW - 1 2' (H222611-03)

BTEX 8021B	mg	/kg	Analyze	ed By: JH					
Analyte	Result	Reporting Limit	Analyzed	Method Blank	BS	% Recovery	True Value QC	RPD	Qualifier
Benzene*	<0.050	0.050	06/21/2022	ND	1.86	93.0	2.00	3.29	
Toluene*	<0.050	0.050	06/21/2022	ND	1.87	93.4	2.00	3.27	
Ethylbenzene*	<0.050	0.050	06/21/2022	ND	1.79	89.5	2.00	3.19	
Total Xylenes*	<0.150	0.150	06/21/2022	ND	5.59	93.1	6.00	3.61	
Total BTEX	<0.300	0.300	06/21/2022	ND					
Surrogate: 4-Bromofluorobenzene (PID	98.9	% 69.9-14	0						
Chloride, SM4500CI-B	mg,	/kg	Analyze	ed By: GM					
Analyte	Result	Reporting Limit	Analyzed	Method Blank	BS	% Recovery	True Value QC	RPD	Qualifier
Chloride	112	16.0	06/21/2022	ND	416	104	400	3.92	
TPH 8015M	mg,	/kg	Analyze	ed By: MS					
Analyte	Result	Reporting Limit	Analyzed	Method Blank	BS	% Recovery	True Value QC	RPD	Qualifier
GRO C6-C10*	<10.0	10.0	06/21/2022	ND	173	86.6	200	3.87	
DRO >C10-C28*	30.5	10.0	06/21/2022	ND	167	83.7	200	9.72	
EXT DRO >C28-C36	<10.0	10.0	06/21/2022	ND					
Surrogate: 1-Chlorooctane	94.3	% 66.9-13	6						
Surrogate: 1-Chlorooctadecane	108	% 59.5-14	2						

### Cardinal Laboratories

\*=Accredited Analyte

PLEASE NOTE: Liability and Damages. Cardinal's liability and client's exclusive remedy for any claim arising, whether based in contract or tort, shall be limited to the amount paid by client for analyses. All claims, including those for negligence and any other cause whistoever shall be deemed waived unless made in writing and received by Cardinal within thirty (30) days after completion of the applicable service. In no event shall Cardinal be liable for incidental or consequential damages, including, without limitation, business interruptions, loss of use, or loss of profits incurred by client; is subsidiaries, affiliates or successors arising out of or related to the performance of the services hereunder by Cardinal, regardless of whether such claim is based upon any of the above stated reasons or otherwise. Results relate only to the samples identified above. This report shall not be reproduced except in full with written approval of Cardinal Laboratories.

Celeg & Frence



### Analytical Results For:

TALON LPE
REBECCA PONS
408 W. TEXAS AVE.
ARTESIA NM, 88210
Fax To: (575) 745-8905

Received: 06/17/2022 Sampling Date: 06/16/2022

Reported: 06/22/2022 Sampling Type: Soil

Project Name: PARKWAY 17 Sampling Condition: Cool & Intact
Project Number: 701162.115.01 Sample Received By: Tamara Oldaker

Applyzod By: 14

Project Location: CIMAREX - EDDY CO NM

ma/ka

### Sample ID: SW - 2 2' (H222611-04)

RTFY 8021R

BIEX 8021B	mg	/ <b>kg</b>	Anaiyze	a By: JH					
Analyte	Result	Reporting Limit	Analyzed	Method Blank	BS	% Recovery	True Value QC	RPD	Qualifier
Benzene*	<0.050	0.050	06/21/2022	ND	1.86	93.0	2.00	3.29	
Toluene*	<0.050	0.050	06/21/2022	ND	1.87	93.4	2.00	3.27	
Ethylbenzene*	<0.050	0.050	06/21/2022	ND	1.79	89.5	2.00	3.19	
Total Xylenes*	<0.150	0.150	06/21/2022	ND	5.59	93.1	6.00	3.61	
Total BTEX	<0.300	0.300	06/21/2022	ND					
Surrogate: 4-Bromofluorobenzene (PID	99.3	% 69.9-14	0						
Chloride, SM4500Cl-B	mg	/kg	Analyze	d By: GM					
Analyte	Result	Reporting Limit	Analyzed	Method Blank	BS	% Recovery	True Value QC	RPD	Qualifier
Chloride	48.0	16.0	06/21/2022	ND	416	104	400	3.77	
TPH 8015M	mg	/kg	Analyze	d By: MS					
Analyte	Result	Reporting Limit	Analyzed	Method Blank	BS	% Recovery	True Value QC	RPD	Qualifier
GRO C6-C10*	<10.0	10.0	06/21/2022	ND	173	86.6	200	3.87	
DRO >C10-C28*	13.6	10.0	06/21/2022	ND	167	83.7	200	9.72	
EXT DRO >C28-C36	<10.0	10.0	06/21/2022	ND					
Surrogate: 1-Chlorooctane	97.8	% 66.9-13	6						
Surrogate: 1-Chlorooctadecane	111	% 59.5-14	2						

### Cardinal Laboratories \*=Accredited Analyte

PLEASE NOTE: Liability and Damages. Cardinal's liability and client's exclusive remedy for any claim arising, whether based in contract or tort, shall be limited to the amount paid by client for analyses. All claims, including those for negligence and any other cause whistoever shall be deemed waived unless made in writing and received by Cardinal within thirty (30) days after completion of the applicable service. In no event shall Cardinal be liable for incidental or consequential damages, including, without limitation, business interruptions, loss of use, or loss of profits incurred by client, its subsidiaries, affiliates or successors arising out of or related to the performance of the services hereunder by Cardinal, regardless of whether such claim is based upon any of the above stated reasons or otherwise. Results relate only to the samples identified above. This report shall not be reproduced except in full with written approval of Cardinal Laboratories.

Celey D. Keine



### **Notes and Definitions**

ND Analyte NOT DETECTED at or above the reporting limit

RPD Relative Percent Difference

\*\* Samples not received at proper temperature of 6°C or below.

\*\*\* Insufficient time to reach temperature.

- Chloride by SM4500Cl-B does not require samples be received at or below  $6^{\circ}\text{C}$ 

Samples reported on an as received basis (wet) unless otherwise noted on report

Cardinal Laboratories \*=Accredited Analyte

PLEASE NOTE: Liability and Damages. Cardinal's liability and client's exclusive remedy for any claim arising, whether based in contract or tort, shall be limited to the amount paid by client for analyses. All claims, including those for negligence and any other cause whistoever shall be deemed waived unless made in writing and received by Cardinal within thirty (30) days after completion of the applicable service. In no event shall Cardinal be liable for incidental or consequential damages, including, without limitation, business interruptions, loss of use, or loss of profits incurred by client, its subsidiaries, affiliates or successors arising out of or related to the performance of the services hereunder by Cardinal, regardless of whether such claim is based upon any of the above stated reasons or otherwise. Results related only to the samples identified above. This report shall not be reproduced except in full with written approval of Cardinal Laboratories.

Celeg D. Freene



101 East Marland, Hobbs, NM 88240

(575) 393-2326 FAX (575) 393-2476

CHAIN-OF-CUSTODY AND ANALYSIS REQUEST

	circulariges. Please fax Written changes to (575) 393-2326
IN CHANGE BANGO	3,8° #//3 4 4 4 4 8 8 4 8 8 9 8 9 8 9 8 9 8 9 8 9
	T. Je C. C. Sc Sample
SIMMITS.	: (Circle One) 12 * ) ) Co
	Time:
えと	Date: Received By:
Fax Result: Yes No Add'l Phone #:	Relinquished By
	Received By:  Received By:  Phone Rose
nt, its subsidiaries,	Kellinguished By:  Date:
y the client for the	affiliates of successors afficing out of or relates to the successor state of the successor
	analyses, All claims including those for negligence and any other cause whether the company of any claim arising whether based in contract or the company of the contract of t
	PLEASE NOTE: Liability and Damanoe Continues in
0.00 V	N I
9 9	-
3	
38,	SW.1 2.
	200
T	# GF SC OIL SL OT ACI
2 2 2 2 2 2 2 2 2 2 2 2 2 2 2 2 2 2 2 2	CON ROU AST NL
200	NTA JND EW GE R:
41	DR (ATE
	C)O
NG	SP. WAIRIA PRESERV. SAMPLING
	Fa
	e: Ll Javan
	, 216x
	7
	0162.115.01
	5/5./46.8/68 Fax#:
	# 575 740 0000 State: NM Zip: 88210
	- CXGS AVE
ANALYSIS REQUEST	P.O. #:
	I alon LPE
	·I



June 22, 2022

**REBECCA PONS** 

TALON LPE

408 W. TEXAS AVE.

ARTESIA, NM 88210

RE: PARKWAY 17

Enclosed are the results of analyses for samples received by the laboratory on 06/20/22 11:35.

Cardinal Laboratories is accredited through Texas NELAP under certificate number T104704398-21-14. Accreditation applies to drinking water, non-potable water and solid and chemical materials. All accredited analytes are denoted by an asterisk (\*). For a complete list of accredited analytes and matrices visit the TCEQ website at <a href="https://www.tceq.texas.gov/field/ga/lab">www.tceq.texas.gov/field/ga/lab</a> accred certif.html.

Cardinal Laboratories is accreditated through the State of Colorado Department of Public Health and Environment for:

Method EPA 552.2 Haloacetic Acids (HAA-5)
Method EPA 524.2 Total Trihalomethanes (TTHM)
Method EPA 524.4 Regulated VOCs (V1, V2, V3)

Accreditation applies to public drinking water matrices.

Celey D. Keene

This report meets NELAP requirements and is made up of a cover page, analytical results, and a copy of the original chain-of-custody. If you have any questions concerning this report, please feel free to contact me.

Sincerely,

Celey D. Keene

Lab Director/Quality Manager



### Analytical Results For:

TALON LPE
REBECCA PONS
408 W. TEXAS AVE.
ARTESIA NM, 88210
Fax To: (575) 745-8905

 Received:
 06/20/2022
 Sampling Date:
 06/20/2022

 Reported:
 06/22/2022
 Sampling Type:
 Soil

Project Name: PARKWAY 17 Sampling Condition: Cool & Intact
Project Number: 701162.115.01 Sample Received By: Shalyn Rodriguez

Project Location: CIMAREX - EDDY CO NM

### Sample ID: S - 3 A 2' (H222623-01)

BTEX 8021B	mg,	kg	Analyze	d By: JH/					
Analyte	Result	Reporting Limit	Analyzed	Method Blank	BS	% Recovery	True Value QC	RPD	Qualifier
Benzene*	<0.050	0.050	06/21/2022	ND	2.06	103	2.00	3.31	
Toluene*	<0.050	0.050	06/21/2022	ND	2.04	102	2.00	3.64	
Ethylbenzene*	<0.050	0.050	06/21/2022	ND	2.02	101	2.00	2.74	
Total Xylenes*	<0.150	0.150	06/21/2022	ND	6.27	104	6.00	2.79	
Total BTEX	<0.300	0.300	06/21/2022	ND					
Surrogate: 4-Bromofluorobenzene (PID	102 9	% 69.9-14	0						
Chloride, SM4500CI-B	mg,	'kg	Analyze	d By: GM					
Analyte	Result	Reporting Limit	Analyzed	Method Blank	BS	% Recovery	True Value QC	RPD	Qualifier
Chloride	80.0	16.0	06/21/2022	ND	416	104	400	0.00	
TPH 8015M	mg,	'kg	Analyze	d By: MS					
Analyte	Result	Reporting Limit	Analyzed	Method Blank	BS	% Recovery	True Value QC	RPD	Qualifier
GRO C6-C10*	<10.0	10.0	06/21/2022	ND	202	101	200	3.71	
DRO >C10-C28*	43.5	10.0	06/21/2022	ND	200	100	200	6.94	
EXT DRO >C28-C36	<10.0	10.0	06/21/2022	ND					
Surrogate: 1-Chlorooctane	103	% 66.9-13	6						
Surrogate: 1-Chlorooctadecane	125	% 59.5-14	2						

Cardinal Laboratories \*=Accredited Analyte

PLEASE NOTE: Liability and Damages. Cardinal's liability and client's exclusive remedy for any claim arising, whether based in contract or tort, shall be limited to the amount paid by client for analyses. All claims, including those for negligence and any other cause whistoever shall be deemed waived unless made in writing and received by Cardinal within thirty (30) days after completion of the applicable service. In no event shall Cardinal be liable for incidental or consequential damages, including, without limitation, business interruptions, loss of use, or loss of profits incurred by client, its subsidiaries, affiliates or successors arising out of or related to the performance of the services hereunder by Cardinal, regardless of whether such claim is based upon any of the above stated reasons or otherwise. Results relate only to the samples identified above. This report shall not be reproduced except in full with written approval of Cardinal Laboratories.

Celey D. Keene



### Analytical Results For:

TALON LPE **REBECCA PONS** 408 W. TEXAS AVE. ARTESIA NM, 88210 Fax To: (575) 745-8905

Received: 06/20/2022 Sampling Date: 06/20/2022

Reported: 06/22/2022 Sampling Type: Soil

Project Name: PARKWAY 17 Sampling Condition: Cool & Intact Project Number: 701162.115.01 Sample Received By: Shalyn Rodriguez

Project Location: CIMAREX - EDDY CO NM

### Sample ID: S - 4 A 2' (H222623-02)

BTEX 8021B	mg/	kg	Analyze	d By: JH/					
Analyte	Result	Reporting Limit	Analyzed	Method Blank	BS	% Recovery	True Value QC	RPD	Qualifier
Benzene*	<0.050	0.050	06/21/2022	ND	2.06	103	2.00	3.31	
Toluene*	<0.050	0.050	06/21/2022	ND	2.04	102	2.00	3.64	
Ethylbenzene*	<0.050	0.050	06/21/2022	ND	2.02	101	2.00	2.74	
Total Xylenes*	<0.150	0.150	06/21/2022	ND	6.27	104	6.00	2.79	
Total BTEX	<0.300	0.300	06/21/2022	ND					
Surrogate: 4-Bromofluorobenzene (PID	102 9	69.9-14	0						
Chloride, SM4500Cl-B	mg/	kg	Analyze	d By: GM					
Analyte	Result	Reporting Limit	Analyzed	Method Blank	BS	% Recovery	True Value QC	RPD	Qualifier
Chloride	64.0	16.0	06/21/2022	ND	416	104	400	0.00	
TPH 8015M	mg/	kg	Analyze	d By: MS					
Analyte	Result	Reporting Limit	Analyzed	Method Blank	BS	% Recovery	True Value QC	RPD	Qualifier
GRO C6-C10*	<10.0	10.0	06/21/2022	ND	202	101	200	3.71	
DRO >C10-C28*	86.9	10.0	06/21/2022	ND	200	100	200	6.94	
EXT DRO >C28-C36	19.4	10.0	06/21/2022	ND					
Surrogate: 1-Chlorooctane	103 9	66.9-13	6						
Surrogate: 1-Chlorooctadecane	127 9	59.5-14	2						

Cardinal Laboratories \*=Accredited Analyte

PLEASE NOTE: Liability and Damages. Cardinal's liability and client's exclusive remedy for any claim arising, whether based in contract or tort, shall be limited to the amount paid by client for analyses. All claims, including those for negligence and any other cause whatsoever shall be deemed waived unless made in writing and received by Cardinal within thirty (30) days after completion of the applicable service. In no event shall Cardinal be liable for incidental or consequential damages, including, without limitation, business interruptions, loss of use, or loss of profits incurred by client, its subsidiaries, affiliates or successors arising out of or related to the performance of the services hereunder by Cardinal, regardless of whether such claim is based upon any of the above stated reasons or otherwise. Results relate only to the samples identified above. This report shall not be reproduced except in full with written approval of Cardinal Laboratories.

Celey D. Keene



### Analytical Results For:

TALON LPE
REBECCA PONS
408 W. TEXAS AVE.
ARTESIA NM, 88210
Fax To: (575) 745-8905

Received: 06/20/2022 Sampling Date: 06/20/2022

Reported: 06/22/2022 Sampling Type: Soil

Project Name: PARKWAY 17 Sampling Condition: Cool & Intact
Project Number: 701162.115.01 Sample Received By: Shalyn Rodriguez

Project Location: CIMAREX - EDDY CO NM

### Sample ID: S - 5 A 2' (H222623-03)

BTEX 8021B	mg	/kg	Analyze	ed By: JH/					
Analyte	Result	Reporting Limit	Analyzed	Method Blank	BS	% Recovery	True Value QC	RPD	Qualifier
Benzene*	<0.050	0.050	06/21/2022	ND	2.06	103	2.00	3.31	
Toluene*	<0.050	0.050	06/21/2022	ND	2.04	102	2.00	3.64	
Ethylbenzene*	< 0.050	0.050	06/21/2022	ND	2.02	101	2.00	2.74	
Total Xylenes*	<0.150	0.150	06/21/2022	ND	6.27	104	6.00	2.79	
Total BTEX	<0.300	0.300	06/21/2022	ND					
Surrogate: 4-Bromofluorobenzene (PID	101	% 69.9-14	0						
Chloride, SM4500CI-B	mg	/kg	Analyze	ed By: GM					
Analyte	Result	Reporting Limit	Analyzed	Method Blank	BS	% Recovery	True Value QC	RPD	Qualifier
Chloride	48.0	16.0	06/21/2022	ND	416	104	400	0.00	
TPH 8015M	mg	/kg	Analyze	ed By: MS					
Analyte	Result	Reporting Limit	Analyzed	Method Blank	BS	% Recovery	True Value QC	RPD	Qualifier
GRO C6-C10*	<10.0	10.0	06/21/2022	ND	202	101	200	3.71	
DRO >C10-C28*	75.5	10.0	06/21/2022	ND	200	100	200	6.94	
EXT DRO >C28-C36	16.2	10.0	06/21/2022	ND					
Surrogate: 1-Chlorooctane	97.5	% 66.9-13	6						
Surrogate: 1-Chlorooctadecane	116	% 59.5-14	22						

Cardinal Laboratories \*=Accredited Analyte

PLEASE NOTE: Liability and Damages. Cardinal's liability and client's exclusive remedy for any claim arising, whether based in contract or tort, shall be limited to the amount paid by client for analyses. All claims, including those for negligence and any other cause whistoever shall be deemed waived unless made in writing and received by Cardinal within thirty (30) days after completion of the applicable service. In no event shall Cardinal be liable for incidental or consequential damages, including, without limitation, business interruptions, loss of use, or loss of profits incurred by client, its subsidiaries, affiliates or successors arising out of or related to the performance of the services hereunder by Cardinal, regardless of whether such claim is based upon any of the above stated reasons or otherwise. Results relate only to the samples identified above. This report shall not be reproduced except in full with written approval of Cardinal Laboratories.

Celey D. Keene



### Analytical Results For:

TALON LPE **REBECCA PONS** 408 W. TEXAS AVE. ARTESIA NM, 88210 Fax To: (575) 745-8905

Received: 06/20/2022 Sampling Date: 06/20/2022

Reported: 06/22/2022 Sampling Type: Soil

Project Name: PARKWAY 17 Sampling Condition: Cool & Intact Sample Received By: Project Number: 701162.115.01 Shalyn Rodriguez

Project Location: CIMAREX - EDDY CO NM

### Sample ID: S - 6 A 2' (H222623-04)

BTEX 8021B	mg/	kg	Analyze	d By: JH/					
Analyte	Result	Reporting Limit	Analyzed	Method Blank	BS	% Recovery	True Value QC	RPD	Qualifier
Benzene*	<0.050	0.050	06/21/2022	ND	2.06	103	2.00	3.31	
Toluene*	<0.050	0.050	06/21/2022	ND	2.04	102	2.00	3.64	
Ethylbenzene*	<0.050	0.050	06/21/2022	ND	2.02	101	2.00	2.74	
Total Xylenes*	<0.150	0.150	06/21/2022	ND	6.27	104	6.00	2.79	
Total BTEX	<0.300	0.300	06/21/2022	ND					
Surrogate: 4-Bromofluorobenzene (PID	106 9	69.9-14	0						
Chloride, SM4500Cl-B	mg/	kg	Analyze	d By: GM					
Analyte	Result	Reporting Limit	Analyzed	Method Blank	BS	% Recovery	True Value QC	RPD	Qualifier
Chloride	128	16.0	06/21/2022	ND	416	104	400	0.00	
TPH 8015M	mg/	kg	Analyze	d By: MS					S-04
Analyte	Result	Reporting Limit	Analyzed	Method Blank	BS	% Recovery	True Value QC	RPD	Qualifier
GRO C6-C10*	<10.0	10.0	06/21/2022	ND	181	90.5	200	0.859	
DRO >C10-C28*	1490	10.0	06/21/2022	ND	175	87.4	200	4.84	
EXT DRO >C28-C36	322	10.0	06/21/2022	ND					
Surrogate: 1-Chlorooctane	105 9	66.9-13	6						
Surrogate: 1-Chlorooctadecane	183 9	59.5-14	2						

Cardinal Laboratories \*=Accredited Analyte

PLEASE NOTE: Liability and Damages. Cardinal's liability and client's exclusive remedy for any claim arising, whether based in contract or tort, shall be limited to the amount paid by client for analyses. All claims, including those for negligence and any other cause whatsoever shall be deemed waived unless made in writing and received by Cardinal within thirty (30) days after completion of the applicable service. In no event shall Cardinal be liable for incidental or consequential damages, including, without limitation, business interruptions, loss of use, or loss of profits incurred by client, its subsidiaries, affiliates or successors arising out of or related to the performance of the services hereunder by Cardinal, regardless of whether such claim is based upon any of the above stated reasons or otherwise. Results relate only to the samples identified above. This report shall not be reproduced except in full with written approval of Cardinal Laboratories.

Celey D. Keene



### Analytical Results For:

TALON LPE **REBECCA PONS** 408 W. TEXAS AVE. ARTESIA NM, 88210 Fax To: (575) 745-8905

Received: 06/20/2022 Sampling Date: 06/20/2022

Reported: 06/22/2022 Sampling Type: Soil

Project Name: PARKWAY 17 Sampling Condition: Cool & Intact Project Number: 701162.115.01 Sample Received By: Shalyn Rodriguez

Project Location: CIMAREX - EDDY CO NM

### Sample ID: S - 7 A 2' (H222623-05)

BTEX 8021B	mg/	kg	Analyze	d By: JH/					
Analyte	Result	Reporting Limit	Analyzed	Method Blank	BS	% Recovery	True Value QC	RPD	Qualifier
Benzene*	<0.050	0.050	06/21/2022	ND	2.06	103	2.00	3.31	
Toluene*	<0.050	0.050	06/21/2022	ND	2.04	102	2.00	3.64	
Ethylbenzene*	<0.050	0.050	06/21/2022	ND	2.02	101	2.00	2.74	
Total Xylenes*	<0.150	0.150	06/21/2022	ND	6.27	104	6.00	2.79	
Total BTEX	<0.300	0.300	06/21/2022	ND					
Surrogate: 4-Bromofluorobenzene (PID	101 %	69.9-14	0						
Chloride, SM4500Cl-B	mg/	kg	Analyze	d By: GM					
Analyte	Result	Reporting Limit	Analyzed	Method Blank	BS	% Recovery	True Value QC	RPD	Qualifier
Chloride	48.0	16.0	06/21/2022	ND	416	104	400	0.00	
TPH 8015M	mg/	kg	Analyze	d By: MS					S-04
Analyte	Result	Reporting Limit	Analyzed	Method Blank	BS	% Recovery	True Value QC	RPD	Qualifier
GRO C6-C10*	<10.0	10.0	06/22/2022	ND	181	90.5	200	0.859	
DRO >C10-C28*	34.7	10.0	06/22/2022	ND	175	87.4	200	4.84	
EXT DRO >C28-C36	<10.0	10.0	06/22/2022	ND					
Surrogate: 1-Chlorooctane	128 9	% 66.9-13	6						
Surrogate: 1-Chlorooctadecane	145 9	% 59.5-14	2						

### Cardinal Laboratories \*=Accredited Analyte

PLEASE NOTE: Liability and Damages. Cardinal's liability and client's exclusive remedy for any claim arising, whether based in contract or tort, shall be limited to the amount paid by client for analyses. All claims, including those for negligence and any other cause whatsoever shall be deemed waived unless made in writing and received by Cardinal within thirty (30) days after completion of the applicable service. In no event shall Cardinal be liable for incidental or consequential damages, including, without limitation, business interruptions, loss of use, or loss of profits incurred by client, its subsidiaries, affiliates or successors arising out of or related to the performance of the services hereunder by Cardinal, regardless of whether such claim is based upon any of the above stated reasons or otherwise. Results relate only to the samples identified above. This report shall not be reproduced except in full with written approval of Cardinal Laboratories.

Celey D. Keine



### Analytical Results For:

TALON LPE **REBECCA PONS** 408 W. TEXAS AVE. ARTESIA NM, 88210 Fax To: (575) 745-8905

Received: 06/20/2022 Sampling Date: 06/20/2022

Reported: 06/22/2022 Sampling Type: Soil

Project Name: PARKWAY 17 Sampling Condition: Cool & Intact Sample Received By: Project Number: 701162.115.01 Shalyn Rodriguez

Project Location: CIMAREX - EDDY CO NM

### Sample ID: SW - 3 (H222623-06)

BTEX 8021B	mg/	kg	Analyze	d By: JH/					
Analyte	Result	Reporting Limit	Analyzed	Method Blank	BS	% Recovery	True Value QC	RPD	Qualifier
Benzene*	<0.050	0.050	06/21/2022	ND	2.06	103	2.00	3.31	
Toluene*	<0.050	0.050	06/21/2022	ND	2.04	102	2.00	3.64	
Ethylbenzene*	<0.050	0.050	06/21/2022	ND	2.02	101	2.00	2.74	
Total Xylenes*	<0.150	0.150	06/21/2022	ND	6.27	104	6.00	2.79	
Total BTEX	<0.300	0.300	06/21/2022	ND					
Surrogate: 4-Bromofluorobenzene (PID	101 9	69.9-14	0						
Chloride, SM4500Cl-B	mg/	kg	Analyze	d By: GM					
Analyte	Result	Reporting Limit	Analyzed	Method Blank	BS	% Recovery	True Value QC	RPD	Qualifier
Chloride	64.0	16.0	06/21/2022	ND	416	104	400	0.00	
TPH 8015M	mg/	kg	Analyze	d By: MS					
Analyte	Result	Reporting Limit	Analyzed	Method Blank	BS	% Recovery	True Value QC	RPD	Qualifier
GRO C6-C10*	<10.0	10.0	06/21/2022	ND	181	90.5	200	0.859	
DRO >C10-C28*	<10.0	10.0	06/21/2022	ND	175	87.4	200	4.84	
EXT DRO >C28-C36	<10.0	10.0	06/21/2022	ND					
Surrogate: 1-Chlorooctane	107 9	% 66.9-13	6						
Surrogate: 1-Chlorooctadecane	122 9	% 59.5-14	2						

### Cardinal Laboratories \*=Accredited Analyte

PLEASE NOTE: Liability and Damages. Cardinal's liability and client's exclusive remedy for any claim arising, whether based in contract or tort, shall be limited to the amount paid by client for analyses. All claims, including those for negligence and any other cause whatsoever shall be deemed waived unless made in writing and received by Cardinal within thirty (30) days after completion of the applicable service. In no event shall Cardinal be liable for incidental or consequential damages, including, without limitation, business interruptions, loss of use, or loss of profits incurred by client, its subsidiaries, affiliates or successors arising out of or related to the performance of the services hereunder by Cardinal, regardless of whether such claim is based upon any of the above stated reasons or otherwise. Results relate only to the samples identified above. This report shall not be reproduced except in full with written approval of Cardinal Laboratories.

Celey D. Keine



### Analytical Results For:

TALON LPE
REBECCA PONS
408 W. TEXAS AVE.
ARTESIA NM, 88210
Fax To: (575) 745-8905

Received: 06/20/2022 Sampling Date: 06/20/2022

Reported: 06/22/2022 Sampling Type: Soil

Project Name: PARKWAY 17 Sampling Condition: Cool & Intact
Project Number: 701162.115.01 Sample Received By: Shalyn Rodriguez

Project Location: CIMAREX - EDDY CO NM

### Sample ID: SW - 4 (H222623-07)

BTEX 8021B	mg	/kg	Analyze	ed By: JH/					
Analyte	Result	Reporting Limit	Analyzed	Method Blank	BS	% Recovery	True Value QC	RPD	Qualifier
Benzene*	<0.050	0.050	06/21/2022	ND	2.06	103	2.00	3.31	
Toluene*	<0.050	0.050	06/21/2022	ND	2.04	102	2.00	3.64	
Ethylbenzene*	<0.050	0.050	06/21/2022	ND	2.02	101	2.00	2.74	
Total Xylenes*	<0.150	0.150	06/21/2022	ND	6.27	104	6.00	2.79	
Total BTEX	<0.300	0.300	06/21/2022	ND					
Surrogate: 4-Bromofluorobenzene (PID	102	% 69.9-14	0						
Chloride, SM4500CI-B	mg,	/kg	Analyze	d By: GM					
Analyte	Result	Reporting Limit	Analyzed	Method Blank	BS	% Recovery	True Value QC	RPD	Qualifier
Chloride	32.0	16.0	06/21/2022	ND	416	104	400	0.00	
TPH 8015M	mg	/kg	Analyze	d By: MS					
Analyte	Result	Reporting Limit	Analyzed	Method Blank	BS	% Recovery	True Value QC	RPD	Qualifier
GRO C6-C10*	<10.0	10.0	06/21/2022	ND	181	90.5	200	0.859	
DRO >C10-C28*	<10.0	10.0	06/21/2022	ND	175	87.4	200	4.84	
EXT DRO >C28-C36	<10.0	10.0	06/21/2022	ND					
Surrogate: 1-Chlorooctane	101	% 66.9-13	6						
Surrogate: 1-Chlorooctadecane	118	% 59.5-14	22						

### Cardinal Laboratories \*=Accredited Analyte

PLEASE NOTE: Liability and Damages. Cardinal's liability and client's exclusive remedy for any claim arising, whether based in contract or tort, shall be limited to the amount paid by client for analyses. All claims, including those for negligence and any other cause whistoever shall be deemed waived unless made in writing and received by Cardinal within thirty (30) days after completion of the applicable service. In no event shall Cardinal be liable for incidental or consequential damages, including, without limitation, business interruptions, loss of use, or loss of profits incurred by client, its subsidiaries, affiliates or successors arising out of or related to the performance of the services hereunder by Cardinal, regardless of whether such claim is based upon any of the above stated reasons or otherwise. Results relate only to the samples identified above. This report shall not be reproduced except in full with written approval of Cardinal Laboratories.

Celey D. Keene



### **Notes and Definitions**

S-04 The surrogate recovery for this sample is outside of established control limits due to a sample matrix effect.

ND Analyte NOT DETECTED at or above the reporting limit

RPD Relative Percent Difference

\*\* Samples not received at proper temperature of 6°C or below.

\*\*\* Insufficient time to reach temperature.

- Chloride by SM4500Cl-B does not require samples be received at or below 6°C

Samples reported on an as received basis (wet) unless otherwise noted on report

Cardinal Laboratories \*=Accredited Analyte

PLEASE NOTE: Liability and Damages. Cardinal's liability and client's exclusive remedy for any claim arising, whether based in contract or tort, shall be limited to the amount paid by client for analyses. All claims, including those for negligence and any other cause whistoever shall be deemed waived unless made in writing and received by Cardinal within thirty (30) days after completion of the applicable service. In no event shall Cardinal be liable for incidental or consequential damages, including, without limitation, business interruptions, loss of use, or loss of profits incurred by client, its subsidiaries, affiliates or successors arising out of or related to the performance of the services hereunder by Cardinal, regardless of whether such claim is based upon any of the above stated reasons or otherwise. Results related only to the samples identified above. This report shall not be reproduced except in full with written approval of Cardinal Laboratories.

Celeg D. Freene



## CHAIN-OF-CUSTODY AND ANALYSIS REQUEST

101 East Marland, Hobbs, NM 88240

(575) 393-2326 FAX (575) 393-2476	ANALYSIS REQUEST
Company Name: Talon LPE	
Project Manager:	
	Company:
city: Artesia state: NM zip: 88210	Attn:
Phone #: 575.746.8768 Fax #:	Address:
Project #: 7011 62.115.01 Project Owner:	City:
3	State: Zip:
	Phone #:
A Dane	Fax #:
Ρ.	MATRIX PRESERVI SAMPLING
GROUNDWATER WASTEWATER	SOIL OIL SLUDGE OTHER: ACID/BASE: ICE / COOL OTHER:  BATE TIME TO H
16 45 V V V V V V V V V V V V V V V V V V	8.00
S S S S S S S S S S S S S S S S S S S	8 2 8
7 50.4	8:344
PLEASE NOTE: Liability and Damages. Cardinal's liability and client's exclusive remedy for any claim arising whether based in contract or tort, shall be limited to the amount paid by the client for the please of the property of the applicable of the property of the prop	sed in contract or tort, shall be limited to the amount paid by the client for the de in writing and received by Cardinal within 30 days after completion of the applicable
Reclinquished By:  Time:  Time	Yes
Ved	CHECKED BY:
4,60 0-0,50	les Tres
6117	



June 29, 2022

**REBECCA PONS** 

TALON LPE

408 W. TEXAS AVE.

ARTESIA, NM 88210

RE: PARKWAY 17

Enclosed are the results of analyses for samples received by the laboratory on 06/23/22 14:54.

Cardinal Laboratories is accredited through Texas NELAP under certificate number T104704398-21-14. Accreditation applies to drinking water, non-potable water and solid and chemical materials. All accredited analytes are denoted by an asterisk (\*). For a complete list of accredited analytes and matrices visit the TCEQ website at <a href="https://www.tceq.texas.gov/field/ga/lab">www.tceq.texas.gov/field/ga/lab</a> accred certif.html.

Cardinal Laboratories is accreditated through the State of Colorado Department of Public Health and Environment for:

Method EPA 552.2 Haloacetic Acids (HAA-5)
Method EPA 524.2 Total Trihalomethanes (TTHM)
Method EPA 524.4 Regulated VOCs (V1, V2, V3)

Accreditation applies to public drinking water matrices.

Celey D. Keene

This report meets NELAP requirements and is made up of a cover page, analytical results, and a copy of the original chain-of-custody. If you have any questions concerning this report, please feel free to contact me.

Sincerely,

Celey D. Keene

Lab Director/Quality Manager



### Analytical Results For:

TALON LPE
REBECCA PONS
408 W. TEXAS AVE.
ARTESIA NM, 88210
Fax To: (575) 745-8905

 Received:
 06/23/2022
 Sampling Date:
 06/23/2022

 Reported:
 06/29/2022
 Sampling Type:
 Soil

Project Name: PARKWAY 17 Sampling Condition: Cool & Intact
Project Number: 701162.115.01 Sample Received By: Shalyn Rodriguez

Project Location: CIMAREX - EDDY CO NM

### Sample ID: S - 2B 2' 5" (H222696-01)

BTEX 8021B	mg,	/kg	Analyze	d By: JH/					
Analyte	Result	Reporting Limit	Analyzed	Method Blank	BS	% Recovery	True Value QC	RPD	Qualifier
Benzene*	<0.050	0.050	06/25/2022	ND	1.97	98.4	2.00	7.17	
Toluene*	<0.050	0.050	06/25/2022	ND	1.95	97.5	2.00	6.84	
Ethylbenzene*	<0.050	0.050	06/25/2022	ND	1.89	94.5	2.00	6.94	
Total Xylenes*	<0.150	0.150	06/25/2022	ND	5.85	97.5	6.00	7.04	
Total BTEX	<0.300	0.300	06/25/2022	ND					
Surrogate: 4-Bromofluorobenzene (PID	101	% 69.9-14	0						
Chloride, SM4500CI-B	mg,	/kg	Analyze	d By: GM					
Analyte	Result	Reporting Limit	Analyzed	Method Blank	BS	% Recovery	True Value QC	RPD	Qualifier
Chloride	16.0	16.0	06/27/2022	ND	416	104	400	0.00	
TPH 8015M	mg,	/kg	Analyze	d By: MS					
Analyte	Result	Reporting Limit	Analyzed	Method Blank	BS	% Recovery	True Value QC	RPD	Qualifier
GRO C6-C10*	<10.0	10.0	06/24/2022	ND	206	103	200	3.55	
DRO >C10-C28*	<10.0	10.0	06/24/2022	ND	206	103	200	5.39	
EXT DRO >C28-C36	<10.0	10.0	06/24/2022	ND					
Surrogate: 1-Chlorooctane	102	% 43-149	)						
Surrogate: 1-Chlorooctadecane	104	% 42.5-16	1						

Cardinal Laboratories \*=Accredited Analyte

PLEASE NOTE: Liability and Damages. Cardinal's liability and client's exclusive remedy for any claim arising, whether based in contract or tort, shall be limited to the amount paid by client for analyses. All claims, including those for negligence and any other cause whistoever shall be deemed waived unless made in writing and received by Cardinal within thirty (30) days after completion of the applicable service. In no event shall Cardinal be liable for incidental or consequential damages, including, without limitation, business interruptions, loss of use, or loss of profits incurred by client, its subsidiaries, affiliates or successors arising out of or related to the performance of the services hereunder by Cardinal, regardless of whether such claim is based upon any of the above stated reasons or otherwise. Results relate only to the samples identified above. This report shall not be reproduced except in full with written approval of Cardinal Laboratories.

Celey D. Keene



### Analytical Results For:

TALON LPE
REBECCA PONS
408 W. TEXAS AVE.
ARTESIA NM, 88210
Fax To: (575) 745-8905

Received: 06/23/2022 Sampling Date: 06/23/2022

Reported: 06/29/2022 Sampling Type: Soil

Project Name: PARKWAY 17 Sampling Condition: Cool & Intact
Project Number: 701162.115.01 Sample Received By: Shalyn Rodriguez

Analyzed By: 1H /

Project Location: CIMAREX - EDDY CO NM

### Sample ID: S - 4B 2' 5" (H222696-02)

RTFY 8021R

BIEX 8021B	mg	/ <b>kg</b>	Anaiyze	ea By: JH/					
Analyte	Result	Reporting Limit	Analyzed	Method Blank	BS	% Recovery	True Value QC	RPD	Qualifier
Benzene*	<0.050	0.050	06/25/2022	ND	1.97	98.4	2.00	7.17	
Toluene*	<0.050	0.050	06/25/2022	ND	1.95	97.5	2.00	6.84	
Ethylbenzene*	<0.050	0.050	06/25/2022	ND	1.89	94.5	2.00	6.94	
Total Xylenes*	<0.150	0.150	06/25/2022	ND	5.85	97.5	6.00	7.04	
Total BTEX	<0.300	0.300	06/25/2022	ND					
Surrogate: 4-Bromofluorobenzene (PID	99.2	% 69.9-14	0						
Chloride, SM4500Cl-B	mg	/kg	Analyze	ed By: GM					
Analyte	Result	Reporting Limit	Analyzed	Method Blank	BS	% Recovery	True Value QC	RPD	Qualifier
Chloride	16.0	16.0	06/27/2022	ND	416	104	400	0.00	
TPH 8015M	mg	/kg	Analyze	ed By: MS					
Analyte	Result	Reporting Limit	Analyzed	Method Blank	BS	% Recovery	True Value QC	RPD	Qualifier
GRO C6-C10*	<10.0	10.0	06/24/2022	ND	206	103	200	3.55	
DRO >C10-C28*	<10.0	10.0	06/24/2022	ND	206	103	200	5.39	
EXT DRO >C28-C36	<10.0	10.0	06/24/2022	ND					
Surrogate: 1-Chlorooctane	99.1	% 43-149	1						
Surrogate: 1-Chlorooctadecane	107	% 42.5-16	1						

Cardinal Laboratories \*=Accredited Analyte

PLEASE NOTE: Liability and Damages. Cardinal's liability and client's exclusive remedy for any claim arising, whether based in contract or tort, shall be limited to the amount paid by client for analyses. All claims, including those for negligence and any other cause whistoever shall be deemed waived unless made in writing and received by Cardinal within thirty (30) days after completion of the applicable service. In no event shall Cardinal be liable for incidental or consequential damages, including, without limitation, business interruptions, loss of use, or loss of profits incurred by client, its subsidiaries, affiliates or successors arising out of or related to the performance of the services hereunder by Cardinal, regardless of whether such claim is based upon any of the above stated reasons or otherwise. Results related only to the samples identified above. This report shall not be reproduced except in full with written approval of Cardinal Laboratories.

Celey D. Keine



### Analytical Results For:

TALON LPE **REBECCA PONS** 408 W. TEXAS AVE. ARTESIA NM, 88210 Fax To: (575) 745-8905

Received: 06/23/2022 Sampling Date: 06/23/2022

Reported: 06/29/2022 Sampling Type: Soil

Project Name: PARKWAY 17 Sampling Condition: Cool & Intact Project Number: 701162.115.01 Sample Received By: Shalyn Rodriguez

Project Location: CIMAREX - EDDY CO NM

### Sample ID: S - 6B 3' (H222696-03)

BTEX 8021B	mg/	'kg	Analyze	d By: JH/					
Analyte	Result	Reporting Limit	Analyzed	Method Blank	BS	% Recovery	True Value QC	RPD	Qualifier
Benzene*	<0.050	0.050	06/25/2022	ND	1.97	98.4	2.00	7.17	
Toluene*	<0.050	0.050	06/25/2022	ND	1.95	97.5	2.00	6.84	
Ethylbenzene*	<0.050	0.050	06/25/2022	ND	1.89	94.5	2.00	6.94	
Total Xylenes*	<0.150	0.150	06/25/2022	ND	5.85	97.5	6.00	7.04	
Total BTEX	<0.300	0.300	06/25/2022	ND					
Surrogate: 4-Bromofluorobenzene (PID	98.6	% 69.9-14	0						
Chloride, SM4500CI-B	mg/	/kg	Analyze	d By: GM					
Analyte	Result	Reporting Limit	Analyzed	Method Blank	BS	% Recovery	True Value QC	RPD	Qualifier
Chloride	48.0	16.0	06/27/2022	ND	416	104	400	0.00	
TPH 8015M	mg/	/kg	Analyze	d By: MS					
Analyte	Result	Reporting Limit	Analyzed	Method Blank	BS	% Recovery	True Value QC	RPD	Qualifier
GRO C6-C10*	<10.0	10.0	06/24/2022	ND	206	103	200	3.55	
DRO >C10-C28*	<10.0	10.0	06/24/2022	ND	206	103	200	5.39	
EXT DRO >C28-C36	<10.0	10.0	06/24/2022	ND					
Surrogate: 1-Chlorooctane	96.0	% 43-149	1						
Surrogate: 1-Chlorooctadecane	101 9	% 42.5-16	1						

Cardinal Laboratories \*=Accredited Analyte

PLEASE NOTE: Liability and Damages. Cardinal's liability and client's exclusive remedy for any claim arising, whether based in contract or tort, shall be limited to the amount paid by client for analyses. All claims, including those for negligence and any other cause whatsoever shall be deemed waived unless made in writing and received by Cardinal within thirty (30) days after completion of the applicable service. In no event shall Cardinal be liable for incidental or consequential damages, including, without limitation, business interruptions, loss of use, or loss of profits incurred by client, its subsidiaries, affiliates or successors arising out of or related to the performance of the services hereunder by Cardinal, regardless of whether such claim is based upon any of the above stated reasons or otherwise. Results relate only to the samples identified above. This report shall not be reproduced except in full with written approval of Cardinal Laboratories.

Celey D. Keine



06/23/2022

### Analytical Results For:

TALON LPE
REBECCA PONS
408 W. TEXAS AVE.
ARTESIA NM, 88210
Fax To: (575) 745-8905

Received: 06/23/2022 Sampling Date:

Reported: 06/29/2022 Sampling Type: Soil

Project Name: PARKWAY 17 Sampling Condition: Cool & Intact
Project Number: 701162.115.01 Sample Received By: Shalyn Rodriguez

Analyzed By: 1H /

Project Location: CIMAREX - EDDY CO NM

ma/ka

### Sample ID: SW - 1 2' (H222696-04)

RTFY 8021R

BIEX 8021B	mg	/ <b>kg</b>	Anaiyze	ea By: JH/					
Analyte	Result	Reporting Limit	Analyzed	Method Blank	BS	% Recovery	True Value QC	RPD	Qualifier
Benzene*	<0.050	0.050	06/25/2022	ND	1.97	98.4	2.00	7.17	
Toluene*	<0.050	0.050	06/25/2022	ND	1.95	97.5	2.00	6.84	
Ethylbenzene*	<0.050	0.050	06/25/2022	ND	1.89	94.5	2.00	6.94	
Total Xylenes*	<0.150	0.150	06/25/2022	ND	5.85	97.5	6.00	7.04	
Total BTEX	<0.300	0.300	06/25/2022	ND					
Surrogate: 4-Bromofluorobenzene (PID	98.2	% 69.9-14	0						
Chloride, SM4500Cl-B	mg	/kg	Analyze	ed By: GM					
Analyte	Result	Reporting Limit	Analyzed	Method Blank	BS	% Recovery	True Value QC	RPD	Qualifier
Chloride	128	16.0	06/27/2022	ND	416	104	400	0.00	
TPH 8015M	mg	/kg	Analyze	ed By: MS					
Analyte	Result	Reporting Limit	Analyzed	Method Blank	BS	% Recovery	True Value QC	RPD	Qualifier
GRO C6-C10*	<10.0	10.0	06/24/2022	ND	206	103	200	3.55	
DRO >C10-C28*	13.4	10.0	06/24/2022	ND	206	103	200	5.39	
EXT DRO >C28-C36	<10.0	10.0	06/24/2022	ND					
Surrogate: 1-Chlorooctane	101	% 43-149	1						
Surrogate: 1-Chlorooctadecane	102	% 42.5-16	1						

Cardinal Laboratories \*=Accredited Analyte

PLEASE NOTE: Liability and Damages. Cardinal's liability and client's exclusive remedy for any claim arising, whether based in contract or tort, shall be limited to the amount paid by client for analyses. All claims, including those for negligence and any other cause whistoever shall be deemed waived unless made in writing and received by Cardinal within thirty (30) days after completion of the applicable service. In no event shall Cardinal be liable for incidental or consequential damages, including, without limitation, business interruptions, loss of use, or loss of profits incurred by client, its subsidiaries, affiliates or successors arising out of or related to the performance of the services hereunder by Cardinal, regardless of whether such claim is based upon any of the above stated reasons or otherwise. Results relate only to the samples identified above. This report shall not be reproduced except in full with written approval of Cardinal Laboratories.

Celey D. Keine



### Analytical Results For:

TALON LPE
REBECCA PONS
408 W. TEXAS AVE.
ARTESIA NM, 88210
Fax To: (575) 745-8905

 Received:
 06/23/2022
 Sampling Date:
 06/23/2022

 Reported:
 06/29/2022
 Sampling Type:
 Soil

Project Name: PARKWAY 17 Sampling Condition: Cool & Intact
Project Number: 701162.115.01 Sample Received By: Shalyn Rodriguez

Project Location: CIMAREX - EDDY CO NM

### Sample ID: SW - 2 2' (H222696-05)

BTEX 8021B	mg	/kg	Analyze	d By: JH/					
Analyte	Result	Reporting Limit	Analyzed	Method Blank	BS	% Recovery	True Value QC	RPD	Qualifier
Benzene*	<0.050	0.050	06/25/2022	ND	1.97	98.4	2.00	7.17	
Toluene*	<0.050	0.050	06/25/2022	ND	1.95	97.5	2.00	6.84	
Ethylbenzene*	<0.050	0.050	06/25/2022	ND	1.89	94.5	2.00	6.94	
Total Xylenes*	<0.150	0.150	06/25/2022	ND	5.85	97.5	6.00	7.04	
Total BTEX	<0.300	0.300	06/25/2022	ND					
Surrogate: 4-Bromofluorobenzene (PID	99.6	% 69.9-14	0						
Chloride, SM4500CI-B	mg,	/kg	Analyze	d By: GM					
Analyte	Result	Reporting Limit	Analyzed	Method Blank	BS	% Recovery	True Value QC	RPD	Qualifier
Chloride	48.0	16.0	06/27/2022	ND	416	104	400	0.00	
TPH 8015M	mg,	/kg	Analyze	d By: MS					
Analyte	Result	Reporting Limit	Analyzed	Method Blank	BS	% Recovery	True Value QC	RPD	Qualifier
GRO C6-C10*	<10.0	10.0	06/23/2022	ND	232	116	200	12.7	
DRO >C10-C28*	<10.0	10.0	06/23/2022	ND	233	116	200	17.9	
EXT DRO >C28-C36	<10.0	10.0	06/23/2022	ND					
Surrogate: 1-Chlorooctane	112	% 66.9-13	6						
Surrogate: 1-Chlorooctadecane	126	% 59.5-14	2						

### Cardinal Laboratories \*=Accredited Analyte

PLEASE NOTE: Liability and Damages. Cardinal's liability and client's exclusive remedy for any claim arising, whether based in contract or tort, shall be limited to the amount paid by client for analyses. All claims, including those for negligence and any other cause whistoever shall be deemed waived unless made in writing and received by Cardinal within thirty (30) days after completion of the applicable service. In no event shall Cardinal be liable for incidental or consequential damages, including, without limitation, business interruptions, loss of use, or loss of profits incurred by client, its subsidiaries, affiliates or successors arising out of or related to the performance of the services hereunder by Cardinal, regardless of whether such claim is based upon any of the above stated reasons or otherwise. Results related only to the samples identified above. This report shall not be reproduced except in full with written approval of Cardinal Laboratories.

Celey D. Keine



### Analytical Results For:

TALON LPE **REBECCA PONS** 408 W. TEXAS AVE. ARTESIA NM, 88210 Fax To: (575) 745-8905

Received: 06/23/2022 Sampling Date: 06/23/2022

Reported: 06/29/2022 Sampling Type: Soil

Project Name: PARKWAY 17 Sampling Condition: Cool & Intact Project Number: 701162.115.01 Sample Received By: Shalyn Rodriguez

Project Location: CIMAREX - EDDY CO NM

### Sample ID: SW - 3 2' (H222696-06)

BTEX 8021B	mg/	kg	Analyze	d By: JH/					
Analyte	Result	Reporting Limit	Analyzed	Method Blank	BS	% Recovery	True Value QC	RPD	Qualifier
Benzene*	<0.050	0.050	06/25/2022	ND	1.97	98.4	2.00	7.17	
Toluene*	<0.050	0.050	06/25/2022	ND	1.95	97.5	2.00	6.84	
Ethylbenzene*	<0.050	0.050	06/25/2022	ND	1.89	94.5	2.00	6.94	
Total Xylenes*	<0.150	0.150	06/25/2022	ND	5.85	97.5	6.00	7.04	
Total BTEX	<0.300	0.300	06/25/2022	ND					
Surrogate: 4-Bromofluorobenzene (PID	98.2	% 69.9-14	0						
Chloride, SM4500CI-B	mg/	kg	Analyze	d By: GM					
Analyte	Result	Reporting Limit	Analyzed	Method Blank	BS	% Recovery	True Value QC	RPD	Qualifier
Chloride	48.0	16.0	06/27/2022	ND	416	104	400	0.00	
TPH 8015M	mg/	kg	Analyze	d By: MS					
Analyte	Result	Reporting Limit	Analyzed	Method Blank	BS	% Recovery	True Value QC	RPD	Qualifier
GRO C6-C10*	<10.0	10.0	06/23/2022	ND	232	116	200	12.7	
DRO >C10-C28*	<10.0	10.0	06/23/2022	ND	233	116	200	17.9	
EXT DRO >C28-C36	<10.0	10.0	06/23/2022	ND					
Surrogate: 1-Chlorooctane	118 9	66.9-13	6						
Surrogate: 1-Chlorooctadecane	129 9	% 59.5-14	2						

### Cardinal Laboratories \*=Accredited Analyte

PLEASE NOTE: Liability and Damages. Cardinal's liability and client's exclusive remedy for any claim arising, whether based in contract or tort, shall be limited to the amount paid by client for analyses. All claims, including those for negligence and any other cause whatsoever shall be deemed waived unless made in writing and received by Cardinal within thirty (30) days after completion of the applicable service. In no event shall Cardinal be liable for incidental or consequential damages, including, without limitation, business interruptions, loss of use, or loss of profits incurred by client, its subsidiaries, affiliates or successors arising out of or related to the performance of the services hereunder by Cardinal, regardless of whether such claim is based upon any of the above stated reasons or otherwise. Results relate only to the samples identified above. This report shall not be reproduced except in full with written approval of Cardinal Laboratories.

Celey D. Keine



### Analytical Results For:

TALON LPE
REBECCA PONS
408 W. TEXAS AVE.
ARTESIA NM, 88210
Fax To: (575) 745-8905

Received: 06/23/2022 Sampling Date: 06/23/2022

Reported: 06/29/2022 Sampling Type: Soil

Project Name: PARKWAY 17 Sampling Condition: Cool & Intact
Project Number: 701162.115.01 Sample Received By: Shalyn Rodriguez

Analyzed By: JH/

Project Location: CIMAREX - EDDY CO NM

mg/kg

### Sample ID: SW - 4 2' (H222696-07)

BTEX 8021B

Analyte	Result	Reporting Limit	Analyzed	Method Blank	BS	% Recovery	True Value QC	RPD	Qualifier
Benzene*	<0.050	0.050	06/25/2022	ND	1.97	98.4	2.00	7.17	
Toluene*	<0.050	0.050	06/25/2022	ND	1.95	97.5	2.00	6.84	
Ethylbenzene*	<0.050	0.050	06/25/2022	ND	1.89	94.5	2.00	6.94	
Total Xylenes*	<0.150	0.150	06/25/2022	ND	5.85	97.5	6.00	7.04	
Total BTEX	<0.300	0.300	06/25/2022	ND					
Surrogate: 4-Bromofluorobenzene (PID	97.5	% 69.9-14	0						
Chloride, SM4500CI-B	mg,	/kg	Analyze	ed By: GM					
Analyte	Result	Reporting Limit	Analyzed	Method Blank	BS	% Recovery	True Value QC	RPD	Qualifier
Chloride	32.0	16.0	06/27/2022	ND	416	104	400	0.00	
TPH 8015M	mg,	/kg	Analyze	ed By: MS					
Analyte	Result	Reporting Limit	Analyzed	Method Blank	BS	% Recovery	True Value QC	RPD	Qualifier
GRO C6-C10*	<10.0	10.0	06/25/2022	ND	187	93.6	200	2.08	
DRO >C10-C28*	<10.0	10.0	06/25/2022	ND	200	100	200	9.08	
EXT DRO >C28-C36	<10.0	10.0	06/25/2022	ND					
Surrogate: 1-Chlorooctane	117	% 43-149	)						
Surrogate: 1-Chlorooctadecane	141	% 42.5-16	1						

### Cardinal Laboratories \*=Accredited Analyte

PLEASE NOTE: Liability and Damages. Cardinal's liability and client's exclusive remedy for any claim arising, whether based in contract or tort, shall be limited to the amount paid by client for analyses. All claims, including those for negligence and any other cause whistoever shall be deemed waived unless made in writing and received by Cardinal within thirty (30) days after completion of the applicable service. In no event shall Cardinal be liable for incidental or consequential damages, including, without limitation, business interruptions, loss of use, or loss of profits incurred by client, its subsidiaries, affiliates or successors arising out of or related to the performance of the services hereunder by Cardinal, regardless of whether such claim is based upon any of the above stated reasons or otherwise. Results related only to the samples identified above. This report shall not be reproduced except in full with written approval of Cardinal Laboratories.

Celey D. Keene



### **Notes and Definitions**

S-04 The surrogate recovery for this sample is outside of established control limits due to a sample matrix effect.

QM-07 The spike recovery was outside acceptance limits for the MS and/or MSD. The batch was accepted based on acceptable LCS

ecovery.

ND Analyte NOT DETECTED at or above the reporting limit

RPD Relative Percent Difference

\*\* Samples not received at proper temperature of 6°C or below.

\*\*\* Insufficient time to reach temperature.

- Chloride by SM4500Cl-B does not require samples be received at or below 6°C

Samples reported on an as received basis (wet) unless otherwise noted on report

Cardinal Laboratories \*=Accredited Analyte

PLEASE NOTE: Liability and Damages. Cardinal's liability and client's exclusive remedy for any claim arising, whether based in contract or tort, shall be limited to the amount paid by client for analyses. All claims, including those for negligence and any other cause whistoever shall be deemed waived unless made in writing and received by Cardinal within thirty (30) days after completion of the applicable service. In no event shall Cardinal be liable for incidental or consequential damages, including, without limitation, business interruptions, loss of use, or loss of profits incurred by client, its subsidiaries, affiliates or successors arising out of or related to the performance of the services hereunder by Cardinal, regardless of whether such claim is based upon any of the above stated reasons or otherwise. Results relate only to the samples identified above. This report shall not be reproduced except in full with written approval of Cardinal Laboratories.

Celeg D. Freene



# CHAIN-OF-CUSTODY AND ANALYSIS REQUEST

### 101 East Marland, Hobbs, NM 88240 (575) 393-2326 FAX (575) 393-2476

Company Name: Talon LPE	BILL		
Project Manager:	P.O. #:	- 13	ANALYSIS REQUEST
Address: 408 W. Texas Ave	Company:		
city: Artesia state: NM	zip: 88210		
Phone #: 575.746.8768 Fax #:	4		
Project #: 701 (62. 16.0) Project Owner:			
Project Namé: Pr	State.	Zin.	
Project Location:		210:	
?	Phone #:		
Sampler name: A. Paga.	Fax#:		
FOR LAB USE ONLY	MATRIX PRESERV.	SAMPLING	
	ERS ATER	- +	
Sample I.D.	G)RAB OR ( CONTAINE ROUNDWA /ASTEWATI OIL IL LUDGE THER: CID/BASE: E / COOL THER:		
から なら・ひ		. 13 1.3.	
19,5 8th. S			
5.60 3.		166	
		8	
(C 500·3 2·			
26 st 57	*	X IIIX X V V	
PLEASE NOTE: Liability and Damages, Cardinal's liability and client's exclusive remedy for any claim arising whether based in contract or fort, shall be limited to the amount paid by the client for the arrayses. All claims including those for negligence and any other cause whatsoever shall be deemed waived unless made in writing and received by Cardinal within 30 days after completion of the contraction.	any claim arising whether based in contract or tort, shall be limited to t deemed waived unless made in writing and received by Cardinal with	the amount paid by the client for the in 30 days after completion of the completion.	
affiliates or successors arising out of or related to the performance of services hereunder by Calma, regardless of the hyperformance of services hereunder by Calma, regardless of whether such claim is based upon any of the above stated reasons or otherwise.  Relinquished By:	"aya", incurring whout imitation, business interruptions, loss of use, or loss of profits incurred by client, its subsidiant hereunder by Cardinal, regardless of whether such claim is based upon any of the above stated reasons or otherwise	ts incurred by client, its subsidiaries, bove stated reasons or otherwise.	
Time	Necelyed by:	Phone Result: ☐ Yes ☐ No Fax Result: ☐ Yes ☐ No	Add'l Phone #: Add'l Fax #:
Reflinquished By:	Received By:	Mesults	SUCTAIN US CON
Time:		34	300
Delivered By: (Circle One) 2,26)	Sample Condition CHECKED BY:	C)	CARINE SICI MA

Sampler - UPS - Bus - Other:

0.50

Sample Condition
Cool Intact
Yes Yes
No No

CHECKED BY:



June 29, 2022

**REBECCA PONS** 

TALON LPE

408 W. TEXAS AVE.

ARTESIA, NM 88210

RE: PARKWAY 17

Enclosed are the results of analyses for samples received by the laboratory on 06/27/22 12:20.

Cardinal Laboratories is accredited through Texas NELAP under certificate number T104704398-21-14. Accreditation applies to drinking water, non-potable water and solid and chemical materials. All accredited analytes are denoted by an asterisk (\*). For a complete list of accredited analytes and matrices visit the TCEQ website at <a href="https://www.tceq.texas.gov/field/ga/lab">www.tceq.texas.gov/field/ga/lab</a> accred certif.html.

Cardinal Laboratories is accreditated through the State of Colorado Department of Public Health and Environment for:

Method EPA 552.2 Haloacetic Acids (HAA-5)
Method EPA 524.2 Total Trihalomethanes (TTHM)
Method EPA 524.4 Regulated VOCs (V1, V2, V3)

Accreditation applies to public drinking water matrices.

Celey D. Keene

This report meets NELAP requirements and is made up of a cover page, analytical results, and a copy of the original chain-of-custody. If you have any questions concerning this report, please feel free to contact me.

Sincerely,

Celey D. Keene

Lab Director/Quality Manager



### Analytical Results For:

TALON LPE
REBECCA PONS
408 W. TEXAS AVE.
ARTESIA NM, 88210
Fax To: (575) 745-8905

 Received:
 06/27/2022
 Sampling Date:
 06/24/2022

 Reported:
 06/29/2022
 Sampling Type:
 Soil

Project Name: PARKWAY 17 Sampling Condition: Cool & Intact
Project Number: 701162.115.01 Sample Received By: Shalyn Rodriguez

Applyand By 14

Project Location: CIMAREX - EDDY CO NM

### Sample ID: S - 8 A 2' (H222731-01)

DTEV 0021D

BTEX 8021B	mg,	/kg	Analyze	d By: JH					
Analyte	Result	Reporting Limit	Analyzed	Method Blank	BS	% Recovery	True Value QC	RPD	Qualifier
Benzene*	<0.050	0.050	06/28/2022	ND	2.20	110	2.00	1.46	
Toluene*	<0.050	0.050	06/28/2022	ND	2.19	110	2.00	1.85	
Ethylbenzene*	<0.050	0.050	06/28/2022	ND	2.19	110	2.00	1.32	
Total Xylenes*	<0.150	0.150	06/28/2022	ND	6.67	111	6.00	0.865	
Total BTEX	<0.300	0.300	06/28/2022	ND					
Surrogate: 4-Bromofluorobenzene (PID	111 9	% 69.9-14	0						
Chloride, SM4500CI-B	mg,	/kg	Analyze	d By: AC					
Analyte	Result	Reporting Limit	Analyzed	Method Blank	BS	% Recovery	True Value QC	RPD	Qualifier
Chloride	48.0	16.0	06/28/2022	ND	432	108	400	0.00	
TPH 8015M	mg,	/kg	Analyze	d By: MS					
Analyte	Result	Reporting Limit	Analyzed	Method Blank	BS	% Recovery	True Value QC	RPD	Qualifier
GRO C6-C10*	<10.0	10.0	06/28/2022	ND	179	89.3	200	2.09	
DRO >C10-C28*	<10.0	10.0	06/28/2022	ND	169	84.7	200	3.06	
EXT DRO >C28-C36	<10.0	10.0	06/28/2022	ND					
Surrogate: 1-Chlorooctane	79.4	% 43-149	)						
Surrogate: 1-Chlorooctadecane	84.3	% 42.5-16	1						

Cardinal Laboratories \*=Accredited Analyte

PLEASE NOTE: Liability and Damages. Cardinal's liability and client's exclusive remedy for any claim arising, whether based in contract or tort, shall be limited to the amount paid by client for analyses. All claims, including those for negligence and any other cause whistoever shall be deemed waived unless made in writing and received by Cardinal within thirty (30) days after completion of the applicable service. In no event shall Cardinal be liable for incidental or consequential damages, including, without limitation, business interruptions, loss of use, or loss of profits incurred by client, its subsidiaries, affiliates or successors arising out of or related to the performance of the services hereunder by Cardinal, regardless of whether such claim is based upon any of the above stated reasons or otherwise. Results related only to the samples identified above. This report shall not be reproduced except in full with written approval of Cardinal Laboratories.

Celeg D. Freene



### Analytical Results For:

TALON LPE **REBECCA PONS** 408 W. TEXAS AVE. ARTESIA NM, 88210 Fax To: (575) 745-8905

Received: 06/27/2022 Sampling Date: 06/24/2022

Reported: 06/29/2022 Sampling Type: Soil

Project Name: PARKWAY 17 Sampling Condition: Cool & Intact Sample Received By: Project Number: 701162.115.01 Shalyn Rodriguez

Project Location: CIMAREX - EDDY CO NM

### Sample ID: S - 9 A 2' (H222731-02)

BTEX 8021B	mg/	kg	Analyze	d By: JH					
Analyte	Result	Reporting Limit	Analyzed	Method Blank	BS	% Recovery	True Value QC	RPD	Qualifier
Benzene*	<0.050	0.050	06/28/2022	ND	2.20	110	2.00	1.46	
Toluene*	<0.050	0.050	06/28/2022	ND	2.19	110	2.00	1.85	
Ethylbenzene*	<0.050	0.050	06/28/2022	ND	2.19	110	2.00	1.32	
Total Xylenes*	<0.150	0.150	06/28/2022	ND	6.67	111	6.00	0.865	
Total BTEX	<0.300	0.300	06/28/2022	ND					
Surrogate: 4-Bromofluorobenzene (PID	111 %	69.9-14	0						
Chloride, SM4500CI-B	mg/	kg	Analyze	d By: AC					
Analyte	Result	Reporting Limit	Analyzed	Method Blank	BS	% Recovery	True Value QC	RPD	Qualifier
Chloride	32.0	16.0	06/28/2022	ND	432	108	400	0.00	
TPH 8015M	mg/	kg	Analyze	d By: MS					
Analyte	Result	Reporting Limit	Analyzed	Method Blank	BS	% Recovery	True Value QC	RPD	Qualifier
GRO C6-C10*	<10.0	10.0	06/28/2022	ND	179	89.3	200	2.09	
DRO >C10-C28*	<10.0	10.0	06/28/2022	ND	169	84.7	200	3.06	
EXT DRO >C28-C36	<10.0	10.0	06/28/2022	ND					
Surrogate: 1-Chlorooctane	75.9	% 43-149	)						
Surrogate: 1-Chlorooctadecane	80.5	% 42.5-16	1						

Cardinal Laboratories \*=Accredited Analyte

PLEASE NOTE: Liability and Damages. Cardinal's liability and client's exclusive remedy for any claim arising, whether based in contract or tort, shall be limited to the amount paid by client for analyses. All claims, including those for negligence and any other cause whatsoever shall be deemed waived unless made in writing and received by Cardinal within thirty (30) days after completion of the applicable service. In no event shall Cardinal be liable for incidental or consequential damages, including, without limitation, business interruptions, loss of use, or loss of profits incurred by client, its subsidiaries, affiliates or successors arising out of or related to the performance of the services hereunder by Cardinal, regardless of whether such claim is based upon any of the above stated reasons or otherwise. Results relate only to the samples identified above. This report shall not be reproduced except in full with written approval of Cardinal Laboratories.

Celey D. Keine



### **Notes and Definitions**

QR-03 The RPD value for the sample duplicate or MS/MSD was outside of QC acceptance limits due to matrix interference. QC batch accepted based on LCS and/or LCSD recovery and/or RPD values.

QM-07 The spike recovery was outside acceptance limits for the MS and/or MSD. The batch was accepted based on acceptable LCS recovery.

ND Analyte NOT DETECTED at or above the reporting limit

RPD Relative Percent Difference

\*\* Samples not received at proper temperature of 6°C or below.

\*\*\* Insufficient time to reach temperature.

- Chloride by SM4500Cl-B does not require samples be received at or below  $6^{\circ}\text{C}$ 

Samples reported on an as received basis (wet) unless otherwise noted on report

Cardinal Laboratories \*=Accredited Analyte

PLEASE NOTE: Liability and Damages. Cardinal's liability and client's exclusive remedy for any claim arising, whether based in contract or tort, shall be limited to the amount paid by client for analyses. All claims, including those for negligence and any other cause whistoever shall be deemed waived unless made in writing and received by Cardinal within thirty (30) days after completion of the applicable service. In no event shall Cardinal be liable for incidental or consequential damages, including, without limitation, business interruptions, loss of use, or loss of profits incurred by client, its subsidiaries, affiliates or successors arising out of or related to the performance of the services hereunder by Cardinal, regardless of whether such claim is based upon any of the above stated reasons or otherwise. Results relate only to the samples identified above. This report shall not be reproduced except in full with written approval of Cardinal Laboratories.

Celeg D. Freene

† Cardinal cannot accept verbal changes. Please fax written changes to (575) 393-2326



## CHAIN-OF-CUSTODY AND ANALYSIS REQUEST

101 East Marland, Hobbs, NM 88240 (575) 393-2326 FAX (575) 393-2476

(0.0) 000		- 1
Company Name:Talon LPE	BILL TO	ANALYSIS REQUEST
Project Manager:	P.O. #:	
Address: 408 W. Texas Ave	Company:	
city: Artesia state: NM zip: 88210	Attn:	
e#: 575.746.8768 Fax#:	Address:	
Project #: 701/62.115.01 Project Owner:	City:	
Project Name: Hackway 125thy- Car	State: Zip:	
Project Location: FTDDV	Phone #:	
Sampler Name:	Fax#:	
	X PRESERV. SAMPLING	
(G)RAB OR (C)OME # CONTAINERS GROUNDWATER WASTEWATER SOIL OIL	SLUDGE OTHER: ACID/BASE: ICE / COOL OTHER:	CL BIH TOH
202 0		
2 594 2 1	S1:18	
: Liability and Damages. Cardinal's liability and cli- ims including those for negligence and any other was abali Cardinal be liable for incidental or conse- tistion out of or related to the nefformance	ent's exclusive remedy for any claim arising whether based in contract or tort, shall be limited to the amount paid by the client for it cause whatsoever shall be deenned walved unless made in writing and received by Cardinal within 30 days after completion of the cquental damages, including without limitation, business interuptions, loss of use, or loss of profits incurred by client, its subsidiarity controlled to the controlled with the controlled with the controlled with the controlled was one of	
Relinguished By:  Time: 20 Received By:  Time: 20 Received By:	Phone Result: Fax Result: REMARKS:	Result:
Relinquished By:  Time:  Received By:		
Delivered By: (Circle One) 3,2 2 2 2 0,5 5 Cool Intact Sampler - UPS - Bus - Other: #//2 HYes	ondition CHECKED BY:	

District I
1625 N. French Dr., Hobbs, NM 88240
Phone: (575) 393-6161 Fax: (575) 393-0720

District II 811 S. First St., Artesia, NM 88210 Phone:(575) 748-1283 Fax:(575) 748-9720

District III 1000 Rio Brazos Rd., Aztec, NM 87410 Phone:(505) 334-6178 Fax:(505) 334-6170

1220 S. St Francis Dr., Santa Fe, NM 87505 Phone:(505) 476-3470 Fax:(505) 476-3462

**State of New Mexico Energy, Minerals and Natural Resources Oil Conservation Division** 1220 S. St Francis Dr. **Santa Fe, NM 87505** 

COMMENTS

Action 126325

### **COMMENTS**

Operator:	OGRID:
CIMAREX ENERGY CO. OF COLORADO	162683
600 N. Marienfeld Street	Action Number:
Midland, TX 79701	126325
	Action Type:
	[C-141] Release Corrective Action (C-141)

### COMMENTS

Created By		Comment Date
jharimon	Initial to Closure over the 90 days.	7/18/2022

District I
1625 N. French Dr., Hobbs, NM 88240
Phone: (575) 393-6161 Fax: (575) 393-0720

District II 811 S. First St., Artesia, NM 88210 Phone: (575) 748-1283 Fax: (575) 748-9720

District III 1000 Rio Brazos Rd., Aztec, NM 87410 Phone:(505) 334-6178 Fax:(505) 334-6170

1220 S. St Francis Dr., Santa Fe, NM 87505 Phone:(505) 476-3470 Fax:(505) 476-3462

**State of New Mexico Energy, Minerals and Natural Resources Oil Conservation Division** 1220 S. St Francis Dr. **Santa Fe, NM 87505** 

CONDITIONS

Action 126325

### **CONDITIONS**

Operator:	OGRID:
CIMAREX ENERGY CO. OF COLORADO	162683
600 N. Marienfeld Street	Action Number:
Midland, TX 79701	126325
	Action Type:
	[C-141] Release Corrective Action (C-141)

### CONDITIONS

Create	By Condition	Condition Date
rhan	We have received your closure report and final C-141 for Incident #NAPP2206234416 PARKWAY 17 STATE COM 4H-7H BATTERY, thank you. This closure is approved.	11/4/2022