Incident ID: nAB1625254125
District RP:
Facility ID
Application ID

Closure

The responsible party must attach information demonstrating they have complied with all applicable closure requirements and any conditions or directives of the OCD. This demonstration should be in the form of a comprehensive report (electronic submittals in .pdf format are preferred) including a scaled site map, sampling diagrams, relevant field notes, photographs of any excavation prior to backfilling, laboratory data including chain of custody documents of final sampling, and a narrative of the remedial activities. Refer to 19.15.29.12 NMAC.

Closure Report Attachment Checklist: Each of the following it	tems must be included in the closure report.			
✓ A scaled site and sampling diagram as described in 19.15.29.11 NMAC				
Note that Photographs of the remediated site prior to backfill or photos must be notified 2 days prior to liner inspection)	of the liner integrity if applicable (Note: appropriate OCD District office			
■ Laboratory analyses of final sampling (Note: appropriate ODC)	C District office must be notified 2 days prior to final sampling)			
Description of remediation activities				
and regulations all operators are required to report and/or file certain may endanger public health or the environment. The acceptance of should their operations have failed to adequately investigate and replacement human health or the environment. In addition, OCD acceptance of	ntions. The responsible party acknowledges they must substantially nditions that existed prior to the release or their final land use in DCD when reclamation and re-vegetation are complete. Title: Environmental Professional			
OCD Only				
Received by:	Date:01/17/2023			
	of liability should their operations have failed to adequately investigate and water, human health, or the environment nor does not relieve the responsible or regulations.			
Closure Approved by: Robert Hamlet	Date: 5/16/2023			
Printed Name: Robert Hamlet	Title: Environmental Specialist - Advanced			

Received by OCD: 1/17/2023 4:28:38 PM

1625 N. French Dr., Hobbs, NM 88240

District II
811 S. First St., Artesia, NM 88210
District III 1000 Rio Brazos Road, Aztec, NM 87410

District IV 1220 S. St. Francis Dr., Santa Fe, NM 87505

NM OIL CONSERVATION State of New Mexico

ARTESIA DISTRICT **Energy Minerals and Natural Resources**

Form C-141 Revised August 8, 2011

Page 2 of 54

SEP 0.7; 2016 by to appropriate District Office in accordance with 19.15.29 NMAC.

Oil Conservation Division 1220 South St. Francis Dr. Santa Fe, NM 87505

RECEIVED

Release Notification and Corrective Action													
						OPER	TOR	` \	Initia	al Report		Final Re	por
Name of Co		WPX Energ		I 241022	39	Contact	Karolina Blar	ney					
Address		ena Vista D					No. 970 589 074	13					
Facility Nar	ne: Sarago	ssa 16 State	2			Facility T	pe: Well Pad	*					
Surface Ow	ner: State		· · · · · · · · · · · · · · · · · · ·	Mineral C)wner:	State			API No	. 30-015-	31584		
		<u> </u>		LOCA	TIO	N OF RI	TLEASE	<u> </u>					
Unit Letter	Section	Township	Range	Feet from the		h/South Line	Feet from the	East/We	st Line	County			
		-											
С	16	238	23E	660	FNL	<u>,</u>	990	FEL		Eddy			
			La			N Longita COF REI	ide: -104.292438 LEASE	37W					
Type of Rele	ase. produ	ced water and	condensat				of Release: 81 Bbl	s	Volum	e Recovere	d: 0 B	ols	
Source of Re Tank Battery						8/23/201		ce		nd Hour of 016 – 10:45			
Was Immedi	ate Notice (Yes [No Not Re	equired		o Whom? Heather Patterson	and Micha	el Bratc	her, and SL	O Aml	er Groves.	
By Whom? I						Date and	Hour 8/24/2016 -	15:00 hrs l	MT				
Was a Water	course Rea			7			If YES, Volume Impacting the Watercourse.						
						N/A	-						
If a Watercon	urse was Im	pacted, Descr	ibe Fully.	* N/A									
Describe Cau	Describe Cause of Problem and Remedial Action Taken.*												
The spill was caused by a lightning strike followed by a fire. Total volume of fluid lost is 81 bbls (61 bbls of condensate and 20 bbls of													
water). The condensate burnt off causing minimal impact to the environment.													
Describe Area Affected and Cleanup Action Taken.*													
The entire of	م موس النص		س 11 میں میا	ad The immedia	المماد		od for DTEV TD	U and Ch	loridos	A my addi	tional	romodial	
							ed for BTEX, TP or this site is 0: tl						1
actions, if warranted, will be based on these results. The total ranking score for this site is 0; the site will be remediated to levels specified in 0-9 column of the Guidelines document. This spill did not impact drainages or surface water.					•								
I hereby certify that the information given above is true and complete to the best of my knowledge and understand that pursuant to NMOCD rules and													
							y knowledge and u and perform correc						
public health	or the envi	ronment. The	acceptan	ce of a C-141 repo	ort by t	he NMOCD	marked as "Final R	leport" doe	s not rel	ieve the op	erator o	f liability	
should their	operations l	nave failed to	adequately	investigate and r	emedia	ate contamin	ation that pose a thi	reat to grou	ind wate	r, surface w	ater, h	ıman healtl	h
		ws and/or regi		otance of a C-141	героп	does not ren	eve the operator of	responsibi	iity for c	compitance	with ai	ly other	
							OIL CON	SERVA	TION	DIVISI	ON	 ·	
Ciamatura	Kanlıno	Blaney							,1				
Signature:						Annroyadi	y Environmental S	Specialist:	\mathcal{A}	11		_	
Printed Nam	e: Karolina	Blaney				Approved		pecialist.	<u> [[] </u>	100	<u></u>		
Title: Enviro	nmental Sp	pecialist				Approval I	Date: 91816	e Ex	piration	Date: N	<u> </u>		
F-mail Adde	ess Karoli	na.blaney@w	nvenerov.	rom		Conditions	of Annroyal						
E-man Addr	Loo. Kaiuli	iia.viaiiey@W	pachergy.	LOIII	-		of Approval: ation per O.C.[d 🔲		
Date: 9/7/2016 Phone: 970-589-0743 SUBMIT REMEDIATION PROPO					OPOSAL NO								
* Attach Addi	tional She	ets If Necess	sary			LATER	гнан: <i>[D] (</i>	AIIL			RP	-386	7

District I
1625 N. French Dr., Hobbs, NM 88240
District II
811 S. First St., Artesia, NM 88210
District III
1000 Rio Brazos Road, Aztec, NM 87410
District IV
1220 S. St. Francis Dr., Santa Fe, NM 87505

State of New Mexico Energy Minerals and Natural Resources Department

Oil Conservation Division 1220 South St. Francis Dr. Santa Fe, NM 87505 Form C-141 Revised August 24, 2018 Submit to appropriate OCD District office

Incident ID:	nAB1625254125
District RP:	
Facility ID	
Application ID	

Release Notification

			Res	ponsi	ible Party			
Responsible	Responsible Party: WPX Energy Permian, LLC				OGRID: 24	6289		
Contact Name: Jim Raley					Contact Tel	ephone: 575-689-7597		
Contact ema	il: jim.raley(@dvn.com			Incident # (assigned by OCD): nAB1625254125		
Contact mailing address: 5315 Buena Vista Dr., Carlsbad, NM, 88220								
			Location	n of R	Release So	urce		
Latitude 32	.30961139				Longitude	104.2924387		
			(NAD 83 in d	lecimal de	egrees to 5 decim	al places)		
Site Name: S	aragossa 16	State 2			Site Type: V	e: Well Pad		
Date Release	Discovered	: 8/23/2016			API# (if apple	icable): 30-015-31584		
Unit Letter	Section	Township	Range		Count	у		
A	16	23S	23E	Eddy	7			
			ribal ☐ Private (Nature an	nd Vo	lume of R	Release ustification for the volumes provided below)		
Crude Oi		Volume Releas		on carcara	arons of specific j	Volume Recovered (bbls):0 Bbls		
N Produced	l Water	Volume Releas	ed (bbls): 20 Bbls	3		Volume Recovered (bbls):0 Bbls		
		1	ation of dissolved at >10,000 mg/l?	chloride	e in the	Yes No		
Condensa	ate		ed (bbls): 61 Bbls	3		Volume Recovered (bbls)		
Natural C	Gas	Volume Releas	ed (Mcf)			Volume Recovered (Mcf)		
Other (describe) Volume/Weight Released (provide units)	Volume/Weight Recovered (provide units)				
Cause of Rel	lease:				l			
			followed by a fire. ninimal impact to			l lost is 81 bbls (61 bbls of condensate and 20 bbls of		
	$bbl\ estimate = \frac{saturated\ soil\ volume(ft^3)}{4.21(\frac{ft^3}{bbl\ equivalent})} * estimated\ soil\ porosity\ (\%) + recovered$							

Received by OCD: 1/17/2023 4:28:38 PM Form C-141 State of New Mexico Page 2 Oil Conservation Division

	Page 4 of	54
Incident ID:	nAB1625254125	
District RP:		
Facility ID		
Application ID		

Was this a major	If YES, for what reason(s) does the respon	asible party consider this a major release?			
release as defined by	The source of the release was greater than	• •			
19.15.29.7(A) NMAC?					
Yes No					
-	•	om? When and by what means (phone, email, etc)?			
_		ael Bratcher, and EMNRD Amber Groves via email			
by Karolina Blaney on Se	ptermber 7, 2016.				
	Initial R	esponse			
The responsible	party must undertake the following actions immediate	ly unless they could create a safety hazard that would result in injury			
The source of the rele	ease has been stopped.				
	as been secured to protect human health and	the environment.			
Released materials ha	ave been contained via the use of berms or c	likes, absorbent pads, or other containment devices.			
All free liquids and re	ecoverable materials have been removed an	d managed appropriately.			
If all the actions described	d above have <u>not</u> been undertaken, explain v	vhv.			
Truit the detions described	a doo'e have <u>nov</u> even under unten, explain	,.			
Per 19.15.29.8 B. (4) NM	IAC the responsible party may commence i	emediation immediately after discovery of a release. If remediation			
has begun, please attach	a narrative of actions to date. If remedial	efforts have been successfully completed or if the release occurred			
within a lined containment area (see 19.15.29.11(A)(5)(a) NMAC), please attach all information needed for closure evaluation.					
		best of my knowledge and understand that pursuant to OCD rules and			
1	• •	fications and perform corrective actions for releases which may endanger			
		OCD does not relieve the operator of liability should their operations have at to groundwater, surface water, human health or the environment. In			
addition, OCD acceptance o		responsibility for compliance with any other federal, state, or local laws			
and/or regulations.					
Printed Name: Jim Raley	<i>y</i>	Title: Environmental Professional			
100					
Signature: Im Rily		Date:			
	om	Telephone: <u>575-689-7597</u>			
<u> </u>					
OCD Only					
Received by:		Date:			

Received by OCD: 1/17/2023 4:28:38 PM
Form C-141 State of New Mexico
Page 3 Oil Conservation Division

	Page 5 of 3	54
Incident ID:	nAB1625254125	
District RP:		
Facility ID		
Application ID		

Site Assessment/Characterization

This information must be provided to the appropriate district office no later than 90 days after the release discovery date.

What is the shallowest depth to groundwater beneath the area affected by the release?	<u>>100</u> (ft bgs)
Did this release impact groundwater or surface water?	☐ Yes ☑ No
Are the lateral extents of the release within 300 feet of a continuously flowing watercourse or any other significant watercourse?	☐ Yes ☑ No
Are the lateral extents of the release within 200 feet of any lakebed, sinkhole, or playa lake (measured from the ordinary high-water mark)?	☐ Yes ☑ No
Are the lateral extents of the release within 300 feet of an occupied permanent residence, school, hospital, institution, or church?	☐ Yes ☑ No
Are the lateral extents of the release within 500 horizontal feet of a spring or a private domestic fresh water well used by less than five households for domestic or stock watering purposes?	☐ Yes ☑ No
Are the lateral extents of the release within 1000 feet of any other fresh water well or spring?	☐ Yes ☑ No
Are the lateral extents of the release within incorporated municipal boundaries or within a defined municipal fresh water well field?	☐ Yes ☑ No
Are the lateral extents of the release within 300 feet of a wetland?	☐ Yes ☑ No
Are the lateral extents of the release overlying a subsurface mine?	☐ Yes ☑ No
Are the lateral extents of the release overlying an unstable area such as karst geology?	☐ Yes ☑ No
Are the lateral extents of the release within a 100-year floodplain?	☐ Yes ☒ No
Did the release impact areas not on an exploration, development, production, or storage site?	☐ Yes ☑ No

Attach a comprehensive report (electronic submittals in .pdf format are preferred) demonstrating the lateral and vertical extents of soil contamination associated with the release have been determined. Refer to 19.15.29.11 NMAC for specifics.

<u>Ch</u>	naracterization Report Checklist: Each of the following items must be included in the report.
	Scaled site map showing impacted area, surface features, subsurface features, delineation points, and monitoring wells.
	Field data
	Data table of soil contaminant concentration data
	Depth to water determination
	Determination of water sources and significant watercourses within ½-mile of the lateral extents of the release
	Boring or excavation logs
	Photographs including date and GIS information
	Topographic/Aerial maps

If the site characterization report does not include completed efforts at remediation of the release, the report must include a proposed remediation plan. That plan must include the estimated volume of material to be remediated, the proposed remediation technique, proposed sampling plan and methods, anticipated timelines for beginning and completing the remediation. The closure criteria for a release are contained in Table 1 of 19.15.29.12 NMAC, however, use of the table is modified by site- and release-specific parameters.

Received by OCD: 1/17/2023 4:28:38 PM Form C-141 State of New Mexico Page 4 Oil Conservation Division

	Page 6 of 54
Incident ID:	nAB1625254125
District RP:	
Facility ID	
Application ID	

I hereby certify that the information given above is true and complete to the best of my knowledge and understand that pursuant to OCD rules and regulations all operators are required to report and/or file certain release notifications and perform corrective actions for releases which may endanger public health or the environment. The acceptance of a C-141 report by the OCD does not relieve the operator of liability should their operations have failed to adequately investigate and remediate contamination that pose a threat to groundwater, surface water, human health or the environment. In addition, OCD acceptance of a C-141 report does not relieve the operator of responsibility for compliance with any other federal, state, or local laws and/or regulations.				
Printed Name: _Jim Raley	Title: Environmental Professional			
Signature:	Date:			
email: jim.raley@dvn.com	Telephone: <u>575-689-7597</u>			
OCD Only				
Received by: Jocelyn Harimon	Date: 01/17/2023			

Received by OCD: 1/17/2023 4:28:38 PM Form C-141 State of New Mexico Page 6 Oil Conservation Division

Incident ID: nAB1625254125

District RP:
Facility ID
Application ID

Closure

The responsible party must attach information demonstrating they have complied with all applicable closure requirements and any conditions or directives of the OCD. This demonstration should be in the form of a comprehensive report (electronic submittals in .pdf format are preferred) including a scaled site map, sampling diagrams, relevant field notes, photographs of any excavation prior to backfilling, laboratory data including chain of custody documents of final sampling, and a narrative of the remedial activities. Refer to 19.15.29.12 NMAC.

Closure Report Attachment Checklist: Each of the following it	tems must be included in the closure report.			
★ A scaled site and sampling diagram as described in 19.15.29.11 NMAC				
Photographs of the remediated site prior to backfill or photos must be notified 2 days prior to liner inspection)	of the liner integrity if applicable (Note: appropriate OCD District office			
☐ Laboratory analyses of final sampling (Note: appropriate ODC	C District office must be notified 2 days prior to final sampling)			
Description of remediation activities				
and regulations all operators are required to report and/or file certain may endanger public health or the environment. The acceptance of should their operations have failed to adequately investigate and remains an health or the environment. In addition, OCD acceptance of	ntions. The responsible party acknowledges they must substantially nditions that existed prior to the release or their final land use in DCD when reclamation and re-vegetation are complete. Title: Environmental Professional			
email: jim.raley@dvn.com	Telephone: <u>575-689-7597</u>			
OCD Only				
Received by:	Date:01/17/2023			
	of liability should their operations have failed to adequately investigate and water, human health, or the environment nor does not relieve the responsible or regulations.			
Closure Approved by:	Date:			
Printed Name:	Title:			



CLOSURE REQUEST REPORT

Site Location:

Saragossa 16 State 2 Eddy County, New Mexico Incident Number nAB1625254125

January 17, 2023 Ensolum Project No. 03A1987017

Prepared for:

WPX Energy Permian, LLC 5315 Buena Vista Dr. Carlsbad, NM 88220 Attention: Jim Raley

Prepared by:

Yoseph S. Hernandez Senior Geologist Ashley Ager, M.S., P.G.

Principal

TABLE OF CONTENTS

1.0	INTR	ODL	JCTION	1
	1.1	Site	Description & Background	1
	1.2	Site	Characterization	.1-2
2.0	SOIL	. SAI	MPLING	2
	2.1	Deli	neation Activities	2
3.0	SOIL	. SAI	MPLING RESULTS	.2-3
4.0	CLO	SUR	E REQUEST	3
			LIST OF APPENDICES	
Appe	endix	A:	Figure 1: Site Map	
			Figure 2: Delineation Soil Sample Locations	
Appe	endix	B:	Well Record & Groundwater Measurement Form	
Appendix C: Photographic Log				
Appe	endix	D:	Lithologic Soil Sampling Logs	
Appe	endix	E:	Tables	
Appe	endix	F:	Laboratory Analytical Reports & Chain-of-Custody Documentation	

Appendix G: Email Correspondence and Sampling Notifications

Page 1

1.0 INTRODUCTION

Ensolum, LLC (Ensolum) has prepared this Closure Request Report (CRR) to document corrective actions and follow up soil sampling activities performed by WPX Energy Permian, LLC (WPX) at the Saragossa 16 State 2 (hereinafter referred to as the "Site") in Unit A, Section 16, Township 23 South, Range 23 East, in Eddy County, New Mexico (**Figure 1** in **Appendix A**). The corrective actions have been completed in accordance with New Mexico Oil and Conservation Division (NMOCD) regulatory requirements and guidelines.

WPX respectfully submits this CRR, which summarizes initial response activities and soil sampling activities for a reportable release of produced water and condensate, then provides field verification of a nearby United States Geological Survey (USGS) well and updated depth to groundwater data for a water well within ½ mile of the Site identified in the New Mexico Office of the State Engineer (NMOSE) database.

1.1 Site Description & Background

The Site is located within Eddy County, New Mexico (32.309611° N, 104.292438° W) and is associated with oil and gas exploration and production operations on State Land (**Figure 1** in **Appendix A**).

On August 23, 2016, lightning struck the facility tank battery, causing a fire and resulting in the release of approximately 20 barrels (bbls) of produced water and 61 bbls condensate within the earthen tank battery containment. The condensate burned off, and no fluids were recovered. The release was a mapped via Global Positioning System (GPS) by WPX and is shown on (**Figure 2** in **Appendix A**). Currently, the tank battery has been rebuilt and relocated northeast of its original location. Ensolum was retained to confirm impacted soil was removed during response and relocation activities.

WPX reported the release to the NMOCD immediately after the discovery via email on August 24, 2016 and with a subsquent Corrective Action Form C-141 (Form C-141) on September 7, 2016. The release was assigned Incident Number nAB1625254125. An updated Form C-141 (current revision August 24, 2018) is provided in this CRR.

1.2 Site Characterization

Ensolum characterized the Site to determine applicability of Table 1, Closure Criteria for Soils Impacted by a Release, from Title 19, Chapter 15, Part 29, Section 12 (19.15.29.12) of the New Mexico Administrative Code (NMAC). Results from the characterization desktop review are presented on page 3 of the Form C-141, Site Assessment/Characterization. Potential site receptors are identified on **Figure 1** in **Appendix A**.

Based on the initial desktop review, it appeared that the closest water well with groundwater data was USGS water well 321826104173801, located 0.17 miles southwest of the Site. The USGS well was presumed to be located on private mining land operated by United Materials, LLP. (United). Ensolum coordinated a field verification visit with United to verify the location of the well. No well was identified during the investigation, which included a visual survey of a 500-foot radius of the documented latitude and longitude. United was unaware of the presence of a well in the area. Therefore, the next closest water well was used to estimate groundwater depth at the Site.

The next closest water well is NMOSE-permitted well C-02395, located approximately 0.32 miles southwest of the Site. Due to the age the last measurement of the well (greater than 25 years old), Ensolum coordinated a visit with the well owner, Justin D. Wilson, on August 15, 2022, to measure groundwater depth. Ensolum advanced a decontamined water level meter, which



Incident Number nAB1625254125

utlimately reached the maximum length of 200 feet without detecting water. Groundwater at the Site was confirmed to be greater than 100 feet below ground surface (bgs). The well record and the current Groundwater Measurement Form is provided in **Appendix B.** Photographic documentation during the water well verification and measurement activities is included in **Appendix C**.

The closest surface water or significant watercourse to the Site is a dry streambed, located approximately 5,683 feet west of the Site. The Site is greater than 300 feet from any occupied residence, school, hospital, institution, church, or wetland and, with the absence of the USGS well, greater than 1,000 feet to a freshwater well or spring. The Site is not within a 100-year floodplain. This Site is located in a medium potential karst area.

Based on the results of the Site Characterization and recently measurement of NMOSE well C-02395, the following NMOCD Table 1 Closure Criteria (Closure Criteria) applied:

- Benzene: 10 milligrams per kilogram (mg/kg)
- Benzene, toluene, ethylbenzene, and total xylenes (BTEX): 50 mg/kg
- Total Petroleum Hydrocarbon (TPH)-gasoline range organics (GRO) and TPH-diesel range organics (DRO): 1,000 mg/kg
- Total Petroleum Hydrocarbon (TPH): 2,500 mg/kg
- Chloride: 20,000 mg/kg

2.0 SOIL SAMPLING ACTIVITIES

2.1 Delineation Activities

Between August 30, 2022 and September 7, 2022, site assessment and delineation activities were conducted by Ensolum to characterize the subject release by verifying the presence or absence of impacted soil. Delineation soil samples were collected in boreholes advanced via hand auger (samples designated BH) within the accessible portions of the release footprint. Delineation activites were directed by field sceening soil for volatile organic compounds (VOCs) utilizing a calibrated photoionization detector (PID) and chloride using Hach® chloride QuanTab® test strips. A total of two soil samples were collected from each delineation soil sample location (BH01 and BH02): the sample with the highest observed field screening (0.5-foot bgs) and the greatest depth (1-foot bgs). The location of the delineation soil samples are shown in **Figure 2** in **Appendix A**. Field screening results and observations for each delineation soil sample were recorded on lithologic soil sampling logs (**Appendix D**). Photographic documentation during delineation activities is included in **Appendix C**.

The soil samples were placed directly into a pre-cleaned glass jars, labeled with the location, date, time, sampler name, method of analysis, and immediately placed on ice. The soil samples were transported at or below 6 degrees Celsius (°C), under strict chain-of-custody procedures, to Eurofins LLC (Eurofins) in Carlsbad, New Mexico, for analysis of constituents of concern (COCs): BTEX following United States Environmental Protection Agency (EPA) Method 8021B; TPH following EPA Method 8015M/D; and chloride following EPA Method 300.0.

3.0 SOIL SAMPLING RESULTS

Laboratory analytical results for delineation soil samples BH01 and BH02 indicated COCs were below the applicable Closure Criteria for the Site and delineated to the most stringent Table 1 Closure Criteria. Laboratory analytical results are summarized on **Table 1** in **Appendix E**. The executed chain-of-custody forms and laboratory analytical reports are provided in **Appendix F**.



Appendix G provides correspondence email notification receipts associated with the subject release.

4.0 CLOSURE REQUEST

Incident Number nAB1625254125

The primary objectives of Ensolum's scope of services were to conduct site assessment and delineation soil sampling activities in order to confirm the presence or absence of impacted soil in accordance with the applicable NMOCD regulatory guidelines. Based on the results documented in this report, the following findings and conclusions regarding the release are presented:

- Initial efforts performed by WPX included rebuilding and relocating the tank battery northeast of its original location. Ensolum was retained to confirm residual soils accessible from the release event were removed during response and relocation activities. Laboratory analytical results for delineation soil samples collected from the former tank battery earthen containment indicated COCs were within the applicable Closure Criteria for the Site based on a confirmed depth to groundwater greater than 100 feet bgs and that impacted soil associated with the release event was successfully addressed; and
- The delineation samples also meet the reclamation requirement for chloride and TPH concentrations in the top four feet of the subsurface.

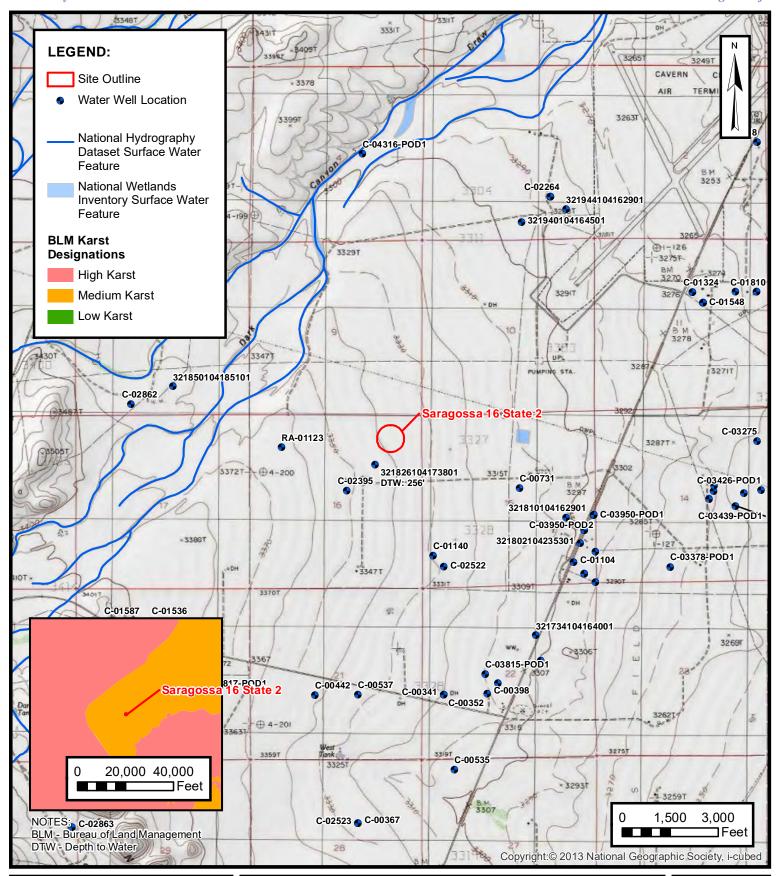
Based on the conclusions presented, WPX believes the remediation activities described above have met the requirements set forth in NMAC 19.15.29.13 to be protective of human health, the environment, and groundwater. As such, WPX respectfully requests No Further Action of Incident Number nAB1625254125.





APPENDIX A

Figures





SITE MAP

WPX ENERGY PERMIAN, LLC SARAGOSSA 16 STATE 2 Unit A Sec 16 T23S R23E

Eddy County, New Mexico

FIGURE





DELINEATION SOIL SAMPLE LOCATIONS

WPX ENERGY PERMIAN, LLC SARAGOSSA 16 STATE 2 Unit A Sec 21 T26S R30E Eddy County, New Mexico **FIGURE**

2



APPENDIX B

Well Record

Client: Devon Energy Project Name: Saragossa 16 Project Location: Water Well Project Manager: Joseph Her	State 2 Permit# C-02395)	-			G	ROUNDW	ATER SA	MPLING F	ORM		Page 1
Date Completed: 8/15/2022 Total Depth of Monitor Well: Unit Screen Interval: Unknown Sample Tubing Intake Depth: Note Geologist: Gilbert Moreno			Project #: 03 Type of Water Date Calibrate	Advanced	NA water level	indicator to u	maximum le r depth in ex	ength of 200 kisting well.	' without de Land owner	tecting water	r. Decontaminated water level indicator meter ccess to the water well.
Monitor Mell Dearing Mell Deari	GW Depth (static)	After Purge	Time (minutes)	Purge Rate	Temp.	pH (unitless)	DO (mg/L)	ORP (mV)	Cond. (mS/cm)	GW Depth (feet)	Comments:
			NR NR	NR	NR	NR	NR	NR	NR	>200'	NR = Not Recorded ENSOLUM



New Mexico Office of the State Engineer

Water Right Summary

get image list

WR File Number: C 02395 Subbasin: C Cross Reference: -

Primary Purpose: STK 72-12-1 LIVESTOCK WATERING

Primary Status: PMT PERMIT

Total Acres: Subfile: - Header: -

Total Diversion: 3 Cause/Case: -

Owner: JUSTIN D WILSON

Documents on File

				Sta	atus		From/			
	Trn#	Doc	File/Act	1	2	Transaction Desc.	To	Acres	Diversion	Consumptive
get images		COWNF	2021-11-03	CHG	PRC	C 02395	T		0	
get images		72121 2	018-04-17	PMT	APR	C 02395	T		3	
get images	623604	COWNF	2018-03-26	CHG	PRC	C 02395	T		0	
get images	465653	72121 1	997-09-16	EXP	EXP	C 02395	T		3	
get images	465651	72121 1	997-05-15	EXP	EXP	C 02395	T		3	

Current Points of Diversion

(NAD83 UTM in meters)

POD Number	Well Tag	Source	64	Q16	5Q4	Sec	Tws Rng	X	Y	Other Location Desc
C 02395	NA		3	3	2	16	23S 26E	566160	3574477	GRAZING LEASE
										#GO-1684

o

The data is furnished by the NMOSE/ISC and is accepted by the recipient with the expressed understanding that the OSE/ISC make no warranties, expressed or implied, concerning the accuracy, completeness, reliability, usability, or suitability for any particular purpose of the data.

1/5/23 2:58 PM WATER RIGHT SUMMARY



APPENDIX C

Photographic Log



Photographic Log

WPX Energy Permian, LLC Saragossa 16 State 2 Incident Number: nAB1625254125





Photograph: 1 Description: Release point.

View: Northeast

Photograph: 2 Date: 9/14/2016 Description: Release area following tank battery relocation.

View: South





Photograph: 3

Description: Site Assessment

View: South

Photograph: 4

Date: 7/29/2022

Description: USGS water well verification.

View: Southeast

Date: 8/30/2022



Photographic Log

WPX Energy Permian, LLC Saragossa 16 State 2 Incident Number: nAB1625254125





Photograph: 5 Date: 8/15/2022

Description: Depth to water measurement.

View: Northeast

Photograph: 6 Date: 9/7/2022


Description: Site during delineation activities


View: East



APPENDIX D

Lithologic Soil Sampling Logs







APPENDIX E

Tables



TABLE 1 SOIL SAMPLE ANALYTICAL RESULTS WPX Energy Permian, LLC - Saragossa 16 State 2 Eddy County, New Mexico

Ensolum Project No. 03A1987017

Sample I.D.	Sample Date	Sample Depth (feet bgs)	Benzene (mg/kg)	Total BTEX (mg/kg)	TPH GRO (mg/kg)	TPH DRO (mg/kg)	TPH ORO (mg/kg)	GRO+DRO (mg/kg)	Total TPH (mg/kg)	Chloride (mg/kg)
NMOCD Table 1 (Closure Criteria	(NMAC 19.15.29)	10	50	NE	NE	NE	1,000	2,500	20,000
	Delineation Soil Sample Analytical Results									
BH01	09/07/2022	0.5	<0.00199	<0.00398	<49.9	<49.9	<49.9	<49.9	<49.9	32.0
BH01	09/07/2022	1	<0.00198	<0.00396	<49.8	<49.8	<49.8	<49.8	<49.8	433
BH02	09/07/2022	0.5	<0.00200	<0.00399	<50.0	<50.0	<50.0	<50.0	<50.0	22.3
BH02	09/07/2022	1	<0.00201	<0.00402	<49.8	<49.8	<49.8	<49.8	<49.8	21.6
						l.	l.		l.	

Notes

bgs: below ground surface

mg/kg: milligrams per kilogram

NMOCD: New Mexico Oil Conservation Division

BTEX: Benzene, Toluene, Ethylbenzene, and Xylenes

GRO: Gasoline Range Organics

DRO: Diesel Range Organics

ORO: Oil Range Organics

TPH: Total Petroleum Hydrocarbon

Concentrations in **bold** exceed the NMOCD Table 1 Closure Criteria and/or Reclamation

Standard for Soils Impacted by a Release

Ensolum 1 of 1



APPENDIX F

Laboratory Analytical Reports & Chain-of-Custody Documentation

Environment Testing America

ANALYTICAL REPORT

Eurofins Carlsbad 1089 N Canal St. Carlsbad, NM 88220 Tel: (575)988-3199

Laboratory Job ID: 890-2894-1

Laboratory Sample Delivery Group: 03A1987017

Client Project/Site: Saragossa 16 State 2

For:

Ensolum 705 W. Wadley Suite 210 Midland, Texas 79701

Attn: Devon Team

JURAMER

Authorized for release by: 9/21/2022 1:49:35 PM

Jessica Kramer, Project Manager (432)704-5440

Jessica.Kramer@et.eurofinsus.com

Review your project results through

..... LINKS

Have a Question?

EOL



Visit us at:

www.eurofinsus.com/Env
Released to Imaging: 5/16/2023 11:27:59 AM

Results relate only to the items tested and the sample(s) as received by the laboratory.

This report has been electronically signed and authorized by the signatory. Electronic signature is intended to be the legally binding equivalent of a traditionally handwritten

1

_

3

5

6

R

9

1 1

12

TG

Client: Ensolum
Project/Site: Saragossa 16 State 2
Laboratory Job ID: 890-2894-1
SDG: 03A1987017

Table of Contents

Cover Page	1
Table of Contents	2
Definitions/Glossary	3
Case Narrative	4
Client Sample Results	5
Surrogate Summary	9
QC Sample Results	10
QC Association Summary	15
Lab Chronicle	17
Certification Summary	19
Method Summary	20
Sample Summary	21
Chain of Custody	22
Receipt Chacklists	23

Definitions/Glossary

Job ID: 890-2894-1 Client: Ensolum Project/Site: Saragossa 16 State 2

SDG: 03A1987017

Qualifiers

GC	VOA
Qual	lifier

s, high biased.
t

F1 MS and/or MSD recovery exceeds control limits.

Qualifier Description

F2 MS/MSD RPD exceeds control limits S1-Surrogate recovery exceeds control limits, low biased.

S1+ Surrogate recovery exceeds control limits, high biased. Indicates the analyte was analyzed for but not detected. U

GC Semi VOA

Qualifier **Qualifier Description**

S1+ Surrogate recovery exceeds control limits, high biased. Indicates the analyte was analyzed for but not detected.

HPLC/IC

Qualifier **Qualifier Description**

Indicates the analyte was analyzed for but not detected.

Glossary

Abbreviation	These commonly used abbreviations may or may not be present in this report.

Listed under the "D" column to designate that the result is reported on a dry weight basis

%R Percent Recovery Contains Free Liquid CFL CFU Colony Forming Unit CNF Contains No Free Liquid

DER Duplicate Error Ratio (normalized absolute difference)

Dil Fac **Dilution Factor**

DL Detection Limit (DoD/DOE)

DL. RA. RE. IN Indicates a Dilution, Re-analysis, Re-extraction, or additional Initial metals/anion analysis of the sample

DLC Decision Level Concentration (Radiochemistry)

Estimated Detection Limit (Dioxin) **EDL** LOD Limit of Detection (DoD/DOE) LOQ Limit of Quantitation (DoD/DOE)

EPA recommended "Maximum Contaminant Level" MCL Minimum Detectable Activity (Radiochemistry) MDA MDC Minimum Detectable Concentration (Radiochemistry)

MDL Method Detection Limit MI Minimum Level (Dioxin) MPN Most Probable Number MQL Method Quantitation Limit

NC Not Calculated

ND Not Detected at the reporting limit (or MDL or EDL if shown)

NEG Negative / Absent POS Positive / Present

Practical Quantitation Limit **PQL**

PRES Presumptive **Quality Control** QC

RER Relative Error Ratio (Radiochemistry)

Reporting Limit or Requested Limit (Radiochemistry) RL

RPD Relative Percent Difference, a measure of the relative difference between two points

TEF Toxicity Equivalent Factor (Dioxin) **TEQ** Toxicity Equivalent Quotient (Dioxin)

TNTC Too Numerous To Count

Eurofins Carlsbad

Case Narrative

Client: Ensolum

Project/Site: Saragossa 16 State 2

Job ID: 890-2894-1 SDG: 03A1987017

_ =

Job ID: 890-2894-1

Laboratory: Eurofins Carlsbad

Narrative

Job Narrative 890-2894-1

Receipt

The samples were received on 9/8/2022 8:15 AM. Unless otherwise noted below, the samples arrived in good condition, and, where required, properly preserved and on ice. The temperature of the cooler at receipt time was 6.0°C

Receipt Exceptions

The following samples were received at the laboratory outside the required temperature criteria: BH01 (890-2894-1), BH01 (890-2894-2), BH02 (890-2894-3) and BH02 (890-2894-4). This does not meet regulatory requirements. The client was contacted regarding this issue, and the laboratory was instructed to <CHOOSE_ONE> proceed with/cancel analysis. 890-2894

Temp Blank 6.2 c/ 6.0 c client says they were in hte fridge overnight and was taken out this am- would like to proceed with processing.

GC VOA

Method 8021B: The LCS was biased high for o-xylene. Since the method requires either an acceptable LCS or LCSD, the data was qualified and reported. (LCSD 880-34678/2-A)

Method 8021B: The matrix spike / matrix spike duplicate (MS/MSD) recoveries for preparation batch 880-34678 and analytical batch 880-34891 were outside control limits. Sample matrix interference and/or non-homogeneity are suspected because the associated laboratory control sample (LCS) recovery was within acceptance limits.

Method 8021B: Surrogate recovery for the following samples were outside control limits: BH02 (890-2894-3), (LCSD 880-34678/2-A), (890-2892-A-1-G MS) and (890-2892-A-1-H MSD). Evidence of matrix interferences is not obvious.

No additional analytical or quality issues were noted, other than those described above or in the Definitions/ Glossary page.

GC Semi VOA

Method 8015MOD_NM: Surrogate recovery for the following samples were outside control limits: (LCS 880-34144/2-A) and (LCSD 880-34144/3-A). Evidence of matrix interferences is not obvious.

No additional analytical or quality issues were noted, other than those described above or in the Definitions/ Glossary page.

HPLC/IC

No additional analytical or quality issues were noted, other than those described above or in the Definitions/ Glossary page.

7

10

4.0

13

14

Client Sample Results

Client: Ensolum Job ID: 890-2894-1
Project/Site: Saragossa 16 State 2 SDG: 03A1987017

Client Sample ID: BH01 Lab Sample ID: 890-2894-1

Date Collected: 09/07/22 13:00 Matrix: Solid
Date Received: 09/08/22 08:15

Sample Depth: 0.5

Analyte	Result	Qualifier	RL	MDL	Unit	D	Prepared	Analyzed	Dil Fa
Benzene	<0.00199	U	0.00199		mg/Kg		09/16/22 13:28	09/20/22 22:22	
Toluene	<0.00199	U	0.00199		mg/Kg		09/16/22 13:28	09/20/22 22:22	
Ethylbenzene	<0.00199	U	0.00199		mg/Kg		09/16/22 13:28	09/20/22 22:22	
m-Xylene & p-Xylene	<0.00398	U	0.00398		mg/Kg		09/16/22 13:28	09/20/22 22:22	
o-Xylene	<0.00199	U *+	0.00199		mg/Kg		09/16/22 13:28	09/20/22 22:22	
Xylenes, Total	<0.00398	U	0.00398		mg/Kg		09/16/22 13:28	09/20/22 22:22	
Surrogate	%Recovery	Qualifier	Limits				Prepared	Analyzed	Dil Fa
4-Bromofluorobenzene (Surr)	115		70 - 130				09/16/22 13:28	09/20/22 22:22	
1,4-Difluorobenzene (Surr)	85		70 - 130				09/16/22 13:28	09/20/22 22:22	
Method: Total BTEX - Total BTEX	(Calculation								
Analyte	Result	Qualifier	RL	MDL	Unit	D	Prepared	Analyzed	Dil Fa
Total BTEX	<0.00398	U	0.00398		mg/Kg			09/21/22 09:38	
	<49.9		49.9		mg/Kg	=		09/12/22 11:26	
Analyte Total TPH		Qualifier U	49.9	MDL		D	Prepared	Analyzed 09/12/22 11:26	Dil Fa
Method: 8015B NM - Diesel Rang	ge Organics (D	RO) (GC)							
Analyte	Result	Qualifier	RL	MDL	Unit	D	Prepared	Analyzed	Dil Fa
Gasoline Range Organics (GRO)-C6-C10	<49.9	U	49.9		mg/Kg		09/10/22 08:45	09/10/22 11:10	
Diesel Range Organics (Over	<49.9	U	49.9		mg/Kg		09/10/22 08:45	09/10/22 11:10	
C10-C28)									
,	<49.9	U	49.9		mg/Kg		09/10/22 08:45	09/10/22 11:10	
Oll Range Organics (Over C28-C36)	<49.9 %Recovery		49.9		mg/Kg		09/10/22 08:45 Prepared	09/10/22 11:10 Analyzed	
Oll Range Organics (Over C28-C36) Surrogate					mg/Kg				Dil Fa
Oll Range Organics (Over C28-C36) Surrogate 1-Chlorooctane	%Recovery		Limits		mg/Kg		Prepared	Analyzed	Dil Fa
C10-C28) OII Range Organics (Over C28-C36) Surrogate 1-Chlorooctane o-Terphenyl Method: 300.0 - Anions, Ion Chro		Qualifier	Limits 70 - 130		mg/Kg		Prepared 09/10/22 08:45	Analyzed 09/10/22 11:10	Dil Fa
Oll Range Organics (Over C28-C36) Surrogate 1-Chlorooctane o-Terphenyl	%Recovery 78 86 pmatography -	Qualifier	Limits 70 - 130	MDL		D	Prepared 09/10/22 08:45	Analyzed 09/10/22 11:10	Dil Fa

Client Sample ID: BH01 Lab Sample ID: 890-2894-2

Date Collected: 09/07/22 13:10 Date Received: 09/08/22 08:15

Date Received. 05/00/22 00.1

Sample Depth: 1

Analyte	Result	Qualifier	RL	MDL	Unit	D	Prepared	Analyzed	Dil Fac
Benzene	<0.00198	U	0.00198		mg/Kg		09/16/22 13:28	09/20/22 22:42	1
Toluene	<0.00198	U	0.00198		mg/Kg		09/16/22 13:28	09/20/22 22:42	1
Ethylbenzene	<0.00198	U	0.00198		mg/Kg		09/16/22 13:28	09/20/22 22:42	1
m-Xylene & p-Xylene	<0.00396	U	0.00396		mg/Kg		09/16/22 13:28	09/20/22 22:42	1
o-Xylene	<0.00198	U *+	0.00198		mg/Kg		09/16/22 13:28	09/20/22 22:42	1
Xylenes, Total	<0.00396	U	0.00396		mg/Kg		09/16/22 13:28	09/20/22 22:42	1
Surrogate	%Recovery	Qualifier	Limits				Prepared	Analyzed	Dil Fac
4-Bromofluorobenzene (Surr)			70 - 130				09/16/22 13:28	09/20/22 22:42	1

Eurofins Carlsbad

Matrix: Solid

4

6

Q

10

12

13

/24/2022

Client: Ensolum Job ID: 890-2894-1 Project/Site: Saragossa 16 State 2 SDG: 03A1987017

Client Sample ID: BH01 Lab Sample ID: 890-2894-2

Date Collected: 09/07/22 13:10 Matrix: Solid Date Received: 09/08/22 08:15

Sample Depth: 1

Method: 8021B - Volatile Organic	Compounds (GC) (Continued)

	Surrogate	%Recovery	Qualifier	Limits	Prepa	ared	Analyzed	Dil Fac
Į	1,4-Difluorobenzene (Surr)	83		70 - 130	09/16/22	2 13:28	09/20/22 22:42	1

Analyte	Result	Qualifier	RL	MDL	Unit	D)	Prepared	Analyzed	Dil Fac
Total BTEX	<0.00396	U	0.00396		mg/Kg			_	09/21/22 09:38	1

Analyte	Result	Qualifier	RL	MDL Unit	D	Prepared	Analyzed	Dil Fac
Total TPH	<49.8	U	49.8	mg/Kg			09/12/22 11:26	1

Analyte	Result	Qualifier	RL	MDL	Unit	D	Prepared	Analyzed	Dil Fac
Gasoline Range Organics	<49.8	U	49.8		mg/Kg		09/10/22 08:45	09/10/22 12:15	1
(GRO)-C6-C10									
Diesel Range Organics (Over	<49.8	U	49.8		mg/Kg		09/10/22 08:45	09/10/22 12:15	1
C10-C28)									
Oll Range Organics (Over C28-C36)	<49.8	U	49.8		mg/Kg		09/10/22 08:45	09/10/22 12:15	1
Surrogate	%Recovery	Qualifier	Limits				Prepared	Analyzed	Dil Fac

Garrogate	miccovery	Quanner	Lillies		
1-Chlorooctane	79		70 - 130	-	09/1
o-Terphenyl	87		70 - 130		09/1

1-Chlorooctane	79	70 - 130	09/10/22 08:45	09/10/22 12:15	1
o-Terphenyl	87	70 - 130	09/10/22 08:45	09/10/22 12:15	1

Method: 300.0 - Anions, Ion Chromatography - Soluble

Analyte	Result Qualifier	RL	MDL Unit	D	Prepared	Analyzed	Dil Fac
Chloride	433	5.04	mg/Kg		_	09/13/22 14:09	1

Client Sample ID: BH02 Lab Sample ID: 890-2894-3 **Matrix: Solid**

Date Collected: 09/07/22 13:20 Date Received: 09/08/22 08:15

Sample Depth: 0.5

Method: 8021B - Volatile Organic Compounds (GC)

motification could be sufficient to	, , , , , , , , , , , , , , , , , , , ,	()							
Analyte	Result	Qualifier	RL	MDL	Unit	D	Prepared	Analyzed	Dil Fac
Benzene	<0.00200	U	0.00200		mg/Kg		09/16/22 13:28	09/20/22 23:03	1
Toluene	<0.00200	U	0.00200		mg/Kg		09/16/22 13:28	09/20/22 23:03	1
Ethylbenzene	<0.00200	U	0.00200		mg/Kg		09/16/22 13:28	09/20/22 23:03	1
m-Xylene & p-Xylene	<0.00399	U	0.00399		mg/Kg		09/16/22 13:28	09/20/22 23:03	1
o-Xylene	<0.00200	U *+	0.00200		mg/Kg		09/16/22 13:28	09/20/22 23:03	1
Xylenes, Total	<0.00399	U	0.00399		mg/Kg		09/16/22 13:28	09/20/22 23:03	1
Surrogate	%Recovery	Qualifier	Limits				Prepared	Analyzed	Dil Fac
4-Bromofluorobenzene (Surr)	95		70 - 130				09/16/22 13:28	09/20/22 23:03	1
1,4-Difluorobenzene (Surr)	68	S1-	70 - 130				09/16/22 13:28	09/20/22 23:03	1

Method: Total BTEX - Total BTEX Calculation

Analyte	Result	Qualifier	RL	MDL	Unit	D	Prepared	Analyzed	Dil Fac
Total BTEX	< 0.00399	U	0.00399		mg/Kg			09/21/22 09:38	1

Analyte	Result Qualifier	RL	MDL Unit	D	Prepared	Analyzed	Dil Fac
Total TPH	<50.0 U	50.0	mg/Kg			09/12/22 11:26	1

Eurofins Carlsbad

Client: Ensolum Job ID: 890-2894-1 Project/Site: Saragossa 16 State 2 SDG: 03A1987017

Client Sample ID: BH02 Lab Sample ID: 890-2894-3

Date Collected: 09/07/22 13:20 Matrix: Solid Date Received: 09/08/22 08:15

Sample Depth: 0.5

Method: 8015B NM - Diesel Rang	ge Organics (D	RO) (GC)							
Analyte	Result	Qualifier	RL	MDL	Unit	D	Prepared	Analyzed	Dil Fac
Gasoline Range Organics	<50.0	U	50.0		mg/Kg		09/10/22 08:45	09/10/22 12:37	1
(GRO)-C6-C10									
Diesel Range Organics (Over	<50.0	U	50.0		mg/Kg		09/10/22 08:45	09/10/22 12:37	1
C10-C28)									
Oll Range Organics (Over C28-C36)	<50.0	U	50.0		mg/Kg		09/10/22 08:45	09/10/22 12:37	1
Surrogate	%Recovery	Qualifier	Limits				Prepared	Analyzed	Dil Fac
1-Chlorooctane	80		70 - 130				09/10/22 08:45	09/10/22 12:37	1
o-Terphenyl	88		70 - 130				09/10/22 08:45	09/10/22 12:37	1
Method: 300.0 - Anions, Ion Chro	omatography -	Soluble							
Analyte	Result	Qualifier	RL	MDL	Unit	D	Prepared	Analyzed	Dil Fac
Chloride	22.3		4.97		mg/Kg			09/13/22 14:14	1

Lab Sample ID: 890-2894-4 Client Sample ID: BH02 Date Collected: 09/07/22 13:30 Matrix: Solid

Date Received: 09/08/22 08:15

Sample Depth: 1

Analyte	Result	Qualifier	RL	MDL	Unit	D	Prepared	Analyzed	Dil Fac
Benzene	<0.00201	U	0.00201		mg/Kg		09/16/22 13:28	09/20/22 23:23	1
Toluene	<0.00201	U	0.00201		mg/Kg		09/16/22 13:28	09/20/22 23:23	1
Ethylbenzene	<0.00201	U	0.00201		mg/Kg		09/16/22 13:28	09/20/22 23:23	1
m-Xylene & p-Xylene	<0.00402	U	0.00402		mg/Kg		09/16/22 13:28	09/20/22 23:23	1
o-Xylene	<0.00201	U *+	0.00201		mg/Kg		09/16/22 13:28	09/20/22 23:23	1
Xylenes, Total	<0.00402	U	0.00402		mg/Kg		09/16/22 13:28	09/20/22 23:23	1
Surrogate	%Recovery	Qualifier	Limits				Prepared	Analyzed	Dil Fac
4-Bromofluorobenzene (Surr)	116		70 - 130				09/16/22 13:28	09/20/22 23:23	1
1,4-Difluorobenzene (Surr)	86		70 - 130				09/16/22 13:28	09/20/22 23:23	1
Method: Total BTEX - Total BTEX	Calculation								
Analyte	Result	Qualifier	RL	MDL	Unit	D	Prepared	Analyzed	Dil Fac
Total BTEX	<0.00402	U	0.00402		mg/Kg			09/21/22 09:38	1
Method: 8015 NM - Diesel Range	Organics (DR	O) (GC)							
Analyte	Result	Qualifier	RL	MDL	Unit	D	Prepared	Analyzed	Dil Fac
Total TPH	<49.8	U	49.8		mg/Kg			09/12/22 11:26	1
Method: 8015B NM - Diesel Rang	e Organics (D	RO) (GC)							
Analyte	Result	Qualifier	RL	MDL	Unit	D	Prepared	Analyzed	Dil Fac
Gasoline Range Organics (GRO)-C6-C10	<49.8	U	49.8		mg/Kg		09/10/22 08:45	09/10/22 12:59	1
Diesel Range Organics (Over C10-C28)	<49.8	U	49.8		mg/Kg		09/10/22 08:45	09/10/22 12:59	1
Oll Range Organics (Over C28-C36)	<49.8	U	49.8		mg/Kg		09/10/22 08:45	09/10/22 12:59	1
Surrogate	%Recovery	Qualifier	Limits				Prepared	Analyzed	Dil Fac
1-Chlorooctane	75		70 - 130				09/10/22 08:45	09/10/22 12:59	1

Eurofins Carlsbad

Client Sample Results

Client: Ensolum Job ID: 890-2894-1 Project/Site: Saragossa 16 State 2 SDG: 03A1987017

Client Sample ID: BH02 Lab Sample ID: 890-2894-4 Date Collected: 09/07/22 13:30

Date Received: 09/08/22 08:15

Matrix: Solid

Sample Depth: 1

Method: 300.0 - Anions, Ion Chron	natography -	Soluble							
Analyte	Result	Qualifier	RL	MDL	Unit	D	Prepared	Analyzed	Dil Fac
Chloride	21.6		5.02		mg/Kg			09/13/22 14:18	1

Surrogate Summary

Job ID: 890-2894-1 Client: Ensolum Project/Site: Saragossa 16 State 2 SDG: 03A1987017

Method: 8021B - Volatile Organic Compounds (GC)

Matrix: Solid Prep Type: Total/NA

		BFB1	DFBZ1	
Lab Sample ID	Client Sample ID	(70-130)	(70-130)	
890-2892-A-1-G MS	Matrix Spike	103	67 S1-	
890-2892-A-1-H MSD	Matrix Spike Duplicate	162 S1+	94	
890-2894-1	BH01	115	85	
890-2894-2	BH01	118	83	
890-2894-3	BH02	95	68 S1-	
890-2894-4	BH02	116	86	
LCS 880-34678/1-A	Lab Control Sample	113	87	
LCSD 880-34678/2-A	Lab Control Sample Dup	151 S1+	99	
MB 880-34678/5-A	Method Blank	103	86	
MB 880-34854/5-A	Method Blank	98	91	

Surrogate Legend

BFB = 4-Bromofluorobenzene (Surr)

DFBZ = 1,4-Difluorobenzene (Surr)

Method: 8015B NM - Diesel Range Organics (DRO) (GC)

Matrix: Solid Prep Type: Total/NA

				Percent Surrogate Recovery (Acceptance Limits)
		1CO1	OTPH1	
Lab Sample ID	Client Sample ID	(70-130)	(70-130)	
890-2894-1	BH01	78	86	
890-2894-1 MS	BH01	89	93	
890-2894-1 MSD	BH01	89	91	
890-2894-2	BH01	79	87	
890-2894-3	BH02	80	88	
890-2894-4	BH02	75	82	
LCS 880-34144/2-A	Lab Control Sample	116	133 S1+	
LCSD 880-34144/3-A	Lab Control Sample Dup	114	132 S1+	
MB 880-34144/1-A	Method Blank	96	108	

1CO = 1-Chlorooctane

OTPH = o-Terphenyl

Eurofins Carlsbad

Client: Ensolum Job ID: 890-2894-1 Project/Site: Saragossa 16 State 2 SDG: 03A1987017

Method: 8021B - Volatile Organic Compounds (GC)

Lab Sample ID: MB 880-34678/5-A

Matrix: Solid

Analysis Batch: 34891

Client Sample ID: Method Blank

Prep Type: Total/NA

Prep Batch: 34678

	MB	MR							
Analyte	Result	Qualifier	RL	MDL	Unit	D	Prepared	Analyzed	Dil Fac
Benzene	<0.00200	U	0.00200		mg/Kg		09/16/22 13:28	09/20/22 21:19	1
Toluene	<0.00200	U	0.00200		mg/Kg		09/16/22 13:28	09/20/22 21:19	1
Ethylbenzene	<0.00200	U	0.00200		mg/Kg		09/16/22 13:28	09/20/22 21:19	1
m-Xylene & p-Xylene	<0.00400	U	0.00400		mg/Kg		09/16/22 13:28	09/20/22 21:19	1
o-Xylene	<0.00200	U	0.00200		mg/Kg		09/16/22 13:28	09/20/22 21:19	1
Xylenes, Total	<0.00400	U	0.00400		mg/Kg		09/16/22 13:28	09/20/22 21:19	1

MB MB

Surrogate	%Recovery	Qualifier	Limits	Prepared	Analyzed	Dil Fac
4-Bromofluorobenzene (Surr)	103		70 - 130	09/16/22 13:28	09/20/22 21:19	1
1,4-Difluorobenzene (Surr)	86		70 - 130	09/16/22 13:28	09/20/22 21:19	1

Lab Sample ID: LCS 880-34678/1-A **Client Sample ID: Lab Control Sample**

Matrix: Solid

Analysis Batch: 34891

Prep Type: Total/NA Prep Batch: 34678

LCS LCS Spike Analyte Added Result Qualifier Unit %Rec Limits Benzene 0.100 0.07760 mg/Kg 78 70 - 130 Toluene 0.100 0.08472 mg/Kg 85 70 - 130 0.100 Ethylbenzene 0.09373 mg/Kg 94 70 - 130 0.200 0.1798 90 70 - 130 m-Xylene & p-Xylene mg/Kg 0.100 70 - 130 o-Xylene 0.1026 mg/Kg 103

LCS LCS

Surrogate	%Recovery	Qualifier	Limits
4-Bromofluorobenzene (Surr)	113		70 - 130
1,4-Difluorobenzene (Surr)	87		70 - 130

Lab Sample ID: LCSD 880-34678/2-A

Matrix: Solid

Analysis Batch: 34891

Client Sample ID: Lab Control Sample Dup

Prep Type: Total/NA

Prep Batch: 34678

	Spike	LCSD	LCSD				%Rec		RPD
Analyte	Added	Result	Qualifier	Unit	D	%Rec	Limits	RPD	Limit
Benzene	0.100	0.09317		mg/Kg		93	70 - 130	18	35
Toluene	0.100	0.09586		mg/Kg		96	70 - 130	12	35
Ethylbenzene	0.100	0.1123		mg/Kg		112	70 - 130	18	35
m-Xylene & p-Xylene	0.200	0.2477		mg/Kg		124	70 - 130	32	35
o-Xylene	0.100	0.1428	*+	mg/Kg		143	70 - 130	33	35

LCSD LCSD

Surrogate	%Recovery	Qualifier	Limits
4-Bromofluorobenzene (Surr)	151	S1+	70 - 130
1.4-Difluorobenzene (Surr)	99		70 - 130

Lab Sample ID: 890-2892-A-1-G MS

Matrix: Solid

Analysis Batch: 34891

Client Sample ID: Matrix Spike Prep Type: Total/NA

Prep Batch: 34678

	Sample	Sample	Spike	MS	MS				%Rec	
Analyte	Result	Qualifier	Added	Result	Qualifier	Unit	D	%Rec	Limits	
Benzene	<0.00201	U F1 F2	0.0998	0.01067	F1	mg/Kg		11	70 - 130	
Toluene	< 0.00201	U F1 F2	0.0998	0.01385	F1	mg/Kg		13	70 - 130	

Eurofins Carlsbad

Page 10 of 24

QC Sample Results

Client: Ensolum Job ID: 890-2894-1 Project/Site: Saragossa 16 State 2 SDG: 03A1987017

Method: 8021B - Volatile Organic Compounds (GC) (Continued)

Lab Sample ID: 890-2892-A-1-G MS

Matrix: Solid

Analysis Batch: 34891

Client Sample ID: Matrix Spike

Prep Type: Total/NA

Prep Batch: 34678

	Sample	Sample	Spike	MS	MS				%Rec	
Analyte	Result	Qualifier	Added	Result	Qualifier	Unit	D	%Rec	Limits	
Ethylbenzene	<0.00201	U F1 F2	0.0998	0.01551	F1	mg/Kg		16	70 - 130	
m-Xylene & p-Xylene	<0.00402	U F1 F2	0.200	0.02900	F1	mg/Kg		15	70 - 130	
o-Xylene	<0.00201	U *+ F1	0.0998	0.01743	F1	mg/Kg		17	70 - 130	
		F2								

MS MS

Surrogate	%Recovery	Qualifier	Limits
4-Bromofluorobenzene (Surr)	103		70 - 130
1,4-Difluorobenzene (Surr)	67	S1-	70 - 130

Client Sample ID: Matrix Spike Duplicate

09/19/22 14:55

Prep Type: Total/NA

Prep Batch: 34678 D

Lab Sample ID: 890-2892-A-1-H MSD **Matrix: Solid**

Analysis Batch: 34891

	Sample	Sample	Spike	MSD	MSD				%Rec		RPD
Analyte	Result	Qualifier	Added	Result	Qualifier	Unit	D	%Rec	Limits	RPD	Limit
Benzene	<0.00201	U F1 F2	0.0990	0.04386	F1 F2	mg/Kg		44	70 - 130	122	35
Toluene	<0.00201	U F1 F2	0.0990	0.04253	F1 F2	mg/Kg		42	70 - 130	102	35
Ethylbenzene	<0.00201	U F1 F2	0.0990	0.05157	F1 F2	mg/Kg		52	70 - 130	108	35
m-Xylene & p-Xylene	<0.00402	U F1 F2	0.198	0.1069	F1 F2	mg/Kg		54	70 - 130	115	35
o-Xylene	<0.00201	U *+ F1	0.0990	0.06079	F1 F2	mg/Kg		61	70 - 130	111	35
		F2									

MSD MSD

Surrogate	%Recovery	Qualifier	Limits
4-Bromofluorobenzene (Surr)	162	S1+	70 - 130
1,4-Difluorobenzene (Surr)	94		70 - 130

Lab Sample ID: MB 880-34854/5-A Client Sample ID: Method Blank

Matrix: Solid

Xylenes, Total

Analysis Batch: 34891

Prep Type: Total/NA

mg/Kg

Prep Batch: 34854

09/20/22 10:44

Analyte Result Qualifier RL MDL Unit Prepared Analyzed Dil Fac <0.00200 U Benzene 0.00200 09/20/22 10:44 mg/Kg 09/19/22 14:55 Toluene <0.00200 U 0.00200 mg/Kg 09/19/22 14:55 09/20/22 10:44 <0.00200 U 0.00200 09/19/22 14:55 09/20/22 10:44 Ethylbenzene mg/Kg m-Xylene & p-Xylene <0.00400 U 0.00400 mg/Kg 09/19/22 14:55 09/20/22 10:44 o-Xylene <0.00200 U 0.00200 mg/Kg 09/19/22 14:55 09/20/22 10:44

мв мв

<0.00400 U

мв мв

Surrogate	%Recovery Qual	lifier Limits	Prepared	Analyzed	Dil Fac
4-Bromofluorobenzene (Surr)	98	70 - 130	09/19/22 14:55	09/20/22 10:44	1
1,4-Difluorobenzene (Surr)	91	70 - 130	09/19/22 14:55	09/20/22 10:44	1

0.00400

QC Sample Results

Client: Ensolum Job ID: 890-2894-1 Project/Site: Saragossa 16 State 2 SDG: 03A1987017

Method: 8015B NM - Diesel Range Organics (DRO) (GC)

MD MD

96

108

Lab Sample ID: MB 880-34144/1-A

Matrix: Solid

Analysis Batch: 34141

Client Sample ID: Method Blank

Prep Type: Total/NA

Prep Batch: 34144

	IVID	IVID							
Analyte	Result	Qualifier	RL	MDL	Unit	D	Prepared	Analyzed	Dil Fac
Gasoline Range Organics (GRO)-C6-C10	<50.0	U	50.0		mg/Kg		09/10/22 08:45	09/10/22 10:04	1
Diesel Range Organics (Over C10-C28)	<50.0	U	50.0		mg/Kg		09/10/22 08:45	09/10/22 10:04	1
Oll Range Organics (Over C28-C36)	<50.0	U	50.0		mg/Kg		09/10/22 08:45	09/10/22 10:04	1
	MB	MB							
Surrogate	%Recovery	Qualifier	Limits				Prepared	Analyzed	Dil Fac

70 - 130

70 - 130

Lab Sample ID: LCS 880-34144/2-A

Matrix: Solid

1-Chlorooctane

o-Terphenyl

Analysis Batch: 34141

Client Sample ID: Lab Control Sample

09/10/22 10:04

09/10/22 10:04

09/10/22 08:45

09/10/22 08:45

Prep Type: Total/NA

Prep Batch: 34144

LCS LCS Spike %Rec Analyte Added Result Qualifier Unit D %Rec Limits Gasoline Range Organics 1000 819.2 82 70 - 130 mg/Kg (GRO)-C6-C10 1000 Diesel Range Organics (Over 765.4 mg/Kg 77 70 - 130C10-C28)

LCS LCS

%Recovery Qualifier Limits Surrogate 1-Chlorooctane 116 70 - 130 o-Terphenyl 133 S1+ 70 - 130

Lab Sample ID: LCSD 880-34144/3-A

Matrix: Solid

Analysis Batch: 34141

Client Sample ID: Lab Control Sample Dup

Prep Type: Total/NA

Prep Batch: 34144

LCSD LCSD RPD Spike %Rec Limit Analyte Added Result Qualifier RPD Unit D %Rec Limits Gasoline Range Organics 1000 844.5 mg/Kg 84 70 - 130 20 (GRO)-C6-C10 Diesel Range Organics (Over 1000 758.8 mg/Kg 76 70 - 130 20 C10-C28)

LCSD LCSD

%Recovery Qualifier Limits Surrogate 70 - 130 1-Chlorooctane 114 132 S1+ 70 - 130 o-Terphenyl

Lab Sample ID: 890-2894-1 MS

Matrix: Solid

Analysis Batch: 34141

Client Sample ID: BH01 Prep Type: Total/NA

Prep Batch: 34144

										 •
	Sample	Sample	Spike	MS	MS				%Rec	
Analyte	Result	Qualifier	Added	Result	Qualifier	Unit	D	%Rec	Limits	
Gasoline Range Organics	<49.9	U	997	899.6		mg/Kg		88	70 - 130	 -
(GRO)-C6-C10										
Diesel Range Organics (Over	<49.9	U	997	730.7		mg/Kg		70	70 - 130	
C10-C28)										

Job ID: 890-2894-1 Client: Ensolum Project/Site: Saragossa 16 State 2 SDG: 03A1987017

Method: 8015B NM - Diesel Range Organics (DRO) (GC) (Continued)

Lab Sample ID: 890-2894-1 MS **Client Sample ID: BH01 Matrix: Solid** Prep Type: Total/NA

Analysis Batch: 34141 Prep Batch: 34144

MS MS %Recovery Surrogate Qualifier Limits 1-Chlorooctane 89 70 - 130 o-Terphenyl 93 70 - 130

Lab Sample ID: 890-2894-1 MSD **Client Sample ID: BH01**

Matrix: Solid Prep Type: Total/NA

Analysis Batch: 34141 Prep Batch: 34144

Sample Sample Spike MSD MSD %Rec RPD Analyte Result Qualifier Added Result Qualifier Unit D %Rec Limits RPD Limit <49.9 U 998 878.0 86 70 - 1302 20 Gasoline Range Organics mg/Kg (GRO)-C6-C10 Diesel Range Organics (Over 998 733.6 70 <49.9 U mg/Kg 70 - 1300 20 C10-C28)

MSD MSD %Recovery Surrogate Qualifier Limits 70 - 130 1-Chlorooctane 89 91 70 - 130 o-Terphenyl

мв мв

Method: 300.0 - Anions, Ion Chromatography

Lab Sample ID: MB 880-34100/1-A Client Sample ID: Method Blank

Matrix: Solid Prep Type: Soluble

Analysis Batch: 34369

Analyte Result Qualifier RL MDL Unit D Dil Fac Prepared Analyzed Chloride 5.00 <5.00 U mg/Kg 09/13/22 12:02

Lab Sample ID: LCS 880-34100/2-A Client Sample ID: Lab Control Sample **Matrix: Solid Prep Type: Soluble**

Analysis Batch: 34369

Spike LCS LCS %Rec Added Analyte Result Qualifier Unit D %Rec Limits Chloride 250 240.2 mg/Kg 96 90 - 110

Lab Sample ID: LCSD 880-34100/3-A Client Sample ID: Lab Control Sample Dup **Matrix: Solid Prep Type: Soluble**

Analysis Batch: 34369

Spike LCSD LCSD %Rec RPD Added Analyte Result Qualifier Unit D %Rec Limits RPD Limit Chloride 250 240.3 96 90 - 110 20 mg/Kg

Lab Sample ID: 890-2892-A-8-B MS Client Sample ID: Matrix Spike

Matrix: Solid Prep Type: Soluble Analysis Batch: 34369

Spike MS MS %Rec Sample Sample

Analyte Result Qualifier Added Result Qualifier %Rec Limits Unit Chloride 223 249 473.2 mg/Kg 100 90 - 110

QC Sample Results

Client: Ensolum Job ID: 890-2894-1 Project/Site: Saragossa 16 State 2 SDG: 03A1987017

Method: 300.0 - Anions, Ion Chromatography (Continued)

Lab Sample ID: 890-2892-A-8-C MSD **Client Sample ID: Matrix Spike Duplicate Prep Type: Soluble**

Matrix: Solid

Analysis Batch: 34369

7 manyolo Batolii o 1000											
	Sample	Sample	Spike	MSD	MSD				%Rec		RPD
Analyte	Result	Qualifier	Added	Result	Qualifier	Unit	D	%Rec	Limits	RPD	Limit
Chloride	223		249	472.5		mg/Kg		100	90 - 110	0	20

QC Association Summary

Client: Ensolum

Job ID: 890-2894-1 Project/Site: Saragossa 16 State 2 SDG: 03A1987017

GC VOA

Prep Batch: 34678

Lab Sample ID	Client Sample ID	Prep Type	Matrix	Method	Prep Batch
890-2894-1	BH01	Total/NA	Solid	5035	
890-2894-2	BH01	Total/NA	Solid	5035	
890-2894-3	BH02	Total/NA	Solid	5035	
890-2894-4	BH02	Total/NA	Solid	5035	
MB 880-34678/5-A	Method Blank	Total/NA	Solid	5035	
LCS 880-34678/1-A	Lab Control Sample	Total/NA	Solid	5035	
LCSD 880-34678/2-A	Lab Control Sample Dup	Total/NA	Solid	5035	
890-2892-A-1-G MS	Matrix Spike	Total/NA	Solid	5035	
890-2892-A-1-H MSD	Matrix Spike Duplicate	Total/NA	Solid	5035	

Prep Batch: 34854

Lab Sample ID	Client Sample ID	Prep Type	Matrix	Method	Prep Batch
MB 880-34854/5-A	Method Blank	Total/NA	Solid	5035	

Analysis Batch: 34891

Lab Sample ID	Client Sample ID	Prep Type	Matrix	Method	Prep Batch
890-2894-1	BH01	Total/NA	Solid	8021B	34678
890-2894-2	BH01	Total/NA	Solid	8021B	34678
890-2894-3	BH02	Total/NA	Solid	8021B	34678
890-2894-4	BH02	Total/NA	Solid	8021B	34678
MB 880-34678/5-A	Method Blank	Total/NA	Solid	8021B	34678
MB 880-34854/5-A	Method Blank	Total/NA	Solid	8021B	34854
LCS 880-34678/1-A	Lab Control Sample	Total/NA	Solid	8021B	34678
LCSD 880-34678/2-A	Lab Control Sample Dup	Total/NA	Solid	8021B	34678
890-2892-A-1-G MS	Matrix Spike	Total/NA	Solid	8021B	34678
890-2892-A-1-H MSD	Matrix Spike Duplicate	Total/NA	Solid	8021B	34678

Analysis Batch: 35021

Lab Sample ID 890-2894-1	Client Sample ID BH01	Prep Type Total/NA	Matrix Solid	Method Total BTEX	Prep Batch
890-2894-2	BH01	Total/NA	Solid	Total BTEX	
890-2894-3	BH02	Total/NA	Solid	Total BTEX	
890-2894-4	BH02	Total/NA	Solid	Total BTEX	

GC Semi VOA

Analysis Batch: 34141

Lab Sample ID	Client Sample ID	Prep Type	Matrix	Method	Prep Batch
890-2894-1	BH01	Total/NA	Solid	8015B NM	34144
890-2894-2	BH01	Total/NA	Solid	8015B NM	34144
890-2894-3	BH02	Total/NA	Solid	8015B NM	34144
890-2894-4	BH02	Total/NA	Solid	8015B NM	34144
MB 880-34144/1-A	Method Blank	Total/NA	Solid	8015B NM	34144
LCS 880-34144/2-A	Lab Control Sample	Total/NA	Solid	8015B NM	34144
LCSD 880-34144/3-A	Lab Control Sample Dup	Total/NA	Solid	8015B NM	34144
890-2894-1 MS	BH01	Total/NA	Solid	8015B NM	34144
890-2894-1 MSD	BH01	Total/NA	Solid	8015B NM	34144

Prep Batch: 34144

Lab Sample ID	Client Sample ID	Prep Type	Matrix	Method	Prep Batch
890-2894-1	BH01	Total/NA	Solid	8015NM Prep	

QC Association Summary

Client: Ensolum Job ID: 890-2894-1
Project/Site: Saragossa 16 State 2 SDG: 03A1987017

GC Semi VOA (Continued)

Prep Batch: 34144 (Continued)

Lab Sample ID	Client Sample ID	Prep Type	Matrix	Method	Prep Batch
890-2894-2	BH01	Total/NA	Solid	8015NM Prep	
890-2894-3	BH02	Total/NA	Solid	8015NM Prep	
890-2894-4	BH02	Total/NA	Solid	8015NM Prep	
MB 880-34144/1-A	Method Blank	Total/NA	Solid	8015NM Prep	
LCS 880-34144/2-A	Lab Control Sample	Total/NA	Solid	8015NM Prep	
LCSD 880-34144/3-A	Lab Control Sample Dup	Total/NA	Solid	8015NM Prep	
890-2894-1 MS	BH01	Total/NA	Solid	8015NM Prep	
890-2894-1 MSD	BH01	Total/NA	Solid	8015NM Prep	

Analysis Batch: 34280

Lab Sample ID	Client Sample ID	Prep Type	Matrix	Method	Prep Batch
890-2894-1	BH01	Total/NA	Solid	8015 NM	
890-2894-2	BH01	Total/NA	Solid	8015 NM	
890-2894-3	BH02	Total/NA	Solid	8015 NM	
890-2894-4	BH02	Total/NA	Solid	8015 NM	

HPLC/IC

Leach Batch: 34100

Lab Sample ID	Client Sample ID	Prep Type	Matrix	Method	Prep Batch
890-2894-1	BH01	Soluble	Solid	DI Leach	
890-2894-2	BH01	Soluble	Solid	DI Leach	
890-2894-3	BH02	Soluble	Solid	DI Leach	
890-2894-4	BH02	Soluble	Solid	DI Leach	
MB 880-34100/1-A	Method Blank	Soluble	Solid	DI Leach	
LCS 880-34100/2-A	Lab Control Sample	Soluble	Solid	DI Leach	
LCSD 880-34100/3-A	Lab Control Sample Dup	Soluble	Solid	DI Leach	
890-2892-A-8-B MS	Matrix Spike	Soluble	Solid	DI Leach	
890-2892-A-8-C MSD	Matrix Spike Duplicate	Soluble	Solid	DI Leach	

Analysis Batch: 34369

Lab Sample ID	Client Sample ID	Prep Type	Matrix	Method	Prep Batch
890-2894-1	BH01	Soluble	Solid	300.0	34100
890-2894-2	BH01	Soluble	Solid	300.0	34100
890-2894-3	BH02	Soluble	Solid	300.0	34100
890-2894-4	BH02	Soluble	Solid	300.0	34100
MB 880-34100/1-A	Method Blank	Soluble	Solid	300.0	34100
LCS 880-34100/2-A	Lab Control Sample	Soluble	Solid	300.0	34100
LCSD 880-34100/3-A	Lab Control Sample Dup	Soluble	Solid	300.0	34100
890-2892-A-8-B MS	Matrix Spike	Soluble	Solid	300.0	34100
890-2892-A-8-C MSD	Matrix Spike Duplicate	Soluble	Solid	300.0	34100

Eurofins Carlsbad

3

__

7

10

12

13

14

SDG: 03A1987017

Client Sample ID: BH01

Client: Ensolum

Total/NA

Total/NA

Soluble

Soluble

Soluble

Lab Sample ID: 890-2894-1

Matrix: Solid

Date Collected: 09/07/22 13:00 Date Received: 09/08/22 08:15

Project/Site: Saragossa 16 State 2

_	Batch	Batch		Dil	Initial	Final	Batch	Prepared		
Prep Type	Type	Method	Run	Factor	Amount	Amount	Number	or Analyzed	Analyst	Lab
Total/NA	Prep	5035			5.03 g	5 mL	34678	09/16/22 13:28	MR	EET MID
Total/NA	Analysis	8021B		1	5 mL	5 mL	34891	09/20/22 22:22	MR	EET MID
Total/NA	Analysis	Total BTEX		1			35021	09/21/22 09:38	AJ	EET MID
Total/NA	Analysis	8015 NM		1			34280	09/12/22 11:26	SM	EET MID

10.02 g

1 uL

5.04 g

50 mL

34144

34141

34100

34369

34369

10 mL

1 uL

50 mL

50 mL

50 mL

09/10/22 08:45

09/10/22 11:10

09/09/22 12:23

09/13/22 14:04

09/13/22 14:09

Lab Sample ID: 890-2894-2

AM

SM

KS

СН

Matrix: Solid

EET MID

EET MID

FFT MID

EET MID

Date Collected: 09/07/22 13:10 Date Received: 09/08/22 08:15

Client Sample ID: BH01

Prep

Analysis

Analysis

Leach

8015NM Prep

8015B NM

DI Leach

300.0

300.0

Dil Initial Final Batch Batch Batch Prepared Prep Type Туре Method Run Factor Amount Amount Number or Analyzed Analyst Lab 5035 Total/NA Prep 5.05 g 5 mL 34678 09/16/22 13:28 MR EET MID Total/NA 8021B 09/20/22 22:42 **EET MID** Analysis 1 5 mL 5 mL 34891 MR Total/NA Total BTEX 35021 09/21/22 09:38 Analysis A.I **EET MID** 1 Total/NA Analysis 8015 NM 34280 09/12/22 11:26 SM **EET MID** Total/NA 34144 09/10/22 08:45 Prep 8015NM Prep 10.04 g 10 mL AM **EET MID** Total/NA Analysis 8015B NM 1 uL 1 uL 34141 09/10/22 12:15 SM **EET MID** Soluble Leach 09/09/22 12:23 DI Leach 4.96 g 50 mL 34100 KS **EET MID**

50 mL

Client Sample ID: BH02

Date Collected: 09/07/22 13:20 Date Received: 09/08/22 08:15

Analysis

Lab Sample ID: 890-2894-3

СН

Matrix: Solid

EET MID

	Batch	Batch		Dil	Initial	Final	Batch	Prepared		
Prep Type	Туре	Method	Run	Factor	Amount	Amount	Number	or Analyzed	Analyst	Lab
Total/NA	Prep	5035			5.01 g	5 mL	34678	09/16/22 13:28	MR	EET MID
Total/NA	Analysis	8021B		1	5 mL	5 mL	34891	09/20/22 23:03	MR	EET MID
Total/NA	Analysis	Total BTEX		1			35021	09/21/22 09:38	AJ	EET MID
Total/NA	Analysis	8015 NM		1			34280	09/12/22 11:26	SM	EET MID
Total/NA	Prep	8015NM Prep			10.00 g	10 mL	34144	09/10/22 08:45	AM	EET MID
Total/NA	Analysis	8015B NM		1	1 uL	1 uL	34141	09/10/22 12:37	SM	EET MID
Soluble	Leach	DI Leach			5.03 g	50 mL	34100	09/09/22 12:23	KS	EET MID
Soluble	Analysis	300.0		1	50 mL	50 mL	34369	09/13/22 14:14	CH	EET MID

Client Sample ID: BH02

Lab Sample ID: 890-2894-4 Matrix: Solid Date Collected: 09/07/22 13:30 Date Received: 09/08/22 08:15

	Batch	Batch		Dil	Initial	Final	Batch	Prepared		
Prep Type	Туре	Method	Run	Factor	Amount	Amount	Number	or Analyzed	Analyst	Lab
Total/NA	Prep	5035			4.97 g	5 mL	34678	09/16/22 13:28	MR	EET MID
Total/NA	Analysis	8021B		1	5 mL	5 mL	34891	09/20/22 23:23	MR	EET MID
Total/NA	Analysis	Total BTEX		1			35021	09/21/22 09:38	AJ	EET MID

Lab Chronicle

Client: Ensolum Job ID: 890-2894-1
Project/Site: Saragossa 16 State 2 SDG: 03A1987017

Client Sample ID: BH02
Date Collected: 09/07/22 13:30

Lab Sample ID: 890-2894-4

Matrix: Solid

Date Received: 09/08/22 08:15

	Batch	Batch		Dil	Initial	Final	Batch	Prepared		
Prep Type	Type	Method	Run	Factor	Amount	Amount	Number	or Analyzed	Analyst	Lab
Total/NA	Analysis	8015 NM		1			34280	09/12/22 11:26	SM	EET MID
Total/NA	Prep	8015NM Prep			10.04 g	10 mL	34144	09/10/22 08:45	AM	EET MID
Total/NA	Analysis	8015B NM		1	1 uL	1 uL	34141	09/10/22 12:59	SM	EET MID
Soluble	Leach	DI Leach			4.98 g	50 mL	34100	09/09/22 12:23	KS	EET MID
Soluble	Analysis	300.0		1	50 mL	50 mL	34369	09/13/22 14:18	CH	EET MID

Laboratory References:

EET MID = Eurofins Midland, 1211 W. Florida Ave, Midland, TX 79701, TEL (432)704-5440

11

13

14

Accreditation/Certification Summary

Client: Ensolum Job ID: 890-2894-1
Project/Site: Saragossa 16 State 2 SDG: 03A1987017

Laboratory: Eurofins Midland

Unless otherwise noted, all analytes for this laboratory were covered under each accreditation/certification below.

Authority	Pr	ogram	Identification Number	Expiration Date
Texas	NI	ELAP	T104704400-22-24	06-30-23
The fellowing analytes			and the contract of the contra	
the agency does not of		at the laboratory is not certific	ed by the governing authority. This list ma	ay include analytes for
0 ,		Matrix	ed by the governing authority. This list ma	ay include analytes for
the agency does not of	fer certification.	•	, , ,	ay include analytes for

3

_

6

8

10

12

Method Summary

Client: Ensolum

Method

8021B

Total BTEX

8015 NM

8015B NM

8015NM Prep

DI Leach

300.0

5035

Project/Site: Saragossa 16 State 2

Method Description

Total BTEX Calculation

Microextraction

Volatile Organic Compounds (GC)

Diesel Range Organics (DRO) (GC)

Diesel Range Organics (DRO) (GC)

Deionized Water Leaching Procedure

Anions, Ion Chromatography

Closed System Purge and Trap

Job ID: 890-2894-1

SDG: 03A1987017

Protocol	Laboratory
1 1010001	Laboratory
SW846	EET MID
TAL SOP	EET MID
SW846	EET MID
SW846	EET MID
MCAWW	EET MID
SW846	EET MID

EET MID

EET MID

SW846

ASTM

Protocol References:

ASTM = ASTM International

MCAWW = "Methods For Chemical Analysis Of Water And Wastes", EPA-600/4-79-020, March 1983 And Subsequent Revisions.

SW846 = "Test Methods For Evaluating Solid Waste, Physical/Chemical Methods", Third Edition, November 1986 And Its Updates.

TAL SOP = TestAmerica Laboratories, Standard Operating Procedure

Laboratory References:

EET MID = Eurofins Midland, 1211 W. Florida Ave, Midland, TX 79701, TEL (432)704-5440

Sample Summary

Client: Ensolum

Project/Site: Saragossa 16 State 2

Job ID: 890-2894-1

SD

OG: 03A1987017	

Lab Sample ID	Client Sample ID	Matrix	Collected	Received	Depth
890-2894-1	BH01	Solid	09/07/22 13:00	09/08/22 08:15	0.5
890-2894-2	BH01	Solid	09/07/22 13:10	09/08/22 08:15	1
890-2894-3	BH02	Solid	09/07/22 13:20	09/08/22 08:15	0.5
890-2894-4	BH02	Solid	09/07/22 13:30	09/08/22 08:15	1

eurofins

Phone:

281-702-2329 Dallas, TX 75220

Email: jim.raley@dvn.com

City, State ZIP:

Carlsbad, NM 88220 5315 Buena Vista Dr. Devon Energy Corporation

roject Name:

Saragossa 16 state 2 03A1987017

City, State ZIP:

Company Name: ddress:

Ensolum, LLC.

Joseph Hernandez

Bill to: (if different)

Jim Raley

Company Name:

2351 W Northwest Hwy Suite 1203A

Sampler's Name: Project Location: Project Number

Sanju khatri

Due Date:

5 days TAT

✓ Routine

Rush

Turn Around

TAT starts the day received by the lab, if received by 4:30pm

HCL: HC H₂S0₄: H₂

NaOH: Na HNO3: HN MeOH: Me DI Water: H₂O

Cool: Cool

None: NO

Chain of Custody

Midland, TX (432) 704-5440, San Antonio, TX (210) 509-3334 EL Paso, TX (915) 585-3443, Lubbock, TX (806) 794-1296 Hobbs, NM (575) 392-7550, Carlsbad, NM (575) Houston, TX (281) 240-4200, Dallas, TX (214) 902-0300

Work Order No:

988-3199	www.xenco.com	Page1 of 1
	Work Order Comments	omments
	Program: UST/PST ☐ PRP☐ Brownfields ☐ RRC ☐ Superfund [ields ☐ RRC ☐ Superfund ☐
	State of Project:	
	Reporting: Level II Level III PST/UST TRRP Level IV	UST TRRP Level IV
	Deliverables: EDD ADaPT	Other:
ANAI YSIS RECIJEST	TRAT	Preservative Codes

			00					,			5
			4.				t				3
		57	3 8 E	-8-Ja	2		2	7/7	N/	Sarri Marin	Ant saw
Date/Time	Received by: (Signature)	Relinquished by: (Signature)	8	Date/Time			(Signature)	Received by: (Signature)	Re	ature)	Relinquished by: (Signature)
	assigns standard terms and conditions tue to circumstances beyond the control the enforced unless previously negotiated.	Notice: Signature of this document and relinquishment of samples constitutes a valid purchase order from client company to Eurofins Xenco, its affiliates and subcontractors. It assigns standard terms and conditions of service. Eurofins Xenco will be liable only for the cost of samples and shall not assume any responsibility for any losses or expenses incurred by the client if such losses are due to circumstances beyond the control of Eurofins Xenco. A minimum charge of \$85.00 will be applied to each project and a charge of \$5 for each sample submitted to Eurofins Xenco, but not analyzed. These terms will be enforced unless previously negotiated.	ofins Xenco penses incu turofins Xer	npany to Eur losses or ex ubmitted to I	client con y for any sample s	order from c responsibility \$5 for each:	valid purchase of assume any and a charge or	s constitutes a les and shall n each project	nt of sample cost of samp be applied to	and relinquishme liable only for the irge of \$85.00 will	Votice: Signature of this documen of service. Eurofins Xenco will be of Eurofins Xenco. A minimum ch
/4/0 / /4/1	Se Ag TI U Hg: 1631/245.1//4/0//4/	TCLP / SPLP 6010: 8RCRA Sb As Ba Be Cd Cr Co Cu Pb Mn Mo Ni Se /	Be Cd	Sb As Ba	CRA	010: 8RC	P / SPLP (TCI	lyzed	al(s) to be ana	Circle Method(s) and Metal(s) to be analyzed
I Sn U V Zn	X Se	d Ca Cr Co Cu Fe Pb Mg Mn	Be B C	Al Sb As Ba Be B Cd Ca	<u>≥</u>	Texas 11	8RCRA 13PPM Texas 11	8RCRA		200.8 / 6020:	Total 200.7 / 6010
				-		-					
							-		7		
				-			1	1			
						1	1	(\	
									1		
			×	×	-	Grab/	13:30 1'	9/7/2022 13	9/7/	S	BH02
Cost Center: 1061084301	Cost C		×	×	_	Grab/	13:20 0.5'	9/7/2022 13	9/7/	S	BH02
			×	×		Grab/	13:10 1'	9/7/2022 13	9/7/	S	BH01
2RP-3869			×	×		Grab/	13:00 0.5'	9/7/2022 13	9/7/	S	BH01
Sample Comments	Sar		CHLOF	BTEX -	# of	th Comp Cont	Time Depth	-	rix Sampled	n Matrix	Sample Identification
NaOH+Ascorbic Acid: SAPC	NaOH+A		RIDE	_		0.0	rature:	Corrected Temperature:	Сопе		Total Containers:
Zn Acetate+NaOH: Zn		090-2894 Chain of Custody	- EF	_		6.		Temperature Reading:	N/A) Temp	Yes No W	Sample Custody Seals:
NaSO ₃	Na ₂ S ₂ O ₃ . NaSO ₃		PA N		P	0		Correction Factor		Yes No MA	Cooler Custody Seals:
NABIS	NaHSO ₄ : NABIS		ETH		araı	LOO WA	2	Thermometer ID:	Them	(Yes) No	Samples Received Intact:
₽	H₃PO₄: HP		IOD :	_	nete	No No	Wet Ice:	es) No We	es	Temp Blank:	SAMPLE RECEIPT
NaOH: Na	H ₂ S0 ₄ : H ₂		300.		ers	by 4:30pm	the lab, if received by 4:30pm	the la			PO#
			0							Out of the	Compros o secures.

Login Sample Receipt Checklist

Client: Ensolum Job Number: 890-2894-1 SDG Number: 03A1987017

Login Number: 2894 List Source: Eurofins Carlsbad

List Number: 1 Creator: Clifton, Cloe

Question	Answer	Comment
The cooler's custody seal, if present, is intact.	True	
Sample custody seals, if present, are intact.	True	
The cooler or samples do not appear to have been compromised or tampered with.	True	
Samples were received on ice.	True	
Cooler Temperature is acceptable.	True	
Cooler Temperature is recorded.	True	
COC is present.	True	
COC is filled out in ink and legible.	True	
COC is filled out with all pertinent information.	True	
Is the Field Sampler's name present on COC?	True	
There are no discrepancies between the containers received and the COC.	True	
Samples are received within Holding Time (excluding tests with immediate HTs)	True	
Sample containers have legible labels.	True	
Containers are not broken or leaking.	True	
Sample collection date/times are provided.	True	
Appropriate sample containers are used.	True	
Sample bottles are completely filled.	True	
Sample Preservation Verified.	N/A	
There is sufficient vol. for all requested analyses, incl. any requested MS/MSDs	True	
Containers requiring zero headspace have no headspace or bubble is <6mm (1/4").	N/A	

Login Sample Receipt Checklist

Client: Ensolum Job Number: 890-2894-1 SDG Number: 03A1987017

Login Number: 2894 **List Source: Eurofins Midland** List Number: 2 List Creation: 09/09/22 11:04 AM

Creator: Rodriguez, Leticia

Question	Answer	Comment
The cooler's custody seal, if present, is intact.	N/A	
Sample custody seals, if present, are intact.	N/A	
The cooler or samples do not appear to have been compromised or tampered with.	True	
Samples were received on ice.	True	
Cooler Temperature is acceptable.	True	
Cooler Temperature is recorded.	True	
COC is present.	True	
COC is filled out in ink and legible.	True	
COC is filled out with all pertinent information.	True	
Is the Field Sampler's name present on COC?	True	
There are no discrepancies between the containers received and the COC.	True	
Samples are received within Holding Time (excluding tests with immediate HTs)	True	
Sample containers have legible labels.	True	
Containers are not broken or leaking.	True	
Sample collection date/times are provided.	True	
Appropriate sample containers are used.	True	
Sample bottles are completely filled.	True	
Sample Preservation Verified.	N/A	
There is sufficient vol. for all requested analyses, incl. any requested MS/MSDs	True	
Containers requiring zero headspace have no headspace or bubble is	N/A	

<6mm (1/4").



APPENDIX G

Email Correspondence

From: <u>Joseph Hernandez</u>

To: ocd.enviro@state.nm.us; "CFO Spill, BLM NM"

Cc: Raley, Jim; Devon-Team

Subject: WPX Site Sampling Activity Update (9/6-9/9/22) **Date:** Friday, September 2, 2022 5:06:00 PM

Attachments: <u>image001.png</u>

image002.png image003.png image004.png

Good afternoon,

WPX anticipates conducting confirmation soil sampling activities at the following sites between September 6 through September 9, 2022:

Site: RDX Federal 28 #011H

API: 30-015-42109

Incident Number: nAPP2215732821

Site: RDX 21-43 API: 30-015-40997

Incident Number: NAB1730640185

Site: Saragossa 16 State 2

API: 30-015-31584

Incident Number: pAB1625253965

Site: Brushy Gathering Facility
Incident Number: nAB1805133508

Site: UCBH WW 3 API: 30-015-24451

Incident Numbers: nAB1702454101

Site: RDX Federal 21 #044

API: 30-015-41193

Incident Number: nAPP2115533694



Joseph S. Hernandez Senior Geologist 281-702-2329 Ensolum, LLC

District I
1625 N. French Dr., Hobbs, NM 88240
Phone: (575) 393-6161 Fax: (575) 393-0720 District II

811 S. First St., Artesia, NM 88210 Phone:(575) 748-1283 Fax:(575) 748-9720 District III

1000 Rio Brazos Rd., Aztec, NM 87410 Phone:(505) 334-6178 Fax:(505) 334-6170

1220 S. St Francis Dr., Santa Fe, NM 87505 Phone:(505) 476-3470 Fax:(505) 476-3462

State of New Mexico Energy, Minerals and Natural Resources Oil Conservation Division 1220 S. St Francis Dr. **Santa Fe, NM 87505**

CONDITIONS

Action 176853

CONDITIONS

Operator:	OGRID:
WPX Energy Permian, LLC	246289
Devon Energy - Regulatory	Action Number:
Oklahoma City, OK 73102	176853
	Action Type:
	[C-141] Release Corrective Action (C-141)

CONDITIONS

Created	By Condition	Condition Date
rhamle	We have received your closure report and final C-141 for Incident #NAB1625254125 SARAGOSSA 16 STATE #002, thank you. This closure is approved.	5/16/2023