District I
1625 N. French Dr., Hobbs, NM 88240
District II
811 S. First St., Artesia, NM 88210
District III
1000 Rio Brazos Road, Aztec, NM 87410
District IV
1220 S. St. Francis Dr., Santa Fe, NM 87505

State of New Mexico Energy Minerals and Natural Resources Department

Oil Conservation Division 1220 South St. Francis Dr. Santa Fe, NM 87505 Form C-141 Revised August 24, 2018 Submit to appropriate OCD District office

Incident ID	
District RP	
Facility ID	
Application ID	

# **Release Notification**

# **Responsible Party**

			respe	onsibic I ai t	y	
Responsible	Party: <b>Ente</b>	rprise Field Ser	vices, LLC	OGRID: 2	41602	
Contact Name: Thomas Long			Contact Te	Contact Telephone: <b>505-599-2286</b>		
Contact emai	Contact email:tjlong@eprod.com			(assigned by OCD) nAPP2219534654		
Contact mail <b>87401</b>	ing address:	614 Reilly Ave,	Farmington, NM	1		
			<b>Location</b> 6	of Release So	ource	
Latitude <b>36.3</b>	807095		Longitude	-107.338804	(NA	D 83 in decimal degrees to 5 decimal places)
Site Name : A	New Daw	n DK/GL		Site Type I	Natural Gas G	athering Pipeline
Date Release Discovered: <b>07/12/2022</b> Serial Nun		aber (if applicable): N/A				
Unit Letter	Section	Township	Range	Cour	nty	
M	14	24N	5W	Rio Ar	riba	
Surface Owner			- ,	Volume of 1	Release	volumes provided below)
Material(s) Released (Select all that apply and attach calculations or specific Crude Oil Volume Released (bbls)			with the second of the second	Volume Recovered (bbls)		
Produced Water Volume Released (bbls)			Volume Recovered (bbls)			
Is the concentration of dissolved chloride produced water >10,000 mg/l?		loride in the	☐ Yes ☐ No			
∑ Condensate     Volume Released (bbls): Estimated 10-15		d 10-15 BBLS	Volume Recovered (bbls): None			
Natural G	as	Volume Release	d (Mcf): <b>42.42 MC</b>	F	Volume Recovered (Mcf): None	
Other (describe) Volume/Weight Released (provide units):		units):	Volume/Weight Recovered (provide units)			

Cause of Release: On July 12, 2022, Enterprise had a release of natural gas and natural gas liquids from the A New Dawn DK/GL pipeline. The pipeline was isolated, depressurized, locked and tagged out. Release liquids impacted an area or approximately 100 feet long by 30 feet wide. No washes were affected. No fire nor injuries occurred. Remediation and repairs were completed on July 27, 2022. The final excavation dimensions measured approximately 23 feet long by 12 feet wide by 16 feet deep. The flow path excavation measured approximately 100 feet long and 35 feet wide by five feet deep. Approximately 2,678 cubic yards of hydrocarbon impacted soil was excavated and transported to a New Mexico Oil Conservation Division (NMOCD) approved land farm. A third party closure report is included with this "Final." C-141.

Page 2 of 103

Incident ID	
District RP	
Facility ID	
Application ID	

# Closure

The responsible party must attach information demonstrating they have complied with all applicable closure requirements and any conditions or directives of the OCD. This demonstration should be in the form of a comprehensive report (electronic submittals in .pdf format are preferred) including a scaled site map, sampling diagrams, relevant field notes, photographs of any excavation prior to backfilling, laboratory data including chain of custody documents of final sampling, and a narrative of the remedial activities. Refer to 19.15.29.12 NMAC.

Closure Report Attachment Checklist: Each of the following items must be included in the closure report.				
A scaled site and sampling diagram as described in 19.15.29.11 NM.	AC			
Photographs of the remediated site prior to backfill or photos of the must be notified 2 days prior to liner inspection)	liner integrity if applicable (Note: appropriate OCD District office			
☐ Laboratory analyses of final sampling (Note: appropriate ODC Distr	ict office must be notified 2 days prior to final sampling)			
☐ Description of remediation activities				
I hereby certify that the information given above is true and complete to the and regulations all operators are required to report and/or file certain releast may endanger public health or the environment. The acceptance of a C-14 should their operations have failed to adequately investigate and remediate human health or the environment. In addition, OCD acceptance of a C-14 compliance with any other federal, state, or local laws and/or regulations. restore, reclaim, and re-vegetate the impacted surface area to the condition accordance with 19.15.29.13 NMAC including notification to the OCD where the condition is the occupance of the occupance occupance of the occupance occupance of the occupance	se notifications and perform corrective actions for releases which 41 report by the OCD does not relieve the operator of liability e contamination that pose a threat to groundwater, surface water, 1 report does not relieve the operator of responsibility for The responsible party acknowledges they must substantially as that existed prior to the release or their final land use in			
Printed Name: Thomas Long Title: S	Senior Environmental Scientist			
Signature:	Date: <u>6-12-2023</u>			
email: tjlong@eprod.com Telephon	e <u>: (505) 599-2286</u>			
OCD Only				
Received by:	Date:			
Closure approval by the OCD does not relieve the responsible party of liab remediate contamination that poses a threat to groundwater, surface water, party of compliance with any other federal, state, or local laws and/or regu	human health, or the environment nor does not relieve the responsible			
Closure Approved by: Velson Velez  Printed Name: Nelson Velez	Date:06/13/2023			
$\mathcal{U}$	Title:Environmental Specialist – Adv			



### **CLOSURE REPORT**

Property:

A New Dawn DK/GL (07/12/22) Unit Letter M, S14 T24N R5W Rio Arriba County, New Mexico

New Mexico EMNRD OCD Incident ID No. NAPP2219534654

October 13, 2022

Ensolum Project No. 05A1226199

Prepared for:

**Enterprise Field Services, LLC** 

614 Reilly Avenue Farmington, NM 87401 Attn: Mr. Thomas Long

Prepared by:

Ranee Deechilly Project Manager Kyle Summers Senior Managing Geologist A New Dawn DK/GL (07/12/22)

# **TABLE OF CONTENTS**

1.0	INTRODUCTION 1.1 Site Description & Background 1.2 Project Objective 1.2					
2.0	CLOS	SUR	E CRITERIA1			
3.0	SOIL	OIL REMEDIATION ACTIVITIES				
4.0	SOIL	SAMPLING PROGRAM				
5.0	SOIL	OIL LABORATORY ANALYTICAL METHODS 4				
6.0	SOIL	DA	TA EVALUATION4			
7.0	RECL	_AM	ATION AND REVEGETATION5			
8.0	FIND	ING	S AND RECOMMENDATION5			
9.0	0       STANDARDS OF CARE, LIMITATIONS, AND RELIANCE       5         9.1       Standard of Care       5         9.2       Limitations       5         9.3       Reliance       6					
			LIST OF APPENDICES			
Appeı	ndix A		Figures Figure 1: Topographic Map Figure 2: Site Vicinity Map Figure 3: Site Map with Soil Analytical Results			
Appei	ndix B		Siting Figures and Documentation  Figure A: 1.0 Mile Radius Water Well/POD Location Map  Figure B: Cathodic Protection Well Recorded Depth to Water  Figure C: 300 Foot Radius Watercourse and Drainage Identification  Figure D: 300 Foot Radius Occupied Structure Identification  Figure E: Water Well and Natural Spring Location  Figure F: Wetlands  Figure G: Mines, Mills, and Quarries  Figure H: 100-Year Flood Plain Map			
Appei	ndix C	<b>:</b> –	Executed C-138 Solid Waste Acceptance Form			
Appendix D –		<b>)</b> –	Photographic Documentation			
Appendix E –		<b>-</b>	Regulatory Correspondence			
Appendix F –		_	Table 1 - Soil Analytical Summary			
Appei	ndix G	<b>;</b> –	Laboratory Data Sheets & Chain of Custody Documentation			



#### 1.0 INTRODUCTION

### 1.1 Site Description & Background

Operator:	Enterprise Field Services, LLC / Enterprise Products Operating LLC (Enterprise)
Site Name:	A New Dawn DK/GL (07/12/22) (Site)
NM EMNRD OCD Incident ID No.	NAPP2219534654
Location:	36.307095° North, 107.338804° West Unit Letter M, Section 14, Township 24 North, Range 5 West Rio Arriba County, New Mexico
Property:	Jicarilla Apache Nation
Regulatory:	Jicarilla Apache Nation Environmental Protection Office (JAN-EPO)

On July 12, 2022, Enterprise personnel discovered of a release of natural gas from the A New Dawn DK/GL pipeline. Enterprise verified the release and subsequently isolated and locked the pipeline out of service. On July 14, 2022, Enterprise initiated activities to remediate petroleum hydrocarbon impact.

A Topographic Map depicting the location of the Site is included as Figure 1, and a Site Vicinity Map is included as Figure 2 in Appendix A.

### 1.2 Project Objective

The primary objective of the closure activities was to reduce constituent of concern (COC) concentrations in the on-site soils to below the applicable NM EMNRD OCD closure criteria.

### 2.0 CLOSURE CRITERIA

The Site is under the jurisdiction of the Jicarilla Apache Nation and is subject to regulatory oversight by the JAN-EPO. Ensolum, LLC (Ensolum) deferred to the New Mexico Administrative Code (NMAC) 19.15.29 *Releases*, as guidance, which establishes investigation and abatement action requirements for oil and gas release sites that are subject to reporting and/or corrective action. The appropriate closure criteria for sites are determined using the siting requirements outlined in Paragraph (4) of Subsection C of 19.15.29.12 NMAC. Ensolum utilized the general site characteristics and information available from NM state agency databases and federal agency geospatial databases to determine the appropriate closure criteria for the Site. Supporting figures and documentation associated with the following Siting bullets are provided in **Appendix B**.

- The NM Office of the State Engineer (OSE) tracks the usage and assignment of water rights and water well installations and records this information in the Water Rights Reporting System (WRRS) database. Water wells and other points of diversion (PODs) are each assigned POD numbers in the database (which is searchable and includes an interactive map). No PODs with recorded depths to water were identified within the same Public Land Survey System (PLSS) section as the Site, and no PODS were identified in the adjacent PLSS sections. (Figure A, Appendix B).
- No cathodic protection wells (CPWs) were identified in the NM EMNRD OCD imaging database within the same PLSS section as the site, and no CPWs were identified in the adjacent sections Figure B (Appendix B).



- The Site is located within 300 feet of a NM EMNRD OCD-defined continuously flowing watercourse or significant watercourse. The Site is approximately 270 feet southeast of an ephemeral wash (Figure C, Appendix B).
- The Site is not located within 200 feet of a lakebed, sinkhole, or playa lake.
- The Site is not located within 300 feet of a permanent residence, school, hospital, institution, or church (Figure D, Appendix B).
- No springs, or private domestic fresh water wells used by less than five households for domestic or stock watering purposes were identified within 500 feet of the Site (Figure E, Appendix B).
- No fresh water wells or springs were identified within 1,000 feet of the Site (Figure E, Appendix B).
- The Site is not located within incorporated municipal boundaries or within a defined municipal fresh water well field covered under a municipal ordinance adopted pursuant to New Mexico Statutes Annotated (NMSA) 1978, Section 3-27-3.
- Based on information identified in the U.S. Fish & Wildlife Service National Wetlands Inventory Wetlands Mapper, the Site is not within 300 feet of a wetland (Figure F, Appendix B).
- Based on information identified in the NM Mining and Minerals Division's Geographic Information System (GIS) Maps and Mine Data database, the Site is not within an area overlying a subsurface mine (**Figure G**, **Appendix B**).
- The Site is not located within an unstable area per Paragraph (6) of Subsection U of 19.15.2.7 NMAC.
- Based on information provided by the Federal Emergency Management Agency (FEMA) National Flood Hazard Layer (NFHL) geospatial database, data is unavailable for the Jicarilla Apache Reservation. Though, it is unlikely the Site is within a 100-year floodplain (Figure H, Appendix B).

Based on available information, the applicable closure criteria for soils remaining in place at the Site include:

Tier I Closure Criteria for Soils Impacted by a Release				
Constituent <sup>1</sup>	Method	Limit		
Chloride	EPA 300.0 or SM4500 CI B	600 mg/kg		
TPH (GRO+DRO+MRO) <sup>2</sup>	EPA SW-846 Method 8015	100 mg/kg		
BTEX <sup>3</sup>	EPA SW-846 Method 8021 or 8260	50 mg/kg		
Benzene	EPA SW-846 Method 8021 or 8260	10 mg/kg		

<sup>&</sup>lt;sup>1</sup> – Constituent concentrations are in milligrams per kilogram (mg/kg).



<sup>&</sup>lt;sup>2</sup> – Total Petroleum Hydrocarbons (TPH). Gasoline Range Organics (GRO). Diesel Range Organics (DRO). Motor Oil/Lube Oil Range Organics (MRO).

<sup>&</sup>lt;sup>3</sup> – Benzene, Toluene, Ethylbenzene, and Total Xylenes (BTEX).

Enterprise Field Services, LLC A New Dawn DK/GL (07/12/22)

### Page 3

#### 3.0 SOIL REMEDIATION ACTIVITIES

On July 14, 2022, Enterprise initiated activities to remediate petroleum hydrocarbon impact resulting from the release. During the remediation and corrective action activities, OFT Construction Inc (OFT), provided heavy equipment and labor support, while Ensolum provided environmental consulting support.

The final primary pipeline excavation measured approximately 23 feet long and 12 feet wide at the maximum extents. The maximum depth of the excavation measured approximately 16 feet bgs. The flow path excavation measured approximately 100 feet long and 35 feet wide at the maximum extents. The maximum depth of the flow path measured approximately five feet bgs. The lithology encountered during the completion of remediation activities consisted primarily of unconsolidated silty sandy clay underlain by sandstone and weathered shale.

Approximately 2,678 cubic yards (yd³) of petroleum hydrocarbon-affected soils were transported to the Envirotech, Inc., (Envirotech) landfarm near Hilltop, NM for disposal/remediation. The executed C-138 solid waste acceptance form is provided in **Appendix C**. The excavation was backfilled with JAN-EPO approved native fill and then contoured to the surrounding grade.

**Figure 3** is a map that identifies approximate soil sample locations and depicts the approximate dimensions of the excavation with respect to the pipeline (**Appendix A**). Photographic documentation of the field activities is included in **Appendix D**.

#### 4.0 SOIL SAMPLING PROGRAM

Ensolum field screened the soil samples from the excavation utilizing a calibrated Dexsil PetroFLAG® hydrocarbon analyzer system and a photoionization detector (PID) fitted with a 10.6 eV lamp to guide excavation extents.

Ensolum's soil sampling program included the collection of 10 composite soil samples (S-1 through S-8, S-1A, and S-5A) from the primary pipeline excavation for laboratory analysis. In addition, 25 composite soil samples (FP-1 through FP-18 and FPW-1 through FPW-7) were collected from the flow path excavation and were submitted for laboratory analysis. The composite samples were comprised of five aliquots each and represent an estimated 200 square foot (ft²) sample area or less per guidelines outlined in Section D of 19.15.29.12 NMAC. Hand tools and an excavator, operated by OFT, were utilized to obtain fresh aliquots from each area of the excavation. Regulatory correspondence is provided in **Appendix E**.

### First Sampling Event

On July 19, 2022, the first sampling event was performed at the Site. A JAN-EPO representative was present during sampling activities. Composite soil sample S-1 (16') was collected from the floor of the primary pipeline excavation. Composite soil samples S-2 (5'-16'), S-3 (0'-16'), S-4 (0'-16'), S-5 (8'-16'), and S-6 (0'-8') were collected from the walls of the primary excavation. Subsequent soil analytical results identified COC concentrations that exceeded the NM EMNRD OCD closure criteria for composite soil samples S-1 and S-5. In response to the excaedances the excavation was extended. Impacted soil associated with samples S-1 and S-5 was removed by excavation and transported to the landfarm for disposal/remediation.

### **Second Sampling Event**

On July 21, 2022, a second sampling event was performed. A JAN-EPO representative was present during sampling activities. Composite soil samples S-1A (17') and S-5A (8'-16') were collected from the excavation to replace samples S-1 and S-5 that had exceeded closure criteria standards. Composite soil samples S-7 (0'-16') and S-8 (0'-16') were collected from the walls of



Closure Report Enterprise Field Services, LLC A New Dawn DK/GL (07/12/22)

the primary pipeline excavation. Composite soil samples FP-1 through FP-8, all with depths of four feet bgs, were collected from the floor of the flow path excavation. Composite soil samples FPW-1 (0' to 4') and FPW-2 (0' to 4') were collected from the walls of the flow path excavation.

### **Third Sampling Event**

On July 27, 2022, a third sampling event was performed. A JAN-EPO representative was present during sampling activities. Composite soil samples FP-9 through FP-18, all with depths of five feet bgs, were collected from the floor of the flow path excavation. Composite soil samples FPW-3 through FPW-7, all with depths of (0'-5'), were collected from the walls of the flow path excavation.

All soil samples were collected and placed in laboratory-prepared glassware. The containers were labeled and sealed using the laboratory-supplied labels and custody seals and were stored on ice in a cooler. The samples were relinquished to the courier for Hall Environmental Analysis Laboratory of Albuquerque, NM, under proper chain-of-custody procedures.

### 5.0 SOIL LABORATORY ANALYTICAL METHODS

The composite soil samples were analyzed for BTEX using Environmental Protection Agency (EPA) SW-846 Method #8021; TPH GRO/DRO/MRO using EPA SW-846 Method #8015; and chlorides using EPA Method #300.0.

The laboratory analytical results are summarized in **Table 1** (**Appendix F**). The laboratory data sheets and executed chain-of-custody forms are provided in **Appendix G**.

### 6.0 SOIL DATA EVALUATION

Ensolum compared the BTEX, TPH, and chloride laboratory analytical results or laboratory practical quantitation limits (PQLs) / reporting limits (RLs) associated with the composite soil samples (S-1A, S-2, S-3, S-4, S-5A, S-6, S-7, S-8, FP-1 through FP-18, and FPW-1 through FPW-7) to the Tier I NM EMNRD OCD closure criteria. The impacted soils associated with composite soil samples S-1 and S-5 were removed from the Site, and therefore, are not included in the following discussion. The laboratory analytical results are summarized in **Table 1** (**Appendix F**).

- The laboratory analytical results for all composite soil samples collected from soils remaining at the Site indicate benzene is not present at concentrations greater than the laboratory PQLs/RLs, which are less than the NM EMNRD OCD closure criteria of 10 mg/kg.
- The laboratory analytical result for composite soil sample S-5A indicates a total BTEX concentration of 0.13 mg/kg, which is below the NM EMNRD OCD closure criteria of 50 mg/kg. The laboratory analytical results for all other composite soil samples collected from soils remaining at the Site indicate total BTEX is not present at concentrations greater than the laboratory PQLs/RLs, which are less than the NM EMNRD OCD closure criteria of 50 mg/kg.
- The laboratory analytical results for composite soil samples S-7, FP-1, and FP-15 indicate combined TPH GRO/DRO/MRO concentrations of 32 mg/kg, 18 mg/kg, and 29 mg/kg, respectively, which are below the NM EMNRD OCD closure criteria of 50 mg/kg. The laboratory analytical results for all other composite soil samples collected from soils remaining at the Site indicate combined TPH GRO/DRO/MRO is not present at concentrations greater than the laboratory PQLs/RLs, which are less than the New Mexico EMNRD OCD closure criteria of 100 mg/kg.



 The laboratory analytical result for composite soil sample S-2 indicates a chloride concentration of 180 mg/kg, which is below the NM EMNRD OCD closure criteria of 600 mg/kg. The laboratory analytical results for all other composite soil samples collected from soils remaining at the Site indicate chloride is not present at concentrations greater than the laboratory PQLs/RLs, which are less than the New Mexico EMNRD OCD closure criteria of 600 mg/kg.

### 7.0 RECLAMATION AND REVEGETATION

The excavation was backfilled with JAN-EPO approved native fill and then contoured to the surrounding grade. Enterprise will re-seed the Site with an approved seeding mixture.

### 8.0 FINDINGS AND RECOMMENDATION

- Thrity-five composite soil samples were collected from the Site. Based on laboratory analytical results for soils remaining at the Site, benzene, total BTEX, combined TPH GRO/DRO/MRO, and chloride concentrations are below the New Mexico EMNRD OCD closure criteria.
- Approximately 2,678 yd<sup>3</sup> of petroleum hydrocarbon-affected soils were transported to the Envirotech landfarm for disposal/remediation. The excavation was backfilled with JAN-EPO approved native fill and then contoured to the surrounding grade.

Based on field observations and laboratory analytical results, no additional investigation or corrective action appears warranted at this time.

### 9.0 STANDARDS OF CARE, LIMITATIONS, AND RELIANCE

### 9.1 Standard of Care

Ensolum's services were performed in accordance with standards customarily provided by a firm rendering the same or similar services in the area during the same time period. Ensolum makes no warranties, express or implied, as to the services performed hereunder. Additionally, Ensolum does not warrant the work of third parties supplying information used in the report (e.g., laboratories, regulatory agencies, or other third parties).

### 9.2 Limitations

Findings, conclusions, and recommendations resulting from these services are based upon information derived from the on-Site activities and other services performed under this scope of work, and it should be noted that this information is subject to change over time. Certain indicators of the presence of hazardous substances, petroleum products, or other constituents may have been latent, inaccessible, unobservable, or not present during these services, and Ensolum cannot represent that the Site contains no hazardous substances, toxic materials, petroleum products, or other latent conditions beyond those identified during the investigation. Environmental conditions at other areas or portions of the Site may vary from those encountered at actual sample locations. Ensolum's findings and recommendation are based solely upon data available to Ensolum at the time of these services.



Page 10 of 103
October 13, 2022

Closure Report Enterprise Field Services, LLC A New Dawn DK/GL (07/12/22)

Page 6

### 9.3 Reliance

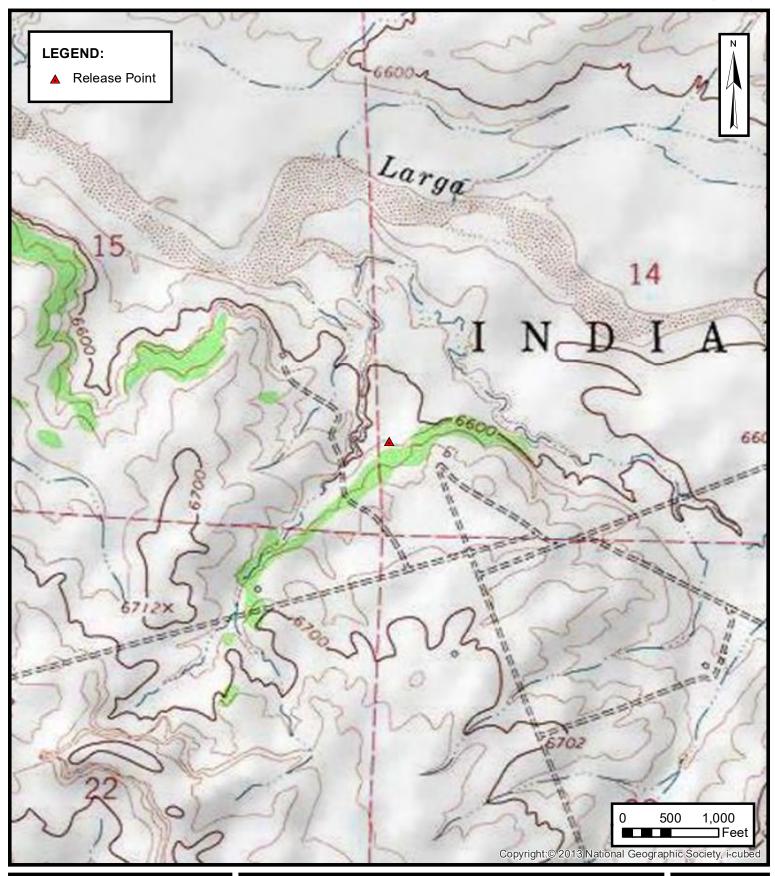
This report has been prepared for the exclusive use of Enterprise, and any authorization for use or reliance by any other party (except a governmental entity having jurisdiction over the Site) is prohibited without the express written authorization of Enterprise and Ensolum. Any unauthorized distribution or reuse is at the client's sole risk. Notwithstanding the foregoing, reliance by authorized parties will be subject to the terms, conditions, and limitations stated in the Closure Report and Ensolum's Master Services Agreement. The limitation of liability defined in the agreement is the aggregate limit of Ensolum's liability to the client.





**APPENDIX A** 

**Figures** 





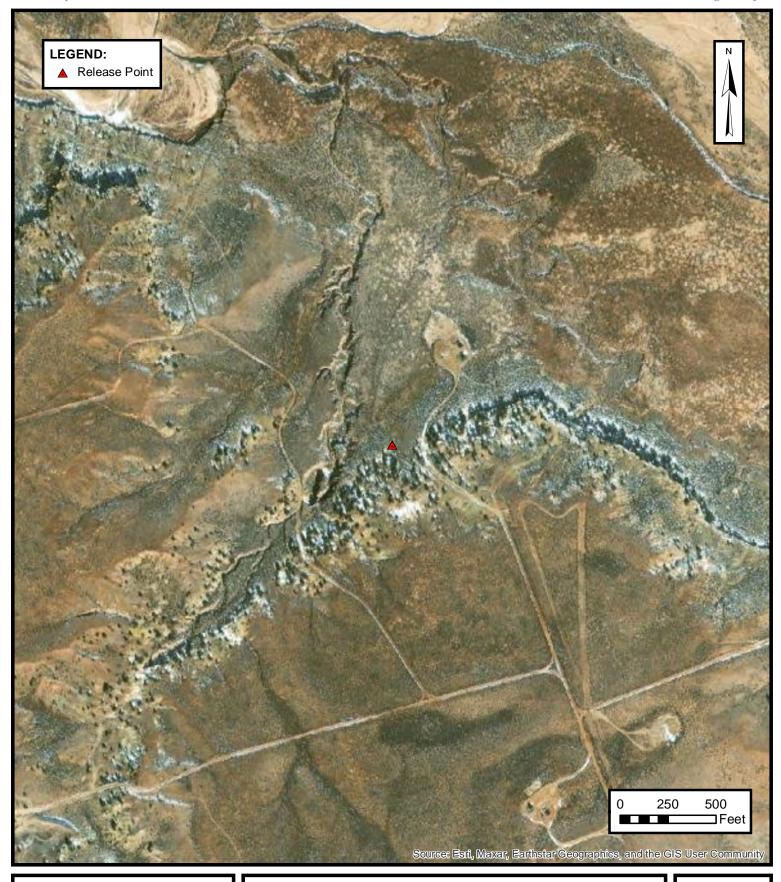
# **TOPOGRAPHIC MAP**

ENTERPRISE FIELD SERVICES, LLC A NEW DAWN DK/GL (07/12/22) Unit Letter M, S14 T24N R5W, Rio Arriba County, New Mexico 36.307095° N, 107.338804° W

PROJECT NUMBER: 05A1226194

**FIGURE** 

1





# SITE VICINITY MAP

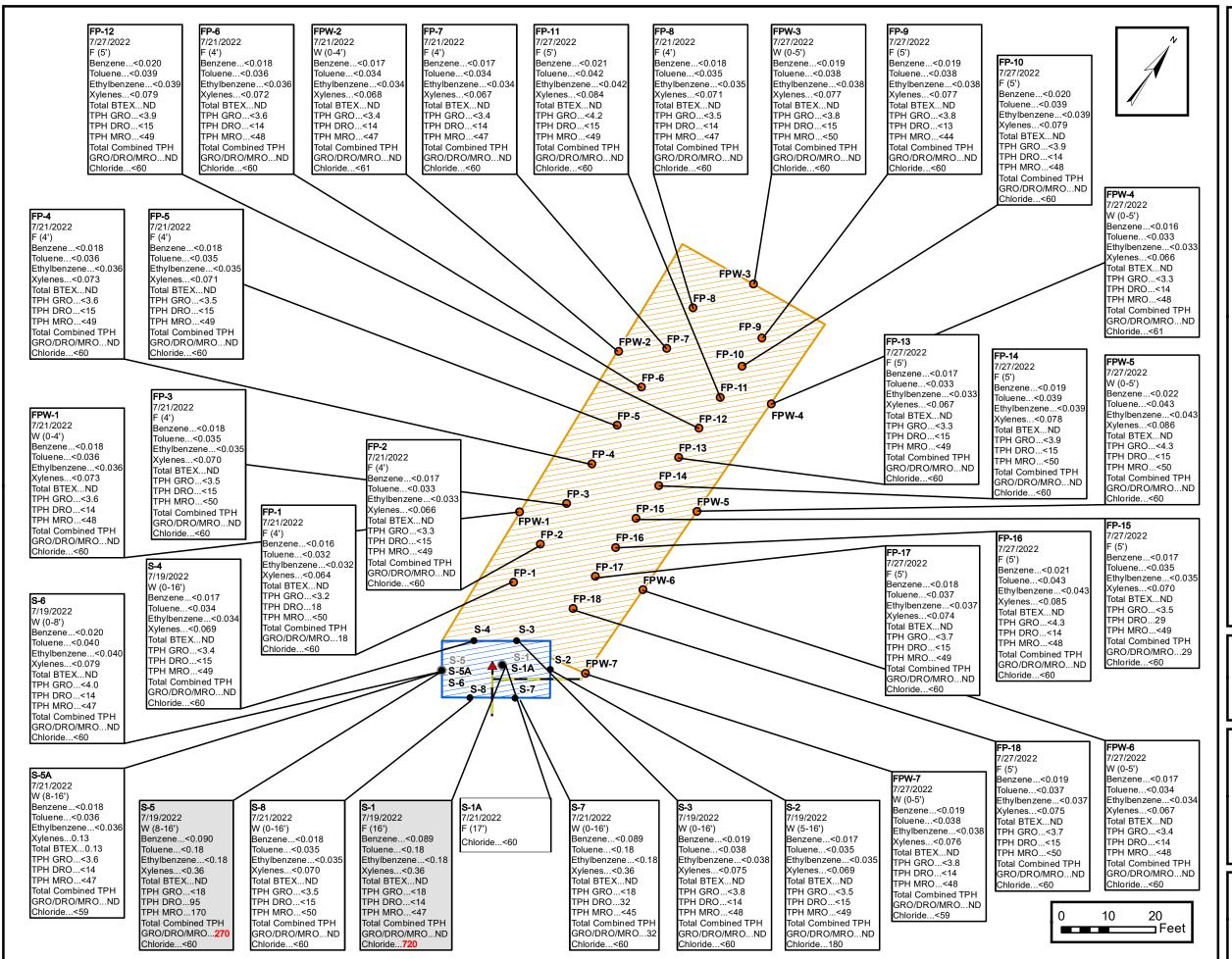
ENTERPRISE FIELD SERVICES, LLC A NEW DAWN DK/GL (07/12/22) Unit Letter M, S14 T24N R5W, Rio Arriba County, New Mexico 36.307095° N, 107.338804° W

PROJECT NUMBER: 05A1226194

**FIGURE** 

2

Received by OCD: 6/12/2023 1:39:59 PM



#### LEGEND:

- Release Point
- Primary Excavation Composite Soil Sample
- Composite Soil Samples Removed by Excavation
- Flow Path Excavation Composite Soil Sample



Extent of Pipeline Excavation



Extent of Flowpath Excavation



A New Dawn DK/GL Pipeline

NOTES: F - Floor Sample W - Wall Sample

All Concentrations Are in mg/Kg

Concentrations in Red Exceed the Applicable NM EMNRD OCD Closure Criteria.

All Depths Are Listed in Feet BGS.

Analytical Callouts in Gray Denote Sampling Location Removed by Excavation.



### SITE MAP WITH SOIL SAMPLE LOCATIONS

ENTERPRISE FIELD SERVICES, LLC A NEW DAWN DK/GL (07/12/22)

Unit Letter M, S14 T24N R5W, Rio Arriba County, New Mexico 36.307095° N. 107.338804° W

#### **FIGURE**

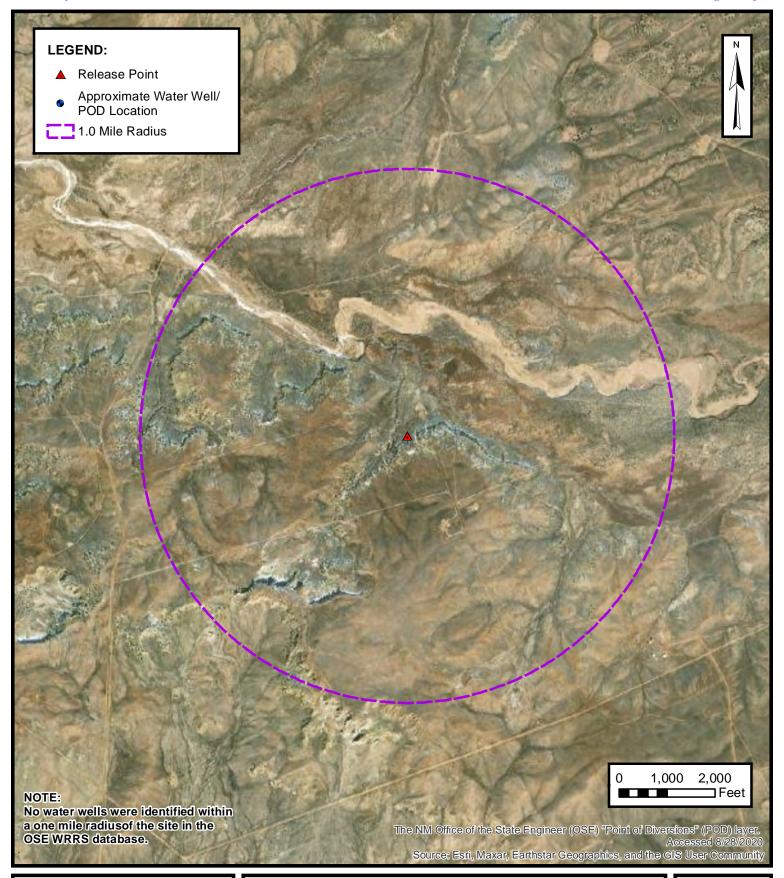
3

PROJECT NUMBER: 05A1226199



# **APPENDIX B**

Siting Figures and Documentation





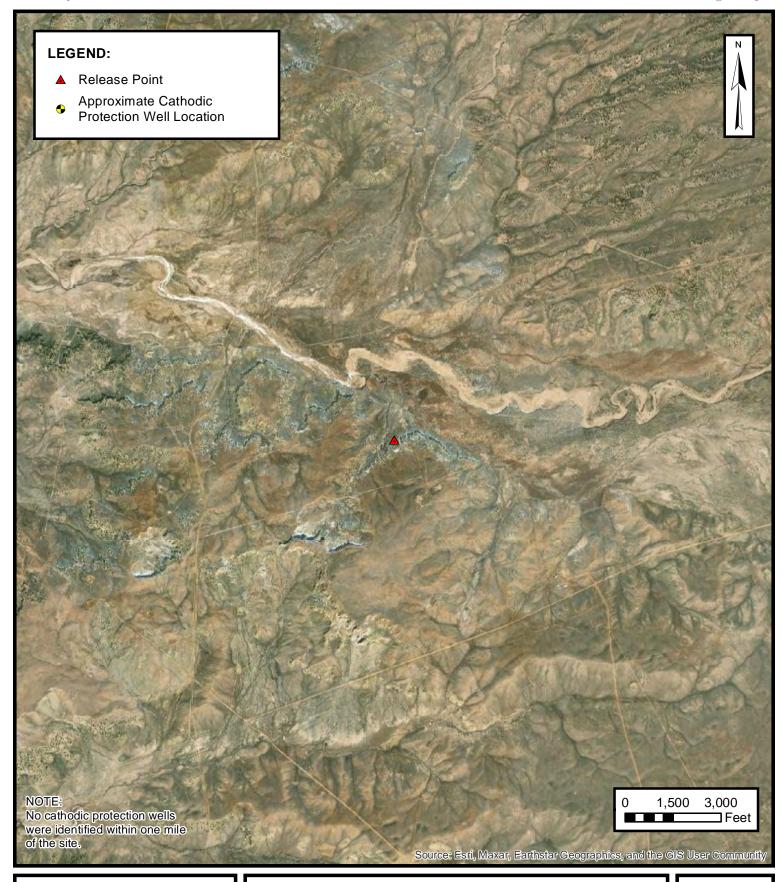
### 1.0 MILE RADIUS WATER WELL/ POD LOCATION MAP

ENTERPRISE FIELD SERVICES, LLC A NEW DAWN DK/GL (07/12/22) Unit Letter M, S14 T24N R5W, Rio Arriba County, New Mexico 36.307095° N, 107.338804° W

PROJECT NUMBER: 05A1226194

FIGURE

A





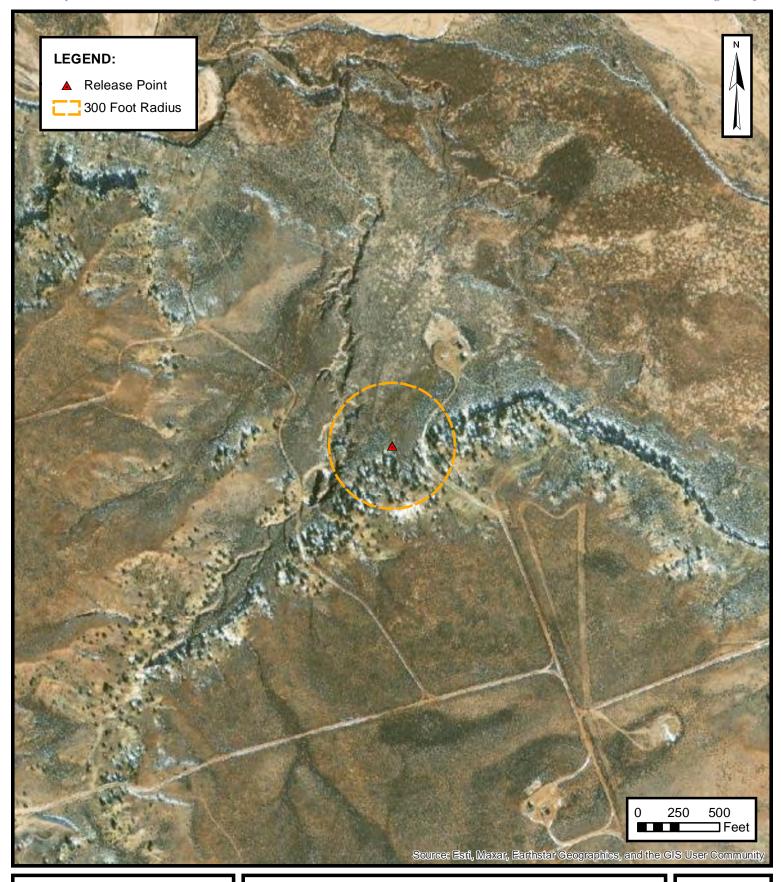
# CATHODIC PROTECTION WELL RECORDED DEPTH TO WATER

ENTERPRISE FIELD SERVICES, LLC A NEW DAWN DK/GL (07/12/22) Unit Letter M, S14 T24N R5W, Rio Arriba County, New Mexico 36.307095° N, 107.338804° W

PROJECT NUMBER: 05A1226194

**FIGURE** 

В





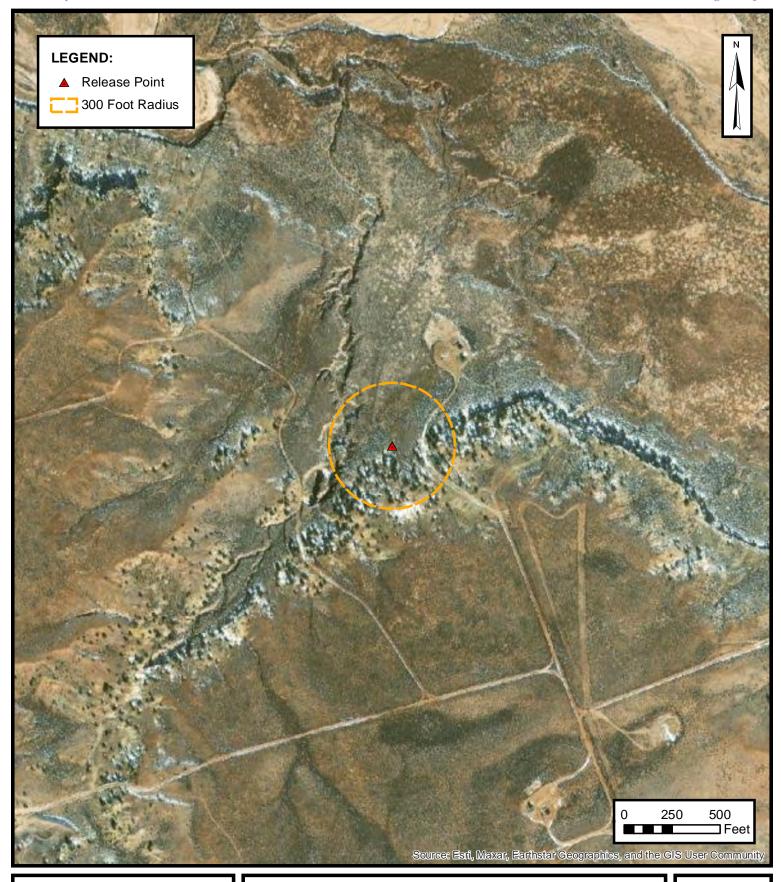
# 300 FOOT RADIUS WATERCOURSE AND DRAINAGE IDENTIFICATION

ENTERPRISE FIELD SERVICES, LLC A NEW DAWN DK/GL (07/12/22) Unit Letter M, S14 T24N R5W, Rio Arriba County, New Mexico 36.307095° N, 107.338804° W

PROJECT NUMBER: 05A1226194

**FIGURE** 

C





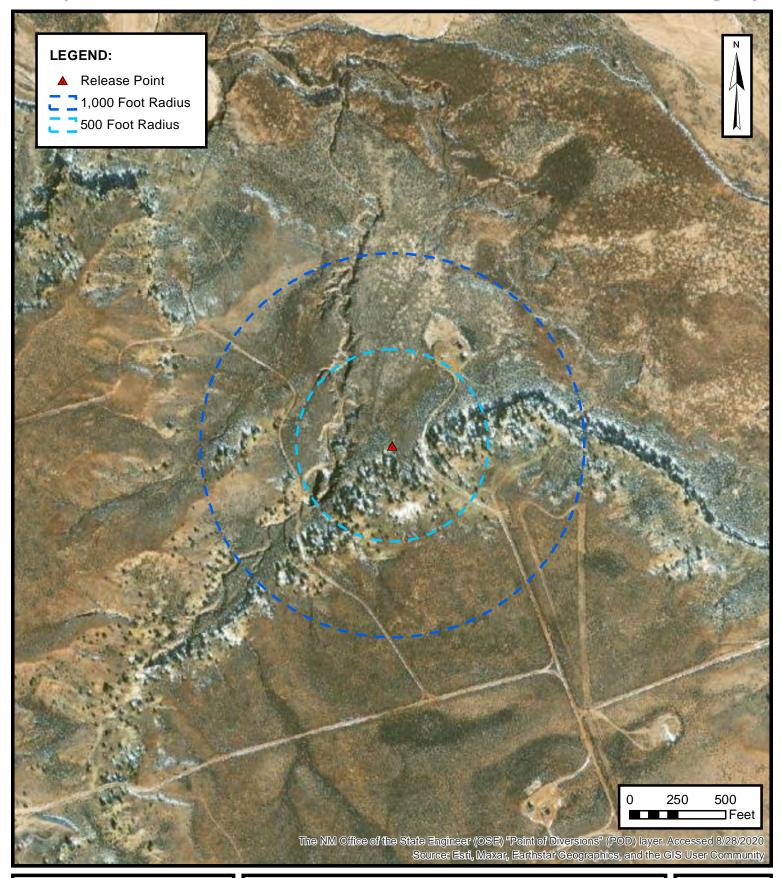
# 300 FOOT RADIUS OCCUPIED STRUCTURE IDENTIFICATION

ENTERPRISE FIELD SERVICES, LLC A NEW DAWN DK/GL (07/12/22) Unit Letter M, S14 T24N R5W, Rio Arriba County, New Mexico 36.307095° N, 107.338804° W

PROJECT NUMBER: 05A1226194

**FIGURE** 

D





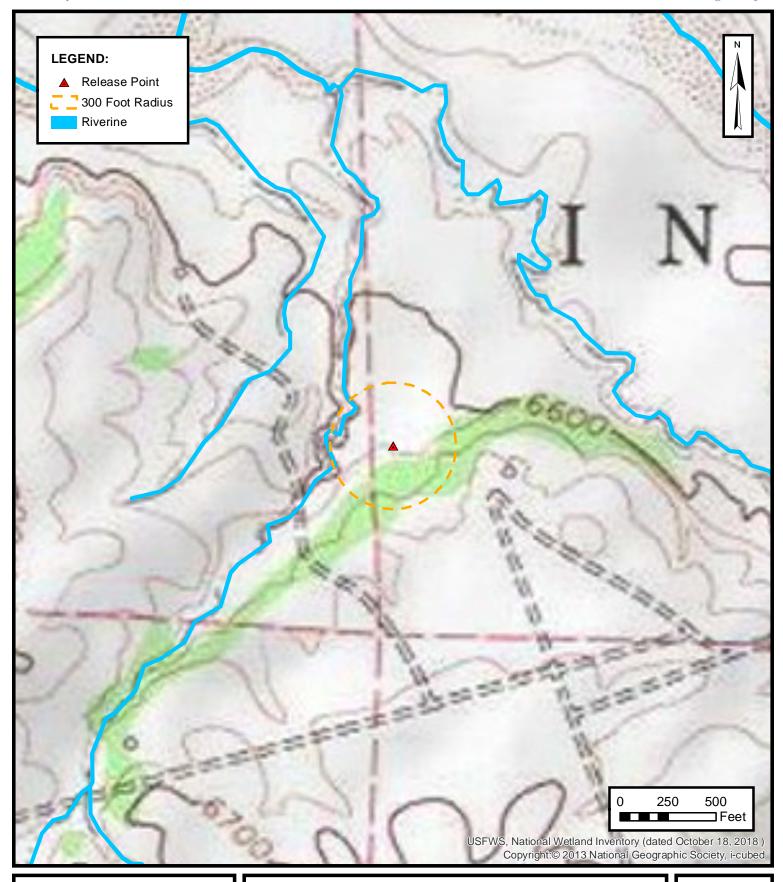
### WATER WELL AND NATURAL SPRING LOCATION

ENTERPRISE FIELD SERVICES, LLC A NEW DAWN DK/GL (07/12/22) Unit Letter M, S14 T24N R5W, Rio Arriba County, New Mexico 36.307095° N, 107.338804° W

PROJECT NUMBER: 05A1226194

FIGURE

Ε





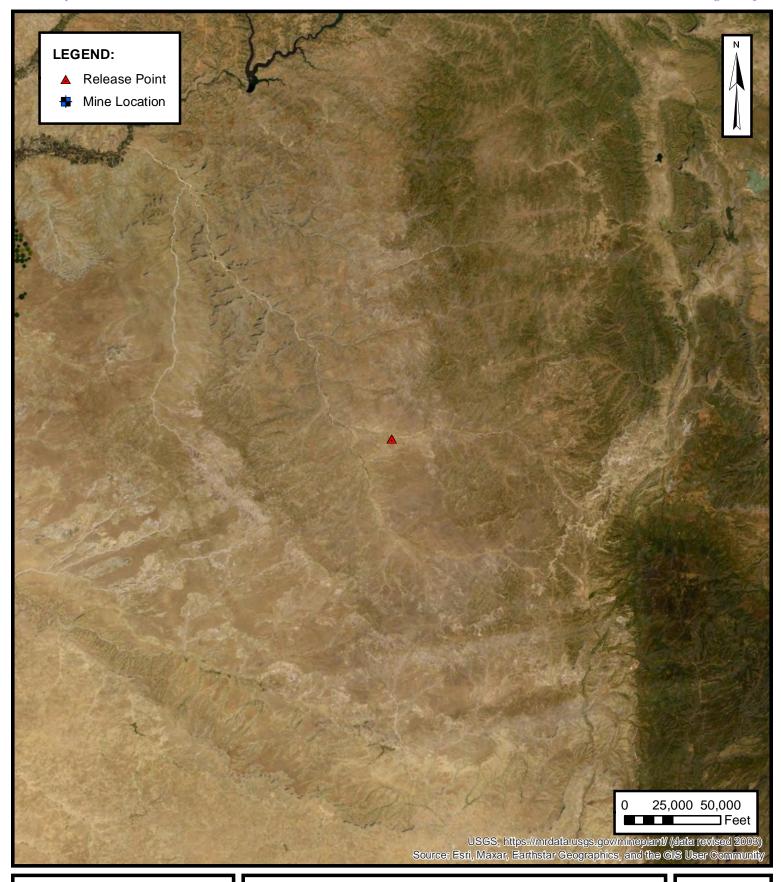
## **WETLANDS**

ENTERPRISE FIELD SERVICES, LLC A NEW DAWN DK/GL (07/12/22) Unit Letter M, S14 T24N R5W, Rio Arriba County, New Mexico 36.307095° N, 107.338804° W

PROJECT NUMBER: 05A1226194

**FIGURE** 

F





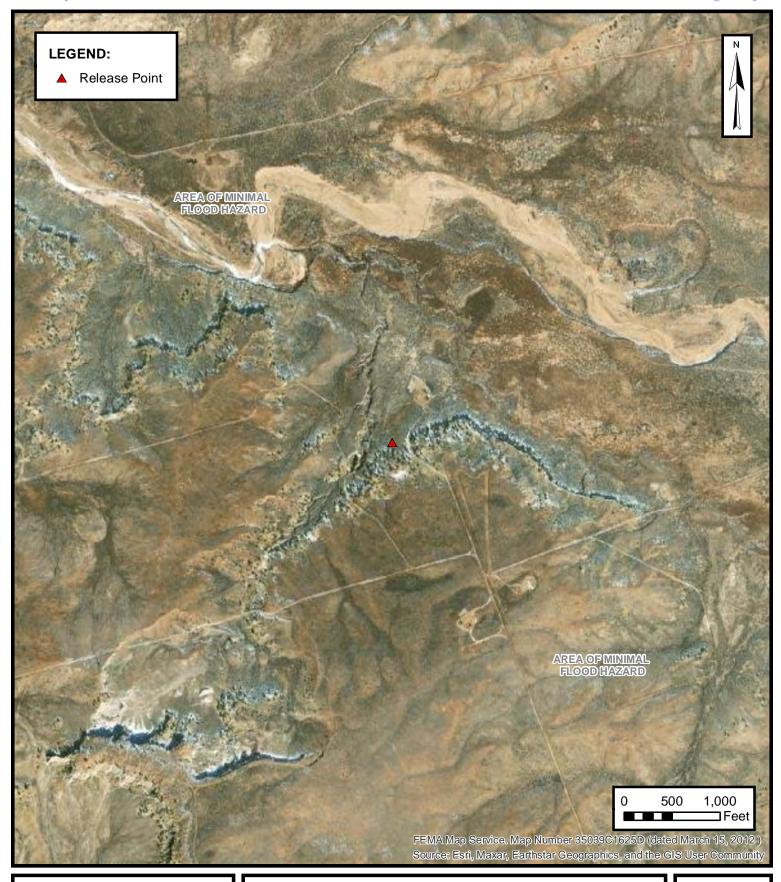
# MINES, MILLS AND QUARRIES

ENTERPRISE FIELD SERVICES, LLC A NEW DAWN DK/GL (07/12/22) Unit Letter M, S14 T24N R5W, Rio Arriba County, New Mexico 36.307095° N, 107.338804° W

PROJECT NUMBER: 05A1226194

**FIGURE** 

G





### 100-YEAR FLOOD PLAIN MAP

ENTERPRISE FIELD SERVICES, LLC A NEW DAWN DK/GL (07/12/22) Unit Letter M, S14 T24N R5W, Rio Arriba County, New Mexico 36.307095° N, 107.338804° W

PROJECT NUMBER: 05A1226194

**FIGURE** 

Н



# New Mexico Office of the State Engineer Water Column/Average Depth to Water

No records found.

**PLSS Search:** 

13, 15, 22, 23,

24



# **APPENDIX C**

Executed C-138 Solid Waste Acceptance Form

District I
1625 N. French Dr., Hobbs, NM 88240
District II
1301 W. Grand Avenue, Artesia, NM 88210
District III
1000 Rio Brazos Road, Aztec, NM 87410
District IV
1220 S. St. Francis Dr., Santa Fe, NM 87505

State of New Mexico
Energy Minerals and Natural Resources
Oil Conservation Division

1220 South St. Francis Dr. Santa Fe, NM 87505 Form C-138 Revised 08/01/11

\*Surface Waste Management Facility Operator and Generator shall maintain and make this documentation available for Division inspection.

1220 S. St. 1 Idileis 21., Sailta 1 C, 14141 67303	Santa i e,	1111 01303		9 103 1-1125	
REQUES	T FOR APPROVAL	TO ACCE	PT SOLII	) WASTE	
1. Generator Name and Address: Enterprise Field Services, LLC, 614	Reilly Ave, Farmington NM	87401		PayKey: EM20767 PM: Dwayne Dixon AFE: Pending	
2. Originating Site: A New Dawn DK/GL/Lateral 2C					
3. Location of Material (Street Add UL -M Section 14 T24N R5W;	36.307095, -107.33880			July 2022	
4. Source and Description of Waste: Source: Remediation activities associated with a natural gas pipeline leak.  Description: Hydrocarbon/Condensate impacted soil associated natural gas pipeline release.  Estimated Volume 50 yd / bbls Known Volume (to be entered by the operator at the end of the haul)					
5. GENER	RATOR CERTIFICATION S	STATEMENT O	F WASTE ST	ATUS	
I, Thomas Long, representati Generator Signature certify that according to the Resource C regulatory determination, the above des	ve or authorized agent for Ente	erprise Products C	perating do her	reby	
RCRA Exempt: Oil field wastes generated from oil and gas exploration and production operations and are not mixed with non-exempt waste.  **Operator Use Only: Waste Acceptance Frequency   Monthly   Weekly   Per Load**					
RCRA Non-Exempt: Oil field waste which is non-hazardous that does not exceed the minimum standards for waste hazardous by characteristics established in RCRA regulations, 40 CFR 261.21-261.24, or listed hazardous waste as defined in 40 CFR, part 261, subpart D, as amended. The following documentation is attached to demonstrate the above-described waste is non-hazardous. (Check the appropriate items)					
☐ MSDS Information ☐ RCRA Ha	azardous Waste Analysis 🛚	Process Knowled	lge 🔲 Other (	(Provide description in Box 4)	
GENERATOR 19.15.36.15 WASTE TESTING CERTIFICATION STATEMENT FOR LANDFARMS					
I, Thomas Long 7-13-2022, Generator Signature the required testing/sign the Generator	representative for Enterprise P	Products Operatin	g authorizes <u>En</u>	virotech, Inc. to complete	
I, <u>Cavea</u> <u>Crabines</u> , represe representative samples of the oil field v have been found to conform to the spec of the representative samples are attach 19.15.36 NMAC.	ific requirements applicable to	landfarms pursua	ant to Section 1		
5. Transporter: TBD			_		
OCD Permitted Surface Waste Mana	gement Facility			· · · · · · · · · · · · · · · · · · ·	
Name and Facility Permit #: Envir Address of Facility: Hilltop, NM Method of Treatment and/or Dispos.  Evaporation		Facility * Permit	#: <b>NM 01-001</b>	1 Dther	
Waste Acceptance Status:	☐ APPROVED	☐ DE	NIED (Must Be	e Maintained As Permanent Record)	

TITLE: Enviro Managen
TELEPHONE NO.:

505-632-0615

aste Management Facility Authorized Agent

PRINT NAME: 4



# APPENDIX D

Photographic Documentation

Closure Report Enterprise Field Services, LLC A New Dawn DK/GL (07/12/22) Ensolum Project No. 05A1226199



# Photograph 1

Photograph Description: View of the inprocess excavation activities.



# Photograph 2

Photograph Description: View of the inprocess excavation activities.



# Photograph 3

Photograph Description: View of the inprocess excavation activities.



Closure Report Enterprise Field Services, LLC A New Dawn DK/GL (07/12/22) Ensolum Project No. 05A1226199



# Photograph 4

Photograph Description: View of the final pipeline excavation.



# Photograph 5

Photograph Description: View of the final flow path excavation.



# Photograph 6

Photograph Description: View of the site after initial restoration.



# **SITE PHOTOGRAPHS**

Closure Report Enterprise Field Services, LLC A New Dawn DK/GL (07/12/22) Ensolum Project No. 05A1226199



# Photograph 7

Photograph Description: View of the site after initial restoration.





# **APPENDIX E**

Regulatory Correspondence

From: Kyle Summers

To: Chad D"Aponti

Cc: Ranee Deechilly

**Subject:** FW: [EXTERNAL] Re: A New Dawn DK/GL - UL -M Section 14 T24N R5W; 36.307095°, -107.338804

**Date:** Tuesday, July 26, 2022 10:27:29 AM

Attachments: <u>image003.png</u>

image004.png image005.png



# **Kyle Summers** Principal

903-821-5603 Ensolum, LLC

in f 💆

**From:** Long, Thomas <tjlong@eprod.com> **Sent:** Tuesday, July 26, 2022 10:17 AM

**To:** Yahoo Warning <kcmanwell@yahoo.com>

Summers < ksummers@ensolum.com>

Subject: FW: [EXTERNAL] Re: A New Dawn DK/GL - UL -M Section 14 T24N R5W; 36.307095°,

-107.338804

### [ \*\*EXTERNAL EMAIL\*\*]

Keith,

This email is a notification that Enterprise will be collecting soil samples for laboratory analysis tomorrow July 27, 2022 at 10:00 a.m. If you have any questions, please call or email.

Thomas J. Long
Senior Environmental Scientist
Enterprise Products Company
614 Reilly Ave.
Farmington, New Mexico 87401
505-599-2286 (office)
505-215-4727 (Cell)
tilong@eprod.com



From: Long, Thomas

Sent: Monday, July 25, 2022 7:25 AM

**To:** 'Yahoo Warning' < <a href="mailto:kcmanwell@yahoo.com">kcmanwell@yahoo.com</a>>

**Cc:** Kyle Summers < <a href="mailto:ksummers@ensolum.com">ksummers@ensolum.com</a>>; Stone, Brian < <a href="mailto:bmstone@eprod.com">bmstone@eprod.com</a>>; 'Velez,

Nelson, EMNRD' < Nelson. Velez@state.nm.us >

Subject: FW: [EXTERNAL] Re: A New Dawn DK/GL - UL -M Section 14 T24N R5W; 36.307095°,

-107.338804

Keith,

I forgot to attach the second map.

Thomas J. Long
Senior Environmental Scientist
Enterprise Products Company
614 Reilly Ave.
Farmington, New Mexico 87401
505-599-2286 (office)
505-215-4727 (Cell)
tilong@eprod.com



**From:** Long, Thomas

**Sent:** Monday, July 25, 2022 7:24 AM

To: 'Yahoo Warning' < <a href="mailto:kcmanwell@yahoo.com">kcmanwell@yahoo.com</a>>

Cc: Stone, Brian < bmstone@eprod.com >; 'Velez, Nelson, EMNRD' < Nelson. Velez@state.nm.us >; Kyle

Summers < ksummers@ensolum.com>

Subject: RE: [EXTERNAL] Re: A New Dawn DK/GL - UL -M Section 14 T24N R5W; 36.307095°,

-107.338804

Keith,

Please find the attached site map and lab report for the A New Dawn DK/GL. Remediation of the excavation is complete. Half of the flow path is remediated. We still have the second half of the flow path to complete. We are continuing that remediation today. If you have any questions, please call or email.

Thomas J. Long
Senior Environmental Scientist
Enterprise Products Company
614 Reilly Ave.
Farmington, New Mexico 87401
505-599-2286 (office)
505-215-4727 (Cell)
tilong@eprod.com



**From:** Yahoo Warning <<u>kcmanwell@yahoo.com</u>>

**Sent:** Thursday, July 21, 2022 9:24 AM **To:** Long, Thomas < tilong@eprod.com>

Subject: Re: [EXTERNAL] Re: A New Dawn DK/GL - UL -M Section 14 T24N R5W; 36.307095°,

-107.338804

# [Use caution with links/attachments]

Thomas Long,

After review of proposed plan to continue with further excavation, JANEPO is in agreement and will continue along with job at hand, thank you for the information.

K.C. Manwell

On Thursday, July 21, 2022, 07:30:18 AM MDT, Long, Thomas < tilong@eprod.com > wrote:

Keith,

Please find the attached site sketch and lab report for the A New Dawn DK/GL excavation. All sample results are below Tier I remediation standards except S-1 with 720 ppm Chloride and S-5 with 265 ppm TPH (95 ppm DRO and 170 ppm MRO). Enterprise will remove the dogleg from the excavation and continue to remediate on the east side wall, the southern side wall and the base of the excavation by excavating additional soil/sandstone. The side walls and base are hard sandstone, if excavation efforts are not successful after resampling, Enterprise requests an in-situ treat of potassium permanganate solution to the areas of the excavation that exceed remediation standards. If you have any questions, please call or email.

Thomas J. Long

Senior Environmental Scientist

**Enterprise Products Company** 

614 Reilly Ave.

Farmington, New Mexico 87401

505-599-2286 (office)

505-215-4727 (Cell)

tilong@eprod.com



From: Long, Thomas

Sent: Tuesday, July 19, 2022 10:22 AM

To: 'Yahoo Warning' < kcmanwell@yahoo.com>

Cc: Stone, Brian < bmstone@eprod.com >; 'Velez, Nelson, EMNRD' < Nelson.Velez@state.nm.us >; Kyle

Summers < ksummers@ensolum.com >

Subject: RE: [EXTERNAL] Re: A New Dawn DK/GL - UL -M Section 14 T24N R5W; 36.307095°,

-107.338804

Keith,

This email is a follow up to our onsite conversation. Enterprise will be collecting soil samples for laboratory analysis this morning for closure and to evaluate contaminant concentrations to determine if additional remediation is required. If you have any questions, please call or email.

Thomas J. Long

Senior Environmental Scientist

**Enterprise Products Company** 

614 Reilly Ave.

Farmington, New Mexico 87401

505-599-2286 (office)

505-215-4727 (Cell)

tjlong@eprod.com



From: Yahoo Warning <a href="mailto:kcmanwell@yahoo.com">kcmanwell@yahoo.com</a> Sent: Wednesday, July 13, 2022 1:01 PM

To: Long, Thomas < tilong@eprod.com >

Subject: [EXTERNAL] Re: A New Dawn DK/GL - UL -M Section 14 T24N R5W; 36.307095°,

-107.338804

[Use caution with links/attachments]

After review of proposed plan for A New Dawn DK/GL-UL-M, JANEPO Will issue Enterprise Production approval of plan submitted. Keep in mind that the plan should remain in draft until closure due to the fact that unforeseen circumstances might occur. JANEPO request that Enterprise Production stick to the plan as submitted,

Thank You,

K.C. MANWELL

On Wednesday, July 13, 2022, 08:57:22 AM MDT, Long, Thomas < tilong@eprod.com > wrote:

Keith.

Please find the attached remediation plan for the A New Dawn DK/GL release site. We cleaned up the surface impacts yesterday. Remediation will begin today or tomorrow. I will keep you informed will sampling will occur.

Thomas J. Long

Senior Environmental Scientist

**Enterprise Products Company** 

614 Reilly Ave.

Farmington, New Mexico 87401

505-599-2286 (office)

505-215-4727 (Cell)

#### tilong@eprod.com



From: Long, Thomas

Sent: Tuesday, July 12, 2022 2:32 PM

**To:** 'Yahoo Warning' <<u>kcmanwell@yahoo.com</u>> **Cc:** Stone, Brian <<u>bmstone@eprod.com</u>>

Subject: A New Dawn DK/GL - UL -M Section 14 T24N R5W; 36.307095°, -107.338804

Keith,

This email is a notification that Enterprise had a release of natural gas and condensate on the A New Dawn DK/GL today at approximately 1:00 p.m. An area for approximately 50 feet by 50 feet was affected by the released fluids. The pipeline is was isolated, depressurized, locked and tagged out. No washes affected. Enterprise is mobilizing a crew to recover the fluids as much as practicable. I will submit a remediation plan prior to the repair and remediation activities. If you have any questions, please call or email

Thomas J. Long

Senior Environmental Scientist

**Enterprise Products Company** 

614 Reilly Ave.

Farmington, New Mexico 87401

505-599-2286 (office)

505-215-4727 (Cell)

tilong@eprod.com



This message (including any attachments) is confidential and intended for a specific individual and purpose. If you are not the intended recipient, please notify the sender immediately and delete this message.



# **APPENDIX F**

Table 1 – Soil Analytical Summary

# **E N S O L U M**

	TABLE 1 A New Dawn DK/GL (07/12/22) SOIL ANALYTICAL SUMMARY													
								22)						
Sample I.D.	Date	Sample Type	Sample Depth	Benzene	Toluene	Ethylbenzene	Xylenes	Total BTEX <sup>1</sup>	TPH GRO	TPH DRO	TPH MRO	Total Combined TPH	Chloride	
		C- Composite G - Grab	(feet)	(mg/kg)	(mg/kg)	(mg/kg)	(mg/kg)	(mg/kg)	(mg/kg)	(mg/kg)	(mg/kg)	(GRO/DRO/MRO) <sup>1</sup> (mg/kg)	(mg/kg)	
	Depa	neral & Natural R artment on Closure Crite		10	NE	NE	NE	50	NE	NE	NE	100	600	
			Comp	osite Soil Sam <sub>l</sub>	oles Removed b	oy Excavation an	d Transported	to the Landfarm	for Diposal/Re	mediation				
S-1	7.19.22	С	16	<0.089	<0.18	<0.18	<0.36	ND	<18	<14	<47	ND	720	
S-5	7.19.22	С	8 to 16	<0.090	<0.18	<0.18	<0.36	ND	<18	95	170	270	<60	
					Prim	nary Excavation (	Composite Soil	Samples						
S-1A	7.21.22	С	17	NA	NA	NA	NA	NA	NA	NA	NA	NA	<60	
S-2	7.19.22	С	5 to 16	<0.017	<0.035	<0.035	<0.069	ND	<3.5	<15	<49	ND	180	
S-3	7.19.22	С	0 to 16	<0.019	<0.038	<0.038	<0.075	ND	<3.8	<14	<48	ND	<60	
S-4	7.19.22	С	0 to 16	<0.017	<0.034	<0.034	<0.069	ND	<3.4	<15	<49	ND	<60	
S-5A	7.21.22	С	8 to 16	<0.018	<0.036	<0.036	0.13	0.13	<3.6	<14	<47	ND	<59	
S-6	7.19.22	С	0 to 8	<0.020	<0.040	<0.040	<0.079	ND	<4.0	<14	<47	ND	<60	
S-7	7.21.22	С	0 to 16	<0.089	<0.18	<0.18	<0.36	ND	<18	32	<45	32	<60	
S-8	7.21.22	С	0 to 16	<0.018	<0.035	<0.035	<0.070	ND	<3.5	<15	<50	ND	<60	
					Flow	Path Excavation	Composite So	il Samples						
FP-1	7.21.22	С	4	<0.016	<0.032	<0.032	<0.064	ND	<3.2	18	<50	18	<60	
FP-2	7.21.22	С	4	<0.017	<0.033	<0.033	<0.066	ND	<3.3	<15	<49	ND	<60	
FP-3	7.21.22	С	4	<0.018	<0.035	<0.035	<0.070	ND	<3.5	<15	<50	ND	<60	
FP-4	7.21.22	С	4	<0.018	<0.036	<0.036	<0.073	ND	<3.6	<15	<49	ND	<60	
FP-5	7.21.22	С	4	<0.018	<0.035	<0.035	<0.071	ND	<3.5	<15	<49	ND	<60	
FP-6	7.21.22	С	4	<0.018	<0.036	<0.036	<0.072	ND	<3.6	<14	<48	ND	<60	
FP-7	7.21.22	С	4	<0.017	<0.034	<0.034	<0.067	ND	<3.4	<14	<47	ND	<60	
FP-8	7.21.22	С	4	<0.018	<0.035	<0.035	<0.071	ND	<3.5	<14	<47	ND	<60	
FP-9	7.27.22	С	5	<0.019	<0.038	<0.038	<0.077	ND	<3.8	<13	<44	ND	<60	
FP-10	7.27.22	С	5	<0.020	<0.039	<0.039	<0.079	ND	<3.9	<14	<48	ND	<60	
FP-11	7.27.22	С	5	<0.021	<0.042	<0.042	<0.084	ND	<4.2	<15	<49	ND	<60	
FP-12	7.27.22	С	5	<0.020	<0.039	<0.039	<0.079	ND	<3.9	<15	<49	ND	<60	
FP-13	7.27.22	С	5	<0.017	<0.033	<0.033	<0.067	ND	<3.3	<15	<49	ND	<60	

**ENSOLUM** 

# TABLE 1 A New Dawn DK/GL (07/12/22) SOIL ANALYTICAL SUMMARY

Sample I.D.	Date	Sample Type  C- Composite G - Grab	Sample Depth (feet)	Benzene (mg/kg)	Toluene (mg/kg)	Ethylbenzene (mg/kg)	Xylenes (mg/kg)	Total BTEX <sup>1</sup> (mg/kg)	TPH GRO (mg/kg)	TPH DRO (mg/kg)	TPH MRO (mg/kg)	Total Combined TPH (GRO/DRO/MRO) <sup>1</sup> (mg/kg)	Chloride (mg/kg)
	Depa	ieral & Natural R rtment on Closure Crite		10	NE	NE	NE	50	NE	NE	NE	100	600
FP-14	7.27.22	C 5 C 5		<0.019	<0.039	<0.039	<0.078	ND	<3.9	<15	<50	ND	<60
FP-15	7.27.22	С	5	<0.017	<0.035	<0.035	<0.070	ND	<3.5	29	<49	29	<60
FP-16	7.27.22	С	5	<0.021	<0.043	<0.043	<0.085	ND	<4.3	<14	<48	ND	<60
FP-17	7.27.22	С	5	<0.018	<0.037	<0.037	<0.074	ND	<3.7	<15	<49	ND	<60
FP-18	7.27.22	С	5	<0.019	<0.037	<0.037	<0.075	ND	<3.7	<15	<50	ND	<60
FPW-1	7.21.22	С	0 to 4	<0.018	<0.036	<0.036	<0.073	ND	<3.6	<14	<48	ND	<60
FPW-2	7.21.22	С	0 to 4	<0.017	<0.034	<0.034	<0.068	ND	<3.4	<14	<47	ND	<61
FPW-3	7.27.22	С	0 to 5	<0.019	<0.038	<0.038	<0.077	ND	<3.8	<15	<50	ND	<60
FPW-4	7.27.22	С	0 to 5	<0.016	<0.033	<0.033	<0.066	ND	<3.3	<14	<48	ND	<61
FPW-5	7.27.22	С	0 to 5	<0.022	<0.043	<0.043	<0.086	ND	<4.3	<15	<50	ND	<60
FPW-6	7.27.22	С	0 to 5	<0.017	<0.034	<0.034	<0.067	ND	<3.4	<14	<48	ND	<60
FPW-7	7.27.22	С	0 to 5	<0.019	<0.038	<0.038	<0.076	ND	<3.8	<14	<48	ND	<59

Note: Concentrations in **bold** and yellow exceed the applicable NM EMNRD Closure Criteria

ND = Not Detected above the Practical Quantitation Limits (PQLs) or Reporting Limits (RLs)

NA = Not Analyzed

NE = Not established

mg/kg = milligram per kilogram

BTEX = Benzene, Toluene, Ethylbenzene, and Xylenes

TPH = Total Petroleum Hydrocarbons

GRO = Gasoline Range Organics

DRO = Diesel Range Organics

MRO = Motor Oil/Lube Oil Range Organics

<sup>1 =</sup> Total combined concentrations are rounded to two (2) significant figures to match the laboratory resolution of the individual constituents.



# **APPENDIX G**

Laboratory Data Sheets & Chain of Custody Documentation



Hall Environmental Analysis Laboratory 4901 Hawkins NE Albuquerque, NM 87109 TEL: 505-345-3975 FAX: 505-345-4107 Website: www.hallenvironmental.com

July 29, 2022

**Kyle Summers ENSOLUM** 606 S. Rio Grande Suite A Aztec, NM 87410

TEL: (903) 821-5603

FAX:

RE: A New Dawn DK GL

OrderNo.: 2207918

#### Dear Kyle Summers:

Hall Environmental Analysis Laboratory received 6 sample(s) on 7/20/2022 for the analyses presented in the following report.

These were analyzed according to EPA procedures or equivalent. To access our accredited tests please go to www.hallenvironmental.com or the state specific web sites. In order to properly interpret your results, it is imperative that you review this report in its entirety. See the sample checklist and/or the Chain of Custody for information regarding the sample receipt temperature and preservation. Data qualifiers or a narrative will be provided if the sample analysis or analytical quality control parameters require a flag. When necessary, data qualifiers are provided on both the sample analysis report and the QC summary report, both sections should be reviewed. All samples are reported, as received, unless otherwise indicated. Lab measurement of analytes considered field parameters that require analysis within 15 minutes of sampling such as pH and residual chlorine are qualified as being analyzed outside of the recommended holding time.

Please don't hesitate to contact HEAL for any additional information or clarifications.

ADHS Cert #AZ0682 -- NMED-DWB Cert #NM9425 -- NMED-Micro Cert #NM0901

Sincerely,

Andy Freeman

Laboratory Manager

Indes

4901 Hawkins NE

Albuquerque, NM 87109

Lab Order **2207918**Date Reported: **7/29/2022** 

# Hall Environmental Analysis Laboratory, Inc.

CLIENT: ENSOLUM Client Sample ID: S-1

 Project:
 A New Dawn DK GL
 Collection Date: 7/19/2022 10:30:00 AM

 Lab ID:
 2207918-001
 Matrix: MEOH (SOIL)
 Received Date: 7/20/2022 6:50:00 AM

Result **RL Oual Units DF** Date Analyzed **Batch** Analyses **EPA METHOD 300.0: ANIONS** Analyst: JTT Chloride 720 60 mg/Kg 20 7/20/2022 10:07:59 AM 68909 **EPA METHOD 8015M/D: DIESEL RANGE ORGANICS** Analyst: ED Diesel Range Organics (DRO) ND 14 mg/Kg 7/20/2022 10:59:36 AM 68906 ND Motor Oil Range Organics (MRO) 47 mg/Kg 1 7/20/2022 10:59:36 AM 68906 Surr: DNOP 55.0 51.1-141 %Rec 1 7/20/2022 10:59:36 AM 68906 **EPA METHOD 8015D: GASOLINE RANGE** Analyst: NSB Gasoline Range Organics (GRO) ND 7/20/2022 8:54:59 AM G89634 18 mg/Kg 5 Surr: BFB 98.6 37.7-212 %Rec 5 7/20/2022 8:54:59 AM G89634 **EPA METHOD 8021B: VOLATILES** Analyst: NSB B89634 ND 0.089 mg/Kg 7/20/2022 8:54:59 AM Benzene 5 Toluene ND 0.18 mg/Kg 7/20/2022 8:54:59 AM B89634 Ethylbenzene ND 0.18 mg/Kg 5 7/20/2022 8:54:59 AM B89634 Xylenes, Total ND 0.36 mg/Kg 5 7/20/2022 8:54:59 AM B89634 Surr: 4-Bromofluorobenzene 70-130 B89634 98.5 %Rec 7/20/2022 8:54:59 AM

Refer to the QC Summary report and sample login checklist for flagged QC data and preservation information.

Qualifiers:

- \* Value exceeds Maximum Contaminant Level.
- D Sample Diluted Due to Matrix
- H Holding times for preparation or analysis exceeded
- ND Not Detected at the Reporting Limit
- PQL Practical Quanitative Limit
- S % Recovery outside of range due to dilution or matrix interference
- B Analyte detected in the associated Method Blank
- E Estimated value
- J Analyte detected below quantitation limits
- P Sample pH Not In Range
- RL Reporting Limit

Page 1 of 10

# **Analytical Report**

Lab Order **2207918**Date Reported: **7/29/2022** 

# Hall Environmental Analysis Laboratory, Inc.

Client Sample ID: S-2

**Project:** A New Dawn DK GL Collection Date: 7/19/2022 10:35:00 AM

**Lab ID:** 2207918-002 **Matrix:** MEOH (SOIL) **Received Date:** 7/20/2022 6:50:00 AM

Analyses	Result	RL	Qual Units	DF	Date Analyzed	Batch
EPA METHOD 300.0: ANIONS					Analyst	: JTT
Chloride	180	60	mg/Kg	20	7/20/2022 10:20:24 AM	68909
EPA METHOD 8015M/D: DIESEL RANGE ORGA	ANICS				Analyst	: ED
Diesel Range Organics (DRO)	ND	15	mg/Kg	1	7/20/2022 11:13:05 AM	68906
Motor Oil Range Organics (MRO)	ND	49	mg/Kg	1	7/20/2022 11:13:05 AM	68906
Surr: DNOP	64.8	51.1-141	%Rec	1	7/20/2022 11:13:05 AM	68906
EPA METHOD 8015D: GASOLINE RANGE					Analyst	: NSB
Gasoline Range Organics (GRO)	ND	3.5	mg/Kg	1	7/20/2022 9:18:29 AM	G89634
Surr: BFB	94.0	37.7-212	%Rec	1	7/20/2022 9:18:29 AM	G89634
EPA METHOD 8021B: VOLATILES					Analyst	: NSB
Benzene	ND	0.017	mg/Kg	1	7/20/2022 9:18:29 AM	B89634
Toluene	ND	0.035	mg/Kg	1	7/20/2022 9:18:29 AM	B89634
Ethylbenzene	ND	0.035	mg/Kg	1	7/20/2022 9:18:29 AM	B89634
Xylenes, Total	ND	0.069	mg/Kg	1	7/20/2022 9:18:29 AM	B89634
Surr: 4-Bromofluorobenzene	97.4	70-130	%Rec	1	7/20/2022 9:18:29 AM	B89634

Refer to the QC Summary report and sample login checklist for flagged QC data and preservation information.

Qualifiers:

- Value exceeds Maximum Contaminant Level.
- D Sample Diluted Due to Matrix
- H Holding times for preparation or analysis exceeded
- ND Not Detected at the Reporting Limit
- PQL Practical Quanitative Limit
- S % Recovery outside of range due to dilution or matrix interference
- B Analyte detected in the associated Method Blank
- E Estimated value
- J Analyte detected below quantitation limits
- P Sample pH Not In Range
- RL Reporting Limit

Page 2 of 10

Lab Order 2207918

# Hall Environmental Analysis Laboratory, Inc.

Date Reported: 7/29/2022

CLIENT: ENSOLUM Client Sample ID: S-3

**Project:** A New Dawn DK GL Collection Date: 7/19/2022 10:40:00 AM

**Lab ID:** 2207918-003 **Matrix:** MEOH (SOIL) **Received Date:** 7/20/2022 6:50:00 AM

Analyses	Result	RL	Qual Units	DF	Date Analyzed	Batch
EPA METHOD 300.0: ANIONS					Analyst	JTT
Chloride	ND	60	mg/Kg	20	7/20/2022 10:32:48 AM	68909
EPA METHOD 8015M/D: DIESEL RANGE ORGA	NICS				Analyst	ED
Diesel Range Organics (DRO)	ND	14	mg/Kg	1	7/20/2022 11:26:53 AM	68906
Motor Oil Range Organics (MRO)	ND	48	mg/Kg	1	7/20/2022 11:26:53 AM	68906
Surr: DNOP	60.1	51.1-141	%Rec	1	7/20/2022 11:26:53 AM	68906
EPA METHOD 8015D: GASOLINE RANGE					Analyst	NSB
Gasoline Range Organics (GRO)	ND	3.8	mg/Kg	1	7/20/2022 9:42:00 AM	G89634
Surr: BFB	99.0	37.7-212	%Rec	1	7/20/2022 9:42:00 AM	G89634
EPA METHOD 8021B: VOLATILES					Analyst	NSB
Benzene	ND	0.019	mg/Kg	1	7/20/2022 9:42:00 AM	B89634
Toluene	ND	0.038	mg/Kg	1	7/20/2022 9:42:00 AM	B89634
Ethylbenzene	ND	0.038	mg/Kg	1	7/20/2022 9:42:00 AM	B89634
Xylenes, Total	ND	0.075	mg/Kg	1	7/20/2022 9:42:00 AM	B89634
Surr: 4-Bromofluorobenzene	101	70-130	%Rec	1	7/20/2022 9:42:00 AM	B89634

Refer to the QC Summary report and sample login checklist for flagged QC data and preservation information.

Qualifiers:

- \* Value exceeds Maximum Contaminant Level.
- D Sample Diluted Due to Matrix
- H Holding times for preparation or analysis exceeded
- ND Not Detected at the Reporting Limit
- PQL Practical Quanitative Limit
- S % Recovery outside of range due to dilution or matrix interference
- B Analyte detected in the associated Method Blank
- E Estimated value
- J Analyte detected below quantitation limits
- P Sample pH Not In Range
- RL Reporting Limit

Page 3 of 10

Lab Order **2207918**Date Reported: **7/29/2022** 

# Hall Environmental Analysis Laboratory, Inc.

CLIENT: ENSOLUM Client Sample ID: S-4

 Project:
 A New Dawn DK GL
 Collection Date: 7/19/2022 10:45:00 AM

 Lab ID:
 2207918-004
 Matrix: MEOH (SOIL)
 Received Date: 7/20/2022 6:50:00 AM

Analyses	Result	RL	Qual Units	DF	Date Analyzed	Batch
EPA METHOD 300.0: ANIONS					Analyst	: JTT
Chloride	ND	60	mg/Kg	20	7/20/2022 10:45:12 AM	68909
EPA METHOD 8015M/D: DIESEL RANGE ORGA	ANICS				Analyst	: ED
Diesel Range Organics (DRO)	ND	15	mg/Kg	1	7/20/2022 11:40:22 AM	68906
Motor Oil Range Organics (MRO)	ND	49	mg/Kg	1	7/20/2022 11:40:22 AM	68906
Surr: DNOP	66.9	51.1-141	%Rec	1	7/20/2022 11:40:22 AM	68906
EPA METHOD 8015D: GASOLINE RANGE					Analyst	NSB
Gasoline Range Organics (GRO)	ND	3.4	mg/Kg	1	7/20/2022 10:05:32 AM	G89634
Surr: BFB	95.6	37.7-212	%Rec	1	7/20/2022 10:05:32 AM	G89634
EPA METHOD 8021B: VOLATILES					Analyst	NSB
Benzene	ND	0.017	mg/Kg	1	7/20/2022 10:05:32 AM	B89634
Toluene	ND	0.034	mg/Kg	1	7/20/2022 10:05:32 AM	B89634
Ethylbenzene	ND	0.034	mg/Kg	1	7/20/2022 10:05:32 AM	B89634
Xylenes, Total	ND	0.069	mg/Kg	1	7/20/2022 10:05:32 AM	B89634
Surr: 4-Bromofluorobenzene	99.7	70-130	%Rec	1	7/20/2022 10:05:32 AM	B89634

Refer to the QC Summary report and sample login checklist for flagged QC data and preservation information.

Qualifiers:

- Value exceeds Maximum Contaminant Level.
- D Sample Diluted Due to Matrix
- H Holding times for preparation or analysis exceeded
- ND Not Detected at the Reporting Limit
- PQL Practical Quanitative Limit
- S % Recovery outside of range due to dilution or matrix interference
- B Analyte detected in the associated Method Blank
- E Estimated value
- J Analyte detected below quantitation limits
- P Sample pH Not In Range
- RL Reporting Limit

Page 4 of 10

# **Analytical Report**

Lab Order **2207918** 

Date Reported: 7/29/2022

# Hall Environmental Analysis Laboratory, Inc.

Client Sample ID: S-5

**Project:** A New Dawn DK GL Collection Date: 7/19/2022 10:50:00 AM

**Lab ID:** 2207918-005 **Matrix:** MEOH (SOIL) **Received Date:** 7/20/2022 6:50:00 AM

Analyses	Result	RL	Qual Units	DF	Date Analyzed	Batch
EPA METHOD 300.0: ANIONS					Analyst	:: JTT
Chloride	ND	60	mg/Kg	20	7/20/2022 10:57:36 AM	l 68909
EPA METHOD 8015M/D: DIESEL RANGE ORGA	ANICS				Analyst	:: ED
Diesel Range Organics (DRO)	95	15	mg/Kg	1	7/20/2022 11:54:04 AM	68906
Motor Oil Range Organics (MRO)	170	49	mg/Kg	1	7/20/2022 11:54:04 AM	l 68906
Surr: DNOP	88.6	51.1-141	%Rec	1	7/20/2022 11:54:04 AM	l 68906
EPA METHOD 8015D: GASOLINE RANGE					Analyst	: NSB
Gasoline Range Organics (GRO)	ND	18	mg/Kg	5	7/20/2022 10:29:09 AM	G89634
Surr: BFB	98.3	37.7-212	%Rec	5	7/20/2022 10:29:09 AM	G89634
EPA METHOD 8021B: VOLATILES					Analyst	: NSB
Benzene	ND	0.090	mg/Kg	5	7/20/2022 10:29:09 AM	B89634
Toluene	ND	0.18	mg/Kg	5	7/20/2022 10:29:09 AM	B89634
Ethylbenzene	ND	0.18	mg/Kg	5	7/20/2022 10:29:09 AM	B89634
Xylenes, Total	ND	0.36	mg/Kg	5	7/20/2022 10:29:09 AM	B89634
Surr: 4-Bromofluorobenzene	99.8	70-130	%Rec	5	7/20/2022 10:29:09 AM	B89634

Refer to the QC Summary report and sample login checklist for flagged QC data and preservation information.

Qualifiers:

- \* Value exceeds Maximum Contaminant Level.
- D Sample Diluted Due to Matrix
- H Holding times for preparation or analysis exceeded
- ND Not Detected at the Reporting Limit
- PQL Practical Quanitative Limit
- S % Recovery outside of range due to dilution or matrix interference
- B Analyte detected in the associated Method Blank
- E Estimated value
- J Analyte detected below quantitation limits
- P Sample pH Not In Range
- RL Reporting Limit

Page 5 of 10

Lab Order **2207918** 

# Hall Environmental Analysis Laboratory, Inc.

Date Reported: 7/29/2022

CLIENT: ENSOLUM Client Sample ID: S-6

 Project:
 A New Dawn DK GL
 Collection Date: 7/19/2022 10:55:00 AM

 Lab ID:
 2207918-006
 Matrix: MEOH (SOIL)
 Received Date: 7/20/2022 6:50:00 AM

Analyses	Result	RL	Qual Units	DF	Date Analyzed	Batch
EPA METHOD 300.0: ANIONS					Analyst	: JTT
Chloride	ND	60	mg/Kg	20	7/20/2022 11:10:01 AM	68909
EPA METHOD 8015M/D: DIESEL RANGE ORG	ANICS				Analyst	: ED
Diesel Range Organics (DRO)	ND	14	mg/Kg	1	7/20/2022 12:07:35 PM	68906
Motor Oil Range Organics (MRO)	ND	47	mg/Kg	1	7/20/2022 12:07:35 PM	68906
Surr: DNOP	72.7	51.1-141	%Rec	1	7/20/2022 12:07:35 PM	68906
EPA METHOD 8015D: GASOLINE RANGE					Analyst	NSB
Gasoline Range Organics (GRO)	ND	4.0	mg/Kg	1	7/20/2022 10:52:46 AM	G89634
Surr: BFB	97.5	37.7-212	%Rec	1	7/20/2022 10:52:46 AM	G89634
EPA METHOD 8021B: VOLATILES					Analyst	: NSB
Benzene	ND	0.020	mg/Kg	1	7/20/2022 10:52:46 AM	B89634
Toluene	ND	0.040	mg/Kg	1	7/20/2022 10:52:46 AM	B89634
Ethylbenzene	ND	0.040	mg/Kg	1	7/20/2022 10:52:46 AM	B89634
Xylenes, Total	ND	0.079	mg/Kg	1	7/20/2022 10:52:46 AM	B89634
Surr: 4-Bromofluorobenzene	99.4	70-130	%Rec	1	7/20/2022 10:52:46 AM	B89634

Refer to the QC Summary report and sample login checklist for flagged QC data and preservation information.

Qualifiers:

- \* Value exceeds Maximum Contaminant Level.
- D Sample Diluted Due to Matrix
- H Holding times for preparation or analysis exceeded
- ND Not Detected at the Reporting Limit
- PQL Practical Quanitative Limit
- S % Recovery outside of range due to dilution or matrix interference
- B Analyte detected in the associated Method Blank
- E Estimated value
- J Analyte detected below quantitation limits
- P Sample pH Not In Range
- RL Reporting Limit

Page 6 of 10

# **QC SUMMARY REPORT**

## Hall Environmental Analysis Laboratory, Inc.

WO#: **2207918** 

29-Jul-22

Client: ENSOLUM

**Project:** A New Dawn DK GL

Sample ID: MB-68909 SampType: mblk TestCode: EPA Method 300.0: Anions

Client ID: PBS Batch ID: 68909 RunNo: 89636

Prep Date: 7/20/2022 Analysis Date: 7/20/2022 SeqNo: 3192269 Units: mg/Kg

Analyte Result PQL SPK value SPK Ref Val %REC LowLimit HighLimit %RPD RPDLimit Qual

Chloride ND 1.5

Sample ID: LCS-68909 SampType: Ics TestCode: EPA Method 300.0: Anions

Client ID: LCSS Batch ID: 68909 RunNo: 89636

Prep Date: 7/20/2022 Analysis Date: 7/20/2022 SeqNo: 3192270 Units: mg/Kg

Analyte Result PQL SPK value SPK Ref Val %REC LowLimit HighLimit %RPD RPDLimit Qual

Chloride 14 1.5 15.00 0 92.4 90 110

#### Qualifiers:

Value exceeds Maximum Contaminant Level.

D Sample Diluted Due to Matrix

H Holding times for preparation or analysis exceeded

ND Not Detected at the Reporting Limit

PQL Practical Quanitative Limit

S % Recovery outside of range due to dilution or matrix interference

B Analyte detected in the associated Method Blank

E Estimated value

J Analyte detected below quantitation limits

P Sample pH Not In Range

RL Reporting Limit

Page 7 of 10

## **OC SUMMARY REPORT**

## Hall Environmental Analysis Laboratory, Inc.

SampType: LCS

2207918 29-Jul-22

WO#:

**Client:** ENSOLUM

Sample ID: LCS-68906

**Project:** A New Dawn DK GL

Sample ID: MB-68906 SampType: MBLK TestCode: EPA Method 8015M/D: Diesel Range Organics Client ID: PBS Batch ID: 68906 RunNo: 89638 Prep Date: 7/20/2022 Analysis Date: 7/20/2022 SeqNo: 3191528 Units: mg/Kg SPK value SPK Ref Val %REC LowLimit %RPD **RPDLimit** Analyte Result PQL HighLimit Qual Diesel Range Organics (DRO) ND 15 Motor Oil Range Organics (MRO) ND 50 Surr: DNOP 5.6 10.00 56.2 51.1 141

Client ID: LCSS Batch ID: 68906 RunNo: 89638 Prep Date: 7/20/2022 Analysis Date: 7/20/2022 SeqNo: 3191529 Units: mg/Kg Analyte PQL SPK value SPK Ref Val %REC LowLimit HighLimit %RPD **RPDLimit** Qual Diesel Range Organics (DRO) 15 77.4 39 50.00 64.4 127 Surr: DNOP 2.6 5.000 52.5 51.1 141

TestCode: EPA Method 8015M/D: Diesel Range Organics

Sample ID: 2207918-001AMS SampType: MS TestCode: EPA Method 8015M/D: Diesel Range Organics Client ID: S-1 Batch ID: 68906 RunNo: 89638 Prep Date: 7/20/2022 Analysis Date: 7/20/2022 SeqNo: 3191540 Units: mg/Kg Result PQL SPK value SPK Ref Val %REC LowLimit HighLimit %RPD **RPDLimit** Qual Diesel Range Organics (DRO) 48 14 47.30 0 101 36.1 154 Surr: DNOP 2.3 4.730 48.7 51.1 141 S

Sample ID: 2207918-001AMSD SampType: MSD TestCode: EPA Method 8015M/D: Diesel Range Organics Client ID: S-1 Batch ID: 68906 RunNo: 89638 Prep Date: 7/20/2022 Analysis Date: 7/20/2022 SeqNo: 3191541 Units: mg/Kg Result PQL SPK value SPK Ref Val %REC LowLimit HighLimit %RPD **RPDLimit** Qual Analyte Diesel Range Organics (DRO) 48 13 44.48 0 108 36.1 154 0.243 33.9 Surr: DNOP 2.2 4.448 50.2 21 129 0 0

#### Qualifiers:

Value exceeds Maximum Contaminant Level

D Sample Diluted Due to Matrix

H Holding times for preparation or analysis exceeded

ND Not Detected at the Reporting Limit

PQL Practical Quanitative Limit

S % Recovery outside of range due to dilution or matrix interference

B Analyte detected in the associated Method Blank

E Estimated value

J Analyte detected below quantitation limits

P Sample pH Not In Range

RL Reporting Limit

Page 8 of 10

## **QC SUMMARY REPORT**

#### Hall Environmental Analysis Laboratory, Inc.

WO#: **2207918** 

29-Jul-22

Client: ENSOLUM

**Project:** A New Dawn DK GL

Sample ID: mb SampType: MBLK TestCode: EPA Method 8015D: Gasoline Range

Client ID: **PBS** Batch ID: **G89634** RunNo: **89634** 

Prep Date: Analysis Date: 7/20/2022 SeqNo: 3191714 Units: mq/Kq

Analyte Result PQL SPK value SPK Ref Val %REC LowLimit HighLimit %RPD RPDLimit Qual

Gasoline Range Organics (GRO) ND 5.0

Surr: BFB 1000 1000 102 37.7 212

Sample ID: 2.5ug gro Ics SampType: LCS TestCode: EPA Method 8015D: Gasoline Range

Client ID: LCSS Batch ID: G89634 RunNo: 89634

Prep Date: Analysis Date: 7/20/2022 SeqNo: 3191715 Units: mg/Kg

Analyte Result PQL SPK value SPK Ref Val %REC LowLimit HighLimit %RPD **RPDLimit** Qual Gasoline Range Organics (GRO) 26 5.0 25.00 O 104 72.3 137

Surr: BFB 2000 1000 196 37.7 212

Sample ID: 2207918-001ams SampType: MS TestCode: EPA Method 8015D: Gasoline Range

Client ID: S-1 Batch ID: G89634 RunNo: 89634

Prep Date: Analysis Date: 7/20/2022 SeqNo: 3191716 Units: mg/Kg

Result SPK value SPK Ref Val %REC HighLimit %RPD **RPDLimit** Analyte PQL LowLimit Qual Gasoline Range Organics (GRO) 93 18 89.03 0 105 70 130

Gasoline Range Organics (GRO) 93 18 89.03 0 105 70 130 Surr: BFB 7300 3561 204 37.7 212

Sample ID: 2207918-001amsd SampType: MSD TestCode: EPA Method 8015D: Gasoline Range

Client ID: S-1 Batch ID: G89634 RunNo: 89634

Prep Date: Analysis Date: 7/20/2022 SeqNo: 3191717 Units: mq/Kq

Result SPK value SPK Ref Val %REC HighLimit %RPD **RPDLimit** Analyte PQL LowLimit Qual Gasoline Range Organics (GRO) 95 18 89.03 107 70 130 2.53 20 Surr: BFB 7200 3561 203 37.7 212 0 0

#### Qualifiers:

- Value exceeds Maximum Contaminant Level
- D Sample Diluted Due to Matrix
- H Holding times for preparation or analysis exceeded
- ND Not Detected at the Reporting Limit
- PQL Practical Quantitative Limit
- S % Recovery outside of range due to dilution or matrix interference
- B Analyte detected in the associated Method Blank
- E Estimated value
- J Analyte detected below quantitation limits
- P Sample pH Not In Range
- RL Reporting Limit

Page 9 of 10

# **QC SUMMARY REPORT**

# Hall Environmental Analysis Laboratory, Inc.

0.72

WO#: 2207918

29-Jul-22

**Client: ENSOLUM** 

**Project:** A New Dawn DK GL

Sample ID: mb SampType: MBLK TestCode: EPA Method 8021B: Volatiles

Client ID: PBS Batch ID: **B89634** RunNo: 89634

Prep Date: Analysis Date: 7/20/2022 SeqNo: 3191729 Units: mg/Kg

Analyte PQL SPK value SPK Ref Val %REC LowLimit HighLimit %RPD **RPDLimit** Qual Benzene ND 0.025

Toluene ND 0.050 ND 0.050 Ethylbenzene Xylenes, Total ND 0.10

70 Surr: 4-Bromofluorobenzene 1.0 1.000 101 130

Sample ID: 100ng btex Ics SampType: LCS TestCode: EPA Method 8021B: Volatiles

Client ID: LCSS Batch ID: **B89634** RunNo: 89634

0.6920

Prep Date:	Analysis [	Date: <b>7/</b>	20/2022	\$	SeqNo: 3	191730	Units: mg/K	(g			
Analyte	Result	PQL	SPK value	SPK Ref Val	%REC	LowLimit	HighLimit	%RPD	RPDLimit	Qual	
Benzene	0.96	0.025	1.000	0	96.4	80	120				
Toluene	1.0	0.050	1.000	0	100	80	120				
Ethylbenzene	1.0	0.050	1.000	0	100	80	120				
Xylenes, Total	3.0	0.10	3.000	0	99.5	80	120				
Surr: 4-Bromofluorobenzene	1.0		1.000		104	70	130				

Sample ID: 2207918-002ams	SampT	ype: MS	5	Tes	tCode: EF	iles				
Client ID: S-2	Batch	n ID: <b>B8</b>	9634	F	RunNo: 89	9634				
Prep Date:	Analysis D	ate: <b>7/</b> 2	20/2022	S	SeqNo: 3	191731	Units: mg/K			
Analyte	Result	PQL	SPK value	SPK Ref Val	%REC	LowLimit	HighLimit	%RPD	RPDLimit	Qual
Benzene	0.65	0.017	0.6920	0	94.6	68.8	120			
Toluene	0.68	0.035	0.6920	0	98.8	73.6	124			
Ethylbenzene	0.69	0.035	0.6920	0	99.0	72.7	129			
Xylenes, Total	2.1	0.069	2.076	0	99.3	75.7	126			

Sample ID: 2207918-002amsd	SampT	ype: MS	SD	Tes	tCode: El	iles					
Client ID: S-2	Batch	1D: <b>B8</b>	9634	R	RunNo: 8	9634					
Prep Date:	Analysis D	ate: <b>7/</b> 2	20/2022	S	SeqNo: 3	191732	Units: mg/Kg				
Analyte	Result	PQL	SPK value	SPK Ref Val	%REC	LowLimit	HighLimit	%RPD	RPDLimit	Qual	
Benzene	0.64	0.017	0.6920	0	92.1	68.8	120	2.60	20		
Toluene	0.67	0.035	0.6920	0	97.1	73.6	124	1.73	20		
Ethylbenzene	0.67		0.6920	0	97.2	72.7	129	1.81	20		
Xylenes, Total	2.0 0.069 2.076			0	98.3 75.7		126	1.09	20		
Surr: 4-Bromofluorobenzene	0.73		0.6920	20 105 70 130 0					0		

#### Qualifiers:

Value exceeds Maximum Contaminant Level.

D Sample Diluted Due to Matrix

Surr: 4-Bromofluorobenzene

Н Holding times for preparation or analysis exceeded

Not Detected at the Reporting Limit

PQL Practical Quanitative Limit

% Recovery outside of range due to dilution or matrix interference

Analyte detected in the associated Method Blank

103

70

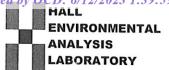
130

Estimated value

Analyte detected below quantitation limits

Sample pH Not In Range

RL Reporting Limit Page 10 of 10



Hall Environmental Analysis Laboratory 4901 Hawkins NE Albuquerque, NM 87109 TEL: 505-345-3975 FAX: 505-345-4107

Website: www.hallenvironmental.com

Sample Log-In Check List

Clie	ent Name:	ENSOLUM	И	Work	Order Nu	mber: 22079	918		RcptNo	p: 1
Rec	eived By:	Juan Roj	as	7/20/20	022 6:50:00	O AM		Hoursay		
Con	npleted By:	Cheyenn	e Cason	7/20/20	22 7:20:42	2 AM		(level		
Rev	iewed By:	Cine		7/201	u					
<u>Cha</u>	in of Cus	tody								
1. Is	Chain of C	ustody comp	olete?			Yes	<b>V</b>	No 🗌	Not Present	
2. H	low was the	sample deli	vered?			Courie	<u>er</u>			
Log	g In									
3. W	/as an attem	npt made to	cool the sam	oles?		Yes	<b>✓</b>	No 🗌	NA 🗆	
4. W	ere all samp	oles received	d at a tempera	ature of >0° C	to 6.0°C	Yes	<b>✓</b>	No 🗌	NA 🗆	
5. Sa	ample(s) in p	proper conta	iner(s)?			Yes	<b>✓</b>	No 🗌		
6. Su	ıfficient sam	ple volume t	for indicated t	est(s)?		Yes 🖢	/	No 🗌		
7. Ar	e samples (	except VOA	and ONG) pr	operly preserve	ed?	Yes \	1	No 🗌		
8. W	as preserva	tive added to	bottles?			Yes		No 🗸	NA 🗌	
9. Re	eceived at le	ast 1 vial wit	h headspace	<1/4" for AQ \	OA?	Yes		No 🗌	NA 🗸	
10. W	ere any san	nple containe	ers received b	oroken?		Yes		No 🗸		
		rk match bo				Yes 🛚	/	No 🗆	# of preserved bottles checked for pH:	
			ain of custody							r >12 unless noted)
				in of Custody?		Yes		No 📙	Adjusted?	
		analyses we	ere requested	1?		Yes 🛚		No 📙		10 210010
			e to be met? authorization.)	į.		Yes 🛚		No 📙	Checked by:	1120122
Speci	ial Handli	ing (if app	olicable)							
15.W	as client not	tified of all d	iscrepancies	with this order?	•	Yes [		No 🗌	NA 🗸	
	Person I	Notified:			Date	э: [	artise proper	THE STREET STREET,		
	By Who	m:			Via:	eMail		Phone Fax	☐ In Person	
	Regardi	ng:			THE RESERVE OF THE PARTY OF THE		-			
	Client In	structions:	Part and the same of the same				THE PERSON NAMED IN		THE STATE OF THE S	
16. A	dditional ren	narks:								
17. <u>c</u>	ooler Inforr	<u>mation</u>								
	Cooler No	Temp °C	Condition	Seal Intact	Seal No	Seal Date	е	Signed By	**OPATION CONTRACTOR C	
ľ	1	0.9	Good	Yes				-	1000	

e	ceive			<b>):</b> 6/1/	2/20.	23 1	39:	59 P	M																	Pa	ge 55 of .	103
		HALL ENVIKONMENTAL ANALYSTS LABODATODY	2												1											£	bod	oort.
	ļ		2	7109	20 /							_							-	-		+	-		-	3	0	alytical re
	:			www.nallenvironmental.com ns NF - Albuquerque NM 87109	Eagle: 107-345-4107	est	(1	uəsq	ΙΑ\Ji	uəsə	1 <u>4</u> )	W.	olilo	O lato														If necessary, samples submitted to Hall Environmental may be subcontracted to other accretited laboratories. This serves as notice of this possibility. Any sub-contracted data will be clearly notated on the analytical report.
	- 1	¥ -	]	ienta Ione	205-20	Sequ					(A(	ΟΛ-	imə	3) 0728	3				H	-		+	+		$\vdash$	┨		notated
				Ironn	a x	sis F							(AO\	7) 0928	3				$\vdash$		T	$^{\dagger}$	$\dagger$			30	de	slearly
	i	<u> </u>	) =	llenvi	Щ	Analysis Request	₽e	)\$. '±(	94	1001	j "	<del>O</del> 1	√ ,4€		1	1	/	1	1	1		T	T			7	60	vill be o
	:	MALL	-	w.na F	975	A					S	tal	∍M 8	AADS	1											3 6	10	data v
	9			w is	45-3			SM	IISC					a sHAc												1. 5	de C	tracted
	•		•	Haw	05-3									N) 803	-											PM TO	for	np-con
				www.na 4901 Hawkins NF	Tel. 505-345-3975		1					1000000	i wda - 0	9 1808		_										SS:	AFE WN 60362	Any s
				4			_							X3TE 08:H9T	1 2	/	1	1	1	\		-				Remarks:	*	sibility.
		-	ı		Г		,	1608			: /	30	1000	Yate			-	7	7	1		-				Re		his pos
		2		7									(S) (	. S												 Time //3/2	me Grand	notice of t
	No Marie	0		1									5.05	HEAL No.													1 2	erves as
	1	4		6						1	e   		2	100	3	13	833	8	§	8						7/19/27	Date 7h of	. This se
		Rush		3				(	0	Pon			60:	ative												,	see.	oratories
	Fime:	A		S			er:		MMOD	DA	□ Yes		Cooler Temp(including CF):	Preservative Type	Pil	1	1 ml	1	Post	100				-		Žia:	Via:	dited labo
	nd Ti	ard	ıme:	New			ınage	, 0	2	0	1	rs:	np(incl		100	1					٥				il Ten	7	C A	r accre
	Turn-Around T	□ Standard	Project Name:	`	Project #:		Project Manag	1	(	pler:	Se:	# of Coolers:	er Ter	Container Type and #	18	_				>					-	Received by:	ed by:	d to othe
	Tur		Proje	4	Proje		Proje	-		Sampler:	On Ice:	# of (	Cool	Cont	142											Receiv	Received by:	ontracted
	р			7					ation)																	4	B	/ be subc
	cor			a					□ Level 4 (Full Validation)		1			Φ													3	ntal may
	Re			13					(Full					Vam		B	00	h	5	0						W/	25	vironme
	dy	777		0,0					vel 4	ce				ple N	5	5	5-3	3	2	2.6						1/1	1	Hall Env
	sto	7		5 2,0	ape		=		□ Le	nplian				Sample Name						**			=			ا ﴿ خَ	:d b	tted to H
	ပ္	1		36	500					☐ Az Compliance	Other															Relinquished by:	Relinquished by:	s submi
	-of	solum		s:	7 2			<u>.</u>		□ \				Matrix	2	5	~	$\stackrel{\downarrow}{\sim}$	ጎ	5								, sample
	Chain-of-Custody Record	En		Mailing Address:	4		email or Fax#:	QA/QC Package:	lard	ation:	دِ	☐ EDD (Type)		Time	0501	1035	1040	1045	1050	550		11				Time: 1372	Time: [8])	ecessary
	S	Client:		illing /	50,7	Phone #:	ail or	/QC P	□ Standard	Accreditation:	□ NELAC	EDD				6	0	10	19 1	19					$\dashv$	N	3	_ ≟
		ਹ		Me	i	문	em	Q		Ac I	<b>-</b>	□Ĺ		Date	119	111	111)	1/1	11	//						Date:	Date:	



Hall Environmental Analysis Laboratory 4901 Hawkins NE Albuquerque, NM 87109 TEL: 505-345-3975 FAX: 505-345-4107 Website: www.hallenvironmental.com

August 01, 2022

Kyle Summers

**ENSOLUM** 

606 S. Rio Grande Suite A

Aztec, NM 87410

TEL: (903) 821-5603

FAX:

RE: A New Dawn Dk Gl OrderNo.: 2207E09

#### Dear Kyle Summers:

Hall Environmental Analysis Laboratory received 15 sample(s) on 7/28/2022 for the analyses presented in the following report.

These were analyzed according to EPA procedures or equivalent. To access our accredited tests please go to www.hallenvironmental.com or the state specific web sites. In order to properly interpret your results, it is imperative that you review this report in its entirety. See the sample checklist and/or the Chain of Custody for information regarding the sample receipt temperature and preservation. Data qualifiers or a narrative will be provided if the sample analysis or analytical quality control parameters require a flag. When necessary, data qualifiers are provided on both the sample analysis report and the QC summary report, both sections should be reviewed. All samples are reported, as received, unless otherwise indicated. Lab measurement of analytes considered field parameters that require analysis within 15 minutes of sampling such as pH and residual chlorine are qualified as being analyzed outside of the recommended holding time.

Please don't hesitate to contact HEAL for any additional information or clarifications.

ADHS Cert #AZ0682 -- NMED-DWB Cert #NM9425 -- NMED-Micro Cert #NM0901

Sincerely,

Andy Freeman

Laboratory Manager

andyl

4901 Hawkins NE

Albuquerque, NM 87109

#### **Analytical Report**

Lab Order **2207E09** 

Date Reported: **8/1/2022** 

# Hall Environmental Analysis Laboratory, Inc.

Client Sample ID: FPW-3

 Project:
 A New Dawn Dk Gl
 Collection Date: 7/27/2022 10:00:00 AM

 Lab ID:
 2207E09-001
 Matrix: SOIL
 Received Date: 7/28/2022 6:30:00 AM

Analyses	Result	RL	Qual Units	DF	Date Analyzed	Batch
EPA METHOD 300.0: ANIONS					Analys	: JMT
Chloride	ND	60	mg/Kg	20	7/28/2022 11:31:41 AM	69119
EPA METHOD 8015M/D: DIESEL RANGE OF	RGANICS				Analys	: TOM
Diesel Range Organics (DRO)	ND	15	mg/Kg	1	7/28/2022 10:26:54 AM	69117
Motor Oil Range Organics (MRO)	ND	50	mg/Kg	1	7/28/2022 10:26:54 AM	69117
Surr: DNOP	95.1	21-129	%Rec	1	7/28/2022 10:26:54 AM	69117
EPA METHOD 8015D: GASOLINE RANGE					Analys	: NSB
Gasoline Range Organics (GRO)	ND	3.8	mg/Kg	1	7/28/2022 10:50:39 AM	G89841
Surr: BFB	104	37.7-212	%Rec	1	7/28/2022 10:50:39 AM	G89841
EPA METHOD 8021B: VOLATILES					Analys	: NSB
Benzene	ND	0.019	mg/Kg	1	7/28/2022 10:50:39 AM	B89841
Toluene	ND	0.038	mg/Kg	1	7/28/2022 10:50:39 AM	B89841
Ethylbenzene	ND	0.038	mg/Kg	1	7/28/2022 10:50:39 AM	B89841
Xylenes, Total	ND	0.077	mg/Kg	1	7/28/2022 10:50:39 AM	B89841
Surr: 4-Bromofluorobenzene	96.8	70-130	%Rec	1	7/28/2022 10:50:39 AM	B89841

Refer to the QC Summary report and sample login checklist for flagged QC data and preservation information.

Qualifiers:

- \* Value exceeds Maximum Contaminant Level.
- D Sample Diluted Due to Matrix
- H Holding times for preparation or analysis exceeded
- ND Not Detected at the Reporting Limit
- PQL Practical Quanitative Limit
- S % Recovery outside of range due to dilution or matrix interference
- B Analyte detected in the associated Method Blank
- E Estimated value
- J Analyte detected below quantitation limits
- P Sample pH Not In Range
- RL Reporting Limit

Page 1 of 21

## **Analytical Report**

Lab Order **2207E09** 

Date Reported: 8/1/2022

# Hall Environmental Analysis Laboratory, Inc.

Client Sample ID: FPW-4

 Project:
 A New Dawn Dk Gl
 Collection Date: 7/27/2022 10:05:00 AM

 Lab ID:
 2207E09-002
 Matrix: SOIL
 Received Date: 7/28/2022 6:30:00 AM

Analyses	Result	RL	Qual Units	DF	Date Analyzed	Batch
EPA METHOD 300.0: ANIONS					Analyst	: JMT
Chloride	ND	61	mg/Kg	20	7/28/2022 11:44:02 AM	69119
EPA METHOD 8015M/D: DIESEL RANGE ORG	ANICS				Analyst	: ТОМ
Diesel Range Organics (DRO)	ND	14	mg/Kg	1	7/28/2022 10:50:43 AM	69117
Motor Oil Range Organics (MRO)	ND	48	mg/Kg	1	7/28/2022 10:50:43 AM	69117
Surr: DNOP	93.4	21-129	%Rec	1	7/28/2022 10:50:43 AM	69117
EPA METHOD 8015D: GASOLINE RANGE					Analyst	: NSB
Gasoline Range Organics (GRO)	ND	3.3	mg/Kg	1	7/28/2022 11:14:13 AM	G89841
Surr: BFB	101	37.7-212	%Rec	1	7/28/2022 11:14:13 AM	G89841
EPA METHOD 8021B: VOLATILES					Analyst	: NSB
Benzene	ND	0.016	mg/Kg	1	7/28/2022 11:14:13 AM	B89841
Toluene	ND	0.033	mg/Kg	1	7/28/2022 11:14:13 AM	B89841
Ethylbenzene	ND	0.033	mg/Kg	1	7/28/2022 11:14:13 AM	B89841
Xylenes, Total	ND	0.066	mg/Kg	1	7/28/2022 11:14:13 AM	B89841
Surr: 4-Bromofluorobenzene	95.3	70-130	%Rec	1	7/28/2022 11:14:13 AM	B89841

Refer to the QC Summary report and sample login checklist for flagged QC data and preservation information.

Qualifiers:

- \* Value exceeds Maximum Contaminant Level.
- D Sample Diluted Due to Matrix
- H Holding times for preparation or analysis exceeded
- ND Not Detected at the Reporting Limit
- PQL Practical Quanitative Limit
- S % Recovery outside of range due to dilution or matrix interference
- B Analyte detected in the associated Method Blank
- E Estimated value
- J Analyte detected below quantitation limits
- P Sample pH Not In Range
- RL Reporting Limit

Page 2 of 21

Lab Order 2207E09

Date Reported: 8/1/2022

# Hall Environmental Analysis Laboratory, Inc.

CLIENT: ENSOLUM Client Sample ID: FPW-5

 Project:
 A New Dawn Dk Gl
 Collection Date: 7/27/2022 10:10:00 AM

 Lab ID:
 2207E09-003
 Matrix: SOIL
 Received Date: 7/28/2022 6:30:00 AM

Analyses	Result	RL	Qual Units	DF	Date Analyzed	Batch
EPA METHOD 300.0: ANIONS					Analyst	: JMT
Chloride	ND	60	mg/Kg	20	7/28/2022 12:21:04 PM	69119
EPA METHOD 8015M/D: DIESEL RANGE ORG	ANICS				Analyst	:: TOM
Diesel Range Organics (DRO)	ND	15	mg/Kg	1	7/28/2022 11:14:26 AM	69117
Motor Oil Range Organics (MRO)	ND	50	mg/Kg	1	7/28/2022 11:14:26 AM	69117
Surr: DNOP	94.2	21-129	%Rec	1	7/28/2022 11:14:26 AM	69117
EPA METHOD 8015D: GASOLINE RANGE					Analyst	: NSB
Gasoline Range Organics (GRO)	ND	4.3	mg/Kg	1	7/28/2022 11:37:48 AM	G89841
Surr: BFB	97.4	37.7-212	%Rec	1	7/28/2022 11:37:48 AM	G89841
EPA METHOD 8021B: VOLATILES					Analyst	:: NSB
Benzene	ND	0.022	mg/Kg	1	7/28/2022 11:37:48 AM	B89841
Toluene	ND	0.043	mg/Kg	1	7/28/2022 11:37:48 AM	B89841
Ethylbenzene	ND	0.043	mg/Kg	1	7/28/2022 11:37:48 AM	B89841
Xylenes, Total	ND	0.086	mg/Kg	1	7/28/2022 11:37:48 AM	B89841
Surr: 4-Bromofluorobenzene	92.5	70-130	%Rec	1	7/28/2022 11:37:48 AM	B89841

Refer to the QC Summary report and sample login checklist for flagged QC data and preservation information.

Qualifiers:

- Value exceeds Maximum Contaminant Level.
- D Sample Diluted Due to Matrix
- H Holding times for preparation or analysis exceeded
- ND Not Detected at the Reporting Limit
- PQL Practical Quanitative Limit
- S % Recovery outside of range due to dilution or matrix interference
- B Analyte detected in the associated Method Blank
- E Estimated value
- J Analyte detected below quantitation limits
- P Sample pH Not In Range
- RL Reporting Limit

Page 3 of 21

Lab Order 2207E09

Date Reported: 8/1/2022

# Hall Environmental Analysis Laboratory, Inc.

CLIENT: ENSOLUM Client Sample ID: FPW-6

 Project:
 A New Dawn Dk Gl
 Collection Date: 7/27/2022 10:15:00 AM

 Lab ID:
 2207E09-004
 Matrix: SOIL
 Received Date: 7/28/2022 6:30:00 AM

Analyses	Result	RL	Qual Units	DF	Date Analyzed	Batch
EPA METHOD 300.0: ANIONS					Analyst	: JMT
Chloride	ND	60	mg/Kg	20	7/28/2022 12:33:26 PM	69119
EPA METHOD 8015M/D: DIESEL RANGE OR	GANICS				Analyst	: TOM
Diesel Range Organics (DRO)	ND	14	mg/Kg	1	7/28/2022 11:38:09 AM	69117
Motor Oil Range Organics (MRO)	ND	48	mg/Kg	1	7/28/2022 11:38:09 AM	69117
Surr: DNOP	92.9	21-129	%Rec	1	7/28/2022 11:38:09 AM	69117
EPA METHOD 8015D: GASOLINE RANGE					Analyst	: NSB
Gasoline Range Organics (GRO)	ND	3.4	mg/Kg	1	7/28/2022 12:01:25 PM	G89841
Surr: BFB	103	37.7-212	%Rec	1	7/28/2022 12:01:25 PM	G89841
EPA METHOD 8021B: VOLATILES					Analyst	: NSB
Benzene	ND	0.017	mg/Kg	1	7/28/2022 12:01:25 PM	B89841
Toluene	ND	0.034	mg/Kg	1	7/28/2022 12:01:25 PM	B89841
Ethylbenzene	ND	0.034	mg/Kg	1	7/28/2022 12:01:25 PM	B89841
Xylenes, Total	ND	0.067	mg/Kg	1	7/28/2022 12:01:25 PM	B89841
Surr: 4-Bromofluorobenzene	97.0	70-130	%Rec	1	7/28/2022 12:01:25 PM	B89841

Refer to the QC Summary report and sample login checklist for flagged QC data and preservation information.

Qualifiers:

- \* Value exceeds Maximum Contaminant Level.
- D Sample Diluted Due to Matrix
- H Holding times for preparation or analysis exceeded
- ND Not Detected at the Reporting Limit
- PQL Practical Quanitative Limit
- S % Recovery outside of range due to dilution or matrix interference
- B Analyte detected in the associated Method Blank
- E Estimated value
- J Analyte detected below quantitation limits
- P Sample pH Not In Range
- RL Reporting Limit

Page 4 of 21

Lab Order **2207E09** 

Date Reported: 8/1/2022

# Hall Environmental Analysis Laboratory, Inc.

CLIENT: ENSOLUM Client Sample ID: FPW-7

 Project:
 A New Dawn Dk Gl
 Collection Date: 7/27/2022 10:20:00 AM

 Lab ID:
 2207E09-005
 Matrix: SOIL
 Received Date: 7/28/2022 6:30:00 AM

Analyses	Result	RL	Qual Units	DF	Date Analyzed	Batch
EPA METHOD 300.0: ANIONS					Analyst	: JMT
Chloride	ND	59	mg/Kg	20	7/28/2022 12:45:47 PM	69119
EPA METHOD 8015M/D: DIESEL RANGE OR	GANICS				Analyst	: TOM
Diesel Range Organics (DRO)	ND	14	mg/Kg	1	7/28/2022 12:01:48 PM	69117
Motor Oil Range Organics (MRO)	ND	48	mg/Kg	1	7/28/2022 12:01:48 PM	69117
Surr: DNOP	96.2	21-129	%Rec	1	7/28/2022 12:01:48 PM	69117
EPA METHOD 8015D: GASOLINE RANGE					Analyst	: NSB
Gasoline Range Organics (GRO)	ND	3.8	mg/Kg	1	7/28/2022 12:25:02 PM	G89841
Surr: BFB	105	37.7-212	%Rec	1	7/28/2022 12:25:02 PM	G89841
EPA METHOD 8021B: VOLATILES					Analyst	: NSB
Benzene	ND	0.019	mg/Kg	1	7/28/2022 12:25:02 PM	B89841
Toluene	ND	0.038	mg/Kg	1	7/28/2022 12:25:02 PM	B89841
Ethylbenzene	ND	0.038	mg/Kg	1	7/28/2022 12:25:02 PM	B89841
Xylenes, Total	ND	0.076	mg/Kg	1	7/28/2022 12:25:02 PM	B89841
Surr: 4-Bromofluorobenzene	94.8	70-130	%Rec	1	7/28/2022 12:25:02 PM	B89841

Refer to the QC Summary report and sample login checklist for flagged QC data and preservation information.

Qualifiers:

- \* Value exceeds Maximum Contaminant Level.
- D Sample Diluted Due to Matrix
- H Holding times for preparation or analysis exceeded
- ND Not Detected at the Reporting Limit
- PQL Practical Quanitative Limit
- S % Recovery outside of range due to dilution or matrix interference
- B Analyte detected in the associated Method Blank
- E Estimated value
- J Analyte detected below quantitation limits
- P Sample pH Not In Range
- RL Reporting Limit

Page 5 of 21

#### **Analytical Report**

Lab Order 2207E09

Date Reported: 8/1/2022

# Hall Environmental Analysis Laboratory, Inc.

Client Sample ID: FP-9

 Project:
 A New Dawn Dk Gl
 Collection Date: 7/27/2022 10:25:00 AM

 Lab ID:
 2207E09-006
 Matrix: SOIL
 Received Date: 7/28/2022 6:30:00 AM

Analyses	Result	RL	Qual Units	DF	Date Analyzed	Batch
EPA METHOD 300.0: ANIONS					Analyst	: JMT
Chloride	ND	60	mg/Kg	20	7/28/2022 12:58:07 PM	69119
EPA METHOD 8015M/D: DIESEL RANGE ORG	ANICS				Analyst	: ТОМ
Diesel Range Organics (DRO)	ND	13	mg/Kg	1	7/28/2022 12:25:30 PM	69117
Motor Oil Range Organics (MRO)	ND	44	mg/Kg	1	7/28/2022 12:25:30 PM	69117
Surr: DNOP	97.8	21-129	%Rec	1	7/28/2022 12:25:30 PM	69117
EPA METHOD 8015D: GASOLINE RANGE					Analyst	: RAA
Gasoline Range Organics (GRO)	ND	3.8	mg/Kg	1	7/28/2022 10:37:00 AM	G89856
Surr: BFB	96.0	37.7-212	%Rec	1	7/28/2022 10:37:00 AM	G89856
EPA METHOD 8021B: VOLATILES					Analyst	: RAA
Benzene	ND	0.019	mg/Kg	1	7/28/2022 10:37:00 AM	R89856
Toluene	ND	0.038	mg/Kg	1	7/28/2022 10:37:00 AM	R89856
Ethylbenzene	ND	0.038	mg/Kg	1	7/28/2022 10:37:00 AM	R89856
Xylenes, Total	ND	0.077	mg/Kg	1	7/28/2022 10:37:00 AM	R89856
Surr: 4-Bromofluorobenzene	89.7	70-130	%Rec	1	7/28/2022 10:37:00 AM	R89856

Refer to the QC Summary report and sample login checklist for flagged QC data and preservation information.

Qualifiers:

- Value exceeds Maximum Contaminant Level.
- D Sample Diluted Due to Matrix
- H Holding times for preparation or analysis exceeded
- ND Not Detected at the Reporting Limit
- PQL Practical Quanitative Limit
- S % Recovery outside of range due to dilution or matrix interference
- B Analyte detected in the associated Method Blank
- E Estimated value
- J Analyte detected below quantitation limits
- P Sample pH Not In Range
- RL Reporting Limit

Page 6 of 21

Lab Order 2207E09

Date Reported: 8/1/2022

# Hall Environmental Analysis Laboratory, Inc.

CLIENT: ENSOLUM Client Sample ID: FP-10

 Project:
 A New Dawn Dk Gl
 Collection Date: 7/27/2022 10:30:00 AM

 Lab ID:
 2207E09-007
 Matrix: SOIL
 Received Date: 7/28/2022 6:30:00 AM

Analyses	Result	RL	Qual Units	DF	Date Analyzed	Batch
EPA METHOD 300.0: ANIONS					Analyst	: JMT
Chloride	ND	60	mg/Kg	20	7/28/2022 1:10:27 PM	69119
EPA METHOD 8015M/D: DIESEL RANGE ORG	ANICS				Analyst	: TOM
Diesel Range Organics (DRO)	ND	14	mg/Kg	1	7/28/2022 12:49:11 PM	69117
Motor Oil Range Organics (MRO)	ND	48	mg/Kg	1	7/28/2022 12:49:11 PM	69117
Surr: DNOP	88.5	21-129	%Rec	1	7/28/2022 12:49:11 PM	69117
EPA METHOD 8015D: GASOLINE RANGE					Analyst	:: RAA
Gasoline Range Organics (GRO)	ND	3.9	mg/Kg	1	7/28/2022 10:56:00 AM	G89856
Surr: BFB	92.4	37.7-212	%Rec	1	7/28/2022 10:56:00 AM	G89856
EPA METHOD 8021B: VOLATILES					Analyst	:: RAA
Benzene	ND	0.020	mg/Kg	1	7/28/2022 10:56:00 AM	R89856
Toluene	ND	0.039	mg/Kg	1	7/28/2022 10:56:00 AM	R89856
Ethylbenzene	ND	0.039	mg/Kg	1	7/28/2022 10:56:00 AM	R89856
Xylenes, Total	ND	0.079	mg/Kg	1	7/28/2022 10:56:00 AM	R89856
Surr: 4-Bromofluorobenzene	89.4	70-130	%Rec	1	7/28/2022 10:56:00 AM	R89856

Refer to the QC Summary report and sample login checklist for flagged QC data and preservation information.

Qualifiers:

- Value exceeds Maximum Contaminant Level.
- D Sample Diluted Due to Matrix
- H Holding times for preparation or analysis exceeded
- ND Not Detected at the Reporting Limit
- PQL Practical Quanitative Limit
- S % Recovery outside of range due to dilution or matrix interference
- B Analyte detected in the associated Method Blank
- E Estimated value
- J Analyte detected below quantitation limits
- P Sample pH Not In Range
- RL Reporting Limit

Page 7 of 21

Lab Order 2207E09

Date Reported: 8/1/2022

# Hall Environmental Analysis Laboratory, Inc.

CLIENT: ENSOLUM Client Sample ID: FP-11

 Project:
 A New Dawn Dk Gl
 Collection Date: 7/27/2022 10:35:00 AM

 Lab ID:
 2207E09-008
 Matrix: SOIL
 Received Date: 7/28/2022 6:30:00 AM

Analyses	Result	RL	Qual Units	DF	Date Analyzed	Batch
EPA METHOD 300.0: ANIONS					Analyst	: JMT
Chloride	ND	60	mg/Kg	20	7/28/2022 1:22:49 PM	69119
EPA METHOD 8015M/D: DIESEL RANGE ORGANICS					Analyst	: TOM
Diesel Range Organics (DRO)	ND	15	mg/Kg	1	7/28/2022 1:12:56 PM	69117
Motor Oil Range Organics (MRO)	ND	49	mg/Kg	1	7/28/2022 1:12:56 PM	69117
Surr: DNOP	96.1	21-129	%Rec	1	7/28/2022 1:12:56 PM	69117
EPA METHOD 8015D: GASOLINE RANGE					Analyst	: RAA
Gasoline Range Organics (GRO)	ND	4.2	mg/Kg	1	7/28/2022 11:16:00 AM	G89856
Surr: BFB	93.1	37.7-212	%Rec	1	7/28/2022 11:16:00 AM	G89856
EPA METHOD 8021B: VOLATILES					Analyst	: RAA
Benzene	ND	0.021	mg/Kg	1	7/28/2022 11:16:00 AM	R89856
Toluene	ND	0.042	mg/Kg	1	7/28/2022 11:16:00 AM	R89856
Ethylbenzene	ND	0.042	mg/Kg	1	7/28/2022 11:16:00 AM	R89856
Xylenes, Total	ND	0.084	mg/Kg	1	7/28/2022 11:16:00 AM	R89856
Surr: 4-Bromofluorobenzene	88.6	70-130	%Rec	1	7/28/2022 11:16:00 AM	R89856

Refer to the QC Summary report and sample login checklist for flagged QC data and preservation information.

Qualifiers:

- \* Value exceeds Maximum Contaminant Level.
- D Sample Diluted Due to Matrix
- H Holding times for preparation or analysis exceeded
- ND Not Detected at the Reporting Limit
- PQL Practical Quanitative Limit
- S % Recovery outside of range due to dilution or matrix interference
- B Analyte detected in the associated Method Blank
- E Estimated value
- J Analyte detected below quantitation limits
- P Sample pH Not In Range
- RL Reporting Limit

Page 8 of 21

## **Analytical Report**

Lab Order **2207E09** 

Date Reported: 8/1/2022

# Hall Environmental Analysis Laboratory, Inc.

Client Sample ID: FP-12

 Project:
 A New Dawn Dk Gl
 Collection Date: 7/27/2022 10:40:00 AM

 Lab ID:
 2207E09-009
 Matrix: SOIL
 Received Date: 7/28/2022 6:30:00 AM

Analyses	Result	RL	Qual Units	DF	Date Analyzed	Batch
EPA METHOD 300.0: ANIONS					Analyst	: JTT
Chloride	ND	60	mg/Kg	20	7/28/2022 11:12:00 AM	69122
EPA METHOD 8015M/D: DIESEL RANGE ORG	ANICS				Analyst	: TOM
Diesel Range Organics (DRO)	ND	15	mg/Kg	1	7/28/2022 1:36:42 PM	69117
Motor Oil Range Organics (MRO)	ND	49	mg/Kg	1	7/28/2022 1:36:42 PM	69117
Surr: DNOP	97.3	21-129	%Rec	1	7/28/2022 1:36:42 PM	69117
EPA METHOD 8015D: GASOLINE RANGE					Analyst	: RAA
Gasoline Range Organics (GRO)	ND	3.9	mg/Kg	1	7/28/2022 11:36:00 AM	G89856
Surr: BFB	95.4	37.7-212	%Rec	1	7/28/2022 11:36:00 AM	G89856
EPA METHOD 8021B: VOLATILES					Analyst	: RAA
Benzene	ND	0.020	mg/Kg	1	7/28/2022 11:36:00 AM	R89856
Toluene	ND	0.039	mg/Kg	1	7/28/2022 11:36:00 AM	R89856
Ethylbenzene	ND	0.039	mg/Kg	1	7/28/2022 11:36:00 AM	R89856
Xylenes, Total	ND	0.079	mg/Kg	1	7/28/2022 11:36:00 AM	R89856
Surr: 4-Bromofluorobenzene	89.7	70-130	%Rec	1	7/28/2022 11:36:00 AM	R89856

Refer to the QC Summary report and sample login checklist for flagged QC data and preservation information.

Qualifiers:

- Value exceeds Maximum Contaminant Level.
- D Sample Diluted Due to Matrix
- H Holding times for preparation or analysis exceeded
- ND Not Detected at the Reporting Limit
- PQL Practical Quanitative Limit
- S % Recovery outside of range due to dilution or matrix interference
- B Analyte detected in the associated Method Blank
- E Estimated value
- J Analyte detected below quantitation limits
- P Sample pH Not In Range
- RL Reporting Limit

Page 9 of 21

Lab Order 2207E09

Date Reported: 8/1/2022

# Hall Environmental Analysis Laboratory, Inc.

CLIENT: ENSOLUM Client Sample ID: FP-13

 Project:
 A New Dawn Dk Gl
 Collection Date: 7/27/2022 10:45:00 AM

 Lab ID:
 2207E09-010
 Matrix: SOIL
 Received Date: 7/28/2022 6:30:00 AM

Analyses	Result	RL	Qual Units	DF	Date Analyzed	Batch
EPA METHOD 300.0: ANIONS					Analyst	: JTT
Chloride	ND	60	mg/Kg	20	7/28/2022 11:24:25 AM	69122
EPA METHOD 8015M/D: DIESEL RANGE ORG	GANICS				Analyst	: SB
Diesel Range Organics (DRO)	ND	15	mg/Kg	1	7/28/2022 9:40:06 AM	69117
Motor Oil Range Organics (MRO)	ND	49	mg/Kg	1	7/28/2022 9:40:06 AM	69117
Surr: DNOP	91.2	21-129	%Rec	1	7/28/2022 9:40:06 AM	69117
EPA METHOD 8015D: GASOLINE RANGE					Analyst	: RAA
Gasoline Range Organics (GRO)	ND	3.3	mg/Kg	1	7/28/2022 11:55:00 AM	G89856
Surr: BFB	93.8	37.7-212	%Rec	1	7/28/2022 11:55:00 AM	G89856
EPA METHOD 8021B: VOLATILES					Analyst	: RAA
Benzene	ND	0.017	mg/Kg	1	7/28/2022 11:55:00 AM	R89856
Toluene	ND	0.033	mg/Kg	1	7/28/2022 11:55:00 AM	R89856
Ethylbenzene	ND	0.033	mg/Kg	1	7/28/2022 11:55:00 AM	R89856
Xylenes, Total	ND	0.067	mg/Kg	1	7/28/2022 11:55:00 AM	R89856
Surr: 4-Bromofluorobenzene	90.6	70-130	%Rec	1	7/28/2022 11:55:00 AM	R89856

Refer to the QC Summary report and sample login checklist for flagged QC data and preservation information.

Qualifiers:

- \* Value exceeds Maximum Contaminant Level.
- D Sample Diluted Due to Matrix
- H Holding times for preparation or analysis exceeded
- ND Not Detected at the Reporting Limit
- PQL Practical Quanitative Limit
- S % Recovery outside of range due to dilution or matrix interference
- B Analyte detected in the associated Method Blank
- E Estimated value
- J Analyte detected below quantitation limits
- P Sample pH Not In Range
- RL Reporting Limit

Page 10 of 21

Lab Order **2207E09** 

Date Reported: 8/1/2022

# Hall Environmental Analysis Laboratory, Inc.

CLIENT: ENSOLUM Client Sample ID: FP-14

 Project:
 A New Dawn Dk Gl
 Collection Date: 7/27/2022 10:50:00 AM

 Lab ID:
 2207E09-011
 Matrix: SOIL
 Received Date: 7/28/2022 6:30:00 AM

Analyses	Result	RL	Qual Units	DF	Date Analyzed	Batch
EPA METHOD 300.0: ANIONS					Analys	:: JTT
Chloride	ND	60	mg/Kg	20	7/28/2022 11:36:49 AM	69122
EPA METHOD 8015M/D: DIESEL RANGE ORG	ANICS				Analys	:: SB
Diesel Range Organics (DRO)	ND	15	mg/Kg	1	7/28/2022 10:04:22 AM	69117
Motor Oil Range Organics (MRO)	ND	50	mg/Kg	1	7/28/2022 10:04:22 AM	69117
Surr: DNOP	89.4	21-129	%Rec	1	7/28/2022 10:04:22 AM	69117
EPA METHOD 8015D: GASOLINE RANGE					Analys	:: RAA
Gasoline Range Organics (GRO)	ND	3.9	mg/Kg	1	7/28/2022 12:15:00 PM	G89856
Surr: BFB	94.1	37.7-212	%Rec	1	7/28/2022 12:15:00 PM	G89856
EPA METHOD 8021B: VOLATILES					Analys	:: RAA
Benzene	ND	0.019	mg/Kg	1	7/28/2022 12:15:00 PM	R89856
Toluene	ND	0.039	mg/Kg	1	7/28/2022 12:15:00 PM	R89856
Ethylbenzene	ND	0.039	mg/Kg	1	7/28/2022 12:15:00 PM	R89856
Xylenes, Total	ND	0.078	mg/Kg	1	7/28/2022 12:15:00 PM	R89856
Surr: 4-Bromofluorobenzene	88.3	70-130	%Rec	1	7/28/2022 12:15:00 PM	R89856

Refer to the QC Summary report and sample login checklist for flagged QC data and preservation information.

Qualifiers:

- \* Value exceeds Maximum Contaminant Level.
- D Sample Diluted Due to Matrix
- H Holding times for preparation or analysis exceeded
- ND Not Detected at the Reporting Limit
- PQL Practical Quanitative Limit
- S % Recovery outside of range due to dilution or matrix interference
- B Analyte detected in the associated Method Blank
- E Estimated value
- J Analyte detected below quantitation limits
- P Sample pH Not In Range
- RL Reporting Limit

Page 11 of 21

A New Dawn Dk Gl

2207E09-012

**Project:** 

Lab ID:

## **Analytical Report**

Lab Order **2207E09** 

Date Reported: 8/1/2022

# Hall Environmental Analysis Laboratory, Inc.

Client Sample ID: FP-15

Collection Date: 7/27/2022 10:55:00 AM

**Received Date:** 7/28/2022 6:30:00 AM

Analyses	Result	RL	Qual Units	DF	Date Analyzed	Batch
EPA METHOD 300.0: ANIONS					Analys	t: JTT
Chloride	ND	60	mg/Kg	20	7/28/2022 11:49:13 AM	69122
EPA METHOD 8015M/D: DIESEL RANGE ORG	SANICS				Analys	t: SB
Diesel Range Organics (DRO)	29	15	mg/Kg	1	7/28/2022 10:28:47 AM	69117
Motor Oil Range Organics (MRO)	ND	49	mg/Kg	1	7/28/2022 10:28:47 AM	69117
Surr: DNOP	90.9	21-129	%Rec	1	7/28/2022 10:28:47 AM	69117
EPA METHOD 8015D: GASOLINE RANGE					Analys	t: RAA
Gasoline Range Organics (GRO)	ND	3.5	mg/Kg	1	7/28/2022 12:35:00 PM	G89856
Surr: BFB	94.9	37.7-212	%Rec	1	7/28/2022 12:35:00 PM	G89856
EPA METHOD 8021B: VOLATILES					Analys	t: RAA
Benzene	ND	0.017	mg/Kg	1	7/28/2022 12:35:00 PM	R89856
Toluene	ND	0.035	mg/Kg	1	7/28/2022 12:35:00 PM	R89856
Ethylbenzene	ND	0.035	mg/Kg	1	7/28/2022 12:35:00 PM	R89856
Xylenes, Total	ND	0.070	mg/Kg	1	7/28/2022 12:35:00 PM	R89856
Surr: 4-Bromofluorobenzene	86.6	70-130	%Rec	1	7/28/2022 12:35:00 PM	R89856

Matrix: SOIL

Refer to the QC Summary report and sample login checklist for flagged QC data and preservation information.

Qualifiers:

- \* Value exceeds Maximum Contaminant Level.
- D Sample Diluted Due to Matrix
- H Holding times for preparation or analysis exceeded
- ND Not Detected at the Reporting Limit
- PQL Practical Quanitative Limit
- S % Recovery outside of range due to dilution or matrix interference
- B Analyte detected in the associated Method Blank
- E Estimated value
- J Analyte detected below quantitation limits
- P Sample pH Not In Range
- RL Reporting Limit

Page 12 of 21

Lab Order **2207E09** 

Date Reported: 8/1/2022

# Hall Environmental Analysis Laboratory, Inc.

CLIENT: ENSOLUM Client Sample ID: FP-16

 Project:
 A New Dawn Dk Gl
 Collection Date: 7/27/2022 11:00:00 AM

 Lab ID:
 2207E09-013
 Matrix: SOIL
 Received Date: 7/28/2022 6:30:00 AM

Analyses	Result	RL	Qual Units	DF	Date Analyzed	Batch
EPA METHOD 300.0: ANIONS					Analys	:: JTT
Chloride	ND	60	mg/Kg	20	7/28/2022 12:01:37 PM	69122
EPA METHOD 8015M/D: DIESEL RANGE ORGANICS					Analys	:: SB
Diesel Range Organics (DRO)	ND	14	mg/Kg	1	7/28/2022 10:53:12 AM	69117
Motor Oil Range Organics (MRO)	ND	48	mg/Kg	1	7/28/2022 10:53:12 AM	69117
Surr: DNOP	86.4	21-129	%Rec	1	7/28/2022 10:53:12 AM	69117
EPA METHOD 8015D: GASOLINE RANGE					Analys	:: RAA
Gasoline Range Organics (GRO)	ND	4.3	mg/Kg	1	7/28/2022 12:54:00 PM	G89856
Surr: BFB	96.9	37.7-212	%Rec	1	7/28/2022 12:54:00 PM	G89856
EPA METHOD 8021B: VOLATILES					Analys	:: RAA
Benzene	ND	0.021	mg/Kg	1	7/28/2022 12:54:00 PM	R89856
Toluene	ND	0.043	mg/Kg	1	7/28/2022 12:54:00 PM	R89856
Ethylbenzene	ND	0.043	mg/Kg	1	7/28/2022 12:54:00 PM	R89856
Xylenes, Total	ND	0.085	mg/Kg	1	7/28/2022 12:54:00 PM	R89856
Surr: 4-Bromofluorobenzene	88.4	70-130	%Rec	1	7/28/2022 12:54:00 PM	R89856

Refer to the QC Summary report and sample login checklist for flagged QC data and preservation information.

Qualifiers:

- \* Value exceeds Maximum Contaminant Level.
- D Sample Diluted Due to Matrix
- H Holding times for preparation or analysis exceeded
- ND Not Detected at the Reporting Limit
- PQL Practical Quanitative Limit
- S % Recovery outside of range due to dilution or matrix interference
- B Analyte detected in the associated Method Blank
- E Estimated value
- J Analyte detected below quantitation limits
- P Sample pH Not In Range
- RL Reporting Limit

Page 13 of 21

Lab Order **2207E09** 

Date Reported: 8/1/2022

# Hall Environmental Analysis Laboratory, Inc.

CLIENT: ENSOLUM Client Sample ID: FP-17

 Project:
 A New Dawn Dk Gl
 Collection Date: 7/27/2022 11:05:00 AM

 Lab ID:
 2207E09-014
 Matrix: SOIL
 Received Date: 7/28/2022 6:30:00 AM

Analyses	Result	RL	Qual Units	DF	Date Analyzed	Batch
EPA METHOD 300.0: ANIONS					Analyst	: JTT
Chloride	ND	60	mg/Kg	20	7/28/2022 12:14:02 PM	69122
EPA METHOD 8015M/D: DIESEL RANGE ORGANICS					Analyst	: SB
Diesel Range Organics (DRO)	ND	15	mg/Kg	1	7/28/2022 11:17:36 AM	69117
Motor Oil Range Organics (MRO)	ND	49	mg/Kg	1	7/28/2022 11:17:36 AM	69117
Surr: DNOP	89.4	21-129	%Rec	1	7/28/2022 11:17:36 AM	69117
EPA METHOD 8015D: GASOLINE RANGE					Analyst	: RAA
Gasoline Range Organics (GRO)	ND	3.7	mg/Kg	1	7/28/2022 1:14:00 PM	G89856
Surr: BFB	92.6	37.7-212	%Rec	1	7/28/2022 1:14:00 PM	G89856
EPA METHOD 8021B: VOLATILES					Analyst	: RAA
Benzene	ND	0.018	mg/Kg	1	7/28/2022 1:14:00 PM	R89856
Toluene	ND	0.037	mg/Kg	1	7/28/2022 1:14:00 PM	R89856
Ethylbenzene	ND	0.037	mg/Kg	1	7/28/2022 1:14:00 PM	R89856
Xylenes, Total	ND	0.074	mg/Kg	1	7/28/2022 1:14:00 PM	R89856
Surr: 4-Bromofluorobenzene	87.8	70-130	%Rec	1	7/28/2022 1:14:00 PM	R89856

Refer to the QC Summary report and sample login checklist for flagged QC data and preservation information.

Qualifiers:

- \* Value exceeds Maximum Contaminant Level.
- D Sample Diluted Due to Matrix
- H Holding times for preparation or analysis exceeded
- ND Not Detected at the Reporting Limit
- PQL Practical Quanitative Limit
- S % Recovery outside of range due to dilution or matrix interference
- B Analyte detected in the associated Method Blank
- E Estimated value
- J Analyte detected below quantitation limits
- P Sample pH Not In Range
- RL Reporting Limit

Page 14 of 21

## **Analytical Report**

Lab Order 2207E09

Date Reported: 8/1/2022

# Hall Environmental Analysis Laboratory, Inc.

Client Sample ID: FP-18

 Project:
 A New Dawn Dk Gl
 Collection Date: 7/27/2022 11:10:00 AM

 Lab ID:
 2207E09-015
 Matrix: SOIL
 Received Date: 7/28/2022 6:30:00 AM

Analyses	Result	RL	Qual Units	DF	Date Analyzed	Batch
EPA METHOD 300.0: ANIONS					Analyst	:: JTT
Chloride	ND	60	mg/Kg	20	7/28/2022 12:26:27 PM	69122
EPA METHOD 8015M/D: DIESEL RANGE ORGANICS					Analyst	:: SB
Diesel Range Organics (DRO)	ND	15	mg/Kg	1	7/28/2022 11:41:48 AM	69117
Motor Oil Range Organics (MRO)	ND	50	mg/Kg	1	7/28/2022 11:41:48 AM	69117
Surr: DNOP	88.3	21-129	%Rec	1	7/28/2022 11:41:48 AM	69117
EPA METHOD 8015D: GASOLINE RANGE					Analyst	: RAA
Gasoline Range Organics (GRO)	ND	3.7	mg/Kg	1	7/28/2022 1:34:00 PM	G89856
Surr: BFB	91.1	37.7-212	%Rec	1	7/28/2022 1:34:00 PM	G89856
EPA METHOD 8021B: VOLATILES					Analyst	:: RAA
Benzene	ND	0.019	mg/Kg	1	7/28/2022 1:34:00 PM	R89856
Toluene	ND	0.037	mg/Kg	1	7/28/2022 1:34:00 PM	R89856
Ethylbenzene	ND	0.037	mg/Kg	1	7/28/2022 1:34:00 PM	R89856
Xylenes, Total	ND	0.075	mg/Kg	1	7/28/2022 1:34:00 PM	R89856
Surr: 4-Bromofluorobenzene	87.7	70-130	%Rec	1	7/28/2022 1:34:00 PM	R89856

Refer to the QC Summary report and sample login checklist for flagged QC data and preservation information.

Qualifiers:

- \* Value exceeds Maximum Contaminant Level.
- D Sample Diluted Due to Matrix
- H Holding times for preparation or analysis exceeded
- ND Not Detected at the Reporting Limit
- PQL Practical Quanitative Limit
- S % Recovery outside of range due to dilution or matrix interference
- B Analyte detected in the associated Method Blank
- E Estimated value
- J Analyte detected below quantitation limits
- P Sample pH Not In Range
- RL Reporting Limit

Page 15 of 21

## **QC SUMMARY REPORT**

#### Hall Environmental Analysis Laboratory, Inc.

2207E09

WO#:

01-Aug-22

**Client: ENSOLUM** 

**Project:** A New Dawn Dk Gl

Sample ID: MB-69122 SampType: mblk TestCode: EPA Method 300.0: Anions

PBS Client ID: Batch ID: 69122 RunNo: 89864

Prep Date: 7/28/2022 Analysis Date: 7/28/2022 SeqNo: 3201834 Units: mq/Kq

SPK value SPK Ref Val %REC %RPD **RPDLimit** Analyte Result **PQL** LowLimit HighLimit Qual

Chloride ND 1.5

Sample ID: LCS-69122 SampType: Ics TestCode: EPA Method 300.0: Anions Client ID: LCSS Batch ID: 69122 RunNo: 89864

Prep Date: 7/28/2022 Analysis Date: 7/28/2022 SeqNo: 3201835 Units: mg/Kg

**RPDLimit** Analyte Result **PQL** SPK value SPK Ref Val %REC LowLimit HighLimit %RPD Qual

Chloride 14 1.5 15.00 93.1 110

Sample ID: MB-69119 TestCode: EPA Method 300.0: Anions SampType: mblk

Client ID: PBS Batch ID: 69119 RunNo: 89865

Prep Date: Analysis Date: 7/28/2022 SeqNo: 3202452 Units: mg/Kg 7/28/2022

Analyte Result PQL SPK value SPK Ref Val %REC HighLimit %RPD **RPDLimit** Qual LowLimit

Chloride ND

Sample ID: LCS-69119 SampType: Ics TestCode: EPA Method 300.0: Anions

Client ID: LCSS Batch ID: 69119 RunNo: 89865

Prep Date: Analysis Date: 7/28/2022 SeqNo: 3202453 7/28/2022 Units: mg/Kg

Result **PQL** SPK value SPK Ref Val %REC HighLimit %RPD **RPDLimit** Qual Analyte LowLimit

Chloride 15 1.5 15.00 n 97.8 90 110

#### Qualifiers:

- Value exceeds Maximum Contaminant Level
- D Sample Diluted Due to Matrix
- Н Holding times for preparation or analysis exceeded
- Not Detected at the Reporting Limit
- POL Practical Quanitative Limit
- % Recovery outside of range due to dilution or matrix interference
- Analyte detected in the associated Method Blank
- Estimated value
- Analyte detected below quantitation limits
- Sample pH Not In Range
- RL Reporting Limit

Page 16 of 21

### Hall Environmental Analysis Laboratory, Inc.

WO#: **2207E09** *01-Aug-22* 

Client: ENSOLUM

**Project:** A New Dawn Dk Gl

Sample ID: MB-69117	SampType: MBLK TestCode: EPA Method 8015M/D: Diesel Range Organics										
Client ID: PBS	Batch	ID: <b>69</b>	117	F	RunNo: 8	9822					
Prep Date: 7/28/2022	Analysis D	ate: 7/	28/2022	9	SeqNo: 3	200941	Units: mg/Kg	9			
Analyte	Result	PQL	SPK value	SPK Ref Val	%REC	LowLimit	HighLimit	%RPD	RPDLimit	Qual	
Diesel Range Organics (DRO)	ND	15									
Motor Oil Range Organics (MRO)	ND	50									
Surr: DNOP	9.3		10.00		93.4	21	129				
Sample ID: LCS-69117	SampT	ype: <b>LC</b>	s	Tes	tCode: El	PA Method	8015M/D: Dies	sel Range	Organics		
Client ID: LCSS	Batch	ID: <b>69</b>	117	F	RunNo: 8	9822					
Prep Date: 7/28/2022	Analysis D	ate: <b>7/</b> 2	28/2022	9	SeqNo: 3	200942	Units: mg/Kg	9			
Analyte	Result	PQL	SPK value	SPK Ref Val	%REC	LowLimit	HighLimit	%RPD	RPDLimit	Qual	
Diesel Range Organics (DRO)	46	15	50.00	0	91.4	64.4	127				
Surr: DNOP	4.6		5.000		92.7	21	129				
Sample ID: MB-69110	SampT	уре: МЕ	BLK	Tes	tCode: El	PA Method	8015M/D: Dies	sel Range	Organics		
Client ID: PBS	Batch	ID: <b>69</b>	110	F	RunNo: 8	9822					
Prep Date: 7/27/2022	Analysis D	ate: <b>7/</b> 2	28/2022	9	SeqNo: 3	201010	Units: %Rec				
Analyte	Result	PQL	SPK value	SPK Ref Val	%REC	LowLimit	HighLimit	%RPD	RPDLimit	Qual	
Surr: DNOP	8.8		10.00		87.8	21	129				
Sample ID: LCS-69110	SampType: LCS TestCode: EPA Method 8015M/D: Diesel Range Organics										
Client ID: LCSS	Batch	ID: <b>69</b>	110	F	RunNo: 8	9822					
Prep Date: 7/27/2022	Analysis D	ate: <b>7/</b>	28/2022	S	SeqNo: 3	201017	Units: %Rec				
Analyte	Result	PQL	SPK value	SPK Ref Val	%REC	LowLimit	HighLimit	%RPD	RPDLimit	Qual	

Sample ID: 2207E09-002AMS	Samp	Type: MS	3	Tes	tCode: <b>EF</b>	PA Method	8015M/D: Die	sel Range	Organics	
Client ID: FPW-4	Bato	h ID: 69	117	F	RunNo: 89	9822				
Prep Date: 7/28/2022	Analysis I	Date: <b>7/</b>	28/2022	5	SeqNo: 32	201305	Units: mg/K	g		
Analyte	Result	PQL	SPK value	SPK Ref Val	%REC	LowLimit	HighLimit	%RPD	RPDLimit	Qual
Diesel Range Organics (DRO)	46	15	49.41	0	93.8	36.1	154			
Surr: DNOP	4.6		4.941		93.8	21	129			

5.000

4.6

Sample ID: 2	207E09-002AMSD	SampTy	/pe: <b>MS</b>	SD.	Tes	tCode: El	PA Method	8015M/D: Die	sel Range	Organics	
Client ID: F	PW-4	Batch	ID: <b>69</b> 1	117	F	RunNo: 8	9822				
Prep Date:	7/28/2022	Analysis Da	ate: <b>7/</b> 2	28/2022	5	SeqNo: 3	201306	Units: mg/K	g		
Analyte		Result	PQL	SPK value	SPK Ref Val	%REC	LowLimit	HighLimit	%RPD	RPDLimit	Qual
Diesel Range Ord	ganics (DRO)	47	14	48.03	0	97.4	36.1	154	2.07	33.9	

#### Qualifiers:

Surr: DNOP

- Value exceeds Maximum Contaminant Level.
- D Sample Diluted Due to Matrix
- H Holding times for preparation or analysis exceeded
- ND Not Detected at the Reporting Limit
- PQL Practical Quanitative Limit
- B Analyte detected in the associated Method Blank

21

91.8

129

- E Estimated value
- J Analyte detected below quantitation limits
- P Sample pH Not In Range
- RL Reporting Limit

Page 17 of 21

### Hall Environmental Analysis Laboratory, Inc.

4.6

WO#: **2207E09** *01-Aug-22* 

Client: ENSOLUM

Surr: DNOP

**Project:** A New Dawn Dk Gl

Sample ID: 2207E09-002AMSD SampType: MSD TestCode: EPA Method 8015M/D: Diesel Range Organics

Client ID: **FPW-4** Batch ID: **69117** RunNo: **89822** 

Prep Date: 7/28/2022 Analysis Date: 7/28/2022 SeqNo: 3201306 Units: mg/Kg

4.803

Analyte Result PQL SPK value SPK Ref Val %REC LowLimit HighLimit %RPD RPDLimit Qual

96.7

21

129

0

0

Qualifiers:

Value exceeds Maximum Contaminant Level.

D Sample Diluted Due to Matrix

H Holding times for preparation or analysis exceeded

ND Not Detected at the Reporting Limit

PQL Practical Quanitative Limit

S % Recovery outside of range due to dilution or matrix interference

B Analyte detected in the associated Method Blank

E Estimated value

J Analyte detected below quantitation limits

P Sample pH Not In Range

RL Reporting Limit

Page 18 of 21

### Hall Environmental Analysis Laboratory, Inc.

WO#: **2207E09** *01-Aug-22* 

Client: ENSOLUM

**Project:** A New Dawn Dk Gl

Sample ID: 2.5ug gro Ics SampType: LCS TestCode: EPA Method 8015D: Gasoline Range

Client ID: LCSS Batch ID: G89856 RunNo: 89856

Prep Date: Analysis Date: 7/28/2022 SeqNo: 3200353 Units: mq/Kq

SPK Ref Val %RPD **RPDLimit** Analyte Result **PQL** SPK value %REC LowLimit HighLimit Qual Gasoline Range Organics (GRO) 24 5.0 25.00 n 97.1 72.3 137 Surr: BFB 2000 1000 200 37.7 212

Sample ID: mb SampType: MBLK TestCode: EPA Method 8015D: Gasoline Range

Client ID: PBS Batch ID: G89856 RunNo: 89856

Prep Date: Analysis Date: 7/28/2022 SeqNo: 3200354 Units: mg/Kg

Analyte Result PQL SPK value SPK Ref Val %REC LowLimit HighLimit %RPD RPDLimit Qual
Gasoline Range Organics (GRO) ND 5.0

Surr: BFB 860 1000 86.4 37.7 212

Sample ID: mb SampType: MBLK TestCode: EPA Method 8015D: Gasoline Range
Client ID: PBS Batch ID: G89841 RunNo: 89841

Prep Date: Analysis Date: 7/28/2022 SeqNo: 3201251 Units: mg/Kg

SPK value SPK Ref Val %REC %RPD **RPDLimit** Analyte Result **PQL** LowLimit HighLimit Qual Gasoline Range Organics (GRO) ND 5.0 Surr: BFB 1000 1000 103 37.7 212

Surr: BFB 1000 1000 103 37.7 212

Sample ID: 2.5ug gro Ics

SampType: LCS

TestCode: EPA Method 8015D: Gasoline Range

Client ID: LCSS

Batch ID: G89841

RunNo: 89841

Prep Date:

Analysis Date: 7/28/2022

SeqNo: 3201252

Units: mg/Kg

Result PQL SPK value SPK Ref Val %REC LowLimit HighLimit %RPD **RPDLimit** Qual Gasoline Range Organics (GRO) 26 105 5.0 25.00 72.3 137 Surr: BFB 2000 1000 205 37.7 212

Sample ID: 2207e09-006ams SampType: MS TestCode: EPA Method 8015D: Gasoline Range
Client ID: FP-9 Batch ID: R89856 RunNo: 89856
Prep Date: Analysis Date: 7/28/2022 SeqNo: 3201548 Units: %Rec

 Analyte
 Result
 PQL
 SPK value
 SPK Ref Val
 %REC
 LowLimit
 HighLimit
 %RPD
 RPDLimit
 Qual

 Surr: BFB
 1500
 768.6
 196
 37.7
 212

Sample ID: 2207e09-006amsd SampType: MSD TestCode: EPA Method 8015D: Gasoline Range

 Client ID:
 FP-9
 Batch ID:
 R89856
 RunNo:
 89856

 Prep Date:
 Analysis Date:
 7/28/2022
 SeqNo:
 3201549
 Units

Prep Date: Analysis Date: 7/28/2022 SeqNo: 3201549 Units: %Rec

Analyte Result PQL SPK value SPK Ref Val %REC LowLimit HighLimit %RPD RPDLimit Qual

Analyte Result PQL SPK value SPK Ref Val %REC LowLimit HighLimit %RPD RPDLimit Qual Surr: BFB 1500 768.6 189 37.7 212 0 0

#### Qualifiers:

Value exceeds Maximum Contaminant Level.

D Sample Diluted Due to Matrix

H Holding times for preparation or analysis exceeded

ND Not Detected at the Reporting Limit PQL Practical Quanitative Limit

S % Recovery outside of range due to dilution or matrix interference

B Analyte detected in the associated Method Blank

E Estimated value

J Analyte detected below quantitation limits

P Sample pH Not In Range

RL Reporting Limit

Page 19 of 21

### Hall Environmental Analysis Laboratory, Inc.

WO#: **2207E09** 

01-Aug-22

Client: ENSOLUM

**Project:** A New Dawn Dk Gl

Sample ID: 100ng btex Ics	SampType: LCS TestCode: EPA Method 8021B: Volatiles											
Client ID: LCSS	Batcl	h ID: <b>R8</b> !	9856	F	RunNo: 89	9856						
Prep Date:	Analysis D	Date: <b>7/</b> 2	28/2022	5	SeqNo: 32	200364	Units: mg/K	(g				
Analyte	Result	PQL	SPK value	SPK Ref Val	%REC	LowLimit	HighLimit	%RPD	RPDLimit	Qual		
Benzene	0.86	0.025	1.000	0	86.3	80	120					
Toluene	0.89	0.050	1.000	0	88.9	80	120					
Ethylbenzene	0.90	0.050	1.000	0	89.8	80	120					
Xylenes, Total	2.7	0.10	3.000	0	90.0	80	120					
Surr: 4-Bromofluorobenzene	0.91		1.000		90.7	70	130					
Sample ID: mb	SampT	Гуре: МЕ	BLK	Tes	tCode: EF	PA Method	8021B: Volati	iles				
Client ID: PBS	Batcl	h ID: <b>R8</b>	9856	F	RunNo: 8	9856						
Prep Date:	Analysis D	Date: <b>7/</b> 2	28/2022	5	SeqNo: 32	200365	Units: mg/K	(g				
Analyte	Result	PQL	SPK value	SPK Ref Val	%REC	LowLimit	HighLimit	%RPD	RPDLimit	Qual		
Benzene	ND	0.025										
Toluene	ND	0.050										
Ethylbenzene	ND	0.050										
Xylenes, Total	ND	0.10										
Surr: 4-Bromofluorobenzene	0.82		1.000		82.3	70	130					
Sample ID: mb	Samp1	Гуре: МЕ	BLK	Tes	tCode: EF	PA Method	8021B: Volati	iles				
Client ID: PBS	Batcl	h ID: <b>B8</b> !	9841	F	RunNo: 89	9841						
Prep Date:	Analysis D	Date: 7/2	28/2022	5	SeqNo: 32	201290	Units: mg/K	(g				
Analyte	Result	PQL	SPK value	SPK Ref Val	%REC	LowLimit	HighLimit	%RPD	RPDLimit	Qual		
Benzene	ND	0.025										
Toluene	ND	0.050										
Ethylbenzene	ND	0.050										
Xylenes, Total	ND	0.10										
Surr: 4-Bromofluorobenzene	0.97		1.000		97.0	70	130					
Sample ID: 100ng btex lcs	Samp1	Гуре: <b>LC</b>	s	Tes	tCode: EF	PA Method	8021B: Volati	iles				
Client ID: LCSS	Batch	h ID: <b>B8</b>	9841	F	RunNo: 89	9841						
Prep Date:	Analysis D	Date: 7/2	28/2022	S	SeqNo: 32	201291	Units: mg/K	(g				
Analyte	Result	PQL	SPK value	SPK Ref Val	%REC	LowLimit	HighLimit	%RPD	RPDLimit	Qual		
Benzene	0.94	0.025	1.000	0	93.5	80	120					
Toluene	0.97	0.050	1.000	0	96.6	80	120					
Ethylbenzene	0.96	0.050	1.000	0	96.1	80	120					

#### Qualifiers:

Xylenes, Total

- Value exceeds Maximum Contaminant Level.
- D Sample Diluted Due to Matrix

Surr: 4-Bromofluorobenzene

- H Holding times for preparation or analysis exceeded
- ND Not Detected at the Reporting Limit
- PQL Practical Quanitative Limit
- S % Recovery outside of range due to dilution or matrix interference

2.9

0.96

0.10

3.000

1.000

B Analyte detected in the associated Method Blank

96.0

96.4

80

70

120

130

- E Estimated value
- J Analyte detected below quantitation limits
- P Sample pH Not In Range
- RL Reporting Limit

Page 20 of 21

### Hall Environmental Analysis Laboratory, Inc.

WO#: **2207E09** 

01-Aug-22

Client: ENSOLUM

**Project:** A New Dawn Dk Gl

Sample ID: 2207e09-001ams	Samp	Гуре: М.S	i	Tes	tCode: EF	PA Method	8021B: Volati	les		
Client ID: FPW-3	Batc	h ID: <b>B8</b> !	9841	F	RunNo: 89	9841				
Prep Date:	Analysis [	Date: <b>7/</b> 2	28/2022	5	SeqNo: 32	201299	Units: mg/K	g		
Analyte	Result	PQL	SPK value	SPK Ref Val	%REC	LowLimit	HighLimit	%RPD	RPDLimit	Qual
Benzene	0.75	0.019	0.7663	0	97.8	68.8	120			
Toluene	0.79	0.038	0.7663	0	103	73.6	124			
Ethylbenzene	0.80	0.038	0.7663	0	104	72.7	129			
Xylenes, Total	2.4	0.077	2.299	0	103	75.7	126			
Surr: 4-Bromofluorobenzene	0.76		0.7663		98.9	70	130			

Sample ID: <b>2207e09-001amsd</b>	SampT	ype: MS	SD.	Tes	tCode: EF	PA Method	8021B: Volati	les		
Client ID: FPW-3	Batch	n ID: <b>B8</b> 9	9841	F	RunNo: 89	9841				
Prep Date:	Analysis D	Date: 7/2	28/2022	5	SeqNo: 32	201300	Units: mg/K	g		
Analyte	Result	PQL	SPK value	SPK Ref Val	%REC	LowLimit	HighLimit	%RPD	RPDLimit	Qual
Benzene	0.71	0.019	0.7663	0	93.1	68.8	120	4.86	20	
Toluene	0.75	0.038	0.7663	0	97.9	73.6	124	5.05	20	
Ethylbenzene	0.76	0.038	0.7663	0	99.6	72.7	129	4.32	20	
Xylenes, Total	2.299	0	100	75.7	126	2.88	20			
Surr: 4-Bromofluorobenzene	0.76		0.7663		99.3	70	130	0	0	

Sample ID: 2207e09-007ams	SampT	Гуре: МЅ	1	Tes	tCode: <b>EF</b>	PA Method	8021B: Volati	les	•	
Client ID: FP-10	Batcl	h ID: R8	9856	F	RunNo: 89	9856				
Prep Date:	Analysis D	Date: 7/2	28/2022	9	SeqNo: 32	201582	Units: mg/K	g		
Analyte	Result	PQL	SPK value	SPK Ref Val	%REC	LowLimit	HighLimit	%RPD	RPDLimit	Qual
Benzene	0.68	0.020	0.7899	0	86.2	68.8	120			
Toluene	0.70	0.039	0.7899	0	89.0	73.6	124			
Ethylbenzene	0.72	0.039	0.7899	0	90.8	72.7	129			
Xylenes, Total	2.1	0.079	2.370	0	90.7	75.7	126			
Surr: 4-Bromofluorobenzene	0.67		0.7899		84.9	70	130			

Sample ID: <b>2207e09-007amsd</b>	SampT	SampType: MSD TestCode: EPA Method 8021B: Volatiles										
Client ID: FP-10	Batch	n ID: <b>R8</b> 9	9856	F	RunNo: 89	9856						
Prep Date:	Analysis D	Date: 7/2	28/2022	5	SeqNo: 32	g						
Analyte	Result	PQL	SPK value	SPK Ref Val	%REC	LowLimit	HighLimit	%RPD	RPDLimit	Qual		
Benzene	0.66	0.020	0.7899	0	83.4	68.8	120	3.26	20			
Toluene	0.68	0.039	0.7899	0	85.9	73.6	124	3.54	20			
Ethylbenzene	0.69	0.039	0.7899	0	88.0	72.7	129	3.15	20			
Xylenes, Total	2.1	0.079	2.370	0	88.2	75.7	126	2.76	20			
Surr: 4-Bromofluorobenzene	0.66		0.7899		83.8	70	130	0	0			

#### Qualifiers:

- Value exceeds Maximum Contaminant Level.
- D Sample Diluted Due to Matrix
- H Holding times for preparation or analysis exceeded
- ND Not Detected at the Reporting Limit
- PQL Practical Quanitative Limit
- S % Recovery outside of range due to dilution or matrix interference
- B Analyte detected in the associated Method Blank
- E Estimated value
- J Analyte detected below quantitation limits
- P Sample pH Not In Range
- RL Reporting Limit

Page 21 of 21



Hall Environmental Analysis Laboratory 4901 Hawkins NE Albuquerque, NM 87109

TEL: 505-345-3975 FAX: 505-345-4107 Website: www.hallenvironmental.com

## Sample Log-In Check List

Client Name:	ENSOLU	JM	Wo	rk Order Nu	ımber: 220	7E09			RcptNo: 1	
Received By:	Juan Ro	oias	7/28/3	2022 6:30:0	00 AM		Luane	19		
Completed By:	Juan Ro				100 (0000000)		Juans	2 //.		
Reviewed By:	(mc	-		2022 6:59:4	8 AM		Juan	9		
Reviewed By:	Cmc		7/28	1/22						
Chain of Cus	stody									
1. Is Chain of C	custody com	plete?			Yes	~	No	Not Pres	ent 🗍	
2. How was the	sample de	livered?			Cou	ırier			on	
Log In										
3. Was an atter	npt made to	cool the sam	ples?		Yes	<b>✓</b>	No [		NA 🗆	
<ol><li>Were all sam</li></ol>	ples receive	ed at a temper	ature of >0° C	to 6.0°C	Yes	<b>~</b>	No [		NA 🗆	
5. Sample(s) in	proper cont	ainer(s)?			Yes	<b>V</b>	No [			
0.0					-			_		
6. Sufficient sam					Yes	<b>~</b>	No _			
7. Are samples (			operly preserv	red?	Yes	<b>✓</b>	No 🗆			
8. Was preserva	tive added t	to bottles?			Yes		No 🗸	, N	A 🗆	
9. Received at le	ast 1 vial w	ith headspace	<1/4" for AQ	VOA?	Yes		No 🗆	] N	IA 🗸	
10. Were any san	nple contair	ners received b	oroken?		Yes		No 🔻			
								# of preserve bottles chec	ed ked	
11. Does paperwo					Yes	<b>✓</b>	No 🗆	for pH:		
(Note discrepa									(<2 or >12 unless noted	<u>a)</u>
12. Are matrices of						<b>~</b>	No L	Adjust	ed?	
13. Is it clear what			?			<b>~</b>	No L		- bck	
14. Were all holdin (If no, notify cu	istomer for	e to be met? authorization.)			Yes	<b>✓</b>	No L	Checke	ed by: 3772872	2
Special Handli	ing (if ap	plicable)								
15. Was client not			with this order	?	Yes		No 🗆	N	IA 🗹	
Person	Notified:			Date				_		
By Who	m:	<u> </u>		Via:	eMa	il 🖂	Phone Fa	ov		
Regardir	ng:			via.	CIVIE		riione ra	ax In Person		
Client In	structions:					-				
16. Additional ren	narks:									
17. Cooler Inform										
Cooler No	Temp °C	Condition	Seal Intact	Sool No	Ca-LC	. 1	0: 15			
1	3.2	Good	ocai ilitact	Seal No	Seal Da	le	Signed By			
2	0.8	Good								

Received by OCD: 6/	/12/2023 1	39:59 PM			_	ГТ		ТТ	-i	ГТ		Pa <sub>i</sub>	ge 79 of	103
INVIRONMENTAL YSIS LABORATORY environmental.com	7109 17											81	See	nalytical report.
IALL ENVIRONI NALYSIS LABO www.hallenvironmental.com	Albuquerque, NM 87109 Fax 505-345-4107 alysis Request	(Present/Absent) m	ו טומו בטוווטו									100		on the a
E - E	erque, NI 505-345- Request	AL AN MARKET	/-im92) 0728		+							- '		otated
IS M	buquer Fax 50 ysis R	(10)	(AOV) 0828					$\vdash$				1	T	early n
<b>YS</b>	- Albuqu Fax Analysis	POS 'HOS' YOU 'SO	Cl) Bt W	7	1	1	7 /			1	17	100	30	ill be cl
			RCRA 8 Met				-		7 2		•	in long	V60303	data w
HALL ANAL www.hall	ins N 15-39	30 or 82705IMS	PAHs by 83°							100				racted
- 4	Hawkins NE 505-345-3975		EDB (Metho									Tor R RA	( F	np-cont
	4901 Hawkins NE Tel. 505-345-397	qes/8082 PCB's									_		AFE	Any st
	4 L	GRO / DRO / MRO)		1	1	1	1/		//	, ,	1	Remarks:	1	sibility.
		(8021)		7 :	1	- 1	77		77	7	7/	- Re		his pos
1898 St. 7. 18-32	0	S ON O	6.5-0=3.2 (°C 6.5-0=6.5 HEAL No.	100-	-603	h00-	1965	400	000	010	95	Date Time // 52 // //	Date Time -7 28/22 6:3C	ries. This serves as notice of t
d MRush	4 133 (1	g 7 1 1 1	O(including CF): S, T	The state of the s	Cost.	God	Just	Cost	Pool,	1000	Cos	Via:	Via:	accredited laborator
Turn-Around Time:  ☐ Standard & Project Name:	St #:	Project Manager: $\frac{K \leq C}{D}$ Sampler: $\frac{D}{D}$ On Ice: $\frac{D}{D}$	Cooler Temp(including cF): Container Preserva Type and # Type	1405							_	Received by:	Received by:	contracted to other
Chain-of-Custody Record Client: Ensure LLC Submilling Address: Let Chain Address: Let Cha	874	email or Fax#:  □ QA/QC Package: □ Standard □ Level 4 (Full Validation)  □ Az Compliance □ NELAC □ Other □ EDD (Type)	Date Time Matrix Sample Name	127 1000 S FDW-3	5 0101	(H)	1/27 1020 5 FPW-7	7 1030	1/27/035 > 5-11	1-8 8 8-1	0/2	Time: 1/23/1911	Date: Time: Relinquished by:	If necessary, samples submitted to Hall Environmental may be subcontracted to other accredited laboratories. This serves as notice of this possibility. Any sub-contracted data will be clearly notated on the analytical report

Ked	ceive	a by (	UCL	): 0/I	2/20	23 /	-39	:59 P	<u>M_</u>							Γ	Г	Т	Τ				Т		П		<u>ge 80 of .</u>	103 
247		LABORATORY		109		Ž.																					of the state of th	alytical report.
				Albuquerane. NM 87109	505-345-4107	Request	(tr	ypset.	УДU					S) 0728 DO letoT													2	otated on the ana
		ANALYSIS		aner	Fax 5(	sis R								v) 0528									$\dashv$		-			learly n
	U	ZS T	ivnal	Albu	ш	Analysis	ÞӨ	S. FE	A.	10 <sup>8</sup> °	3, 1			C) E B		1	7											will be o
		4		· 当	975	۷		*			S	etal	∍W :	8 AROR										.1			eg .	data v
	5		VVV	kins I	45-3			SMI	S0					g sHAq													geod 1	ntracted
				4901 Hawkins NE	505-345-3975									EDB (M													3	sub-cor
				901	Tel.		(0							`08:H9T 59 1808										_	4	ks:	$\sim$	, Any
				4	•									BTEX /	7	1	1						-			Remarks:		ssibility
		ı				A will	.,				1		0	7 7 7 1 0	2	1	1		-			7		-	$\dashv$	<u>~</u>	0	this po
And the second second second	80001	12 Rush 7-28-22	=	DK/6L		66	*		2	7,5	oN 🗆		2023.2 ("	O.F-070.8 HEAL NO.	-013	510	1510			-	1.40					7/27/22  6	J2872 630	is. This serves as notice of
			.: •	220		116614	ager:		SURMEL	C. D. Apon		2	Vincluding CF): 3	Preservative Type	Poly .	Col	die		F.4			A				Via:	3	ccredited laboratorie
	Turn-Around Time:	□ Standard	Project Name:	ANEWE	Project #:	05	Project Manager:	,	ا ا	ن	On Ice:	# of Coolers:	Cooler Temp(including CF):	Container Type and #	Hazen	-	_								:	Received by:	Received by:	contracted to other a
	Chain-of-Custody Record	ent: Ensolum, LLC.		Mailing Address: 106 5 B 10 Caland	Suit A 87470	202) hone #:	email or Fax#:	age:	☐ Standard ☐ Level 4 (Full Validation)		□ NELAC □ Other	EDD (Type)		Time Matrix Sample Name	5 5-16	137 1105 5 517	81-5 8 0111 76								j	22)    s    Kelinquished by:	Time: Relifiquished by:	If necessary, samples submitted to Hall Environmental may be subcontracted to other accredited Jahonatories. This serves as notice of this nossibility. Any sub-contracted data will be clearly notated on the analytical renort
Rel	lease	.≝ d to I	mas	gui.	6/13	원 /202	E E	AG:4	P	N CC				Date	13	10	1/3								-	77/2>	Date:	



4901 Hawkins NE Albuquerque, NM 87109 TEL: 505-345-3975 FAX: 505-345-4107 Website: www.hallenvironmental.com

Hall Environmental Analysis Laboratory

July 27, 2022

Kyle Summers
ENSOLUM
606 S. Rio Grande Suite A
Aztec, NM 87410
TEL: (903) 821-5603

**FAX** 

RE: A New Dawn DR GL OrderNo.: 2207B14

#### Dear Kyle Summers:

Hall Environmental Analysis Laboratory received 14 sample(s) on 7/22/2022 for the analyses presented in the following report.

These were analyzed according to EPA procedures or equivalent. To access our accredited tests please go to www.hallenvironmental.com or the state specific web sites. In order to properly interpret your results, it is imperative that you review this report in its entirety. See the sample checklist and/or the Chain of Custody for information regarding the sample receipt temperature and preservation. Data qualifiers or a narrative will be provided if the sample analysis or analytical quality control parameters require a flag. When necessary, data qualifiers are provided on both the sample analysis report and the QC summary report, both sections should be reviewed. All samples are reported, as received, unless otherwise indicated. Lab measurement of analytes considered field parameters that require analysis within 15 minutes of sampling such as pH and residual chlorine are qualified as being analyzed outside of the recommended holding time.

Please don't hesitate to contact HEAL for any additional information or clarifications.

ADHS Cert #AZ0682 -- NMED-DWB Cert #NM9425 -- NMED-Micro Cert #NM0901

Sincerely,

Andy Freeman

Laboratory Manager

Indes

4901 Hawkins NE

Albuquerque, NM 87109

Date Reported: 7/27/2022

### Hall Environmental Analysis Laboratory, Inc.

CLIENT: ENSOLUM Client Sample ID: S-1A

 Project:
 A New Dawn DR GL
 Collection Date: 7/21/2022 10:00:00 AM

 Lab ID:
 2207B14-001
 Matrix: SOIL
 Received Date: 7/22/2022 6:25:00 AM

 Analyses
 Result
 RL
 Qual
 Units
 DF
 Date Analyzed
 Batch

 EPA METHOD 300.0: ANIONS
 Chloride
 ND
 60
 mg/Kg
 20
 7/22/2022 10:46:41 AM
 68986

Refer to the QC Summary report and sample login checklist for flagged QC data and preservation information.

Qualifiers:

- \* Value exceeds Maximum Contaminant Level.
- D Sample Diluted Due to Matrix
- H Holding times for preparation or analysis exceeded
- ND Not Detected at the Reporting Limit
- PQL Practical Quanitative Limit
- S % Recovery outside of range due to dilution or matrix interference
- B Analyte detected in the associated Method Blank
- E Estimated value
- J Analyte detected below quantitation limits
- P Sample pH Not In Range
- RL Reporting Limit

Page 1 of 18

Date Reported: 7/27/2022

### Hall Environmental Analysis Laboratory, Inc.

CLIENT: ENSOLUM Client Sample ID: FP-1

 Project:
 A New Dawn DR GL
 Collection Date: 7/21/2022 10:05:00 AM

 Lab ID:
 2207B14-002
 Matrix: SOIL
 Received Date: 7/22/2022 6:25:00 AM

Analyses	Result	RL	Qual Units	DF	Date Analyzed	Batch
EPA METHOD 300.0: ANIONS					Analyst	: NAI
Chloride	ND	60	mg/Kg	20	7/22/2022 10:59:06 AM	68986
EPA METHOD 8015M/D: DIESEL RANGE ORGA	ANICS				Analyst	SB
Diesel Range Organics (DRO)	18	15	mg/Kg	1	7/22/2022 12:24:53 PM	68982
Motor Oil Range Organics (MRO)	ND	50	mg/Kg	1	7/22/2022 12:24:53 PM	68982
Surr: DNOP	96.5	51.1-141	%Rec	1	7/22/2022 12:24:53 PM	68982
EPA METHOD 8015D: GASOLINE RANGE					Analyst	NSB
Gasoline Range Organics (GRO)	ND	3.2	mg/Kg	1	7/22/2022 9:26:19 AM	G89719
Surr: BFB	105	37.7-212	%Rec	1	7/22/2022 9:26:19 AM	G89719
EPA METHOD 8021B: VOLATILES					Analyst	NSB
Benzene	ND	0.016	mg/Kg	1	7/22/2022 9:26:19 AM	B89719
Toluene	ND	0.032	mg/Kg	1	7/22/2022 9:26:19 AM	B89719
Ethylbenzene	ND	0.032	mg/Kg	1	7/22/2022 9:26:19 AM	B89719
Xylenes, Total	ND	0.064	mg/Kg	1	7/22/2022 9:26:19 AM	B89719
Surr: 4-Bromofluorobenzene	98.7	70-130	%Rec	1	7/22/2022 9:26:19 AM	B89719

Refer to the QC Summary report and sample login checklist for flagged QC data and preservation information.

Qualifiers:

- \* Value exceeds Maximum Contaminant Level.
- D Sample Diluted Due to Matrix
- H Holding times for preparation or analysis exceeded
- ND Not Detected at the Reporting Limit
- PQL Practical Quanitative Limit
- S % Recovery outside of range due to dilution or matrix interference
- B Analyte detected in the associated Method Blank
- E Estimated value
- J Analyte detected below quantitation limits
- P Sample pH Not In Range
- RL Reporting Limit

Page 2 of 18

Date Reported: 7/27/2022

### Hall Environmental Analysis Laboratory, Inc.

CLIENT: ENSOLUM Client Sample ID: FP-2

 Project:
 A New Dawn DR GL
 Collection Date: 7/21/2022 10:10:00 AM

 Lab ID:
 2207B14-003
 Matrix: SOIL
 Received Date: 7/22/2022 6:25:00 AM

Analyses	Result	RL	Qual Units	DF	Date Analyzed	Batch
EPA METHOD 300.0: ANIONS					Analyst	: NAI
Chloride	ND	60	mg/Kg	20	7/22/2022 11:11:30 AM	68986
EPA METHOD 8015M/D: DIESEL RANGE ORG	ANICS				Analyst	: SB
Diesel Range Organics (DRO)	ND	15	mg/Kg	1	7/22/2022 12:48:35 PM	68982
Motor Oil Range Organics (MRO)	ND	49	mg/Kg	1	7/22/2022 12:48:35 PM	68982
Surr: DNOP	96.2	51.1-141	%Rec	1	7/22/2022 12:48:35 PM	68982
EPA METHOD 8015D: GASOLINE RANGE					Analyst	: NSB
Gasoline Range Organics (GRO)	ND	3.3	mg/Kg	1	7/22/2022 9:49:53 AM	G89719
Surr: BFB	102	37.7-212	%Rec	1	7/22/2022 9:49:53 AM	G89719
EPA METHOD 8021B: VOLATILES					Analyst	: NSB
Benzene	ND	0.017	mg/Kg	1	7/22/2022 9:49:53 AM	B89719
Toluene	ND	0.033	mg/Kg	1	7/22/2022 9:49:53 AM	B89719
Ethylbenzene	ND	0.033	mg/Kg	1	7/22/2022 9:49:53 AM	B89719
Xylenes, Total	ND	0.066	mg/Kg	1	7/22/2022 9:49:53 AM	B89719
Surr: 4-Bromofluorobenzene	103	70-130	%Rec	1	7/22/2022 9:49:53 AM	B89719

Refer to the QC Summary report and sample login checklist for flagged QC data and preservation information.

Qualifiers:

- \* Value exceeds Maximum Contaminant Level.
- D Sample Diluted Due to Matrix
- H Holding times for preparation or analysis exceeded
- ND Not Detected at the Reporting Limit
- PQL Practical Quanitative Limit
- S % Recovery outside of range due to dilution or matrix interference
- B Analyte detected in the associated Method Blank
- E Estimated value
- J Analyte detected below quantitation limits
- P Sample pH Not In Range
- RL Reporting Limit

Page 3 of 18

Date Reported: 7/27/2022

### Hall Environmental Analysis Laboratory, Inc.

CLIENT: ENSOLUM Client Sample ID: FP-3

 Project:
 A New Dawn DR GL
 Collection Date: 7/21/2022 10:15:00 AM

 Lab ID:
 2207B14-004
 Matrix: SOIL
 Received Date: 7/22/2022 6:25:00 AM

Analyses	Result	RL	Qual	Units	DF	Date Analyzed	Batch
EPA METHOD 300.0: ANIONS						Analyst	: NAI
Chloride	ND	60		mg/Kg	20	7/22/2022 11:23:54 AM	68986
EPA METHOD 8015M/D: DIESEL RANGE ORGA	ANICS					Analyst	: SB
Diesel Range Organics (DRO)	ND	15		mg/Kg	1	7/22/2022 1:12:17 PM	68982
Motor Oil Range Organics (MRO)	ND	50		mg/Kg	1	7/22/2022 1:12:17 PM	68982
Surr: DNOP	94.1	51.1-141		%Rec	1	7/22/2022 1:12:17 PM	68982
EPA METHOD 8015D: GASOLINE RANGE						Analyst	: NSB
Gasoline Range Organics (GRO)	ND	3.5		mg/Kg	1	7/22/2022 10:28:25 AM	G89719
Surr: BFB	105	37.7-212		%Rec	1	7/22/2022 10:28:25 AM	G89719
EPA METHOD 8021B: VOLATILES						Analyst	: NSB
Benzene	ND	0.018		mg/Kg	1	7/22/2022 10:28:25 AM	B89719
Toluene	ND	0.035		mg/Kg	1	7/22/2022 10:28:25 AM	B89719
Ethylbenzene	ND	0.035		mg/Kg	1	7/22/2022 10:28:25 AM	B89719
Xylenes, Total	ND	0.070		mg/Kg	1	7/22/2022 10:28:25 AM	B89719
Surr: 4-Bromofluorobenzene	131	70-130	S	%Rec	1	7/22/2022 10:28:25 AM	B89719

Refer to the QC Summary report and sample login checklist for flagged QC data and preservation information.

Qualifiers:

- \* Value exceeds Maximum Contaminant Level.
- D Sample Diluted Due to Matrix
- H Holding times for preparation or analysis exceeded
- ND Not Detected at the Reporting Limit
- PQL Practical Quanitative Limit
- S % Recovery outside of range due to dilution or matrix interference
- B Analyte detected in the associated Method Blank
- E Estimated value
- J Analyte detected below quantitation limits
- P Sample pH Not In Range
- RL Reporting Limit

Page 4 of 18

Date Reported: 7/27/2022

### Hall Environmental Analysis Laboratory, Inc.

CLIENT: ENSOLUM Client Sample ID: FP-4

 Project:
 A New Dawn DR GL
 Collection Date: 7/21/2022 10:20:00 AM

 Lab ID:
 2207B14-005
 Matrix: SOIL
 Received Date: 7/22/2022 6:25:00 AM

Analyses	Result	RL	Qual Units	DF	Date Analyzed	Batch
EPA METHOD 300.0: ANIONS					Analyst	: NAI
Chloride	ND	60	mg/Kg	20	7/22/2022 11:36:18 AM	68986
EPA METHOD 8015M/D: DIESEL RANGE ORG	ANICS				Analyst	SB
Diesel Range Organics (DRO)	ND	15	mg/Kg	1	7/22/2022 1:36:01 PM	68982
Motor Oil Range Organics (MRO)	ND	49	mg/Kg	1	7/22/2022 1:36:01 PM	68982
Surr: DNOP	93.9	51.1-141	%Rec	1	7/22/2022 1:36:01 PM	68982
EPA METHOD 8015D: GASOLINE RANGE					Analyst	NSB
Gasoline Range Organics (GRO)	ND	3.6	mg/Kg	1	7/22/2022 10:52:06 AM	G89719
Surr: BFB	91.3	37.7-212	%Rec	1	7/22/2022 10:52:06 AM	G89719
EPA METHOD 8021B: VOLATILES					Analyst	NSB
Benzene	ND	0.018	mg/Kg	1	7/22/2022 10:52:06 AM	B89719
Toluene	ND	0.036	mg/Kg	1	7/22/2022 10:52:06 AM	B89719
Ethylbenzene	ND	0.036	mg/Kg	1	7/22/2022 10:52:06 AM	B89719
Xylenes, Total	ND	0.073	mg/Kg	1	7/22/2022 10:52:06 AM	B89719
Surr: 4-Bromofluorobenzene	103	70-130	%Rec	1	7/22/2022 10:52:06 AM	B89719

Refer to the QC Summary report and sample login checklist for flagged QC data and preservation information.

Qualifiers:

- \* Value exceeds Maximum Contaminant Level.
- D Sample Diluted Due to Matrix
- H Holding times for preparation or analysis exceeded
- ND Not Detected at the Reporting Limit
- PQL Practical Quanitative Limit
- S % Recovery outside of range due to dilution or matrix interference
- B Analyte detected in the associated Method Blank
- E Estimated value
- J Analyte detected below quantitation limits
- P Sample pH Not In Range
- RL Reporting Limit

Page 5 of 18

Date Reported: 7/27/2022

### Hall Environmental Analysis Laboratory, Inc.

CLIENT: ENSOLUM Client Sample ID: FP-5

 Project:
 A New Dawn DR GL
 Collection Date: 7/21/2022 10:25:00 AM

 Lab ID:
 2207B14-006
 Matrix: SOIL
 Received Date: 7/22/2022 6:25:00 AM

Analyses	Result	RL	Qual Units	DF	Date Analyzed	Batch
EPA METHOD 300.0: ANIONS					Analyst	: NAI
Chloride	ND	60	mg/Kg	20	7/22/2022 11:48:43 AM	68986
EPA METHOD 8015M/D: DIESEL RANGE ORG	GANICS				Analyst	: JME
Diesel Range Organics (DRO)	ND	15	mg/Kg	1	7/22/2022 11:30:21 AM	68982
Motor Oil Range Organics (MRO)	ND	49	mg/Kg	1	7/22/2022 11:30:21 AM	68982
Surr: DNOP	81.5	21-129	%Rec	1	7/22/2022 11:30:21 AM	68982
EPA METHOD 8015D: GASOLINE RANGE					Analyst	: NSB
Gasoline Range Organics (GRO)	ND	3.5	mg/Kg	1	7/22/2022 11:15:49 AM	G89719
Surr: BFB	84.6	37.7-212	%Rec	1	7/22/2022 11:15:49 AM	G89719
EPA METHOD 8021B: VOLATILES					Analyst	: NSB
Benzene	ND	0.018	mg/Kg	1	7/22/2022 11:15:49 AM	B89719
Toluene	ND	0.035	mg/Kg	1	7/22/2022 11:15:49 AM	B89719
Ethylbenzene	ND	0.035	mg/Kg	1	7/22/2022 11:15:49 AM	B89719
Xylenes, Total	ND	0.071	mg/Kg	1	7/22/2022 11:15:49 AM	B89719
Surr: 4-Bromofluorobenzene	103	70-130	%Rec	1	7/22/2022 11:15:49 AM	B89719

Refer to the QC Summary report and sample login checklist for flagged QC data and preservation information.

Qualifiers:

- Value exceeds Maximum Contaminant Level.
- D Sample Diluted Due to Matrix
- H Holding times for preparation or analysis exceeded
- ND Not Detected at the Reporting Limit
- PQL Practical Quanitative Limit
- S % Recovery outside of range due to dilution or matrix interference
- B Analyte detected in the associated Method Blank
- E Estimated value
- J Analyte detected below quantitation limits
- P Sample pH Not In Range
- RL Reporting Limit

Page 6 of 18

Date Reported: 7/27/2022

### Hall Environmental Analysis Laboratory, Inc.

CLIENT: ENSOLUM Client Sample ID: FP-6

 Project:
 A New Dawn DR GL
 Collection Date: 7/21/2022 10:30:00 AM

 Lab ID:
 2207B14-007
 Matrix: SOIL
 Received Date: 7/22/2022 6:25:00 AM

Analyses	Result	RL	Qual Units	DF	Date Analyzed	Batch
EPA METHOD 300.0: ANIONS					Analyst	: NAI
Chloride	ND	60	mg/Kg	20	7/22/2022 12:25:57 PM	68986
EPA METHOD 8015M/D: DIESEL RANGE OR	GANICS				Analyst	: JME
Diesel Range Organics (DRO)	ND	14	mg/Kg	1	7/22/2022 11:43:49 AM	68982
Motor Oil Range Organics (MRO)	ND	48	mg/Kg	1	7/22/2022 11:43:49 AM	68982
Surr: DNOP	83.7	21-129	%Rec	1	7/22/2022 11:43:49 AM	68982
EPA METHOD 8015D: GASOLINE RANGE					Analyst	: NSB
Gasoline Range Organics (GRO)	ND	3.6	mg/Kg	1	7/22/2022 11:39:35 AM	G89719
Surr: BFB	86.5	37.7-212	%Rec	1	7/22/2022 11:39:35 AM	G89719
EPA METHOD 8021B: VOLATILES					Analyst	: NSB
Benzene	ND	0.018	mg/Kg	1	7/22/2022 11:39:35 AM	B89719
Toluene	ND	0.036	mg/Kg	1	7/22/2022 11:39:35 AM	B89719
Ethylbenzene	ND	0.036	mg/Kg	1	7/22/2022 11:39:35 AM	B89719
Xylenes, Total	ND	0.072	mg/Kg	1	7/22/2022 11:39:35 AM	B89719
Surr: 4-Bromofluorobenzene	106	70-130	%Rec	1	7/22/2022 11:39:35 AM	B89719

Refer to the QC Summary report and sample login checklist for flagged QC data and preservation information.

Qualifiers:

- \* Value exceeds Maximum Contaminant Level.
- D Sample Diluted Due to Matrix
- H Holding times for preparation or analysis exceeded
- ND Not Detected at the Reporting Limit
- PQL Practical Quanitative Limit
- S % Recovery outside of range due to dilution or matrix interference
- B Analyte detected in the associated Method Blank
- E Estimated value
- J Analyte detected below quantitation limits
- P Sample pH Not In Range
- RL Reporting Limit

Page 7 of 18

Date Reported: 7/27/2022

### Hall Environmental Analysis Laboratory, Inc.

CLIENT: ENSOLUM Client Sample ID: FP-7

 Project:
 A New Dawn DR GL
 Collection Date: 7/21/2022 10:35:00 AM

 Lab ID:
 2207B14-008
 Matrix: SOIL
 Received Date: 7/22/2022 6:25:00 AM

Analyses	Result	RL	Qual Units	DF	Date Analyzed	Batch
EPA METHOD 300.0: ANIONS					Analyst	: NAI
Chloride	ND	60	mg/Kg	20	7/22/2022 12:38:21 PM	68986
EPA METHOD 8015M/D: DIESEL RANGE OR	GANICS				Analyst	JME
Diesel Range Organics (DRO)	ND	14	mg/Kg	1	7/22/2022 11:57:25 AM	68982
Motor Oil Range Organics (MRO)	ND	47	mg/Kg	1	7/22/2022 11:57:25 AM	68982
Surr: DNOP	79.9	21-129	%Rec	1	7/22/2022 11:57:25 AM	68982
EPA METHOD 8015D: GASOLINE RANGE					Analyst	NSB
Gasoline Range Organics (GRO)	ND	3.4	mg/Kg	1	7/22/2022 12:03:20 PM	G89719
Surr: BFB	89.8	37.7-212	%Rec	1	7/22/2022 12:03:20 PM	G89719
EPA METHOD 8021B: VOLATILES					Analyst	NSB
Benzene	ND	0.017	mg/Kg	1	7/22/2022 12:03:20 PM	B89719
Toluene	ND	0.034	mg/Kg	1	7/22/2022 12:03:20 PM	B89719
Ethylbenzene	ND	0.034	mg/Kg	1	7/22/2022 12:03:20 PM	B89719
Xylenes, Total	ND	0.067	mg/Kg	1	7/22/2022 12:03:20 PM	B89719
Surr: 4-Bromofluorobenzene	105	70-130	%Rec	1	7/22/2022 12:03:20 PM	B89719

Refer to the QC Summary report and sample login checklist for flagged QC data and preservation information.

Qualifiers:

- \* Value exceeds Maximum Contaminant Level.
- D Sample Diluted Due to Matrix
- H Holding times for preparation or analysis exceeded
- ND Not Detected at the Reporting Limit
- PQL Practical Quanitative Limit
- S % Recovery outside of range due to dilution or matrix interference
- B Analyte detected in the associated Method Blank
- E Estimated value
- J Analyte detected below quantitation limits
- P Sample pH Not In Range
- RL Reporting Limit

Page 8 of 18

Date Reported: 7/27/2022

### Hall Environmental Analysis Laboratory, Inc.

CLIENT: ENSOLUM Client Sample ID: FP-8

 Project:
 A New Dawn DR GL
 Collection Date: 7/21/2022 10:40:00 AM

 Lab ID:
 2207B14-009
 Matrix: SOIL
 Received Date: 7/22/2022 6:25:00 AM

Analyses	Result	RL	Qual Units	DF	Date Analyzed	Batch
EPA METHOD 300.0: ANIONS					Analyst	: NAI
Chloride	ND	60	mg/Kg	20	7/22/2022 12:50:45 PM	68986
EPA METHOD 8015M/D: DIESEL RANGE OR	GANICS				Analyst	: JME
Diesel Range Organics (DRO)	ND	14	mg/Kg	1	7/22/2022 12:10:55 PM	68982
Motor Oil Range Organics (MRO)	ND	47	mg/Kg	1	7/22/2022 12:10:55 PM	68982
Surr: DNOP	83.0	21-129	%Rec	1	7/22/2022 12:10:55 PM	68982
EPA METHOD 8015D: GASOLINE RANGE					Analyst	: NSB
Gasoline Range Organics (GRO)	ND	3.5	mg/Kg	1	7/22/2022 12:27:09 PM	G89719
Surr: BFB	91.4	37.7-212	%Rec	1	7/22/2022 12:27:09 PM	G89719
EPA METHOD 8021B: VOLATILES					Analyst	: NSB
Benzene	ND	0.018	mg/Kg	1	7/22/2022 12:27:09 PM	B89719
Toluene	ND	0.035	mg/Kg	1	7/22/2022 12:27:09 PM	B89719
Ethylbenzene	ND	0.035	mg/Kg	1	7/22/2022 12:27:09 PM	B89719
Xylenes, Total	ND	0.071	mg/Kg	1	7/22/2022 12:27:09 PM	B89719
Surr: 4-Bromofluorobenzene	103	70-130	%Rec	1	7/22/2022 12:27:09 PM	B89719

Refer to the QC Summary report and sample login checklist for flagged QC data and preservation information.

Qualifiers:

- \* Value exceeds Maximum Contaminant Level.
- D Sample Diluted Due to Matrix
- H Holding times for preparation or analysis exceeded
- ND Not Detected at the Reporting Limit
- PQL Practical Quanitative Limit
- S % Recovery outside of range due to dilution or matrix interference
- B Analyte detected in the associated Method Blank
- E Estimated value
- J Analyte detected below quantitation limits
- P Sample pH Not In Range
- RL Reporting Limit

Page 9 of 18

Date Reported: 7/27/2022

### Hall Environmental Analysis Laboratory, Inc.

CLIENT: ENSOLUM Client Sample ID: FPW-1

 Project:
 A New Dawn DR GL
 Collection Date: 7/21/2022 10:45:00 AM

 Lab ID:
 2207B14-010
 Matrix: SOIL
 Received Date: 7/22/2022 6:25:00 AM

Analyses	Result	RL	Qual Units	DF	Date Analyzed	Batch
EPA METHOD 300.0: ANIONS					Analyst	: NAI
Chloride	ND	60	mg/Kg	20	7/22/2022 1:03:10 PM	68986
EPA METHOD 8015M/D: DIESEL RANGE ORG	SANICS				Analyst	JME
Diesel Range Organics (DRO)	ND	14	mg/Kg	1	7/22/2022 12:24:25 PM	68982
Motor Oil Range Organics (MRO)	ND	48	mg/Kg	1	7/22/2022 12:24:25 PM	68982
Surr: DNOP	82.6	21-129	%Rec	1	7/22/2022 12:24:25 PM	68982
EPA METHOD 8015D: GASOLINE RANGE					Analyst	NSB
Gasoline Range Organics (GRO)	ND	3.6	mg/Kg	1	7/22/2022 12:51:00 PM	G89719
Surr: BFB	85.6	37.7-212	%Rec	1	7/22/2022 12:51:00 PM	G89719
EPA METHOD 8021B: VOLATILES					Analyst	NSB
Benzene	ND	0.018	mg/Kg	1	7/22/2022 12:51:00 PM	B89719
Toluene	ND	0.036	mg/Kg	1	7/22/2022 12:51:00 PM	B89719
Ethylbenzene	ND	0.036	mg/Kg	1	7/22/2022 12:51:00 PM	B89719
Xylenes, Total	ND	0.073	mg/Kg	1	7/22/2022 12:51:00 PM	B89719
Surr: 4-Bromofluorobenzene	104	70-130	%Rec	1	7/22/2022 12:51:00 PM	B89719

Refer to the QC Summary report and sample login checklist for flagged QC data and preservation information.

Qualifiers:

- \* Value exceeds Maximum Contaminant Level.
- D Sample Diluted Due to Matrix
- H Holding times for preparation or analysis exceeded
- ND Not Detected at the Reporting Limit
- PQL Practical Quanitative Limit
- S % Recovery outside of range due to dilution or matrix interference
- B Analyte detected in the associated Method Blank
- E Estimated value
- J Analyte detected below quantitation limits
- P Sample pH Not In Range
- RL Reporting Limit

Page 10 of 18

Date Reported: 7/27/2022

### Hall Environmental Analysis Laboratory, Inc.

CLIENT: ENSOLUM Client Sample ID: FPW-2

 Project:
 A New Dawn DR GL
 Collection Date: 7/21/2022 10:50:00 AM

 Lab ID:
 2207B14-011
 Matrix: SOIL
 Received Date: 7/22/2022 6:25:00 AM

Analyses	Result	RL	Qual Units	DF	Date Analyzed	Batch
EPA METHOD 300.0: ANIONS					Analyst	: NAI
Chloride	ND	61	mg/Kg	20	7/22/2022 1:15:34 PM	68986
EPA METHOD 8015M/D: DIESEL RANGE ORG	SANICS				Analyst	: JME
Diesel Range Organics (DRO)	ND	14	mg/Kg	1	7/22/2022 12:37:51 PM	68982
Motor Oil Range Organics (MRO)	ND	47	mg/Kg	1	7/22/2022 12:37:51 PM	68982
Surr: DNOP	84.6	21-129	%Rec	1	7/22/2022 12:37:51 PM	68982
EPA METHOD 8015D: GASOLINE RANGE					Analyst	: NSB
Gasoline Range Organics (GRO)	ND	3.4	mg/Kg	1	7/22/2022 2:02:41 PM	G89719
Surr: BFB	89.7	37.7-212	%Rec	1	7/22/2022 2:02:41 PM	G89719
EPA METHOD 8021B: VOLATILES					Analyst	: NSB
Benzene	ND	0.017	mg/Kg	1	7/22/2022 2:02:41 PM	B89719
Toluene	ND	0.034	mg/Kg	1	7/22/2022 2:02:41 PM	B89719
Ethylbenzene	ND	0.034	mg/Kg	1	7/22/2022 2:02:41 PM	B89719
Xylenes, Total	ND	0.068	mg/Kg	1	7/22/2022 2:02:41 PM	B89719
Surr: 4-Bromofluorobenzene	105	70-130	%Rec	1	7/22/2022 2:02:41 PM	B89719

Refer to the QC Summary report and sample login checklist for flagged QC data and preservation information.

Qualifiers:

- \* Value exceeds Maximum Contaminant Level.
- D Sample Diluted Due to Matrix
- H Holding times for preparation or analysis exceeded
- ND Not Detected at the Reporting Limit
- PQL Practical Quanitative Limit
- S % Recovery outside of range due to dilution or matrix interference
- B Analyte detected in the associated Method Blank
- E Estimated value
- J Analyte detected below quantitation limits
- P Sample pH Not In Range
- RL Reporting Limit

Page 11 of 18

### **Analytical Report**

Lab Order **2207B14**Date Reported: **7/27/2022** 

### Hall Environmental Analysis Laboratory, Inc.

CLIENT: ENSOLUM Client Sample ID: S-5A

 Project:
 A New Dawn DR GL
 Collection Date: 7/21/2022 10:55:00 AM

 Lab ID:
 2207B14-012
 Matrix: SOIL
 Received Date: 7/22/2022 6:25:00 AM

Analyses	Result	RL	Qual Units	DF	Date Analyzed	Batch
EPA METHOD 300.0: ANIONS					Analyst	: NAI
Chloride	ND	59	mg/Kg	20	7/22/2022 1:27:58 PM	68986
EPA METHOD 8015M/D: DIESEL RANGE OR	GANICS				Analyst	: JME
Diesel Range Organics (DRO)	ND	14	mg/Kg	1	7/22/2022 11:34:06 AM	68982
Motor Oil Range Organics (MRO)	ND	47	mg/Kg	1	7/22/2022 11:34:06 AM	68982
Surr: DNOP	102	21-129	%Rec	1	7/22/2022 11:34:06 AM	68982
EPA METHOD 8015D: GASOLINE RANGE					Analyst	: NSB
Gasoline Range Organics (GRO)	ND	3.6	mg/Kg	1	7/22/2022 2:26:39 PM	G89719
Surr: BFB	86.8	37.7-212	%Rec	1	7/22/2022 2:26:39 PM	G89719
EPA METHOD 8021B: VOLATILES					Analyst	: NSB
Benzene	ND	0.018	mg/Kg	1	7/22/2022 2:26:39 PM	B89719
Toluene	ND	0.036	mg/Kg	1	7/22/2022 2:26:39 PM	B89719
Ethylbenzene	ND	0.036	mg/Kg	1	7/22/2022 2:26:39 PM	B89719
Xylenes, Total	0.13	0.072	mg/Kg	1	7/22/2022 2:26:39 PM	B89719
Surr: 4-Bromofluorobenzene	104	70-130	%Rec	1	7/22/2022 2:26:39 PM	B89719

Refer to the QC Summary report and sample login checklist for flagged QC data and preservation information.

Qualifiers:

- \* Value exceeds Maximum Contaminant Level.
- D Sample Diluted Due to Matrix
- H Holding times for preparation or analysis exceeded
- ND Not Detected at the Reporting Limit
- PQL Practical Quanitative Limit
- S % Recovery outside of range due to dilution or matrix interference
- B Analyte detected in the associated Method Blank
- E Estimated value
- J Analyte detected below quantitation limits
- P Sample pH Not In Range
- RL Reporting Limit

Page 12 of 18

Date Reported: 7/27/2022

### Hall Environmental Analysis Laboratory, Inc.

CLIENT: ENSOLUM Client Sample ID: S-7

 Project:
 A New Dawn DR GL
 Collection Date: 7/21/2022 2:00:00 PM

 Lab ID:
 2207B14-013
 Matrix: SOIL
 Received Date: 7/22/2022 6:25:00 AM

Analyses	Result	RL	Qual Units	DF	Date Analyzed	Batch
EPA METHOD 300.0: ANIONS					Analyst	: NAI
Chloride	ND	60	mg/Kg	20	7/22/2022 1:40:22 PM	68986
EPA METHOD 8015M/D: DIESEL RANGE ORG	GANICS				Analyst	: JME
Diesel Range Organics (DRO)	32	14	mg/Kg	1	7/22/2022 11:58:42 AM	68982
Motor Oil Range Organics (MRO)	ND	45	mg/Kg	1	7/22/2022 11:58:42 AM	68982
Surr: DNOP	100	21-129	%Rec	1	7/22/2022 11:58:42 AM	68982
EPA METHOD 8015D: GASOLINE RANGE					Analyst	: NSB
Gasoline Range Organics (GRO)	ND	18	mg/Kg	5	7/22/2022 2:50:43 PM	G89719
Surr: BFB	90.5	37.7-212	%Rec	5	7/22/2022 2:50:43 PM	G89719
EPA METHOD 8021B: VOLATILES					Analyst	: NSB
Benzene	ND	0.089	mg/Kg	5	7/22/2022 2:50:43 PM	B89719
Toluene	ND	0.18	mg/Kg	5	7/22/2022 2:50:43 PM	B89719
Ethylbenzene	ND	0.18	mg/Kg	5	7/22/2022 2:50:43 PM	B89719
Xylenes, Total	ND	0.36	mg/Kg	5	7/22/2022 2:50:43 PM	B89719
Surr: 4-Bromofluorobenzene	105	70-130	%Rec	5	7/22/2022 2:50:43 PM	B89719

Refer to the QC Summary report and sample login checklist for flagged QC data and preservation information.

Qualifiers:

- Value exceeds Maximum Contaminant Level.
- D Sample Diluted Due to Matrix
- H Holding times for preparation or analysis exceeded
- ND Not Detected at the Reporting Limit
- PQL Practical Quanitative Limit
- S % Recovery outside of range due to dilution or matrix interference
- B Analyte detected in the associated Method Blank
- E Estimated value
- J Analyte detected below quantitation limits
- P Sample pH Not In Range
- RL Reporting Limit

Page 13 of 18

Date Reported: 7/27/2022

### Hall Environmental Analysis Laboratory, Inc.

CLIENT: ENSOLUM Client Sample ID: S-8

 Project:
 A New Dawn DR GL
 Collection Date: 7/21/2022 2:05:00 PM

 Lab ID:
 2207B14-014
 Matrix: SOIL
 Received Date: 7/22/2022 6:25:00 AM

Analyses	Result	RL	Qual Units	DF	Date Analyzed	Batch
EPA METHOD 300.0: ANIONS					Analyst	NAI
Chloride	ND	60	mg/Kg	20	7/22/2022 1:52:47 PM	68986
EPA METHOD 8015M/D: DIESEL RANGE ORG	SANICS				Analyst	JME
Diesel Range Organics (DRO)	ND	15	mg/Kg	1	7/22/2022 12:23:19 PM	68982
Motor Oil Range Organics (MRO)	ND	50	mg/Kg	1	7/22/2022 12:23:19 PM	68982
Surr: DNOP	104	21-129	%Rec	1	7/22/2022 12:23:19 PM	68982
EPA METHOD 8015D: GASOLINE RANGE					Analyst	NSB
Gasoline Range Organics (GRO)	ND	3.5	mg/Kg	1	7/22/2022 3:14:53 PM	G89719
Surr: BFB	93.2	37.7-212	%Rec	1	7/22/2022 3:14:53 PM	G89719
EPA METHOD 8021B: VOLATILES					Analyst	NSB
Benzene	ND	0.018	mg/Kg	1	7/22/2022 3:14:53 PM	B89719
Toluene	ND	0.035	mg/Kg	1	7/22/2022 3:14:53 PM	B89719
Ethylbenzene	ND	0.035	mg/Kg	1	7/22/2022 3:14:53 PM	B89719
Xylenes, Total	ND	0.070	mg/Kg	1	7/22/2022 3:14:53 PM	B89719
Surr: 4-Bromofluorobenzene	110	70-130	%Rec	1	7/22/2022 3:14:53 PM	B89719

Refer to the QC Summary report and sample login checklist for flagged QC data and preservation information.

Qualifiers:

- \* Value exceeds Maximum Contaminant Level.
- D Sample Diluted Due to Matrix
- H Holding times for preparation or analysis exceeded
- ND Not Detected at the Reporting Limit
- PQL Practical Quanitative Limit
- S % Recovery outside of range due to dilution or matrix interference
- B Analyte detected in the associated Method Blank
- E Estimated value
- J Analyte detected below quantitation limits
- P Sample pH Not In Range
- RL Reporting Limit

eporting Limit Page 14 of 18

### Hall Environmental Analysis Laboratory, Inc.

WO#: **2207B14** 

27-Jul-22

Client: ENSOLUM

**Project:** A New Dawn DR GL

Sample ID: MB-68986 SampType: mblk TestCode: EPA Method 300.0: Anions

Client ID: PBS Batch ID: 68986 RunNo: 89714

Prep Date: 7/22/2022 Analysis Date: 7/22/2022 SeqNo: 3195885 Units: mg/Kg

Analyte Result PQL SPK value SPK Ref Val %REC LowLimit HighLimit %RPD RPDLimit Qual

Chloride ND 1.5

Sample ID: LCS-68986 SampType: Ics TestCode: EPA Method 300.0: Anions

Client ID: LCSS Batch ID: 68986 RunNo: 89714

Prep Date: 7/22/2022 Analysis Date: 7/22/2022 SeqNo: 3195886 Units: mg/Kg

Analyte Result PQL SPK value SPK Ref Val %REC LowLimit HighLimit %RPD RPDLimit Qual

Chloride 14 1.5 15.00 0 92.6 90 110

#### Qualifiers:

Value exceeds Maximum Contaminant Level.

D Sample Diluted Due to Matrix

H Holding times for preparation or analysis exceeded

ND Not Detected at the Reporting Limit

PQL Practical Quanitative Limit

S % Recovery outside of range due to dilution or matrix interference

B Analyte detected in the associated Method Blank

E Estimated value

J Analyte detected below quantitation limits

P Sample pH Not In Range

RL Reporting Limit

Page 15 of 18

### Hall Environmental Analysis Laboratory, Inc.

SampType: LCS

2207B14 27-Jul-22

WO#:

Client: ENSOLUM

Sample ID: LCS-68982

**Project:** A New Dawn DR GL

Sample ID: MB-68982	SampT	уре: <b>МЕ</b>	BLK	Tes	e Organics								
Client ID: PBS	Batch	1D: <b>68</b> 9	982	F	RunNo: 89	9708							
Prep Date: 7/22/2022	Analysis D	ate: <b>7/</b> 2	22/2022	S	SeqNo: 31	194189	Units: mg/Kg						
Analyte	Result	PQL	SPK value	SPK Ref Val	%REC	LowLimit	HighLimit	%RPD	RPDLimit	Qual			
Diesel Range Organics (DRO)	ND	15											
Motor Oil Range Organics (MRO)	ND	50											
Surr: DNOP	9.4		10.00		94.0	51.1	141						

· ·								_	-	
Client ID: LCSS	Batch	1D: <b>68</b>	982	F	RunNo: 8	9708				
Prep Date: 7/22/2022	Analysis D	ate: 7/	22/2022	S	SeqNo: 3	194190	Units: mg/K	g		
Analyte	Result	PQL	SPK value	SPK Ref Val	%REC	LowLimit	HighLimit	%RPD	RPDLimit	Qual
Diesel Range Organics (DRO)	45	15	50.00	0	89.2	64.4	127			
Surr: DNOP	4.5		5.000		90.1	51.1	141			

TestCode: EPA Method 8015M/D: Diesel Range Organics

Sample ID: 2207B14-001AMS	SampT	ype: <b>MS</b>	3	Test	tCode: El	PA Method	8015M/D: Die	esel Range	e Organics			
Client ID: S-1A	Batch	n ID: 68	982	R	tunNo: 8	9708						
Prep Date: 7/22/2022	Analysis D	ate: 7/	22/2022	S	SeqNo: 3	196375	Units: mg/Kg					
Analyte	Result	PQL	SPK value	SPK Ref Val	%REC	LowLimit	HighLimit	%RPD	RPDLimit	Qual		
Diesel Range Organics (DRO)	49	15	49.36	0	99.4	36.1	154					
Surr: DNOP	4.8		4.936		97.6	21	129					

Sample ID: 2207B14-001AM	I <b>SD</b> SampT	уре: М\$	SD	TestCode: EPA Method 8015M/D: Diesel Range Organics										
Client ID: S-1A	Batch	ID: <b>68</b>	982	F	RunNo: 8	9708								
Prep Date: <b>7/22/2022</b>	Analysis D	ate: <b>7/</b>	22/2022	9	SeqNo: 3	196376	Units: mg/k	(g						
Analyte	Result	PQL	SPK value	SPK Ref Val	%REC	LowLimit	HighLimit	%RPD	RPDLimit	Qual				
Diesel Range Organics (DRO)	49	15	49.41	0	99.4	36.1	154	0.0907	33.9					
Curr. DNOD	4.0		4 041		00.7	21	120	0	0					

#### Qualifiers:

- Value exceeds Maximum Contaminant Level.
- D Sample Diluted Due to Matrix
- H Holding times for preparation or analysis exceeded
- ND Not Detected at the Reporting Limit
- PQL Practical Quanitative Limit
- B Analyte detected in the associated Method Blank
- E Estimated value
- J Analyte detected below quantitation limits
- P Sample pH Not In Range
- RL Reporting Limit

Page 16 of 18

### Hall Environmental Analysis Laboratory, Inc.

2207B14 27-Jul-22

WO#:

**Client:** ENSOLUM

**Project:** A New Dawn DR GL

Sample ID: mb SampType: MBLK TestCode: EPA Method 8015D: Gasoline Range

Client ID: PBS Batch ID: G89719 RunNo: 89719

Prep Date: Analysis Date: 7/22/2022 SeqNo: 3194978 Units: mg/Kg

Analyte Result PQL SPK value SPK Ref Val %REC LowLimit HighLimit %RPD RPDLimit Qual

Gasoline Range Organics (GRO) ND 5.0

Surr: BFB 1000 1000 104 37.7 212

Sample ID: 2.5ug gro Ics SampType: LCS TestCode: EPA Method 8015D: Gasoline Range

Client ID: LCSS Batch ID: G89719 RunNo: 89719

Prep Date: Analysis Date: 7/22/2022 SeqNo: 3194979 Units: mg/Kg

Analyte Result PQL SPK value SPK Ref Val %REC LowLimit HighLimit %RPD **RPDLimit** Qual Gasoline Range Organics (GRO) 5.0 25.00 O 93.3 72.3 137

Surr: BFB 1900 1000 188 37.7 212

Sample ID: 2207b14-001ams SampType: MS TestCode: EPA Method 8015D: Gasoline Range

Client ID: S-1A Batch ID: G89719 RunNo: 89719

Prep Date: Analysis Date: 7/22/2022 SeqNo: 3194994 Units: mg/Kg

Result SPK value SPK Ref Val %REC HighLimit %RPD **RPDLimit** Analyte PQL LowLimit Qual Gasoline Range Organics (GRO) 15 3.3 16.72 0 90.1 70 130

Surr: BFB 1100 668.9 172 37.7 212

Sample ID: 2207b14-001amsd SampType: MSD TestCode: EPA Method 8015D: Gasoline Range

Client ID: S-1A Batch ID: G89719 RunNo: 89719

Prep Date: Analysis Date: 7/22/2022 SegNo: 3194995 Units: mg/Kg

Result SPK value SPK Ref Val %REC HighLimit %RPD **RPDLimit** Analyte PQL LowLimit Qual Gasoline Range Organics (GRO) 15 3.3 16.72 91.0 70 0.972 130 20 Surr: BFB 1200 668.9 175 37.7 212 0 0

#### Qualifiers:

Value exceeds Maximum Contaminant Level

D Sample Diluted Due to Matrix

H Holding times for preparation or analysis exceeded

ND Not Detected at the Reporting Limit

PQL Practical Quanitative Limit

S % Recovery outside of range due to dilution or matrix interference

B Analyte detected in the associated Method Blank

E Estimated value

J Analyte detected below quantitation limits

P Sample pH Not In Range

RL Reporting Limit

Page 17 of 18

### Hall Environmental Analysis Laboratory, Inc.

WO#: 2207B14

27-Jul-22

**Client: ENSOLUM** 

**Project:** A New Dawn DR GL

Sample ID: mb SampType: MBLK TestCode: EPA Method 8021B: Volatiles

Client ID: PBS RunNo: 89719 Batch ID: **B89719** 

Prep Date: Analysis Date: 7/22/2022 SeqNo: 3195051 Units: mg/Kg

PQL SPK value SPK Ref Val %REC LowLimit HighLimit %RPD **RPDLimit** Qual Analyte Result

Benzene ND 0.025 Toluene ND 0.050 ND 0.050 Ethylbenzene Xylenes, Total ND 0.10

Surr: 4-Bromofluorobenzene 1.0 1.000 99.8 70 130

Sample ID: 100ng btex Ics SampType: LCS TestCode: EPA Method 8021B: Volatiles

Client ID: LCSS Batch ID: **B89719** RunNo: 89719

Prep Date: SeaNo: 3195052 Analysis Date: 7/22/2022 Units: ma/Ka

Flep Date.	Allalysis	Jaie. 11	22/2022		eqivo. 3	193032	Office. Hig/h	.g		
Analyte	Result	PQL	SPK value	SPK Ref Val	%REC	LowLimit	HighLimit	%RPD	RPDLimit	Qual
Benzene	0.96	0.025	1.000	0	96.2	80	120			
Toluene	1.0	0.050	1.000	0	100	80	120			
Ethylbenzene	1.0	0.050	1.000	0	100	80	120			
Xylenes, Total	3.0	0.10	3.000	0	99.0	80	120			
Surr: 4-Bromofluorobenzene	1.0		1.000		103	70	130			

Sample ID: 2207b14-002ams	s SampType: <b>MS</b>			Tes	tCode: El					
Client ID: FP-1	Batch	ID: <b>B8</b>	9719	F	RunNo: 8	9719				
Prep Date:	Analysis Da	ate: <b>7/</b>	22/2022	8	SeqNo: 3	195067	Units: mg/K	g		
Analyte	Result	PQL	SPK value	SPK Ref Val	%REC	LowLimit	HighLimit	%RPD	RPDLimit	Qual
Benzene	0.57	0.016	0.6353	0	89.4	68.8	120			
Toluene	0.60	0.032	0.6353	0	94.0	73.6	124			
Cth. Ill. a.a.a.a.a	0.04	0.000	0.0050	•	00.4	70.7	400			

Sample ID: 2207b14-002amsd	Samp	Type: <b>MSD</b>	)	Test	Code: <b>EPA</b>	Method 80	21B: Volatiles	
Surr: 4-Bromofluorobenzene	0.67		0.6353		106	70	130	
Xylenes, Total	1.8	0.064	1.906	0	95.6	75.7	126	
Ethylbenzene	0.61	0.032	0.6353	0	96.4	72.7	129	
Toluene	0.60	0.032	0.6353	0	94.0	73.6	124	
Benzene	0.57	0.016	0.6353	0	89.4	68.8	120	

		100.0000. 2.7
Client ID: FP-1	Batch ID: <b>B89719</b>	RunNo: 89719

Prep Date:	Analysis D	Date: <b>7/</b>	22/2022	S	SeqNo: 3	195068	Units: mg/K	(g		
Analyte	Result	PQL	SPK value	SPK Ref Val	%REC	LowLimit	HighLimit	%RPD	RPDLimit	Qual
Benzene	0.56	0.016	0.6353	0	88.1	68.8	120	1.51	20	
Toluene	0.60	0.032	0.6353	0	94.4	73.6	124	0.329	20	
Ethylbenzene	0.61	0.032	0.6353	0	95.7	72.7	129	0.728	20	
Xylenes, Total	1.8	0.064	1.906	0	95.7	75.7	126	0.0801	20	
Surr: 4-Bromofluorobenzene	0.69		0.6353		109	70	130	0	0	

#### Qualifiers:

Value exceeds Maximum Contaminant Level.

D Sample Diluted Due to Matrix

Н Holding times for preparation or analysis exceeded

Not Detected at the Reporting Limit

PQL Practical Quanitative Limit

% Recovery outside of range due to dilution or matrix interference

Analyte detected in the associated Method Blank

Estimated value

Analyte detected below quantitation limits

Sample pH Not In Range

Reporting Limit

Page 18 of 18



Hall Environmental Analysis Laboratory
4901 Hawkins NE
Albuquerque, NM 87109
TEL: 505-345-3975 FAX: 505-345-4107
Website: www.hallenvironmental.com

## Sample Log-In Check List

Client Name: ENSOLUM	Work Order Nu	mber: 2207B14		RcptNo: 1	
Received By: Juan Roja	as 7/22/2022 6:25:00	O AM	Guaran y		
Completed By: Juan Roja		O AM	Hansay		
Reviewed By: Cmc	7/22/22				
. 0 . 2					
Chain of Custody					
1. Is Chain of Custody comp	lete?	Yes 🗸	No 🗌	Not Present	
2. How was the sample deliv	rered?	Courier			
<u>Log In</u>					
3. Was an attempt made to d	cool the samples?	Yes 🗸	No 🗌	NA $\square$	
			_		
4. Were all samples received	at a temperature of >0° C to 6.0°C	Yes 🗸	No _	NA 🗆	
5. Sample(s) in proper conta	iner(s)?	Yes 🗸	No 🗌		
6. Sufficient sample volume f	**************************************	Yes 🗸	No 🗌		
	and ONG) properly preserved?	Yes 🗸	No ☑ No ☑	NA 🗆	
Was preservative added to	o bottles?	Yes	NO 💌	NA 🗆	
9. Received at least 1 vial wit	h headspace <1/4" for AQ VOA?	Yes	No 🗌	NA 🗹	
10. Were any sample containe	ers received broken?	Yes	No 🗸	# of preserved	
11. Does paperwork match bot	ttle labele?	Yes 🗸	No 🗆	bottles checked for pH:	
(Note discrepancies on cha		res 💌	140		unless noted)
12. Are matrices correctly iden	tified on Chain of Custody?	Yes 🗸	No 🗌	Adjusted?	
13. Is it clear what analyses we		Yes 🗸	No 🗌	0/1/1/1/1/1/1/1/1/1/1/1/1/1/1/1/1/1/1/1	1/20/2
<ol> <li>Were all holding times able (If no, notify customer for a</li> </ol>		Yes 🗸	No 🗆	effecked by: JA	412012
Special Handling (if app					
15. Was client notified of all di		Yes	No 🗌	NA 🗸	
Person Notified:	Dat				
By Whom:	Via		Phone Fax	In Person	
Regarding:					
Client Instructions:					
16. Additional remarks:					
17. Cooler Information					
Cooler No Temp °C	Condition Seal Intact Seal No	Seal Date	Signed By		
1 1.9	Good				

Received by OCD: 6/12/2023	89:59 PM	Page 101 of 103
ONMENTAL ABORATORY al.com , NM 87109 345-4107		
IALL ENVIRONMEN INALYSIS LABORAT www.hallenvironmental.com ns NE - Albuquerque, NM 87109 :5-3975 Fax 505-345-4107 Analysis Request	Total Coliform (Present/Absent)	2
ants ants	(AOV-imaS) 0728	
HALL ENVJ ANALYSIS www.hallenvironmekins NE - Albuquer 345-3975 Fax 50		
	CI, F. Br., NOS, PO4, SO4	2 2 2 2 2 2 2 2 2 2 2 2 2 2 2 2 2 2 2 2
HALL ANAL www.ha Hawkins NE -	RCRA 8 Metals	1 1 1 1 1 1 1 1 1 1 1 1 1 1 1 1 1 1 1
HAAN www.kins	SMI20728 TO 0188 VD 8HA9	1 203
HALI ANAI www.h 4901 Hawkins NE Tel. 505-345-3975	8081 Pesticides/8082 PCB's EDB (Method 504.1)	RB31300 Tom Long RB31300 Thatact WHOS63
4901 Tel.	TPH:8015D(GRO / DRO / MRO)	
	BTEX / MTSE / TMB's (8021)	Remarks:
	(0)	
7-22-30 02/61	15 No -07 1.9 (9 1704B) 4	-00 -
d I Rush	ager:  mme/s  mme/s  myeservative  Type	Via: Via: Via: Township I and the state of t
Turn-Around Tim  Standard  Project Name:	Project Mar  Sampler: On Ice: # of Coolers Cooler Tem Container Type and #	Received by:
Chain-of-Custody Record  Ensalon, LLL,  g Address: Low Show Browle  if A Soulo  ##	☐ Level 4 (Full Validation) ☐ Az Compliance ☐ Other  Matrix Sample Name	1006 5 S-19 1002 1001 1002 1000 1000 1000 1000 10
nain-of	i   i	1000 5 1010 5 1010 5 1010 5 1020 5 1020 5 1020 5 1020 5 1020 5 1020 5 1020 5 1020 5 1040 5 10
Chain-Client: Chain-Chain-Chain-Chain: Chain-Client: Chain-Client: Chain-Chain Address: Chain	email or Fax#:  OA/QC Package:  Accreditation:  NELAC  EDD (Type)	2 2 2 2 2 2 2 2 2 2 2 2 2 2 2 2 2 2 2

	HALL ENVIRONMENTAL AND ALORY	<b>—</b>		Albuquerque, INM 87109 Eav 505 345 4407	Analysis Request	(14	elWS	78082 P (1.1) 70728 70728	650x	bioita s31 Mets Mets (A(	8081 Pe PAHs by RCRA 8 Ch, F, Br S270 (Se Total Col						\(\frac{1}{2}\)		Seal Intact yn 472872 3 ob3	-102 of
Turn-Around Time:		Project Name:	A New Dans DRICE				(8021	SATURE STATE OF THE STATE OF TH	No No		Container Preservative HEAL No. M. Type Type	-013	1 1/52 Lof -014 11					T. T. Cont.	Received by: Via: Date Time Remarks:	Received by: Via: Date Time
Chain-of-Custody Record	Client: EASSlan		Mailing Address:		Phone #:	email or Fax#:	QA/QC Package:	creditation:   Az Compliance	U Other		Date Time Matrix Sample Name	18, 1400 5 57	731 405 5 58					i c	Woo3	Relinquished by:

District I
1625 N. French Dr., Hobbs, NM 88240
Phone: (575) 393-6161 Fax: (575) 393-0720

District II 811 S. First St., Artesia, NM 88210 Phone:(575) 748-1283 Fax:(575) 748-9720

District III 1000 Rio Brazos Rd., Aztec, NM 87410 Phone:(505) 334-6178 Fax:(505) 334-6170

1220 S. St Francis Dr., Santa Fe, NM 87505 Phone:(505) 476-3470 Fax:(505) 476-3462

**State of New Mexico Energy, Minerals and Natural Resources Oil Conservation Division** 1220 S. St Francis Dr. **Santa Fe, NM 87505** 

CONDITIONS

Action 226491

#### **CONDITIONS**

Operator:	OGRID:
Enterprise Field Services, LLC	241602
PO Box 4324	Action Number:
Houston, TX 77210	226491
	Action Type:
	[C-141] Release Corrective Action (C-141)

#### CONDITIONS

Created By		Condition Date
nvelez	None	6/13/2023