





talonlpe.com • 866.742.0742



### **Closure Report**

Bobby Watts Federal SWD #1 Eddy County, New Mexico API ID # 30-015-48885 Incident # NAPP2319223832

### **Prepared For:**

Matador Resources 5347 N. 26<sup>th</sup> Street 2<sup>nd</sup> Floor Artesia, NM 88210

## **Prepared By:**

Talon/LPE 408 W. Texas Avenue Artesia, New Mexico 88210

July 20, 2023

### Closure

Based on this site characterization, remedial actions completed, and analytical results, we request that no further actions be required and that closure with regard to this incident be granted.

Should you have any questions or if further information is required, please do not hesitate to contact our office at 575-746-8768.

Respectfully submitted,

Chad Howb

Talon/LPE

Chad Hensley

**Environmental Project Manager** 

Attachments:

Appendix I Site Plans

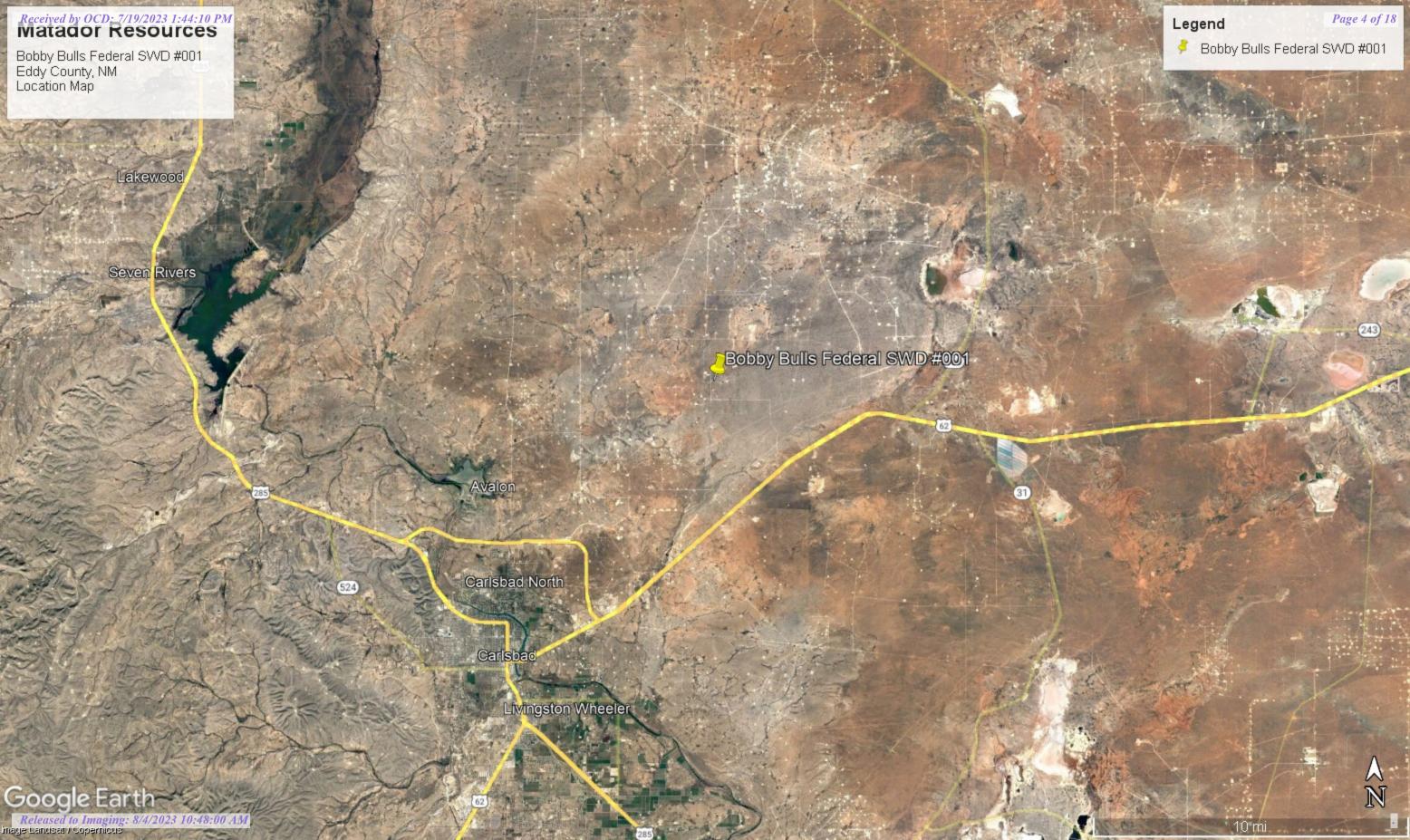
Appendix II Photo Documentation

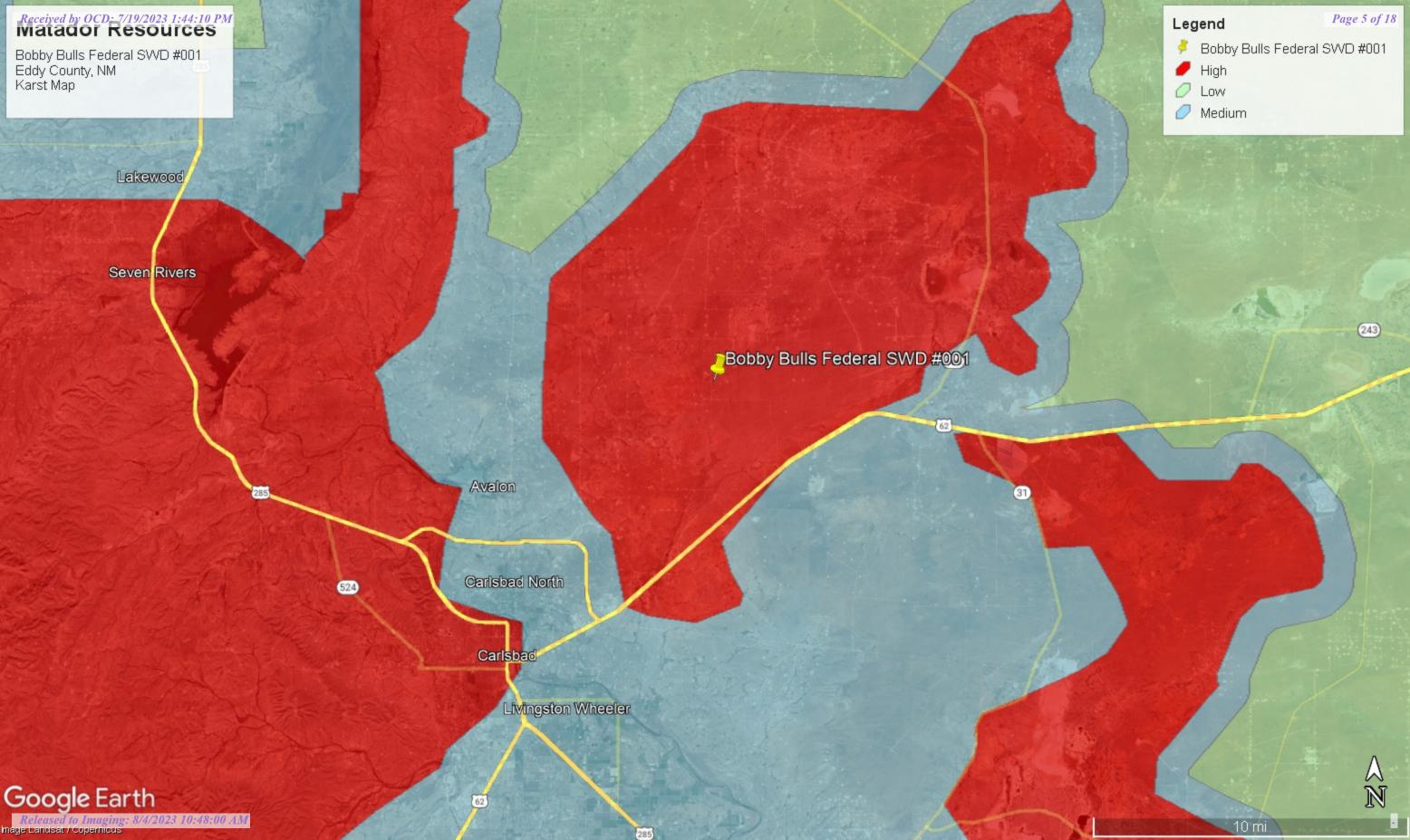
Appendix III Liner Integrity Certification Form Appendix IV C-141 and Correspondence

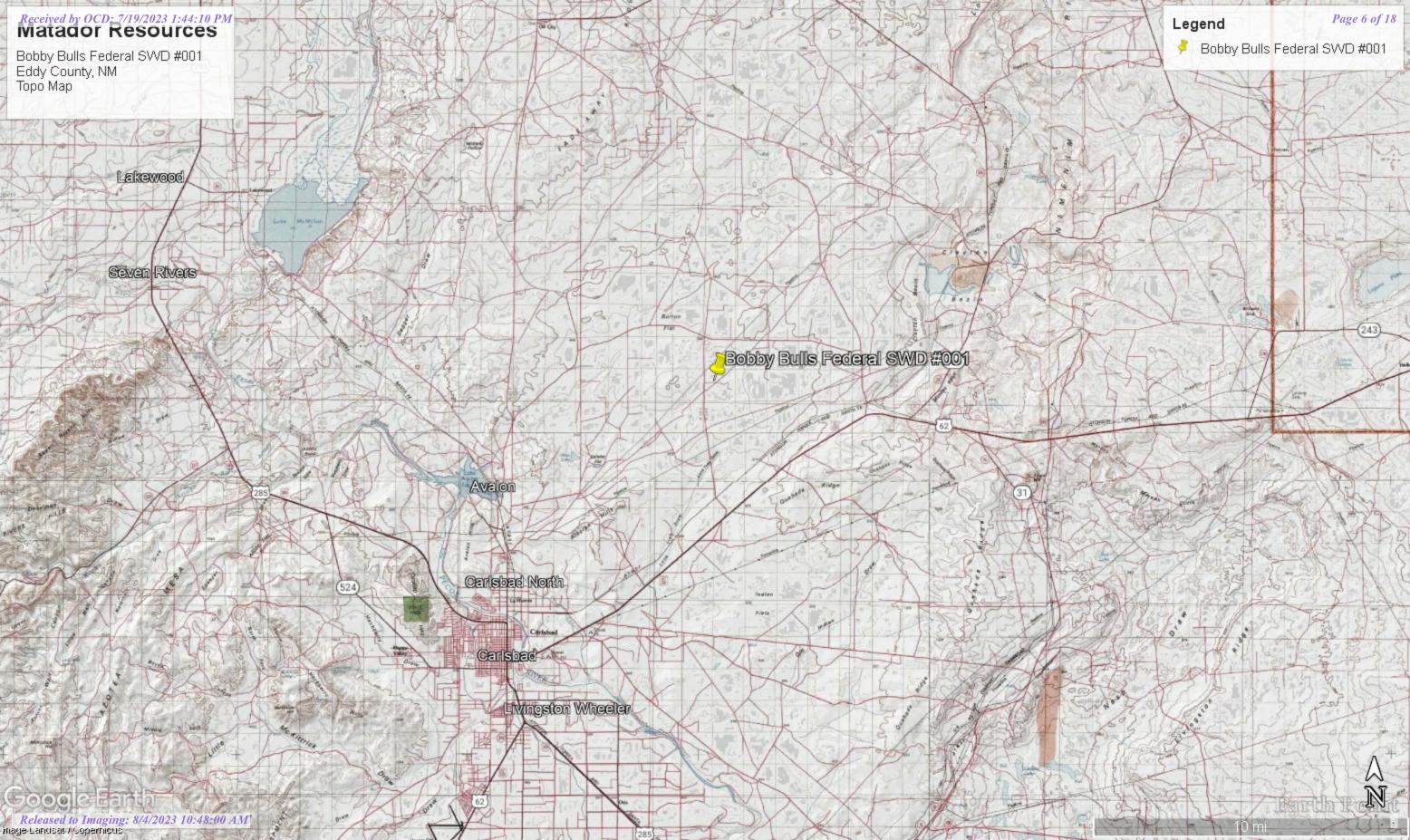


# Appendix I

Site Maps









# Appendix II

Photographic Documentation



Lea County, NM



### **Photograph No.1 Description:**

Liner Inspection.




### **Photograph No.2 Description:**

Liner Inspection.



### **Photograph No.3 Description:**

Liner Inspection.




### **Photograph No.4 Description:**

Liner Inspection.



Lea County, NM





# **Appendix III**

Liner Integrity Certification Form

# Liner Integrity Certification

The following serves to verify that the affected liner has been inspected and found to be in serviceable condition in accordance with 19.15.29.11 A.(5)(a)(i-ii) of the New Mexico Administrative Code.

Facılı	ty I	D:	NA
Date	: 7/	17/2	023

Incident ID(s): NAPP2319223832

Responsible Party has visually inspected the liner.

☑ Liner remains intact and was able to contain the leak in question.

At least two business days' notice was given to the appropriate division district office before conducting the liner inspection.

✓ Photographs illustrating liner integrity are included.

Notes:

Nathaniel Rose



# Appendix III

C-141 Forms

NMOCD Correspondence

District I
1625 N. French Dr., Hobbs, NM 88240
District II
811 S. First St., Artesia, NM 88210
District III
1000 Rio Brazos Road, Aztec, NM 87410
District IV
1220 S. St. Francis Dr., Santa Fe, NM 87505

State of New Mexico Energy Minerals and Natural Resources Department

Oil Conservation Division 1220 South St. Francis Dr. Santa Fe, NM 87505 Form C-141 Revised August 24, 2018 Submit to appropriate OCD District office

Incident ID	NAPP2319223832
District RP	
Facility ID	
Application ID	

### **Release Notification**

### **Responsible Party**

Responsible	Party Mat	tador Resources			OGRID	228937	
Contact Nam	<sup>ne</sup> Clin	ton Talley			Contact Te	elephone 337	7-319-8398
Contact ema	<sup>il</sup> clin	ton.talley@mat	adorresources	s.com	Incident #	(assigned by OCD)	<sup>)</sup> NAPP2319223832
Contact mail	ing address	5347 N. 26t	h Street 2nd Fl	loor, Arte	esia, NM 8	8210	
			Location	n of Re	elease So	ource	
Latitude 32	2.546208	33		I	Longitude .	-104.116938	9
			(NAD 83 in c	decimal degi	rees to 5 decim	nal places)	
Site Name BO	DBBY WAT	TS FEDERAL S	SWD #001		Site Type S	SWD	
Date Release	Discovered					licable) 30-015	
	1	1	T				-
Unit Letter	Section	Township	Range		Coun	ty	_
E	30	20S	29E	Eddy	1		
Surface Owner		Federal T	Nature ar	nd Volu			e volumes provided below)
Crude Oil	1	Volume Release	ed (bbls) 12bbl		•	Volume Reco	overed (bbls) 12 bbl
Produced	Water	Volume Release	ed (bbls)			Volume Reco	overed (bbls)
		Is the concentra produced water	ation of dissolved >10,000 mg/l?	l chloride	in the	Yes N	lo
Condensa	ite	Volume Release	ed (bbls)			Volume Reco	overed (bbls)
Natural G	das	Volume Release	ed (Mcf)			Volume Reco	overed (Mcf)
Other (de	escribe)	Volume/Weigh	t Released (provi	ide units)		Volume/Weig	ght Recovered (provide units)
Cause of Rel	ease						
		Overflow	of tank				

Received by OCD: 7/19/2023 1:44:10 PM Form C-141 State of New Mexico Page 2 Oil Conservation Division

Page	<i>14</i>	of	18
			i

Incident ID	NAPP2319223832
District RP	
Facility ID	
Application ID	

Was this a major release as defined by 19.15.29.7(A) NMAC?	If YES, for what reason(s) does the respon	sible party consider this a major release?
☐ Yes ☑ No		
If YES, was immediate no	otice given to the OCD? By whom? To wh	om? When and by what means (phone, email, etc)?
	Initial Ro	esponse
The responsible	party must undertake the following actions immediatel	unless they could create a safety hazard that would result in injury
✓ The source of the rele	ease has been stopped.	
☑ The impacted area ha	s been secured to protect human health and	the environment.
✓ Released materials has	we been contained via the use of berms or d	ikes, absorbent pads, or other containment devices.
	ecoverable materials have been removed and d above have <u>not</u> been undertaken, explain v	
has begun, please attach	a narrative of actions to date. If remedial	emediation immediately after discovery of a release. If remediation efforts have been successfully completed or if the release occurred lease attach all information needed for closure evaluation.
regulations all operators are public health or the environr failed to adequately investig	required to report and/or file certain release notinent. The acceptance of a C-141 report by the Cate and remediate contamination that pose a thre	post of my knowledge and understand that pursuant to OCD rules and fications and perform corrective actions for releases which may endanger CD does not relieve the operator of liability should their operations have at to groundwater, surface water, human health or the environment. In responsibility for compliance with any other federal, state, or local laws
Printed Name: Clinton	Talley	Title: EHS
Signature: Clin	t Talley Omatadorresources.com	Date: 7/19/2023
email: clinton.talley@	matadorresources.com	Telephone: 337-319-8398
OCD Only		
Received by:		Date:

Received by OCD: 7/19/2023	1:44:10 PM
Form C-141	State of New Mexico
Page 6	Oil Conservation Division

	Page 15 of 18
Incident ID	
District RP	
Facility ID	
Application ID	

### Closure

The responsible party must attach information demonstrating they have complied with all applicable closure requirements and any conditions or directives of the OCD. This demonstration should be in the form of a comprehensive report (electronic submittals in .pdf format are preferred) including a scaled site map, sampling diagrams, relevant field notes, photographs of any excavation prior to backfilling, laboratory data including chain of custody documents of final sampling, and a narrative of the remedial activities. Refer to 19.15.29.12 NMAC.

Closure Report Attachment Checklist: Each of the following items must be included in the closure report.

A scaled site and sampling diagram as described in 19.15.29.1	11 NMAC
Photographs of the remediated site prior to backfill or photos must be notified 2 days prior to liner inspection)	of the liner integrity if applicable (Note: appropriate OCD District office
☐ Laboratory analyses of final sampling (Note: appropriate ODG	C District office must be notified 2 days prior to final sampling)
☐ Description of remediation activities	
and regulations all operators are required to report and/or file certain may endanger public health or the environment. The acceptance of	ntions. The responsible party acknowledges they must substantially nditions that existed prior to the release or their final land use in
Printed Name: Clinton Talley	Title: EHS
Signature: Clint Talley  Signature: Clint Talley  amail. clinton.talley@matadorresources.com	Date:7/19/2023
email: clinton.talley@matadorresources.com	Telephone: 337-319-8398
OCD Only	
Received by: Shelly Wells	Date: <u>7/19/2023</u>
	of liability should their operations have failed to adequately investigate and water, human health, or the environment nor does not relieve the responsible or regulations.
Closure Approved by: Shelly Wells	Date: <u>8/4/2023</u>
Printed Name: Shelly Wells	Title: Environmental Specialist-Advanced

From: Nathaniel Rose
To: Chad Hensley

Subject: Fwd: [EXTERNAL] RE: Liner Inspections

Date: Monday, July 17, 2023 11:38:02 AM

Attachments: image004.png image005.png

#### Get Outlook for iOS

From: Enviro, OCD, EMNRD < OCD. Enviro@emnrd.nm.gov>

**Sent:** Thursday, July 13, 2023 8:14:53 AM **To:** Nathaniel Rose <nrose@talonlpe.com>

Cc: Bratcher, Michael, EMNRD <mike.bratcher@emnrd.nm.gov>; Hamlet, Robert, EMNRD

<Robert.Hamlet@emnrd.nm.gov>

**Subject:** RE: [EXTERNAL] RE: Liner Inspections

This message originated from an **External Source**. Please use proper judgment and caution when opening attachments, clicking links, or responding to this email.

Nathaniel,

The OCD has received your notification. Include a copy of this and all notifications in the remedial and/or closure reports to ensure the notifications are documented in the project file.

JΗ

Jocelyn Harimon • Environmental Specialist

Environmental Bureau
EMNRD - Oil Conservation Division
1220 South St. Francis Drive | Santa Fe, NM 87505
(505)469-2821 | <u>Jocelyn.Harimon@emnrd.nm.gov</u>





From: Nathaniel Rose <nrose@talonlpe.com> Sent: Wednesday, July 12, 2023 4:24 PM

To: Enviro, OCD, EMNRD < OCD. Enviro@emnrd.nm.gov>

**Cc:** Chad Hensley <chensley@talonlpe.com> **Subject:** [EXTERNAL] RE: Liner Inspections

CAUTION: This email originated outside of our organization. Exercise caution prior to clicking on links or opening attachments.

Talon on behalf of Matador with be conducting a liner inspection on 7/17/2023 at 1pm

Name: Bobby Watts Also on 7/17/2023 at 1pm

Long and Lat: 32.54620833,-104.1169389

**API:** nAPP2319223832

#### **Nathaniel Rose**

Enviromental Technician I Office: 575.746.8768 x

Cell:

Fax: 575.746.8905 Emergency: 866.742.0742 Web: <u>www.talonlpe.com</u>



At Talon/LPE, we are quality in all things, including communication. Have a question? Need a quote? Send an email to <a href="mailto:clientrelations@talonlpe.com">clientrelations@talonlpe.com</a>.

District I
1625 N. French Dr., Hobbs, NM 88240
Phone: (575) 393-6161 Fax: (575) 393-0720 District II

811 S. First St., Artesia, NM 88210 Phone:(575) 748-1283 Fax:(575) 748-9720 District III

1000 Rio Brazos Rd., Aztec, NM 87410 Phone:(505) 334-6178 Fax:(505) 334-6170

1220 S. St Francis Dr., Santa Fe, NM 87505 Phone:(505) 476-3470 Fax:(505) 476-3462

**State of New Mexico Energy, Minerals and Natural Resources Oil Conservation Division** 1220 S. St Francis Dr. **Santa Fe, NM 87505** 

CONDITIONS

Action 242192

#### **CONDITIONS**

Operator:	OGRID:
MATADOR PRODUCTION COMPANY	228937
One Lincoln Centre	Action Number:
Dallas, TX 75240	242192
	Action Type:
	[C-141] Release Corrective Action (C-141)

#### CONDITIONS

Created E	Condition Condition	Condition Date
scwells	None	8/4/2023