

April 25, 2023 Vertex Project #: 23E-01490

Spill Closure Report: Irish Hills Pipeline – Area 2

Unit D, Section 7, Township 19 South, Range 25 East

API: 30-015-23326 County: Eddy

Incident Report: nAPP2307639252

Prepared For: EOG Resources, Inc.

104 S 4th Street

Artesia, New Mexico 88210

New Mexico Oil Conservation Division - District 2 - Artesia

811 South 1st Street Artesia, New Mexico 88210

EOG Resources, Inc. (EOG) retained Vertex Resource Services Inc. (Vertex) to conduct an assessment and remediation for a historically impacted area that was identified on March 17, 2023, east of the Irish Hills Pipeline site on the same pipeline, identified as Irish Hills Pipeline – Area 2 (hereafter referred to as "Irish Hills"). EOG submitted a C-141 Release Notification (Attachment 1) to New Mexico Oil Conservation Division (NMOCD) District 2 on March 17, 2023. Incident ID number nAPP2307639252 was assigned to this incident.

This letter provides a description of the incident assessment and remediation activities and demonstrates that closure criteria established in Table I of 19.15.29.12 New Mexico Administrative Code (NMAC; New Mexico Oil Conservation Division, 2018) are being met and all applicable regulations are being followed. This document is intended to serve as a final report to obtain approval from NMOCD for the closure of this incident, with the understanding that remediation of the site was conducted in a manner to achieve the requirements of 19.15.29.13.

Incident Description

On March 17, 2023, Vertex investigated and determined there was reportable contamination at the site. The date and time of the incident are undetermined with an unknown volume. The area displaying impact was along the pipeline right-of-way, which had returned to native rangeland.

Site Characterization

The site is located at 32.68282° N, 104.52318° W approximately 8.5 miles northwest of Seven Rivers, New Mexico (Google Inc., 2023). The legal location for the site is Section 7, Township 19 South, Range 25 East in Eddy County, New Mexico. The incident area is located on private property. An aerial photograph and site schematic are included in Attachment 2. This location is located within the Permian Basin in southeast New Mexico and was historically used for oil and gas exploration and production, and rangeland.

2023 Spill Assessment and Closure April 2023

Irish Hills was typical of historical oil and gas exploration and production sites on the western portion of the Permian Basin and was used for oil and gas production and transport. The following sections specifically describe the incident area in the pastureland (Attachment 2 – Figure 1).

The surrounding landscape occurs on ridges and fans with elevations ranging between 1,100 and 4,400 feet. The climate is semiarid with average annual precipitation ranging between 7 and 15 inches. Using information obtained from the United States Department of Agriculture, the dominant vegetation was determined to be primarily black grama with creosote bush, mesquite, and catclaw mimosa as the common shrubs (United States Department of Agriculture, Natural Resources Conservation Service, 2023).

The Geological Map of New Mexico (New Mexico Bureau of Geology and Mineral Resources, 2023) indicates the site's surface geology is comprised primarily of Qp - Piedmont alluvial deposits (Holocene to lower Pleistocene). The predominant soil texture on the site is Loamy. The Natural Resources Conservation Service Web Soil Survey characterizes the predominant soil texture on the site as Reagan-Upton association and Upton gravelly loam. It tends to be well drained with high to low runoff and very low to moderate available moisture levels in the soil profile (United States Department of Agriculture, Natural Resources Conservation Service, 2023).

There is no surface water located at Irish Hills. The nearest significant watercourse, as defined in Subsection P of 19.15.17.7 NMAC (New Mexico Oil Conservation Division, 2018), is the Pecos River located approximately 9.34 miles southeast of the site (Google Inc., 2023). There are no continuous flowing watercourses or significant watercourses, lakebeds, sinkholes, playa lakes, or other critical water or community features as outlined in Paragraph (4) of Subsection C of 19.15.29.12 NMAC.

The nearest depth to groundwater information to Irish Hills is a monitoring well located approximately 0.41 miles north of the site (New Mexico Office of the State Engineer, New Mexico Water Rights Reporting System, 2023). Data from the New Mexico Office of the State Engineer indicates that the well was dry at 105 feet below ground surface (bgs). Information pertaining to groundwater determination is included in Attachment 4.

Closure Criteria Determination

Using site characterization information, a closure criteria determination worksheet (Attachment 4) was completed to determine if the release was subject to any of the special case scenarios outlined in Paragraph (4) of Subsection C Of 19.15.29.12 NMAC. The nearest groundwater data is less than 25 years old and located less than 0.5 miles from the release site; therefore, the depth to groundwater can accurately be determined. The closure criteria for the site is determined to associated with the following constituent concentration limits (Table 1).

2023 Spill Assessment and Closure April 2023

ble 1. Closure Criteria for Soils to Remediation & Reclamation Standards			
	Constituent	Limit	
0-4 feet bgs (19.15.29.13)	Chloride	600 mg/kg	
	TPH (GRO+DRO+MRO)	100 mg/kg	
DTGW > 100 feet (19.15.29.12)	Chloride	20,000 mg/kg	
	TPH (GRO+DRO+MRO)	2,500 mg/kg	
	GRO+DRO	1,000 mg/kg	
	ВТЕХ	50 mg/kg	
	Benzene	10 mg/kg	

DTGW - Depth to groundwater

TPH - Total petroleum hydrocarbons = gasoline range organics (GRO) + diesel range organics (DRO) + motor oil range organics (MRO)

BTEX - Benzene, toluene, ethylbenzene, and xylenes

Remedial Actions

On August 1, 2022, EOG contracted Vertex to complete delineation assessment of an impacted area, presented on Figure 1 (Attachment 2), through field screening procedures at Irish Hills. The initial inspection and site characterization activities at Irish Hills were completed by Vertex on August 2 and 4, 2022. Initial characterization sample locations are presented on Figure 2 (Attachment 2) and laboratory results are presented in Table 2 (Attachment 3).

Remediation efforts began on March 17, 2023, and were completed on April 3, 2023. Contaminated areas were excavated using data from the initial investigation by Vertex. Horizontal delineation of the impacted area was completed during the remediation with the top 4 feet of each wall sample being under NMOCD's strictest closure criteria.

Vertex personnel supervised the excavation of impacted soils. Field screening consisted of analysis using a photoionization detector (volatile hydrocarbons), Dexsil Petroflag using EPA SW-846 Method 9074 (extractable hydrocarbons) and electric conductivity (chlorides). Field screening results were used to identify areas requiring further remediation from those areas showing concentrations below determined closure criteria levels. Soils were removed to a depth of 4 feet bgs. Impacted soil was transported by a licensed waste hauler and disposed of at an approved waste management facility. Field screening results are included in Attachment 3, as well as in the Daily Field Reports in Attachment 5.

Notifications that confirmatory samples were being collected were provided to the NMOCD before every sampling event and are included in Attachment 6. Confirmatory composite samples were collected from the base and walls of the excavation in 200-square-foot increments. A total of 22 five-point confirmatory samples were collected for laboratory analysis following NMOCD soil sampling procedures.

Samples were submitted to Hall Environmental Analysis Laboratory under chain-of-custody protocols and analyzed for BTEX (EPA Method 8021B), total petroleum hydrocarbons (GRO, DRO, MRO – EPA Method 8015D) and total chlorides (EPA Method 300.0). Laboratory results are presented in Table 3, Attachment 3 and the laboratory data report is included in Attachment 7. All confirmatory samples collected and analyzed were below the closure criteria for the site.

2023 Spill Assessment and Closure April 2023

Closure Request

Vertex recommends no additional remediation action to address the incident at Irish Hills. Laboratory analyses of confirmation samples collected at Irish Hills show final confirmatory values below NMOCD remediation closure criteria for areas where depth to groundwater is greater than 100 feet, with the top 4 feet meeting reclamation requirements of NMAC 19.15.29.13. Laboratory analysis and field screening results are included in Table 3 (Attachment 3). There are no anticipated risks to human, ecological, or hydrological receptors associated with the release site.

The excavation has been backfilled with non-waste-containing, uncontaminated, earthen material that was sourced locally and placed to meet the site's existing grade to prevent water ponding and erosion.

Vertex and EOG request that this incident (nAPP2307639252) be closed as all requirements set forth in Subsection E of 19.15.29.12 NMAC have been met. EOG certifies that all information in this report and the attachments is correct and that they have complied with the applicable closure requirements and conditions specified in Division rules and directives to meet NMOCD requirements to obtain closure of this release.

Should you have any questions or concerns, please do not hesitate to contact the undersigned at 575.988.1472 or cdixon@vertex.ca.

Sally Carttar	4/25/2023	
Sally Carttar, B.A.	Date	
INT. ENVIRONMENTAL TECHNOLOGIST, REPORTING		
Chance Dixon	4/25/2023	
Chance Dixon, B.Sc.	Date	
PROJECT MANAGER, REPORT REVIEW		

Attachments

Attachment 1. NMOCD C-141 Report

Attachment 2. Figures

Attachment 3. Tables

Attachment 4. Closure Criteria for Soils Impacted by a Release Research Determination Documentation

Attachment 5. Daily Field Reports with Photographs

Attachment 6. Required 48-Hour Notification of Confirmatory Sampling to Regulatory Agencies

Attachment 7. Laboratory Data Report and Chain of Custody Form

2023 Spill Assessment and Closure April 2023

References

- Google Inc. (2023). Google Earth Pro (Version 7.3.3) [Software]. Retrieved from https://earth.google.com
- New Mexico Bureau of Geology and Mineral Resources. (2023). *Interactive Geologic Map*. Retrieved from http://geoinfo.nmt.edu
- New Mexico Office of the State Engineer, New Mexico Water Rights Reporting System. (2023). *Well Log/Meter Information Report*. Retrieved from http://nmwrrs.ose.state.nm.us/nmwrrs/meterReport.html
- New Mexico Oil Conservation Division. (2018). *New Mexico Administrative Code Natural Resources and Wildlife Oil and Gas Releases*. Santa Fe, New Mexico.
- New Mexico Water Rights Reporting System. (2023a). Water Column/Average Depth to Water Report. Retrieved from http://nmwrrs.ose.state.nm.us/nmwrrs/waterColumn.html
- New Mexico Water Rights Reporting System. (2023b). *Point of Diversion Location Report*. Retrieved from http://nmwrrs.ose.state.nm.us/nmwrrs/wellSurfaceDiversion.html
- United States Department of Agriculture, Natural Resources Conservation Service. (2023). Web Soil Survey, New Mexico. Retrieved from http://www.wipp.energy.gov/library/Information_Repository_A/Supplemental_Information/Chugg%20et%20al%201971%20w-map.pdf
- United States Department of Homeland Security, FEMA Flood Map Service Center. (2010). *Flood Map Number* 35015C1875D. Retrieved from https://msc.fema.gov/portal/search?AddressQuery=malaga%20new%20mexic o#searchresultsanchor
- United States Department of the Interior, Bureau of Land Management. (2018) *New Mexico Cave/Karsts*. Retrieved from https://www.blm.gov/programs/recreation/recreation-programs/caves/new-mexico
- United States Fish and Wildlife Service. (2023). *National Wetland Inventory Surface Waters and Wetland*. Retrieved from https://www.fws.gov/wetlands/data/mapper.html

2023 Spill Assessment and Closure April 2023

Limitations

This report has been prepared for the sole benefit of EOG Resources, Inc. (EOG). This document may not be used by any other person or entity, with the exception of the New Mexico Oil Conservation Division, without the express written consent of Vertex Resource Services Inc. (Vertex) and EOG. Any use of this report by a third party, or any reliance on decisions made based on it, or damages suffered as a result of the use of this report are the sole responsibility of the user.

The information and conclusions contained in this report are based upon work undertaken by trained professional and technical staff in accordance with generally accepted scientific practices current at the time the work was performed. The conclusions and recommendations presented represent the best judgement of Vertex based on the data collected during the assessment. Due to the nature of the assessment and the data available, Vertex cannot warrant against undiscovered environmental liabilities. Conclusions and recommendations presented in this report should not be considered legal advice.

ATTACHMENT 1

District I
1625 N. French Dr., Hobbs, NM 88240
District II
811 S. First St., Artesia, NM 88210
District III
1000 Rio Brazos Road, Aztec, NM 87410
District IV
1220 S. St. Francis Dr., Santa Fe, NM 87505

State of New Mexico Energy Minerals and Natural Resources Department

Oil Conservation Division 1220 South St. Francis Dr. Santa Fe, NM 87505 Form C-141
Revised August 24, 2018
Submit to appropriate OCD District office

Incident ID	nAPP2307639252
District RP	
Facility ID	
Application ID	

Release Notification

Responsible Party

			resp	,01151	ibic i di cj	,
Responsible Party EOG Resources, Inc.			OGRID 73	377		
Contact Name Chase Settle				Contact Te	elephone 575-748-1471	
		Settle@eogre	sources.com		Incident #	nAPP2307639252
Contact mail	ing address	104 S. 4th Str	eet, Artesia, N	VM 8	8210	
			Location			ource
Latitude 32.	68282		(NAD 83 in de	cimal de	Longitude _ egrees to 5 decim	-104.52318 nal places)
Site Name Iri	sh Hill Pi	peline- Area 2			Site Type F	Pipeline
Date Release	Discovered	03/17/2023			API# (if app	
	•			1		
Unit Letter	Section	Township	Range	1	Coun	ity
В	7	19S	25E	Edd	У	
Surface Owne			Nature and	d Vo	lume of F	Release justification for the volumes provided below)
Crude Oil Volume Released (bbls)			Volume Recovered (bbls)			
✓ Produced	Water	Volume Release	d (bbls) Unknov	wn		Volume Recovered (bbls) 0
Is the concentration of dissolved chloride in the produced water >10,000 mg/l?		e in the	☑ Yes ☐ No			
Condensate Volume Released (bbls)			Volume Recovered (bbls)			
☐ Natural Gas Volume Released (Mcf)		Volume Recovered (Mcf)				
Other (describe) Volume/Weight Released (provide units))	Volume/Weight Recovered (provide units)			
Cause of Rel	area a retain asses	adjacent to the ed to perform ssment, on 03/	e Irish Hills Pi an assessme /17/2023 a re	peline ent of comn	e remedia the area. nendation	provided by the private surface owner for an ation site. An environmental consultant was Based on the consultant's initial was provided by the consultant that sion as it is possible that the release could

have been above the reportable threshold.

Received by OCD: 4/25/2023 3:10:36 PMI State of New Mexico
Page 2 Oil Conservation Division

	Page 9cof 1	62
Incident ID	nAPP2307639252	
District RP		
Facility ID		
Application ID		

	T	
Was this a major release as defined by 19.15.29.7(A) NMAC?	If YES, for what reason(s) does the respon	nsible party consider this a major release?
☐ Yes ☑ No		
If YES, was immediate no	otice given to the OCD? By whom? To wh	om? When and by what means (phone, email, etc)?
	Initial Ro	esponse
The responsible	party must undertake the following actions immediatel	y unless they could create a safety hazard that would result in injury
☐ The source of the rele	ease has been stopped.	
☑ The impacted area ha	s been secured to protect human health and	the environment.
Released materials ha	ave been contained via the use of berms or d	ikes, absorbent pads, or other containment devices.
All free liquids and re	ecoverable materials have been removed and	d managed appropriately.
If all the actions described	d above have <u>not</u> been undertaken, explain v	why:
Per 19.15.29.8 B. (4) NM	IAC the responsible party may commence r	emediation immediately after discovery of a release. If remediation
has begun, please attach	a narrative of actions to date. If remedial	efforts have been successfully completed or if the release occurred lease attach all information needed for closure evaluation.
		pest of my knowledge and understand that pursuant to OCD rules and
public health or the environr	ment. The acceptance of a C-141 report by the C	fications and perform corrective actions for releases which may endanger CD does not relieve the operator of liability should their operations have
		at to groundwater, surface water, human health or the environment. In responsibility for compliance with any other federal, state, or local laws
Printed Name: Chase S	Settle	Title: Rep Safety & Environmental Sr
Signature: Chase	Settle	Date: 03/17/2023
email: Chase_Settle	@eogresources.com	Telephone: 575-748-1471
		•
OCD Only		
Received by:Jocely	yn Harimon	Date: 03/20/2023

District I
1625 N. French Dr., Hobbs, NM 88240
Phone: (575) 393-6161 Fax: (575) 393-0720

District II 811 S. First St., Artesia, NM 88210 Phone:(575) 748-1283 Fax:(575) 748-9720

District III 1000 Rio Brazos Rd., Aztec, NM 87410 Phone:(505) 334-6178 Fax:(505) 334-6170

1220 S. St Francis Dr., Santa Fe, NM 87505 Phone:(505) 476-3470 Fax:(505) 476-3462

State of New Mexico Energy, Minerals and Natural Resources Oil Conservation Division 1220 S. St Francis Dr. **Santa Fe, NM 87505**

CONDITIONS

Action 198312

CONDITIONS

Operator:	OGRID:
EOG RESOURCES INC	7377
P.O. Box 2267	Action Number:
Midland, TX 79702	198312
	Action Type:
	[C-141] Release Corrective Action (C-141)

CONDITIONS

Created By	Condition	Condition Date
jharimon	None	3/20/2023

Page 11 of 162

Incident ID	nAPP2307639252
District RP	
Facility ID	
Application ID	

Site Assessment/Characterization

This information must be provided to the appropriate district office no taler than 20 days after the release discovery date.		
What is the shallowest depth to groundwater beneath the area affected by the release?	>100 (ft bgs)	
Did this release impact groundwater or surface water?	Yes X No	
Are the lateral extents of the release within 300 feet of a continuously flowing watercourse or any other significant watercourse?	Yes X No	
Are the lateral extents of the release within 200 feet of any lakebed, sinkhole, or playa lake (measured from the ordinary high-water mark)?	Yes X No	
Are the lateral extents of the release within 300 feet of an occupied permanent residence, school, hospital, institution, or church?	☐ Yes X No	
Are the lateral extents of the release within 500 horizontal feet of a spring or a private domestic fresh water well used by less than five households for domestic or stock watering purposes?	☐ Yes X No	
Are the lateral extents of the release within 1000 feet of any other fresh water well or spring?	☐ Yes 🗓 No	
Are the lateral extents of the release within incorporated municipal boundaries or within a defined municipal fresh water well field?	Yes X No	
Are the lateral extents of the release within 300 feet of a wetland?	☐ Yes X No	
Are the lateral extents of the release overlying a subsurface mine?	☐ Yes 🗓 No	
Are the lateral extents of the release overlying an unstable area such as karst geology?	☐ Yes ☒ No	
Are the lateral extents of the release within a 100-year floodplain?	Yes X No	
Did the release impact areas not on an exploration, development, production, or storage site?	Yes X No	
Attach a comprehensive report (electronic submittals in .pdf format are preferred) demonstrating the lateral and vertical extents of soil contamination associated with the release have been determined. Refer to 19.15.29.11 NMAC for specifics.		

Characterization Report Checklist: Each of the following items must be included in the report.

- X Scaled site map showing impacted area, surface features, subsurface features, delineation points, and monitoring wells.
- X Field data
- X Data table of soil contaminant concentration data
- X Depth to water determination
- Determination of water sources and significant watercourses within ½-mile of the lateral extents of the release
- X Boring or excavation logs
- X Photographs including date and GIS information
- Topographic/Aerial maps
- X Laboratory data including chain of custody

If the site characterization report does not include completed efforts at remediation of the release, the report must include a proposed remediation plan. That plan must include the estimated volume of material to be remediated, the proposed remediation technique, proposed sampling plan and methods, anticipated timelines for beginning and completing the remediation. The closure criteria for a release are contained in Table 1 of 19.15.29.12 NMAC, however, use of the table is modified by site- and release-specific parameters.

Received by OCD: 4/25/2023 3:10:36 PM Form C-141 State of New Mexico Page 4 Oil Conservation Division

OCD Only

Received by: <u>Jocelyn Harimon</u>

	Page 12 of 10
Incident ID	nAPP2307639252
District RP	
Facility ID	

Application ID

Date: 04/25/2023

I hereby certify that the information given above is true and complete to the best of my knowledge and understand that pursuant to OCD rules and			
regulations all operators are required to report and/or file certain release notifications and perform corrective actions for releases which may endanger			
public health or the environment. The acceptance of a C-141 report by the OCD does not relieve the operator of liability should their operations have failed to adequately investigate and remediate contamination that pose a threat to groundwater, surface water, human health or the environment. In			
addition, OCD acceptance of a C-141 report does not relieve the operator of responsibility for compliance with any other federal, state, or local laws			
and/or regulations.	100ponolomy 101 computation with any outer 1000m, outer 1000m		
Printed Name: Chase Settle	Title: Rep Safety & Environmental Sr		
Signature: Chase Settle	4/20/2022		
Signature: Church Settle	Date: 4/20/2023		
1 Chasa Cattle (las amasaymass asm	T. 1 1 575 702 (527		
email: Chase_Settle@eogresources.com	Telephone: <u>575-703-6537</u>		

Page 13 of 162

Incident ID nAPP2307639252
District RP
Facility ID
Application ID

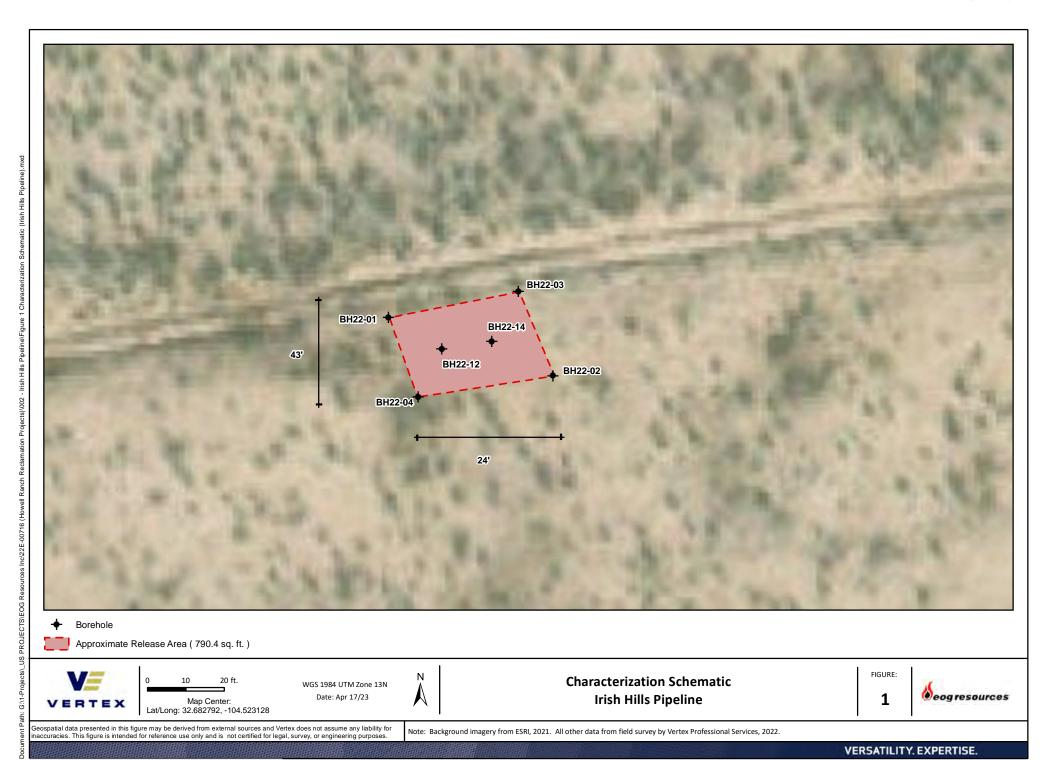
Closure


The responsible party must attach information demonstrating they have complied with all applicable closure requirements and any conditions or directives of the OCD. This demonstration should be in the form of a comprehensive report (electronic submittals in .pdf format are preferred) including a scaled site map, sampling diagrams, relevant field notes, photographs of any excavation prior to backfilling, laboratory data including chain of custody documents of final sampling, and a narrative of the remedial activities. Refer to 19.15.29.12 NMAC.

Closure Report Attachment Checklist: Each of the following items must be included in the closure report.

X A scaled site and sampling diagram as described in 19.15.29.1	11 NMAC
X Photographs of the remediated site prior to backfill or photos must be notified 2 days prior to liner inspection)	of the liner integrity if applicable (Note: appropriate OCD District office
X Laboratory analyses of final sampling (Note: appropriate ODC	C District office must be notified 2 days prior to final sampling)
X Description of remediation activities	
and regulations all operators are required to report and/or file certai may endanger public health or the environment. The acceptance of should their operations have failed to adequately investigate and rer human health or the environment. In addition, OCD acceptance of compliance with any other federal, state, or local laws and/or regular restore, reclaim, and re-vegetate the impacted surface area to the coaccordance with 19.15.29.13 NMAC including notification with 19.15.29.	nations. The responsible party acknowledges they must substantially anditions that existed prior to the release or their final land use in OCD when reclamation and re-vegetation are complete.
Printed Name: Chase Settle	Title: Rep Safety & Environmental Sr
Signature: Chase Settle	Date: 4/20/2023
email: Chase_Settle@eogresources.com	Telephone: <u>575-703-6537</u>
OCD Only	
Received by: Jocelyn Harimon	Date: 04/25/2023
	of liability should their operations have failed to adequately investigate and water, human health, or the environment nor does not relieve the responsible for regulations.
Closure Approved by:	Date: 09/13/2023
Printed Name:Jocelyn Harimon	Title: Environmental Specialist
_	

ATTACHMENT 2





ATTACHMENT 3

Client Name: EOG Resources, Inc. Site Name: Irish Hills Pipeline

NMOCD Tracking #: nAB1811529351, 2RP-4710

Project #: 22E-00716-02

Lab Reports: 2208251, 2208416, 2208417

	Table 2. Initial Characterization Sample Field Screen and Laboratory Results - Depth to Groundwater >100 feet bgs												
9	Sample Descrip	otion	Fi	eld Screeni	ng			Petrole	um Hydro	carbons			
				Volatile Extra						Extractable)	Inorganic	
Sample ID	Depth (ft)	Sample Date	16	Extractable Organic Compounds (PetroFlag)	Chloride Concentration	Benzene	BTEX (Total)	Gasoline Range Organics (GRO)	Diesel Range Organics (DRO)	Motor Oil Range Organics (MRO)	(GRO + DRO)	Total Petroleum Hydrocarbons (TPH)	Chloride Concentration
			(ppm)	(ppm)	(ppm)	(mg/kg)	(mg/kg)	(mg/kg)	(mg/kg)	(mg/kg)	(mg/kg)	(mg/kg)	(mg/kg)
	0	August 2, 2022	-	-	ND	ND	ND	ND	ND	ND	ND	ND	ND
BH22-01	2	August 2, 2022	-	-	ND	ND	ND	ND	ND	ND	ND	ND	63
	4	August 2, 2022	-	-	2,528	ND	ND	ND	ND	ND	ND	ND	1100
	0	August 2, 2022	-	-	ND	ND	ND	ND	ND	ND	ND	ND	ND
BH22-02	2	August 3, 2022	0	-	320	ND	ND	ND	ND	ND	ND	ND	240
	4	August 3, 2022	0	1	2,871	ND	ND	ND	ND	ND	ND	ND	760
	0	August 2, 2022	-	-	ND	ND	ND	ND	ND	ND	ND	ND	ND
BH22-03	2	August 2, 2022	-	-	ND	ND	ND	ND	ND	ND	ND	ND	ND
	4	August 2, 2022	-	-	1,935	ND	ND	ND	ND	ND	ND	ND	930
	0	August 2, 2022	-	-	ND	ND	ND	ND	ND	ND	ND	ND	ND
BH22-04	2	August 3, 2022	0	-	ND	ND	ND	ND	ND	ND	ND	ND	ND
	4	August 3, 2022	0	-	203	ND	ND	ND	ND	ND	ND	ND	ND
	0	August 4, 2022	1	-	ND	ND	ND	ND	ND	ND	ND	ND	ND
BH22-12	2	August 4, 2022	0	-	1,560	ND	ND	ND	ND	ND	ND	ND	930
	4	August 4, 2022	0	-	2,138	ND	ND	ND	ND	ND	ND	ND	1400
	0	August 4, 2022	0	-	ND	ND	ND	ND	ND	ND	ND	ND	ND
BH22-14	2	August 4, 2022	0	-	2,862	ND	ND	ND	ND	ND	ND	ND	1000
	4	August 4, 2022	0	-	1,945	ND	ND	ND	ND	ND	ND	ND	1000

[&]quot;ND" Not Detected at the Reporting Limit

Bold and grey shaded indicates exceedance outside of NMOCD Closure Criteria



[&]quot;-" indicates not analyzed/assessed

		Confirmatory San	•			ory Results	s - Depth t				(Reclama	ation)	
	Sample Descrip	otion	Fi	eld Screeni	ng			Petrole	um Hydro				1
			g			Vol	atile			Extractable	:		Inorganic
Sample ID	Depth (ft)	Sample Date	Volatile Organic Compounds	Extractable Organic Gompounds (PetroFlag)	(Magazian Concentration	Benzene (mg/kg)	(Baykal)	Gasoline Range Organics (GRO)	Diesel Range Organics (DRO)	Motor Oil Range Organics (MRO)	(gRO + DRO)	Total Petroleum	Chloride Concentration
WES23-01	0-4'	03/28/2023	(ppm) 13	(ppm)	483	ND	ND	ND	ND	ND	ND	ND	ND
WES23-01 WES23-02	0-4	03/28/2023	0	-	132	ND	ND	ND	ND	ND	ND	ND	ND
WES23-02 WES23-03	0-4	03/28/2023	0		128	ND	ND	ND	ND	ND	ND	ND	ND
WES23-04	0-4	03/28/2023	0		258	ND	ND	ND	ND	ND	ND	ND	ND
WES23-04 WES23-05	0-4	03/28/2023	0		301	ND	ND	ND	ND	ND	ND	ND	ND
WES23-05	0-4'	03/28/2023	0	_	456	ND	ND	ND	ND	ND	ND	ND	ND
BES23-01	4'	03/28/2023	5	_	497	ND	ND	ND	ND	ND	ND	ND	ND
BES23-01	4'	03/28/2023	0	_	487	ND	ND	ND	ND	ND	ND	ND	ND
BES23-02	4'	03/28/2023	0	-	487	ND	ND	ND	ND	ND	ND	ND	ND
BES23-04	4'	03/28/2023	0	-	448	ND	ND	ND	ND	ND	ND	ND	ND
BES23-05	4'	03/28/2023	0	_	512	ND	ND	ND	ND	ND	ND	ND	ND
BES23-06	4'	03/28/2023	0	-	483	ND	ND	ND	ND	ND	ND	ND	ND
BES23-07	4'	03/28/2023	0	-	477	ND	ND	ND	ND	ND	ND	ND	ND
BES23-08	4'	03/28/2023	0	-	492	ND	ND	ND	ND	ND	ND	ND	ND
BES23-09	4'	03/28/2023	5	-	535	ND	ND	ND	ND	ND	ND	ND	ND
BES23-10	4'	03/28/2023	0	-	477	ND	ND	ND	ND	ND	ND	ND	62
BES23-11	4'	03/28/2023	0	-	483	ND	ND	ND	ND	ND	ND	ND	62
BES23-12	4'	03/28/2023	0	-	368	ND	ND	ND	ND	ND	ND	ND	ND
BES23-13	4'	03/28/2023	0	-	477	ND	ND	ND	ND	ND	ND	ND	ND
BES23-14	4'	03/28/2023	0	-	544	ND	ND	ND	ND	ND	ND	ND	ND
BES23-15	4'	03/28/2023	0	-	492	ND	ND	ND	ND	ND	ND	ND	ND
BES23-16	4'	03/28/2023	0	-	464	ND	ND	ND	ND	ND	ND	ND	ND

[&]quot;ND" Not Detected at the Reporting Limit



[&]quot;-" indicates not analyzed/assessed

ATTACHMENT 4

	e: Irish Hills Pipeline Area 2 rdinates:	X: 32.68282	Y: -104.52318
	ific Conditions	Value	Unit
		Taide	0
1	Depth to Groundwater	105	feet
2	Within 300 feet of any continuously flowing	49,315	feet
	watercourse or any other significant watercourse	45,515	icet
3	Within 200 feet of any lakebed, sinkhole or playa lake	4,733	feet
	(measured from the ordinary high-water mark)	1,7 55	1000
4	Within 300 feet from an occupied residence, school,	9,412	feet
	hospital, institution or church	5,122	
	i) Within 500 feet of a spring or a private, domestic		
5	fresh water well used by less than five households for		feet
	domestic or stock watering purposes, or		
	ii) Within 1000 feet of any fresh water well or spring	2,191	feet
	Within incorporated municipal boundaries or within a		
6	defined municipal fresh water field covered under a		
	municipal ordinance adopted pursuant to Section 3-27-	No	(Y/N)
	3 NMSA 1978 as amended, unless the municipality		
	specifically approves		
7	Within 300 feet of a wetland	4,114	feet
8	Within the area overlying a subsurface mine	No	(Y/N)
			Critical
9	Within an unstable area (Karst Map)	Medium	High
	, , , , , ,		Medium
			Low
40	NEW CO. FL. L. I.	. 500	
10	Within a 100-year Floodplain	>500	year
11	Soil Type	Reagan	
	7,7		
13	Foological Classification	Reagan-Upton	
12	Ecological Classification	Association	
42			
13	Geology	Qp	
			<50'
	NMAC 19.15.29.12 E (Table 1) Closure Criteria	>100'	51-100'
			>100'



New Mexico Office of the State Engineer Water Column/Average Depth to Water

(A CLW##### in the POD suffix indicates the POD has been replaced & no longer serves a water right file.) (R=POD has been replaced, O=orphaned, C=the file is

closed)

(quarters are 1=NW 2=NE 3=SW 4=SE)

(quarters are smallest to largest) (NAD83 UTM in meters)

(In feet)

	POD Sub-	QQO	Q.			Dept	th Depth Water
POD Number	Code basin Coun				Υ		ell Water Column
RA 13243 POD 1	RA ED	4 3	3 06 19S	25E 544060	3616318 🌍	668 10	15
RA 03959	RA ED	2	4 12 19S	24E 543589	3615225*	1518 54	5 265 280
RA 05331	RA ED	1 1	4 05 19S	25E 546308	3616955* 🌍	1740 46	60 305 155
RA 06436	RA ED	3 1	4 12 19S	24E 543083	3615122*	1981	300
RA 06418	RA ED	1 2	3 17 19S	25E 545925	3613710*	2795 12	20 72 48
RA 04426	RA CH	4	3 18 19S	25E 544412	3613201*	3049 71	5
RA 04335	RA CH	1	1 32 18S	25E 545580	3619275* 🌑	3159 40	00 300 100
RA 13230 POD 1	RA ED	4 2	2 14 19S	24E 542086	3614287 🌍	3277 10	15
RA 08148	RA ED	3 3	1 36 18S	24E 542252	3618748* 🌑	3525 50	8
RA 05333	RA ED	2	2 09 19S	25E 548430	3616046* 🎒	3711 31	5 260 55
RA 11654 POD1	RA ED	3	2 19 19S	25E 544959	3612514 🌕	3727 50	0
RA 11061 POD1	RA ED	4	2 35 18S	24E 541949	3618852*	3814 45	50 364 86
RA 04726	RA ED	3	2 19 19S	25E 544825	3612390*	3845 39	90 310 80
RA 05900	RA ED	2	2 16 19S	25E 548442	3614424*	4135 18	35 95 90 35 95 90
RA 13117 POD1	RA ED	3 4	1 24 19S	24E 542743	3612369 🌑	4342	102
RA 13117 POD2	RA ED	3 4	1 24 19S	24E 542730	3612364 🌑	4353	102
RA 03960	RA ED	2	2 10 19S	24E 540341	3616025*	4387 44	0 335 105
RA 08146	RA ED	4 4	3 28 18S	25E 547693	3619576* 🌑	4470 40	0
RA 13122 POD1	RA ED	1 3	2 21 19S	25E 547935	3612424 🌕	4983	

Average Depth to Water:

234 feet

Minimum Depth:

72 feet

Maximum Depth:

364 feet

Record Count: 19

UTMNAD83 Radius Search (in meters):

Easting (X): 544723.35 **Northing (Y):** 3616234.31 **Radius:** 5000

*UTM location was derived from PLSS - see Help

The data is furnished by the NMOSE/ISC and is accepted by the recipient with the expressed understanding that the OSE/ISC make no warranties, expressed or implied, concerning the accuracy, completeness, reliability, usability, or suitability for any particular purpose of the data.

1/31/23 11:43 AM Page 1 of 1 WATER
DEPTH

WATER COLUMN/ AVERAGE DEPTH TO WATER



New Mexico Office of the State Engineer

Point of Diversion Summary

(quarters are 1=NW 2=NE 3=SW 4=SE)

(quarters are smallest to largest)

(NAD83 UTM in meters)

Well Tag **POD Number** Q64 Q16 Q4 Sec Tws Rng

Υ X

NA

RA 13243 POD 1

3 06 19S 25E

544060 3616318

Driller License: 1670

Driller Company: HARRISON & COOPER, INC. (WD-1670)

Driller Name: KENNY COOPER

Drill Start Date: 09/26/2022

Drill Finish Date: 09/26/2022 Plug Date:

Log File Date: 12/09/2022 **PCW Rcv Date:**

Source:

Pump Type: Casing Size: Pipe Discharge Size:

Estimated Yield:

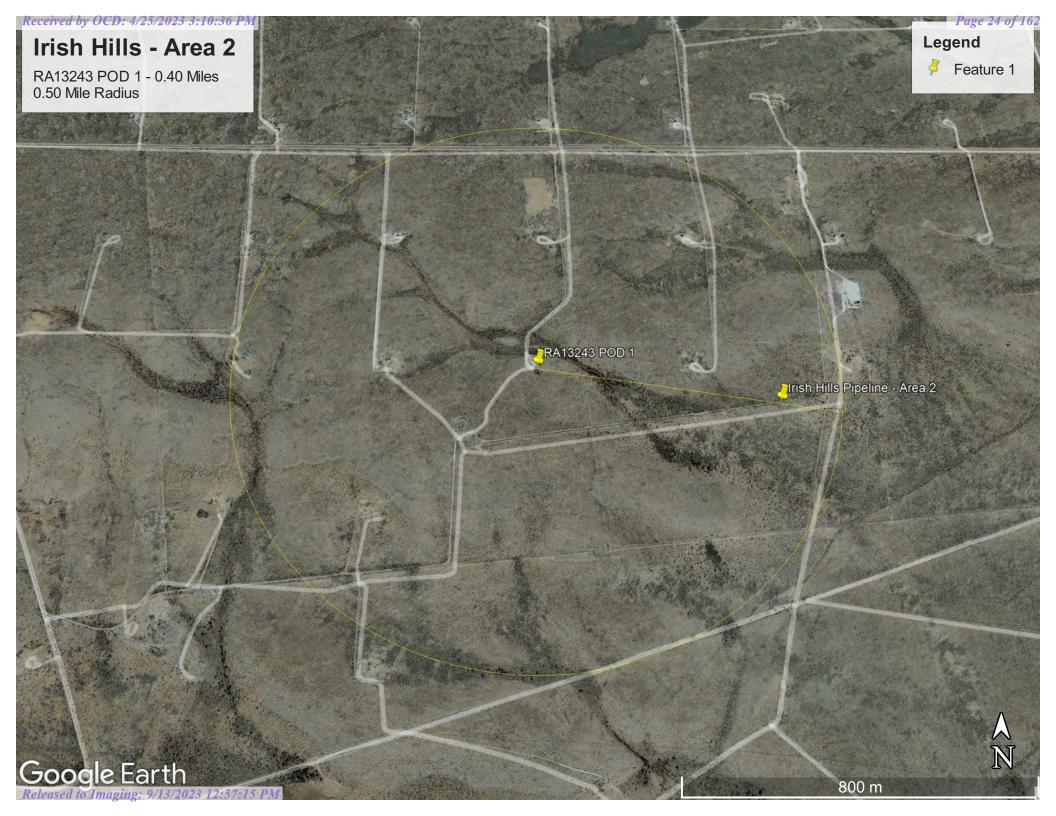
Depth Well: 105 feet

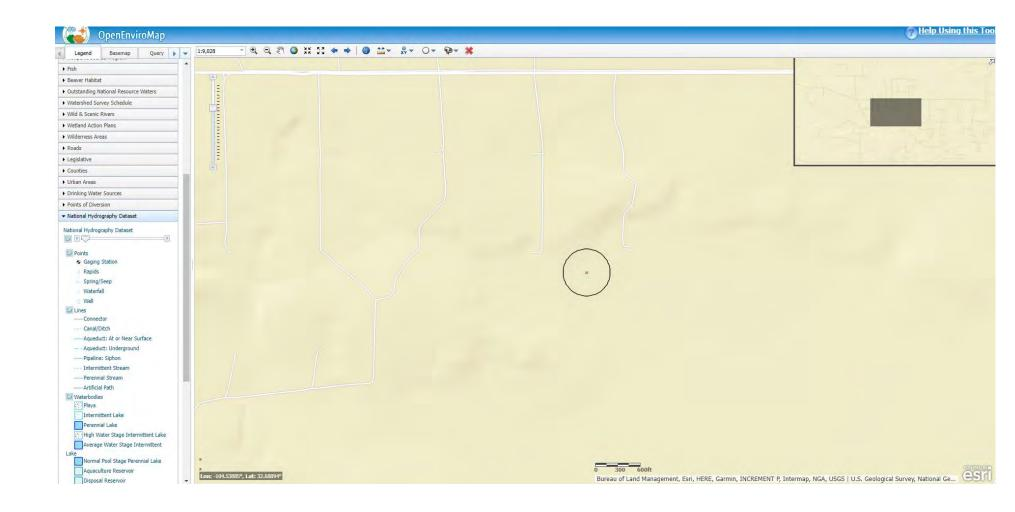
Depth Water:

Casing Perforations: Top Bottom

95

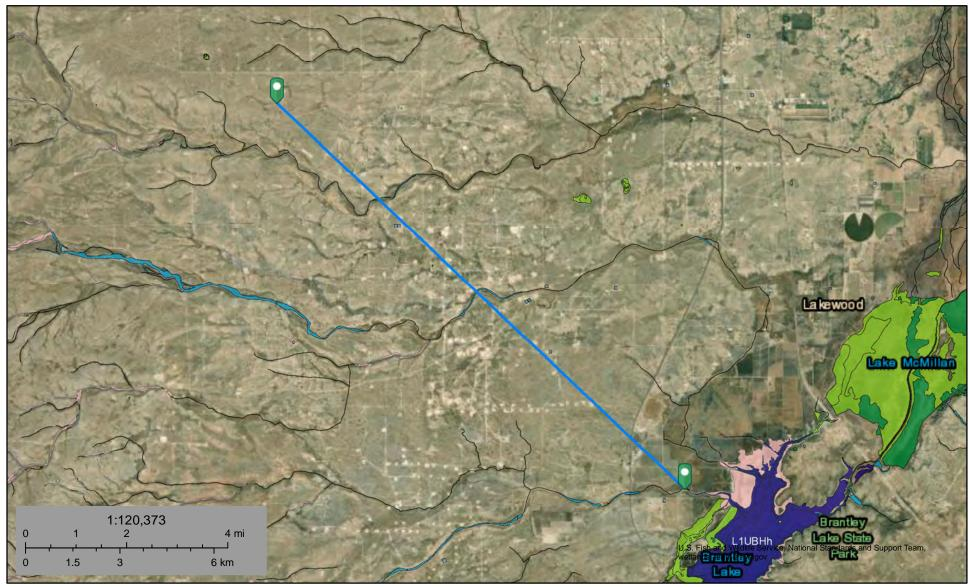
105







Irish Hills watercourse 9.34 miles



January 31, 2023

Wetlands

Estuarine and Marine Deepwater

Estuarine and Marine Wetland

Freshwater Emergent Wetland

Lake

Freshwater Forested/Shrub Wetland



Other

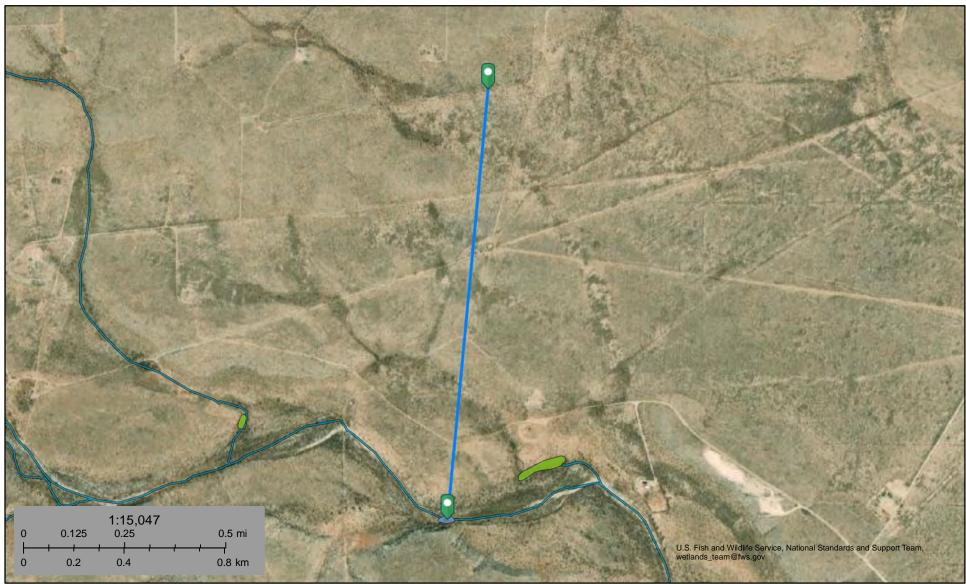
Freshwater Pond



This map is for general reference only. The US Fish and Wildlife Service is not responsible for the accuracy or currentness of the base data shown on this map. All wetlands related data should be used in accordance with the layer metadata found on the Wetlands Mapper web site.



Irish Hills pond 4,733 ft.



January 31, 2023

Wetlands

Estuarine and Marine Deepwater

Estuarine and Marine Wetland

Freshwater Emergent Wetland

Freshwater Forested/Shrub Wetland

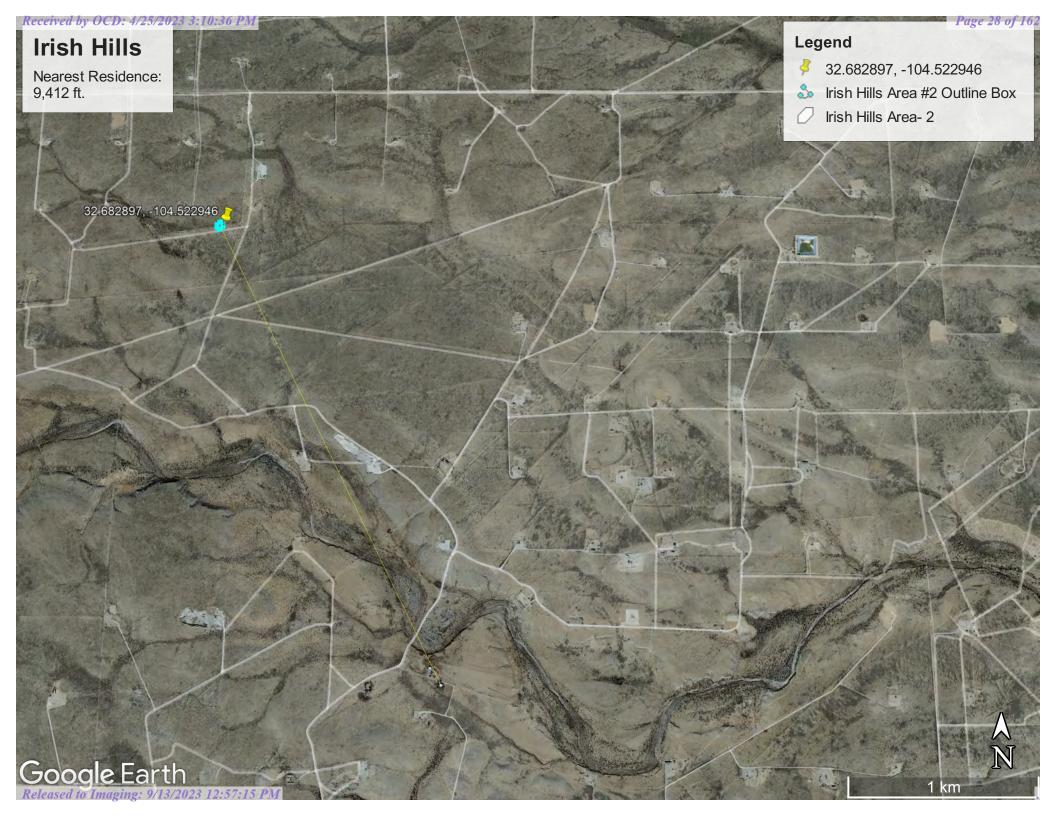
Freshwater Pond

Lake

Other



This map is for general reference only. The US Fish and Wildlife Service is not responsible for the accuracy or currentness of the base data shown on this map. All wetlands related data should be used in accordance with the layer metadata found on the Wetlands Mapper web site.



Received by OCD: 4/25/2023 3:10:36 PM



New Mexico Office of the State Engineer

Active & Inactive Points of Diversion

(with Ownership Information)

(R=POD has been replaced

and no longer serves this file, (quarters are 1=NW 2=NE 3=SW 4=SE)

(acre ft per annum) C=the file is closed) (quarters are smallest to largest) (NAD83 UTM in meters)

	(acre	π per annum)		C=the file is closed)	(quarters are smallest to largest)	(NAD63 UTWITH Meters)	
	Sub			Well	qqq		
WR File Nbr	basin Use D	iversion Owner	County POD Number	Tag Code Grant	Source 6416 4 Sec Tws Rng	X Y Di	Distance
RA 13243	RA EXP	0 EOG RESOURCES INC	ED RA 13243 POD 1	NA	4 3 3 06 19S 25E	544060 3616318	668
RA 05286	RA PRO	3 EOG Y RESOURCES INC	ED <u>RA 05286 (2A)</u>		Shallow 06 19S 25E	544587 3617042*	819
RA 03959	RA STK	3 JAMES H AND BETTY R HOWELL REVOCABLE TRUST	ED <u>RA 03959</u>		2 4 12 19S 24E	543589 3615225*	1518
RA 13183	RA MON	0 HARRISON & COOPER INC	ED RA 13183 POD1	NA	4 4 2 06 19S 25E	545284 3617757	1623
			ED <u>RA 13183 POD2</u>		4 4 1 05 19S 25E	546179 3617084	1685
RA 05331	RA PRO	3 JAMES H. AND BETTY R. HOWELL REVOCABLE TRUST	ED <u>RA 05331</u>		Shallow 1 1 4 05 19S 25E	546308 3616955*	1740
RA 13238	RA EXP	0 EOG RESOURCES INC	ED <u>RA 13238 POD1</u>	NA	2 3 2 01 19S 24E	543237 3617424	1904
RA 06436	RA STK	43.5 JAMES H & BETTY R HOWELL REVOCABLE TRUST	ED <u>RA 06436</u>		Shallow 3 1 4 12 19S 24E	543083 3615122*	1981
RA 06418	RA STK	3 JAMES H. & BETTY R. HOWELL REVOCABLE TRUST	ED <u>RA 06418</u>		Shallow 1 2 3 17 19S 25E	545925 3613710*	2795
RA 04426	RA OBS	0 STATE ENGINEER OF NM	CH RA 04426		4 3 18 19S 25E	544412 3613201*	3049
RA 08977	RA DOL	3 JAMES H. AND BETTY R. HOWELL REVOCABLE TRUST	ED <u>RA 08977</u>		2 4 4 18 19S 25E	545298 3613190	3097
			ED RA 08977 POD2		4 4 4 18 19S 25E	545298 3613190	3097
RA 11938	RA PRO	0 JAMES H. AND BETTY R. HOWELL REVOCABLE TRUST	ED <u>RA 08977</u>		2 4 4 18 19S 25E	545298 3613190	3097
			ED RA 08977 POD2		4 4 4 18 19S 25E	545298 3613190	3097
RA 11939	RA PRO	0 YATES PETROLEUM CORPORATION	ED <u>RA 08977</u>		2 4 4 18 19S 25E	545298 3613190	3097
			ED RA 08977 POD2		4 4 4 18 19S 25E	545298 3613190	3097
RA 11940	RA PRO	0 JAMES H. AND BETTY R. HOWELL REVOCABLE TRUST	ED <u>RA 08977</u>		2 4 4 18 19S 25E	545298 3613190	3097
			ED <u>RA 08977 POD2</u>		4 4 4 18 19S 25E	545298 3613190	3097

*UTM location was derived from PLSS - see Help

1/31/23 12:49 PM Page 1 of 3 ACTIVE & INACTIVE POINTS OF DIVERSION

(acre ft per annum)

(R=POD has been replaced

and no longer serves this file, (quarters are 1=NW 2=NE 3=SW 4=SE)

(quarters are smallest to largest) (NAD83 UTM in meters) C=the file is closed)

4 4 3 28 18S 25E

2 4 4 19 19S 25E

2 4 4 19 19S 25E

2 4 4 19 19S 25E

1 3 2 21 19S 25E

19 19S 25E

19 19S 25E

	Sub				Well	,	(1	qqq			, ,		
WR File Nbr	basin Use Divers	ion Owner	County	/ POD Number	Tag	Code Grant	Source	6416 4	Sec	Tws Rng	Х	Υ	Distance
RA 13269	RA MON	0 EOG RESOURCES INC	ED	RA 13269 POD1	NA			4 1 1	16	19S 25E	547275	3614401 🌕	3142
RA 04335	RA STK	3 YATES RANCH PROPERTY LLF	CH	RA 04335			Shallow	1 1	32	18S 25E	545580	3619275*	3159
RA 13230	RA EXP	0 RANGER ENVIRONMENTAL SERVICES	ED	RA 13230 POD 1	NA			4 2 2	14	19S 24E	542086	3614287	3277
RA 08148	RA STK	3 YATES RANCH PROPERTY LLF	ED	RA 08148				3 3 1	36	18S 24E	542252	3618748*	3525
RA 05333	RA PRO	3 JAMES H. AND BETTY R. HOWELL REVOCABLE TRUST	ED	RA 05333			Shallow	2 2	09	19S 25E	548430	3616046*	3711
RA 09489	RA PRO	0 YATES PETROLEUM	ED	RA 09489				2 2	09	19S 25E	548430	3616046*	3711
RA 11654	RA STK	3 CATHY HOUGHTALING	ED	RA 11654 POD1				3 2	19	19S 25E	544959	3612514	3727
RA 11061	RA STK	3 YATES RANCH PROPERTY LLF	ED	RA 11061 POD1				4 2	35	18S 24E	541949	3618852*	3814
RA 04726	RA DOM	3 CATHY HOUGHTALING	ED	RA 04726			Shallow	3 2	19	19S 25E	544825	3612390*	3845
RA 05900	RA STK	3 JAMES H AND BETTY R HOWELL REVOCABLE TRUST	ED	RA 05900			Shallow	2 2	16	19S 25E	548442	3614424*	4135
RA 13117	RA MON	0 EOG RESOURCES INC	ED	RA 13117 POD1	NA		Shallow	3 4 1	24	19S 24E	542742	3612369 🌕	4342
			ED	RA 13117 POD2			Shallow	3 4 1	24	19S 24E	542729	3612364	4353
RA 03960	RA STK	3 JAMES H. AND BETTY R. HOWELL REVOCABLE TRUST	ED	RA 03960				2 2	10	19S 24E	540341	3616025*	4387

*UTM location was derived from PLSS - see Help

RA MON

RA STK

RA EXP

RA 08146

RA 12221

RA 13122

3 YATES RANCH PROPERTY LLP

0 RONALD DEAN HOUGHTALING

0 WHITE DRILLING COMPANY INC

ED

ED

ED

ED

ED

RA 08146

ED RA 12221 POD1

RA 12221 POD2

RA 12221 POD3

RA 12221 POD4

RA 12221 POD5

ED RA 13122 POD1

The data is furnished by the NMOSE/ISC and is accepted by the recipient with the expressed understanding that the OSE/ISC make no warranties, expressed or implied, concerning the accuracy, completeness,

NA

547693

545280

545280

545280

545280

545280

547935

3619576*

3611733

3611733

3611733

3611733

3611733

3612424

4470

4534

4534

4534

4534

4534

4983

Record Count: 38

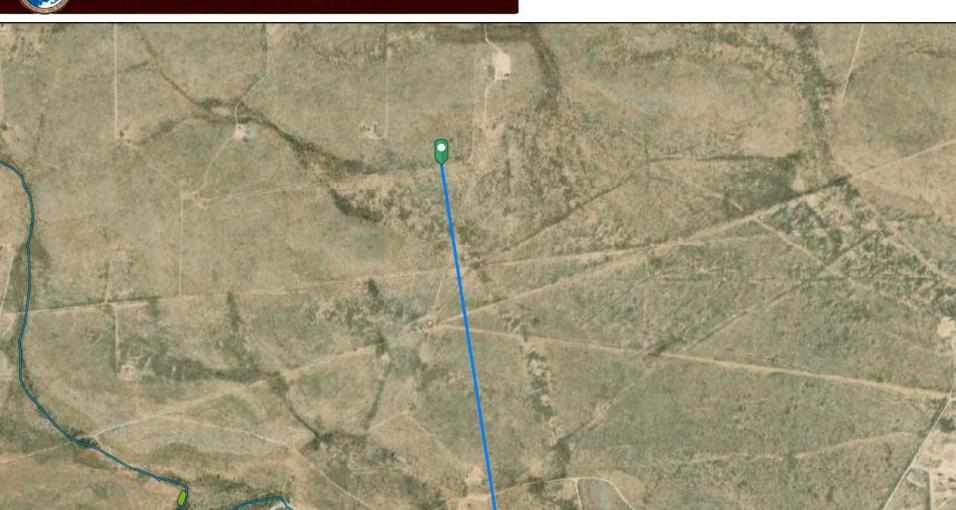
UTMNAD83 Radius Search (in meters):

Easting (X): 544723.35 Northing (Y): 3616234.31 Radius: 5000

Sorted by: Distance



Irish Hills wetland 4,114 ft.



January 31, 2023

0.125

Wetlands

Estuarine and Marine Deepwater

1:15,047

0.5 mi

0.8 km

Estuarine and Marine Wetland

Freshwater Emergent Wetland

Freshwater Pond

Freshwater Emergent Wetland

Freshwater Forested/Shrub Wetland

Other

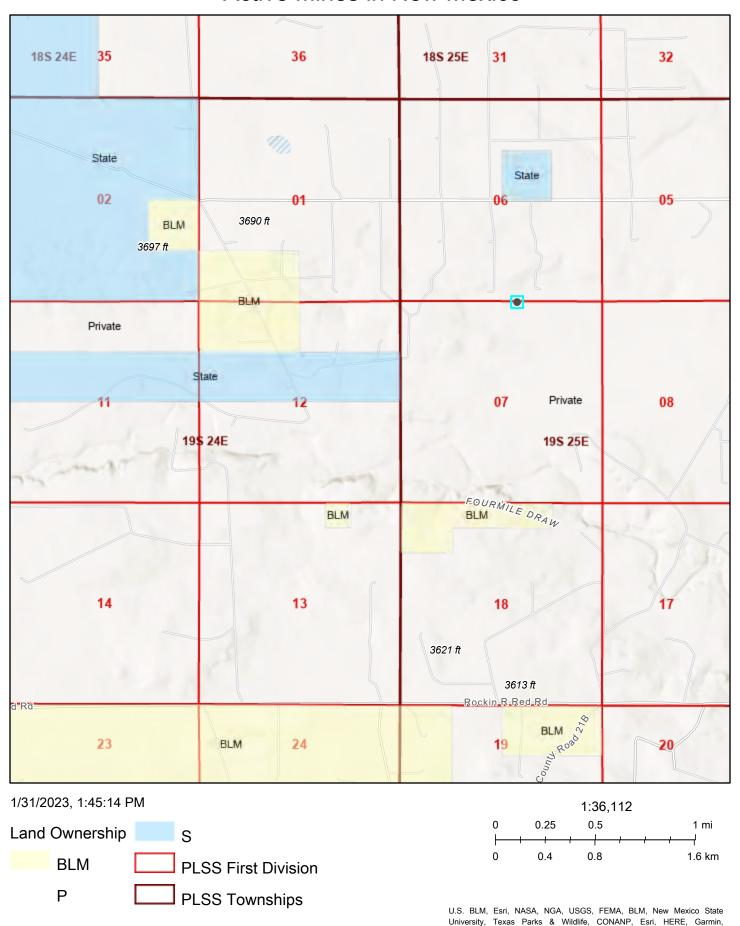
Lake

Riverine

This map is for general reference only. The US Fish and Wildlife Service is not responsible for the accuracy or currentness of the base data shown on this map. All wetlands related data should be used in accordance with the layer metadata found on the Wetlands Mapper web site.

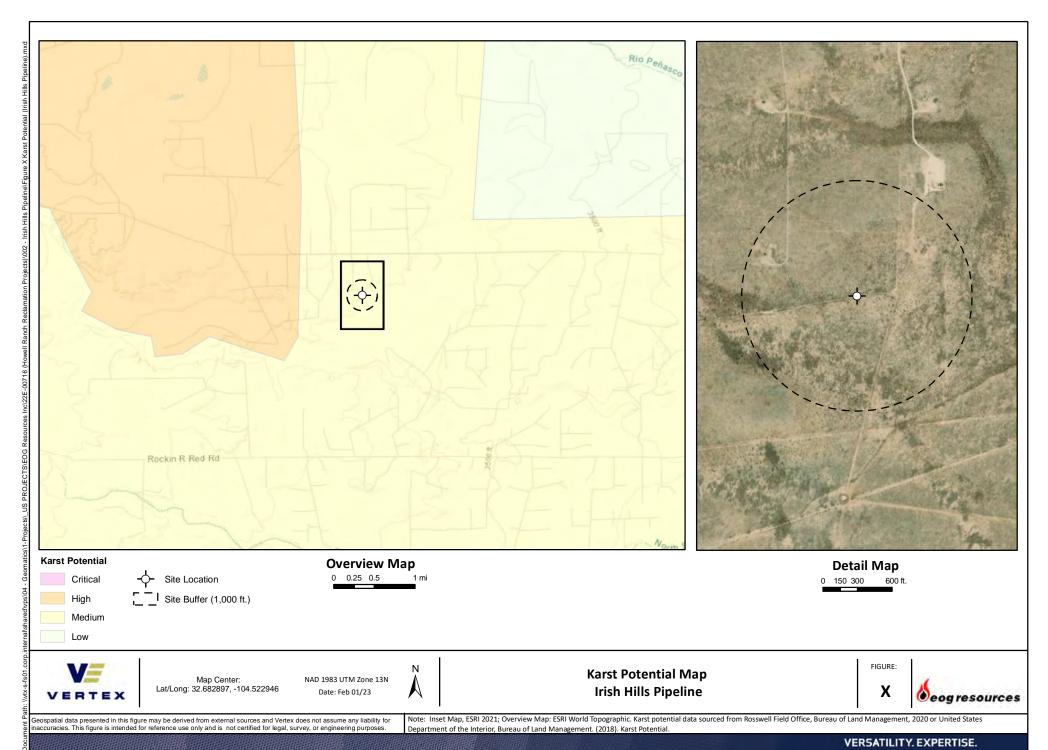
U.S. Fish and Wildlife Service, National Standards and Support Team, wetlands_team@fws.gov

Active Mines in New Mexico



SafeGraph, GeoTechnologies, Inc, METI/NASA, USGS, EPA, NPS, US

Census Bureau, USDA

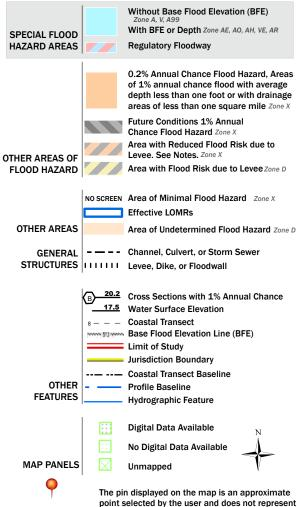


National Flood Hazard Layer FIRMette





SEE FIS REPORT FOR DETAILED LEGEND AND INDEX MAP FOR FIRM PANEL LAYOUT




This map complies with FEMA's standards for the use of digital flood maps if it is not void as described below. The basemap shown complies with FEMA's basemap accuracy standards

The flood hazard information is derived directly from the authoritative NFHL web services provided by FEMA. This map was exported on 3/14/2023 at 8:24 AM and does not reflect changes or amendments subsequent to this date and time. The NFHL and effective information may change or become superseded by new data over time.

an authoritative property location.

This map image is void if the one or more of the following map elements do not appear: basemap imagery, flood zone labels, legend, scale bar, map creation date, community identifiers, FIRM panel number, and FIRM effective date. Map images for unmapped and unmodernized areas cannot be used for regulatory purposes.





VRCS

Natural Resources Conservation Service A product of the National Cooperative Soil Survey, a joint effort of the United States Department of Agriculture and other Federal agencies, State agencies including the Agricultural Experiment Stations, and local participants

Custom Soil Resource Report for Eddy Area, New Mexico



Preface

Soil surveys contain information that affects land use planning in survey areas. They highlight soil limitations that affect various land uses and provide information about the properties of the soils in the survey areas. Soil surveys are designed for many different users, including farmers, ranchers, foresters, agronomists, urban planners, community officials, engineers, developers, builders, and home buyers. Also, conservationists, teachers, students, and specialists in recreation, waste disposal, and pollution control can use the surveys to help them understand, protect, or enhance the environment.

Various land use regulations of Federal, State, and local governments may impose special restrictions on land use or land treatment. Soil surveys identify soil properties that are used in making various land use or land treatment decisions. The information is intended to help the land users identify and reduce the effects of soil limitations on various land uses. The landowner or user is responsible for identifying and complying with existing laws and regulations.

Although soil survey information can be used for general farm, local, and wider area planning, onsite investigation is needed to supplement this information in some cases. Examples include soil quality assessments (http://www.nrcs.usda.gov/wps/portal/nrcs/main/soils/health/) and certain conservation and engineering applications. For more detailed information, contact your local USDA Service Center (https://offices.sc.egov.usda.gov/locator/app?agency=nrcs) or your NRCS State Soil Scientist (http://www.nrcs.usda.gov/wps/portal/nrcs/detail/soils/contactus/?cid=nrcs142p2 053951).

Great differences in soil properties can occur within short distances. Some soils are seasonally wet or subject to flooding. Some are too unstable to be used as a foundation for buildings or roads. Clayey or wet soils are poorly suited to use as septic tank absorption fields. A high water table makes a soil poorly suited to basements or underground installations.

The National Cooperative Soil Survey is a joint effort of the United States Department of Agriculture and other Federal agencies, State agencies including the Agricultural Experiment Stations, and local agencies. The Natural Resources Conservation Service (NRCS) has leadership for the Federal part of the National Cooperative Soil Survey.

Information about soils is updated periodically. Updated information is available through the NRCS Web Soil Survey, the site for official soil survey information.

The U.S. Department of Agriculture (USDA) prohibits discrimination in all its programs and activities on the basis of race, color, national origin, age, disability, and where applicable, sex, marital status, familial status, parental status, religion, sexual orientation, genetic information, political beliefs, reprisal, or because all or a part of an individual's income is derived from any public assistance program. (Not all prohibited bases apply to all programs.) Persons with disabilities who require

alternative means for communication of program information (Braille, large print, audiotape, etc.) should contact USDA's TARGET Center at (202) 720-2600 (voice and TDD). To file a complaint of discrimination, write to USDA, Director, Office of Civil Rights, 1400 Independence Avenue, S.W., Washington, D.C. 20250-9410 or call (800) 795-3272 (voice) or (202) 720-6382 (TDD). USDA is an equal opportunity provider and employer.

Contents

Preface	2
How Soil Surveys Are Made	
Soil Map	
Soil Map	
Legend	
Map Unit Legend	
Map Unit Descriptions	11
Eddy Area, New Mexico	13
RE—Reagan-Upton association, 0 to 9 percent slopes	13
UG—Upton gravelly loam, 0 to 9 percent slopes	15
References	17

How Soil Surveys Are Made

Soil surveys are made to provide information about the soils and miscellaneous areas in a specific area. They include a description of the soils and miscellaneous areas and their location on the landscape and tables that show soil properties and limitations affecting various uses. Soil scientists observed the steepness, length, and shape of the slopes; the general pattern of drainage; the kinds of crops and native plants; and the kinds of bedrock. They observed and described many soil profiles. A soil profile is the sequence of natural layers, or horizons, in a soil. The profile extends from the surface down into the unconsolidated material in which the soil formed or from the surface down to bedrock. The unconsolidated material is devoid of roots and other living organisms and has not been changed by other biological activity.

Currently, soils are mapped according to the boundaries of major land resource areas (MLRAs). MLRAs are geographically associated land resource units that share common characteristics related to physiography, geology, climate, water resources, soils, biological resources, and land uses (USDA, 2006). Soil survey areas typically consist of parts of one or more MLRA.

The soils and miscellaneous areas in a survey area occur in an orderly pattern that is related to the geology, landforms, relief, climate, and natural vegetation of the area. Each kind of soil and miscellaneous area is associated with a particular kind of landform or with a segment of the landform. By observing the soils and miscellaneous areas in the survey area and relating their position to specific segments of the landform, a soil scientist develops a concept, or model, of how they were formed. Thus, during mapping, this model enables the soil scientist to predict with a considerable degree of accuracy the kind of soil or miscellaneous area at a specific location on the landscape.

Commonly, individual soils on the landscape merge into one another as their characteristics gradually change. To construct an accurate soil map, however, soil scientists must determine the boundaries between the soils. They can observe only a limited number of soil profiles. Nevertheless, these observations, supplemented by an understanding of the soil-vegetation-landscape relationship, are sufficient to verify predictions of the kinds of soil in an area and to determine the boundaries.

Soil scientists recorded the characteristics of the soil profiles that they studied. They noted soil color, texture, size and shape of soil aggregates, kind and amount of rock fragments, distribution of plant roots, reaction, and other features that enable them to identify soils. After describing the soils in the survey area and determining their properties, the soil scientists assigned the soils to taxonomic classes (units). Taxonomic classes are concepts. Each taxonomic class has a set of soil characteristics with precisely defined limits. The classes are used as a basis for comparison to classify soils systematically. Soil taxonomy, the system of taxonomic classification used in the United States, is based mainly on the kind and character of soil properties and the arrangement of horizons within the profile. After the soil

scientists classified and named the soils in the survey area, they compared the individual soils with similar soils in the same taxonomic class in other areas so that they could confirm data and assemble additional data based on experience and research.

The objective of soil mapping is not to delineate pure map unit components; the objective is to separate the landscape into landforms or landform segments that have similar use and management requirements. Each map unit is defined by a unique combination of soil components and/or miscellaneous areas in predictable proportions. Some components may be highly contrasting to the other components of the map unit. The presence of minor components in a map unit in no way diminishes the usefulness or accuracy of the data. The delineation of such landforms and landform segments on the map provides sufficient information for the development of resource plans. If intensive use of small areas is planned, onsite investigation is needed to define and locate the soils and miscellaneous areas.

Soil scientists make many field observations in the process of producing a soil map. The frequency of observation is dependent upon several factors, including scale of mapping, intensity of mapping, design of map units, complexity of the landscape, and experience of the soil scientist. Observations are made to test and refine the soil-landscape model and predictions and to verify the classification of the soils at specific locations. Once the soil-landscape model is refined, a significantly smaller number of measurements of individual soil properties are made and recorded. These measurements may include field measurements, such as those for color, depth to bedrock, and texture, and laboratory measurements, such as those for content of sand, silt, clay, salt, and other components. Properties of each soil typically vary from one point to another across the landscape.

Observations for map unit components are aggregated to develop ranges of characteristics for the components. The aggregated values are presented. Direct measurements do not exist for every property presented for every map unit component. Values for some properties are estimated from combinations of other properties.

While a soil survey is in progress, samples of some of the soils in the area generally are collected for laboratory analyses and for engineering tests. Soil scientists interpret the data from these analyses and tests as well as the field-observed characteristics and the soil properties to determine the expected behavior of the soils under different uses. Interpretations for all of the soils are field tested through observation of the soils in different uses and under different levels of management. Some interpretations are modified to fit local conditions, and some new interpretations are developed to meet local needs. Data are assembled from other sources, such as research information, production records, and field experience of specialists. For example, data on crop yields under defined levels of management are assembled from farm records and from field or plot experiments on the same kinds of soil.

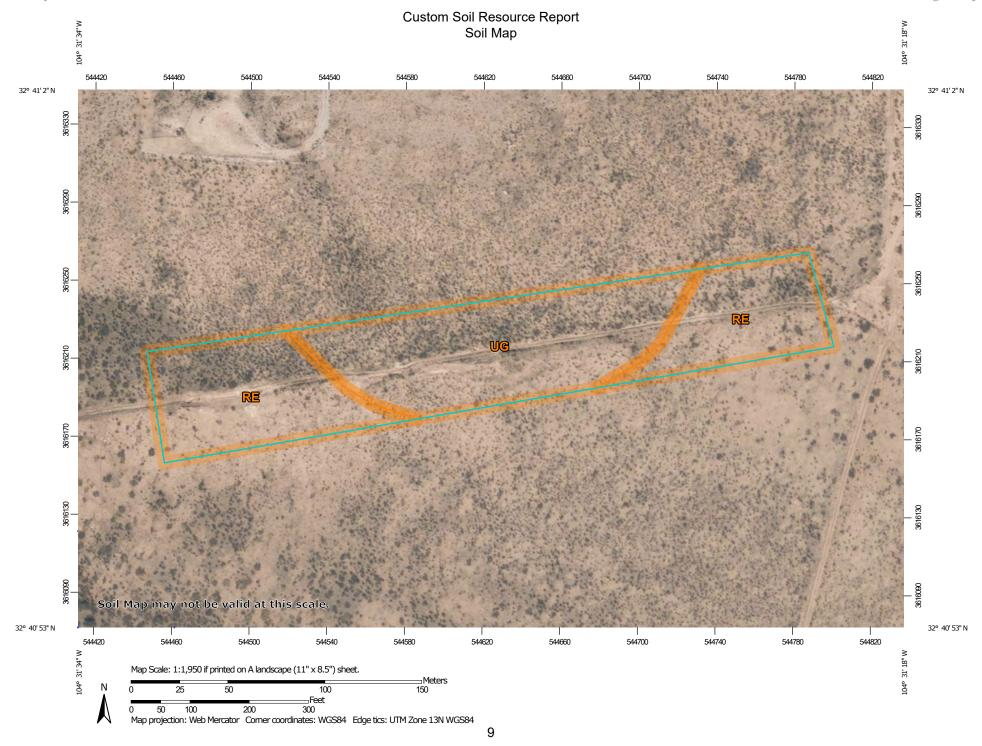
Predictions about soil behavior are based not only on soil properties but also on such variables as climate and biological activity. Soil conditions are predictable over long periods of time, but they are not predictable from year to year. For example, soil scientists can predict with a fairly high degree of accuracy that a given soil will have a high water table within certain depths in most years, but they cannot predict that a high water table will always be at a specific level in the soil on a specific date.

After soil scientists located and identified the significant natural bodies of soil in the survey area, they drew the boundaries of these bodies on aerial photographs and

identified each as a specific map unit. Aerial photographs show trees, buildings, fields, roads, and rivers, all of which help in locating boundaries accurately.

Soil Map

The soil map section includes the soil map for the defined area of interest, a list of soil map units on the map and extent of each map unit, and cartographic symbols displayed on the map. Also presented are various metadata about data used to produce the map, and a description of each soil map unit.



MAP LEGEND

å

Ŷ

Δ

Water Features

Transportation

00

Background

Spoil Area

Stony Spot

Wet Spot

Other

Rails

US Routes

Major Roads

Local Roads

Very Stony Spot

Special Line Features

Streams and Canals

Interstate Highways

Aerial Photography

Area of Interest (AOI)

Area of Interest (AOI)

Soils

Soil Map Unit Polygons

Soil Map Unit Lines

Soil Map Unit Points

Special Point Features

ဖ

Blowout



Borrow Pit



Clay Spot



Closed Depression

Gravel Pit



Gravelly Spot



Landfill



Lava Flow Marsh or swamp



Mine or Quarry



Miscellaneous Water



Perennial Water



Rock Outcrop



Saline Spot

Sandy Spot

Severely Eroded Spot

Sinkhole

Sodic Spot

Slide or Slip

MAP INFORMATION

The soil surveys that comprise your AOI were mapped at 1:20.000.

Warning: Soil Map may not be valid at this scale.

Enlargement of maps beyond the scale of mapping can cause misunderstanding of the detail of mapping and accuracy of soil line placement. The maps do not show the small areas of contrasting soils that could have been shown at a more detailed scale.

Please rely on the bar scale on each map sheet for map measurements.

Source of Map: Natural Resources Conservation Service

Web Soil Survey URL:

Coordinate System: Web Mercator (EPSG:3857)

Maps from the Web Soil Survey are based on the Web Mercator projection, which preserves direction and shape but distorts distance and area. A projection that preserves area, such as the Albers equal-area conic projection, should be used if more accurate calculations of distance or area are required.

This product is generated from the USDA-NRCS certified data as of the version date(s) listed below.

Soil Survey Area: Eddy Area, New Mexico Survey Area Data: Version 18, Sep 8, 2022

Soil map units are labeled (as space allows) for map scales 1:50.000 or larger.

Date(s) aerial images were photographed: Feb 27, 2020—Feb 28. 2020

The orthophoto or other base map on which the soil lines were compiled and digitized probably differs from the background imagery displayed on these maps. As a result, some minor shifting of map unit boundaries may be evident.

Map Unit Legend

Map Unit Symbol Map Unit Name		Map Unit Symbol Map Unit Name Acres in AOI	
RE	Reagan-Upton association, 0 to 9 percent slopes	2.4	51.4%
UG Upton gravelly loam, 0 to 9 percent slopes		2.2	48.6%
Totals for Area of Interest		4.6	100.0%

Map Unit Descriptions

The map units delineated on the detailed soil maps in a soil survey represent the soils or miscellaneous areas in the survey area. The map unit descriptions, along with the maps, can be used to determine the composition and properties of a unit.

A map unit delineation on a soil map represents an area dominated by one or more major kinds of soil or miscellaneous areas. A map unit is identified and named according to the taxonomic classification of the dominant soils. Within a taxonomic class there are precisely defined limits for the properties of the soils. On the landscape, however, the soils are natural phenomena, and they have the characteristic variability of all natural phenomena. Thus, the range of some observed properties may extend beyond the limits defined for a taxonomic class. Areas of soils of a single taxonomic class rarely, if ever, can be mapped without including areas of other taxonomic classes. Consequently, every map unit is made up of the soils or miscellaneous areas for which it is named and some minor components that belong to taxonomic classes other than those of the major soils.

Most minor soils have properties similar to those of the dominant soil or soils in the map unit, and thus they do not affect use and management. These are called noncontrasting, or similar, components. They may or may not be mentioned in a particular map unit description. Other minor components, however, have properties and behavioral characteristics divergent enough to affect use or to require different management. These are called contrasting, or dissimilar, components. They generally are in small areas and could not be mapped separately because of the scale used. Some small areas of strongly contrasting soils or miscellaneous areas are identified by a special symbol on the maps. If included in the database for a given area, the contrasting minor components are identified in the map unit descriptions along with some characteristics of each. A few areas of minor components may not have been observed, and consequently they are not mentioned in the descriptions, especially where the pattern was so complex that it was impractical to make enough observations to identify all the soils and miscellaneous areas on the landscape.

The presence of minor components in a map unit in no way diminishes the usefulness or accuracy of the data. The objective of mapping is not to delineate pure taxonomic classes but rather to separate the landscape into landforms or landform segments that have similar use and management requirements. The delineation of such segments on the map provides sufficient information for the development of resource plans. If intensive use of small areas is planned, however,

onsite investigation is needed to define and locate the soils and miscellaneous areas.

An identifying symbol precedes the map unit name in the map unit descriptions. Each description includes general facts about the unit and gives important soil properties and qualities.

Soils that have profiles that are almost alike make up a *soil series*. Except for differences in texture of the surface layer, all the soils of a series have major horizons that are similar in composition, thickness, and arrangement.

Soils of one series can differ in texture of the surface layer, slope, stoniness, salinity, degree of erosion, and other characteristics that affect their use. On the basis of such differences, a soil series is divided into *soil phases*. Most of the areas shown on the detailed soil maps are phases of soil series. The name of a soil phase commonly indicates a feature that affects use or management. For example, Alpha silt loam, 0 to 2 percent slopes, is a phase of the Alpha series.

Some map units are made up of two or more major soils or miscellaneous areas. These map units are complexes, associations, or undifferentiated groups.

A *complex* consists of two or more soils or miscellaneous areas in such an intricate pattern or in such small areas that they cannot be shown separately on the maps. The pattern and proportion of the soils or miscellaneous areas are somewhat similar in all areas. Alpha-Beta complex, 0 to 6 percent slopes, is an example.

An association is made up of two or more geographically associated soils or miscellaneous areas that are shown as one unit on the maps. Because of present or anticipated uses of the map units in the survey area, it was not considered practical or necessary to map the soils or miscellaneous areas separately. The pattern and relative proportion of the soils or miscellaneous areas are somewhat similar. Alpha-Beta association, 0 to 2 percent slopes, is an example.

An *undifferentiated group* is made up of two or more soils or miscellaneous areas that could be mapped individually but are mapped as one unit because similar interpretations can be made for use and management. The pattern and proportion of the soils or miscellaneous areas in a mapped area are not uniform. An area can be made up of only one of the major soils or miscellaneous areas, or it can be made up of all of them. Alpha and Beta soils, 0 to 2 percent slopes, is an example.

Some surveys include *miscellaneous areas*. Such areas have little or no soil material and support little or no vegetation. Rock outcrop is an example.

Eddy Area, New Mexico

RE—Reagan-Upton association, 0 to 9 percent slopes

Map Unit Setting

National map unit symbol: 1w5d Elevation: 1,100 to 5,400 feet

Mean annual precipitation: 6 to 14 inches

Mean annual air temperature: 60 to 64 degrees F

Frost-free period: 180 to 240 days

Farmland classification: Farmland of statewide importance

Map Unit Composition

Reagan and similar soils: 70 percent Upton and similar soils: 25 percent Minor components: 5 percent

Estimates are based on observations, descriptions, and transects of the mapunit.

Description of Reagan

Setting

Landform: Fan remnants, alluvial fans Landform position (three-dimensional): Rise

Down-slope shape: Convex, linear

Across-slope shape: Linear

Parent material: Alluvium and/or eolian deposits

Typical profile

H1 - 0 to 8 inches: loam H2 - 8 to 60 inches: loam

Properties and qualities

Slope: 0 to 3 percent

Depth to restrictive feature: More than 80 inches

Drainage class: Well drained

Runoff class: Low

Capacity of the most limiting layer to transmit water (Ksat): Moderately high to high

(0.60 to 2.00 in/hr)

Depth to water table: More than 80 inches

Frequency of flooding: None Frequency of ponding: None

Calcium carbonate, maximum content: 40 percent

Maximum salinity: Very slightly saline to moderately saline (2.0 to 8.0 mmhos/cm)

Sodium adsorption ratio, maximum: 1.0

Available water supply, 0 to 60 inches: Moderate (about 8.2 inches)

Interpretive groups

Land capability classification (irrigated): 2e Land capability classification (nonirrigated): 6e

Hydrologic Soil Group: B

Ecological site: R042CY153NM - Loamy

Hydric soil rating: No

Description of Upton

Setting

Landform: Ridges, fans

Landform position (three-dimensional): Side slope, rise

Down-slope shape: Convex Across-slope shape: Convex

Parent material: Residuum weathered from limestone

Typical profile

H1 - 0 to 9 inches: gravelly loam H2 - 9 to 13 inches: gravelly loam H3 - 13 to 21 inches: cemented

H4 - 21 to 60 inches: very gravelly loam

Properties and qualities

Slope: 0 to 9 percent

Depth to restrictive feature: 7 to 20 inches to petrocalcic

Drainage class: Well drained

Runoff class: High

Capacity of the most limiting layer to transmit water (Ksat): Low to moderately high

(0.01 to 0.60 in/hr)

Depth to water table: More than 80 inches

Frequency of flooding: None Frequency of ponding: None

Calcium carbonate, maximum content: 75 percent

Maximum salinity: Nonsaline to very slightly saline (0.0 to 2.0 mmhos/cm)

Sodium adsorption ratio, maximum: 1.0

Available water supply, 0 to 60 inches: Very low (about 1.4 inches)

Interpretive groups

Land capability classification (irrigated): None specified

Land capability classification (nonirrigated): 7s

Hydrologic Soil Group: D

Ecological site: R042CY159NM - Shallow Loamy

Hydric soil rating: No

Minor Components

Atoka

Percent of map unit: 3 percent

Ecological site: R070BC007NM - Loamy

Hydric soil rating: No

Pima

Percent of map unit: 2 percent

Ecological site: R070BC017NM - Bottomland

Hydric soil rating: No

UG—Upton gravelly loam, 0 to 9 percent slopes

Map Unit Setting

National map unit symbol: 1w64 Elevation: 1,100 to 4,400 feet

Mean annual precipitation: 7 to 15 inches

Mean annual air temperature: 60 to 70 degrees F

Frost-free period: 200 to 240 days

Farmland classification: Not prime farmland

Map Unit Composition

Upton and similar soils: 96 percent Minor components: 4 percent

Estimates are based on observations, descriptions, and transects of the mapunit.

Description of Upton

Setting

Landform: Ridges, fans

Landform position (three-dimensional): Side slope, rise

Down-slope shape: Convex Across-slope shape: Convex

Parent material: Residuum weathered from limestone

Typical profile

H1 - 0 to 9 inches: gravelly loam H2 - 9 to 13 inches: gravelly loam H3 - 13 to 21 inches: cemented

H4 - 21 to 60 inches: very gravelly loam

Properties and qualities

Slope: 0 to 9 percent

Depth to restrictive feature: 7 to 20 inches to petrocalcic

Drainage class: Well drained

Runoff class: High

Capacity of the most limiting layer to transmit water (Ksat): Low to moderately high

(0.01 to 0.60 in/hr)

Depth to water table: More than 80 inches

Frequency of flooding: None Frequency of ponding: None

Calcium carbonate, maximum content: 75 percent

Maximum salinity: Nonsaline to very slightly saline (0.0 to 2.0 mmhos/cm)

Sodium adsorption ratio, maximum: 1.0

Available water supply, 0 to 60 inches: Very low (about 1.4 inches)

Interpretive groups

Land capability classification (irrigated): None specified

Land capability classification (nonirrigated): 7s

Hydrologic Soil Group: D

Ecological site: R070BC025NM - Shallow

Hydric soil rating: No

Minor Components

Reagan

Percent of map unit: 1 percent

Ecological site: R070BC007NM - Loamy

Hydric soil rating: No

Atoka

Percent of map unit: 1 percent

Ecological site: R070BC007NM - Loamy

Hydric soil rating: No

Atoka

Percent of map unit: 1 percent

Ecological site: R070BC007NM - Loamy

Hydric soil rating: No

Upton

Percent of map unit: 1 percent

Ecological site: R070BC025NM - Shallow

Hydric soil rating: No

References

American Association of State Highway and Transportation Officials (AASHTO). 2004. Standard specifications for transportation materials and methods of sampling and testing. 24th edition.

American Society for Testing and Materials (ASTM). 2005. Standard classification of soils for engineering purposes. ASTM Standard D2487-00.

Cowardin, L.M., V. Carter, F.C. Golet, and E.T. LaRoe. 1979. Classification of wetlands and deep-water habitats of the United States. U.S. Fish and Wildlife Service FWS/OBS-79/31.

Federal Register. July 13, 1994. Changes in hydric soils of the United States.

Federal Register. September 18, 2002. Hydric soils of the United States.

Hurt, G.W., and L.M. Vasilas, editors. Version 6.0, 2006. Field indicators of hydric soils in the United States.

National Research Council. 1995. Wetlands: Characteristics and boundaries.

Soil Survey Division Staff. 1993. Soil survey manual. Soil Conservation Service. U.S. Department of Agriculture Handbook 18. http://www.nrcs.usda.gov/wps/portal/nrcs/detail/national/soils/?cid=nrcs142p2 054262

Soil Survey Staff. 1999. Soil taxonomy: A basic system of soil classification for making and interpreting soil surveys. 2nd edition. Natural Resources Conservation Service, U.S. Department of Agriculture Handbook 436. http://www.nrcs.usda.gov/wps/portal/nrcs/detail/national/soils/?cid=nrcs142p2 053577

Soil Survey Staff. 2010. Keys to soil taxonomy. 11th edition. U.S. Department of Agriculture, Natural Resources Conservation Service. http://www.nrcs.usda.gov/wps/portal/nrcs/detail/national/soils/?cid=nrcs142p2 053580

Tiner, R.W., Jr. 1985. Wetlands of Delaware. U.S. Fish and Wildlife Service and Delaware Department of Natural Resources and Environmental Control, Wetlands Section.

United States Army Corps of Engineers, Environmental Laboratory. 1987. Corps of Engineers wetlands delineation manual. Waterways Experiment Station Technical Report Y-87-1.

United States Department of Agriculture, Natural Resources Conservation Service. National forestry manual. http://www.nrcs.usda.gov/wps/portal/nrcs/detail/soils/home/?cid=nrcs142p2 053374

United States Department of Agriculture, Natural Resources Conservation Service. National range and pasture handbook. http://www.nrcs.usda.gov/wps/portal/nrcs/detail/national/landuse/rangepasture/?cid=stelprdb1043084

United States Department of Agriculture, Natural Resources Conservation Service. National soil survey handbook, title 430-VI. http://www.nrcs.usda.gov/wps/portal/nrcs/detail/soils/scientists/?cid=nrcs142p2_054242

United States Department of Agriculture, Natural Resources Conservation Service. 2006. Land resource regions and major land resource areas of the United States, the Caribbean, and the Pacific Basin. U.S. Department of Agriculture Handbook 296. http://www.nrcs.usda.gov/wps/portal/nrcs/detail/national/soils/?cid=nrcs142p2_053624

United States Department of Agriculture, Soil Conservation Service. 1961. Land capability classification. U.S. Department of Agriculture Handbook 210. http://www.nrcs.usda.gov/Internet/FSE_DOCUMENTS/nrcs142p2_052290.pdf



Ecological site R070BC025NM Shallow

Accessed: 01/31/2023

General information

Provisional. A provisional ecological site description has undergone quality control and quality assurance review. It contains a working state and transition model and enough information to identify the ecological site.

Figure 1. Mapped extent

Areas shown in blue indicate the maximum mapped extent of this ecological site. Other ecological sites likely occur within the highlighted areas. It is also possible for this ecological site to occur outside of highlighted areas if detailed soil survey has not been completed or recently updated.

Table 1. Dominant plant species

Tree	Not specified
Shrub	Not specified
Herbaceous	Not specified

Physiographic features

This site occurs on knolls, ridges, hillslopes alluvial fans and escarpments. Slopes range fro 0 to 25 percent and average about 7 percent. Direction of slope varies and is usually not significant. Elevations range from 2,842 to 4,500 feet.

Table 2. Representative physiographic features

Landforms	(1) Hill(2) Ridge(3) Fan piedmont
Flooding frequency	None
Ponding frequency	None
Elevation	2,842–4,500 ft
Slope	0–25%
Aspect	Aspect is not a significant factor

Climatic features

The average annual precipitation ranges from 8 to 13 inches. Variations of 5 inches, more or less, are common. Over 80 percent of the precipitation falls from April through October. Most of the summer precipitation comes in the form of high intensity – short duration thunderstorms.

Temperatures are characterized by distinct seasonal changes and large annual and diurnal temperature changes. The average annual temperature is 61 degrees with extremes of 25 degrees below zero in the winter to 112 degrees in the summer.

The average frost-free season is 180 to 220 days. The last killing frost is late March or early April, and the first killing frost is in late October or early November.

Temperature and rainfall both favor warm season perennial plant growth. In years of abundant spring moisture, annual forbs and cool season grasses can make up an important component of this site. Because of the shallow soil depth, the vegetation on this site can take advantage of moisture almost anytime it falls. Strong winds that blow from the west and southwest blow from January through June, which accelerates soil drying at a critical time for cool season plant growth.

Climate data was obtained from http://www.wrcc.sage.dri.edu/summary/climsmnm.html web site using 50% probability for freeze-free and frost-free seasons using 28.5 degrees F and 32.5 degrees F respectively.

Table 3. Representative climatic features

Frost-free period (average)	220 days
Freeze-free period (average)	240 days
Precipitation total (average)	13 in

Influencing water features

This site is not influenced from water from wetlands or streams.

Soil features

The soils of this site are shallow to very shallow. Soils are derived from mixed calcareous eolian deposits derived from sedimentary rock. Surface layers are very cobbly loam, very gravelly loam, gravelly loam, cobbly loam, gravelly fine sandy loam or gravelly sandy loam.

There is an indurated caliche layer or limestone bedrock that occurs within 20 inches and averages less than 10 inches. Limestone or caliche layer may be the restrictive layer.

Minimum and maximum values listed below represent the characteristic soils for this site.

Characteristic soils:

Lozier

Potter

Tencee

Upton

Ector

Kimbrough

Table 4. Representative soil features

Surface texture	(1) Gravelly loam(2) Extremely gravelly loam(3) Extremely cobbly loam
Family particle size	(1) Loamy
Drainage class	Well drained
Permeability class	Very slow to moderately slow
Soil depth	4–20 in
Surface fragment cover <=3"	15–40%
Available water capacity (0-40in)	1 in
Calcium carbonate equivalent (0-40in)	15–60%

Electrical conductivity (0-40in)	0–2 mmhos/cm
Sodium adsorption ratio (0-40in)	0–1
Soil reaction (1:1 water) (0-40in)	7.4–8.4
Subsurface fragment volume <=3" (Depth not specified)	13–42%
Subsurface fragment volume >3" (Depth not specified)	0–1%

Ecological dynamics

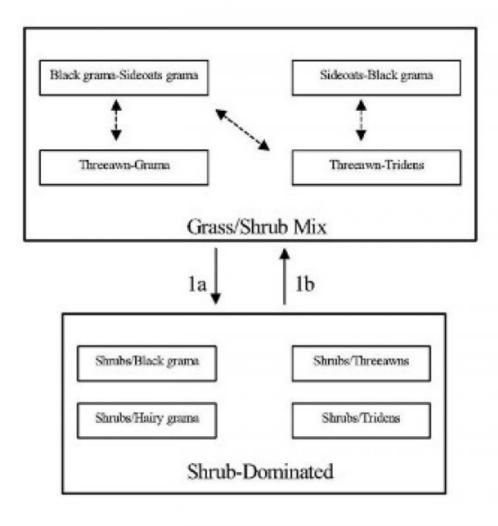
Overview:

The Shallow site is associated with and Limestone Hills, Loamy, and Shallow Sandy sites. When associated with Limestone Hills, the Shallow site occurs on the summits, foot slopes and toeslopes of hills. Loamy sites often occur as areas between low elongated hills with rounded crests (Shallow site). When the Shallow Sandy site and Shallow site occur in association, the Shallow Sandy soils occupy the tops of low ridges and the Shallow site soils occur on the steeper sideslopes of the ridge. The historic plant community of the Shallow site has the aspect of a grassland/shrub mix, dominated by grasses, but with shrubs common throughout the site. Black grama is the dominant grass species; creosotebush, mesquite, and catclaw mimosa are common shrubs. Overgrazing and or extended drought can reduce grass cover, effect a change in grass species dominance, and may result in a shrubdominated state. 1

State and transition model

Plant Communities and Transitional Pathways (diagram)

MLRA-42, SD-3, Shallow



1a. Extended drought, overgrazing, no fire

1b. Brush control, Prescribed grazing

State 1 Grass/Shrub Mix

Community 1.1 Grass/Shrub Mix

Grassland/Shrub Mix: The historic plant community is dominated by black grama with sideoats grama as the sub-dominant. Blue grama, hairy grama, bush muhly, and sand dropseed also occur in significant amounts. Sideoats grama can occur as the dominant grass with black grama as sub-dominant on the western side of the Land Resource Unit SD-3. This may be due to higher average elevation on the west side. Retrogression within this state due to extended drought or overgrazing will cause a decrease in species such as black grama, sideoats grama, blue grama, and bush muhly. Threeawns may become the dominant grass species due to a decline in more palatable grasses or because of its ability to quickly recover following drought. Continued loss of grass cover and associated increase in amount of bare ground may result in a shrub-dominated state. Decreased fire frequencies may also be

an important component in the cause of this transition. Diagnosis: Grass cover is fairly uniform, however, surface gravel, cobble, and bare ground make up a large percent of total ground cover, and grass production during unfavorable years may only average 150-175 pounds per acre. Shrubs are common with canopy cover averaging five to ten percent. Evidence of erosion such as rills and gullies are rare, but may occur on slopes greater than eight percent.

Table 5. Annual production by plant type

Plant Type	Low (Lb/Acre)	Representative Value (Lb/Acre)	
Grass/Grasslike	168	352	536
Shrub/Vine	63	131	200
Forb	20	42	64
Total	251	525	800

Table 6. Ground cover

Tree foliar cover	0%
Shrub/vine/liana foliar cover	5-10%
Grass/grasslike foliar cover	10-15%
Forb foliar cover	0%
Non-vascular plants	0%
Biological crusts	0%
Litter	5-8%
Surface fragments >0.25" and <=3"	0%
Surface fragments >3"	0%
Bedrock	0%
Water	0%
Bare ground	40-60%

Figure 5. Plant community growth curve (percent production by month). NM2825, R042XC025NM Shallow HCPC. R042XC025NM Shallow HCPC Warm Season Plant Community.

Jan	Feb	Mar	Apr	May	Jun	Jul	Aug	Sep	Oct	Nov	Dec
0	0	3	5	10	10	25	30	12	5	0	0

State 2 Shrub-Dominated

Community 2.1 Shrub-Dominated

Shrub-Dominated: This state is characterized by an increase in shrubs and a decrease in grass cover relative to grassland/shrub mix. As grass cover decreases shrubs increase, especially creosotebush, catclaw mimosa, whitethorn acacia, and mesquite. Each of these shrub species may become dominant in localized areas or across the site, depending on the spatial variability in soil characteristics and landscape position. Black grama, threeawns, hairy grama, or hairy tridens may be the dominant grass species. Fluffgrass, burrograss and broom snakeweed increase in representation. The Shallow site is resistant to state change, due to the natural rock armor of the soil and a shallow impermeable layer. The amount of rock fragments on the soil surface assist in retarding erosion. On Shallow sites with low slope, the shallow depth to either a petrocalcic layer or limestone bedrock helps to keep water perched and available to shallow rooted grasses for extended periods. 2 Diagnosis: Shrubs are the dominant species, especially creosotebush, catclaw mimosa, whitethorn acacia, or mesquite. Grass cover is variable ranging

from patchy with large connected bare areas present to sparse with only a limited amount in shrub inter-spaces. Transition to Shrub-Dominated (1a) Overgrazing and or extended periods of drought, and suppression of natural fire regimes are thought to cause this transition. As grass cover is lost, soil fertility and available soil moisture decline, due to the reduction of organic matter and decreased infiltration.3 Shrubs have the ability to extract nutrients and water from a greater area of soil than grasses and are better able to utilize limited water. Competition by shrubs for water and nutrients limits grass recruitment and establishment. Fire historically may have played a part in suppressing shrub expansion; fire suppression may therefore facilitate shrub expansion. Key indicators of approach to transition: *Decrease or change in composition or distribution of grass cover. *Increase in size and frequency of bare patches. *Increase in amount of shrub seedlings. Transition back to Grassland/Shrub Mix (1b) Brush control is necessary to re-establish grasses. Prescribed grazing will help to ensure proper forage utilization and sustain grass cover. Once the transition is reversed and grass cover is re-established, periodic use of prescribed fire may assist in maintaining the Grassland/Shrub state.

Additional community tables

Table 7. Community 1.1 plant community composition

Group	Common Name	Symbol	Scientific Name	Annual Production (Lb/Acre)	Foliar Cover (%)
Grass	/Grasslike	•		1	
1				105–158	
	black grama	BOER4	Bouteloua eriopoda	105–158	_
2		•		79–105	
	sideoats grama	BOCU	Bouteloua curtipendula	79–105	_
3				79–105	
	blue grama	BOGR2	Bouteloua gracilis	79–105	_
	hairy grama	BOHI2	Bouteloua hirsuta	79–105	_
4				26–53	
	bush muhly	MUPO2	Muhlenbergia porteri	26–53	_
5				16–26	
	cane bluestem	BOBA3	Bothriochloa barbinodis	16–26	_
6		•		26–53	
	sand dropseed	SPCR	Sporobolus cryptandrus	26–53	_
7				16–26	
	hairy woollygrass	ERPI5	Erioneuron pilosum	16–26	_
8				5–16	
	ear muhly	MUAR	Muhlenbergia arenacea	5–16	_
9		•		5–16	
	New Mexico feathergrass	HENE5	Hesperostipa neomexicana	5–16	_
10		•		5–16	
	low woollygrass	DAPU7	Dasyochloa pulchella	5–16	_
11		•		16–26	
	Grass, perennial	2GP	Grass, perennial	16–26	_
Forb		•		•	•
12				11–26	
	stemless four-nerve daisy	TEACE	Tetraneuris acaulis var. epunctata	11–26	_
13		•		5–16	
	woolly groundsel	PACA15	Packera cana	5–16	_

14				01-C	
	globemallow	SPHAE	Sphaeralcea	5–16	-
15				5–16	
	bladderpod	LESQU	Lesquerella	5–16	_
16				5–16	
	cassia	CASSI	Cassia	5–16	_
17				11–26	
	Forb (herbaceous, not grass nor grass-like)	2FORB	Forb (herbaceous, not grass nor grass-like)	11–26	-
Shru	ıb/Vine	. .	•		
18				5–16	
	littleleaf sumac	RHMI3	Rhus microphylla	5–16	_
19		•		5–16	
	creosote bush	LATR2	Larrea tridentata	5–16	_
20		<u> </u>		5–16	
	littleleaf ratany	KRER	Krameria erecta	5–16	_
21				5–16	
	javelina bush	COER5	Condalia ericoides	5–16	_
22		1		5–16	
	American tarwort	FLCE	Flourensia cernua	5–16	_
23		1		5–16	
	crown of thorns	KOSP	Koeberlinia spinosa	5–16	_
24		I.		11–26	
	honey mesquite	PRGL2	Prosopis glandulosa	11–26	_
	honey mesquite	PRGL2	Prosopis glandulosa	11–26	_
25		I.		5–16	
	catclaw mimosa	MIACB	Mimosa aculeaticarpa var. biuncifera	5–16	_
26		•		5–16	
	pricklypear	OPUNT	Opuntia	5–16	_
27		!	•	11–26	
	mariola	PAIN2	Parthenium incanum	11–26	_
	mariola	PAIN2	Parthenium incanum	11–26	_
28			•	5–16	
	broom snakeweed	GUSA2	Gutierrezia sarothrae	5–16	_
29		1	<u> </u>	16–26	
	Shrub (>.5m)	2SHRUB	Shrub (>.5m)	16–26	_

Animal community

This site provides habitats which support a resident animal community that is characterized by desert cottontail, spotted ground squirrel, Merriam's kangaroo rat, cactus mouse, white-throated woodrat, gray fox, spotted skunk, roadrunner, Swainson's hawk, white-necked raven, cactus wren, pyrrhuloxia, lark sparrow, mourning dove, scaled quail, leopard lizard, round-tailed horned lizard, prairie rattlesnake, marbled whiptail, and greater earless lizard. Where associated with limestone hills, mule deer utilize this site.

Where large woody shrubs occur, most resident birds and scissor-tailed flycatcher, morning dove, lark sparrow and

Swainson's hawk nest.

Hydrological functions

The runoff curve numbers are determined by field investigations using hydraulic cover conditions and hydrologic soil groups.

Hydrologic Interpretations
Soil Series Hydrologic Group
Lozier D
Potter C
Tencee D
Upton C
Kimbrough D
Upton D
Ector D

Recreational uses

This site offers recreation potential for hiking, horseback riding, rock hunting, nature photography and bird hunting and birding. During years of abundant spring moisture, a colorful array of wild flowers is displayed during May and June. A few summer and fall flowers also occur.

Wood products

This site has no potential for wood production.

Other products

This site is suited for grazing by all kinds and classes of livestock during all seasons of the year. Missmanagement will cause a decrease in black grama, sideoats grama, and blue grama, bush muhly and New Mexico feathergrass. A corresponding increase in bare ground will occur. There will also be an increase in muhlys, fluffgrass, creosotebush, javalinabush, catclaw, and mesquite. This site will respond best to a system of management that rotates the season of use.

Other information

Guide to Suggested Initial Stocking Rate Acres per Animal Unit Month Similarity Index------ Ac/AUM 100 - 76------ 3.7 - 4.5 75 - 51------ 4.3 - 5.5 50 - 26------ 5.3 - 10.0 25 - 0------ 10.1 +

Inventory data references

Data collection for this site was done in conjunction with the progressive soil surveys within the Southern Desertic Basins, Plains and Mountains, Major Land Resource Areas of New Mexico (SD-3). This site has been mapped and correlated with soils in the following soil surveys. Eddy County, Lea County, and Chaves County.

Other references

Literature Cited:

1. Humphrey, R.R. 1974. Fire in the deserts and desert grassland of North America. In: Kozlowski, T. T.; Ahlgren, C. E., eds. Fire and ecosystems. New York: Academic Press: 365-400.

- 2. Hennessy, J.T., R.P. Gibbens, J.M. Tromble, and M. Cardenas. 1983. Water properties of caliche. J. Range Manage. 36: 723-726.
- 3. U.S. Department of Agriculture, Natural Resources Conservation Service. 2001. Soil Quality Information Sheets. Rangeland Soil Quality—Infiltration, Organic Matter, Rangeland Sheets 5,6. [Online]. Available: http://www.statlab.iastate.edu/survey/SQI/range.html

Contributors

David Trujillo Don Sylvester

Rangeland health reference sheet

Interpreting Indicators of Rangeland Health is a qualitative assessment protocol used to determine ecosystem condition based on benchmark characteristics described in the Reference Sheet. A suite of 17 (or more) indicators are typically considered in an assessment. The ecological site(s) representative of an assessment location must be known prior to applying the protocol and must be verified based on soils and climate. Current plant community cannot be used to identify the ecological site.

Author(s)/participant(s)	
Contact for lead author	
Date	
Approved by	
Approval date	
Composition (Indicators 10 and 12) based on	Annual Production

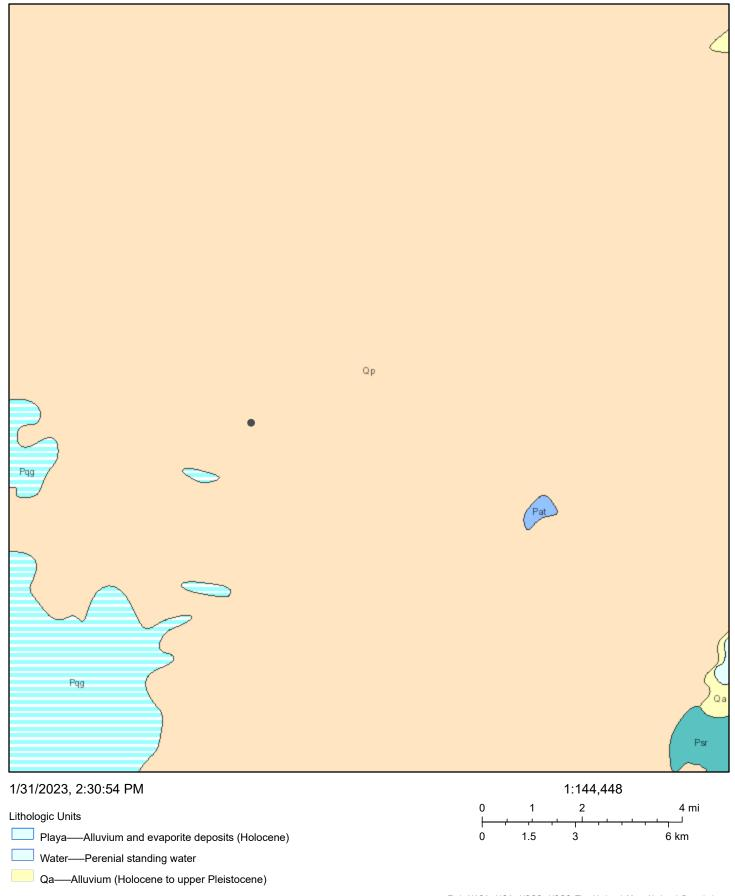
Indicators

1.	Number and extent of rills:
2.	Presence of water flow patterns:
3.	Number and height of erosional pedestals or terracettes:
4.	Bare ground from Ecological Site Description or other studies (rock, litter, lichen, moss, plant canopy are not bare ground):
5.	Number of gullies and erosion associated with gullies:
6.	Extent of wind scoured, blowouts and/or depositional areas:

7. Amount of litter movement (describe size and distance expected to travel):

8.	Soil surface (top few mm) resistance to erosion (stability values are averages - most sites will show a range of values):
9.	Soil surface structure and SOM content (include type of structure and A-horizon color and thickness):
10.	Effect of community phase composition (relative proportion of different functional groups) and spatial distribution on infiltration and runoff:
11.	Presence and thickness of compaction layer (usually none; describe soil profile features which may be mistaken for compaction on this site):
12.	Functional/Structural Groups (list in order of descending dominance by above-ground annual-production or live foliar cover using symbols: >>, >, = to indicate much greater than, greater than, and equal to):
	Dominant:
	Sub-dominant:
	Other:
	Additional:
13.	Amount of plant mortality and decadence (include which functional groups are expected to show mortality or decadence):
14.	Average percent litter cover (%) and depth (in):
15.	Expected annual annual-production (this is TOTAL above-ground annual-production, not just forage annual-production):
16.	Potential invasive (including noxious) species (native and non-native). List species which BOTH characterize degraded states and have the potential to become a dominant or co-dominant species on the ecological site if their future establishment and growth is not actively controlled by management interventions. Species that become dominant for only one to several years (e.g., short-term response to drought or wildfire) are not invasive plants. Note that unlike other indicators, we are describing what is NOT expected in the reference state for the ecological site:
17.	Perennial plant reproductive capability:

ArcGIS Web Map



Esri, NASA, NGA, USGS, USGS The National Map: National Boundaries Dataset, 3DEP Elevation Program, Geographic Names Information System, National Hydrography Dataset, National Land Cover Database, National Structures Dataset, and National Transportation Dataset; USGS Global Ecosystems; U.S. Census Bureau TIGER/Line data; USFS Road Data;

ATTACHMENT 5



Client: Inspection Date: 3/27/2023 EOG Resources Inc. 4/12/2023 5:03 PM Site Location Name: Irish Hills - Area 2 Report Run Date: Chase Settle Client Contact Name: API#: 575-703-6537 Client Contact Phone #: Unique Project ID Project Owner: Project Reference # Project Manager:

Summary of Times				
Arrived at Site	3/27/2023 8:30 AM			
Departed Site	3/27/2023 3:00 PM			

Field Notes

14:51 Arrived on site and filled out safety paperwork.

14:51 Continued excavation.

8:37 Collected samples and field screened them.

Next Steps & Recommendations

1



Site Photos



Excavation



Viewing Direction: North

Excavation



Excavation



Daily Site Visit Signature

Inspector: Hunter Klein

Signature:



Inspection Date: 4/3/2023 Client: EOG Resources Inc. 4/3/2023 8:08 PM Site Location Name: Irish Hills - Area 2 Report Run Date: Chase Settle Client Contact Name: API#: 575-703-6537 Client Contact Phone #: Unique Project ID Project Owner: Project Reference # Project Manager: **Summary of Times** Arrived at Site 4/3/2023 11:02 AM 4/3/2023 11:30 AM **Departed Site**

Field Notes

11:02 On site to take final photos of the excavation

Next Steps & Recommendations

1 Include DFR in closure report



Site Photos



Final excavation



Viewing Direction: Southeast



Final excavation



Final excavation



Daily Site Visit Signature

Inspector: Chance Dixon

Signature:

ATTACHMENT 6

From: <u>Tina Huerta</u>

To: ocd.enviro@emnrd.nm.gov; Alan & Cheryl ; Austin Weyant
Cc: Andrea Felix; Katie Jamison; Michael Yemm; Terrence Gant
Subject: Irish Hills Pipeline - Area 2 (nAPP2307639252) Sampling Notification

Date: March 23, 2023 8:19:49 AM

Attachments: <u>image001.png</u>

Good morning,

EOG Resources, Inc. respectfully submits notification of sampling to be conducted at the below location.

Irish Hills Pipeline – Area 2 D-7-19S-25E Eddy County, NM nAPP2307639252

Sampling will begin at 8:30 a.m. on Monday, March 27, 2023, and continue through Saturday, April 1, 2023.

Sorry, this is late.

Thank you,

Tina Hverta Regulatory Specialist Direct: 575.748.4168 Cell: 575.703.3121

Email: tina_huerta@eogresources.com



Artesia Division

From: <u>Tina Huerta</u>

To: ocd.enviro@emnrd.nm.gov; Alan & Cheryl ; Austin Weyant
Cc: Andrea Felix; Katie Jamison; Michael Yemm; Terrence Gant
Subject: Irish Hills Pipeline - Area 2 (nAPP2307639252) Sampling Notification

Date: March 30, 2023 8:02:49 AM

Attachments: <u>image001.png</u>

Good morning,

EOG Resources, Inc. respectfully submits notification of sampling to be conducted at the below location.

Irish Hills Pipeline – Area 2 D-7-19S-25E Eddy County, NM nAPP2307639252

Sampling will begin at 8:30 a.m. on Monday, April 3, 2023, and continue through Saturday, April 8, 2023.

Thank you,

Tina Hverta Regulatory Specialist Direct: 575.748.4168 Cell: 575.703.3121

Email: tina huerta@eogresources.com



Artesia Division

ATTACHMENT 7



Hall Environmental Analysis Laboratory 4901 Hawkins NE Albuquerque, NM 87109 TEL: 505-345-3975 FAX: 505-345-4107 Website: www.hallenvironmental.com

August 18, 2022

Monica Peppin Vertex Resources Services, Inc. 3101 Boyd Drive Carlsbad, NM 88220 TEL: (505) 506-0040

FAX

RE: Irish Hills Pipeline OrderNo.: 2208417

Dear Monica Peppin:

Hall Environmental Analysis Laboratory received 29 sample(s) on 8/6/2022 for the analyses presented in the following report.

These were analyzed according to EPA procedures or equivalent. To access our accredited tests please go to www.hallenvironmental.com or the state specific web sites. In order to properly interpret your results, it is imperative that you review this report in its entirety. See the sample checklist and/or the Chain of Custody for information regarding the sample receipt temperature and preservation. Data qualifiers or a narrative will be provided if the sample analysis or analytical quality control parameters require a flag. When necessary, data qualifiers are provided on both the sample analysis report and the QC summary report, both sections should be reviewed. All samples are reported, as received, unless otherwise indicated. Lab measurement of analytes considered field parameters that require analysis within 15 minutes of sampling such as pH and residual chlorine are qualified as being analyzed outside of the recommended holding time.

Please don't hesitate to contact HEAL for any additional information or clarifications.

ADHS Cert #AZ0682 -- NMED-DWB Cert #NM9425 -- NMED-Micro Cert #NM0901

Sincerely,

Andy Freeman

Laboratory Manager

Indes

4901 Hawkins NE

Albuquerque, NM 87109

Date Reported: 8/18/2022

Hall Environmental Analysis Laboratory, Inc.

CLIENT: Vertex Resources Services, Inc.

Client Sample ID: BH22-01 2'

Project: Irish Hills Pipeline
 Collection Date: 8/2/2022 2:20:00 PM

 Lab ID: 2208417-001
 Matrix: SOIL
 Received Date: 8/6/2022 10:30:00 AM

Analyses	Result	RL Qu	al Units	DF	Date Analyzed
EPA METHOD 8015M/D: DIESEL RANGE O	RGANICS				Analyst: SB
Diesel Range Organics (DRO)	ND	14	mg/Kg	1	8/9/2022 8:59:44 PM
Motor Oil Range Organics (MRO)	ND	48	mg/Kg	1	8/9/2022 8:59:44 PM
Surr: DNOP	40.6	21-129	%Rec	1	8/9/2022 8:59:44 PM
EPA METHOD 8015D: GASOLINE RANGE					Analyst: BRM
Gasoline Range Organics (GRO)	ND	5.0	mg/Kg	1	8/10/2022 6:11:39 PM
Surr: BFB	109	37.7-212	%Rec	1	8/10/2022 6:11:39 PM
EPA METHOD 8021B: VOLATILES					Analyst: BRM
Benzene	ND	0.025	mg/Kg	1	8/10/2022 6:11:39 PM
Toluene	ND	0.050	mg/Kg	1	8/10/2022 6:11:39 PM
Ethylbenzene	ND	0.050	mg/Kg	1	8/10/2022 6:11:39 PM
Xylenes, Total	ND	0.099	mg/Kg	1	8/10/2022 6:11:39 PM
Surr: 4-Bromofluorobenzene	103	70-130	%Rec	1	8/10/2022 6:11:39 PM
EPA METHOD 300.0: ANIONS					Analyst: JMT
Chloride	63	60	mg/Kg	20	8/12/2022 2:31:11 PM

Refer to the QC Summary report and sample login checklist for flagged QC data and preservation information.

Qualifiers:

- Value exceeds Maximum Contaminant Level.
- D Sample Diluted Due to Matrix
- H Holding times for preparation or analysis exceeded
- ND Not Detected at the Reporting Limit
- PQL Practical Quanitative Limit
- S % Recovery outside of range due to dilution or matrix interference
- B Analyte detected in the associated Method Blank
- E Estimated value
- J Analyte detected below quantitation limits
- P Sample pH Not In Range
- RL Reporting Limit

Page 1 of 37

Date Reported: 8/18/2022

Hall Environmental Analysis Laboratory, Inc.

CLIENT: Vertex Resources Services, Inc.

Client Sample ID: BH22-01 4'

 Project:
 Irish Hills Pipeline
 Collection Date: 8/2/2022 2:25:00 PM

 Lab ID:
 2208417-002
 Matrix: SOIL
 Received Date: 8/6/2022 10:30:00 AM

Analyses	Result	RL Qu	al Units	DF	Date Analyzed
EPA METHOD 8015M/D: DIESEL RANGE OR	GANICS				Analyst: SB
Diesel Range Organics (DRO)	ND	15	mg/Kg	1	8/9/2022 9:24:01 PM
Motor Oil Range Organics (MRO)	ND	49	mg/Kg	1	8/9/2022 9:24:01 PM
Surr: DNOP	45.5	21-129	%Rec	1	8/9/2022 9:24:01 PM
EPA METHOD 8015D: GASOLINE RANGE					Analyst: BRM
Gasoline Range Organics (GRO)	ND	4.9	mg/Kg	1	8/10/2022 6:35:21 PM
Surr: BFB	110	37.7-212	%Rec	1	8/10/2022 6:35:21 PM
EPA METHOD 8021B: VOLATILES					Analyst: BRM
Benzene	ND	0.024	mg/Kg	1	8/10/2022 6:35:21 PM
Toluene	ND	0.049	mg/Kg	1	8/10/2022 6:35:21 PM
Ethylbenzene	ND	0.049	mg/Kg	1	8/10/2022 6:35:21 PM
Xylenes, Total	ND	0.097	mg/Kg	1	8/10/2022 6:35:21 PM
Surr: 4-Bromofluorobenzene	103	70-130	%Rec	1	8/10/2022 6:35:21 PM
EPA METHOD 300.0: ANIONS					Analyst: JMT
Chloride	1100	60	mg/Kg	20	8/12/2022 2:43:36 PM

Refer to the QC Summary report and sample login checklist for flagged QC data and preservation information.

Qualifiers:

- Value exceeds Maximum Contaminant Level.
- D Sample Diluted Due to Matrix
- H Holding times for preparation or analysis exceeded
- ND Not Detected at the Reporting Limit
- PQL Practical Quanitative Limit
- S % Recovery outside of range due to dilution or matrix interference
- B Analyte detected in the associated Method Blank
- E Estimated value
- J Analyte detected below quantitation limits
- P Sample pH Not In Range
- RL Reporting Limit

Page 2 of 37

Date Reported: 8/18/2022

Hall Environmental Analysis Laboratory, Inc.

CLIENT: Vertex Resources Services, Inc.

Client Sample ID: BH22-03 2'

Project: Irish Hills Pipeline
 Collection Date: 8/2/2022 12:05:00 PM

 Lab ID: 2208417-003
 Matrix: SOIL
 Received Date: 8/6/2022 10:30:00 AM

Analyses	Result	RL Qu	al Units	DF	Date Analyzed
EPA METHOD 8015M/D: DIESEL RANGE ORG	ANICS				Analyst: SB
Diesel Range Organics (DRO)	ND	14	mg/Kg	1	8/9/2022 9:48:34 PM
Motor Oil Range Organics (MRO)	ND	47	mg/Kg	1	8/9/2022 9:48:34 PM
Surr: DNOP	42.1	21-129	%Rec	1	8/9/2022 9:48:34 PM
EPA METHOD 8015D: GASOLINE RANGE					Analyst: BRM
Gasoline Range Organics (GRO)	ND	5.0	mg/Kg	1	8/10/2022 6:59:02 PM
Surr: BFB	109	37.7-212	%Rec	1	8/10/2022 6:59:02 PM
EPA METHOD 8021B: VOLATILES					Analyst: BRM
Benzene	ND	0.025	mg/Kg	1	8/10/2022 6:59:02 PM
Toluene	ND	0.050	mg/Kg	1	8/10/2022 6:59:02 PM
Ethylbenzene	ND	0.050	mg/Kg	1	8/10/2022 6:59:02 PM
Xylenes, Total	ND	0.099	mg/Kg	1	8/10/2022 6:59:02 PM
Surr: 4-Bromofluorobenzene	102	70-130	%Rec	1	8/10/2022 6:59:02 PM
EPA METHOD 300.0: ANIONS					Analyst: JMT
Chloride	ND	59	mg/Kg	20	8/12/2022 2:56:01 PM

Refer to the QC Summary report and sample login checklist for flagged QC data and preservation information.

Qualifiers:

- Value exceeds Maximum Contaminant Level.
- D Sample Diluted Due to Matrix
- H Holding times for preparation or analysis exceeded
- ND Not Detected at the Reporting Limit
- PQL Practical Quanitative Limit
- S % Recovery outside of range due to dilution or matrix interference
- B Analyte detected in the associated Method Blank
- E Estimated value
- J Analyte detected below quantitation limits
- P Sample pH Not In Range
- RL Reporting Limit

Page 3 of 37

Date Reported: 8/18/2022

Hall Environmental Analysis Laboratory, Inc.

CLIENT: Vertex Resources Services, Inc. Client Sample ID: BH22-03 4'

Project: Irish Hills Pipeline Collection Date: 8/2/2022 12:05:00 PM 2208417-004 Lab ID: Matrix: SOIL Received Date: 8/6/2022 10:30:00 AM

Analyses	Result	RL Qu	al Units	DF	Date Analyzed
EPA METHOD 8015M/D: DIESEL RANGE ORG	ANICS				Analyst: SB
Diesel Range Organics (DRO)	ND	14	mg/Kg	1	8/16/2022 3:15:03 PM
Motor Oil Range Organics (MRO)	ND	48	mg/Kg	1	8/16/2022 3:15:03 PM
Surr: DNOP	96.0	21-129	%Rec	1	8/16/2022 3:15:03 PM
EPA METHOD 8015D: GASOLINE RANGE					Analyst: BRM
Gasoline Range Organics (GRO)	ND	4.9	mg/Kg	1	8/10/2022 7:22:44 PM
Surr: BFB	110	37.7-212	%Rec	1	8/10/2022 7:22:44 PM
EPA METHOD 8021B: VOLATILES					Analyst: BRM
Benzene	ND	0.024	mg/Kg	1	8/10/2022 7:22:44 PM
Toluene	ND	0.049	mg/Kg	1	8/10/2022 7:22:44 PM
Ethylbenzene	ND	0.049	mg/Kg	1	8/10/2022 7:22:44 PM
Xylenes, Total	ND	0.098	mg/Kg	1	8/10/2022 7:22:44 PM
Surr: 4-Bromofluorobenzene	103	70-130	%Rec	1	8/10/2022 7:22:44 PM
EPA METHOD 300.0: ANIONS					Analyst: JMT
Chloride	930	60	mg/Kg	20	8/12/2022 3:08:25 PM

Refer to the QC Summary report and sample login checklist for flagged QC data and preservation information.

Qualifiers:

Value exceeds Maximum Contaminant Level.

D Sample Diluted Due to Matrix

Н Holding times for preparation or analysis exceeded

ND Not Detected at the Reporting Limit

Practical Quanitative Limit

% Recovery outside of range due to dilution or matrix interference

Analyte detected in the associated Method Blank

Е Estimated value

J Analyte detected below quantitation limits

Sample pH Not In Range

Page 4 of 37 RL Reporting Limit

Date Reported: 8/18/2022

Hall Environmental Analysis Laboratory, Inc.

CLIENT: Vertex Resources Services, Inc.

Client Sample ID: BH22-02 2'

Project: Irish Hills Pipeline
 Collection Date: 8/3/2022 10:30:00 AM

 Lab ID: 2208417-005
 Matrix: SOIL
 Received Date: 8/6/2022 10:30:00 AM

Analyses	Result	RL Qu	al Units	DF	Date Analyzed
EPA METHOD 8015M/D: DIESEL RANGE OR	GANICS				Analyst: DGH
Diesel Range Organics (DRO)	ND	15	mg/Kg	1	8/11/2022 12:28:47 AM
Motor Oil Range Organics (MRO)	ND	50	mg/Kg	1	8/11/2022 12:28:47 AM
Surr: DNOP	79.1	21-129	%Rec	1	8/11/2022 12:28:47 AM
EPA METHOD 8015D: GASOLINE RANGE					Analyst: BRM
Gasoline Range Organics (GRO)	ND	4.9	mg/Kg	1	8/10/2022 5:37:00 PM
Surr: BFB	89.6	37.7-212	%Rec	1	8/10/2022 5:37:00 PM
EPA METHOD 8021B: VOLATILES					Analyst: BRM
Benzene	ND	0.025	mg/Kg	1	8/10/2022 5:37:00 PM
Toluene	ND	0.049	mg/Kg	1	8/10/2022 5:37:00 PM
Ethylbenzene	ND	0.049	mg/Kg	1	8/10/2022 5:37:00 PM
Xylenes, Total	ND	0.099	mg/Kg	1	8/10/2022 5:37:00 PM
Surr: 4-Bromofluorobenzene	80.6	70-130	%Rec	1	8/10/2022 5:37:00 PM
EPA METHOD 300.0: ANIONS					Analyst: JMT
Chloride	240	60	mg/Kg	20	8/12/2022 3:20:49 PM

Refer to the QC Summary report and sample login checklist for flagged QC data and preservation information.

Qualifiers:

- Value exceeds Maximum Contaminant Level.
- D Sample Diluted Due to Matrix
- H Holding times for preparation or analysis exceeded
- ND Not Detected at the Reporting Limit
- PQL Practical Quanitative Limit
- S % Recovery outside of range due to dilution or matrix interference
- B Analyte detected in the associated Method Blank
- E Estimated value
- J Analyte detected below quantitation limits
- P Sample pH Not In Range
- RL Reporting Limit

Page 5 of 37

Date Reported: 8/18/2022

Hall Environmental Analysis Laboratory, Inc.

CLIENT: Vertex Resources Services, Inc.

Client Sample ID: BH22-02 4'

Project: Irish Hills Pipeline
 Collection Date: 8/3/2022 10:35:00 AM

 Lab ID: 2208417-006
 Matrix: SOIL
 Received Date: 8/6/2022 10:30:00 AM

Analyses	Result	RL Qu	al Units	DF	Date Analyzed
EPA METHOD 8015M/D: DIESEL RANGE ORG	ANICS				Analyst: DGH
Diesel Range Organics (DRO)	ND	15	mg/Kg	1	8/11/2022 1:15:53 AM
Motor Oil Range Organics (MRO)	ND	49	mg/Kg	1	8/11/2022 1:15:53 AM
Surr: DNOP	85.1	21-129	%Rec	1	8/11/2022 1:15:53 AM
EPA METHOD 8015D: GASOLINE RANGE					Analyst: BRM
Gasoline Range Organics (GRO)	ND	4.7	mg/Kg	1	8/10/2022 6:37:00 PM
Surr: BFB	86.5	37.7-212	%Rec	1	8/10/2022 6:37:00 PM
EPA METHOD 8021B: VOLATILES					Analyst: BRM
Benzene	ND	0.024	mg/Kg	1	8/10/2022 6:37:00 PM
Toluene	ND	0.047	mg/Kg	1	8/10/2022 6:37:00 PM
Ethylbenzene	ND	0.047	mg/Kg	1	8/10/2022 6:37:00 PM
Xylenes, Total	ND	0.095	mg/Kg	1	8/10/2022 6:37:00 PM
Surr: 4-Bromofluorobenzene	76.7	70-130	%Rec	1	8/10/2022 6:37:00 PM
EPA METHOD 300.0: ANIONS					Analyst: JMT
Chloride	760	60	mg/Kg	20	8/12/2022 3:33:13 PM

Refer to the QC Summary report and sample login checklist for flagged QC data and preservation information.

Qualifiers:

- Value exceeds Maximum Contaminant Level.
- D Sample Diluted Due to Matrix
- H Holding times for preparation or analysis exceeded
- ND Not Detected at the Reporting Limit
- PQL Practical Quanitative Limit
- S % Recovery outside of range due to dilution or matrix interference
- B Analyte detected in the associated Method Blank
- E Estimated value
- J Analyte detected below quantitation limits
- P Sample pH Not In Range
- RL Reporting Limit

Page 6 of 37

Date Reported: 8/18/2022

Hall Environmental Analysis Laboratory, Inc.

CLIENT: Vertex Resources Services, Inc. Client Sample ID: BH22-04 2'

Project: Irish Hills Pipeline
 Collection Date: 8/3/2022 8:25:00 AM

 Lab ID: 2208417-007
 Matrix: SOIL
 Received Date: 8/6/2022 10:30:00 AM

Analyses	Result	RL Qu	al Units	DF	Date Analyzed
EPA METHOD 8015M/D: DIESEL RANGE ORG	ANICS				Analyst: DGH
Diesel Range Organics (DRO)	ND	14	mg/Kg	1	8/11/2022 1:31:32 AM
Motor Oil Range Organics (MRO)	ND	47	mg/Kg	1	8/11/2022 1:31:32 AM
Surr: DNOP	74.9	21-129	%Rec	1	8/11/2022 1:31:32 AM
EPA METHOD 8015D: GASOLINE RANGE					Analyst: BRM
Gasoline Range Organics (GRO)	ND	4.9	mg/Kg	1	8/10/2022 7:36:00 PM
Surr: BFB	89.5	37.7-212	%Rec	1	8/10/2022 7:36:00 PM
EPA METHOD 8021B: VOLATILES					Analyst: BRM
Benzene	ND	0.025	mg/Kg	1	8/10/2022 7:36:00 PM
Toluene	ND	0.049	mg/Kg	1	8/10/2022 7:36:00 PM
Ethylbenzene	ND	0.049	mg/Kg	1	8/10/2022 7:36:00 PM
Xylenes, Total	ND	0.099	mg/Kg	1	8/10/2022 7:36:00 PM
Surr: 4-Bromofluorobenzene	81.1	70-130	%Rec	1	8/10/2022 7:36:00 PM
EPA METHOD 300.0: ANIONS					Analyst: JMT
Chloride	ND	60	mg/Kg	20	8/12/2022 4:35:15 PM

Refer to the QC Summary report and sample login checklist for flagged QC data and preservation information.

Qualifiers:

- Value exceeds Maximum Contaminant Level.
- D Sample Diluted Due to Matrix
- H Holding times for preparation or analysis exceeded
- ND Not Detected at the Reporting Limit
- PQL Practical Quanitative Limit
- S % Recovery outside of range due to dilution or matrix interference
- B Analyte detected in the associated Method Blank
- E Estimated value
- J Analyte detected below quantitation limits
- P Sample pH Not In Range
- RL Reporting Limit

Page 7 of 37

Date Reported: 8/18/2022

Hall Environmental Analysis Laboratory, Inc.

CLIENT: Vertex Resources Services, Inc.

Client Sample ID: BH22-04 4'

Project: Irish Hills Pipeline
 Collection Date: 8/3/2022 8:30:00 AM

 Lab ID: 2208417-008
 Matrix: SOIL
 Received Date: 8/6/2022 10:30:00 AM

Analyses	Result	RL Qu	al Units	DF	Date Analyzed
EPA METHOD 8015M/D: DIESEL RANGE ORG	ANICS				Analyst: DGH
Diesel Range Organics (DRO)	ND	15	mg/Kg	1	8/11/2022 1:47:15 AM
Motor Oil Range Organics (MRO)	ND	50	mg/Kg	1	8/11/2022 1:47:15 AM
Surr: DNOP	79.8	21-129	%Rec	1	8/11/2022 1:47:15 AM
EPA METHOD 8015D: GASOLINE RANGE					Analyst: BRM
Gasoline Range Organics (GRO)	ND	5.0	mg/Kg	1	8/10/2022 7:56:00 PM
Surr: BFB	93.7	37.7-212	%Rec	1	8/10/2022 7:56:00 PM
EPA METHOD 8021B: VOLATILES					Analyst: BRM
Benzene	ND	0.025	mg/Kg	1	8/10/2022 7:56:00 PM
Toluene	ND	0.050	mg/Kg	1	8/10/2022 7:56:00 PM
Ethylbenzene	ND	0.050	mg/Kg	1	8/10/2022 7:56:00 PM
Xylenes, Total	ND	0.099	mg/Kg	1	8/10/2022 7:56:00 PM
Surr: 4-Bromofluorobenzene	83.4	70-130	%Rec	1	8/10/2022 7:56:00 PM
EPA METHOD 300.0: ANIONS					Analyst: JMT
Chloride	ND	60	mg/Kg	20	8/12/2022 5:12:28 PM

Refer to the QC Summary report and sample login checklist for flagged QC data and preservation information.

Qualifiers:

- Value exceeds Maximum Contaminant Level.
- D Sample Diluted Due to Matrix
- H Holding times for preparation or analysis exceeded
- ND Not Detected at the Reporting Limit
- PQL Practical Quanitative Limit
- S % Recovery outside of range due to dilution or matrix interference
- B Analyte detected in the associated Method Blank
- E Estimated value
- J Analyte detected below quantitation limits
- P Sample pH Not In Range
- RL Reporting Limit

Page 8 of 37

Hall Environmental Analysis Laboratory, Inc.

WO#: **2208417** *18-Aug-22*

Client: Vertex Resources Services, Inc.

Project: Irish Hills Pipeline

Sample ID: MB-69458 SampType: mblk TestCode: EPA Method 300.0: Anions

Client ID: PBS Batch ID: 69458 RunNo: 90258

Prep Date: 8/12/2022 Analysis Date: 8/12/2022 SeqNo: 3219131 Units: mg/Kg

Analyte Result PQL SPK value SPK Ref Val %REC LowLimit HighLimit %RPD RPDLimit Qual

Chloride ND 1.5

Sample ID: LCS-69458 SampType: Ics TestCode: EPA Method 300.0: Anions

Client ID: LCSS Batch ID: 69458 RunNo: 90258

Prep Date: 8/12/2022 Analysis Date: 8/12/2022 SeqNo: 3219132 Units: mq/Kq

Analyte Result PQL SPK value SPK Ref Val %REC LowLimit HighLimit %RPD RPDLimit Qual

Chloride 14 1.5 15.00 0 94.3 90 110

Sample ID: MB-69462 SampType: mblk TestCode: EPA Method 300.0: Anions

Client ID: PBS Batch ID: 69462 RunNo: 90258

Prep Date: **8/12/2022** Analysis Date: **8/12/2022** SeqNo: **3219133** Units: **mg/Kg**

Analyte Result PQL SPK value SPK Ref Val %REC LowLimit HighLimit %RPD RPDLimit Qual

Chloride ND 1.5

Sample ID: LCS-69462 SampType: Ics TestCode: EPA Method 300.0: Anions

Client ID: LCSS Batch ID: 69462 RunNo: 90258

Prep Date: 8/12/2022 Analysis Date: 8/12/2022 SeqNo: 3219134 Units: mg/Kg

Analyte Result PQL SPK value SPK Ref Val %REC LowLimit HighLimit %RPD RPDLimit Qual

Chloride 14 1.5 15.00 0 95.3 90 110

Sample ID: MB-69461 SampType: mblk TestCode: EPA Method 300.0: Anions

Client ID: **PBS** Batch ID: **69461** RunNo: **90236**

Prep Date: 8/12/2022 Analysis Date: 8/12/2022 SeqNo: 3219286 Units: mg/Kg

Analyte Result PQL SPK value SPK Ref Val %REC LowLimit HighLimit %RPD RPDLimit Qual

Chloride ND 1.5

Sample ID: LCS-69461 SampType: Ics TestCode: EPA Method 300.0: Anions

Client ID: LCSS Batch ID: 69461 RunNo: 90236

Prep Date: 8/12/2022 Analysis Date: 8/12/2022 SeqNo: 3219287 Units: mg/Kg

Analyte Result PQL SPK value SPK Ref Val %REC LowLimit HighLimit %RPD RPDLimit Qual

Chloride 15 1.5 15.00 0 97.3 90 110

Qualifiers:

* Value exceeds Maximum Contaminant Level

D Sample Diluted Due to Matrix

H Holding times for preparation or analysis exceeded

ND Not Detected at the Reporting Limit

PQL Practical Quanitative Limit

S % Recovery outside of range due to dilution or matrix interference

B Analyte detected in the associated Method Blank

E Estimated value

J Analyte detected below quantitation limits

P Sample pH Not In Range

RL Reporting Limit

Page 30 of 37

Hall Environmental Analysis Laboratory, Inc.

WO#: **2208417** *18-Aug-22*

Client: Vertex Resources Services, Inc.

Project: Irish Hills Pipeline

Sample ID: LCS-69340	SampTyp	oe: LC	S	Tes	tCode: El	PA Method	8015M/D: Die	esel Range	e Organics	
Client ID: LCSS	Batch II	D: 69	340	F	lunNo: 9	0104				
Prep Date: 8/8/2022	Analysis Dat	te: 8/	9/2022	S	SeqNo: 3	212922	Units: mg/k	ίg		
Analyte	Result	PQL	SPK value	SPK Ref Val	%REC	LowLimit	HighLimit	%RPD	RPDLimit	Qual
Diesel Range Organics (DRO)	45	15	50.00	0	89.3	64.4	127			
Surr: DNOP	4.6		5.000		91.3	21	129			
Sample ID: LCS-69347	SampTyp	pe: LC	s	Tes	tCode: El	PA Method	8015M/D: Die	esel Range	e Organics	<u>'</u>
Client ID: LCSS	Batch II	D: 69 :	347	F	lunNo: 9	0104				
Prep Date: 8/9/2022	Analysis Dat	te: 8/	9/2022	S	SeqNo: 3	212923	Units: mg/k	ίg		
Analyte	Result	PQL	SPK value	SPK Ref Val	%REC	LowLimit	HighLimit	%RPD	RPDLimit	Qual
Diesel Range Organics (DRO)	45	15	50.00	0	90.5	64.4	127			
Surr: DNOP	4.5		5.000		89.6	21	129			
Sample ID: MB-69340	SampTyp	oe: ME	BLK	Tes	tCode: El	PA Method	8015M/D: Die	esel Range	e Organics	
Client ID: PBS	Batch II	D: 69 :	340	F	tunNo: 9	0104				
Prep Date: 8/8/2022	Analysis Dat	te: 8/	9/2022	S	SeqNo: 3	212924	Units: mg/k	(g		
Analyte	Result	PQL	001/	SPK Ref Val	%REC	LowLimit	HighLimit	%RPD	RPDLimit	Qual

Diesel Range Organics (DRO)	ND	15			
Motor Oil Range Organics (MRO)	ND	50			
Surr: DNOP	9.8	10.00	98.4	21	129
Sample ID: MB-69347	SampType	: MBLK	TestCode: EPA Met	thod 801	15M/D: Diesel Range Organics
Sample ID: MB-69347 Client ID: PBS	SampType Batch ID		TestCode: EPA Met RunNo: 90104	thod 801	15M/D: Diesel Range Organics

Analyte	Result	PQL	SPK value	SPK Ref Val	%REC	LowLimit	HighLimit
Diesel Range Organics (DRO)	ND	15					
Motor Oil Range Organics (MRO)	ND	50					
Surr: DNOP	9.7		10.00		96.8	21	129

Sample ID: MB-69345	SampType: MBLK	TestCode: EPA Method	8015M/D: Diesel Range Organics
Client ID: PBS	Batch ID: 69345	RunNo: 90146	
Prep Date: 8/9/2022	Analysis Date: 8/10/2022	SeqNo: 3216107	Units: mg/Kg
Analyte	Result PQL SPK value	SPK Ref Val %REC LowLimit	HighLimit %RPD RPDLimit Qual
D: 10 0 1 (DD0)			

Analyte	Result	PQL	SPK value	SPK Ref Val	%REC	LowLimit	HighLimit	%RPD	RPDLimit	Qual	
Diesel Range Organics (DRO)	ND	15									
Motor Oil Range Organics (MRO)	ND	50									
Surr: DNOP	8.4		10.00		83.6	21	129				

Qualifiers:

- Value exceeds Maximum Contaminant Level.
- D Sample Diluted Due to Matrix
- H Holding times for preparation or analysis exceeded
- ND Not Detected at the Reporting Limit
- PQL Practical Quanitative Limit
- S % Recovery outside of range due to dilution or matrix interference
- B Analyte detected in the associated Method Blank
- E Estimated value
- J Analyte detected below quantitation limits
- P Sample pH Not In Range
- RL Reporting Limit

Page 31 of 37

%RPD

RPDLimit

Qual

Hall Environmental Analysis Laboratory, Inc.

WO#: **2208417**

18-Aug-22

Client: Vertex Resources Services, Inc.

Project: Irish Hills Pipeline

Sample ID: LCS-69345 SampType: LCS TestCode: EPA Method 8015M/D: Diesel Range Organics Client ID: LCSS Batch ID: 69345 RunNo: 90146 Prep Date: 8/9/2022 Analysis Date: 8/11/2022 SeqNo: 3216108 Units: mg/Kg SPK value SPK Ref Val %REC HighLimit %RPD Analyte Result PQL LowLimit **RPDLimit** Qual Diesel Range Organics (DRO) 15 0 64.4 82 50.00 163 127 S Surr: DNOP 5.7 5.000 113 21 129

Sample ID: 2208417-005AMS SampType: MS TestCode: EPA Method 8015M/D: Diesel Range Organics Client ID: BH22-02 2' Batch ID: 69345 RunNo: 90146 Prep Date: Analysis Date: 8/11/2022 8/9/2022 SeqNo: 3216110 Units: mg/Kg Analyte Result PQL SPK value SPK Ref Val %REC LowLimit HighLimit %RPD **RPDLimit** Qual Diesel Range Organics (DRO) 60 14 46.17 131 36.1 154 Surr: DNOP 4.1 4.617 89.2 21 129

Sample ID: 2208417-005AMSD SampType: MSD TestCode: EPA Method 8015M/D: Diesel Range Organics Client ID: BH22-02 2' Batch ID: 69345 RunNo: 90146 Prep Date: 8/9/2022 Analysis Date: 8/11/2022 SeqNo: 3216111 Units: mg/Kg Result SPK value SPK Ref Val %REC HighLimit %RPD **RPDLimit** Analyte POI LowLimit Qual Diesel Range Organics (DRO) 65 14 46.69 0 140 36.1 154 7.71 33.9 Surr: DNOP 21 0 4.4 4.669 94.7 129 0

Sample ID: LCS-69404 SampType: LCS TestCode: EPA Method 8015M/D: Diesel Range Organics Client ID: LCSS Batch ID: 69404 RunNo: 90218 Prep Date: 8/10/2022 Analysis Date: 8/11/2022 SeqNo: 3217777 Units: mg/Kg Result SPK value SPK Ref Val %REC HighLimit %RPD **RPDLimit** PQL LowLimit Qual Diesel Range Organics (DRO) 43 15 50.00 86.6 64 4 127 Surr: DNOP 4.5 5.000 89.7 21 129

TestCode: EPA Method 8015M/D: Diesel Range Organics Sample ID: MB-69404 SampType: MBLK Client ID: PBS Batch ID: 69404 RunNo: 90218 Prep Date: 8/10/2022 Analysis Date: 8/11/2022 SeqNo: 3217781 Units: mg/Kg Analyte Result SPK value SPK Ref Val %REC LowLimit HighLimit %RPD **RPDLimit** Qual Diesel Range Organics (DRO) ND 15 Motor Oil Range Organics (MRO) ND 50 Surr: DNOP 9.3 10.00 93.4 21 129

Qualifiers:

- Value exceeds Maximum Contaminant Level
- D Sample Diluted Due to Matrix
- H Holding times for preparation or analysis exceeded
- ND Not Detected at the Reporting Limit
- PQL Practical Quanitative Limit
- S % Recovery outside of range due to dilution or matrix interference
- B Analyte detected in the associated Method Blank
- E Estimated value
- J Analyte detected below quantitation limits
- P Sample pH Not In Range
- RL Reporting Limit

Page 32 of 37

Hall Environmental Analysis Laboratory, Inc.

WO#: **2208417**

18-Aug-22

Client: Vertex Resources Services, Inc.

Project: Irish Hills Pipeline

Sample ID: MB-69457 SampType: MBLK TestCode: EPA Method 8015M/D: Diesel Range Organics

Client ID: PBS Batch ID: 69457 RunNo: 90218

Prep Date: 8/12/2022 Analysis Date: 8/12/2022 SeqNo: 3218061 Units: %Rec

Analyte Result PQL SPK value SPK Ref Val %REC LowLimit HighLimit %RPD RPDLimit Qual

Surr: DNOP 9.7 10.00 97.3 21 129

Sample ID: LCS-69457 SampType: LCS TestCode: EPA Method 8015M/D: Diesel Range Organics

Client ID: LCSS Batch ID: 69457 RunNo: 90218

Prep Date: 8/12/2022 Analysis Date: 8/12/2022 SeqNo: 3218062 Units: %Rec

Analyte Result PQL SPK value SPK Ref Val %REC LowLimit HighLimit %RPD RPDLimit Qual

Surr: DNOP 4.7 5.000 94.3 21 129

Qualifiers:

Value exceeds Maximum Contaminant Level.

D Sample Diluted Due to Matrix

H Holding times for preparation or analysis exceeded

ND Not Detected at the Reporting Limit

PQL Practical Quanitative Limit

S % Recovery outside of range due to dilution or matrix interference

B Analyte detected in the associated Method Blank

E Estimated value

J Analyte detected below quantitation limits

P Sample pH Not In Range

RL Reporting Limit

Page 33 of 37

Hall Environmental Analysis Laboratory, Inc.

WO#: **2208417**

18-Aug-22

Client: Vertex Resources Services, Inc.

Project: Irish Hills Pipeline

Sample ID: LCS-69333 SampType: LCS TestCode: EPA Method 8015D: Gasoline Range

Client ID: LCSS Batch ID: 69333 RunNo: 90135

Prep Date: 8/8/2022 Analysis Date: 8/9/2022 SeqNo: 3213405 Units: mg/Kg

SPK value SPK Ref Val %REC %RPD **RPDLimit** Analyte Result PQL LowLimit HighLimit Qual Gasoline Range Organics (GRO) 25 5.0 25.00 Λ 101 72.3 137 Surr: BFB 2000 1000 202 37.7 212

Sample ID: mb-69333 SampType: MBLK TestCode: EPA Method 8015D: Gasoline Range

Client ID: PBS Batch ID: 69333 RunNo: 90135

Prep Date: 8/8/2022 Analysis Date: 8/9/2022 SeqNo: 3213406 Units: mg/Kg

Analyte Result PQL SPK value SPK Ref Val %REC LowLimit HighLimit %RPD **RPDLimit** Qual Gasoline Range Organics (GRO) ND 5.0 Surr: BFB 1000 1000 101 37.7 212

 Sample ID: Ics-69357
 SampType: LCS
 TestCode: EPA Method 8015D: Gasoline Range

 Client ID: LCSS
 Batch ID: 69357
 RunNo: 90135

 Prep Date: 8/9/2022
 Analysis Date: 8/10/2022
 SeqNo: 3214169
 Units: mg/Kg

HighLimit Result SPK value SPK Ref Val %REC %RPD **RPDLimit** Analyte PQL LowLimit Qual Gasoline Range Organics (GRO) 27 5.0 25.00 0 109 72.3 137

 Surr: BFB
 2100
 1000
 210
 37.7
 212

 Sample ID: mb-69357
 SampType: MBLK
 TestCode: EPA Method 8015D: Gasoline Range

Client ID: **PBS** Batch ID: **69357** RunNo: **90135**

Prep Date: **8/9/2022** Analysis Date: **8/10/2022** SeqNo: **3214170** Units: **mg/Kg**

Analyte Result PQL SPK value SPK Ref Val %REC LowLimit HighLimit %RPD RPDLimit Qual
Gasoline Range Organics (GRO) ND 5.0

Surr: BFB 1000 1000 104 37.7 212

Sample ID: Ics-69334 SampType: LCS TestCode: EPA Method 8015D: Gasoline Range

Client ID: LCSS Batch ID: 69334 RunNo: 90150

Prep Date: 8/8/2022 Analysis Date: 8/10/2022 SeqNo: 3214880 Units: mg/Kg

Result **PQL** SPK value SPK Ref Val %REC LowLimit HighLimit %RPD **RPDLimit** Qual Gasoline Range Organics (GRO) 24 5.0 0 72.3 25.00 97.2 137 Surr: BFB 1800 1000 185 37.7 212

Sample ID: mb-69334 SampType: MBLK TestCode: EPA Method 8015D: Gasoline Range

Client ID: **PBS** Batch ID: **69334** RunNo: **90150**

Prep Date: 8/8/2022 Analysis Date: 8/10/2022 SeqNo: 3214881 Units: mg/Kg

Analyte Result PQL SPK value SPK Ref Val %REC LowLimit HighLimit %RPD RPDLimit Qual

Qualifiers:

- Value exceeds Maximum Contaminant Level
- D Sample Diluted Due to Matrix
- H Holding times for preparation or analysis exceeded
- ND Not Detected at the Reporting Limit
- PQL Practical Quanitative Limit
- S % Recovery outside of range due to dilution or matrix interference
- B Analyte detected in the associated Method Blank
- E Estimated value
- J Analyte detected below quantitation limits
- P Sample pH Not In Range
- RL Reporting Limit

Page 34 of 37

Hall Environmental Analysis Laboratory, Inc.

WO#: **2208417**

18-Aug-22

Client: Vertex Resources Services, Inc.

Project: Irish Hills Pipeline

Sample ID: mb-69334 SampType: MBLK TestCode: EPA Method 8015D: Gasoline Range

Client ID: PBS Batch ID: 69334 RunNo: 90150

Prep Date: 8/8/2022 Analysis Date: 8/10/2022 SeqNo: 3214881 Units: mq/Kq

Analyte Result PQL SPK value SPK Ref Val %REC LowLimit HighLimit %RPD RPDLimit Qual

Gasoline Range Organics (GRO) ND 5.0

Surr: BFB 870 1000 87.0 37.7 212

Sample ID: 2208417-005ams SampType: MS TestCode: EPA Method 8015D: Gasoline Range

Client ID: **BH22-02 2'** Batch ID: **69334** RunNo: **90150**

Prep Date: 8/8/2022 Analysis Date: 8/10/2022 SeqNo: 3214883 Units: mg/Kg

Analyte Result PQL SPK value SPK Ref Val %REC LowLimit HighLimit %RPD RPDLimit Qual

 Gasoline Range Organics (GRO)
 27
 4.9
 24.68
 0
 107
 70
 130

 Surr: BFB
 1900
 987.2
 193
 37.7
 212

Sample ID: 2208417-005amsd SampType: MSD TestCode: EPA Method 8015D: Gasoline Range

Client ID: **BH22-02 2'** Batch ID: **69334** RunNo: **90150**

Prep Date: 8/8/2022 Analysis Date: 8/10/2022 SeqNo: 3214884 Units: mg/Kg

%RPD **RPDLimit** Result SPK value SPK Ref Val %REC LowLimit HighLimit Qual Analyte POI Gasoline Range Organics (GRO) 28 4.9 24.61 0 113 70 130 4.43 20 Surr: BFB 2000 984.3 201 212 0 0 37.7

Qualifiers:

- Value exceeds Maximum Contaminant Level
- D Sample Diluted Due to Matrix
- H Holding times for preparation or analysis exceeded
- ND Not Detected at the Reporting Limit
- PQL Practical Quanitative Limit
- S % Recovery outside of range due to dilution or matrix interference
- B Analyte detected in the associated Method Blank
- E Estimated value
- J Analyte detected below quantitation limits
- P Sample pH Not In Range
- RL Reporting Limit

Page 35 of 37

Hall Environmental Analysis Laboratory, Inc.

WO#: **2208417**

18-Aug-22

Client: Vertex Resources Services, Inc.

Project: Irish Hills Pipeline

Sample ID: Ics-69333	TestCode: EPA Method 8021B: Volatiles										
Client ID: LCSS	lient ID: LCSS Batch ID: 69333			F	RunNo: 9						
Prep Date: 8/8/2022	Analysis D	Date: 8/9	9/2022	SeqNo: 3213423			Units: mg/Kg				
Analyte	Result	PQL	SPK value	SPK Ref Val	%REC	LowLimit	HighLimit	%RPD	RPDLimit	Qual	
Benzene	0.91	0.025	1.000	0	90.9	80	120				
Toluene	0.94	0.050	1.000	0	94.1	80	120				
Ethylbenzene	0.94	0.050	1.000	0	93.6	80	120				
Xylenes, Total	2.8	0.10	3.000	0	93.5	80	120				
Surr: 4-Bromofluorobenzene	1.0		1.000		102	70	130				

Sample ID: mb-69333	Samp1	Гуре: МЕ	BLK	Tes	tCode: El	PA Method	8021B: Volat	iles		
Client ID: PBS	Batc	h ID: 69	333	F	RunNo: 9	0135				
Prep Date: 8/8/2022	Analysis [Date: 8/	9/2022	8	SeqNo: 3	213424	Units: mg/k	(g		
Analyte	Result	PQL	SPK value	SPK Ref Val	%REC	LowLimit	HighLimit	%RPD	RPDLimit	Qual
Benzene	ND	0.025								
Toluene	ND	0.050								
Ethylbenzene	ND	0.050								
Xylenes, Total	ND	0.10								
Surr: 4-Bromofluorobenzene	0.99		1.000		99.0	70	130			

Sample ID: LCS-69357	Sampl	ampType: LCS TestCode: EPA Method 8021B: Volati						iles		
Client ID: LCSS	Batcl	n ID: 69 3	357	F	RunNo: 90					
Prep Date: 8/9/2022	Analysis D	Date: 8/	10/2022	SeqNo: 3214183			Units: mg/K			
Analyte	Result	PQL	SPK value	SPK Ref Val	%REC	LowLimit	HighLimit	%RPD	RPDLimit	Qual
Benzene	0.93	0.025	1.000	0	93.0	80	120			
Toluene	0.97	0.050	1.000	0	96.8	80	120			
Ethylbenzene	0.97	0.050	1.000	0	97.0	80	120			
Xylenes, Total	2.9	0.10	3.000	0	96.5	80	120			
Surr: 4-Bromofluorobenzene	1.0		1.000		104	70	130			

Sample ID: mb-69357	SampT	уре: МЕ	BLK	TestCode: EPA Method 8021B: Volatiles							
Client ID: PBS	Batch ID: 69357			RunNo: 90135							
Prep Date: 8/9/2022	Analysis D	ate: 8/	10/2022	8	SeqNo: 3	214184	Units: mg/k	(g			
Analyte	Result	PQL	SPK value	SPK Ref Val	%REC	LowLimit	HighLimit	%RPD	RPDLimit	Qual	
Benzene	ND	0.025									
Toluene	ND	0.050									
Ethylbenzene	ND	0.050									
Xylenes, Total	ND	0.10									
Surr: 4-Bromofluorobenzene	1.0		1.000		101	70	130				

Qualifiers:

- Value exceeds Maximum Contaminant Level.
- D Sample Diluted Due to Matrix
- H Holding times for preparation or analysis exceeded
- ND Not Detected at the Reporting Limit
- PQL Practical Quanitative Limit
- S % Recovery outside of range due to dilution or matrix interference
- B Analyte detected in the associated Method Blank
- E Estimated value
- J Analyte detected below quantitation limits
- P Sample pH Not In Range
- RL Reporting Limit

Page 36 of 37

Hall Environmental Analysis Laboratory, Inc.

WO#: **2208417** *18-Aug-22*

Client: Vertex Resources Services, Inc.

Project: Irish Hills Pipeline

Sample ID: Ics-69334	TestCode: EPA Method 8021B: Volatiles										
Client ID: LCSS	Batch	n ID: 69 3	334	RunNo: 90150							
Prep Date: 8/8/2022	Analysis D	Date: 8/	10/2022	SeqNo: 3214906			Units: mg/Kg				
Analyte	Result	PQL	SPK value	SPK Ref Val	%REC	LowLimit	HighLimit	%RPD	RPDLimit	Qual	
Benzene	0.85	0.025	1.000	0	84.9	80	120				
Toluene	0.86	0.050	1.000	0	86.5	80	120				
Ethylbenzene	0.86	0.050	1.000	0	85.7	80	120				
Xylenes, Total	2.5	0.10	3.000	0	84.8	80	120				
Surr: 4-Bromofluorobenzene	0.79		1.000		78.9	70	130				

Sample ID: mb-69334	D: mb-69334 SampType: MBLK				TestCode: EPA Method 8021B: Volatiles						
Client ID: PBS	Batcl	n ID: 69	334	F	RunNo: 90150						
Prep Date: 8/8/2022	Analysis D	Date: 8/	10/2022	SeqNo: 3214907 U		Units: mg/Kg					
Analyte	Result	PQL	SPK value	SPK Ref Val	%REC	LowLimit	HighLimit	%RPD	RPDLimit	Qual	
Benzene	ND	0.025									
Toluene	ND	0.050									
Ethylbenzene	ND	0.050									
Xylenes, Total	ND	0.10									
Surr: 4-Bromofluorobenzene	0.78		1.000		78.5	70	130				

Sample ID: 2208417-006ams	TestCode: EPA Method 8021B: Volatiles										
Client ID: BH22-02 4'	Batcl	h ID: 69 :	334	F	RunNo: 9	0150					
Prep Date: 8/8/2022	Analysis D	Date: 8/	10/2022	SeqNo: 3214910			Units: mg/Kg				
Analyte	Result	PQL	SPK value	SPK Ref Val	%REC	LowLimit	HighLimit	%RPD	RPDLimit	Qual	
Benzene	0.85	0.024	0.9506	0	89.8	68.8	120				
Toluene	0.87	0.048	0.9506	0	92.0	73.6	124				
Ethylbenzene	0.88	0.048	0.9506	0	93.1	72.7	129				
Xylenes, Total	2.6	0.095	2.852	0	92.2	75.7	126				
Surr: 4-Bromofluorobenzene	0.78		0.9506		82.3	70	130				

Sample ID: 2208417-006amsd	SampType: MSD TestCode: EPA Method 8021B: Volatiles									
Client ID: BH22-02 4'	Batch	n ID: 693	334	R	RunNo: 9	0150				
Prep Date: 8/8/2022	Analysis D	ate: 8/	10/2022	S	SeqNo: 3	214911	Units: mg/K	g		
Analyte	Result	PQL	SPK value	SPK Ref Val	%REC	LowLimit	HighLimit	%RPD	RPDLimit	Qual
Benzene	0.83	0.024	0.9488	0	87.7	68.8	120	2.49	20	•
Toluene	0.86	0.047	0.9488	0	90.1	73.6	124	2.26	20	
Ethylbenzene	0.86	0.047	0.9488	0	90.4	72.7	129	3.12	20	
Xylenes, Total	2.6	0.095	2.846	0	89.7	75.7	126	2.93	20	
Surr: 4-Bromofluorobenzene	0.75		0.9488		78.6	70	130	0	0	

Qualifiers:

- Value exceeds Maximum Contaminant Level.
- D Sample Diluted Due to Matrix
- H Holding times for preparation or analysis exceeded
- ND Not Detected at the Reporting Limit
- PQL Practical Quanitative Limit
- S % Recovery outside of range due to dilution or matrix interference
- B Analyte detected in the associated Method Blank
- E Estimated value
- J Analyte detected below quantitation limits
- P Sample pH Not In Range
- RL Reporting Limit

Page 37 of 37

ENVIRONMENTAL ANALYSIS LABORATORY Hall Environmental Analysis Laboratory 4901 Hawkins NE Albuquerque, NM 87109

TEL: 505-345-3975 FAX: 505-345-4107 Website: www.hallenvironmental.com

Sample Log-In Check List

Client Name: Vertex Resources Work Order Number: 2208417 RcptNo: 1 Services, Inc. Received By: Tracy Casarrubias 8/6/2022 10:30:00 AM Completed By: Tracy Casarrubias 8/6/2022 12:34:13 PM 8/8/22 Reviewed By: Chain of Custody 1. Is Chain of Custody complete? Yes 🗸 No 🗌 Not Present 2. How was the sample delivered? Courier Log In 3. Was an attempt made to cool the samples? No [Yes 🗸 NA 🗌 4. Were all samples received at a temperature of >0° C to 6.0°C No Yes V NA 🗌 Sample(s) in proper container(s)? Yes 🗸 No 🗌 6. Sufficient sample volume for indicated test(s)? Yes V No 🗌 7. Are samples (except VOA and ONG) properly preserved? Yes 🗸 No [8. Was preservative added to bottles? No V NA 🗌 Yes 9. Received at least 1 vial with headspace <1/4" for AQ VOA? No 🗌 NA V Yes Yes L 10. Were any sample containers received broken? No V # of preserved bottles checked No 🗌 11. Does paperwork match bottle labels? for pH: Yes V (Note discrepancies on chain of custody) (<2 or >12 unless noted) Adjusted? 12. Are matrices correctly identified on Chain of Custody? Yes 🗸 No 🗌 13. Is it clear what analyses were requested? Yes V No 🗌 Checked by: 1/2/22 14. Were all holding times able to be met? Yes 🗸 No 🗌 (If no, notify customer for authorization.) Special Handling (if applicable) 15. Was client notified of all discrepancies with this order? Yes NA V No L Person Notified: Date: By Whom: Via: eMail Phone Fax In Person Regarding: Client Instructions: 16. Additional remarks: 17. Cooler Information Cooler No Temp °C Condition Seal Intact Seal No Seal Date Signed By 3.7 Good Yes 4.5 Good Yes

##: Address: Address: Address: Address: Address: Address: Trick #W Project Name Project Mana Project Man	Toject Name: Total HMs Abound Anna A
Address:	## 1901 Hawkins NE - 2716-03 Preservative Pres
#: #: Project #: Devel 4 (Full Validation) Project Manage	Tel. 505-345-3975 Tel. 505-345-345 Tel. 505-345-345 Tel. 505-345-34
#: r Fax#: Package: Idard Ac	Analysis Preservative HEAL No. Preservative HEAL No. Type Type
Project Manage	9er: Post Preservative Prese
Monton	Preservative Pres
Time Matrix Sample Name Nam	No No No No No No No No
Time Matrix Sample Name Type and #	No No No No No No No No
Time Matrix Sample Name Cooler Tempor 14:10 Say BM31-0 J V John 14:10 Say BM31-0 J V John 13:105 Say BM31-0 J V V V V 13:105 Say BM31-0 J V V V V V 13:105 Say BM31-0 J V V V V V V V V V	Preservative
Time Matrix Sample Name Container 14:10 Sovi 8#30-01 J John 14:15 Sovi 8#30-01 4 1 John 13:05 Sovi 8#30-03 J John 13:05 Sovi 8#30-03 J John	2.0 % L L S C C C C C C C C C C C C C C C C C
Time Matrix Sample Name Type and # 14:16 Sor! BM30-0! 7 John 14:15 Sor! BM30-0! 4 L John 12:05 Sor! BM30-03 2 L John 12:05 Sor! BM30-03 2 L John 12:05 Sor! BM30-03 2 L John	Preservative HEAL No. 1796 (A)
14:16 Soil 8/192-01 7 1 Jan 14:15 Soil 8/192-01 4 1 1 Jan 12:05 Soil 8/192-03 2 1 1 Jan 12:05 Soil 8/192-03 4 1 1 Jan	
1 1 1 1 1 1 1 1 1 1 1 1 1 1 1 1 1 1 1	
1 'C 50-604 8 122 20:01	X XX 700
1 1, 12 50-05 B 123 -03 4'	× × × × × × × × × × × × × × × × × × ×
	X XX hoo
8-3-31 10:30 Sev. 1 8-14:31-02 3.	1
10:35 Se:01	900
8-3-21 O8-25 SWY BH32-04-21	400
8-3-22 D8-30 Sav1 RHJ2-04 4'	9,00
	00%
8-2-31 35 BH32-0G 0'	010
1 8 H22-07 2,	
Time: Relinquished by:	Via: Date Time
Relinquished by:	Via: Cours Date
15121 1900 alaman 1 1 1	8/10/22



Hall Environmental Analysis Laboratory 4901 Hawkins NE Albuquerque, NM 87109 TEL: 505-345-3975 FAX: 505-345-4107 Website: www.hallenvironmental.com

August 15, 2022

Monica Peppin Vertex Resources Services, Inc. 3101 Boyd Drive Carlsbad, NM 88220 TEL: (505) 506-0040

FAX:

RE: Irish Hills Pipeline OrderNo.: 2208251

Dear Monica Peppin:

Hall Environmental Analysis Laboratory received 18 sample(s) on 8/4/2022 for the analyses presented in the following report.

These were analyzed according to EPA procedures or equivalent. To access our accredited tests please go to www.hallenvironmental.com or the state specific web sites. In order to properly interpret your results, it is imperative that you review this report in its entirety. See the sample checklist and/or the Chain of Custody for information regarding the sample receipt temperature and preservation. Data qualifiers or a narrative will be provided if the sample analysis or analytical quality control parameters require a flag. When necessary, data qualifiers are provided on both the sample analysis report and the QC summary report, both sections should be reviewed. All samples are reported, as received, unless otherwise indicated. Lab measurement of analytes considered field parameters that require analysis within 15 minutes of sampling such as pH and residual chlorine are qualified as being analyzed outside of the recommended holding time.

Please don't hesitate to contact HEAL for any additional information or clarifications.

ADHS Cert #AZ0682 -- NMED-DWB Cert #NM9425 -- NMED-Micro Cert #NM0901

Sincerely,

Andy Freeman

Laboratory Manager

Indes

4901 Hawkins NE

Albuquerque, NM 87109

Date Reported: 8/15/2022

Hall Environmental Analysis Laboratory, Inc.

CLIENT: Vertex Resources Services, Inc.

Client Sample ID: BH22-01 0'

 Project:
 Irish Hills Pipeline
 Collection Date: 8/2/2022 9:30:00 AM

 Lab ID:
 2208251-001
 Matrix: SOIL
 Received Date: 8/4/2022 7:04:00 AM

Analyses	Result	RL Qu	al Units	DF	Date Analyzed
EPA METHOD 8015M/D: DIESEL RANGE OR	GANICS				Analyst: DGH
Diesel Range Organics (DRO)	ND	14	mg/Kg	1	8/8/2022 6:17:08 PM
Motor Oil Range Organics (MRO)	ND	48	mg/Kg	1	8/8/2022 6:17:08 PM
Surr: DNOP	46.0	21-129	%Rec	1	8/8/2022 6:17:08 PM
EPA METHOD 8015D: GASOLINE RANGE					Analyst: BRM
Gasoline Range Organics (GRO)	ND	4.9	mg/Kg	1	8/6/2022 3:35:29 PM
Surr: BFB	104	37.7-212	%Rec	1	8/6/2022 3:35:29 PM
EPA METHOD 8021B: VOLATILES					Analyst: BRM
Benzene	ND	0.024	mg/Kg	1	8/6/2022 3:35:29 PM
Toluene	ND	0.049	mg/Kg	1	8/6/2022 3:35:29 PM
Ethylbenzene	ND	0.049	mg/Kg	1	8/6/2022 3:35:29 PM
Xylenes, Total	ND	0.098	mg/Kg	1	8/6/2022 3:35:29 PM
Surr: 4-Bromofluorobenzene	100	70-130	%Rec	1	8/6/2022 3:35:29 PM
EPA METHOD 300.0: ANIONS					Analyst: JMT
Chloride	ND	60	mg/Kg	20	8/8/2022 11:39:26 PM

Refer to the QC Summary report and sample login checklist for flagged QC data and preservation information.

Qualifiers:

- Value exceeds Maximum Contaminant Level.
- D Sample Diluted Due to Matrix
- H Holding times for preparation or analysis exceeded
- ND Not Detected at the Reporting Limit
- PQL Practical Quanitative Limit
- S % Recovery outside of range due to dilution or matrix interference
- B Analyte detected in the associated Method Blank
- E Estimated value
- J Analyte detected below quantitation limits
- P Sample pH Not In Range
- RL Reporting Limit

Page 1 of 18

Date Reported: 8/15/2022

Hall Environmental Analysis Laboratory, Inc.

CLIENT: Vertex Resources Services, Inc.

Client Sample ID: BH22-02 0'

 Project:
 Irish Hills Pipeline
 Collection Date: 8/2/2022 9:05:00 AM

 Lab ID:
 2208251-005
 Matrix: SOIL
 Received Date: 8/4/2022 7:04:00 AM

Analyses	Result	RL Qu	al Units	DF	Date Analyzed
EPA METHOD 8015M/D: DIESEL RANGE O	RGANICS				Analyst: DGH
Diesel Range Organics (DRO)	ND	14	mg/Kg	1	8/8/2022 6:31:13 PM
Motor Oil Range Organics (MRO)	ND	47	mg/Kg	1	8/8/2022 6:31:13 PM
Surr: DNOP	48.6	21-129	%Rec	1	8/8/2022 6:31:13 PM
EPA METHOD 8015D: GASOLINE RANGE					Analyst: BRM
Gasoline Range Organics (GRO)	ND	4.7	mg/Kg	1	8/6/2022 4:46:14 PM
Surr: BFB	101	37.7-212	%Rec	1	8/6/2022 4:46:14 PM
EPA METHOD 8021B: VOLATILES					Analyst: BRM
Benzene	ND	0.023	mg/Kg	1	8/6/2022 4:46:14 PM
Toluene	ND	0.047	mg/Kg	1	8/6/2022 4:46:14 PM
Ethylbenzene	ND	0.047	mg/Kg	1	8/6/2022 4:46:14 PM
Xylenes, Total	ND	0.094	mg/Kg	1	8/6/2022 4:46:14 PM
Surr: 4-Bromofluorobenzene	97.8	70-130	%Rec	1	8/6/2022 4:46:14 PM
EPA METHOD 300.0: ANIONS					Analyst: JMT
Chloride	ND	60	mg/Kg	20	8/9/2022 12:41:10 AM

Refer to the QC Summary report and sample login checklist for flagged QC data and preservation information.

Qualifiers:

- Value exceeds Maximum Contaminant Level.
- D Sample Diluted Due to Matrix
- H Holding times for preparation or analysis exceeded
- ND Not Detected at the Reporting Limit
- PQL Practical Quanitative Limit
- S % Recovery outside of range due to dilution or matrix interference
- B Analyte detected in the associated Method Blank
- E Estimated value
- J Analyte detected below quantitation limits
- P Sample pH Not In Range
- RL Reporting Limit

Page 2 of 18

Analytical Report

Lab Order **2208251**Date Reported: **8/15/2022**

Hall Environmental Analysis Laboratory, Inc.

CLIENT: Vertex Resources Services, Inc.

Client Sample ID: BH22-03 0'

 Project:
 Irish Hills Pipeline
 Collection Date: 8/2/2022 9:15:00 AM

 Lab ID:
 2208251-006
 Matrix: SOIL
 Received Date: 8/4/2022 7:04:00 AM

Analyses	Result	RL Qu	al Units	DF	Date Analyzed
EPA METHOD 8015M/D: DIESEL RANGE OR	GANICS				Analyst: DGH
Diesel Range Organics (DRO)	ND	14	mg/Kg	1	8/8/2022 6:45:22 PM
Motor Oil Range Organics (MRO)	ND	47	mg/Kg	1	8/8/2022 6:45:22 PM
Surr: DNOP	68.2	21-129	%Rec	1	8/8/2022 6:45:22 PM
EPA METHOD 8015D: GASOLINE RANGE					Analyst: BRM
Gasoline Range Organics (GRO)	ND	4.7	mg/Kg	1	8/6/2022 5:09:50 PM
Surr: BFB	102	37.7-212	%Rec	1	8/6/2022 5:09:50 PM
EPA METHOD 8021B: VOLATILES					Analyst: BRM
Benzene	ND	0.023	mg/Kg	1	8/6/2022 5:09:50 PM
Toluene	ND	0.047	mg/Kg	1	8/6/2022 5:09:50 PM
Ethylbenzene	ND	0.047	mg/Kg	1	8/6/2022 5:09:50 PM
Xylenes, Total	ND	0.094	mg/Kg	1	8/6/2022 5:09:50 PM
Surr: 4-Bromofluorobenzene	98.3	70-130	%Rec	1	8/6/2022 5:09:50 PM
EPA METHOD 300.0: ANIONS					Analyst: JMT
Chloride	ND	61	mg/Kg	20	8/9/2022 12:53:31 AM

Refer to the QC Summary report and sample login checklist for flagged QC data and preservation information.

Qualifiers:

- Value exceeds Maximum Contaminant Level.
- D Sample Diluted Due to Matrix
- H Holding times for preparation or analysis exceeded
- ND Not Detected at the Reporting Limit
- PQL Practical Quanitative Limit
- S % Recovery outside of range due to dilution or matrix interference
- B Analyte detected in the associated Method Blank
- E Estimated value
- J Analyte detected below quantitation limits
- P Sample pH Not In Range
- RL Reporting Limit

Page 3 of 18

Date Reported: 8/15/2022

Hall Environmental Analysis Laboratory, Inc.

CLIENT: Vertex Resources Services, Inc.

Client Sample ID: BH22-04 0'

Project: Irish Hills Pipeline
 Collection Date: 8/2/2022 9:10:00 AM

 Lab ID: 2208251-009
 Matrix: SOIL
 Received Date: 8/4/2022 7:04:00 AM

Analyses	Result	RL Qu	al Units	DF	Date Analyzed
EPA METHOD 8015M/D: DIESEL RANGE OF	RGANICS				Analyst: DGH
Diesel Range Organics (DRO)	ND	13	mg/Kg	1	8/8/2022 6:59:31 PM
Motor Oil Range Organics (MRO)	ND	43	mg/Kg	1	8/8/2022 6:59:31 PM
Surr: DNOP	67.8	21-129	%Rec	1	8/8/2022 6:59:31 PM
EPA METHOD 8015D: GASOLINE RANGE					Analyst: BRM
Gasoline Range Organics (GRO)	ND	4.8	mg/Kg	1	8/6/2022 5:33:31 PM
Surr: BFB	102	37.7-212	%Rec	1	8/6/2022 5:33:31 PM
EPA METHOD 8021B: VOLATILES					Analyst: BRM
Benzene	ND	0.024	mg/Kg	1	8/6/2022 5:33:31 PM
Toluene	ND	0.048	mg/Kg	1	8/6/2022 5:33:31 PM
Ethylbenzene	ND	0.048	mg/Kg	1	8/6/2022 5:33:31 PM
Xylenes, Total	ND	0.096	mg/Kg	1	8/6/2022 5:33:31 PM
Surr: 4-Bromofluorobenzene	98.3	70-130	%Rec	1	8/6/2022 5:33:31 PM
EPA METHOD 300.0: ANIONS					Analyst: JMT
Chloride	ND	60	mg/Kg	20	8/9/2022 1:05:53 AM

Refer to the QC Summary report and sample login checklist for flagged QC data and preservation information.

Qualifiers:

- Value exceeds Maximum Contaminant Level.
- D Sample Diluted Due to Matrix
- H Holding times for preparation or analysis exceeded
- ND Not Detected at the Reporting Limit
- PQL Practical Quanitative Limit
- S % Recovery outside of range due to dilution or matrix interference
- B Analyte detected in the associated Method Blank
- E Estimated value
- J Analyte detected below quantitation limits
- P Sample pH Not In Range
- RL Reporting Limit

Page 4 of 18

Hall Environmental Analysis Laboratory, Inc.

WO#: **2208251**

15-Aug-22

Client: Vertex Resources Services, Inc.

Project: Irish Hills Pipeline

Sample ID: MB-69336 SampType: mblk TestCode: EPA Method 300.0: Anions

Client ID: **PBS** Batch ID: **69336** RunNo: **90106**

Prep Date: 8/8/2022 Analysis Date: 8/8/2022 SeqNo: 3212323 Units: mg/Kg

Analyte Result PQL SPK value SPK Ref Val %REC LowLimit HighLimit %RPD RPDLimit Qual

Chloride ND 1.5

Sample ID: LCS-69336 SampType: Ics TestCode: EPA Method 300.0: Anions

Client ID: LCSS Batch ID: 69336 RunNo: 90106

Prep Date: 8/8/2022 Analysis Date: 8/8/2022 SeqNo: 3212324 Units: mg/Kg

Analyte Result PQL SPK value SPK Ref Val %REC LowLimit HighLimit %RPD RPDLimit Qual

Chloride 15 1.5 15.00 0 98.7 90 110

Qualifiers:

Value exceeds Maximum Contaminant Level.

D Sample Diluted Due to Matrix

H Holding times for preparation or analysis exceeded

ND Not Detected at the Reporting Limit

PQL Practical Quantitative Limit

S % Recovery outside of range due to dilution or matrix interference

B Analyte detected in the associated Method Blank

E Estimated value

J Analyte detected below quantitation limits

P Sample pH Not In Range

RL Reporting Limit

Page 12 of 18

Hall Environmental Analysis Laboratory, Inc.

WO#: **2208251** *15-Aug-22*

Client: Vertex Resources Services, Inc.

Project: Irish Hills Pipeline

Project: Irish Hills	s Pipeline							
Sample ID: MB-69285	SampType: ME	BLK	Tes	tCode: EPA Metho	od 8015M/D: Die	sel Range	Organics	
Client ID: PBS	Batch ID: 692	285	F	RunNo: 90121				
Prep Date: 8/5/2022	Analysis Date: 8/	8/2022		SeqNo: 3212781	Units: mg/K	(g		
Analyte	Result PQL	SPK value	SPK Ref Val	%REC LowLin	nit HighLimit	%RPD	RPDLimit	Qual
Diesel Range Organics (DRO)	ND 15							
Motor Oil Range Organics (MRO)	ND 50							
Surr: DNOP	9.4	10.00		94.1 2	21 129			
Sample ID: LCS-69285	SampType: LC	s	Tes	tCode: EPA Metho	od 8015M/D: Die	sel Range	Organics	
Client ID: LCSS	Batch ID: 692	285	F	RunNo: 90121				
Prep Date: 8/5/2022	Analysis Date: 8/	8/2022	;	SeqNo: 3212782	Units: mg/K	(g		
Analyte	Result PQL	SPK value	SPK Ref Val	%REC LowLin	nit HighLimit	%RPD	RPDLimit	Qual
Diesel Range Organics (DRO)	41 15	50.00	0	82.2 64	.4 127			
Surr: DNOP	4.7	5.000		93.1 2	21 129			
Sample ID: MB-69298	SampType: ME	BLK	Tes	tCode: EPA Metho	od 8015M/D: Die	sel Range	Organics	
Client ID: PBS	Batch ID: 692	298	F	RunNo: 90121				
Prep Date: 8/5/2022	Analysis Date: 8/	8/2022	;	SeqNo: 3212806	Units: mg/K	(g		
Analyte	Result PQL	SPK value	SPK Ref Val	%REC LowLin	nit HighLimit	%RPD	RPDLimit	Qual
Diesel Range Organics (DRO)	ND 15							
Motor Oil Range Organics (MRO)	ND 50							
Surr: DNOP	6.0	10.00		60.4 2	21 129			
Sample ID: LCS-69298	SampType: LC	s	Tes	tCode: EPA Metho	od 8015M/D: Die	sel Range	Organics	
Client ID: LCSS	Batch ID: 692	298	F	RunNo: 90121				
Prep Date: 8/5/2022	Analysis Date: 8/	8/2022		SeqNo: 3212807	Units: mg/K	(g		
Analyte	Result PQL	SPK value	SPK Ref Val	%REC LowLin	nit HighLimit	%RPD	RPDLimit	Qual
Diesel Range Organics (DRO)	36 15	50.00	0	72.9 64	.4 127			
Surr: DNOP	3.0	5.000		59.4 2	21 129			
Sample ID: 2208251-015AMS	SampType: MS	3	Tes	stCode: EPA Metho	od 8015M/D: Die	sel Range	Organics	
Client ID: \$\$22-06 0'	Batch ID: 692	298	F	RunNo: 90121				
Prep Date: 8/5/2022	Analysis Date: 8/	8/2022	;	SeqNo: 3212809	Units: mg/K	(g		
Analyte	Result PQL	SPK value	SPK Ref Val	%REC LowLin	nit HighLimit	%RPD	RPDLimit	Qual
Diesel Range Organics (DRO)	37 14	47.76	0	78.1 36				
Surr: DNOP	1.6	4.776		32.9	21 129			

Qualifiers:

- Value exceeds Maximum Contaminant Level.
- D Sample Diluted Due to Matrix
- H Holding times for preparation or analysis exceeded
- ND Not Detected at the Reporting Limit
- PQL Practical Quanitative Limit
- S % Recovery outside of range due to dilution or matrix interference
- B Analyte detected in the associated Method Blank
- E Estimated value
- J Analyte detected below quantitation limits
- P Sample pH Not In Range
- RL Reporting Limit

Page 13 of 18

Hall Environmental Analysis Laboratory, Inc.

WO#: **2208251**

Qual

15-Aug-22

Client: Vertex Resources Services, Inc.

Project: Irish Hills Pipeline

Sample ID: 2208251-015AMSD SampType: MSD TestCode: EPA Method 8015M/D: Diesel Range Organics

Client ID: \$\$22-06 0' Batch ID: 69298 RunNo: 90121

Prep Date: 8/5/2022 Analysis Date: 8/8/2022 SeqNo: 3212810 Units: mg/Kg

Analyte	Result	PQL	SPK value	SPK Ref Val	%REC	LowLimit	HighLimit	%RPD	RPDLIMIT	
Diesel Range Organics (DRO)	36	14	46.73	0	76.5	36.1	154	4.27	33.9	
Surr: DNOP	1.2		4.673		26.2	21	129	0	0	

Qualifiers:

- Value exceeds Maximum Contaminant Level.
- D Sample Diluted Due to Matrix
- H Holding times for preparation or analysis exceeded
- ND Not Detected at the Reporting Limit
- PQL Practical Quanitative Limit
- S % Recovery outside of range due to dilution or matrix interference
- B Analyte detected in the associated Method Blank
- E Estimated value
- J Analyte detected below quantitation limits
- P Sample pH Not In Range
- RL Reporting Limit

Page 14 of 18

Hall Environmental Analysis Laboratory, Inc.

WO#: **2208251**

15-Aug-22

Client: Vertex Resources Services, Inc.

Project: Irish Hills Pipeline

Sample ID: Ics-69272	SampT	SampType: LCS TestCode: EPA Method 8015D: Gasoline Range								
Client ID: LCSS	Batch	h ID: 69	272	F	RunNo: 90	0068				
Prep Date: 8/4/2022	Analysis D	Date: 8/	6/2022	;	SeqNo: 32	210124	Units: mg/K	(g		
Analyte	Result	PQL	SPK value	SPK Ref Val	%REC	LowLimit	HighLimit	%RPD	RPDLimit	Qual
Gasoline Range Organics (GRO)	27	5.0	25.00	0	107	72.3	137			
Surr: BFB	2000		1000		203	37.7	212			
Sample ID: mb-69272	SampT	Гуре: М	BLK	Tes	tCode: EF	PA Method	8015D: Gaso	line Range		
Client ID: PBS	Batch	h ID: 69	272	F	RunNo: 90	0068				
Prep Date: 8/4/2022	Analysis D	Date: 8/	6/2022		SeqNo: 32	210125	Units: mg/K	(g		
Analyte	Result	PQL	SPK value	SPK Ref Val	%REC	LowLimit	HighLimit	%RPD	RPDLimit	Qual
Gasoline Range Organics (GRO)	ND	5.0								
Surr: BFB	950		1000		95.0	37.7	212			
Sample ID: 2208251-015ams	SampT	SampType: MS TestCode: EPA Method 8015D: Gasoline Range								
Client ID: \$\$22-06 0'	Batch	h ID: 69	272	F	RunNo: 90	0068				
Prep Date: 8/4/2022	Analysis D	Date: 8/	6/2022	;	SeqNo: 32	210127	Units: mg/K	(g		
Analyte	Result	PQL	SPK value	SPK Ref Val	%REC	LowLimit	HighLimit	%RPD	RPDLimit	Qual
Gasoline Range Organics (GRO)	29	4.9	24.65	0	117	70	130			
Surr: BFB	2100		986.2		217	37.7	212			S
Sample ID: 2208251-015amsd	SampT	Гуре: М	SD	Tes	tCode: EF	PA Method	8015D: Gaso	line Range		
Client ID: \$\$22-06 0'	Batch	h ID: 69	272	F	RunNo: 90	0068				
Prep Date: 8/4/2022	Analysis D	Date: 8/	6/2022	;	SeqNo: 32	210128	Units: mg/K	(g		
Analyte	Result	PQL	SPK value	SPK Ref Val	%REC	LowLimit	HighLimit	%RPD	RPDLimit	Qual
Gasoline Range Organics (GRO)	27	4.9	24.61	0	112	70	130	5.20	20	
Surr: BFB	2100		984.3		212	37.7	212	0	0	
Sample ID: Ics-69269	SampT	Гуре: LC	s	Tes	tCode: EF	PA Method	8015D: Gaso	line Range	1	
Client ID: LCSS	Ratch	h ID: 69	260	F	RunNo: 90	0070				

Sample ID: mb-69269	SampType:	MBLK	Tes	tCode: EF	PA Method	8015D: Gasol	ine Range		
Client ID: PBS	Batch ID:	69269	F	RunNo: 90070					
Prep Date: 8/4/2022	Analysis Date:	8/6/2022	S	SeqNo: 32	210417	Units: mg/K	g		
Analyte	Result PC	L SPK value	SPK Ref Val	%REC	LowLimit	HighLimit	%RPD	RPDLimit	Qual

0

SPK Ref Val

Qualifiers:

Prep Date:

Surr: BFB

Analyte

Value exceeds Maximum Contaminant Level.

8/4/2022

Gasoline Range Organics (GRO)

Analysis Date: 8/6/2022

5.0

SPK value

25.00

1000

Result

2000

25

- D Sample Diluted Due to Matrix
- H Holding times for preparation or analysis exceeded
- ND Not Detected at the Reporting Limit
- PQL Practical Quanitative Limit
- B Analyte detected in the associated Method Blank

SeqNo: 3210415

LowLimit

72.3

37.7

%REC

101

200

Units: mg/Kg

137

212

%RPD

RPDLimit

Qual

HighLimit

- E Estimated value
- J Analyte detected below quantitation limits
- P Sample pH Not In Range
- RL Reporting Limit

Page 15 of 18

Hall Environmental Analysis Laboratory, Inc.

WO#: **2208251**

15-Aug-22

Client: Vertex Resources Services, Inc.

Project: Irish Hills Pipeline

Sample ID: mb-69269 SampType: MBLK TestCode: EPA Method 8015D: Gasoline Range

Client ID: PBS Batch ID: 69269 RunNo: 90070

Prep Date: 8/4/2022 Analysis Date: 8/6/2022 SeqNo: 3210417 Units: mg/Kg

Analyte Result PQL SPK value SPK Ref Val %REC LowLimit HighLimit %RPD RPDLimit Qual

Gasoline Range Organics (GRO) ND 5.0

Surr: BFB 1000 1000 103 37.7 212

Qualifiers:

Value exceeds Maximum Contaminant Level.

D Sample Diluted Due to Matrix

H Holding times for preparation or analysis exceeded

ND Not Detected at the Reporting Limit

PQL Practical Quanitative Limit

S % Recovery outside of range due to dilution or matrix interference

B Analyte detected in the associated Method Blank

E Estimated value

J Analyte detected below quantitation limits

P Sample pH Not In Range

RL Reporting Limit

Page 16 of 18

Hall Environmental Analysis Laboratory, Inc.

WO#: **2208251** *15-Aug-22*

Client: Vertex Resources Services, Inc.

Project: Irish Hills Pipeline

Sample ID: Ics-69272	Samp	ype: LC:	S	Tes	tCode: EF	les				
Client ID: LCSS	Batcl	n ID: 692	272	F	RunNo: 90	0068				
Prep Date: 8/4/2022	Analysis [Date: 8/6	6/2022	5	SeqNo: 32	210177	Units: mg/K	g		
Analyte	Result	PQL	SPK value	SPK Ref Val	%REC	LowLimit	HighLimit	%RPD	RPDLimit	Qual
Benzene	0.90	0.025	1.000	0	89.5	80	120			
Toluene	0.90	0.050	1.000	0	89.9	80	120			
Ethylbenzene	0.90	0.050	1.000	0	89.8	80	120			
Xylenes, Total	2.7	0.10	3.000	0	88.6	80	120			
Surr: 4-Bromofluorobenzene	0.85		1.000		84.5	70	130			
					30					

Sample ID: mb-69272	Samp1	уре: МЕ	BLK	Tes	tCode: EF	les				
Client ID: PBS	Batcl	n ID: 692	272	F	RunNo: 90	0068				
Prep Date: 8/4/2022	Analysis D	Date: 8/0	6/2022	5	SeqNo: 32	210178	Units: mg/K	g		
Analyte	Result	PQL	SPK value	SPK Ref Val	%REC	LowLimit	HighLimit	%RPD	RPDLimit	Qual
Benzene	ND	0.025								
Toluene	ND	0.050								
Ethylbenzene	ND	0.050								
Xylenes, Total	ND	0.10								
Surr: 4-Bromofluorobenzene	0.86		1.000		86.3	70	130			

Sample ID: 2208251-016ams	Samp	Гуре: МЅ	3	Tes	tCode: EF	les				
Client ID: \$\$22-07 0'	Batcl	h ID: 692	272	F	RunNo: 90	0068				
Prep Date: 8/4/2022	Analysis [Date: 8/ 0	6/2022	9	SeqNo: 32	210181	Units: mg/K	g		
Analyte	Result	PQL	SPK value	SPK Ref Val	%REC	LowLimit	HighLimit	%RPD	RPDLimit	Qual
Benzene	0.92	0.024	0.9579	0	95.9	68.8	120			
Toluene	0.94	0.048	0.9579	0	98.2	73.6	124			
Ethylbenzene	0.94	0.048	0.9579	0	98.6	72.7	129			
Xylenes, Total	2.8	0.096	2.874	0	97.8	75.7	126			
Surr: 4-Bromofluorobenzene	0.78		0.9579		81.4	70	130			

Sample ID: 2208251-016amsd	SampT	ype: MS	D	Tes	tCode: EF	les				
Client ID: \$\$22-07 0'	Batch	n ID: 692	272	F	RunNo: 90	8900				
Prep Date: 8/4/2022	Analysis D	ate: 8/6	5/2022	5	SeqNo: 32	210182	Units: mg/K	g		
Analyte	Result	PQL	SPK value	SPK Ref Val	%REC	LowLimit	HighLimit	%RPD	RPDLimit	Qual
Benzene	0.88	0.024	0.9625	0	91.2	68.8	120	4.57	20	
Toluene	0.89	0.048	0.9625	0	93.0	73.6	124	4.97	20	
Ethylbenzene	0.90	0.048	0.9625	0	93.6	72.7	129	4.79	20	
Xylenes, Total	2.7	0.096	2.887	0	92.6	75.7	126	5.01	20	
Surr: 4-Bromofluorobenzene	0.78		0.9625		81.1	70	130	0	0	

Qualifiers:

- Value exceeds Maximum Contaminant Level.
- D Sample Diluted Due to Matrix
- H Holding times for preparation or analysis exceeded
- ND Not Detected at the Reporting Limit
- PQL Practical Quanitative Limit
- S % Recovery outside of range due to dilution or matrix interference
- B Analyte detected in the associated Method Blank
- E Estimated value
- J Analyte detected below quantitation limits
- P Sample pH Not In Range
- RL Reporting Limit

Page 17 of 18

Hall Environmental Analysis Laboratory, Inc.

WO#: **2208251**

15-Aug-22

Client: Vertex Resources Services, Inc.

Project: Irish Hills Pipeline

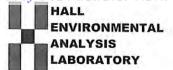
Sample ID: LCS-69269	Samp	Гуре: LC	s	Tes	tCode: EF	les				
Client ID: LCSS	Batcl	h ID: 692	269	F	RunNo: 90	0070				
Prep Date: 8/4/2022	Analysis [Date: 8/6	6/2022	9	SeqNo: 32	210465	Units: mg/K	g		
Analyte	Result	PQL	SPK value	SPK Ref Val	%REC	LowLimit	HighLimit	%RPD	RPDLimit	Qual
Benzene	0.96	0.025	1.000	0	96.0	80	120			
Toluene	0.99	0.050	1.000	0	99.1	80	120			
Ethylbenzene	0.99	0.050	1.000	0	98.6	80	120			
Xylenes, Total	3.0	0.10	3.000	0	98.6	80	120			
Surr: 4-Bromofluorobenzene	1.0		1.000		101	70	130			

Sample ID: mb-69269	Samp1	уре: МЕ	BLK	Tes	tCode: EF					
Client ID: PBS	Batcl	n ID: 692	269	F	RunNo: 90	0070				
Prep Date: 8/4/2022	Analysis D	Date: 8/ 0	6/2022	9	SeqNo: 32	210467	Units: mg/K	g		
Analyte	Result	PQL	SPK value	SPK Ref Val	%REC	LowLimit	HighLimit	%RPD	RPDLimit	Qual
Benzene	ND	0.025								
Toluene	ND	0.050								
Ethylbenzene	ND	0.050								
Xylenes, Total	ND	0.10								
Surr: 4-Bromofluorobenzene	0.99		1.000		99.1	70	130			

Qualifiers:

- Value exceeds Maximum Contaminant Level.
- D Sample Diluted Due to Matrix
- H Holding times for preparation or analysis exceeded
- ND Not Detected at the Reporting Limit
- PQL Practical Quanitative Limit
- S % Recovery outside of range due to dilution or matrix interference
- B Analyte detected in the associated Method Blank
- E Estimated value
- J Analyte detected below quantitation limits
- P Sample pH Not In Range
- RL Reporting Limit

Page 18 of 18



Hall Environmental Analysis Laboratory 4901 Hawkins NE Albuquerque, NM 87109

TEL: 505-345-3975 FAX: 505-345-4107 Website: www.hallenvironmental.com

Sample Log-In Check List

Client Name: Vertex Resources Services, Inc.			Work	Work Order Number: 2208251					RcptNo: 1	
Received By:	Juan Roja	as	8/4/202	2 7:04:00 AM	Л		Glean	ang)		
Completed By:	Completed By: Sean Livingston 8/4/202			2 7:04:00 AM Glaveny 2 8:47:09 AM			/	,		
Reviewed By:	Jn 8/	4/22						<i>—U</i> ,	1301-	
Chain of Cust	tody									
1. Is Chain of Custody complete?						V	No		Not Present	
2. How was the sample delivered?					Cou	<u>rier</u>				
Log In										
3. Was an attempt made to cool the samples?					Yes	V	No		NA 🗌	
4. Were all samples received at a temperature of >0° C to 6.0°C					Yes	V	No		NA 🗆	
5. Sample(s) in proper container(s)?					Yes	V	No			
6. Sufficient sample volume for indicated test(s)?					Yes	~	No			
7. Are samples (except VOA and ONG) properly preserved?					Yes		No			
8. Was preservative added to bottles?					Yes		No	V	NA 🗆	
9. Received at least 1 vial with headspace <1/4" for AQ VOA?					Yes		No		NA 🗹	
10. Were any sample containers received broken?					Yes		No	~	E. C	1
11. Does paperwork match bottle labels? (Note discrepancies on chain of custody)					Yes	V	No		# of preserved bottles checked for pH: (<2 o	or >12 unless noted)
12. Are matrices correctly identified on Chain of Custody?					Yes	V	No		Adjusted?	
13. Is it clear what analyses were requested?					Yes	V	No			
14. Were all holding times able to be met? (If no, notify customer for authorization.)					Yes	V	No		Checked by:	KPG 804.23
Special Handli	ng (if app	olicable)								
15. Was client notified of all discrepancies with this order?					Yes		No		NA 🗹	
Person I	Notified:			Date:						
By Who	ng:			Via:	_ eM	ail 🗌	Phone _	Fax	☐ In Person	
16. Additional ren	structions:									
17. Cooler Inform										
Cooler No	Temp °C	Condition	Seal Intact	Seal No	Seal D	ate	Signed	Bv	T	
1	1.1	Good		3-5,114	,		2.300	-,		
2	0.5	Good								

Chain-of-Custody Record	l urn-Around Time:		
Client: Veryex	Standard KRush S Oury	HALL ENVIRONMENTA	CONMENTAL ABODATOD
(COF Chase Softs)			201220
Mailing Address:	Insh Hills Preding	4901 Hawkins NE - Albuquerque, NM 87109	87109
	Project #:		107
Phone #:	77-G-00716-01	Analysis	
email or Fax#:	Project Manager:	†*C	
QA/QC Package:	Monta Peoplin		
Accreditation: Az Compliance	Sampler:	282 (1) 2270 22,50	
□ Other	On Ice:	0 V (A)	
□ EDD (Type)	olers: 7	(GR bod 5 10 or talsa talsa talsa	
	Cooler Temp(including cF): 0 - 1/16. 2-1.) (°	ethocetics ethocetics www.833 Methocetics www.ethoc	
Date Time Matrix Sample Name	Container Preservative HEAL No. Trype and # Trype 72203251	2081 Pe 3081 Pe 3081 Pe 307 Ph 10 10 10 10 10 10 10 10 10 10 10 10 10	
Soil			
8-22-15:05 So:1 BH26-01 161	1 Few Soc	X	
8-3-21 15:15 Soil RH33-0! 18"	1 Jan	X	
15:25 BIA32-01 20'	h00		
00.00 BH31-03 01	\$\omega\$		
MINIOGIS BHAL-03 O	da		
	400		
1805 RAD-03 161	900		
04.00 BAD-CCH 0	500		
10:30 5833-01 01	010		
10 10-5532 / SEDI))0		
in		7	
Pate: Time: Relinquished by Sam Orion	Received by: Via: Date, Time	Remarks:	C. W. HOLD on
Relinquished by:			1 002,003,004
82 22 10 M. A.	Jan Marks	, CC. Mitegoin for ting Kepon	T wat, wit

S	JIN-OT	Chain-of-Custody Record	Scord	I urn-Around Time:	IIme:								
Client: Ve	Vertur			Standard Standard	Rush	n Spark		¥	HALL	I E	I V	RONM	HALL ENVIRONMENTAL ANALYSTS LABODATODY
(⊖00€) Mailing Address:	2	Love Southe)		Project Name:	1	- and and			www	hallenv	ironme	www.hallenvironmental.com	2
				Project #:	N N	3	4 -	1901 Hav	Hawkins NE	E - Alb	buquerq	4901 Hawkins NE - Albuquerque, NM 87109	60
Phone #:				776-(CO-311.00	1			040-030	Analy	Analysis Request	Request	
email or Fax#:	x#:			Project Manager	ager:			-		⁺O		(11	
QA/QC Package:	kage:	☐ Level 4 (Full Validation)	ll Validation)	Mourica	Perpor				SMIS	S '⁵Od		nəsdA\t	
Accreditation:		□ Az Compliance		Sampler:	Ach Man			280		O ⁵ '		uəs	
□ NELAC		□ Other		On Ice:	□ ¥es	ºN □		08/5			(A		
☐ EDD (Type)	(be)			# of Coolers: 2	2			əpi		_			
				Cooler Temp	Cooler Temp(including CF): 6-3	1/22/11 (°C		oite			_		
Date Time	le Matrix	ix Sample Name		Container Type and #	Preservative Type	6 346 2 = 0-15 HEAL NO.	\ X3T8 108:H9T	9081 Pe	M) BOE	3CRA 8	V) 0928	oO lstoT	
8-2300 10:40	40 Son		ران	Jan		013				10			
BILLIA MISO	30 Sol	SO-RESS N	O.	1 Jan		70	X 大			X			
8-2-22 1135	Social Social	1 SS31-06	,0	i start		510	X			×			
BY MICHO	NOS OF	10-cess 1	0 '	1 John		2)0	X			K			
97													
8-2-31 13:	13:10 Sou	BH21-03	18, 494	1 Jan		4,0							
SE-2-31 13:25		3	20' Hold	LJar		970							
Date: Time:		Relinquished by		Received by:	Via:	Date Time	Remarks:		T P	× ×	and	8H32-03 18 and 8H32-03 20	-02
Date: Time:	12	Relinquished by:	> /	Received by:	Via:	- 1	Breet	7	J	251	hase	Arrect Birll to GOG, Chase SOME	

15:05, BH22-01 16' – Please HOLD 15:15, BH22-01 18' – Please HOLD 15:25, BH22-01 20' – Please HOLD 13:00, BH22-03 14' – Please HOLD 13:05, BH22-03 16' – Please HOLD

Please let me know if you have any questions.

Thanks,

Lakin Pullman

Lakin Pullman Environmental Technician

Vertex Resource Services Inc. 3101 Boyd Drive Carlsbad, NM 88220

C 701,495,1722

www.vertex.ca Connect with LinkedIn

Confidentiality Notice: This message and any attachments are solely for the intended recipient and may contain confidential or privileged information. If you are not the intended recipient, any disclosure, copying, use, or distribution of the information included in this message and any attachment is prohibited. If you have received this communication in error, please notify us by reply email and immediately and permanently delete this message and any attachments. Thank you.



Hall Environmental Analysis Laboratory 4901 Hawkins NE Albuquerque, NM 87109 TEL: 505-345-3975 FAX: 505-345-4107 Website: www.hallenvironmental.com

August 16, 2022

Monica Peppin Vertex Resources Services, Inc. 3101 Boyd Drive Carlsbad, NM 88220 TEL: (505) 506-0040

FAX

RE: Irish Hills Pipeline OrderNo.: 2208416

Dear Monica Peppin:

Hall Environmental Analysis Laboratory received 24 sample(s) on 8/6/2022 for the analyses presented in the following report.

These were analyzed according to EPA procedures or equivalent. To access our accredited tests please go to www.hallenvironmental.com or the state specific web sites. In order to properly interpret your results, it is imperative that you review this report in its entirety. See the sample checklist and/or the Chain of Custody for information regarding the sample receipt temperature and preservation. Data qualifiers or a narrative will be provided if the sample analysis or analytical quality control parameters require a flag. When necessary, data qualifiers are provided on both the sample analysis report and the QC summary report, both sections should be reviewed. All samples are reported, as received, unless otherwise indicated. Lab measurement of analytes considered field parameters that require analysis within 15 minutes of sampling such as pH and residual chlorine are qualified as being analyzed outside of the recommended holding time.

Please don't hesitate to contact HEAL for any additional information or clarifications.

ADHS Cert #AZ0682 -- NMED-DWB Cert #NM9425 -- NMED-Micro Cert #NM0901

Sincerely,

Andy Freeman

Laboratory Manager

Indes

4901 Hawkins NE

Albuquerque, NM 87109

Date Reported: 8/16/2022

Hall Environmental Analysis Laboratory, Inc.

CLIENT: Vertex Resources Services, Inc.

Client Sample ID: BH22-12 0'

 Project:
 Irish Hills Pipeline
 Collection Date: 8/4/2022 9:40:00 AM

 Lab ID:
 2208416-001
 Matrix: SOIL
 Received Date: 8/6/2022 10:30:00 AM

Analyses	Result	RL Qu	ual Units	DF	Date Analyzed
EPA METHOD 8015M/D: DIESEL RANGE OR	GANICS				Analyst: DGH
Diesel Range Organics (DRO)	ND	15	mg/Kg	1	8/10/2022 9:34:45 PM
Motor Oil Range Organics (MRO)	ND	49	mg/Kg	1	8/10/2022 9:34:45 PM
Surr: DNOP	58.9	21-129	%Rec	1	8/10/2022 9:34:45 PM
EPA METHOD 8015D: GASOLINE RANGE					Analyst: BRM
Gasoline Range Organics (GRO)	ND	4.9	mg/Kg	1	8/10/2022 1:45:00 AM
Surr: BFB	87.7	37.7-212	%Rec	1	8/10/2022 1:45:00 AM
EPA METHOD 8021B: VOLATILES					Analyst: BRM
Benzene	ND	0.024	mg/Kg	1	8/10/2022 1:45:00 AM
Toluene	ND	0.049	mg/Kg	1	8/10/2022 1:45:00 AM
Ethylbenzene	ND	0.049	mg/Kg	1	8/10/2022 1:45:00 AM
Xylenes, Total	ND	0.097	mg/Kg	1	8/10/2022 1:45:00 AM
Surr: 4-Bromofluorobenzene	79.5	70-130	%Rec	1	8/10/2022 1:45:00 AM
EPA METHOD 300.0: ANIONS					Analyst: JMT
Chloride	ND	60	mg/Kg	20	8/11/2022 9:30:06 PM

Refer to the QC Summary report and sample login checklist for flagged QC data and preservation information.

Qualifiers:

- Value exceeds Maximum Contaminant Level.
- D Sample Diluted Due to Matrix
- H Holding times for preparation or analysis exceeded
- $ND \qquad Not \ Detected \ at \ the \ Reporting \ Limit$
- PQL Practical Quanitative Limit
- S % Recovery outside of range due to dilution or matrix interference
- B Analyte detected in the associated Method Blank
- E Estimated value
- J Analyte detected below quantitation limits
- P Sample pH Not In Range
- RL Reporting Limit

Page 1 of 31

Date Reported: 8/16/2022

Hall Environmental Analysis Laboratory, Inc.

CLIENT: Vertex Resources Services, Inc.

Client Sample ID: BH22-12 2'

 Project:
 Irish Hills Pipeline
 Collection Date: 8/4/2022 10:10:00 AM

 Lab ID:
 2208416-002
 Matrix: SOIL
 Received Date: 8/6/2022 10:30:00 AM

Analyses	Result	RL Qu	al Units	DF	Date Analyzed
EPA METHOD 8015M/D: DIESEL RANGE OR	GANICS				Analyst: DGH
Diesel Range Organics (DRO)	ND	15	mg/Kg	1	8/10/2022 9:50:24 PM
Motor Oil Range Organics (MRO)	ND	48	mg/Kg	1	8/10/2022 9:50:24 PM
Surr: DNOP	64.4	21-129	%Rec	1	8/10/2022 9:50:24 PM
EPA METHOD 8015D: GASOLINE RANGE					Analyst: BRM
Gasoline Range Organics (GRO)	ND	4.9	mg/Kg	1	8/10/2022 2:05:00 AM
Surr: BFB	85.9	37.7-212	%Rec	1	8/10/2022 2:05:00 AM
EPA METHOD 8021B: VOLATILES					Analyst: BRM
Benzene	ND	0.024	mg/Kg	1	8/10/2022 2:05:00 AM
Toluene	ND	0.049	mg/Kg	1	8/10/2022 2:05:00 AM
Ethylbenzene	ND	0.049	mg/Kg	1	8/10/2022 2:05:00 AM
Xylenes, Total	ND	0.098	mg/Kg	1	8/10/2022 2:05:00 AM
Surr: 4-Bromofluorobenzene	76.9	70-130	%Rec	1	8/10/2022 2:05:00 AM
EPA METHOD 300.0: ANIONS					Analyst: JMT
Chloride	930	60	mg/Kg	20	8/11/2022 10:07:20 PM

Refer to the QC Summary report and sample login checklist for flagged QC data and preservation information.

Qualifiers:

Value exceeds Maximum Contaminant Level.

D Sample Diluted Due to Matrix

H Holding times for preparation or analysis exceeded

ND Not Detected at the Reporting Limit

PQL Practical Quanitative Limit

S % Recovery outside of range due to dilution or matrix interference

B Analyte detected in the associated Method Blank

E Estimated value

J Analyte detected below quantitation limits

P Sample pH Not In Range

RL Reporting Limit

Page 2 of 31

Date Reported: 8/16/2022

Hall Environmental Analysis Laboratory, Inc.

CLIENT: Vertex Resources Services, Inc.

Client Sample ID: BH22-12 4'

Project: Irish Hills Pipeline
 Collection Date: 8/4/2022 10:15:00 AM

 Lab ID: 2208416-003
 Matrix: SOIL
 Received Date: 8/6/2022 10:30:00 AM

Analyses	Result	RL Qu	al Units	DF	Date Analyzed
EPA METHOD 8015M/D: DIESEL RANGE ORG	ANICS				Analyst: DGH
Diesel Range Organics (DRO)	ND	14	mg/Kg	1	8/10/2022 10:06:12 PM
Motor Oil Range Organics (MRO)	ND	48	mg/Kg	1	8/10/2022 10:06:12 PM
Surr: DNOP	78.6	21-129	%Rec	1	8/10/2022 10:06:12 PM
EPA METHOD 8015D: GASOLINE RANGE					Analyst: BRM
Gasoline Range Organics (GRO)	ND	4.9	mg/Kg	1	8/10/2022 2:24:00 AM
Surr: BFB	86.2	37.7-212	%Rec	1	8/10/2022 2:24:00 AM
EPA METHOD 8021B: VOLATILES					Analyst: BRM
Benzene	ND	0.025	mg/Kg	1	8/10/2022 2:24:00 AM
Toluene	ND	0.049	mg/Kg	1	8/10/2022 2:24:00 AM
Ethylbenzene	ND	0.049	mg/Kg	1	8/10/2022 2:24:00 AM
Xylenes, Total	ND	0.099	mg/Kg	1	8/10/2022 2:24:00 AM
Surr: 4-Bromofluorobenzene	78.5	70-130	%Rec	1	8/10/2022 2:24:00 AM
EPA METHOD 300.0: ANIONS					Analyst: JMT
Chloride	1400	60	mg/Kg	20	8/11/2022 11:09:23 PM

Refer to the QC Summary report and sample login checklist for flagged QC data and preservation information.

Qualifiers:

- Value exceeds Maximum Contaminant Level.
- D Sample Diluted Due to Matrix
- H Holding times for preparation or analysis exceeded
- $ND \qquad Not \ Detected \ at \ the \ Reporting \ Limit$
- PQL Practical Quanitative Limit
- S % Recovery outside of range due to dilution or matrix interference
- B Analyte detected in the associated Method Blank
- E Estimated value
- J Analyte detected below quantitation limits
- P Sample pH Not In Range
- RL Reporting Limit

Page 3 of 31

Date Reported: 8/16/2022

Hall Environmental Analysis Laboratory, Inc.

CLIENT: Vertex Resources Services, Inc. Client Sample ID: BH22-14 0'

Project: Irish Hills Pipeline **Collection Date:** 8/4/2022 10:50:00 AM 2208416-007 Lab ID: Matrix: SOIL Received Date: 8/6/2022 10:30:00 AM

Analyses	Result	RL Qu	al Units	DF	Date Analyzed
EPA METHOD 8015M/D: DIESEL RANGE OR	GANICS				Analyst: DGH
Diesel Range Organics (DRO)	ND	15	mg/Kg	1	8/10/2022 11:10:13 PM
Motor Oil Range Organics (MRO)	ND	48	mg/Kg	1	8/10/2022 11:10:13 PM
Surr: DNOP	44.2	21-129	%Rec	1	8/10/2022 11:10:13 PM
EPA METHOD 8015D: GASOLINE RANGE					Analyst: BRM
Gasoline Range Organics (GRO)	ND	4.8	mg/Kg	1	8/10/2022 3:43:00 AM
Surr: BFB	84.8	37.7-212	%Rec	1	8/10/2022 3:43:00 AM
EPA METHOD 8021B: VOLATILES					Analyst: BRM
Benzene	ND	0.024	mg/Kg	1	8/10/2022 3:43:00 AM
Toluene	ND	0.048	mg/Kg	1	8/10/2022 3:43:00 AM
Ethylbenzene	ND	0.048	mg/Kg	1	8/10/2022 3:43:00 AM
Xylenes, Total	ND	0.096	mg/Kg	1	8/10/2022 3:43:00 AM
Surr: 4-Bromofluorobenzene	77.4	70-130	%Rec	1	8/10/2022 3:43:00 AM
EPA METHOD 300.0: ANIONS					Analyst: JMT
Chloride	ND	60	mg/Kg	20	8/12/2022 1:13:27 AM

Refer to the QC Summary report and sample login checklist for flagged QC data and preservation information.

Qualifiers:

Value exceeds Maximum Contaminant Level.

D Sample Diluted Due to Matrix

Н Holding times for preparation or analysis exceeded

ND Not Detected at the Reporting Limit

Practical Quanitative Limit

% Recovery outside of range due to dilution or matrix interference

Analyte detected in the associated Method Blank

Е Estimated value

J Analyte detected below quantitation limits

Sample pH Not In Range

Page 7 of 31 RL Reporting Limit

Date Reported: 8/16/2022

Hall Environmental Analysis Laboratory, Inc.

CLIENT: Vertex Resources Services, Inc. Client Sample ID: BH22-14 2'

 Project:
 Irish Hills Pipeline
 Collection Date: 8/4/2022 10:55:00 AM

 Lab ID:
 2208416-008
 Matrix: SOIL
 Received Date: 8/6/2022 10:30:00 AM

Analyses	Result	RL Qu	al Units	DF	Date Analyzed
EPA METHOD 8015M/D: DIESEL RANGE OF	RGANICS				Analyst: DGH
Diesel Range Organics (DRO)	ND	15	mg/Kg	1	8/10/2022 11:25:57 PM
Motor Oil Range Organics (MRO)	ND	49	mg/Kg	1	8/10/2022 11:25:57 PM
Surr: DNOP	55.0	21-129	%Rec	1	8/10/2022 11:25:57 PM
EPA METHOD 8015D: GASOLINE RANGE					Analyst: BRM
Gasoline Range Organics (GRO)	ND	4.9	mg/Kg	1	8/10/2022 4:03:00 AM
Surr: BFB	86.9	37.7-212	%Rec	1	8/10/2022 4:03:00 AM
EPA METHOD 8021B: VOLATILES					Analyst: BRM
Benzene	ND	0.025	mg/Kg	1	8/10/2022 4:03:00 AM
Toluene	ND	0.049	mg/Kg	1	8/10/2022 4:03:00 AM
Ethylbenzene	ND	0.049	mg/Kg	1	8/10/2022 4:03:00 AM
Xylenes, Total	ND	0.099	mg/Kg	1	8/10/2022 4:03:00 AM
Surr: 4-Bromofluorobenzene	78.0	70-130	%Rec	1	8/10/2022 4:03:00 AM
EPA METHOD 300.0: ANIONS					Analyst: JMT
Chloride	1000	59	mg/Kg	20	8/12/2022 1:25:51 AM

Refer to the QC Summary report and sample login checklist for flagged QC data and preservation information.

Qualifiers:

- Value exceeds Maximum Contaminant Level.
- D Sample Diluted Due to Matrix
- H Holding times for preparation or analysis exceeded
- $ND \qquad Not \ Detected \ at \ the \ Reporting \ Limit$
- PQL Practical Quanitative Limit
- S % Recovery outside of range due to dilution or matrix interference
- B Analyte detected in the associated Method Blank
- E Estimated value
- J Analyte detected below quantitation limits
- P Sample pH Not In Range
- RL Reporting Limit

Page 8 of 31

Date Reported: 8/16/2022

Hall Environmental Analysis Laboratory, Inc.

CLIENT: Vertex Resources Services, Inc.

Client Sample ID: BH22-14 4'

 Project:
 Irish Hills Pipeline
 Collection Date: 8/4/2022 11:00:00 AM

 Lab ID:
 2208416-009
 Matrix: SOIL
 Received Date: 8/6/2022 10:30:00 AM

Analyses	Result	RL Qu	al Units	DF	Date Analyzed
EPA METHOD 8015M/D: DIESEL RANGE ORG	GANICS				Analyst: SB
Diesel Range Organics (DRO)	ND	15	mg/Kg	1	8/9/2022 1:23:06 PM
Motor Oil Range Organics (MRO)	ND	49	mg/Kg	1	8/9/2022 1:23:06 PM
Surr: DNOP	82.1	21-129	%Rec	1	8/9/2022 1:23:06 PM
EPA METHOD 8015D: GASOLINE RANGE					Analyst: BRM
Gasoline Range Organics (GRO)	ND	4.9	mg/Kg	1	8/9/2022 10:56:37 PM
Surr: BFB	101	37.7-212	%Rec	1	8/9/2022 10:56:37 PM
EPA METHOD 8021B: VOLATILES					Analyst: BRM
Benzene	ND	0.024	mg/Kg	1	8/9/2022 10:56:37 PM
Toluene	ND	0.049	mg/Kg	1	8/9/2022 10:56:37 PM
Ethylbenzene	ND	0.049	mg/Kg	1	8/9/2022 10:56:37 PM
Xylenes, Total	ND	0.097	mg/Kg	1	8/9/2022 10:56:37 PM
Surr: 4-Bromofluorobenzene	99.8	70-130	%Rec	1	8/9/2022 10:56:37 PM
EPA METHOD 300.0: ANIONS					Analyst: JMT
Chloride	1000	60	mg/Kg	20	8/12/2022 1:38:15 AM

Refer to the QC Summary report and sample login checklist for flagged QC data and preservation information.

Qualifiers:

- Value exceeds Maximum Contaminant Level.
- D Sample Diluted Due to Matrix
- H Holding times for preparation or analysis exceeded
- $ND \qquad Not \ Detected \ at \ the \ Reporting \ Limit$
- PQL Practical Quanitative Limit
- S % Recovery outside of range due to dilution or matrix interference
- B Analyte detected in the associated Method Blank
- E Estimated value
- J Analyte detected below quantitation limits
- P Sample pH Not In Range
- RL Reporting Limit

Page 9 of 31

Hall Environmental Analysis Laboratory, Inc.

16-Aug-22

2208416

WO#:

Client: Vertex Resources Services, Inc.

Project: Irish Hills Pipeline

Sample ID: MB-69429 SampType: mblk TestCode: EPA Method 300.0: Anions

Client ID: PBS Batch ID: 69429 RunNo: 90190

Prep Date: 8/11/2022 Analysis Date: 8/11/2022 SeqNo: 3217678 Units: mg/Kg

Analyte Result PQL SPK value SPK Ref Val %REC LowLimit HighLimit %RPD RPDLimit Qual

Chloride ND 1.5

Sample ID: LCS-69429 SampType: Ics TestCode: EPA Method 300.0: Anions

Client ID: LCSS Batch ID: 69429 RunNo: 90190

Prep Date: 8/11/2022 Analysis Date: 8/11/2022 SeqNo: 3217679 Units: mg/Kg

Analyte Result PQL SPK value SPK Ref Val %REC LowLimit HighLimit %RPD RPDLimit Qual

Chloride 14 1.5 15.00 0 90.9 90 110

Sample ID: MB-69438 SampType: mblk TestCode: EPA Method 300.0: Anions

Client ID: PBS Batch ID: 69438 RunNo: 90190

Prep Date: **8/11/2022** Analysis Date: **8/11/2022** SeqNo: **3217680** Units: **mg/Kg**

Analyte Result PQL SPK value SPK Ref Val %REC LowLimit HighLimit %RPD RPDLimit Qual

Chloride ND 1.5

Sample ID: LCS-69438 SampType: Ics TestCode: EPA Method 300.0: Anions

Client ID: LCSS Batch ID: 69438 RunNo: 90190

Prep Date: 8/11/2022 Analysis Date: 8/11/2022 SeqNo: 3217681 Units: mg/Kg

Analyte Result PQL SPK value SPK Ref Val %REC LowLimit HighLimit %RPD RPDLimit Qual

Chloride 14 1.5 15.00 0 96.1 90 110

Sample ID: MB-69449 SampType: mblk TestCode: EPA Method 300.0: Anions

Client ID: PBS Batch ID: 69449 RunNo: 90187

Prep Date: 8/11/2022 Analysis Date: 8/11/2022 SeqNo: 3217872 Units: mg/Kg

Analyte Result PQL SPK value SPK Ref Val %REC LowLimit HighLimit %RPD RPDLimit Qual

Chloride ND 1.5

Sample ID: LCS-69449 SampType: Ics TestCode: EPA Method 300.0: Anions

Client ID: LCSS Batch ID: 69449 RunNo: 90187

Prep Date: 8/11/2022 Analysis Date: 8/11/2022 SeqNo: 3217873 Units: mg/Kg

Analyte Result PQL SPK value SPK Ref Val %REC LowLimit HighLimit %RPD RPDLimit Qual

Chloride 15 1.5 15.00 0 100 90 110

Qualifiers:

Value exceeds Maximum Contaminant Level

D Sample Diluted Due to Matrix

H Holding times for preparation or analysis exceeded

ND Not Detected at the Reporting Limit

PQL Practical Quanitative Limit

S % Recovery outside of range due to dilution or matrix interference

B Analyte detected in the associated Method Blank

E Estimated value

J Analyte detected below quantitation limits

P Sample pH Not In Range

RL Reporting Limit

Page 25 of 31

Hall Environmental Analysis Laboratory, Inc.

WO#: **2208416**

16-Aug-22

Client: Vertex Resources Services, Inc.

Project: Irish Hills Pipeline

Sample ID: 2208416-010AMS	SampT	ype: MS		Tes	tCode: El	PA Method	8015M/D: Die	esel Range	e Organics	
Client ID: BH22-15 0'	Batch	n ID: 693	40	F	RunNo: 9	0104				
Prep Date: 8/8/2022	Analysis D	ate: 8/9	0/2022	\$	SeqNo: 3	212915	Units: mg/K	(g		
Analyte	Result	PQL	SPK value	SPK Ref Val	%REC	LowLimit	HighLimit	%RPD	RPDLimit	Qual
Diesel Range Organics (DRO)	40	14	47.66	0	83.0	36.1	154			
Surr: DNOP	3.7		4.766		77.1	21	129			
Sample ID: 2208416-010AMSI) SampT	ype: MS	D	Tes	tCode: El	PA Method	8015M/D: Die	esel Range	e Organics	
Oliver ID Bulgo 45 of	5			_						

Client ID: BH22-15 0'	Batch	ID: 69 :	340	R	RunNo: 9	0104				
Prep Date: 8/8/2022	Analysis D	ate: 8/	9/2022	S	SeqNo: 3	212916	Units: mg/K	(g		
Analyte	Result	PQL	SPK value	SPK Ref Val	%REC	LowLimit	HighLimit	%RPD	RPDLimit	Qual
Diesel Range Organics (DRO)	34	15	49.07	0	69.1	36.1	154	15.3	33.9	

Sample ID: LCS-69340	SampT	ype: LC	S	Tes	tCode: El	PA Method	8015M/D: Die	esel Range	e Organics	
Client ID: LCSS	Batch	ID: 69 :	340	R	tunNo: 9	0104				
Prep Date: 8/8/2022	Analysis D	ate: 8/	9/2022	S	SeqNo: 3	212922	Units: mg/K	(g		
Analyte	Result	PQL	SPK value	SPK Ref Val	%REC	LowLimit	HighLimit	%RPD	RPDLimit	Qual
Diesel Range Organics (DRO)	45	15	50.00	0	89.3	64.4	127			
Surr: DNOP	4.6		5.000		91.3	21	129			

Sample ID: MB-69340	SampT	уре: МЕ	BLK	Tes	tCode: El	PA Method	8015M/D: Die	esel Range	e Organics	
Client ID: PBS	Batch	ID: 69 :	340	F	RunNo: 9 0	0104				
Prep Date: 8/8/2022	Analysis D	ate: 8/	9/2022	8	SeqNo: 3	212924	Units: mg/K	(g		
Analyte	Result	PQL	SPK value	SPK Ref Val	%REC	LowLimit	HighLimit	%RPD	RPDLimit	Qual
Diesel Range Organics (DRO)	ND	15								
Motor Oil Range Organics (MRO)	ND	50								
Surr: DNOP	9.8		10.00		98.4	21	129			

Sample ID: MB-69368	SampT	ype: ME	BLK	Tes	tCode: El	PA Method	8015M/D: Die	esel Rang	e Organics	
Client ID: PBS	Batch	h ID: 69	368	F	RunNo: 9	0146				
Prep Date: 8/9/2022	Analysis D	Date: 8/	10/2022	5	SeqNo: 3	216082	Units: mg/k	(g		
Analyte	Result	PQL	SPK value	SPK Ref Val	%REC	LowLimit	HighLimit	%RPD	RPDLimit	Qual
Diesel Range Organics (DRO)	ND	15								
Motor Oil Range Organics (MRO)	ND	50								
Surr: DNOP	15		10.00		147	21	129			S

Qualifiers:

- Value exceeds Maximum Contaminant Level.
- D Sample Diluted Due to Matrix
- H Holding times for preparation or analysis exceeded
- ND Not Detected at the Reporting Limit
- PQL Practical Quanitative Limit
- S % Recovery outside of range due to dilution or matrix interference
- B Analyte detected in the associated Method Blank
- E Estimated value
- J Analyte detected below quantitation limits
- P Sample pH Not In Range
- RL Reporting Limit

Page 26 of 31

Hall Environmental Analysis Laboratory, Inc.

WO#: **2208416 16-Aug-22**

Client: Vertex Resources Services, Inc.

Project: Irish Hills Pipeline

Sample ID: LCS-69368 SampType: LCS TestCode: EPA Method 8015M/D: Diesel Range Organics

Client ID: LCSS Batch ID: 69368 RunNo: 90146

Prep Date: 8/9/2022 Analysis Date: 8/10/2022 SeqNo: 3216083 Units: mg/Kg

PQL SPK value SPK Ref Val %REC HighLimit %RPD **RPDLimit** Analyte Result LowLimit Qual Diesel Range Organics (DRO) 15 0 41 50.00 82.4 64.4 127

Surr: DNOP 4.4 5.000 88.1 21 129

Sample ID: MB-69457 SampType: MBLK TestCode: EPA Method 8015M/D: Diesel Range Organics

Client ID: PBS Batch ID: 69457 RunNo: 90218

Prep Date: 8/12/2022 Analysis Date: 8/12/2022 SeqNo: 3218061 Units: %Rec

Analyte Result PQL SPK value SPK Ref Val %REC LowLimit HighLimit %RPD RPDLimit Qual Surr: DNOP 9.7 10.00 97.3 21 129

Sample ID: LCS-69457 SampType: LCS TestCode: EPA Method 8015M/D: Diesel Range Organics

Client ID: LCSS Batch ID: 69457 RunNo: 90218

Prep Date: 8/12/2022 Analysis Date: 8/12/2022 SeqNo: 3218062 Units: %Rec

Analyte Result PQL SPK value SPK Ref Val %REC LowLimit HighLimit %RPD RPDLimit Qual Surr: DNOP 4.7 5.000 94.3 21 129

Qualifiers:

- Value exceeds Maximum Contaminant Level.
- D Sample Diluted Due to Matrix
- H Holding times for preparation or analysis exceeded
- ND Not Detected at the Reporting Limit
- PQL Practical Quanitative Limit
- S % Recovery outside of range due to dilution or matrix interference
- B Analyte detected in the associated Method Blank
- E Estimated value
- J Analyte detected below quantitation limits
- P Sample pH Not In Range
- RL Reporting Limit

Page 27 of 31

Hall Environmental Analysis Laboratory, Inc.

WO#: 2208416 16-Aug-22

Client: Vertex Resources Services, Inc.

Project: Irish Hills Pipeline

Sample ID: Ics-69324 SampType: LCS TestCode: EPA Method 8015D: Gasoline Range

Client ID: LCSS Batch ID: 69324 RunNo: 90133

Prep Date: 8/8/2022 Analysis Date: 8/9/2022 SeqNo: 3213247 Units: mq/Kq

SPK value SPK Ref Val %RPD **RPDLimit** Analyte Result PQL %REC LowLimit HighLimit Qual Gasoline Range Organics (GRO) 25 5.0 25.00 Λ 99.0 72.3 137

Surr: BFB 1900 1000 188 37.7 212

Sample ID: mb-69324 SampType: MBLK TestCode: EPA Method 8015D: Gasoline Range

Client ID: PBS Batch ID: 69324 RunNo: 90133

Prep Date: 8/8/2022 Analysis Date: 8/9/2022 SeqNo: 3213248 Units: mg/Kg

Analyte Result PQL SPK value SPK Ref Val %REC LowLimit HighLimit %RPD **RPDLimit** Qual Gasoline Range Organics (GRO) ND 5.0

Surr: BFB 860 1000 86.4 37.7 212

Sample ID: 2208416-009ams SampType: MS TestCode: EPA Method 8015D: Gasoline Range

Client ID: BH22-14 4' Batch ID: 69333 RunNo: 90135

Prep Date: 8/8/2022 Analysis Date: 8/9/2022 SeqNo: 3213390 Units: mg/Kg

SPK value SPK Ref Val %REC %RPD **RPDLimit** Analyte Result POI LowLimit HighLimit Qual Gasoline Range Organics (GRO) 29 4.9 24.68 0 119 70 130 Surr: BFB 987.2 S 2200 221 37.7 212

TestCode: EPA Method 8015D: Gasoline Range Sample ID: 2208416-009amsd SampType: MSD Client ID: BH22-14 4' Batch ID: 69333 RunNo: 90135

Prep Date: 8/8/2022 Analysis Date: 8/9/2022 SeqNo: 3213391 Units: mg/Kg

SPK value SPK Ref Val %REC HighLimit %RPD **RPDLimit** Result PQL LowLimit Qual Gasoline Range Organics (GRO) 29 4.9 0 118 70 2.98 24 27 130 20 Surr: BFB 2100 970.9 221 37.7 212 0 S 0

Sample ID: LCS-69333 SampType: LCS TestCode: EPA Method 8015D: Gasoline Range Client ID: LCSS Batch ID: 69333 RunNo: 90135

Prep Date: 8/8/2022 Analysis Date: 8/9/2022 SeqNo: 3213405 Units: mg/Kg

Result **PQL** SPK value SPK Ref Val %REC LowLimit HighLimit %RPD **RPDLimit** Qual Gasoline Range Organics (GRO) 25 5.0 0 101 72.3 25.00 137 Surr: BFB 2000 1000 202 37.7 212

Sample ID: mb-69333 TestCode: EPA Method 8015D: Gasoline Range SampType: MBLK

Client ID: PBS Batch ID: 69333 RunNo: 90135

Prep Date: Units: mg/Kg 8/8/2022 Analysis Date: 8/9/2022 SeqNo: 3213406

HighLimit SPK value SPK Ref Val %REC %RPD **RPDLimit** Analyte Result PQL LowLimit Qual

Qualifiers:

- Value exceeds Maximum Contaminant Level
- D Sample Diluted Due to Matrix
- Holding times for preparation or analysis exceeded Н
- Not Detected at the Reporting Limit
- PQL Practical Quanitative Limit
- % Recovery outside of range due to dilution or matrix interference
- Analyte detected in the associated Method Blank
- Estimated value
- Analyte detected below quantitation limits
- Sample pH Not In Range
- RL Reporting Limit

Page 28 of 31

Hall Environmental Analysis Laboratory, Inc.

WO#: **2208416**

16-Aug-22

Client: Vertex Resources Services, Inc.

Project: Irish Hills Pipeline

Sample ID: mb-69333 SampType: MBLK TestCode: EPA Method 8015D: Gasoline Range

Client ID: PBS Batch ID: 69333 RunNo: 90135

Prep Date: 8/8/2022 Analysis Date: 8/9/2022 SeqNo: 3213406 Units: mg/Kg

Analyte Result PQL SPK value SPK Ref Val %REC LowLimit HighLimit %RPD RPDLimit Qual

Gasoline Range Organics (GRO) ND 5.0

Surr: BFB 1000 1000 101 37.7 212

Qualifiers:

Value exceeds Maximum Contaminant Level.

D Sample Diluted Due to Matrix

H Holding times for preparation or analysis exceeded

ND Not Detected at the Reporting Limit

PQL Practical Quanitative Limit

B Analyte detected in the associated Method Blank

E Estimated value

J Analyte detected below quantitation limits

P Sample pH Not In Range

RL Reporting Limit

Page 29 of 31

Hall Environmental Analysis Laboratory, Inc.

WO#: **2208416 16-Aug-22**

Client: Vertex Resources Services, Inc.

Project: Irish Hills Pipeline

Sample ID: Ics-69324	SampT	ype: LC	S	Tes	tCode: El	PA Method	8021B: Volat	tiles		
Client ID: LCSS	Batcl	n ID: 69 :	324	F	RunNo: 9	0133				
Prep Date: 8/8/2022	Analysis D	Date: 8/	9/2022	8	SeqNo: 3	213295	Units: mg/K	(g		
Analyte	Result	PQL	SPK value	SPK Ref Val	%REC	LowLimit	HighLimit	%RPD	RPDLimit	Qual
Benzene	0.83	0.025	1.000	0	82.8	80	120			
Toluene	0.83	0.050	1.000	0	83.2	80	120			
Ethylbenzene	0.82	0.050	1.000	0	82.2	80	120			
Xylenes, Total	2.4	0.10	3.000	0	81.2	80	120			
Surr: 4-Bromofluorobenzene	0.77		1.000		77.2	70	130			

Sample ID: mb-69324	SampT	ype: ME	BLK	Tes	tCode: El	PA Method	8021B: Volat	iles		
Client ID: PBS	Batch	n ID: 69 :	324	F	RunNo: 9	0133				
Prep Date: 8/8/2022	Analysis D	Date: 8/	9/2022	8	SeqNo: 3	213296	Units: mg/K	(g		
Analyte	Result	PQL	SPK value	SPK Ref Val	%REC	LowLimit	HighLimit	%RPD	RPDLimit	Qual
Benzene	ND	0.025								
Toluene	ND	0.050								
Ethylbenzene	ND	0.050								
Xylenes, Total	ND	0.10								
Surr: 4-Bromofluorobenzene	0.77		1.000		77.0	70	130			

Sample ID: 2208416-010ams	SampT	ype: MS	;	Tes	tCode: El	PA Method	8021B: Volat	iles		
Client ID: BH22-15 0'	Batch	1D: 69 3	333	F	RunNo: 90	0135				
Prep Date: 8/8/2022	Analysis D	ate: 8/	10/2022	8	SeqNo: 3	213409	Units: mg/K	(g		
Analyte	Result	PQL	SPK value	SPK Ref Val	%REC	LowLimit	HighLimit	%RPD	RPDLimit	Qual
Benzene	1.0	0.025	0.9862	0	104	68.8	120			
Toluene	1.1	0.049	0.9862	0.01226	109	73.6	124			
Ethylbenzene	1.1	0.049	0.9862	0	112	72.7	129			
Xylenes, Total	3.3	0.099	2.959	0	111	75.7	126			
Surr: 4-Bromofluorobenzene	1.0		0.9862		102	70	130			

Sample ID: 2208416-010amsd	SampT	ype: MS	SD.	Tes	tCode: El	PA Method	8021B: Volat	iles		
Client ID: BH22-15 0'	Batch	n ID: 69 3	333	F	RunNo: 9	0135				
Prep Date: 8/8/2022	Analysis D	oate: 8/	10/2022	S	SeqNo: 3	213410	Units: mg/K	(g		
Analyte	Result	PQL	SPK value	SPK Ref Val	%REC	LowLimit	HighLimit	%RPD	RPDLimit	Qual
Benzene	0.97	0.025	0.9804	0	98.8	68.8	120	5.44	20	
Toluene	1.0	0.049	0.9804	0.01226	104	73.6	124	5.20	20	
Ethylbenzene	1.0	0.049	0.9804	0	107	72.7	129	4.85	20	
Xylenes, Total	3.1	0.098	2.941	0	106	75.7	126	4.90	20	
Surr: 4-Bromofluorobenzene	1.0		0.9804		104	70	130	0	0	

Qualifiers:

- Value exceeds Maximum Contaminant Level.
- D Sample Diluted Due to Matrix
- H Holding times for preparation or analysis exceeded
- ND Not Detected at the Reporting Limit
- PQL Practical Quanitative Limit
- S % Recovery outside of range due to dilution or matrix interference
- B Analyte detected in the associated Method Blank
- E Estimated value
- J Analyte detected below quantitation limits
- P Sample pH Not In Range
- RL Reporting Limit

Page 30 of 31

Hall Environmental Analysis Laboratory, Inc.

WO#: **2208416**

16-Aug-22

Client: Vertex Resources Services, Inc.

Project: Irish Hills Pipeline

Sample ID: Ics-69333	SampT	ype: LC	s	Tes	tCode: El	PA Method	8021B: Volat	iles		
Client ID: LCSS	Batch	n ID: 69 3	333	F	RunNo: 9	0135				
Prep Date: 8/8/2022	Analysis D	Date: 8/	9/2022	S	SeqNo: 3	213423	Units: mg/K	(g		
Analyte	Result	PQL	SPK value	SPK Ref Val	%REC	LowLimit	HighLimit	%RPD	RPDLimit	Qual
Benzene	0.91	0.025	1.000	0	90.9	80	120			
Toluene	0.94	0.050	1.000	0	94.1	80	120			
Ethylbenzene	0.94	0.050	1.000	0	93.6	80	120			
Xylenes, Total	2.8	0.10	3.000	0	93.5	80	120			
Surr: 4-Bromofluorobenzene	1.0		1.000		102	70	130			

Sample ID: mb-69333	Samp	Гуре: МЕ	BLK	Tes	tCode: E	PA Method	8021B: Volat	tiles		
Client ID: PBS	Batc	h ID: 69	333	F	RunNo: 9	0135				
Prep Date: 8/8/2022	Analysis [Date: 8/	9/2022	8	SeqNo: 3	213424	Units: mg/k	(g		
Analyte	Result	PQL	SPK value	SPK Ref Val	%REC	LowLimit	HighLimit	%RPD	RPDLimit	Qual
Benzene	ND	0.025								
Toluene	ND	0.050								
Ethylbenzene	ND	0.050								
Xylenes, Total	ND	0.10								
Surr: 4-Bromofluorobenzene	0.99		1.000		99.0	70	130			

Qualifiers:

- Value exceeds Maximum Contaminant Level.
- D Sample Diluted Due to Matrix
- H Holding times for preparation or analysis exceeded
- ND Not Detected at the Reporting Limit
- PQL Practical Quanitative Limit
- B Analyte detected in the associated Method Blank
- E Estimated value
- J Analyte detected below quantitation limits
- P Sample pH Not In Range
- RL Reporting Limit

Page 31 of 31



Hall Environmental Analysis Laboratory 4901 Hawkins NE Albuquerque, NM 87109

TEL: 505-345-3975 FAX: 505-345-4107 Website: www.hallenvironmental.com

Sample Log-In Check List

Client Name:	Vertex Res Services,		Work	Order Numbe	r: 22084	116			RcptNo: 1	
Received By:	Tracy Ca	sarrubias	8/6/202	2 10:30:00 AM	1					
Completed By:	Tracy Ca	sarrubias	8/6/202	2 12:17:35 PM	1					
Reviewed By:		V (23 8								
Chain of Cu	stody									
1. Is Chain of 0	Custody comp	olete?			Yes	V	No		Not Present	
2. How was the	e sample deli	vered?			Courie	<u>er</u>				
Log In										
3. Was an atte	mpt made to	cool the samp	ples?		Yes [V	No		NA 🗆	
4. Were all sam	nples received	d at a tempera	ature of >0° C t	to 6.0°C	Yes [V	No		NA 🗆	
5. Sample(s) in	proper conta	niner(s)?			Yes [~	No			
6. Sufficient sar	mple volume	for indicated t	test(s)?		Yes [/	No			
7. Are samples				ed?	Yes V	/	No			
8. Was preserv					Yes [No	V	NA 🗆	
9. Received at I	east 1 vial wi	th headspace	<1/4" for AQ V	OA?	Yes [No		NA ☑	
10. Were any sa	mple contain	ers received l	broken?		Yes [No	V	# of preserved	
11. Does paperw (Note discrep			y)		Yes 🖸	7	No		bottles checked for pH: (<2 or >12 unless noted)	_
12. Are matrices	correctly ider	ntified on Cha	in of Custody?		Yes 🔽		No l		Adjusted?	
13. Is it clear wha		and the second	1?		Yes V		No		10 0 6 6 122	
14. Were all hold (If no, notify o)		Yes 🔽		No l		Checked by: 118/8/22	
Special Hand	ling (if app	olicable)								
15. Was client n	otified of all d	iscrepancies	with this order?		Yes [No		NA 🗹	
Persor	Notified:			Date:		_		-		
By Wh	om:			Via: [_ eMail		Phone [Fax	☐ In Person	
Regard	ding:									
Client	nstructions:									
16. Additional re	emarks:									
17. Cooler Info	rmation									
Cooler No	The second secon	Condition	Seal Intact	Seal No S	Seal Date	е	Signed B	y		
1	3.7	Good	Yes				7			
2	4.5	Good	Yes							

Page 1 of 1

Chain	-of-Cu	Chain-of-Custody Record	Turn-Around T	ound Time:			Ì		N N	0	FNVTDONMENT	eceived
Client: //p/	X	ď	X Standard	ndard d Rush	n 500m		•	AAL	SIS	A	ANALYSTS LABORATOR	10
9		NOW, SOMPO	Project Name:	5			>	www.hallenvironmental.com	nvironn	ental.cc	mo	7
Mailing Address:		5	TMEH	h HAMIS PREUMO	UMP	4901	4901 Hawkins NE	1	Albuque	rque, N	Albuquerque, NM 87109	4/25
			Project #:	2		Tel. 5	505-345-3975		Fax 5	505-345-4107	4107	5/202
Phone #:			1901	-0-911 AD-0				An	Analysis F	Request		3 3:
email or Fax#:			Project	Project Manager:					⊅ ∩((ţu		10. .
QA/QC Package:		(vojtobilo/Viling) A lovo I in	Monyton	en leggin		AM \	SVVIC		S ԠOd	əsqV		36 PM
Organization		- rever + (i uii vaiiuo				ВС			זי נ	quе		
Accreditation:	□ Az Co	☐ Az Compliance	Sampler:	TI FUILMAN	2	a /0	22.1		ON			
□ EDD (Type)			# of Coolers:	lers:	ON I	евс		tals	_			
			Cooler	Cooler Templinging CE1: 2 <	5 th 1- 27 (°C))a		.əM	_			
Ë			Container	Preservativ	+O.1 4.5°C	TEX / N PH:8018	DB (We	CRA 8 I	1, F, Br, 260 (VO	S70 (Sei iloO lsto		
-	S S	R#20-16 00-	"Speand"		916077	1 >	-	A	-			
8447 13:05	É	SHATT-10	1	2	77.0	ر الار الار			72			
4-4-32 13:10	19	RH13-16 4	19		\$10	\ \ X			18			
8-4-30 13:30	200	BHD3-17 0'			0	×						
1 13:35		B 1422-17 2			410							
(13:40)		RM20-17 4			010							
1430		BAH20-19 0	,		610							
14:36		BM30-18 2			070							
Chi-th		B MODG-18 4			140							
51:5		BH312-19 0			023							
15:20		BH22-19 2			520							
56:21			7		2	1 1		7				
Sa-20 06:30	Relinquished	ed by:	Received by:	ceived by: Via:	15/22 735	Direct bill to 60C, Chase Settle.	7	GOG	3	28 Se	He.	Page
Date: Time:	Relinquished by	ed by:	Received by:	1/1	Date Time 8/6/22 10:30	C. Me	Menita	Pedal	A N	Amor	Pedpin for Anoll Report.	127 of
	y, samples sub	If necessary, samples submitted to Hall Environmental may be subcontracted to other accredited laboratories. This serves as notice of this possibility. Any sub-contracted data will be clearly notated on the analytical report.	be subcontracted to	other accredited laboratori	ies. This serves as notice of this	possibility. Any s	ub-contrac	ted data wil	l be clearly	notated on	the analytical report.	162

Mailing Address:	9			d VRush	, 5 Day			_ <		MALL ENVI	NE		HALL ENVIRONMENTAL	AF
Mailing Address:		Ange Sextle,	Project Name:	;; -					MANAN	MANAW hallenvironmental com	Virginia de			-
		3	本一型十	I'm Hills - D. Dehille	24		4901	Hawk	4901 Hawkins NE	A P	hindire	III III III	- Albuquerdue NM 87109	. 4/2
			Project #:	- 3			Tel. 5	05-3	505-345-3975	.5	Fax	505-3	505-345-4107	3/202
Phone #:			0-378	10-31400						Ana		Request	est	23 3
email or Fax#:			Project Manager:	ager:		_	(0			†C			(11	L
QA/QC Package:		☐ Level 4 (Full Validation)	Menitar Peppin	Peppin		Z08) s	CB, ²		SWIS	S ԠOc			nəsdA\	:36 PM
	□ A7 Cc	☐ Az Compliance	Sampler.	Diall man					3072	J''2			eut	
	□ Other		On Ice:		No D					_			Pres	
☐ EDD (Type)			# of Coolers:	10000							_		ı) w	
			Cooler Temp(Including CF):	(Including CF): 3 =	Sto 2 - 37 (°C)	100							Olifor	
Date Time N	Matrix	Sample Name	Container Type and #	Preservative Type	HEAL No.	1	D8:머식 역 1808	N) 803	d sHA	ARDS 3, F, E	v) 09Z	2) 072	Otal Ci	
外的你不是	S	8#22-12 0°			1	1				-		700		
01:0	Fig	B.HA 13 11 1	1		700	1				1 ×				
8-4-14/10/15	Ser	B143-12 4'	1 Jan		\$00	X				X		H		
8-4-22 10:30	Ser	RH12-13 01	1 Jan		hoo	×				/				
1 10:35	-	B#22-13 21	,		NOT	- -	7	111		\				
01%01		BATO-13 4			700									
10:50		BA33-14 0"			£00									
10:55	_				300									
00:17		BH32-14 41			500			=						
11.30		8HD-18 0			010									
11:35	>	BH32-15 2			GLI		/			_				
M:40	7	14 51-CEN	>		012	7				>				
Time:	Religguished by	Mount	Received by:	Via:	SIS 730	Remarks.	ks:	·E	69	0	90	3	20	1 ug
Son Mae: Re	Relinquished by	ed by:	Received by:	Via; ee		S	¥	2	M	CC. M. Hoppin for Final Re	F	4	report	e 128 of



Hall Environmental Analysis Laboratory 4901 Hawkins NE Albuquerque, NM 87109 TEL: 505-345-3975 FAX: 505-345-4107 Website: www.hallenvironmental.com

April 06, 2023

Chance Dixon
Vertex Resources Services, Inc.
3101 Boyd Drive
Carlsbad, NM 88220
TEL: (505) 506-0040

FAX

RE: Irish Hill Area 2 OrderNo.: 2303E67

Dear Chance Dixon:

Hall Environmental Analysis Laboratory received 22 sample(s) on 3/30/2023 for the analyses presented in the following report.

These were analyzed according to EPA procedures or equivalent. To access our accredited tests please go to www.hallenvironmental.com or the state specific web sites. In order to properly interpret your results, it is imperative that you review this report in its entirety. See the sample checklist and/or the Chain of Custody for information regarding the sample receipt temperature and preservation. Data qualifiers or a narrative will be provided if the sample analysis or analytical quality control parameters require a flag. When necessary, data qualifiers are provided on both the sample analysis report and the QC summary report, both sections should be reviewed. All samples are reported, as received, unless otherwise indicated. Lab measurement of analytes considered field parameters that require analysis within 15 minutes of sampling such as pH and residual chlorine are qualified as being analyzed outside of the recommended holding time.

Please don't hesitate to contact HEAL for any additional information or clarifications.

ADHS Cert #AZ0682 -- NMED-DWB Cert #NM9425 -- NMED-Micro Cert #NM0901

Sincerely,

Andy Freeman

Laboratory Manager

Indes

4901 Hawkins NE

Albuquerque, NM 87109

Date Reported: 4/6/2023

Hall Environmental Analysis Laboratory, Inc.

CLIENT: Vertex Resources Services, Inc.

Client Sample ID: WES23-01 0-4'

 Project:
 Irish Hill Area 2
 Collection Date: 3/28/2023 9:00:00 AM

 Lab ID:
 2303E67-001
 Matrix: SOIL
 Received Date: 3/30/2023 7:30:00 AM

Analyses	Result	RL Qu	al Units	DF	Date Analyzed
EPA METHOD 8015M/D: DIESEL RANGE ORG	ANICS				Analyst: DGH
Diesel Range Organics (DRO)	ND	9.7	mg/Kg	1	4/3/2023 6:17:26 PM
Motor Oil Range Organics (MRO)	ND	49	mg/Kg	1	4/3/2023 6:17:26 PM
Surr: DNOP	69.5	69-147	%Rec	1	4/3/2023 6:17:26 PM
EPA METHOD 8015D: GASOLINE RANGE					Analyst: CCM
Gasoline Range Organics (GRO)	ND	5.0	mg/Kg	1	3/31/2023 10:24:00 PM
Surr: BFB	92.1	37.7-212	%Rec	1	3/31/2023 10:24:00 PM
EPA METHOD 8021B: VOLATILES					Analyst: CCM
Benzene	ND	0.025	mg/Kg	1	3/31/2023 10:24:00 PM
Toluene	ND	0.050	mg/Kg	1	3/31/2023 10:24:00 PM
Ethylbenzene	ND	0.050	mg/Kg	1	3/31/2023 10:24:00 PM
Xylenes, Total	ND	0.099	mg/Kg	1	3/31/2023 10:24:00 PM
Surr: 4-Bromofluorobenzene	88.1	70-130	%Rec	1	3/31/2023 10:24:00 PM
EPA METHOD 300.0: ANIONS					Analyst: SNS
Chloride	ND	60	mg/Kg	20	3/31/2023 12:58:17 PM

Refer to the QC Summary report and sample login checklist for flagged QC data and preservation information.

Qualifiers:

Value exceeds Maximum Contaminant Level.

D Sample Diluted Due to Matrix

H Holding times for preparation or analysis exceeded

ND Not Detected at the Reporting Limit

QL Practical Quanitative Limit

S % Recovery outside of standard limits. If undiluted results may be estimated.

B Analyte detected in the associated Method Blank

E Above Quantitation Range/Estimated Value

J Analyte detected below quantitation limits

P Sample pH Not In Range

RL Reporting Limit

Page 1 of 29

Date Reported: 4/6/2023

Hall Environmental Analysis Laboratory, Inc.

CLIENT: Vertex Resources Services, Inc.

Client Sample ID: WES23-02 0-4'

 Project:
 Irish Hill Area 2
 Collection Date: 3/28/2023 9:05:00 AM

 Lab ID:
 2303E67-002
 Matrix: SOIL
 Received Date: 3/30/2023 7:30:00 AM

Analyses	Result	RL Qu	al Units	DF	Date Analyzed
EPA METHOD 8015M/D: DIESEL RANGE OR	GANICS				Analyst: PRD
Diesel Range Organics (DRO)	ND	9.6	mg/Kg	1	4/1/2023 4:17:55 AM
Motor Oil Range Organics (MRO)	ND	48	mg/Kg	1	4/1/2023 4:17:55 AM
Surr: DNOP	71.9	69-147	%Rec	1	4/1/2023 4:17:55 AM
EPA METHOD 8015D: GASOLINE RANGE					Analyst: CCM
Gasoline Range Organics (GRO)	ND	4.8	mg/Kg	1	3/31/2023 11:29:00 PM
Surr: BFB	89.0	37.7-212	%Rec	1	3/31/2023 11:29:00 PM
EPA METHOD 8021B: VOLATILES					Analyst: CCM
Benzene	ND	0.024	mg/Kg	1	3/31/2023 11:29:00 PM
Toluene	ND	0.048	mg/Kg	1	3/31/2023 11:29:00 PM
Ethylbenzene	ND	0.048	mg/Kg	1	3/31/2023 11:29:00 PM
Xylenes, Total	ND	0.096	mg/Kg	1	3/31/2023 11:29:00 PM
Surr: 4-Bromofluorobenzene	87.3	70-130	%Rec	1	3/31/2023 11:29:00 PM
EPA METHOD 300.0: ANIONS					Analyst: SNS
Chloride	ND	60	mg/Kg	20	3/31/2023 1:10:39 PM

Refer to the QC Summary report and sample login checklist for flagged QC data and preservation information.

Qualifiers:

- Value exceeds Maximum Contaminant Level.
- D Sample Diluted Due to Matrix
- H Holding times for preparation or analysis exceeded
- ND Not Detected at the Reporting Limit
- PQL Practical Quanitative Limit
- S % Recovery outside of standard limits. If undiluted results may be estimated.
- B Analyte detected in the associated Method Blank
- E Above Quantitation Range/Estimated Value
- J Analyte detected below quantitation limits
- P Sample pH Not In Range
- RL Reporting Limit

Page 2 of 29

Date Reported: 4/6/2023

Hall Environmental Analysis Laboratory, Inc.

CLIENT: Vertex Resources Services, Inc.

Client Sample ID: WES23-03 0-4'

 Project:
 Irish Hill Area 2
 Collection Date: 3/28/2023 9:10:00 AM

 Lab ID:
 2303E67-003
 Matrix: SOIL
 Received Date: 3/30/2023 7:30:00 AM

Analyses	Result	RL Qu	al Units	DF	Date Analyzed
EPA METHOD 8015M/D: DIESEL RANGE OR				Analyst: PRD	
Diesel Range Organics (DRO)	ND	10	mg/Kg	1	4/1/2023 4:38:44 AM
Motor Oil Range Organics (MRO)	ND	50	mg/Kg	1	4/1/2023 4:38:44 AM
Surr: DNOP	82.6	69-147	%Rec	1	4/1/2023 4:38:44 AM
EPA METHOD 8015D: GASOLINE RANGE					Analyst: CCM
Gasoline Range Organics (GRO)	ND	5.0	mg/Kg	1	4/1/2023 12:33:00 AM
Surr: BFB	89.5	37.7-212	%Rec	1	4/1/2023 12:33:00 AM
EPA METHOD 8021B: VOLATILES					Analyst: CCM
Benzene	ND	0.025	mg/Kg	1	4/1/2023 12:33:00 AM
Toluene	ND	0.050	mg/Kg	1	4/1/2023 12:33:00 AM
Ethylbenzene	ND	0.050	mg/Kg	1	4/1/2023 12:33:00 AM
Xylenes, Total	ND	0.099	mg/Kg	1	4/1/2023 12:33:00 AM
Surr: 4-Bromofluorobenzene	89.5	70-130	%Rec	1	4/1/2023 12:33:00 AM
EPA METHOD 300.0: ANIONS					Analyst: SNS
Chloride	ND	60	mg/Kg	20	3/31/2023 1:23:03 PM

Refer to the QC Summary report and sample login checklist for flagged QC data and preservation information.

Qualifiers:

- Value exceeds Maximum Contaminant Level.
- D Sample Diluted Due to Matrix
- H Holding times for preparation or analysis exceeded
- $ND \qquad Not \ Detected \ at \ the \ Reporting \ Limit$
- PQL Practical Quanitative Limit
- S % Recovery outside of standard limits. If undiluted results may be estimated.
- B Analyte detected in the associated Method Blank
- E Above Quantitation Range/Estimated Value
- J Analyte detected below quantitation limits
- P Sample pH Not In Range
- RL Reporting Limit

ple pH Not In Range Page 3 of 29

Date Reported: 4/6/2023

Hall Environmental Analysis Laboratory, Inc.

CLIENT: Vertex Resources Services, Inc.

Client Sample ID: WES23-04 0-4'

 Project:
 Irish Hill Area 2
 Collection Date: 3/28/2023 9:15:00 AM

 Lab ID:
 2303E67-004
 Matrix: SOIL
 Received Date: 3/30/2023 7:30:00 AM

Analyses	Result	RL Qu	al Units	DF	Date Analyzed
EPA METHOD 8015M/D: DIESEL RANGE ORG	ANICS				Analyst: PRD
Diesel Range Organics (DRO)	ND	9.7	mg/Kg	1	4/1/2023 4:49:14 AM
Motor Oil Range Organics (MRO)	ND	48	mg/Kg	1	4/1/2023 4:49:14 AM
Surr: DNOP	84.8	69-147	%Rec	1	4/1/2023 4:49:14 AM
EPA METHOD 8015D: GASOLINE RANGE					Analyst: CCM
Gasoline Range Organics (GRO)	ND	4.7	mg/Kg	1	4/1/2023 12:55:00 AM
Surr: BFB	93.8	37.7-212	%Rec	1	4/1/2023 12:55:00 AM
EPA METHOD 8021B: VOLATILES					Analyst: CCM
Benzene	ND	0.024	mg/Kg	1	4/1/2023 12:55:00 AM
Toluene	ND	0.047	mg/Kg	1	4/1/2023 12:55:00 AM
Ethylbenzene	ND	0.047	mg/Kg	1	4/1/2023 12:55:00 AM
Xylenes, Total	ND	0.095	mg/Kg	1	4/1/2023 12:55:00 AM
Surr: 4-Bromofluorobenzene	91.4	70-130	%Rec	1	4/1/2023 12:55:00 AM
EPA METHOD 300.0: ANIONS					Analyst: SNS
Chloride	ND	60	mg/Kg	20	3/31/2023 1:35:26 PM

Refer to the QC Summary report and sample login checklist for flagged QC data and preservation information.

Qualifiers:

- Value exceeds Maximum Contaminant Level.
- D Sample Diluted Due to Matrix
- H Holding times for preparation or analysis exceeded
- $ND \qquad Not \ Detected \ at \ the \ Reporting \ Limit$
- PQL Practical Quanitative Limit
- S % Recovery outside of standard limits. If undiluted results may be estimated.
- B Analyte detected in the associated Method Blank
- E Above Quantitation Range/Estimated Value
- J Analyte detected below quantitation limits
- P Sample pH Not In Range
- RL Reporting Limit

ple pH Not In Range Page 4 of 29

Date Reported: 4/6/2023

Hall Environmental Analysis Laboratory, Inc.

CLIENT: Vertex Resources Services, Inc.

Client Sample ID: WES23-05 0-4'

 Project:
 Irish Hill Area 2
 Collection Date: 3/28/2023 9:20:00 AM

 Lab ID:
 2303E67-005
 Matrix: SOIL
 Received Date: 3/30/2023 7:30:00 AM

Analyses	Result	RL Qu	al Units	DF	Date Analyzed
EPA METHOD 8015M/D: DIESEL RANGE ORG	ANICS				Analyst: PRD
Diesel Range Organics (DRO)	ND	9.7	mg/Kg	1	4/1/2023 4:59:43 AM
Motor Oil Range Organics (MRO)	ND	49	mg/Kg	1	4/1/2023 4:59:43 AM
Surr: DNOP	88.8	69-147	%Rec	1	4/1/2023 4:59:43 AM
EPA METHOD 8015D: GASOLINE RANGE					Analyst: CCM
Gasoline Range Organics (GRO)	ND	4.8	mg/Kg	1	4/1/2023 1:17:00 AM
Surr: BFB	86.3	37.7-212	%Rec	1	4/1/2023 1:17:00 AM
EPA METHOD 8021B: VOLATILES					Analyst: CCM
Benzene	ND	0.024	mg/Kg	1	4/1/2023 1:17:00 AM
Toluene	ND	0.048	mg/Kg	1	4/1/2023 1:17:00 AM
Ethylbenzene	ND	0.048	mg/Kg	1	4/1/2023 1:17:00 AM
Xylenes, Total	ND	0.096	mg/Kg	1	4/1/2023 1:17:00 AM
Surr: 4-Bromofluorobenzene	88.2	70-130	%Rec	1	4/1/2023 1:17:00 AM
EPA METHOD 300.0: ANIONS					Analyst: SNS
Chloride	ND	60	mg/Kg	20	3/31/2023 1:47:49 PM

Refer to the QC Summary report and sample login checklist for flagged QC data and preservation information.

Qualifiers:

- Value exceeds Maximum Contaminant Level.
- D Sample Diluted Due to Matrix
- H Holding times for preparation or analysis exceeded
- $ND \qquad Not \ Detected \ at \ the \ Reporting \ Limit$
- PQL Practical Quanitative Limit
- S % Recovery outside of standard limits. If undiluted results may be estimated.
- B Analyte detected in the associated Method Blank
- E Above Quantitation Range/Estimated Value
- J Analyte detected below quantitation limits
- P Sample pH Not In Range
- RL Reporting Limit

orting Limit Page 5 of 29

Date Reported: 4/6/2023

Hall Environmental Analysis Laboratory, Inc.

CLIENT: Vertex Resources Services, Inc.

Project: Irish Hill Area 2

Lab ID: 2303E67-006

Client Sample ID: WES23-06 0-4'

Collection Date: 3/28/2023 9:25:00 AM

Received Date: 3/30/2023 7:30:00 AM

Analyses	Result	RL Qu	al Units	DF	Date Analyzed
EPA METHOD 8015M/D: DIESEL RANGE OR				Analyst: PRD	
Diesel Range Organics (DRO)	ND	9.7	mg/Kg	1	4/1/2023 5:10:12 AM
Motor Oil Range Organics (MRO)	ND	48	mg/Kg	1	4/1/2023 5:10:12 AM
Surr: DNOP	69.8	69-147	%Rec	1	4/1/2023 5:10:12 AM
EPA METHOD 8015D: GASOLINE RANGE					Analyst: CCM
Gasoline Range Organics (GRO)	ND	4.8	mg/Kg	1	4/1/2023 1:38:00 AM
Surr: BFB	90.8	37.7-212	%Rec	1	4/1/2023 1:38:00 AM
EPA METHOD 8021B: VOLATILES					Analyst: CCM
Benzene	ND	0.024	mg/Kg	1	4/1/2023 1:38:00 AM
Toluene	ND	0.048	mg/Kg	1	4/1/2023 1:38:00 AM
Ethylbenzene	ND	0.048	mg/Kg	1	4/1/2023 1:38:00 AM
Xylenes, Total	ND	0.097	mg/Kg	1	4/1/2023 1:38:00 AM
Surr: 4-Bromofluorobenzene	88.8	70-130	%Rec	1	4/1/2023 1:38:00 AM
EPA METHOD 300.0: ANIONS					Analyst: SNS
Chloride	ND	60	mg/Kg	20	3/31/2023 2:00:12 PM

Matrix: SOIL

Refer to the QC Summary report and sample login checklist for flagged QC data and preservation information.

Qualifiers:

- Value exceeds Maximum Contaminant Level.
- D Sample Diluted Due to Matrix
- H Holding times for preparation or analysis exceeded
- $ND \qquad Not \ Detected \ at \ the \ Reporting \ Limit$
- PQL Practical Quanitative Limit
- S % Recovery outside of standard limits. If undiluted results may be estimated.
- B Analyte detected in the associated Method Blank
- E Above Quantitation Range/Estimated Value
- J Analyte detected below quantitation limits
- P Sample pH Not In Range
- RL Reporting Limit

Page 6 of 29

Date Reported: 4/6/2023

Hall Environmental Analysis Laboratory, Inc.

CLIENT: Vertex Resources Services, Inc.

Client Sample ID: BES23-01 4'

 Project:
 Irish Hill Area 2
 Collection Date: 3/28/2023 9:30:00 AM

 Lab ID:
 2303E67-007
 Matrix: SOIL
 Received Date: 3/30/2023 7:30:00 AM

Analyses	Result	RL Qu	al Units	DF	Date Analyzed
EPA METHOD 8015M/D: DIESEL RANGE ORG	ANICS				Analyst: PRD
Diesel Range Organics (DRO)	ND	9.7	mg/Kg	1	4/1/2023 5:20:40 AM
Motor Oil Range Organics (MRO)	ND	49	mg/Kg	1	4/1/2023 5:20:40 AM
Surr: DNOP	72.4	69-147	%Rec	1	4/1/2023 5:20:40 AM
EPA METHOD 8015D: GASOLINE RANGE					Analyst: CCM
Gasoline Range Organics (GRO)	ND	5.0	mg/Kg	1	4/1/2023 2:00:00 AM
Surr: BFB	91.4	37.7-212	%Rec	1	4/1/2023 2:00:00 AM
EPA METHOD 8021B: VOLATILES					Analyst: CCM
Benzene	ND	0.025	mg/Kg	1	4/1/2023 2:00:00 AM
Toluene	ND	0.050	mg/Kg	1	4/1/2023 2:00:00 AM
Ethylbenzene	ND	0.050	mg/Kg	1	4/1/2023 2:00:00 AM
Xylenes, Total	ND	0.10	mg/Kg	1	4/1/2023 2:00:00 AM
Surr: 4-Bromofluorobenzene	90.3	70-130	%Rec	1	4/1/2023 2:00:00 AM
EPA METHOD 300.0: ANIONS					Analyst: SNS
Chloride	ND	60	mg/Kg	20	3/31/2023 2:12:35 PM

Refer to the QC Summary report and sample login checklist for flagged QC data and preservation information.

Qualifiers:

- Value exceeds Maximum Contaminant Level.
- D Sample Diluted Due to Matrix
- H Holding times for preparation or analysis exceeded
- ND Not Detected at the Reporting Limit
- PQL Practical Quanitative Limit
- S % Recovery outside of standard limits. If undiluted results may be estimated.
- B Analyte detected in the associated Method Blank
- E Above Quantitation Range/Estimated Value
- J Analyte detected below quantitation limits
- P Sample pH Not In Range
- RL Reporting Limit

Page 7 of 29

Date Reported: 4/6/2023

Hall Environmental Analysis Laboratory, Inc.

CLIENT: Vertex Resources Services, Inc.

Client Sample ID: BES23-02 4'

Project: Irish Hill Area 2
 Collection Date: 3/28/2023 9:35:00 AM

 Lab ID: 2303E67-008
 Matrix: SOIL
 Received Date: 3/30/2023 7:30:00 AM

Analyses	Result	RL Qu	al Units	DF	Date Analyzed
EPA METHOD 8015M/D: DIESEL RANGE ORG	ANICS				Analyst: DGH
Diesel Range Organics (DRO)	ND	9.9	mg/Kg	1	4/4/2023 2:37:52 PM
Motor Oil Range Organics (MRO)	ND	49	mg/Kg	1	4/4/2023 2:37:52 PM
Surr: DNOP	82.8	69-147	%Rec	1	4/4/2023 2:37:52 PM
EPA METHOD 8015D: GASOLINE RANGE					Analyst: CCM
Gasoline Range Organics (GRO)	ND	4.8	mg/Kg	1	4/1/2023 2:21:00 AM
Surr: BFB	88.1	37.7-212	%Rec	1	4/1/2023 2:21:00 AM
EPA METHOD 8021B: VOLATILES					Analyst: CCM
Benzene	ND	0.024	mg/Kg	1	4/1/2023 2:21:00 AM
Toluene	ND	0.048	mg/Kg	1	4/1/2023 2:21:00 AM
Ethylbenzene	ND	0.048	mg/Kg	1	4/1/2023 2:21:00 AM
Xylenes, Total	ND	0.095	mg/Kg	1	4/1/2023 2:21:00 AM
Surr: 4-Bromofluorobenzene	88.7	70-130	%Rec	1	4/1/2023 2:21:00 AM
EPA METHOD 300.0: ANIONS					Analyst: SNS
Chloride	ND	60	mg/Kg	20	3/31/2023 2:24:57 PM

Refer to the QC Summary report and sample login checklist for flagged QC data and preservation information.

Qualifiers:

- Value exceeds Maximum Contaminant Level.
- D Sample Diluted Due to Matrix
- H Holding times for preparation or analysis exceeded
- ND Not Detected at the Reporting Limit
- PQL Practical Quanitative Limit
- S % Recovery outside of standard limits. If undiluted results may be estimated.
- B Analyte detected in the associated Method Blank
- E Above Quantitation Range/Estimated Value
- J Analyte detected below quantitation limits
- P Sample pH Not In Range
- RL Reporting Limit

of In Range Page 8 of 29

Date Reported: 4/6/2023

Hall Environmental Analysis Laboratory, Inc.

CLIENT: Vertex Resources Services, Inc.

Client Sample ID: BES23-03 4'

Project: Irish Hill Area 2
 Collection Date: 3/28/2023 9:40:00 AM

 Lab ID: 2303E67-009
 Matrix: SOIL
 Received Date: 3/30/2023 7:30:00 AM

Analyses	Result	RL Q	ual Units	DF	Date Analyzed
EPA METHOD 8015M/D: DIESEL RANGE OR	Analyst: DGH				
Diesel Range Organics (DRO)	ND	9.7	mg/Kg	1	4/4/2023 3:01:36 PM
Motor Oil Range Organics (MRO)	ND	49	mg/Kg	1	4/4/2023 3:01:36 PM
Surr: DNOP	86.3	69-147	%Rec	1	4/4/2023 3:01:36 PM
EPA METHOD 8015D: GASOLINE RANGE					Analyst: CCM
Gasoline Range Organics (GRO)	ND	4.7	mg/Kg	1	4/1/2023 2:43:00 AM
Surr: BFB	92.0	37.7-212	%Rec	1	4/1/2023 2:43:00 AM
EPA METHOD 8021B: VOLATILES					Analyst: CCM
Benzene	ND	0.024	mg/Kg	1	4/1/2023 2:43:00 AM
Toluene	ND	0.047	mg/Kg	1	4/1/2023 2:43:00 AM
Ethylbenzene	ND	0.047	mg/Kg	1	4/1/2023 2:43:00 AM
Xylenes, Total	ND	0.094	mg/Kg	1	4/1/2023 2:43:00 AM
Surr: 4-Bromofluorobenzene	89.2	70-130	%Rec	1	4/1/2023 2:43:00 AM
EPA METHOD 300.0: ANIONS					Analyst: SNS
Chloride	ND	60	mg/Kg	20	3/31/2023 3:02:06 PM

Refer to the QC Summary report and sample login checklist for flagged QC data and preservation information.

Qualifiers:

- Value exceeds Maximum Contaminant Level.
- D Sample Diluted Due to Matrix
- H Holding times for preparation or analysis exceeded
- ND Not Detected at the Reporting Limit
- PQL Practical Quanitative Limit
- S % Recovery outside of standard limits. If undiluted results may be estimated.
- B Analyte detected in the associated Method Blank
- E Above Quantitation Range/Estimated Value
- J Analyte detected below quantitation limits
- P Sample pH Not In Range
- RL Reporting Limit

Page 9 of 29

Date Reported: 4/6/2023

Hall Environmental Analysis Laboratory, Inc.

CLIENT: Vertex Resources Services, Inc.

Client Sample ID: BES23-04 4'

Project: Irish Hill Area 2
 Collection Date: 3/28/2023 9:45:00 AM

 Lab ID: 2303E67-010
 Matrix: SOIL
 Received Date: 3/30/2023 7:30:00 AM

Analyses	Result	RL Q	ual Units	DF	Date Analyzed
EPA METHOD 8015M/D: DIESEL RANGE OR	Analyst: PRD				
Diesel Range Organics (DRO)	ND	9.7	mg/Kg	1	4/1/2023 6:12:30 AM
Motor Oil Range Organics (MRO)	ND	48	mg/Kg	1	4/1/2023 6:12:30 AM
Surr: DNOP	72.9	69-147	%Rec	1	4/1/2023 6:12:30 AM
EPA METHOD 8015D: GASOLINE RANGE					Analyst: CCM
Gasoline Range Organics (GRO)	ND	4.7	mg/Kg	1	4/1/2023 3:04:00 AM
Surr: BFB	91.0	37.7-212	%Rec	1	4/1/2023 3:04:00 AM
EPA METHOD 8021B: VOLATILES					Analyst: CCM
Benzene	ND	0.023	mg/Kg	1	4/1/2023 3:04:00 AM
Toluene	ND	0.047	mg/Kg	1	4/1/2023 3:04:00 AM
Ethylbenzene	ND	0.047	mg/Kg	1	4/1/2023 3:04:00 AM
Xylenes, Total	ND	0.093	mg/Kg	1	4/1/2023 3:04:00 AM
Surr: 4-Bromofluorobenzene	90.6	70-130	%Rec	1	4/1/2023 3:04:00 AM
EPA METHOD 300.0: ANIONS					Analyst: SNS
Chloride	ND	60	mg/Kg	20	3/31/2023 3:14:30 PM

Refer to the QC Summary report and sample login checklist for flagged QC data and preservation information.

Qualifiers:

- Value exceeds Maximum Contaminant Level.
- D Sample Diluted Due to Matrix
- H Holding times for preparation or analysis exceeded
- ND Not Detected at the Reporting Limit
- PQL Practical Quanitative Limit
- S % Recovery outside of standard limits. If undiluted results may be estimated.
- B Analyte detected in the associated Method Blank
- E Above Quantitation Range/Estimated Value
- J Analyte detected below quantitation limits
- P Sample pH Not In Range
- RL Reporting Limit

Page 10 of 29

Client Sample ID: BES23-05 4'

Date Reported: 4/6/2023

Hall Environmental Analysis Laboratory, Inc.

CLIENT: Vertex Resources Services, Inc.

 Project:
 Irish Hill Area 2
 Collection Date: 3/28/2023 9:50:00 AM

 Lab ID:
 2303E67-011
 Matrix: SOIL
 Received Date: 3/30/2023 7:30:00 AM

Analyses	Result	RL Qu	al Units	DF	Date Analyzed
EPA METHOD 8015M/D: DIESEL RANGE ORG	ANICS				Analyst: DGH
Diesel Range Organics (DRO)	ND	9.2	mg/Kg	1	4/3/2023 4:18:30 PM
Motor Oil Range Organics (MRO)	ND	46	mg/Kg	1	4/3/2023 4:18:30 PM
Surr: DNOP	70.6	69-147	%Rec	1	4/3/2023 4:18:30 PM
EPA METHOD 8015D: GASOLINE RANGE					Analyst: CCM
Gasoline Range Organics (GRO)	ND	4.9	mg/Kg	1	4/1/2023 3:47:00 AM
Surr: BFB	87.0	37.7-212	%Rec	1	4/1/2023 3:47:00 AM
EPA METHOD 8021B: VOLATILES					Analyst: CCM
Benzene	ND	0.024	mg/Kg	1	4/1/2023 3:47:00 AM
Toluene	ND	0.049	mg/Kg	1	4/1/2023 3:47:00 AM
Ethylbenzene	ND	0.049	mg/Kg	1	4/1/2023 3:47:00 AM
Xylenes, Total	ND	0.098	mg/Kg	1	4/1/2023 3:47:00 AM
Surr: 4-Bromofluorobenzene	88.4	70-130	%Rec	1	4/1/2023 3:47:00 AM
EPA METHOD 300.0: ANIONS					Analyst: SNS
Chloride	ND	60	mg/Kg	20	3/31/2023 3:26:53 PM

Refer to the QC Summary report and sample login checklist for flagged QC data and preservation information.

Qualifiers:

- Value exceeds Maximum Contaminant Level.
- D Sample Diluted Due to Matrix
- H Holding times for preparation or analysis exceeded
- ND Not Detected at the Reporting Limit
- PQL Practical Quanitative Limit
- S % Recovery outside of standard limits. If undiluted results may be estimated.
- B Analyte detected in the associated Method Blank
- E Above Quantitation Range/Estimated Value
- J Analyte detected below quantitation limits
- P Sample pH Not In Range
- RL Reporting Limit

Page 11 of 29

Date Reported: 4/6/2023

Hall Environmental Analysis Laboratory, Inc.

CLIENT: Vertex Resources Services, Inc.

Client Sample ID: BES23-06 4'

 Project:
 Irish Hill Area 2
 Collection Date: 3/28/2023 9:55:00 AM

 Lab ID:
 2303E67-012
 Matrix: SOIL
 Received Date: 3/30/2023 7:30:00 AM

Analyses	Result	RL Qu	ual Units	DF	Date Analyzed
EPA METHOD 8015M/D: DIESEL RANGE ORG	Analyst: PRD				
Diesel Range Organics (DRO)	ND	9.7	mg/Kg	1	4/1/2023 6:33:31 AM
Motor Oil Range Organics (MRO)	ND	49	mg/Kg	1	4/1/2023 6:33:31 AM
Surr: DNOP	77.1	69-147	%Rec	1	4/1/2023 6:33:31 AM
EPA METHOD 8015D: GASOLINE RANGE					Analyst: CCM
Gasoline Range Organics (GRO)	ND	4.7	mg/Kg	1	4/1/2023 4:09:00 AM
Surr: BFB	91.7	37.7-212	%Rec	1	4/1/2023 4:09:00 AM
EPA METHOD 8021B: VOLATILES					Analyst: CCM
Benzene	ND	0.023	mg/Kg	1	4/1/2023 4:09:00 AM
Toluene	ND	0.047	mg/Kg	1	4/1/2023 4:09:00 AM
Ethylbenzene	ND	0.047	mg/Kg	1	4/1/2023 4:09:00 AM
Xylenes, Total	ND	0.094	mg/Kg	1	4/1/2023 4:09:00 AM
Surr: 4-Bromofluorobenzene	88.5	70-130	%Rec	1	4/1/2023 4:09:00 AM
EPA METHOD 300.0: ANIONS					Analyst: SNS
Chloride	ND	60	mg/Kg	20	3/31/2023 3:39:16 PM

Refer to the QC Summary report and sample login checklist for flagged QC data and preservation information.

Qualifiers:

Value exceeds Maximum Contaminant Level.

D Sample Diluted Due to Matrix

H Holding times for preparation or analysis exceeded

ND Not Detected at the Reporting Limit

PQL Practical Quanitative Limit

S % Recovery outside of standard limits. If undiluted results may be estimated.

B Analyte detected in the associated Method Blank

E Above Quantitation Range/Estimated Value

J Analyte detected below quantitation limits

P Sample pH Not In Range

RL Reporting Limit

Page 12 of 29

Date Reported: 4/6/2023

Hall Environmental Analysis Laboratory, Inc.

CLIENT: Vertex Resources Services, Inc.

Client Sample ID: BES23-07 4'

 Project:
 Irish Hill Area 2
 Collection Date: 3/28/2023 10:00:00 AM

 Lab ID:
 2303E67-013
 Matrix: SOIL
 Received Date: 3/30/2023 7:30:00 AM

Analyses	Result	RL Qu	al Units	DF	Date Analyzed
EPA METHOD 8015M/D: DIESEL RANGE ORG	SANICS				Analyst: PRD
Diesel Range Organics (DRO)	ND	9.8	mg/Kg	1	4/1/2023 6:44:00 AM
Motor Oil Range Organics (MRO)	ND	49	mg/Kg	1	4/1/2023 6:44:00 AM
Surr: DNOP	75.3	69-147	%Rec	1	4/1/2023 6:44:00 AM
EPA METHOD 8015D: GASOLINE RANGE					Analyst: CCM
Gasoline Range Organics (GRO)	ND	4.8	mg/Kg	1	4/1/2023 4:31:00 AM
Surr: BFB	93.1	37.7-212	%Rec	1	4/1/2023 4:31:00 AM
EPA METHOD 8021B: VOLATILES					Analyst: CCM
Benzene	ND	0.024	mg/Kg	1	4/1/2023 4:31:00 AM
Toluene	ND	0.048	mg/Kg	1	4/1/2023 4:31:00 AM
Ethylbenzene	ND	0.048	mg/Kg	1	4/1/2023 4:31:00 AM
Xylenes, Total	ND	0.096	mg/Kg	1	4/1/2023 4:31:00 AM
Surr: 4-Bromofluorobenzene	89.6	70-130	%Rec	1	4/1/2023 4:31:00 AM
EPA METHOD 300.0: ANIONS					Analyst: SNS
Chloride	ND	60	mg/Kg	20	3/31/2023 3:51:38 PM

Refer to the QC Summary report and sample login checklist for flagged QC data and preservation information.

Qualifiers:

- Value exceeds Maximum Contaminant Level.
- D Sample Diluted Due to Matrix
- H Holding times for preparation or analysis exceeded
- ND Not Detected at the Reporting Limit
- PQL Practical Quanitative Limit
- S % Recovery outside of standard limits. If undiluted results may be estimated.
- B Analyte detected in the associated Method Blank
- E Above Quantitation Range/Estimated Value
- J Analyte detected below quantitation limits
- P Sample pH Not In Range
- RL Reporting Limit

Page 13 of 29

Client Sample ID: BES23-08 4'

Date Reported: 4/6/2023

Hall Environmental Analysis Laboratory, Inc.

CLIENT: Vertex Resources Services, Inc.

 Project:
 Irish Hill Area 2
 Collection Date: 3/28/2023 10:05:00 AM

 Lab ID:
 2303E67-014
 Matrix: SOIL
 Received Date: 3/30/2023 7:30:00 AM

Analyses	Result	RL Qu	al Units	DF	Date Analyzed
EPA METHOD 8015M/D: DIESEL RANGE OR	GANICS				Analyst: PRD
Diesel Range Organics (DRO)	ND	9.6	mg/Kg	1	4/1/2023 7:04:55 AM
Motor Oil Range Organics (MRO)	ND	48	mg/Kg	1	4/1/2023 7:04:55 AM
Surr: DNOP	70.9	69-147	%Rec	1	4/1/2023 7:04:55 AM
EPA METHOD 8015D: GASOLINE RANGE					Analyst: CCM
Gasoline Range Organics (GRO)	ND	5.0	mg/Kg	1	4/1/2023 4:52:00 AM
Surr: BFB	91.1	37.7-212	%Rec	1	4/1/2023 4:52:00 AM
EPA METHOD 8021B: VOLATILES					Analyst: CCM
Benzene	ND	0.025	mg/Kg	1	4/1/2023 4:52:00 AM
Toluene	ND	0.050	mg/Kg	1	4/1/2023 4:52:00 AM
Ethylbenzene	ND	0.050	mg/Kg	1	4/1/2023 4:52:00 AM
Xylenes, Total	ND	0.099	mg/Kg	1	4/1/2023 4:52:00 AM
Surr: 4-Bromofluorobenzene	87.9	70-130	%Rec	1	4/1/2023 4:52:00 AM
EPA METHOD 300.0: ANIONS					Analyst: SNS
Chloride	69	60	mg/Kg	20	3/31/2023 4:04:02 PM

Refer to the QC Summary report and sample login checklist for flagged QC data and preservation information.

Qualifiers:

- Value exceeds Maximum Contaminant Level.
- D Sample Diluted Due to Matrix
- H Holding times for preparation or analysis exceeded
- ND Not Detected at the Reporting Limit
- PQL Practical Quanitative Limit
- S % Recovery outside of standard limits. If undiluted results may be estimated.
- B Analyte detected in the associated Method Blank
- E Above Quantitation Range/Estimated Value
- J Analyte detected below quantitation limits
- P Sample pH Not In Range
- RL Reporting Limit

Page 14 of 29

Date Reported: 4/6/2023

Hall Environmental Analysis Laboratory, Inc.

CLIENT: Vertex Resources Services, Inc.

Client Sample ID: BES23-09 4'

 Project:
 Irish Hill Area 2
 Collection Date: 3/28/2023 10:10:00 AM

 Lab ID:
 2303E67-015
 Matrix: SOIL
 Received Date: 3/30/2023 7:30:00 AM

Analyses	Result	RL Qu	ial Units	DF	Date Analyzed
EPA METHOD 8015M/D: DIESEL RANGE ORGANICS				Analyst: PRD	
Diesel Range Organics (DRO)	ND	9.9	mg/Kg	1	4/1/2023 7:15:20 AM
Motor Oil Range Organics (MRO)	ND	50	mg/Kg	1	4/1/2023 7:15:20 AM
Surr: DNOP	80.1	69-147	%Rec	1	4/1/2023 7:15:20 AM
EPA METHOD 8015D: GASOLINE RANGE					Analyst: CCM
Gasoline Range Organics (GRO)	ND	4.9	mg/Kg	1	4/1/2023 5:14:00 AM
Surr: BFB	86.2	37.7-212	%Rec	1	4/1/2023 5:14:00 AM
EPA METHOD 8021B: VOLATILES					Analyst: CCM
Benzene	ND	0.024	mg/Kg	1	4/1/2023 5:14:00 AM
Toluene	ND	0.049	mg/Kg	1	4/1/2023 5:14:00 AM
Ethylbenzene	ND	0.049	mg/Kg	1	4/1/2023 5:14:00 AM
Xylenes, Total	ND	0.097	mg/Kg	1	4/1/2023 5:14:00 AM
Surr: 4-Bromofluorobenzene	87.3	70-130	%Rec	1	4/1/2023 5:14:00 AM
EPA METHOD 300.0: ANIONS					Analyst: SNS
Chloride	ND	60	mg/Kg	20	3/31/2023 4:16:25 PM

Refer to the QC Summary report and sample login checklist for flagged QC data and preservation information.

Qualifiers:

- Value exceeds Maximum Contaminant Level.
- D Sample Diluted Due to Matrix
- H Holding times for preparation or analysis exceeded
- ND Not Detected at the Reporting Limit
- PQL Practical Quanitative Limit
- S % Recovery outside of standard limits. If undiluted results may be estimated.
- B Analyte detected in the associated Method Blank
- E Above Quantitation Range/Estimated Value
- J Analyte detected below quantitation limits
- P Sample pH Not In Range
- RL Reporting Limit

Page 15 of 29

Date Reported: 4/6/2023

Hall Environmental Analysis Laboratory, Inc.

CLIENT: Vertex Resources Services, Inc.

Client Sample ID: BES23-10 4'

 Project:
 Irish Hill Area 2
 Collection Date: 3/28/2023 10:15:00 AM

 Lab ID:
 2303E67-016
 Matrix: SOIL
 Received Date: 3/30/2023 7:30:00 AM

Analyses	Result	RL Qu	al Units	DF	Date Analyzed
EPA METHOD 8015M/D: DIESEL RANGE ORG	ANICS				Analyst: DGH
Diesel Range Organics (DRO)	ND	9.4	mg/Kg	1	4/3/2023 4:42:17 PM
Motor Oil Range Organics (MRO)	ND	47	mg/Kg	1	4/3/2023 4:42:17 PM
Surr: DNOP	93.8	69-147	%Rec	1	4/3/2023 4:42:17 PM
EPA METHOD 8015D: GASOLINE RANGE					Analyst: CCM
Gasoline Range Organics (GRO)	ND	4.7	mg/Kg	1	4/1/2023 5:35:00 AM
Surr: BFB	87.9	37.7-212	%Rec	1	4/1/2023 5:35:00 AM
EPA METHOD 8021B: VOLATILES					Analyst: CCM
Benzene	ND	0.023	mg/Kg	1	4/1/2023 5:35:00 AM
Toluene	ND	0.047	mg/Kg	1	4/1/2023 5:35:00 AM
Ethylbenzene	ND	0.047	mg/Kg	1	4/1/2023 5:35:00 AM
Xylenes, Total	ND	0.094	mg/Kg	1	4/1/2023 5:35:00 AM
Surr: 4-Bromofluorobenzene	87.2	70-130	%Rec	1	4/1/2023 5:35:00 AM
EPA METHOD 300.0: ANIONS					Analyst: SNS
Chloride	62	59	mg/Kg	20	3/31/2023 4:53:34 PM

Refer to the QC Summary report and sample login checklist for flagged QC data and preservation information.

Qualifiers:

- Value exceeds Maximum Contaminant Level.
- D Sample Diluted Due to Matrix
- H Holding times for preparation or analysis exceeded
- $ND \qquad Not \ Detected \ at \ the \ Reporting \ Limit$
- PQL Practical Quanitative Limit
- S % Recovery outside of standard limits. If undiluted results may be estimated.
- B Analyte detected in the associated Method Blank
- E Above Quantitation Range/Estimated Value
- J Analyte detected below quantitation limits
- P Sample pH Not In Range
- RL Reporting Limit

Page 16 of 29

Date Reported: 4/6/2023

Hall Environmental Analysis Laboratory, Inc.

CLIENT: Vertex Resources Services, Inc.

Project: Irish Hill Area 2

Lab ID: 2303E67-017

Client Sample ID: BES23-11 4'

Collection Date: 3/28/2023 10:20:00 AM Received Date: 3/30/2023 7:30:00 AM

Analyses	Result	RL Qu	al Units	DF	Date Analyzed
EPA METHOD 8015M/D: DIESEL RANGE ORG	SANICS				Analyst: DGH
Diesel Range Organics (DRO)	ND	9.1	mg/Kg	1	4/3/2023 5:06:03 PM
Motor Oil Range Organics (MRO)	ND	46	mg/Kg	1	4/3/2023 5:06:03 PM
Surr: DNOP	71.7	69-147	%Rec	1	4/3/2023 5:06:03 PM
EPA METHOD 8015D: GASOLINE RANGE					Analyst: CCM
Gasoline Range Organics (GRO)	ND	4.8	mg/Kg	1	4/1/2023 5:57:00 AM
Surr: BFB	89.2	37.7-212	%Rec	1	4/1/2023 5:57:00 AM
EPA METHOD 8021B: VOLATILES					Analyst: CCM
Benzene	ND	0.024	mg/Kg	1	4/1/2023 5:57:00 AM
Toluene	ND	0.048	mg/Kg	1	4/1/2023 5:57:00 AM
Ethylbenzene	ND	0.048	mg/Kg	1	4/1/2023 5:57:00 AM
Xylenes, Total	ND	0.096	mg/Kg	1	4/1/2023 5:57:00 AM
Surr: 4-Bromofluorobenzene	88.0	70-130	%Rec	1	4/1/2023 5:57:00 AM
EPA METHOD 300.0: ANIONS					Analyst: SNS
Chloride	62	60	mg/Kg	20	3/31/2023 5:30:44 PM

Matrix: SOIL

Refer to the QC Summary report and sample login checklist for flagged QC data and preservation information.

Qualifiers:

- Value exceeds Maximum Contaminant Level.
- D Sample Diluted Due to Matrix
- H Holding times for preparation or analysis exceeded
- $ND \qquad Not \ Detected \ at \ the \ Reporting \ Limit$
- PQL Practical Quanitative Limit
- S % Recovery outside of standard limits. If undiluted results may be estimated.
- B Analyte detected in the associated Method Blank
- E Above Quantitation Range/Estimated Value
- J Analyte detected below quantitation limits
- P Sample pH Not In Range
- RL Reporting Limit

Page 17 of 29

Date Reported: 4/6/2023

Hall Environmental Analysis Laboratory, Inc.

CLIENT: Vertex Resources Services, Inc.

Client Sample ID: BES23-12 4'

 Project:
 Irish Hill Area 2
 Collection Date: 3/28/2023 10:25:00 AM

 Lab ID:
 2303E67-018
 Matrix: SOIL
 Received Date: 3/30/2023 7:30:00 AM

Analyses	Result	RL Qu	al Units	DF	Date Analyzed
EPA METHOD 8015M/D: DIESEL RANGE ORG	ANICS				Analyst: DGH
Diesel Range Organics (DRO)	ND	9.4	mg/Kg	1	4/3/2023 5:29:53 PM
Motor Oil Range Organics (MRO)	ND	47	mg/Kg	1	4/3/2023 5:29:53 PM
Surr: DNOP	98.3	69-147	%Rec	1	4/3/2023 5:29:53 PM
EPA METHOD 8015D: GASOLINE RANGE					Analyst: CCM
Gasoline Range Organics (GRO)	ND	4.7	mg/Kg	1	4/1/2023 6:18:00 AM
Surr: BFB	88.6	37.7-212	%Rec	1	4/1/2023 6:18:00 AM
EPA METHOD 8021B: VOLATILES					Analyst: CCM
Benzene	ND	0.023	mg/Kg	1	4/1/2023 6:18:00 AM
Toluene	ND	0.047	mg/Kg	1	4/1/2023 6:18:00 AM
Ethylbenzene	ND	0.047	mg/Kg	1	4/1/2023 6:18:00 AM
Xylenes, Total	ND	0.094	mg/Kg	1	4/1/2023 6:18:00 AM
Surr: 4-Bromofluorobenzene	87.8	70-130	%Rec	1	4/1/2023 6:18:00 AM
EPA METHOD 300.0: ANIONS					Analyst: SNS
Chloride	ND	60	mg/Kg	20	3/31/2023 5:43:07 PM

Refer to the QC Summary report and sample login checklist for flagged QC data and preservation information.

Qualifiers:

- Value exceeds Maximum Contaminant Level.
- D Sample Diluted Due to Matrix
- H Holding times for preparation or analysis exceeded
- $ND \qquad Not \ Detected \ at \ the \ Reporting \ Limit$
- PQL Practical Quanitative Limit
- S % Recovery outside of standard limits. If undiluted results may be estimated.
- B Analyte detected in the associated Method Blank
- E Above Quantitation Range/Estimated Value
- J Analyte detected below quantitation limits
- P Sample pH Not In Range
- RL Reporting Limit

Page 18 of 29

Date Reported: 4/6/2023

Hall Environmental Analysis Laboratory, Inc.

CLIENT: Vertex Resources Services, Inc.

Client Sample ID: BES23-13 4'

 Project:
 Irish Hill Area 2
 Collection Date: 3/28/2023 10:30:00 AM

 Lab ID:
 2303E67-019
 Matrix: SOIL
 Received Date: 3/30/2023 7:30:00 AM

Analyses	Result	RL Q	ual Units	DF	Date Analyzed
EPA METHOD 8015M/D: DIESEL RANGE OR	GANICS				Analyst: DGH
Diesel Range Organics (DRO)	ND	9.6	mg/Kg	1	4/3/2023 5:53:38 PM
Motor Oil Range Organics (MRO)	ND	48	mg/Kg	1	4/3/2023 5:53:38 PM
Surr: DNOP	76.2	69-147	%Rec	1	4/3/2023 5:53:38 PM
EPA METHOD 8015D: GASOLINE RANGE					Analyst: CCM
Gasoline Range Organics (GRO)	ND	4.9	mg/Kg	1	4/1/2023 6:40:00 AM
Surr: BFB	90.6	37.7-212	%Rec	1	4/1/2023 6:40:00 AM
EPA METHOD 8021B: VOLATILES					Analyst: CCM
Benzene	ND	0.025	mg/Kg	1	4/1/2023 6:40:00 AM
Toluene	ND	0.049	mg/Kg	1	4/1/2023 6:40:00 AM
Ethylbenzene	ND	0.049	mg/Kg	1	4/1/2023 6:40:00 AM
Xylenes, Total	ND	0.098	mg/Kg	1	4/1/2023 6:40:00 AM
Surr: 4-Bromofluorobenzene	89.6	70-130	%Rec	1	4/1/2023 6:40:00 AM
EPA METHOD 300.0: ANIONS					Analyst: SNS
Chloride	ND	60	mg/Kg	20	3/31/2023 5:55:31 PM

Refer to the QC Summary report and sample login checklist for flagged QC data and preservation information.

Qualifiers:

Value exceeds Maximum Contaminant Level.

D Sample Diluted Due to Matrix

H Holding times for preparation or analysis exceeded

ND Not Detected at the Reporting Limit

QL Practical Quanitative Limit

S % Recovery outside of standard limits. If undiluted results may be estimated.

B Analyte detected in the associated Method Blank

E Above Quantitation Range/Estimated Value

J Analyte detected below quantitation limits

P Sample pH Not In Range

RL Reporting Limit

Page 19 of 29

Date Reported: 4/6/2023

Hall Environmental Analysis Laboratory, Inc.

CLIENT: Vertex Resources Services, Inc.

Client Sample ID: BES23-14 4'

 Project:
 Irish Hill Area 2
 Collection Date: 3/28/2023 10:35:00 AM

 Lab ID:
 2303E67-020
 Matrix: SOIL
 Received Date: 3/30/2023 7:30:00 AM

Analyses	Result	RL Q	ual Units	DF	Date Analyzed
EPA METHOD 8015M/D: DIESEL RANGE O	RGANICS				Analyst: DGH
Diesel Range Organics (DRO)	ND	9.2	mg/Kg	1	4/4/2023 1:26:52 PM
Motor Oil Range Organics (MRO)	ND	46	mg/Kg	1	4/4/2023 1:26:52 PM
Surr: DNOP	76.8	69-147	%Rec	1	4/4/2023 1:26:52 PM
EPA METHOD 8015D: GASOLINE RANGE					Analyst: CCM
Gasoline Range Organics (GRO)	ND	4.9	mg/Kg	1	4/1/2023 7:01:00 AM
Surr: BFB	90.0	37.7-212	%Rec	1	4/1/2023 7:01:00 AM
EPA METHOD 8021B: VOLATILES					Analyst: CCM
Benzene	ND	0.025	mg/Kg	1	4/1/2023 7:01:00 AM
Toluene	ND	0.049	mg/Kg	1	4/1/2023 7:01:00 AM
Ethylbenzene	ND	0.049	mg/Kg	1	4/1/2023 7:01:00 AM
Xylenes, Total	ND	0.098	mg/Kg	1	4/1/2023 7:01:00 AM
Surr: 4-Bromofluorobenzene	88.0	70-130	%Rec	1	4/1/2023 7:01:00 AM
EPA METHOD 300.0: ANIONS					Analyst: SNS
Chloride	ND	60	mg/Kg	20	3/31/2023 6:07:54 PM

Refer to the QC Summary report and sample login checklist for flagged QC data and preservation information.

Qualifiers:

- Value exceeds Maximum Contaminant Level.
- D Sample Diluted Due to Matrix
- H Holding times for preparation or analysis exceeded
- $ND \qquad Not \ Detected \ at \ the \ Reporting \ Limit$
- PQL Practical Quanitative Limit
- S % Recovery outside of standard limits. If undiluted results may be estimated.
- B Analyte detected in the associated Method Blank
- E Above Quantitation Range/Estimated Value
- J Analyte detected below quantitation limits
- P Sample pH Not In Range
- RL Reporting Limit

Page 20 of 29

Date Reported: 4/6/2023

Hall Environmental Analysis Laboratory, Inc.

CLIENT: Vertex Resources Services, Inc.

Client Sample ID: BES23-15 4'

 Project:
 Irish Hill Area 2
 Collection Date: 3/28/2023 10:40:00 AM

 Lab ID:
 2303E67-021
 Matrix: SOIL
 Received Date: 3/30/2023 7:30:00 AM

Analyses	Result	RL Qua	al Units	DF	Date Analyzed
EPA METHOD 8015M/D: DIESEL RANGE ORG	ANICS				Analyst: PRD
Diesel Range Organics (DRO)	ND	10	mg/Kg	1	3/31/2023 6:59:29 PM
Motor Oil Range Organics (MRO)	ND	50	mg/Kg	1	3/31/2023 6:59:29 PM
Surr: DNOP	83.5	69-147	%Rec	1	3/31/2023 6:59:29 PM
EPA METHOD 8015D: GASOLINE RANGE					Analyst: JJP
Gasoline Range Organics (GRO)	ND	5.0	mg/Kg	1	4/1/2023 3:50:46 AM
Surr: BFB	98.0	37.7-212	%Rec	1	4/1/2023 3:50:46 AM
EPA METHOD 8021B: VOLATILES					Analyst: JJP
Benzene	ND	0.025	mg/Kg	1	4/1/2023 3:50:46 AM
Toluene	ND	0.050	mg/Kg	1	4/1/2023 3:50:46 AM
Ethylbenzene	ND	0.050	mg/Kg	1	4/1/2023 3:50:46 AM
Xylenes, Total	ND	0.10	mg/Kg	1	4/1/2023 3:50:46 AM
Surr: 4-Bromofluorobenzene	88.7	70-130	%Rec	1	4/1/2023 3:50:46 AM
EPA METHOD 300.0: ANIONS					Analyst: SNS
Chloride	ND	60	mg/Kg	20	3/31/2023 6:20:17 PM

Refer to the QC Summary report and sample login checklist for flagged QC data and preservation information.

Qualifiers:

- Value exceeds Maximum Contaminant Level.
- D Sample Diluted Due to Matrix
- H Holding times for preparation or analysis exceeded
- $ND \qquad Not \ Detected \ at \ the \ Reporting \ Limit$
- PQL Practical Quanitative Limit
- S % Recovery outside of standard limits. If undiluted results may be estimated.
- B Analyte detected in the associated Method Blank
- E Above Quantitation Range/Estimated Value
- J Analyte detected below quantitation limits
- P Sample pH Not In Range
- RL Reporting Limit

Page 21 of 29

Date Reported: 4/6/2023

Hall Environmental Analysis Laboratory, Inc.

CLIENT: Vertex Resources Services, Inc.

Client Sample ID: BES23-16 4'

 Project:
 Irish Hill Area 2
 Collection Date: 3/28/2023 10:45:00 AM

 Lab ID:
 2303E67-022
 Matrix: SOIL
 Received Date: 3/30/2023 7:30:00 AM

Analyses	Result	RL Qu	al Units	DF	Date Analyzed
EPA METHOD 8015M/D: DIESEL RANGE OF	RGANICS				Analyst: PRD
Diesel Range Organics (DRO)	ND	9.9	mg/Kg	1	3/31/2023 7:10:12 PM
Motor Oil Range Organics (MRO)	ND	50	mg/Kg	1	3/31/2023 7:10:12 PM
Surr: DNOP	77.4	69-147	%Rec	1	3/31/2023 7:10:12 PM
EPA METHOD 8015D: GASOLINE RANGE					Analyst: JJP
Gasoline Range Organics (GRO)	ND	5.0	mg/Kg	1	4/1/2023 4:14:07 AM
Surr: BFB	98.3	37.7-212	%Rec	1	4/1/2023 4:14:07 AM
EPA METHOD 8021B: VOLATILES					Analyst: JJP
Benzene	ND	0.025	mg/Kg	1	4/1/2023 4:14:07 AM
Toluene	ND	0.050	mg/Kg	1	4/1/2023 4:14:07 AM
Ethylbenzene	ND	0.050	mg/Kg	1	4/1/2023 4:14:07 AM
Xylenes, Total	ND	0.10	mg/Kg	1	4/1/2023 4:14:07 AM
Surr: 4-Bromofluorobenzene	88.3	70-130	%Rec	1	4/1/2023 4:14:07 AM
EPA METHOD 300.0: ANIONS					Analyst: SNS
Chloride	ND	60	mg/Kg	20	3/31/2023 6:32:39 PM

Refer to the QC Summary report and sample login checklist for flagged QC data and preservation information.

Qualifiers:

- Value exceeds Maximum Contaminant Level.
- D Sample Diluted Due to Matrix
- H Holding times for preparation or analysis exceeded
- $ND \qquad Not \ Detected \ at \ the \ Reporting \ Limit$
- QL Practical Quanitative Limit
- S % Recovery outside of standard limits. If undiluted results may be estimated.
- B Analyte detected in the associated Method Blank
- E Above Quantitation Range/Estimated Value
- J Analyte detected below quantitation limits
- P Sample pH Not In Range
- RL Reporting Limit

Page 22 of 29

Hall Environmental Analysis Laboratory, Inc.

2303E67 06-Apr-23

WO#:

Client: Vertex Resources Services, Inc.

Project: Irish Hill Area 2

Sample ID: MB-74051 SampType: MBLK TestCode: EPA Method 300.0: Anions

Client ID: PBS Batch ID: 74051 RunNo: 95704

Prep Date: 3/31/2023 Analysis Date: 3/31/2023 SeqNo: 3464385 Units: mg/Kg

Analyte Result PQL SPK value SPK Ref Val %REC LowLimit HighLimit %RPD RPDLimit Qual

Chloride ND 1.5

Sample ID: LCS-74051 SampType: LCS TestCode: EPA Method 300.0: Anions

Client ID: LCSS Batch ID: 74051 RunNo: 95704

Prep Date: 3/31/2023 Analysis Date: 3/31/2023 SeqNo: 3464386 Units: mg/Kg

Analyte Result PQL SPK value SPK Ref Val %REC LowLimit HighLimit %RPD RPDLimit Qual

Chloride 14 1.5 15.00 0 92.4 90 110

Sample ID: MB-74065 SampType: MBLK TestCode: EPA Method 300.0: Anions

Client ID: PBS Batch ID: 74065 RunNo: 95704

Prep Date: 3/31/2023 Analysis Date: 3/31/2023 SeqNo: 3464415 Units: mg/Kg

Analyte Result PQL SPK value SPK Ref Val %REC LowLimit HighLimit %RPD RPDLimit Qual

Chloride ND 1.5

Sample ID: LCS-74065 SampType: LCS TestCode: EPA Method 300.0: Anions

Client ID: LCSS Batch ID: 74065 RunNo: 95704

Prep Date: 3/31/2023 Analysis Date: 3/31/2023 SeqNo: 3464416 Units: mg/Kg

Analyte Result PQL SPK value SPK Ref Val %REC LowLimit HighLimit %RPD RPDLimit Qual

Chloride 14 1.5 15.00 0 92.8 90 110

Qualifiers:

- Value exceeds Maximum Contaminant Level
- D Sample Diluted Due to Matrix
- H Holding times for preparation or analysis exceeded
- ND Not Detected at the Reporting Limit
- PQL Practical Quantitative Limit
- B Analyte detected in the associated Method Blank
- E Above Quantitation Range/Estimated Value
- J Analyte detected below quantitation limits
- P Sample pH Not In Range
- RL Reporting Limit

Page 23 of 29

Hall Environmental Analysis Laboratory, Inc.

06-Apr-23

2303E67

WO#:

Client: Vertex Resources Services, Inc.

Project: Irish Hill Area 2

Sample ID: MB-74022 SampType: MBLK TestCode: EPA Method 8015M/D: Diesel Range Organics

Client ID: **PBS** Batch ID: **74022** RunNo: **95708**

Prep Date: 3/30/2023 Analysis Date: 3/31/2023 SegNo: 3465046 Units: %Rec

Analyte Result PQL SPK value SPK Ref Val %REC LowLimit HighLimit %RPD RPDLimit Qual

Surr: DNOP 12 10.00 118 69 147

Sample ID: MB-74039 SampType: MBLK TestCode: EPA Method 8015M/D: Diesel Range Organics

Client ID: PBS Batch ID: 74039 RunNo: 95708

Prep Date: 3/30/2023 Analysis Date: 4/1/2023 SeqNo: 3465048 Units: mg/Kg

Analyte Result PQL SPK value SPK Ref Val %REC LowLimit HighLimit %RPD RPDLimit Qual
Diesel Range Organics (DRO) ND 10

Motor Oil Range Organics (MRO) ND 50

Surr: DNOP 12 10.00 123 69 147

Sample ID: MB-74042 SampType: MBLK TestCode: EPA Method 8015M/D: Diesel Range Organics

Client ID: PBS Batch ID: 74042 RunNo: 95708

Prep Date: 3/30/2023 Analysis Date: 3/31/2023 SeqNo: 3465049 Units: mg/Kg

Analyte Result PQL SPK value SPK Ref Val %REC LowLimit HighLimit %RPD RPDLimit Qual
Diesel Range Organics (DRO) ND 10

Motor Oil Range Organics (MRO) ND 50

Surr: DNOP 9.7 10.00 97.5 69 147

Sample ID: LCS-74022 SampType: LCS TestCode: EPA Method 8015M/D: Diesel Range Organics

Client ID: LCSS Batch ID: 74022 RunNo: 95708

Prep Date: 3/30/2023 Analysis Date: 3/31/2023 SeqNo: 3465051 Units: %Rec

Analyte Result PQL SPK value SPK Ref Val %REC LowLimit HighLimit %RPD RPDLimit Qual

Surr: DNOP 6.1 5.000 121 69 147

Sample ID: LCS-74039 SampType: LCS TestCode: EPA Method 8015M/D: Diesel Range Organics

Client ID: LCSS Batch ID: 74039 RunNo: 95708

Prep Date: 3/30/2023 Analysis Date: 4/1/2023 SeqNo: 3465053 Units: mg/Kg

Result **PQL** SPK value SPK Ref Val %REC LowLimit HighLimit %RPD **RPDLimit** Qual Diesel Range Organics (DRO) 50 10 0 61.9 50.00 100 130 Surr: DNOP 6.2 5.000 125 69 147

Sample ID: LCS-74042 SampType: LCS TestCode: EPA Method 8015M/D: Diesel Range Organics

Client ID: LCSS Batch ID: 74042 RunNo: 95708

Prep Date: 3/30/2023 Analysis Date: 3/31/2023 SeqNo: 3465054 Units: mg/Kg

Analyte Result PQL SPK value SPK Ref Val %REC LowLimit HighLimit %RPD RPDLimit Qual

Qualifiers:

Value exceeds Maximum Contaminant Level.

D Sample Diluted Due to Matrix

H Holding times for preparation or analysis exceeded

ND Not Detected at the Reporting Limit

PQL Practical Quanitative Limit

S % Recovery outside of standard limits. If undiluted results may be estimated.

B Analyte detected in the associated Method Blank

E Above Quantitation Range/Estimated Value

J Analyte detected below quantitation limits

P Sample pH Not In Range

RL Reporting Limit

Page 24 of 29

Hall Environmental Analysis Laboratory, Inc.

WO#: **2303E67 06-Apr-23**

Client: Vertex Resources Services, Inc.

Project: Irish Hill Area 2

Sample ID: LCS-74042	SampT	ype: LC	S	TestCode: EPA Method 8015M/D: Diesel Range Organics						
Client ID: LCSS	Batch ID: 74042			R	tunNo: 9	5708				
Prep Date: 3/30/2023	Analysis D	ate: 3/	31/2023	S	SeqNo: 3	465054	Units: mg/Kg			
Analyte	Result	PQL	SPK value	SPK Ref Val	%REC	LowLimit	HighLimit	%RPD	RPDLimit	Qual
Diesel Range Organics (DRO)	39	10	50.00	0	78.9	61.9	130			
Surr: DNOP	4.7		5.000		93.5	69	147			
Sample ID: MB-74102	SampT	уре: МЕ	BLK	TestCode: EPA Method 8015M/D: Diesel Range Organics					e Organics	

Client ID: PBS	Batch	1D: 74	102	F	RunNo: 95770							
Prep Date: 4/4/2023	Analysis Date: 4/4/2023				SeqNo: 3	466591	Units: mg/Kg					
Analyte	Result	PQL	SPK value	SPK Ref Val	%REC	LowLimit	HighLimit	%RPD	RPDLimit	Qual		
Diesel Range Organics (DRO)	ND	10										
Motor Oil Range Organics (MRO)	ND	50										
Surr: DNOP	9.0		10.00		90.4	69	147					

Sample ID: LCS-74102	Sampi	ype: LC	5	res	tCode: E	PA Wethod	8015M/D: DI	esei Rango	e Organics	
Client ID: LCSS	Batch	n ID: 74	102	F	RunNo: 9	5770				
Prep Date: 4/4/2023	Analysis D	oate: 4/	4/2023	9	SeqNo: 3	466592	Units: mg/k	(g		
Analyte	Result	PQL	SPK value	SPK Ref Val	%REC	LowLimit	HighLimit	%RPD	RPDLimit	Qual
Diesel Range Organics (DRO)	46	10	50.00	0	92.2	61.9	130			
Surr: DNOP	4.6		5.000		91.4	69	147			

Sample ID: 2303E67-020AM	TestCode: EPA Method 8015M/D: Diesel Range Organics									
Client ID: BES23-14 4'	Batc	h ID: 74	039	F	RunNo: 9	5777				
Prep Date: 3/30/2023	Analysis [Date: 4/	4/2023	5	SeqNo: 3	466645	Units: mg/k	(g		
Analyte	Result	PQL	SPK value	SPK Ref Val	%REC	LowLimit	HighLimit	%RPD	RPDLimit	Qual
Diesel Range Organics (DRO)	34	10	49.90	0	67.6	54.2	135			
Surr: DNOP	2.8		4.990		56.9	69	147			S

Sample ID: 2303E67-020AM	SD SampT	ype: MS	SD	Tes	tCode: El	PA Method	8015M/D: Di	esel Range	e Organics	
Client ID: BES23-14 4'	Batch	1D: 74 0	039	F	RunNo: 9	5777				
Prep Date: 3/30/2023	Analysis D	ate: 4/	4/2023	5	SeqNo: 3	468374	Units: mg/k	ζg		
Analyte	Result	PQL	SPK value	SPK Ref Val	%REC	LowLimit	HighLimit	%RPD	RPDLimit	Qual
Diesel Range Organics (DRO)	24	8.9	44.44	0	54.2	54.2	135	33.2	29.2	RS
Surr: DNOP	2.0		4.444		44.5	69	147	0	0	S

Qualifiers:

Value exceeds Maximum Contaminant Level.

D Sample Diluted Due to Matrix

H Holding times for preparation or analysis exceeded

ND Not Detected at the Reporting Limit

PQL Practical Quanitative Limit

S % Recovery outside of standard limits. If undiluted results may be estimated.

B Analyte detected in the associated Method Blank

E Above Quantitation Range/Estimated Value

J Analyte detected below quantitation limits

P Sample pH Not In Range

RL Reporting Limit

Page 25 of 29

Hall Environmental Analysis Laboratory, Inc.

WO#: 2303E67 06-Apr-23

Client: Vertex Resources Services, Inc.

Project: Irish Hill Area 2

Sample ID: Ics-74025 SampType: LCS TestCode: EPA Method 8015D: Gasoline Range

Client ID: LCSS Batch ID: 74025 RunNo: 95703

Prep Date: 3/30/2023 Analysis Date: 3/31/2023 SeqNo: 3464818 Units: mg/Kg

SPK value SPK Ref Val **RPDLimit** Analyte Result PQL %REC LowLimit HighLimit %RPD Qual Gasoline Range Organics (GRO) 20 5.0 25.00 Λ 81.5 70 130

Surr: BFB 2000 1000 198 37.7 212

Sample ID: mb-74025 SampType: MBLK TestCode: EPA Method 8015D: Gasoline Range

Client ID: PBS Batch ID: 74025 RunNo: 95703

Prep Date: Units: mg/Kg 3/30/2023 Analysis Date: 3/31/2023 SeqNo: 3464821

%RPD Analyte Result PQL SPK value SPK Ref Val %REC LowLimit HighLimit **RPDLimit** Qual Gasoline Range Organics (GRO) ND 5.0 Surr: BFB 940 1000 93.9 37.7 212

Sample ID: 2303E67-001ams SampType: MS TestCode: EPA Method 8015D: Gasoline Range

Client ID: WES23-01 0-4' Batch ID: 74025 RunNo: 95703

Prep Date: 3/30/2023 Analysis Date: 3/31/2023 SeqNo: 3464826 Units: mg/Kg

SPK value SPK Ref Val %RPD **RPDLimit** Analyte Result POI %REC LowLimit HighLimit Qual Gasoline Range Organics (GRO) 24 5.0 24.83 0 95.1 70 130 Surr: BFB 2100 993.0 212 37.7 212

Sample ID: 2303E67-001amsd SampType: MSD TestCode: EPA Method 8015D: Gasoline Range

Client ID: WES23-01 0-4' Batch ID: 74025 RunNo: 95703

Prep Date: 3/30/2023 Analysis Date: 3/31/2023 SeqNo: 3464828 Units: mg/Kg

SPK value SPK Ref Val %REC HighLimit %RPD **RPDLimit** Result PQL LowLimit Qual Gasoline Range Organics (GRO) 26 5.0 0 103 70 24.95 130 8.18 20 Surr: BFB 2200 998.0 222 37.7 212 0 S 0

Sample ID: Ics-74028 SampType: LCS TestCode: EPA Method 8015D: Gasoline Range

Client ID: LCSS Batch ID: 74028 RunNo: 95705

Prep Date: 3/30/2023 Analysis Date: 3/31/2023 SeqNo: 3464993 Units: mg/Kg

Result **PQL** SPK value SPK Ref Val %REC LowLimit HighLimit %RPD **RPDLimit** Qual Gasoline Range Organics (GRO) 23 5.0 0 70 25.00 90.8 130 Surr: BFB 1900 1000 195 37.7 212

Sample ID: mb-74028 TestCode: EPA Method 8015D: Gasoline Range SampType: MBLK

Client ID: PBS Batch ID: 74028 RunNo: 95705

Prep Date: 3/30/2023 Analysis Date: 3/31/2023 SeqNo: 3464994 Units: mg/Kg

SPK value SPK Ref Val %REC %RPD **RPDLimit** Analyte Result PQL LowLimit HighLimit Qual

Qualifiers:

- Value exceeds Maximum Contaminant Level
- D Sample Diluted Due to Matrix
- Holding times for preparation or analysis exceeded Н
- Not Detected at the Reporting Limit
- PQL Practical Quanitative Limit
- % Recovery outside of standard limits. If undiluted results may be estimated.
- Analyte detected in the associated Method Blank
- Above Quantitation Range/Estimated Value
- Analyte detected below quantitation limits
- Sample pH Not In Range
- RL. Reporting Limit

Page 26 of 29

Hall Environmental Analysis Laboratory, Inc.

WO#: **2303E67**

06-Apr-23

Client: Vertex Resources Services, Inc.

Project: Irish Hill Area 2

Sample ID: mb-74028 SampType: MBLK TestCode: EPA Method 8015D: Gasoline Range

Client ID: PBS Batch ID: 74028 RunNo: 95705

Prep Date: 3/30/2023 Analysis Date: 3/31/2023 SeqNo: 3464994 Units: mg/Kg

Analyte Result PQL SPK value SPK Ref Val %REC LowLimit HighLimit %RPD RPDLimit Qual

Gasoline Range Organics (GRO) ND 5.0

Surr: BFB 1000 1000 102 37.7 212

Qualifiers:

- Value exceeds Maximum Contaminant Level.
- D Sample Diluted Due to Matrix
- H Holding times for preparation or analysis exceeded
- ND Not Detected at the Reporting Limit
- PQL Practical Quanitative Limit
- S % Recovery outside of standard limits. If undiluted results may be estimated.
- B Analyte detected in the associated Method Blank
- E Above Quantitation Range/Estimated Value
- J Analyte detected below quantitation limits
- P Sample pH Not In Range
- RL Reporting Limit

Page 27 of 29

Hall Environmental Analysis Laboratory, Inc.

WO#: **2303E67**

06-Apr-23

Client: Vertex Resources Services, Inc.

Project: Irish Hill Area 2

Sample ID: Ics-74025	SampT	ype: LC	S	Tes											
Client ID: LCSS	Batcl	h ID: 74 0	025	R	RunNo: 9										
Prep Date: 3/30/2023	ep Date: 3/30/2023 Analysis Date: 3/31/2023 SeqNo: 3464881								Units: mg/Kg						
Analyte	Result	PQL	SPK value	SPK Ref Val	%REC	LowLimit	HighLimit	%RPD	RPDLimit	Qual					
Benzene	0.89	0.025	1.000	0	89.2	80	120								
Toluene	0.89	0.050	1.000	0	88.9	80	120								
Ethylbenzene	0.87	0.050	1.000	0	87.0	80	120								
Xylenes, Total	2.6	0.10	3.000	0	86.0	80	120								
Surr: 4-Bromofluorobenzene	0.93		1.000		92.5	70	130								

Sample ID: mb-74025	Samp1	ype: ME	BLK	Tes	tCode: El	PA Method	8021B: Volat	iles					
Client ID: PBS	Batcl	h ID: 74	025	F	RunNo: 9								
Prep Date: 3/30/2023	Prep Date: 3/30/2023 Analysis Date:				SeqNo: 3	464882	Units: mg/Kg						
Analyte	Result	PQL	SPK value	SPK Ref Val	%REC	LowLimit	HighLimit	%RPD	RPDLimit	Qual			
Benzene	ND	0.025											
Toluene	ND	0.050											
Ethylbenzene	ND	0.050											
Xylenes, Total	ND	0.10											
Surr: 4-Bromofluorobenzene	0.91		1.000		90.7	70	130						

Sample ID: 2303E67-002ams	SampT	Гуре: М	3	TestCode: EPA Method 8021B: Volatiles								
Client ID: WES23-02 0-4'	Batcl	h ID: 74 0	025	F	RunNo: 9							
Prep Date: 3/30/2023	Analysis D	Date: 3/	31/2023	S	SeqNo: 3	464885	Units: mg/Kg					
Analyte	Result PQL SPK value S		SPK Ref Val	%REC	LowLimit	HighLimit	%RPD	RPDLimit	Qual			
Benzene	0.96	0.024	0.9709	0	98.7	68.8	120					
Toluene	0.98	0.049	0.9709	0	101	73.6	124					
Ethylbenzene	0.98	0.049	0.9709	0	101	72.7	129					
Xylenes, Total	2.9	0.097	2.913	0	100	75.7	126					
Surr: 4-Bromofluorobenzene	0.89		0.9709		91.8	70	130					

Sample ID: 2303E67-002ams	d SampT	ype: MS	SD	Tes						
Client ID: WES23-02 0-4'	Batch	1D: 74 0	025	F	tunNo: 95703					
Prep Date: 3/30/2023	Analysis D	ate: 4/	1/2023	S	SeqNo: 3	464886	Units: mg/K			
Analyte	Result	PQL	SPK value	SPK Ref Val	%REC	LowLimit	HighLimit	%RPD	RPDLimit	Qual
Benzene	0.98	0.024	0.9690	0	101	68.8	120	2.50	20	
Toluene	1.0	0.048	0.9690	0	104	73.6	124	2.05	20	
Ethylbenzene	1.0	0.048	0.9690	0	104	72.7	129	2.58	20	
Xylenes, Total	3.0	0.097	2.907	0	103	75.7	126	2.74	20	
Surr: 4-Bromofluorobenzene	0.86		0.9690		88.4	70	130	0	0	

Qualifiers:

- Value exceeds Maximum Contaminant Level.
- D Sample Diluted Due to Matrix
- H Holding times for preparation or analysis exceeded
- ND Not Detected at the Reporting Limit
- PQL Practical Quanitative Limit
- S % Recovery outside of standard limits. If undiluted results may be estimated.
- B Analyte detected in the associated Method Blank
- E Above Quantitation Range/Estimated Value
- J Analyte detected below quantitation limits
- P Sample pH Not In Range
- RL Reporting Limit

Page 28 of 29

Hall Environmental Analysis Laboratory, Inc.

WO#: **2303E67**

06-Apr-23

Client: Vertex Resources Services, Inc.

Project: Irish Hill Area 2

Sample ID: LCS-74028	SampT	ype: LC	S	TestCode: EPA Method 8021B: Volatiles										
Client ID: LCSS	Batch	n ID: 74 0	028	R	RunNo: 9									
Prep Date: 3/30/2023	Date: 3/30/2023 Analysis Date: 3/31/2023 SeqNo: 3465021							Units: mg/Kg						
Analyte	Result PQL SPK value		SPK Ref Val	%REC	LowLimit	HighLimit	%RPD	RPDLimit	Qual					
Benzene	0.93	0.025	1.000	0	93.3	80	120							
Toluene	0.92	0.050	1.000	0	92.3	80	120							
Ethylbenzene	0.91	0.050	1.000	0	91.1	80	120							
Xylenes, Total	2.7 0.10 3.000			0 90.9 80			120							
Surr: 4-Bromofluorobenzene	0.91		1.000		91.5	70	130							

Sample ID: mb-74028	SampT	ype: ME	BLK	TestCode: EPA Method 8021B: Volatiles										
Client ID: PBS	Batch	1D: 74 0	028	F	RunNo: 9									
Prep Date: 3/30/2023	p Date: 3/30/2023 Analysis Date: 3/31/2023 SeqNo:						lo: 3465022 Units: mg/Kg							
Analyte	Result	PQL	SPK value	SPK Ref Val	%REC	LowLimit	HighLimit	%RPD	RPDLimit	Qual				
Benzene	ND	0.025												
Toluene	ND	0.050												
Ethylbenzene	ND	0.050												
Xylenes, Total	ND	0.10												
Surr: 4-Bromofluorobenzene	0.93		1.000		92.8	70	130							

Qualifiers:

- Value exceeds Maximum Contaminant Level.
- D Sample Diluted Due to Matrix
- H Holding times for preparation or analysis exceeded
- ND Not Detected at the Reporting Limit
- PQL Practical Quanitative Limit
- B Analyte detected in the associated Method Blank
- E Above Quantitation Range/Estimated Value
- J Analyte detected below quantitation limits
- P Sample pH Not In Range
- RL Reporting Limit

Page 29 of 29



Hall Environmental Analysis Laboratory 4901 Hawkins NE Albuquerque, NM 87109

TEL: 505-345-3975 FAX: 505-345-4107 Website: www.hallenvironmental.com

Sample Log-In Check List

Released to Imaging: 9/13/2023 12:57:15 PM

2. Are matrices correctly identified on Chain of Custody? Yes V No Adjusted? 13. Is it clear what analyses were requested? Yes No Checked by:	t Name: Vertex Resources Services, Inc.	Work	Order Numbe	er: 2303E67		RcptNo	1
Chain of Custody 1. Is Chain of Custody complete? 2. How was the sample delivered? 2. How was the sample delivered? 3. Was an attempt made to cool the samples? 4. Were all samples received at a temperature of >0° C to 6.0°C 5. Sample(s) in proper container(s)? 7. Are samples (except VOA and ONG) properly preserved? 8. Was preservative added to bottles? 9. Received at least 1 vial with headspace <1/4" for AQ VOA? 9. Received at least 1 vial with headspace <1/4" for AQ VOA? 1. Does paperwork match bottle labels? (Note discrepancies on chain of custody) 2. Are matrices correctly identified on Chain of Custody? 4. Were all holding times able to be met? (If no, notify customer for authorization.) **Person Notified:** **By Whom:** **Regarding:** Client Instructions:** **In Person **Regarding:** Client Instructions:** **Notified:** **Date:** **Person Notified:** **Date:** **Pos	ved By: Tracy Casarrubias	3/30/20	23 7:30:00 AI	М			
Chain of Custody 1. Is Chain of Custody complete? 2. How was the sample delivered? 2. How was the sample delivered? 2. How was the sample delivered? 3. Was an attempt made to cool the samples? 4. Were all samples received at a temperature of >0° C to 6.0°C 7. Sample(s) in proper container(s)? 7. Are samples (except VOA and ONG) properly preserved? 8. Was preservative added to bottles? 9. Received at least 1 vial with headspace <1/4" for AQ VOA? 9. Received at least 1 vial with headspace <1/4" for AQ VOA? 1. Does paperwork match bottle labels? 1. Does paperwork match bottle labels? 2. Are matrices correctly identified on Chain of Custody? 3. Is it clear what analyses were requested? 4. Were all holding times able to be met? (If no, notify customer for authorization.) Person Notified: By Whom: Regarding: Client Instructions:			23 8:14:39 AI	М			
1. Is Chain of Custody complete? 2. How was the sample delivered? 2. How was the sample delivered? 2. How was the sample delivered? 3. Was an attempt made to cool the samples? 4. Were all samples received at a temperature of >0° C to 6.0°C	wed By: 3-30-2	3					
Log In 3. Was an attempt made to cool the samples? 4. Were all samples received at a temperature of >0° C to 6.0°C Yes No NA 4. Were all samples received at a temperature of >0° C to 6.0°C Yes No NA 5. Sample(s) in proper container(s)? Yes No NO NA 6. Sufficient sample volume for indicated test(s)? Yes No NO NA 7. Are samples (except VOA and ONG) properly preserved? Yes No NA 8. Was preservative added to bottles? Yes No NA 9. Received at least 1 vial with headspace <1/4" for AQ VOA? Yes No NA 1. Does paperwork match bottle labels? Yes No No Adjusted? Yes No Adjusted? Yes No Adjusted? Yes No Checked bottles checked for pH:	of Custody						
A. Were all samples received at a temperature of >0° C to 6.0°C Yes No NA 4. Were all samples received at a temperature of >0° C to 6.0°C Yes No NA 5. Sample(s) in proper container(s)? Yes No NO NA 6. Sufficient sample volume for indicated test(s)? Yes NO NO NA 7. Are samples (except VOA and ONG) properly preserved? Yes NO NO NA 8. Was preservative added to bottles? Yes NO NO NA 9. Received at least 1 vial with headspace <1/4" for AQ VOA? Yes NO NO NA 1. Does paperwork match bottle labels? Yes NO NO NO NO NO NO NO NO NO N	Chain of Custody complete?			Yes 🗌	No 🗹	Not Present 🗌	
A. Ware all samples received at a temperature of >0° C to 6.0°C	w was the sample delivered?			<u>Courier</u>			
4. Were all samples received at a temperature of >0° C to 6.0°C Yes No No NA 5. Sample(s) in proper container(s)? Yes No No No No No No No No No N	<u>In</u>				_		
5. Sample(s) in proper container(s)? Yes V No 6. Sufficient sample volume for indicated test(s)? 7. Are samples (except VOA and ONG) properly preserved? 8. Was preservative added to bottles? 9. Received at least 1 vial with headspace <1/4" for AQ VOA? 10. Were any sample containers received broken? 11. Does paperwork match bottle labels? (Note discrepancies on chain of custody) 2. Are matrices correctly identified on Chain of Custody? 3. Is it clear what analyses were requested? 4. Were all holding times able to be met? (If no, notify customer for authorization.) Special Handling (if applicable) 15. Was client notified of all discrepancies with this order? Person Notified: By Whom: Regarding: Client Instructions:	s an attempt made to cool the sa	amples?		Yes 🗸	No 🗌	NA 🗌	
6. Sufficient sample volume for indicated test(s)? 7. Are samples (except VOA and ONG) properly preserved? 8. Was preservative added to bottles? 9. Received at least 1 vial with headspace <1/4" for AQ VOA? 10. Were any sample containers received broken? 11. Does paperwork match bottle labels? (Note discrepancies on chain of custody) 2. Are matrices correctly identified on Chain of Custody? 3. Is it clear what analyses were requested? 4. Were all holding times able to be met? (If no, notify customer for authorization.) **Deecial Handling (if applicable)* 15. Was client notified of all discrepancies with this order? Yes No No Adjusted? Yes No Checked by: Checked by: Via:eMailPhoneFaxIn Person Regarding: Client Instructions:	re all samples received at a temp	perature of >0° C	to 6.0°C	Yes 🗹	No 🗌	NA 🗆	
7. Are samples (except VOA and ONG) properly preserved? 8. Was preservative added to bottles? 9. Received at least 1 vial with headspace <1/4" for AQ VOA? 9. Received at least 1 vial with headspace <1/4" for AQ VOA? 10. Were any sample containers received broken? 11. Does paperwork match bottle labels? 12. Are matrices correctly identified on Chain of Custody? 13. Is it clear what analyses were requested? 14. Were all holding times able to be met? 15. Was client notified of all discrepancies with this order? 15. Was client notified: 16. Was client notified: 17. Date: 18. Whom: 19. Regarding: 19. Client Instructions:	mple(s) in proper container(s)?			Yes 🗹	No 🗌		
8. Was preservative added to bottles? Yes No No NA 9. Received at least 1 vial with headspace <1/4" for AQ VOA? Yes No No NA 10. Were any sample containers received broken? Yes No 11. Does paperwork match bottle labels? Yes No (Note discrepancies on chain of custody) 2. Are matrices correctly identified on Chain of Custody? Yes No 3. Is it clear what analyses were requested? Yes No 4. Were all holding times able to be met? Yes No (If no, notify customer for authorization.) Special Handling (if applicable) 15. Was client notified of all discrepancies with this order? Yes No No NA Person Notified: By Whom: Regarding: Client Instructions: No Na Person Notified: By Whom: Client Instructions: Client Instructions:	ficient sample volume for indicate	ed test(s)?		Yes 🗹	No 🗌		
9. Received at least 1 vial with headspace <1/4" for AQ VOA? Yes	samples (except VOA and ONG) properly preserve	ed?	Yes 🗹	No 🗌		
O. Were any sample containers received broken? 1. Does paperwork match bottle labels? (Note discrepancies on chain of custody) 2. Are matrices correctly identified on Chain of Custody? 3. Is it clear what analyses were requested? 4. Were all holding times able to be met? (If no, notify customer for authorization.) **Decial Handling (if applicable)* 15. Was client notified of all discrepancies with this order? Person Notified: By Whom: Regarding: Client Instructions: **In Person* **In Person* **In Person* **In Person* **In Person* **In Person* **Regarding: **Client Instructions:	s preservative added to bottles?			Yes 🗌	No 🗹	NA 🗌	
1. Does paperwork match bottle labels? (Note discrepancies on chain of custody) 2. Are matrices correctly identified on Chain of Custody? 3. Is it clear what analyses were requested? 4. Were all holding times able to be met? (If no, notify customer for authorization.) **Epecial Handling (if applicable)* 15. Was client notified of all discrepancies with this order? Person Notified: By Whom: Regarding: Client Instructions: # of preserved bottles checked for pH: (<2 c	eived at least 1 vial with headspa	ace <1/4" for AQ \	/OA?	Yes 🗌	No 🗌	NA 🗹	
1. Does paperwork match bottle labels? (Note discrepancies on chain of custody) 2. Are matrices correctly identified on Chain of Custody? 3. Is it clear what analyses were requested? 4. Were all holding times able to be met? (If no, notify customer for authorization.) **Pecial Handling (if applicable)* 15. Was client notified of all discrepancies with this order? Person Notified: By Whom: Regarding: Client Instructions:	re any sample containers receive	ed broken?		Yes	No 🗹	# of preserved	
2. Are matrices correctly identified on Chain of Custody? 3. Is it clear what analyses were requested? 4. Were all holding times able to be met? (If no, notify customer for authorization.) **Decial Handling (if applicable)* 15. Was client notified of all discrepancies with this order? Person Notified: By Whom: Regarding: Client Instructions: **Decial Handling (if applicable)* Date:				Yes 🔽	No 🗌	bottles checked for pH:	>12 unless not
3. Is it clear what analyses were requested? 4. Were all holding times able to be met? (If no, notify customer for authorization.) Epecial Handling (if applicable) 15. Was client notified of all discrepancies with this order? Person Notified: By Whom: Regarding: Client Instructions: Yes No Checked by: Che		•		Yes 🗸	No 🗆		
(If no, notify customer for authorization.) Special Handling (if applicable) 15. Was client notified of all discrepancies with this order? Yes No No NA Person Notified:		-					
Person Notified: By Whom: Regarding: Client Instructions:	re all holding times able to be me	et?		Yes 🗹	No \square	Checked by:	
Person Notified: By Whom: Regarding: Client Instructions:	o, notify customer for authorization	on.)			1	-w	3/30/2
Person Notified: By Whom: Via: eMail Phone Fax In Person Regarding: Client Instructions:		-					·
By Whom: Via: eMail Phone Fax In Person Regarding: Client Instructions:		ies with this order	?	Yes ∐	No 📙	NA 🗹	7
Regarding: Client Instructions:	,		, ,			_	
Client Instructions:			Via:	eMail] Phone [] Fax	☐ In Person	
O. Additional remarks:							
7							
7. Cooler Information Cooler No Temp °C Condition Seal Intact Seal No Seal Date Signed By		ion Coal Intact	Cool No	Cool Data	Cianad D.	1	
Cooler No Temp °C Condition Seal Intact Seal No Seal Date Signed By 1 5.2 Good Yes Yogi				Sear Date	oldued by		

Chain-of	Chain-of-Custody Record	Turn-Around Time:	HALL FNVTBONMENTAL
Client: EOC	(Vertex)	D Standard A Rush HShw	ANALYSIS LABORATORY
			www.hallenvironmental.com
Mailing Address:	On File	Irish Hills Area 2	4901 Hawkins NE - Albuquerque, NM 87109
		Project #:	
Phone #:		Q111Q-1980	Analysis Request
email or Fax#:		Project Manager:	os (Os
QA/QC Package:	☐ Level 4 (Full Validation)	Chance Dixon	DCB, s
ļ	☐ Az Compliance	Sampler: Hunter Hein	AG \ C (1.40 (1.40 ΣSS 1α S2ON
□ NELAC □ □ C		olers:	Sepoi od 50 or stals stals cov-
		Cooler Temp(including cr): 5.2 - 8:5.1	l 5D(l etho y 83 Me ir, N ir, N
Date Time Matrix	trix Sample Name		BTEX)/ 8081 Pe 8081 Pe PAHs by RCRA 8 CI) F, B 8250 (V 8270 (S Total Co
33.9.00		407	*
_	1 WES33-02 0-41		**
9.10	_		××
9.75	WES33-04 0-4')	7
9:30	WES33-05 B-4"	SOO	×
9:35	H-633-06 0-4	900	**
05.6	BES33-01 BUNEY	400	7
9.35	BES33-DD ON 4'		X X
9:40	BES33-03 4'	500	X X
94.h2	BES-33-04 4'	010	X X
9:50	1 BES33-055 H	000	メス
95:6	V 18ES23-106 H	V V 012	
Date: Time: Rell 7,136/35/3.000	Relinquished by: Hunter Menri	Received by: Via: Date Time	e Remarks:
-	Relinquished by:	ia: courre Date	Time
Bhana 19m	Charlesana	3/30/2	8
43		BEVIEW	ice of this possibility. Any sub-contracted data will be clearly notated on the analytical report.

If necessary, samples submitted to Hall Environmental maybe subcontracted to other accredited laboratories. This serves as notice of this possibility. Any sub-contracted data will be clearly notated on the analytical report.

- L
•
1
9
~
~~
0
_
-
00
00
3
C i
- 24
0
000
5.4
6
0.0
₹.4
-
4
• •
-
7.3
\sim
\sim
\sim
ŏ
00
y 00
y 00
by 00
d by Oc
d by Oc
1 by 00
ved by OC
d by Oc
eived by OC
eived by OC
ceived by Oc
eceived by OC
eceived by OC
ceived by Oc
eceived by OC

Turn-Around Time:		Project Name:	's Area 2 4901 Hawki	Project #:	NT490	*O:	PO4, 5 12 (802) 12 (802)	Sampler: Hwwter Met. 1 1 1 1 1 1 1 1 1 1 1 1 1 1 1 1 1 1 1	# of Coolers: #	(Including CF): 5.2 (°C) (C) Method (CF): 5.2 (°C) (Method (CF): 5.2	Container Preservative HEAL No. (A) 801 B C (C) 8270 (C)	Ice OB XX	4,	BES33-BG 4" OU XX XX X	8E523-10 4' X X X X X X X X X X	XX FIO 17) H (85533-13 4' OIG XX X	() () () H	15 41	BE533-46 4' V 020 XX 100	k Ž	Meceived by: Via: Date	when we will also the Mark of Date Time	Alah
Chain-of-Custody Record	(Vertex)					V	☐ Level 4 (Full Valida	☐ Az Compliance				1	BES23-08	BES33-139	BES33-10	RES33-11	BES33- 12	BES33-13	BES33-14	BE523-15	BES33-16		Relinquished by:	Relinquished hy:	/ W W W W W W W W W W
Chain-of-	Client: FOG		Mailing Address:		Phone #:	email or Fax#:	QA/QC Package:		EDD (Type)	(54(:))	Date Time Matrix	3/28/18/10/00/50/5	1 70:05	05:05	20.25	20:30	10.35	10:30	70.35	DH:07	136.45 V		Date: Time: Relind		<u> </u>

Released to Imaging: 9/13/2023 12:57:15 PM

District I
1625 N. French Dr., Hobbs, NM 88240
Phone: (575) 393-6161 Fax: (575) 393-0720 District II

811 S. First St., Artesia, NM 88210 Phone:(575) 748-1283 Fax:(575) 748-9720 District III

1000 Rio Brazos Rd., Aztec, NM 87410 Phone:(505) 334-6178 Fax:(505) 334-6170

1220 S. St Francis Dr., Santa Fe, NM 87505 Phone:(505) 476-3470 Fax:(505) 476-3462

State of New Mexico Energy, Minerals and Natural Resources Oil Conservation Division 1220 S. St Francis Dr. **Santa Fe, NM 87505**

CONDITIONS

Action 210729

CONDITIONS

Operator:	OGRID:
EOG RESOURCES INC	7377
P.O. Box 2267	Action Number:
Midland, TX 79702	210729
	Action Type:
	[C-141] Release Corrective Action (C-141)

CONDITIONS

Created By	Condition	Condition Date
jharimor	None	9/13/2023