





talonlpe.com • 866.742.0742



Closure Report

Government D #006 Eddy County, New Mexico API ID # 30-015-25315 Incident # NMCS0318225470

Prepared For:

Matador Resources 5347 N. 26th Street 2nd Floor. Artesia, NM 88210

Prepared By:

Talon/LPE 408 W. Texas Avenue Artesia, New Mexico 88210

September 28, 2023



NMOCD

Subject:

506 W. Texas Ave Artesia, NM 88210

Closure Report

Government D #006 Eddy County, New Mexico API # 30-015-25315

Incident # NMCS0318225470

To Whom It May Concern,

BLM 620 E. Greene St. Carlsbad. NM 88220

Matador Resources contracted Talon/LPE (Talon) to perform soil assessment and remediation services at the above referenced location. The incident description, soil sampling results, and the closure request are presented herein.

Site Information

The Government D #006 is located approximately 7 miles northeast of Carlsbad, New Mexico. The legal location for this release is Unit Letter H, Section 12, Township 21 South and Range 27 East in Eddy County, New Mexico. More specifically the latitude and longitude for the release are 32.4967346 and -104.1366196. A Site Location Map Figure 2 is presented in Appendix I.

According to the soil survey provided by the United States Department of Agriculture National Resources Conservation Services, the soil in this area is comprised of Gypsum land-Reeves complex, 0 to 3 percent slopes. The referenced soil data is presented in Appendix II. Per the New Mexico Bureau of Geology and Mineral Resources, the local geology consists of Piedmont alluvial deposits Holocene to lower Pleistocene in age.

Groundwater and Site Characterization

Based on the New Mexico Office of the State Engineer Database, the nearest reported groundwater depth is 39 feet below ground surface (bgs) but is located greater than 0.5 miles from the subject site. The FEMA Flood Service Center does not locate the site in a 100-year flood plain. Further research of the Bureau of Land Management Karst data indicates that this site is situated within a high potential Karst area. See Appendix II for the site characterization data.

Approximate Dept	th to Groundwater	39 feet bgs
∐Yes⊠No	Within 300 feet of any continuously flowing wa any other significant watercourse	tercourse or
∐Yes⊠No	Within 200 feet of any lakebed, sinkhole or a p	laya lake
∐Yes ⊠No	Within 300 feet from an occupied permanent reschool, hospital, institution or church	esidence,
∐Yes ⊠No	Within 500 feet of a spring or a private, domes well used by less than five households for dom watering purposes	
∐Yes ⊠No	Within 1000 feet of any freshwater well or sprin	ng
∐Yes ⊠No	Within incorporated municipal boundaries or w municipal freshwater well field covered under a ordinance adopted pursuant to Section 3-2703	a municipal
□Yes ⊠No	Within 300 feet of a wetland	
□Yes ⊠No	Within the area overlying a subsurface mine	
□Yes ⊠No	Within an unstable area	
□Yes ⊠No	Within a 100-year floodplain	

With no depth to water source available that meets New Mexico Oil Conservation Division's (NMOCD) criteria within $\frac{1}{2}$ mile of the site, the responsible party must therefore adhere to the cleanup criteria for this site of groundwater less than 50 feet bgs, Table I, NMOCD Rule 19.15.29 NMAC.

Table I Closure Criteria for Soils Impacted by a Release									
Depth below horizontal extents of release to ground water less than 10,000 mg/l TDS	Constituent	Method	Limit						
≤ 50 feet	Total Chlorides	EPA 300.0 or SM4500 CI B	600 mg/kg						
	TPH (GRO+DRO+MRO)	EPA SW-846 Method 8015M	100 mg/kg						
	BTEX	EPA SW-846 Method 8021B or 8260B	50 mg/kg						
	Benzene	EPA SW-846 Method 8021B or 8260B	10 mg/kg						

Incident Description

Matador personnel noted a historical spill had been reported on June 23, 2003, that needed to be addressed. The C-141 submitted to the NMOCD, incident number NMCS0318225470, stated a hole was noted a hole in a fused part of the flowline, resulting in the release of unknown amount of crude oil. The site map is presented in Appendix I.

Site Assessment

On June 28th, 2023, Talon personnel mobilized to the site to conduct an initial site assessment of the site east of the wellhead. The impacted area was photographed, sampled utilizing a hand auger, and mapped. All soil samples were properly packaged, preserved, and transported to Cardinal laboratories with the chain of custody for analysis of Total Chlorides (Method SM4500Cl-B), TPH (EPA Method 8015M), and volatile organics (BTEX, EPA Method 8021B). Sample locations are shown on the attached Figure 1 (Appendix I) and the results of our sampling event are presented on the following data table.

Table 1
Intial Site Assessment

	Government D #6											
Sample ID	Sample Date	Depth (BGS)	Benzene mg/kg	BTEX mg/kg	GRO mg/kg	DRO mg/kg	MRO mg/kg	Total TPH mg/kg	Chlorides mg/kg			
NMOCD Table 1 Closure			10	50	DRO	100	600					
Criteria	Criteria 19.15.29 NMAC			mg/kg	combin	ed = 100	mg/kg	mg/kg	mg/kg			
S-1	6/28/23	1' R	ND	ND	ND	65.4	37.8	103.2	64.0			
S-2	6/28/23	1' R	ND	ND	ND	66.2	53.6	119.8	32.0			
S-3	6/28/23	1' R	ND	ND	ND	123	70.7	193.7	32.0			
BG-1	6/28/23	1'	ND	ND	ND	ND	ND	0	48.0			

NOTES:

BGS Below ground

surface

mg/kg Milligrams per

kilogram

TPH Total Petroleum

Hydrocarbons

GRO Gasoline range organics

DRO Diesel range organics

MRO Motor oil range organics

S Sample

R Refusal

Analyte Not

ND Detected

3 | P a g e

Highlighted cells indicate exceedance of NMOCD Table 1

Closure Criteria

Remediation Activities

On September 1, 2023, Talon personnel returned to location to remove impacted soils located around suspected historical release area in pasture. A Hydrovac was used to excavate 3.5 feet bgs. of contaminated soils and confimation samples were collected. The samples were transported with the chain of custody to Envirotech Laboratories, for analysis of Total Chlorides (EPA 300), Total Petroleum Hydrocarbons (TPH, EPA Method 8015D) and Volatile Organics (BTEX, EPA Method 8021B).

The soil sample results from the laboratory analytical are summarized in the data table below. Sample locations are illustrated on Figure 5 in Appendix I and complete laboratory analytical reports are presented in Appendix V.

Table 2Confirmation Samples

	Government D # 006											
Sample ID	Sample Date	Depth (BGS)	Benzene mg/kg	BTEX mg/kg	GRO mg/kg	DRO mg/kg	MRO mg/kg	Total TPH mg/kg	Chlorides mg/kg			
NMOCD Table 1 Closure Criteria 19.15.29 NMAC			10 mg/kg	50 mg/kg		+ GRO + ned = 100		100 mg/kg	600 mg/kg			
C-1	9/1/23	3.5'	ND	ND	ND	ND	ND	0	184			
SW-1	9/1/23	0-3.5'	ND	ND	ND	ND	ND	0	204			
SW-2	9/1/23	0-3.5'	ND	ND	ND	ND	ND	0	194			

NOTES:

BGS Below ground

surface

Milligrams per

mg/kg kilogram

TPH Total Petroleum

Hydrocarbons

GRO Gasoline range organics

DRO Diesel range organics

MRO Motor oil range organics

C Confirmation Sample

SW Sidewall Sample

ND Analyte Not Detected

Highlighted cells indicate exceedance of NMOCD Table 1 Closure Criteria

Remedial Action Summary

- The impacted areas on location were excavated to depth of 3.5 feet bgs
 Talon personnel utilized a PID and field titrated soil samples for total
 chlorides to guide the vertical and horizontal extents of the excavation
 process.
- Pursuant to NMOCD guidance, confirmation soil samples were collected at 200 square foot intervals and analyzed for TPH, BTEX and Total Chlorides to insure all areas had reached NMOCD closure criteria.
- The excavated areas were backfilled with new like material (caliche), machine compacted, and contoured to match the surrounding location.
- Copies of the Final C-141s are presented in Appendix III.
- Photographic documentation is provided in Appendix IV.

Closure

On behalf of Matador Resources, we respectfully request that no further actions be required and that closure of this incident be granted.

Respectfully submitted,

Talon/LPE

Chad Hensley Project Manager

Chal Hander

Attachments:

Appendix I Site Maps

Appendix II Groundwater Data, Soil Survey, FEMA Flood Map

Appendix III C-141 Form

Appendix IV Photographic Documentation

Appendix V Laboratory Report



Appendix I

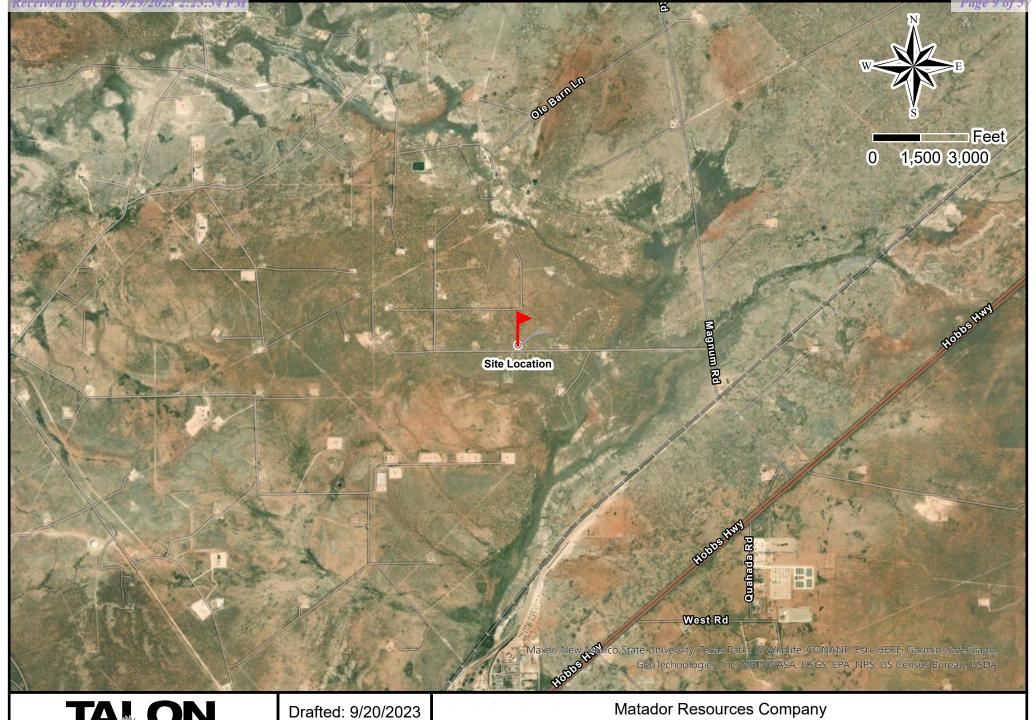
Site Maps



TALON
LPE

Released to Imaging: 11/1/2023 11:20:45 AM

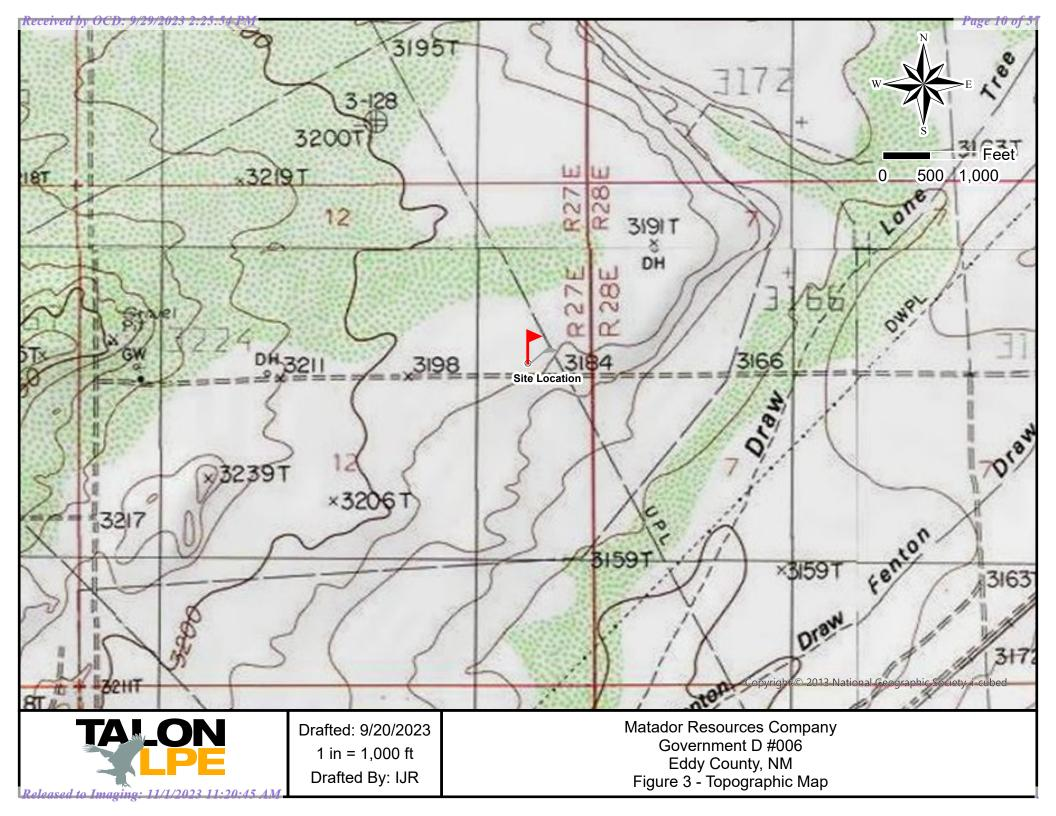
Drafted: 9/20/2023 1 in = 20 ft Drafted By: IJR Matador Resources Company
Government D #006
Eddy County, NM
Figure 1 - Site Assessment Map

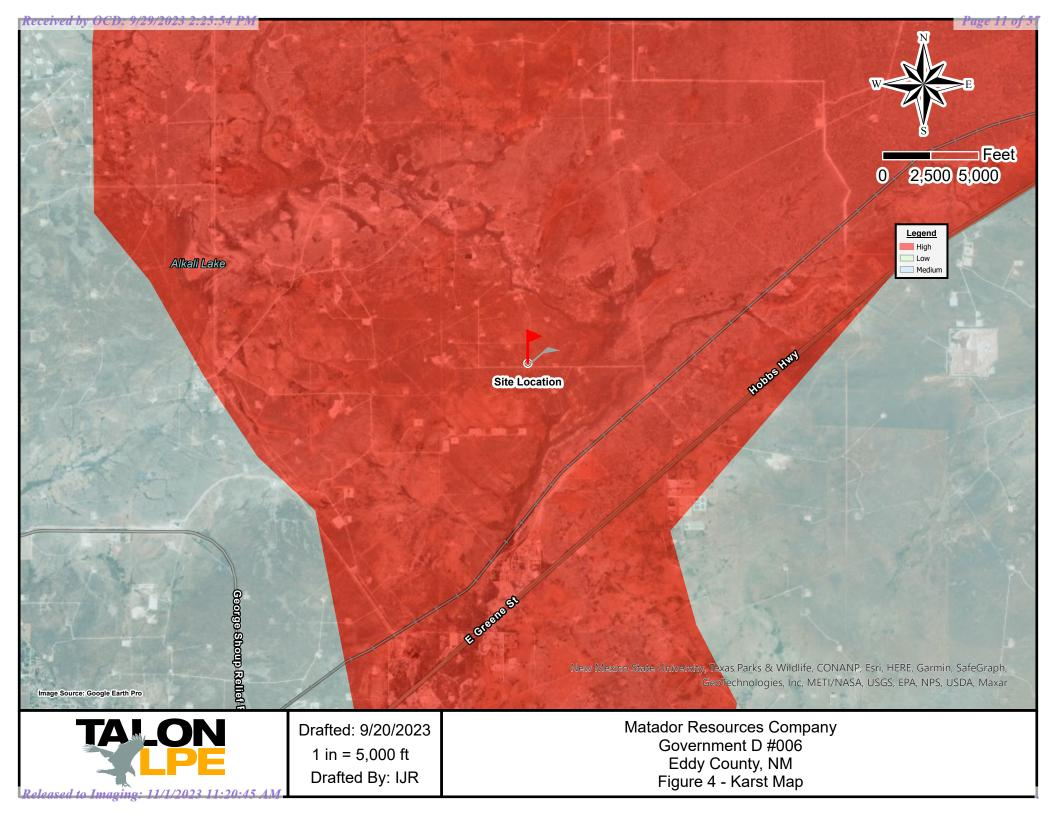


TALON
LPE

Roleased to Imaging: 11/1/2023 11:20:45

Drafted: 9/20/2023 1 in = 3,000 ft Drafted By: IJR Matador Resources Company
Government D #006
Eddy County, NM
Figure 2 - Site Location Map







TALON
LPE

Released to Imaging: 11/1/2023 11:20:45 AM

Drafted: 9/20/2023 1 in = 20 ft Drafted By: IJR Matador Resources Company Government D #006 Eddy County, NM Figure 5 - Excavation Map



Appendix II

Groundwater Data
Soil Survey
FEMA Flood Map

Received by OCD: 9/29/2023 2:25:54 PM



New Mexico Office of the State Engineer

Water Column/Average Depth to Water

(A CLW#### in the POD suffix indicates the POD has been replaced & no longer serves a water right file.)

(R=POD has been replaced, O=orphaned, C=the file is

POD

closed)

(quarters are 1=NW 2=NE 3=SW 4=SE)

(quarters are smallest to largest) (NAD83 UTM in meters)

(In feet)

		Sub-		Q	Q	Q								W	[/] ater
POD Number	Code	basin	County	64	16	4	Sec	Tws	Rng	X	\mathbf{Y}	DistanceDe	othWellDep	thWater Co	lumn
<u>C 03268 POD1</u>		CUB	ED	4	2	4	01	21S	27E	581201	3596915	1093	48	13	35
<u>C 02992</u>		C	ED	3	3	2	01	21S	27E	580594	3597311*	1572	250	186	64
<u>C 03350</u>		C	ED	1	4	2	01	21S	27E	580896	3597476	1664	76	8	68
<u>C 03272 POD1</u>		CUB	ED	4	3	1	18	21S	28E	581632	3594114*	1789	22	9	13
C 03689 POD1		C	ED	1	1	2	01	21S	27E	580490	3598014	2275	95	10	85
<u>C 00469</u>	C	CUB	ED		1	4	02	21S	27E	579078	3596994*	2343	767		
C 03864 POD1		CUB	ED	2	4	4	13	21S	27E	581218	3593472	2355	160	45	115
<u>C 00473</u>	C	CUB	ED		3	2	14	21S	27E	579087	3594177*	2609	562		
C 03607 POD1		CUB	ED	2	2	2	24	21S	27E	581145	3593139	2686	275	10	265
C 03525 POD3		CUB	ED	1	1	1	01	21S	27E	579728	3598332	2862	30		
<u>C 00465</u>	C	CUB	ED	3	2	1	14	21S	27E	578576	3594475*	2870			
C 03525 POD4		CUB	ED	1	1	1	01	21S	27E	579728	3598362	2889	29		
C 03525 POD1		CUB	ED	1	1	1	01	21S	27E	579702	3598362	2901	31	20	11
<u>CP 00627 POD2</u>		CP	ED	1	2	3	17	21S	28E	583360	3593982	2908	175		
C 03525 POD2		CUB	ED	2	2	2	02	21S	27E	579676	3598362	2914	29	20	9
<u>CP 01861 POD1</u>		CP	ED	4	1	4	08	21S	28E	584023	3595285	2963	160	70	90

Average Depth to Water:

39 feet

Minimum Depth:

8 feet



MAP LEGEND

Area of Interest (AOI)

Area of Interest (AOI)

Soils

Soil Map Unit Polygons

Soil Map Unit Lines

Soil Map Unit Points

Special Point Features

(2)

Blowout

Borrow Pit

Clay Spot

Closed Depression

Gravel Pit

Gravelly Spot

Landfill Lava Flow

Marsh or swamp

Mine or Quarry

Miscellaneous Water Perennial Water

Rock Outcrop

Saline Spot Sandy Spot

Severely Eroded Spot

Sinkhole

Slide or Slip Sodic Spot

å

Spoil Area Stony Spot

Very Stony Spot

Ŷ

Wet Spot Other

Δ

Special Line Features

Water Features

Streams and Canals

Transportation

Rails

Interstate Highways

US Routes

Major Roads

~

Local Roads

Background

Aerial Photography

MAP INFORMATION

The soil surveys that comprise your AOI were mapped at 1:20.000.

Warning: Soil Map may not be valid at this scale.

Enlargement of maps beyond the scale of mapping can cause misunderstanding of the detail of mapping and accuracy of soil line placement. The maps do not show the small areas of contrasting soils that could have been shown at a more detailed scale.

Please rely on the bar scale on each map sheet for map measurements.

Source of Map: Natural Resources Conservation Service

Web Soil Survey URL: Coordinate System: Web Mercator (EPSG:3857)

Maps from the Web Soil Survey are based on the Web Mercator projection, which preserves direction and shape but distorts distance and area. A projection that preserves area, such as the Albers equal-area conic projection, should be used if more accurate calculations of distance or area are required.

This product is generated from the USDA-NRCS certified data as of the version date(s) listed below.

Soil Survey Area: Eddy Area, New Mexico Survey Area Data: Version 18, Sep 8, 2022

Soil map units are labeled (as space allows) for map scales 1:50,000 or larger.

Date(s) aerial images were photographed: Nov 12, 2022—Dec 2, 2022

The orthophoto or other base map on which the soil lines were compiled and digitized probably differs from the background imagery displayed on these maps. As a result, some minor shifting of map unit boundaries may be evident.

Map Unit Legend

Map Unit Symbol	Map Unit Name	Acres in AOI	Percent of AOI
GR	Gypsum land-Reeves complex, 0 to 3 percent slopes, eroded	64.5	40.5%
PA	Pajarito loamy fine sand, 0 to 3 percent slopes, eroded	15.9	10.0%
RG	Reeves-Gypsum land complex, 0 to 3 percent slopes	78.9	49.5%
Totals for Area of Interest	-	159.3	100.0%

Map Unit Descriptions

The map units delineated on the detailed soil maps in a soil survey represent the soils or miscellaneous areas in the survey area. The map unit descriptions, along with the maps, can be used to determine the composition and properties of a unit.

A map unit delineation on a soil map represents an area dominated by one or more major kinds of soil or miscellaneous areas. A map unit is identified and named according to the taxonomic classification of the dominant soils. Within a taxonomic class there are precisely defined limits for the properties of the soils. On the landscape, however, the soils are natural phenomena, and they have the characteristic variability of all natural phenomena. Thus, the range of some observed properties may extend beyond the limits defined for a taxonomic class. Areas of soils of a single taxonomic class rarely, if ever, can be mapped without including areas of other taxonomic classes. Consequently, every map unit is made up of the soils or miscellaneous areas for which it is named and some minor components that belong to taxonomic classes other than those of the major soils.

Most minor soils have properties similar to those of the dominant soil or soils in the map unit, and thus they do not affect use and management. These are called noncontrasting, or similar, components. They may or may not be mentioned in a particular map unit description. Other minor components, however, have properties and behavioral characteristics divergent enough to affect use or to require different management. These are called contrasting, or dissimilar, components. They generally are in small areas and could not be mapped separately because of the scale used. Some small areas of strongly contrasting soils or miscellaneous areas are identified by a special symbol on the maps. If included in the database for a given area, the contrasting minor components are identified in the map unit descriptions along with some characteristics of each. A few areas of minor components may not have been observed, and consequently they are not mentioned in the descriptions, especially where the pattern was so complex that it was impractical to make enough observations to identify all the soils and miscellaneous areas on the landscape.

The presence of minor components in a map unit in no way diminishes the usefulness or accuracy of the data. The objective of mapping is not to delineate pure taxonomic classes but rather to separate the landscape into landforms or

landform segments that have similar use and management requirements. The delineation of such segments on the map provides sufficient information for the development of resource plans. If intensive use of small areas is planned, however, onsite investigation is needed to define and locate the soils and miscellaneous areas.

An identifying symbol precedes the map unit name in the map unit descriptions. Each description includes general facts about the unit and gives important soil properties and qualities.

Soils that have profiles that are almost alike make up a *soil series*. Except for differences in texture of the surface layer, all the soils of a series have major horizons that are similar in composition, thickness, and arrangement.

Soils of one series can differ in texture of the surface layer, slope, stoniness, salinity, degree of erosion, and other characteristics that affect their use. On the basis of such differences, a soil series is divided into *soil phases*. Most of the areas shown on the detailed soil maps are phases of soil series. The name of a soil phase commonly indicates a feature that affects use or management. For example, Alpha silt loam, 0 to 2 percent slopes, is a phase of the Alpha series.

Some map units are made up of two or more major soils or miscellaneous areas. These map units are complexes, associations, or undifferentiated groups.

A *complex* consists of two or more soils or miscellaneous areas in such an intricate pattern or in such small areas that they cannot be shown separately on the maps. The pattern and proportion of the soils or miscellaneous areas are somewhat similar in all areas. Alpha-Beta complex, 0 to 6 percent slopes, is an example.

An association is made up of two or more geographically associated soils or miscellaneous areas that are shown as one unit on the maps. Because of present or anticipated uses of the map units in the survey area, it was not considered practical or necessary to map the soils or miscellaneous areas separately. The pattern and relative proportion of the soils or miscellaneous areas are somewhat similar. Alpha-Beta association, 0 to 2 percent slopes, is an example.

An *undifferentiated group* is made up of two or more soils or miscellaneous areas that could be mapped individually but are mapped as one unit because similar interpretations can be made for use and management. The pattern and proportion of the soils or miscellaneous areas in a mapped area are not uniform. An area can be made up of only one of the major soils or miscellaneous areas, or it can be made up of all of them. Alpha and Beta soils, 0 to 2 percent slopes, is an example.

Some surveys include *miscellaneous areas*. Such areas have little or no soil material and support little or no vegetation. Rock outcrop is an example.

Eddy Area, New Mexico

GR—Gypsum land-Reeves complex, 0 to 3 percent slopes, eroded

Map Unit Setting

National map unit symbol: 1w4h Elevation: 3,000 to 5,000 feet

Mean annual precipitation: 10 to 14 inches Mean annual air temperature: 60 to 64 degrees F

Frost-free period: 190 to 220 days

Farmland classification: Not prime farmland

Map Unit Composition

Gypsum land: 55 percent

Reeves and similar soils: 35 percent *Minor components*: 10 percent

Estimates are based on observations, descriptions, and transects of the mapunit.

Description of Gypsum Land

Setting

Landform: Ridges, plains, hills

Landform position (two-dimensional): Shoulder, backslope, footslope, toeslope Landform position (three-dimensional): Side slope, head slope, nose slope, crest

Down-slope shape: Convex Across-slope shape: Linear

Parent material: Residuum weathered from gypsum

Interpretive groups

Land capability classification (irrigated): None specified

Land capability classification (nonirrigated): 8s

Hydric soil rating: No

Description of Reeves

Setting

Landform: Ridges, plains, hills

Landform position (two-dimensional): Shoulder, backslope, footslope, toeslope Landform position (three-dimensional): Side slope, head slope, nose slope, crest

Down-slope shape: Convex Across-slope shape: Linear

Parent material: Residuum weathered from gypsum

Typical profile

H1 - 0 to 8 inches: sandy loam H2 - 8 to 32 inches: clay loam

H3 - 32 to 60 inches: gypsiferous material

Properties and qualities

Slope: 0 to 1 percent

Depth to restrictive feature: More than 80 inches

Drainage class: Well drained

Runoff class: High

Capacity of the most limiting layer to transmit water (Ksat): Very low to moderately

low (0.00 to 0.06 in/hr)

Depth to water table: More than 80 inches

Frequency of flooding: None Frequency of ponding: None

Calcium carbonate, maximum content: 25 percent

Gypsum, maximum content: 80 percent

Maximum salinity: Very slightly saline to moderately saline (2.0 to 8.0 mmhos/cm)

Sodium adsorption ratio, maximum: 4.0

Available water supply, 0 to 60 inches: Low (about 4.3 inches)

Interpretive groups

Land capability classification (irrigated): 3s Land capability classification (nonirrigated): 7s

Hydrologic Soil Group: B

Ecological site: R070BC007NM - Loamy

Hydric soil rating: No

Minor Components

Unnamed soils

Percent of map unit: 10 percent

Hydric soil rating: No

PA—Pajarito loamy fine sand, 0 to 3 percent slopes, eroded

Map Unit Setting

National map unit symbol: 1w54 Elevation: 2,700 to 5,500 feet

Mean annual precipitation: 5 to 15 inches

Mean annual air temperature: 57 to 70 degrees F

Frost-free period: 180 to 250 days

Farmland classification: Not prime farmland

Map Unit Composition

Pajarito and similar soils: 98 percent Minor components: 2 percent

Estimates are based on observations, descriptions, and transects of the mapunit.

Description of Pajarito

Setting

Landform: Plains, interdunes, dunes

Landform position (three-dimensional): Side slope

Down-slope shape: Convex, linear Across-slope shape: Linear, convex

Parent material: Mixed alluvium and/or eolian sands

Typical profile

H1 - 0 to 13 inches: loamy fine sand H2 - 13 to 36 inches: fine sandy loam H3 - 36 to 60 inches: fine sandy loam

Properties and qualities

Slope: 0 to 3 percent

Depth to restrictive feature: More than 80 inches

Drainage class: Well drained Runoff class: Very low

Capacity of the most limiting layer to transmit water (Ksat): High (2.00 to 6.00

in/hr)

Depth to water table: More than 80 inches

Frequency of flooding: None Frequency of ponding: None

Calcium carbonate, maximum content: 15 percent

Maximum salinity: Nonsaline to very slightly saline (0.0 to 2.0 mmhos/cm)

Sodium adsorption ratio, maximum: 1.0

Available water supply, 0 to 60 inches: Moderate (about 7.9 inches)

Interpretive groups

Land capability classification (irrigated): 2e Land capability classification (nonirrigated): 7e

Hydrologic Soil Group: A

Ecological site: R070BD003NM - Loamy Sand

Hydric soil rating: No

Minor Components

Berino

Percent of map unit: 1 percent

Ecological site: R070BD003NM - Loamy Sand

Hydric soil rating: No

Wink

Percent of map unit: 1 percent

Ecological site: R070BD003NM - Loamy Sand

Hydric soil rating: No

RG—Reeves-Gypsum land complex, 0 to 3 percent slopes

Map Unit Setting

National map unit symbol: 1w5f Elevation: 1,250 to 5,000 feet

Mean annual precipitation: 10 to 25 inches
Mean annual air temperature: 57 to 70 degrees F

Frost-free period: 190 to 235 days

Farmland classification: Not prime farmland

Map Unit Composition

Reeves and similar soils: 55 percent

Gypsum land: 30 percent Minor components: 15 percent

Estimates are based on observations, descriptions, and transects of the mapunit.

Description of Reeves

Setting

Landform: Ridges, plains, hills

Landform position (two-dimensional): Shoulder, backslope, footslope, toeslope Landform position (three-dimensional): Side slope, head slope, nose slope, crest

Down-slope shape: Convex Across-slope shape: Linear

Parent material: Residuum weathered from gypsum

Typical profile

H1 - 0 to 8 inches: loam H2 - 8 to 32 inches: clay loam

H3 - 32 to 60 inches: gypsiferous material

Properties and qualities

Slope: 0 to 1 percent

Depth to restrictive feature: More than 80 inches

Drainage class: Well drained

Runoff class: High

Capacity of the most limiting layer to transmit water (Ksat): Very low to moderately

low (0.00 to 0.06 in/hr)

Depth to water table: More than 80 inches

Frequency of flooding: None Frequency of ponding: None

Calcium carbonate, maximum content: 25 percent

Gypsum, maximum content: 80 percent

Maximum salinity: Very slightly saline to moderately saline (2.0 to 8.0 mmhos/cm)

Sodium adsorption ratio, maximum: 4.0

Available water supply, 0 to 60 inches: Low (about 4.3 inches)

Interpretive groups

Land capability classification (irrigated): 3s Land capability classification (nonirrigated): 7s

Hydrologic Soil Group: B

Ecological site: R070BC007NM - Loamy

Hydric soil rating: No

Description of Gypsum Land

Setting

Landform: Ridges, plains, hills

Landform position (two-dimensional): Shoulder, backslope, footslope, toeslope Landform position (three-dimensional): Side slope, head slope, nose slope, crest

Down-slope shape: Convex Across-slope shape: Linear

Parent material: Residuum weathered from gypsum

Interpretive groups

Land capability classification (irrigated): None specified

Land capability classification (nonirrigated): 8s

Hydric soil rating: No

Minor Components

Largo

Percent of map unit: 5 percent

Ecological site: R070BC007NM - Loamy

Hydric soil rating: No

Reagan

Percent of map unit: 5 percent

Ecological site: R070BC007NM - Loamy

Hydric soil rating: No

Cottonwood

Percent of map unit: 5 percent Ecological site: R070BC033NM - Salty Bottomland

Hydric soil rating: No

National Flood Hazard Layer FIRMette **FEMA** 04°8'31"W 32°30'3"N AREA OF MINIMAL FLOOD HAZARD Eddy County 350120

Feet

2,000

250

500


1,000

1,500

1:6,000

Legend

SEE FIS REPORT FOR DETAILED LEGEND AND INDEX MAP FOR FIRM PANEL LAYOUT



Digital Data Available

Jurisdiction Boundary

— --- Coastal Transect Baseline

Hydrographic Feature

Profile Baseline

No Digital Data Available

MAP PANELS Unmapped

OTHER

FEATURES

The pin displayed on the map is an approximate point selected by the user and does not represent an authoritative property location.

This map complies with FEMA's standards for the use of digital flood maps if it is not void as described below. The basemap shown complies with FEMA's basemap accuracy standards

The flood hazard information is derived directly from the authoritative NFHL web services provided by FEMA. This map was exported on 9/19/2023 at 2:32 PM and does not reflect changes or amendments subsequent to this date and time. The NFHL and effective information may change or become superseded by new data over time.

This map image is void if the one or more of the following map elements do not appear: basemap imagery, flood zone labels, legend, scale bar, map creation date, community identifiers, FIRM panel number, and FIRM effective date. Map images for unmapped and unmodernized areas cannot be used for regulatory purposes.



Appendix III

C-141 Forms

NMOCD Correspondence

District I
1625 N. French Dr., Hobbs, NM 88240
District II
811 S. First St., Artesia, NM 88210
District III
1000 Rio Brazos Road, Aztec, NM 87410
District IV
1220 S. St. Francis Dr., Santa Fe, NM 87505

State of New Mexico Energy Minerals and Natural Resources Department

Oil Conservation Division 1220 South St. Francis Dr. Santa Fe, NM 87505 Form C-141 Revised August 24, 2018 Submit to appropriate OCD District office

Incident ID	NMCS0318225470
District RP	
Facility ID	
Application ID	

Release Notification

Responsible Party

Responsible Party Matador Resources					OGRID	228937		
Contact Name Clinton Talley					Contact Telephone 337-319-8398			
Contact ema	^{il} clin	ton.talley@mat	adorresources.	com	Incident #	(assigned by OCD)	NMCS0318225470	
Contact mai	ling address	5347 N. 26th	n Street 2nd Flo	oor, Art	tesia, NM 8	8210		
			Location	ı of R	elease So	ource		
Latitude 32	.4967346				Longitude _	-104.1366196	3	
			(NAD 83 in d	ecimal de	grees to 5 decim	nal places)		
Site Name	GOVERI	NMENT D #006			Site Type	Oil Release	;	
Date Release	Discovered				API# (if app	olicable) 30-015-2	25315	
Unit Letter	Section	Township	Damas		Coun			
		•	Range	+		ity		
Н	12	21s	27e	Eddy	У			
Surface Owne	r: State	Federal T	ribal 🔲 Private ((Name:)	
			Nature an	d Wal		Dalaasa		
			Nature an	u voi	iume of f	Keiease		
				h calculat	ions or specific		volumes provided below)	
Crude Oi		Volume Release	ed (bbls) U	nknov	wn Volume Recovered (bbls) Unknown			
Produced	Water	Volume Release	ed (bbls)			Volume Recov	rered (bbls)	
		Is the concentral produced water	tion of dissolved	chloride	e in the	Yes No)	
Condensa	ate	Volume Release				Volume Recov	vered (bbls)	
☐ Natural C	J as	Volume Release	ed (Mcf)			Volume Recov	vered (Mcf)	
Other (describe) Volume/Weight Released (provide units				le units)) Volume/Weight Recovered (provide units)			
Cause of Rel	ease					I		
	Pumne	r reported leak	at fuse of 2" n	olyline	Dlaced c	lamp on flowli	ine	
	Fullipe	r reported leak	at luse of 2 p	Olymne	. Flaceu C	iamp on nown	me.	

73	-	_			_
Page	,	1		7	1
1 466	Ziel.	/	\boldsymbol{v}		/

Incident ID	NMCS0318225470
District RP	
Facility ID	
Application ID	

Was this a major release as defined by	If YES, for what reason(s) does the respon	nsible party consider this a major release?
19.15.29.7(A) NMAC?		
☐ Yes ☑ No		
If YES, was immediate no	Lotice given to the OCD? By whom? To when	nom? When and by what means (phone, email, etc)?
	Initial Ro	esponse
The responsible	party must undertake the following actions immediatel	y unless they could create a safety hazard that would result in injury
✓ The source of the rele	ease has been stopped.	
	s been secured to protect human health and	the environment.
Released materials ha	ave been contained via the use of berms or c	likes, absorbent pads, or other containment devices.
All free liquids and re	ecoverable materials have been removed and	d managed appropriately.
If all the actions described	d above have <u>not</u> been undertaken, explain	why:
has begun, please attach	a narrative of actions to date. If remedial	emediation immediately after discovery of a release. If remediation efforts have been successfully completed or if the release occurred elease attach all information needed for closure evaluation.
		best of my knowledge and understand that pursuant to OCD rules and
public health or the environs	ment. The acceptance of a C-141 report by the C	fications and perform corrective actions for releases which may endanger OCD does not relieve the operator of liability should their operations have
		at to groundwater, surface water, human health or the environment. In responsibility for compliance with any other federal, state, or local laws
Printed Name: Clinton	Talley	Title: EHS
Signature: Clint	Talley Com	Date: 9/28/2023
email: clinton.talley@	matadorresources.com	Telephone: 337-319-8398
OCD Only		
Received by:		Date:

	Page 28 of 5	57
Incident ID	NMCS0318225470	
District RP		
Facility ID		
Application ID		

Site Assessment/Characterization

This information must be provided to the appropriate district office no later than 90 days after the release discovery date.

What is the shallowest depth to groundwater beneath the area affected by the release?	39	(ft bgs)		
Did this release impact groundwater or surface water?	☐ Yes ☑	No		
Are the lateral extents of the release within 300 feet of a continuously flowing watercourse or any other significant watercourse?	☐ Yes ☑	No		
Are the lateral extents of the release within 200 feet of any lakebed, sinkhole, or playa lake (measured from the ordinary high-water mark)?	☐ Yes ☑	No		
Are the lateral extents of the release within 300 feet of an occupied permanent residence, school, hospital, institution, or church?	☐ Yes ☑	No		
Are the lateral extents of the release within 500 horizontal feet of a spring or a private domestic fresh water well used by less than five households for domestic or stock watering purposes?	☐ Yes ☑	No		
Are the lateral extents of the release within 1000 feet of any other fresh water well or spring?	☐ Yes ☑	No		
Are the lateral extents of the release within incorporated municipal boundaries or within a defined municipal fresh water well field?	☐ Yes ☑	No		
Are the lateral extents of the release within 300 feet of a wetland?	☐ Yes ☑	No		
Are the lateral extents of the release overlying a subsurface mine?	☐ Yes ☑	No		
Are the lateral extents of the release overlying an unstable area such as karst geology?	☐ Yes ☑	No		
Are the lateral extents of the release within a 100-year floodplain?	☐ Yes ☑	No		
Did the release impact areas not on an exploration, development, production, or storage site?	☐ Yes ☑	No		
Attach a comprehensive report (electronic submittals in .pdf format are preferred) demonstrating the lateral and vertical extents of soil contamination associated with the release have been determined. Refer to 19.15.29.11 NMAC for specifics.				
Characterization Report Checklist: Each of the following items must be included in the report.				
 ✓ Scaled site map showing impacted area, surface features, subsurface features, delineation points, and monitoring wells. ✓ Field data ✓ Data table of soil contaminant concentration data ✓ Depth to water determination 				
 ✓ Determination of water sources and significant watercourses within ½-mile of the lateral extents of the release ✓ Boring or excavation logs 				

If the site characterization report does not include completed efforts at remediation of the release, the report must include a proposed remediation plan. That plan must include the estimated volume of material to be remediated, the proposed remediation technique, proposed sampling plan and methods, anticipated timelines for beginning and completing the remediation. The closure criteria for a release are contained in Table 1 of 19.15.29.12 NMAC, however, use of the table is modified by site- and release-specific parameters.

✓ Photographs including date and GIS information

✓ Laboratory data including chain of custody

▼ Topographic/Aerial maps

Received by OCD: 9/29/2023 2:25:54 PM Form C-141 State of New Mexico Page 4 Oil Conservation Division

	Page 29 of	57
Incident ID	NMCS0318225470	
District RP		
Facility ID		
Application ID		

I hereby certify that the information given above is true and complete to the regulations all operators are required to report and/or file certain release not public health or the environment. The acceptance of a C-141 report by the failed to adequately investigate and remediate contamination that pose a threaddition, OCD acceptance of a C-141 report does not relieve the operator of and/or regulations.	ifications and perform corrective actions for releases which may endanger OCD does not relieve the operator of liability should their operations have eat to groundwater, surface water, human health or the environment. In
Printed Name: Clinton Talley	Title: EHS
Signature: Clint Talley	Date: 9/28/2023
Signature: Clint Talley email: clinton.talley@matadorresources.com	Telephone: 337-319-8398
OCD Only	
Received by:	Date:

Page 30 of 57

Incident ID	NMCS0318225470
District RP	
Facility ID	
Application ID	

Closure

The responsible party must attach information demonstrating they have complied with all applicable closure requirements and any conditions or directives of the OCD. This demonstration should be in the form of a comprehensive report (electronic submittals in .pdf format are preferred) including a scaled site map, sampling diagrams, relevant field notes, photographs of any excavation prior to backfilling, laboratory data including chain of custody documents of final sampling, and a narrative of the remedial activities. Refer to 19.15.29.12 NMAC.

Closure Report Attachment Checklist: Each of the following items must be included in the closure report.				
✓ A scaled site and sampling diagram as described in 19.15.29.11 NMAC				
Photographs of the remediated site prior to backfill or photos of the liner integrity if applicable (Note: appropriate OCD District office must be notified 2 days prior to liner inspection)				
☐ Laboratory analyses of final sampling (Note: appropriate ODC District office must be notified 2 days prior to final sampling)				
Description of remediation activities				
and regulations all operators are required to report and/or file certa may endanger public health or the environment. The acceptance of should their operations have failed to adequately investigate and rehuman health or the environment. In addition, OCD acceptance of	lations. The responsible party acknowledges they must substantially conditions that existed prior to the release or their final land use in			
Printed Name: Clinton Talley	Title: EHS			
Printed Name: Clinton Talley Signature: Clint Talley email: clinton.talley@matadorresources.com	Date: 9/28/2023			
email: clinton.talley@matadorresources.com	Telephone: 337-319-8398			
	_			
OCD Only				
Received by:	Date:			
Closure approval by the OCD does not relieve the responsible party of liability should their operations have failed to adequately investigate and remediate contamination that poses a threat to groundwater, surface water, human health, or the environment nor does not relieve the responsible party of compliance with any other federal, state, or local laws and/or regulations.				
Closure Approved by: Ashley Maxwell	Date: 11/01/2023			
Printed Name: Ashley Maxwell	Title: Environmental Specialist			

From: Wells, Shelly, EMNRD
To: Chad Hensley

Cc: Bratcher, Michael, EMNRD; Harimon, Jocelyn, EMNRD

Subject: RE: [EXTERNAL] RE: Confirmation Sampling Event

Date: Wednesday, August 9, 2023 4:30:46 PM

Attachments: <u>image001.png</u>

image002.png image003.png

This message originated from an **External Source**. Please use proper judgment and caution when opening attachments, clicking links, or responding to this email.

Hi Chad,

The OCD has received your notification. Include a copy of this and all notifications in the remedial and/or closure reports to ensure the notifications are documented in the project file.

Thank you,

Shelly

Shelly Wells * Environmental Specialist-Advanced Environmental Bureau EMNRD-Oil Conservation Division 1220 S. St. Francis Drive|Santa Fe, NM 87505 (505)469-7520|Shelly.Wells@emnrd.nm.gov

http://www.emnrd.state.nm.us/OCD/

From: Chad Hensley <chensley@talonlpe.com>
Sent: Wednesday, August 9, 2023 3:36 PM

To: Enviro, OCD, EMNRD < OCD. Enviro@emnrd.nm.gov>

Cc: Nathaniel Rose <nrose@talonlpe.com>

Subject: [EXTERNAL] RE: Confirmation Sampling Event

CAUTION: This email originated outside of our organization. Exercise caution prior to clicking on links or opening attachments.

To whom it may concern,

Talon on behalf of Matador is conducting a sampling event for:

Goverment D NMCS0318225470 8/14/2023 at 9am

Chad Hensley

Environmental Project Manager

Office: 575.746.8768 x708 Direct: 575.616.4023 Cell: 575.246.0032 Fax: 575.746.8905 Emergency: 866.742.0742 Web: <u>www.talonlpe.com</u>



At Talon/LPE, we are quality in all things, including communication. Have a question? Need a quote? Send an email to <u>clientrelations@talonlpe.com</u>.

From: Chad Hensley

Sent: Wednesday, August 9, 2023 3:24 PM

To: Enviro, OCD, EMNRD < OCD. Enviro@emnrd.nm.gov>

Cc: Nathaniel Rose < nrose@talonlpe.com > **Subject:** Confirmation Sampling Event

To whom it may concern,

Talon on behalf of Matador is conducting a sampling event for:

Merchant D NMCS0318225470 8/14/2023 at 9am

Chad Hensley

Environmental Project Manager

Direct: 575.616.4023 Cell: 575.246.0032 Fax: 575.746.8905 Emergency: 866.742.0742 Web: www.talonlpe.com

Office: 575.746.8768 x708



At Talon/LPE, we are quality in all things, including communication. Have a question? Need a quote? Send an email to clientrelations@talonlpe.com.



Appendix IV


Photographic Documentation





Photograph No.1 Description:

Outlined Excavation



Excavation



Photograph No.3 Description:

Finished Hydrovac



Appendix V

Laboratory Reports

Report to: Chad Hensley







5796 U.S. Hwy 64 Farmington, NM 87401

Phone: (505) 632-1881 Envirotech-inc.com





envirotech

Practical Solutions for a Better Tomorrow

Analytical Report

Talon LPE

Project Name: Government D

Work Order: E309022

Job Number: 23042-0001

Received: 9/5/2023

Revision: 1

Report Reviewed By:

Walter Hinchman Laboratory Director 9/11/23

Envirotech Inc. certifies the test results meet all requirements of TNI unless noted otherwise.

Statement of Data Authenticity: Envirotech Inc, attests the data reported has not been altered in any way.

Partial or incomplete reproduction of this report is prohibited, unless approved by Envirotech Inc.

Envirotech Inc, holds the Utah TNI certification NM00979 for data reported.

Envirotech Inc, holds the Texas TNI certification T104704557 for data reported.

Date Reported: 9/11/23

Chad Hensley 408 W Texas Ave Artesia, NM 88210

Project Name: Government D

Workorder: E309022

Date Received: 9/5/2023 8:15:00AM

Chad Hensley,

Thank you for choosing Envirotech, Inc. as your analytical testing laboratory for the sample(s) received on, 9/5/2023 8:15:00AM, under the Project Name: Government D.

The analytical test results summarized in this report with the Project Name: Government D apply to the individual samples collected, identified and submitted bearing the project name on the enclosed chain-of-custody. Subcontracted sample analyses not conducted by Envirotech, Inc., are attached in full as issued by the subcontract laboratory.

Please review the Chain-of-Custody (COC) and Sample Receipt Checklist (SRC) for any issues reguarding sample receipt temperature, containers, preservation etc. To best understand your test results, review the entire report summarizing your sample data and the associated quality control batch data.

All reported data in this analytical report were analyzed according to the referenced method(s) and are in compliance with the latest NELAC/TNI standards, unless otherwise noted. Samples or analytical quality control parameters not meeting specific QC criteria are qualified with a data flag. Data flag definitions are located in the Notes and Definitions section of this analytical report.

If you have any questions concerning this report, please feel free to contact Envirotech, Inc.

Respectfully,

Walter Hinchman

Laboratory Director Office: 505-632-1881

Cell: 775-287-1762

whinchman@envirotech-inc.com

Raina Schwanz

Laboratory Administrator Office: 505-632-1881

rainaschwanz@envirotech-inc.com

Alexa Michaels

Sample Custody Officer Office: 505-632-1881

labadmin@envirotech-inc.com

Field Offices:

Southern New Mexico Area Lynn Jarboe

Technical Representative/Client Services

Office: 505-421-LABS(5227)

Cell: 505-320-4759

ljarboe@envirotech-inc.com

West Texas Midland/Odessa Area Rayny Hagan Technical Representative

Office: 505-421-LABS(5227)

Envirotech Web Address: www.envirotech-inc.com



Table of Contents

Title Page	1
Cover Page	2
Table of Contents	3
Sample Summary	4
Sample Data	5
SW-1	5
SW-2	6
C-1 3.5'	7
QC Summary Data	8
QC - Volatile Organics by EPA 8021B	8
QC - Nonhalogenated Organics by EPA 8015D - GRO	9
QC - Nonhalogenated Organics by EPA 8015D - DRO/ORO	10
QC - Anions by EPA 300.0/9056A	11
Definitions and Notes	12
Chain of Custody etc.	13

Sample Summary

ſ	Talon LPE	Project Name:	Government D	Reported:
1	408 W Texas Ave	Project Number:	23042-0001	Reported.
1	Artesia NM, 88210	Project Manager:	Chad Hensley	09/11/23 10:51

Client Sample ID	Lab Sample ID Matrix	Sampled	Received	Container
SW-1	E309022-01A Soil	09/01/23	09/05/23	Glass Jar, 4 oz.
SW-2	E309022-02A Soil	09/01/23	09/05/23	Glass Jar, 4 oz.
C-1 3.5'	E309022-03A Soil	09/01/23	09/05/23	Glass Jar, 4 oz.



Sample Data

Talon LPE	Project Name:	Government D	
408 W Texas Ave	Project Number:	23042-0001	Reported:
Artesia NM, 88210	Project Manager:	Chad Hensley	9/11/2023 10:51:56AM

SW-1

E309022-01

		1207022 01				
Analyte	Result	Reporting Limit	Dilution	Prepared	Analyzed	Notes
Volatile Organics by EPA 8021B		mg/kg	Anal	yst: IY		Batch: 2336040
Benzene	ND	0.0250	1	09/06/23	09/07/23	
Ethylbenzene	ND	0.0250	1	09/06/23	09/07/23	
Toluene	ND	0.0250	1	09/06/23	09/07/23	
o-Xylene	ND	0.0250	1	09/06/23	09/07/23	
p,m-Xylene	ND	0.0500	1	09/06/23	09/07/23	
Total Xylenes	ND	0.0250	1	09/06/23	09/07/23	
Surrogate: 4-Bromochlorobenzene-PID		94.1 %	70-130	09/06/23	09/07/23	
Nonhalogenated Organics by EPA 8015D - GRO	mg/kg	mg/kg	Anal	yst: IY		Batch: 2336040
Gasoline Range Organics (C6-C10)	ND	20.0	1	09/06/23	09/07/23	
Surrogate: 1-Chloro-4-fluorobenzene-FID		93.4 %	70-130	09/06/23	09/07/23	
Nonhalogenated Organics by EPA 8015D - DRO/ORO	mg/kg	mg/kg	Anal	Analyst: KM		Batch: 2336059
Diesel Range Organics (C10-C28)	ND	25.0	1	09/06/23	09/08/23	
Oil Range Organics (C28-C36)	ND	50.0	1	09/06/23	09/08/23	
Surrogate: n-Nonane		99.7 %	50-200	09/06/23	09/08/23	
Anions by EPA 300.0/9056A	mg/kg	mg/kg	Anal	yst: BA		Batch: 2336055
Chloride	204	20.0	1	09/06/23	09/10/23	



Sample Data

Talon LPE	Project Name:	Government D	
408 W Texas Ave	Project Number:	23042-0001	Reported:
Artesia NM, 88210	Project Manager:	Chad Hensley	9/11/2023 10:51:56AM

SW-2

E309022-02

		Reporting				
Analyte	Result	Limit	Dilution	n Prepared	Analyzed	Notes
Volatile Organics by EPA 8021B	mg/kg	mg/kg	Ana	alyst: IY		Batch: 2336040
Benzene	ND	0.0250	1	09/06/23	09/07/23	
Ethylbenzene	ND	0.0250	1	09/06/23	09/07/23	
Toluene	ND	0.0250	1	09/06/23	09/07/23	
o-Xylene	ND	0.0250	1	09/06/23	09/07/23	
p,m-Xylene	ND	0.0500	1	09/06/23	09/07/23	
Total Xylenes	ND	0.0250	1	09/06/23	09/07/23	
Surrogate: 4-Bromochlorobenzene-PID		94.7 %	70-130	09/06/23	09/07/23	
Nonhalogenated Organics by EPA 8015D - GRO	mg/kg	mg/kg	Ana	alyst: IY		Batch: 2336040
Gasoline Range Organics (C6-C10)	ND	20.0	1	09/06/23	09/07/23	
Surrogate: 1-Chloro-4-fluorobenzene-FID		94.0 %	70-130	09/06/23	09/07/23	
Nonhalogenated Organics by EPA 8015D - DRO/ORO	mg/kg	mg/kg	Ana	Analyst: KM		Batch: 2336059
Diesel Range Organics (C10-C28)	ND	25.0	1	09/06/23	09/08/23	
Oil Range Organics (C28-C36)	ND	50.0	1	09/06/23	09/08/23	
Surrogate: n-Nonane		103 %	50-200	09/06/23	09/08/23	
Anions by EPA 300.0/9056A	mg/kg	mg/kg	Ana	alyst: BA		Batch: 2336055
Chloride	194	20.0	1	09/06/23	09/10/23	



Sample Data

Talon LPE	Project Name:	Government D	
408 W Texas Ave	Project Number:	23042-0001	Reported:
Artesia NM, 88210	Project Manager:	Chad Hensley	9/11/2023 10:51:56AM

C-1 3.5'

E309022-03

		Reporting				
Analyte	Result	Limit	Dilutio	n Prepared	Analyzed	Notes
Volatile Organics by EPA 8021B	mg/kg	mg/kg	An	alyst: IY		Batch: 2336040
Benzene	ND	0.0250	1	09/06/23	09/07/23	
Ethylbenzene	ND	0.0250	1	09/06/23	09/07/23	
Toluene	ND	0.0250	1	09/06/23	09/07/23	
o-Xylene	ND	0.0250	1	09/06/23	09/07/23	
p,m-Xylene	ND	0.0500	1	09/06/23	09/07/23	
Total Xylenes	ND	0.0250	1	09/06/23	09/07/23	
Surrogate: 4-Bromochlorobenzene-PID		95.6 %	70-130	09/06/23	09/07/23	
Nonhalogenated Organics by EPA 8015D - GRO	mg/kg	mg/kg	An	alyst: IY		Batch: 2336040
Gasoline Range Organics (C6-C10)	ND	20.0	1	09/06/23	09/07/23	
Surrogate: 1-Chloro-4-fluorobenzene-FID		93.1 %	70-130	09/06/23	09/07/23	
Nonhalogenated Organics by EPA 8015D - DRO/ORO	mg/kg	mg/kg	An	Analyst: KM		Batch: 2336059
Diesel Range Organics (C10-C28)	ND	25.0	1	09/06/23	09/08/23	
Oil Range Organics (C28-C36)	ND	50.0	1	09/06/23	09/08/23	
Surrogate: n-Nonane		103 %	50-200	09/06/23	09/08/23	
Anions by EPA 300.0/9056A	mg/kg	mg/kg	An	alyst: BA		Batch: 2336055
	184	20.0		09/06/23	09/10/23	•



		QC 5	umm	ary Data	•				
Talon LPE 408 W Texas Ave		Project Name: Project Number:		Government D					Reported:
Artesia NM, 88210		Project Manager:		Chad Hensley				Ģ	0/11/2023 10:51:56AM
		Volatile O	rganics	by EPA 802	1B				Analyst: IY
Analyte	Result	Reporting Limit	Spike Level	Source Result	Rec	Rec Limits	RPD	RPD Limit	
	mg/kg	mg/kg	mg/kg	mg/kg	%	%	%	%	Notes
Blank (2336040-BLK1)							Prepared: 0	9/06/23 Ar	nalyzed: 09/07/23
Benzene	ND	0.0250							
Ethylbenzene	ND	0.0250							
Toluene	ND	0.0250							
o-Xylene	ND	0.0250							
p,m-Xylene	ND	0.0500							
Total Xylenes	ND	0.0250							
Surrogate: 4-Bromochlorobenzene-PID	7.59		8.00		94.9	70-130			
LCS (2336040-BS1)							Prepared: 0	9/06/23 Ar	nalyzed: 09/07/23
Benzene	4.28	0.0250	5.00		85.6	70-130			
Ethylbenzene	4.28	0.0250	5.00		85.6	70-130			
Toluene	4.41	0.0250	5.00		88.2	70-130			
o-Xylene	4.31	0.0250	5.00		86.2	70-130			
o,m-Xylene	8.74	0.0500	10.0		87.4	70-130			
Total Xylenes	13.0	0.0250	15.0		87.0	70-130			
Surrogate: 4-Bromochlorobenzene-PID	7.35		8.00		91.9	70-130			
Matrix Spike (2336040-MS1)				Source: 1	E309014-	01	Prepared: 0	9/06/23 Ar	nalyzed: 09/07/23
Benzene	4.63	0.0250	5.00	ND	92.6	54-133			
Ethylbenzene	4.63	0.0250	5.00	ND	92.6	61-133			
Toluene	4.66	0.0250	5.00	ND	93.1	61-130			
o-Xylene	4.63	0.0250	5.00	ND	92.5	63-131			
p,m-Xylene	9.44	0.0500	10.0	ND	94.4	63-131			
Total Xylenes	14.1	0.0250	15.0	ND	93.8	63-131			
Surrogate: 4-Bromochlorobenzene-PID	7.50		8.00		93.7	70-130			
Matrix Spike Dup (2336040-MSD1)				Source: 1	E309014-	01	Prepared: 0	9/06/23 Ar	nalyzed: 09/07/23
Benzene	4.47	0.0250	5.00	ND	89.3	54-133	3.59	20	
Ethylbenzene	4.50	0.0250	5.00	ND	89.9	61-133	3.00	20	
Toluene	4.51	0.0250	5.00	ND	90.2	61-130	3.20	20	
o-Xylene	4.49	0.0250	5.00	ND	89.9	63-131	2.92	20	
p,m-Xylene	9.15	0.0500	10.0	ND	91.5	63-131	3.10	20	



20

3.04

90.9

93.7

63-131

70-130

ND

13.6

7.50

0.0250

15.0

8.00

Total Xylenes

Surrogate: 4-Bromochlorobenzene-PID

Talon LPE	Project Name:	Government D	Reported:
408 W Texas Ave	Project Number:	23042-0001	
Artesia NM, 88210	Project Manager:	Chad Hensley	9/11/2023 10:51:56AM

Artesia NM, 88210		Project Manage	r: Cł	nad Hensley				9/11	/2023 10:51:56AN
	Nonhalogenated Organics by EPA 8015D - GRO							Analyst: IY	
Analyte	Result mg/kg	Reporting Limit mg/kg	Spike Level mg/kg	Source Result mg/kg	Rec %	Rec Limits %	RPD %	RPD Limit %	Notes
Blank (2336040-BLK1)							Prepared: 0	9/06/23 Analy	/zed: 09/07/23
Gasoline Range Organics (C6-C10)	ND	20.0							
Surrogate: 1-Chloro-4-fluorobenzene-FID	7.29		8.00		91.2	70-130			
LCS (2336040-BS2)							Prepared: 0	9/06/23 Analy	zed: 09/07/23
Gasoline Range Organics (C6-C10)	43.4	20.0	50.0		86.8	70-130			
Surrogate: 1-Chloro-4-fluorobenzene-FID	7.55		8.00		94.3	70-130			
Matrix Spike (2336040-MS2)				Source:	E309014-	01	Prepared: 0	9/06/23 Analy	zed: 09/07/23
Gasoline Range Organics (C6-C10)	47.4	20.0	50.0	ND	94.8	70-130			
Surrogate: 1-Chloro-4-fluorobenzene-FID	7.49		8.00		93.6	70-130			
Matrix Spike Dup (2336040-MSD2)				Source:	E309014-	01	Prepared: 0	9/06/23 Analy	zed: 09/07/23
Gasoline Range Organics (C6-C10)	49.9	20.0	50.0	ND	99.9	70-130	5.27	20	
Surrogate: 1-Chloro-4-fluorobenzene-FID	7.53		8.00		94.2	70-130			

Talon LPE	Project Name:	Government D	Reported:
408 W Texas Ave	Project Number:	23042-0001	•
Artesia NM, 88210	Project Manager:	Chad Hensley	9/11/2023 10:51:56AM

Artesia NM, 88210		Project Manage	r: Cr	nad Hensley				:	9/11/2023 10:51:56AF
	Nonha	logenated Or	ganics by	EPA 8015I) - DRO	/ORO			Analyst: KM
Analyte	Result	Reporting Limit	Spike Level	Source Result	Rec	Rec Limits	RPD	RPD Limit	
	mg/kg	mg/kg	mg/kg	mg/kg	%	%	%	%	Notes
Blank (2336059-BLK1)							Prepared: 0	9/06/23 Ai	nalyzed: 09/07/23
Diesel Range Organics (C10-C28)	ND	25.0							
Dil Range Organics (C28-C36)	ND	50.0							
Surrogate: n-Nonane	51.6		50.0		103	50-200			
LCS (2336059-BS1)							Prepared: 0	9/06/23 A	nalyzed: 09/07/23
Diesel Range Organics (C10-C28)	260	25.0	250		104	38-132			
Surrogate: n-Nonane	50.3		50.0		101	50-200			
Matrix Spike (2336059-MS1)				Source:	E308244-0	03	Prepared: 0	9/06/23 A	nalyzed: 09/07/23
Diesel Range Organics (C10-C28)	263	25.0	250	ND	105	38-132			
Surrogate: n-Nonane	51.6		50.0		103	50-200			
Matrix Spike Dup (2336059-MSD1)				Source:	E308244-0	03	Prepared: 0	9/06/23 A	nalyzed: 09/07/23
Diesel Range Organics (C10-C28)	260	25.0	250	ND	104	38-132	0.915	20	
Surrogate: n-Nonane	52.5		50.0		105	50-200			



Talon LPE 408 W Texas Ave		Project Name: Project Number:		overnment D					Reported:
Artesia NM, 88210		Project Manager		had Hensley					9/11/2023 10:51:56AM
		Anions	by EPA	300.0/9056	4				Analyst: BA
Analyte	Result	Reporting Limit mg/kg	Spike Level mg/kg	Source Result mg/kg	Rec	Rec Limits	RPD %	RPD Limit %	Notes
Blank (2336055-BLK1)							Prepared: 0	9/06/23 A	nalyzed: 09/08/23
Chloride LCS (2336055-BS1)	ND	20.0					Prepared: 0	9/06/23 A	nalyzed: 09/08/23
Chloride	242	20.0	250		96.9	90-110			
Matrix Spike (2336055-MS1)				Source:	E309018-	01	Prepared: 0	9/06/23 A	nalyzed: 09/08/23
Chloride	329	200	250	ND	132	80-120			M2
Matrix Spike Dup (2336055-MSD1)				Source:	E309018-	01	Prepared: 0	9/06/23 A	nalyzed: 09/08/23
Chloride	247	200	250	ND	98.9	80-120	28.5	20	

QC Summary Report Comment:

Calculations are based off of the raw (non-rounded) data. However, for reporting purposes all QC data is rounded to three significant figures. Therefore, hand calculated values may differ slightly.



Definitions and Notes

Talon LPE	Project Name: Government D	
408 W Texas Ave	Project Number: 23042-0001	Reported:
Artesia NM, 88210	Project Manager: Chad Hensley	09/11/23 10:51

M2 Matrix spike recovery was outside quality control limits. The associated LCS spike recovery was acceptable.

ND Analyte NOT DETECTED at or above the reporting limit

NR Not Reported

RPD Relative Percent Difference

DNI Did Not Ignite

Note (1): Methods marked with ** are non-accredited methods.

Note (2): Soil data is reported on an "as received" weight basis, unless reported otherwise.



Project Information

Chain of Custody

Page _	of
--------	----

Received by OCD: 9/29/2023 2:25:54 PM

roject: Government D Attention:					40.00	e On	ιy	A PARTUR GOD AT	100		ΤĀ	\!	CPAP	rogram
		Lab	WO#	interes.		Job N			1D	2D	3D	Standard	CWA	SDWA
roject Manager: Chad Hensley Address:		JE.	309	UZ	_			000				X		
ddress: 408 W. Texas Ave		<u> </u>				Analy	sis a	nd Metho	od					RCRA
ty, State, Zip Arlesia, NM 88210 Phone: hone: 575-746-8768 Email:			O by											<u>l. </u>
		l	/OR				_		_			1111	State	T word
mail: chensley@talonlpe.com eport due by:		l	DRO	021	8260	ឧ	300.0		ĮΣ		<u>×</u>		UT AZ	X
	Lab	1	100	by 8021	8 8	ls 60	de 3		lχ		اں	X		
Sampled Sampled Matrix Containers Sample ID	Number		TPH GRO/DRO/ORO by 8015		voc by	Metals 6010	Chloride :		BGDOC		ЭОС		Remarks	
30 \ 9-1-23 soil 1 SW-1	1		Х	Х			Х							
310 SW-2	2	1												
346 1 C-1 3.5'	3		1	1			1							
		· ·												
									\dagger	+	\vdash			
						\vdash			+-	+	$\frac{1}{1}$			
							_		+	_	H			
dditional Instructions:					<u> </u>						Ш			
field sampler), attest to the validity and authenticity of this sample. I am aware that tampering with or intentionally mislab te or time of collection is considered fraud and may be grounds for legal action. Sampled by:								_				eived on ice the day °C on subsequent da		ed or received
elinquished by (Signature) Date 911 23 Time Received by (Signature)	Date G.1.7	 ンろ	Time	P Z	 0	Rece	ived	on ice:		ab U	se Onl	ly.		
elinquished by: (Signature) Date Time Received by: (Signature) 1835	9:1.2	3	To	CH		T1						T3		
India mosso 9.2.23 Time Received by: (Signature)	Date 9/5/2	13	Time			AVG	Tem	ם°C	4			an on a second		
mple Matrix: S - Soil, Sd - Solid, Sg - Sludge, A - Aqueous, O - Other	Container	r Typ							er gl	ass, v -	- VOA	ee This had the second or a	<u> Artiset - Namerojoj</u>	<u> </u>
ote: Samples are discarded 30 days after results are reported unless other arrangements are made. Hazardou												eport for the ana	lysis of the	above



Envirotech Analytical Laboratory

Sample Receipt Checklist (SRC)

Instructions: Please take note of any NO checkmarks.

If we receive no response concerning these items within 24 hours of the date of this notice, all the samples will be analyzed as requested.

Client:	Talon LPE	Date Received:	09/05/23 0	8:15		Work Order ID:	E309022
Phone:	(575) 746-8768	Date Logged In:	09/05/23 1	0:21		Logged In By:	Caitlin Mars
Email:	chensley@talonlpe.com	Due Date:		7:00 (4 day TAT)		20 ,	
Chain of	Custody (COC)						
	ne sample ID match the COC?		Yes				
	ne number of samples per sampling site location m	atch the COC	Yes				
	amples dropped off by client or carrier?		Yes	Carrier: C	<u>ourier</u>		
	e COC complete, i.e., signatures, dates/times, requ	ested analyses?	Yes				
5. Were a	Il samples received within holding time? Note: Analysis, such as pH which should be conducted i.e, 15 minute hold time, are not included in this disucs:	•	Yes	_		<u>Comment</u>	s/Resolution
	Turn Around Time (TAT)						
6. Did the	e COC indicate standard TAT, or Expedited TAT?		Yes				
Sample C	Cooler sample cooler received?		Yes				
	was cooler received in good condition?		Yes				
• 1	e sample(s) received intact, i.e., not broken?						
			Yes				
	custody/security seals present?		No				
	, were custody/security seals intact?		NA				
	e sample received on ice? If yes, the recorded temp is 4°0 Note: Thermal preservation is not required, if samples a minutes of sampling	are received w/i 15	Yes				
13. If no	visible ice, record the temperature. Actual samp	le temperature: 4°0	<u>C</u>				
Sample C							
	queous VOC samples present?		No				
	OC samples collected in VOA Vials?		NA				
16. Is the	head space less than 6-8 mm (pea sized or less)?		NA				
17. Was a	trip blank (TB) included for VOC analyses?		NA				
18. Are no	on-VOC samples collected in the correct container	rs?	Yes				
19. Is the a	appropriate volume/weight or number of sample conta	ainers collected?	Yes				
Field Lab	<u>oel</u>						
	field sample labels filled out with the minimum in	formation:					
	ample ID?		Yes				
	rate/Time Collected? collectors name?		Yes	_			
	Preservation		No				
	the COC or field labels indicate the samples were	nreserved?	No				
	ample(s) correctly preserved?	proservou	NA				
	filteration required and/or requested for dissolved	metals?	No				
	ase Sample Matrix		110				
	the sample have more than one phase, i.e., multiph	13529	No				
	, does the COC specify which phase(s) is to be ana		No				
		ilyzeu:	NA				
	act Laboratory						
	amples required to get sent to a subcontract laborat	-	No				
29. Was a	subcontract laboratory specified by the client and	if so who?	NA	Subcontract Lab	: na		
Client Ir	<u>istruction</u>						

Date



July 03, 2023

CHAD HENSLEY

TALON LPE

408 W. TEXAS AVE.

ARTESIA, NM 88210

RE: GOVERNMENT D #6

Enclosed are the results of analyses for samples received by the laboratory on 06/28/23 14:45.

Cardinal Laboratories is accredited through Texas NELAP under certificate number T104704398-22-15. Accreditation applies to drinking water, non-potable water and solid and chemical materials. All accredited analytes are denoted by an asterisk (*). For a complete list of accredited analytes and matrices visit the TCEQ website at www.tceq.texas.gov/field/ga/lab accred certif.html.

Cardinal Laboratories is accreditated through the State of Colorado Department of Public Health and Environment for:

Method EPA 552.2 Haloacetic Acids (HAA-5)
Method EPA 524.2 Total Trihalomethanes (TTHM)
Method EPA 524.4 Regulated VOCs (V1, V2, V3)

Accreditation applies to public drinking water matrices.

Celey D. Keine

This report meets NELAP requirements and is made up of a cover page, analytical results, and a copy of the original chain-of-custody. If you have any questions concerning this report, please feel free to contact me.

Sincerely,

Celey D. Keene

Lab Director/Quality Manager



Analytical Results For:

TALON LPE CHAD HENSLEY 408 W. TEXAS AVE. ARTESIA NM, 88210 Fax To: (575) 745-8905

Received: 06/28/2023 Sampling Date: 06/28/2023 Reported: 07/03/2023 Sampling Type: Soil

Project Name: GOVERNMENT D #6 Sampling Condition: ** (See Notes)
Project Number: 702.520.060.01 Sample Received By: Tamara Oldaker

Project Location: MATADOR - EDDY COUNTY

Sample ID: S - 1 1' (H233344-01)

BTEX 8021B	mg/	/kg	Analyze	d By: MS					
Analyte	Result	Reporting Limit	Analyzed	Method Blank	BS	% Recovery	True Value QC	RPD	Qualifier
Benzene*	<0.050	0.050	06/29/2023	ND	2.25	112	2.00	3.93	
Toluene*	<0.050	0.050	06/29/2023	ND	2.26	113	2.00	4.52	
Ethylbenzene*	<0.050	0.050	06/29/2023	ND	2.12	106	2.00	1.67	
Total Xylenes*	<0.150	0.150	06/29/2023	ND	6.55	109	6.00	1.06	
Total BTEX	<0.300	0.300	06/29/2023	ND					
Surrogate: 4-Bromofluorobenzene (PID	110 9	% 71.5-13	4						
Chloride, SM4500CI-B	mg,	/kg	Analyze	d By: AC					
Analyte	Result	Reporting Limit	Analyzed	Method Blank	BS	% Recovery	True Value QC	RPD	Qualifier
Chloride	64.0	16.0	06/29/2023	ND	416	104	400	3.77	
TPH 8015M	mg,	/kg	Analyze	d By: MS					
Analyte	Result	Reporting Limit	Analyzed	Method Blank	BS	% Recovery	True Value QC	RPD	Qualifier
GRO C6-C10*	<10.0	10.0	06/29/2023	ND	200	99.9	200	0.670	
DRO >C10-C28*	65.4	10.0	06/29/2023	ND	197	98.5	200	7.16	
EXT DRO >C28-C36	37.8	10.0	06/29/2023	ND					
Surrogate: 1-Chlorooctane	124	% 48.2-13	4						
Surrogate: 1-Chlorooctadecane	134	% 49.1-14	8						

Cardinal Laboratories *=Accredited Analyte

PLEASE NOTE: Liability and Damages. Cardinal's liability and client's exclusive remedy for any claim arising, whether based in contract or tort, shall be limited to the amount paid by client for analyses. All claims, including those for negligence and any other cause whistoever shall be deemed waived unless made in writing and received by Cardinal within thirty (30) days after completion of the applicable service. In no event shall Cardinal be liable for incidental or consequential damages, including, without limitation, business interruptions, loss of use, or loss of profits incurred by client, its subsidiaries, affiliates or successors arising out of or related to the performance of the services hereunder by Cardinal, regardless of whether such claim is based upon any of the above stated reasons or otherwise. Results relate only to the samples identified above. This report shall not be reproduced except in full with written approval of Cardinal Laboratories.

Celey D. Keene

Celey D. Keene, Lab Director/Quality Manager



Analytical Results For:

TALON LPE
CHAD HENSLEY
408 W. TEXAS AVE.
ARTESIA NM, 88210
Fax To: (575) 745-8905

Received: 06/28/2023 Sampling Date: 06/28/2023

Reported: 07/03/2023 Sampling Type: Soil Project Name: GOVERNMENT D #6 Sampling Condition: **(

Project Name: GOVERNMENT D #6 Sampling Condition: ** (See Notes)

Project Number: 702.520.060.01 Sample Received By: Tamara Oldaker

Project Location: MATADOR - EDDY COUNTY

Sample ID: S - 2 1' (H233344-02)

BTEX 8021B	mg	/kg	Analyze	d By: MS					
Analyte	Result	Reporting Limit	Analyzed	Method Blank	BS	% Recovery	True Value QC	RPD	Qualifier
Benzene*	<0.050	0.050	06/29/2023	ND	2.25	112	2.00	3.93	
Toluene*	<0.050	0.050	06/29/2023	ND	2.26	113	2.00	4.52	
Ethylbenzene*	<0.050	0.050	06/29/2023	ND	2.12	106	2.00	1.67	
Total Xylenes*	<0.150	0.150	06/29/2023	ND	6.55	109	6.00	1.06	
Total BTEX	<0.300	0.300	06/29/2023	ND					
Surrogate: 4-Bromofluorobenzene (PID	108	% 71.5-13	4						
Chloride, SM4500CI-B	mg,	/kg	Analyze	d By: AC					
Analyte	Result	Reporting Limit	Analyzed	Method Blank	BS	% Recovery	True Value QC	RPD	Qualifier
Chloride	32.0	16.0	06/29/2023	ND	416	104	400	3.77	
TPH 8015M	mg,	/kg	Analyze	d By: MS					
Analyte	Result	Reporting Limit	Analyzed	Method Blank	BS	% Recovery	True Value QC	RPD	Qualifier
GRO C6-C10*	<10.0	10.0	06/29/2023	ND	200	99.9	200	0.670	
DRO >C10-C28*	66.2	10.0	06/29/2023	ND	197	98.5	200	7.16	
EXT DRO >C28-C36	53.6	10.0	06/29/2023	ND					
Surrogate: 1-Chlorooctane	105	% 48.2-13	4						
Surrogate: 1-Chlorooctadecane	118	% 49.1-14	8						

Cardinal Laboratories *=Accredited Analyte

PLEASE NOTE: Liability and Damages. Cardinal's liability and client's exclusive remedy for any claim arising, whether based in contract or tort, shall be limited to the amount paid by client for analyses. All claims, including those for negligence and any other cause whistoever shall be deemed waived unless made in writing and received by Cardinal within thirty (30) days after completion of the applicable service. In no event shall Cardinal be liable for incidental or consequential damages, including, without limitation, business interruptions, loss of use, or loss of profits incurred by client, its subsidiaries, affiliates or successors arising out of or related to the performance of the services hereunder by Cardinal, regardless of whether such claim is based upon any of the above stated reasons or otherwise. Results related only to the samples identified above. This report shall not be reproduced except in full with written approval of Cardinal Laboratories.

Celey D. Keine

Celey D. Keene, Lab Director/Quality Manager



Analytical Results For:

TALON LPE
CHAD HENSLEY
408 W. TEXAS AVE.
ARTESIA NM, 88210
Fax To: (575) 745-8905

Received: 06/28/2023 Sampling Date: 06/28/2023

Reported: 07/03/2023 Sampling Type: Soil

Project Name: GOVERNMENT D #6 Sampling Condition: ** (See Notes)

Project Number: 702.520.060.01 Sample Received By: Tamara Oldaker

Analyzed By: MC

Project Location: MATADOR - EDDY COUNTY

ma/ka

Sample ID: S - 3 1' (H233344-03)

RTFY 8021R

B1EX 8021B	mg,	/ kg	Anaiyze	а ву: мѕ					
Analyte	Result	Reporting Limit	Analyzed	Method Blank	BS	% Recovery	True Value QC	RPD	Qualifier
Benzene*	<0.050	0.050	06/29/2023	ND	2.25	112	2.00	3.93	
Toluene*	<0.050	0.050	06/29/2023	ND	2.26	113	2.00	4.52	
Ethylbenzene*	<0.050	0.050	06/29/2023	ND	2.12	106	2.00	1.67	
Total Xylenes*	<0.150	0.150	06/29/2023	ND	6.55	109	6.00	1.06	
Total BTEX	<0.300	0.300	06/29/2023	ND					
Surrogate: 4-Bromofluorobenzene (PID	108	% 71.5-13	4						
Chloride, SM4500CI-B	mg,	/kg	Analyze	d By: AC					
Analyte	Result	Reporting Limit	Analyzed	Method Blank	BS	% Recovery	True Value QC	RPD	Qualifier
Chloride	32.0	16.0	06/29/2023	ND	416	104	400	3.77	
TPH 8015M	mg,	/kg	Analyze	d By: MS					
Analyte	Result	Reporting Limit	Analyzed	Method Blank	BS	% Recovery	True Value QC	RPD	Qualifier
GRO C6-C10*	<10.0	10.0	06/29/2023	ND	200	99.9	200	0.670	
DRO >C10-C28*	123	10.0	06/29/2023	ND	197	98.5	200	7.16	
EXT DRO >C28-C36	70.7	10.0	06/29/2023	ND					
Surrogate: 1-Chlorooctane	125	% 48.2-13	4						
Surrogate: 1-Chlorooctadecane	134	% 49.1-14	8						

Cardinal Laboratories *=Accredited Analyte

PLEASE NOTE: Liability and Damages. Cardinal's liability and client's exclusive remedy for any claim arising, whether based in contract or tort, shall be limited to the amount paid by client for analyses. All claims, including those for negligence and any other cause whistoever shall be deemed waived unless made in writing and received by Cardinal within thirty (30) days after completion of the applicable service. In no event shall Cardinal be liable for incidental or consequential damages, including, without limitation, business interruptions, loss of use, or loss of profits incurred by client, its subsidiaries, affiliates or successors arising out of or related to the performance of the services hereunder by Cardinal, regardless of whether such claim is based upon any of the above stated reasons or otherwise. Results relate only to the samples identified above. This report shall not be reproduced except in full with written approval of Cardinal Laboratories.

Celey D. Kreene



Analytical Results For:

TALON LPE
CHAD HENSLEY
408 W. TEXAS AVE.
ARTESIA NM, 88210
Fax To: (575) 745-8905

Received: 06/28/2023 Sampling Date: 06/28/2023 Reported: 07/03/2023 Sampling Type: Soil

Project Name: GOVERNMENT D #6 Sampling Condition: ** (See Notes)
Project Number: 702.520.060.01 Sample Received By: Tamara Oldaker

Project Location: MATADOR - EDDY COUNTY

ma/ka

Sample ID: BG 1' (H233344-04)

RTFY 8021R

B1EX 8021B	mg	/кд	Anaiyze	а ву: м5					
Analyte	Result	Reporting Limit	Analyzed	Method Blank	BS	% Recovery	True Value QC	RPD	Qualifier
Benzene*	<0.050	0.050	06/29/2023	ND	2.25	112	2.00	3.93	
Toluene*	<0.050	0.050	06/29/2023	ND	2.26	113	2.00	4.52	
Ethylbenzene*	<0.050	0.050	06/29/2023	ND	2.12	106	2.00	1.67	
Total Xylenes*	<0.150	0.150	06/29/2023	ND	6.55	109	6.00	1.06	
Total BTEX	<0.300	0.300	06/29/2023	ND					
Surrogate: 4-Bromofluorobenzene (PID	107	% 71.5-13	4						
Chloride, SM4500Cl-B	mg,	/kg	Analyze	d By: AC					
Analyte	Result	Reporting Limit	Analyzed	Method Blank	BS	% Recovery	True Value QC	RPD	Qualifier
Chloride	48.0	16.0	06/29/2023	ND	416	104	400	3.77	
TPH 8015M	mg,	/kg	Analyze	d By: MS					S-04
Analyte	Result	Reporting Limit	Analyzed	Method Blank	BS	% Recovery	True Value QC	RPD	Qualifier
GRO C6-C10*	<10.0	10.0	06/29/2023	ND	200	99.9	200	0.670	
DRO >C10-C28*	<10.0	10.0	06/29/2023	ND	197	98.5	200	7.16	
EXT DRO >C28-C36	<10.0	10.0	06/29/2023	ND					
Surrogate: 1-Chlorooctane	136	% 48.2-13	4						
Surrogate: 1-Chlorooctadecane	142	% 49.1-14	8						

Analyzed By: MC

Cardinal Laboratories *=Accredited Analyte

PLEASE NOTE: Liability and Damages. Cardinal's liability and client's exclusive remedy for any claim arising, whether based in contract or tort, shall be limited to the amount paid by client for analyses. All claims, including those for negligence and any other cause whistoever shall be deemed waived unless made in writing and received by Cardinal within thirty (30) days after completion of the applicable service. In no event shall Cardinal be liable for incidental or consequential damages, including, without limitation, business interruptions, loss of use, or loss of profits incurred by client, its subsidiaries, affiliates or successors arising out of or related to the performance of the services hereunder by Cardinal, regardless of whether such claim is based upon any of the above stated reasons or otherwise. Results relate only to the samples identified above. This report shall not be reproduced except in full with written approval of Cardinal Laboratories.

Celey D. Keene

Celey D. Keene, Lab Director/Quality Manager



Notes and Definitions

S-04 The surrogate recovery for this sample is outside of established control limits due to a sample matrix effect.

ND Analyte NOT DETECTED at or above the reporting limit

RPD Relative Percent Difference

** Samples not received at proper temperature of 6°C or below.

*** Insufficient time to reach temperature.

- Chloride by SM4500Cl-B does not require samples be received at or below 6°C

Samples reported on an as received basis (wet) unless otherwise noted on report

Cardinal Laboratories *=Accredited Analyte

PLEASE NOTE: Liability and Damages. Cardinal's liability and client's exclusive remedy for any claim arising, whether based in contract or tort, shall be limited to the amount paid by client for analyses. All claims, including those for negligence and any other cause whistoever shall be deemed waived unless made in writing and received by Cardinal within thirty (30) days after completion of the applicable service. In no event shall Cardinal be liable for incidental or consequential damages, including, without limitation, business interruptions, loss of use, or loss of profits incurred by client, its subsidiaries, affiliates or successors arising out of or related to the performance of the services hereunder by Cardinal, regardless of whether such claim is based upon any of the above stated reasons or otherwise. Results related only to the samples identified above. This report shall not be reproduced except in full with written approval of Cardinal Laboratories.

Celey D. Keene

Celey D. Keene, Lab Director/Quality Manager

CHAIN-OF-CUSTODY AND ANALYSIS REQUEST



101 East Marland, Hobbs, NM 88240 (575) 393-2326 FAX (575) 393-2476

Company Name: Talon LIE Project Manager: Chad Hensley Address: 408 W. Texas Are City: Artesla City: Artesla Phone #: 5754746-8768 Fax #: Project #: 72,520.060.01 Project Owner: Makeda		P.O. #: Company: Mg feele	*	ANAL	ANALYSIS REQUEST
ct Manager: Chail Hers sss: 408 W. Texas A. Artesla e#: 5752746-8768 F		#: pany:	3		
Attesta e#: 5751746-8768 F	»: 882) b	pany:	3		
Artesia e#: 5754746-8768 F	x: 88210			_	
Project Owner:		Address:			
	Matador	City:			
+ > #6		State: Zip:		_	
Project Location: Eddy County		Phone #:			
Sampler Name: N. Nese		Fax #:			
	MATRIX	PRESERV. SAMP	SAMPLING		7
Lab I.D. Sample I.D. (G)RAB OR (C)OMP	# CONTAINERS GROUNDWATER WASTEWATER	OTHER: ACID/BASE: ICE / COOL OTHER:	CL BTEX	TPH	
2-1 -11	_×	_×	x x 3/30	~~	
1.	+ 7		0836		
7363 11	<u> </u>) -	C844 T T	1	
	7				
PLEASE NOTE: Liability and Damages. Cardinal's liability and client's exclusive remedy for any claim arising whether based in contract or tort, shall be limited to the amount paid by the client for the analyses. All claims including those for negligence and any other cause whatsoever shall be deemed waived unless made in writing and received by Cardinal within 30 days after completion of the applicable service. In no event shall Cardinal be liable for incidental or consequental damages, including without limitation, business interruptions, loss of use, or loss of profits incurred by client, is subsidiaries, affiliates or successors arisbacter 100 related to the nert. The particular to the profits incurred by client, is subsidiaries, affiliates or successors arisbacter 100 related to the nert. The particular to the profits incurred by client is the particular to the profits incurred by client is not profit to the profit of the profit incurred by client in the profit of the profit incurred by client in the profit of the profit incurred by client in the profit of the profit incurred by client in the profit of the profit incurred by client in the profit of the profit incurred by client in the profit of the profit incurred by client in the profit of the profit incurred by client in the profit of the profit incurred by client in the profit of the profit incurred by client in the profit incurred by client in the profit of the profit incurred by client in the profit of the profit incurred by client in the profit of the profit incurred by client in the profit incurred by client in the profit of the profit incurred by client in the profit of the profit incurred by client in the profit incurred by client incurred by client in the profit incurred by client in the	m arising whether based in contract or waived unless made in writing and at limitation, business interruptions, load in the claim is a contract of the claim is a contract or the contract	or tort, shall be limited to the amount paid received by Cardinal within 30 days after iss of use, or loss of profits incurred by clissed upon any of the above stated reast based upon any of the above	d by the client for the rompletion of the applicable slient, its subsidiaries, asn, or otherwise.		
	Received By:	Jestille	โ√erbal Result: ☐ Yes ☐ No ☐ Add'l Phone #: All Results are emailed. Please provide Email address:	s □ No Add'I P Please provide Ema	Add'l Phone #: de Email address:
Relinquished By: Date: Re	Received By:		REMARKS:		
Delivered By: (Circle One) Observed Temp. °C 37 (Sampler - UPS - Bus - Other: Corrected Temp. °C 37 (Sample Condition Cool Intact Uyes Yes	CHECKED BY: (Initials)	Turnaround Time: Thermometer ID #113	Standard	Bacteria (only) Sample Condition Cool Intact Observed Temp. °C

District I
1625 N. French Dr., Hobbs, NM 88240
Phone: (575) 393-6161 Fax: (575) 393-0720

District II 811 S. First St., Artesia, NM 88210 Phone:(575) 748-1283 Fax:(575) 748-9720

District III 1000 Rio Brazos Rd., Aztec, NM 87410 Phone:(505) 334-6178 Fax:(505) 334-6170

1220 S. St Francis Dr., Santa Fe, NM 87505 Phone:(505) 476-3470 Fax:(505) 476-3462

State of New Mexico Energy, Minerals and Natural Resources Oil Conservation Division 1220 S. St Francis Dr. **Santa Fe, NM 87505**

CONDITIONS

Action 270811

CONDITIONS

Operator:	OGRID:
MATADOR PRODUCTION COMPANY	228937
One Lincoln Centre	Action Number:
Dallas, TX 75240	270811
	Action Type:
	[C-141] Release Corrective Action (C-141)

CONDITIONS

Created By	Condition	Condition Date
amaxwel	I None	11/1/2023