District I
1625 N. French Dr., Hobbs, NM 88240
District II
811 S. First St., Artesia, NM 88210
District III
1000 Rio Brazos Road, Aztec, NM 87410
District IV
1220 S. St. Francis Dr., Santa Fe, NM 87505

State of New Mexico Energy Minerals and Natural Resources Department

Oil Conservation Division 1220 South St. Francis Dr. Santa Fe, NM 87505

Form C-141
Revised August 24, 2018
Submit to appropriate OCD District office

Incident ID	
District RP	
Facility ID	
Application ID	

Release Notification

Responsible Party

			- I					
Responsible	Party: Ente	erprise Field Ser	vices, LLC		OGRID: 24	41602		
Contact Nam	ne: Thoma s	s Long			Contact Te	lephone: 505-5	599-2286	
Contact ema	il: tjlong@e	prod.com			Incident #	(assigned by OCD)	nAPP23241511309	
Contact mail 87401	ling address	614 Reilly Ave,	Farmington, NN	И				
			Location	of R	Release So	ource		
Latitude 36.4	40321		Longitude <u>-</u>	107.6	5787	(NAD 83	3 in decimal degrees to 5 decimal places)	
Site Name Pa	ayne #6				Site Type N	latural Gas G	athering Pipeline	
Date Release	Discovered	: 08/29/2023			Serial Num	ber (if applicable)	: N/A	
Unit Letter	Section	Township	Range		Coun	ty]	
E	14	25N	8W		San Ju	ıan		
Surface Owne	r: State	⊠ Federal □ Tı	ribal Private (A	_		Release)	
	Materia	ul(s) Released (Select a	1 that annly and attach (calcula	tions or specific	justification for the	volumes provided below)	
Crude Oi		Volume Release		carcura	tions of specific	ns or specific justification for the volumes provided below) Volume Recovered (bbls)		
Produced	Water	Volume Release	d (bbls)			Volume Reco	vered (bbls)	
Is the concentration of dissolve produced water >10,000 mg/l?						Yes N		
🛛 Condensa	ate	Volume Release	d (bbls): Estimat	0-15 BBLs	Volume Reco	vered (bbls): None		

Cause of Release On July 12, 2023, Enterprise had a release of natural gas and natural gas liquids from the Payne #6 pipeline. The pipeline was isolated, depressurized, locked and tagged out. No fire nor injuries occurred. No liquids were observed on the ground surface. Enterprise began repairs and remediation on August 29, 2023, and determined the released reportable per NMOCD regulation, due the volume of impacted subsurface soil. Remediation was completed on September 5, 2023. The final excavation dimensions measured approximately 40 feet long by 15 feet wide by 12 feet deep. A total of 600 cubic yards of hydrocarbon impacted soil was excavated and transported to a New Mexico Oil Conservation Division (NMOCD) approved land farm. A third party closure report is included with this "Final" C-141.

Volume Recovered (Mcf): None

Volume/Weight Recovered (provide units)

Volume Released (Mcf): 0.494 MCF

Volume/Weight Released (provide units):

Natural Gas

Other (describe)

Received by OCD: 12/1/2023 9:42:43 AM Form C-141 State of New Mexico Page 2 Oil Conservation Division

Incident ID
District RP
Facility ID
Application ID

Closure

The responsible party must attach information demonstrating they have complied with all applicable closure requirements and any conditions or directives of the OCD. This demonstration should be in the form of a comprehensive report (electronic submittals in .pdf format are preferred) including a scaled site map, sampling diagrams, relevant field notes, photographs of any excavation prior to backfilling, laboratory data including chain of custody documents of final sampling, and a narrative of the remedial activities. Refer to 19.15.29.12 NMAC.

Closure Report Attachment Checklist: Each of the following items must	be included in the closure report.							
☐ A scaled site and sampling diagram as described in 19.15.29.11 NMAC								
Photographs of the remediated site prior to backfill or photos of the line must be notified 2 days prior to liner inspection)	er integrity if applicable (Note: appropriate OCD District office							
☐ Laboratory analyses of final sampling (Note: appropriate ODC District of	office must be notified 2 days prior to final sampling)							
Description of remediation activities								
I hereby certify that the information given above is true and complete to the beand regulations all operators are required to report and/or file certain release n may endanger public health or the environment. The acceptance of a C-141 reshould their operations have failed to adequately investigate and remediate co human health or the environment. In addition, OCD acceptance of a C-141 recompliance with any other federal, state, or local laws and/or regulations. The restore, reclaim, and re-vegetate the impacted surface area to the conditions the accordance with 19.15.29.13 NMAC including notification to the OCD when	otifications and perform corrective actions for releases which eport by the OCD does not relieve the operator of liability ntamination that pose a threat to groundwater, surface water, port does not relieve the operator of responsibility for e responsible party acknowledges they must substantially at existed prior to the release or their final land use in							
Printed Name: Thomas Long Title: Senio	or Environmental Scientist							
Signature:	Date:12-1-2023							
email: tjlong@eprod.comTelephone: (5								
OCD Only								
Received by: D	ate:							
Closure approval by the OCD does not relieve the responsible party of liability should their operations have failed to adequately investigate and remediate contamination that poses a threat to groundwater, surface water, human health, or the environment nor does not relieve the responsible party of compliance with any other federal, state, or local laws and/or regulations.								
Closure Approved by: Ashley Maxwell	Date: 12/01/2023							
Closure Approved by: Ashley Maxwell Printed Name: Ashley Maxwell	Date: 12/01/2023 Title: Environmental Specialist							



CLOSURE REPORT

Property:

Payne #6 (08/29/23)
Unit Letter E, S14 T25N R8W
San Juan County, New Mexico

New Mexico EMNRD OCD Incident ID No. NAPP2324151130

October 16, 2023

Ensolum Project No. 05A1226262

Prepared for:

Enterprise Field Services, LLC

614 Reilly Avenue Farmington, NM 87401 Attn: Mr. Thomas Long

Prepared by:

Ranee Deechilly Project Manager Kyle Summers Senior Managing Geologist

TABLE OF CONTENTS

Appei	ndix G –	Laboratory Data Sheets & Chain of Custody Documentation
Appei	ndix F –	Table 1 - Soil Analytical Summary
Appei	ndix E –	Regulatory Correspondence
Appei	ndix D –	Photographic Documentation
Appei	ndix C –	Executed C-138 Solid Waste Acceptance Form
Apper	ndix B –	Figure 2: Site Vicinity Map Figure 3: Site Map with Soil Analytical Results Siting Figures and Documentation Figure A: 1.0 Mile Radius Water Well/POD Location Map Figure B: Cathodic Protection Well Recorded Depth to Water Figure C: 300 Foot Radius Watercourse and Drainage Identification Figure D: 300 Foot Radius Occupied Structure Identification Figure E: Water Well and Natural Spring Location Figure F: Wetlands Figure G: Mines, Mills, and Quarries Figure H: 100-Year Flood Plain Map
Appei	ndix A –	Figures Figure 1: Topographic Map
		itations
9.0	9.1 Star	ARDS OF CARE, LIMITATIONS, AND RELIANCE 5 ndard of Care 5
8.0	FINDING	S AND RECOMMENDATION4
7.0	RECLAN	1ATION 4
6.0	SOIL DA	TA EVALUATION4
5.0	SOIL LA	BORATORY ANALYTICAL METHODS 3
4.0	SOIL SA	MPLING PROGRAM 3
3.0	SOIL RE	MEDIATION ACTIVITIES
2.0	CLOSUF	RE CRITERIA1
1.0	1.1 Site	UCTION



1.0 INTRODUCTION

1.1 Site Description & Background

Operator:	Enterprise Field Services, LLC / Enterprise Products Operating LLC (Enterprise)
Site Name:	Payne #6 (08/29/23) (Site)
NM EMNRD OCD Incident ID No.	NAPP2324151130
Location:	36.40321° North, 107.65787° West Unit Letter E, Section 14, Township 25 North, Range 8 West San Juan County, New Mexico
Property:	United States Bureau of Land Management
Regulatory:	New Mexico (NM) Energy, Minerals and Natural Resources Department (EMNRD) Oil Conservation Division (OCD)

On July 12, 2023, a release of natural gas from the Payne #6 pipeline was identified by a third party. Enterprise verified a release and subsequently isolated and locked the pipeline out of service. On August 17, 2023, Enterprise initiated activities to repair the pipeline and remediate petroleum hydrocarbon impact. On August 29, 2023, Enterprise determined the release was "reportable" due to the potential volume of impacted soil. The NM EMNRD OCD was subsequently notified.

A Topographic Map depicting the location of the Site is included as Figure 1, and a Site Vicinity Map is included as Figure 2 in Appendix A.

1.2 Project Objective

The primary objective of the closure activities was to reduce constituent of concern (COC) concentrations in the on-site soils to below the applicable NM EMNRD OCD closure criteria.

2.0 CLOSURE CRITERIA

The Site is subject to regulatory oversight by the NM EMNRD OCD. Ensolum, LLC (Ensolum) referenced New Mexico Administrative Code (NMAC) 19.15.29 *Releases*, which establishes investigation and abatement action requirements for oil and gas release sites that are subject to reporting and/or corrective action, during the evaluation and remediation of the Site. The appropriate closure criteria for sites are determined using the siting requirements outlined in Paragraph (4) of Subsection C of 19.15.29.12 NMAC. Ensolum utilized the general site characteristics and information available from NM state agency databases and federal agency geospatial databases to determine the appropriate closure criteria for the Site. Supporting figures and documentation associated with the following Siting bullets are provided in **Appendix B**.

• The NM Office of the State Engineer (OSE) tracks the usage and assignment of water rights and water well installations and records this information in the Water Rights Reporting System (WRRS) database. Water wells and other points of diversion (PODs) are each assigned POD numbers in the database (which is searchable and includes an interactive map). No PODs were identified in the same Public Land Survey System (PLSS) section or in the adjacent PLSS sections (Figure A, Appendix B).



- No cathodic protection wells (CPWs) were identified in the NM EMNRD OCD imaging database in the same PLSS section as the Site nor in the adjacent PLSS sections Figure B (Appendix B).
- The Site is located within 300 feet of an NM EMNRD OCD-defined significant watercourse (Figure C, Appendix B). An ephemeral wash that could be described as a first-order tributary to a dry stock pond and Selph Canyon Wash is located near the Site.
- The Site is not located within 200 feet of a lakebed, sinkhole, or playa lake.
- The Site is not located within 300 feet of a permanent residence, school, hospital, institution, or church (Figure D, Appendix B).
- No springs, or private domestic freshwater wells used by less than five households for domestic or stock watering purposes were identified within 500 feet of the Site (Figure E, Appendix B).
- No freshwater wells or springs were identified within 1,000 feet of the Site (Figure E, Appendix B).
- The Site is not located within incorporated municipal boundaries or within a defined municipal fresh water well field covered under a municipal ordinance adopted pursuant to New Mexico Statutes Annotated (NMSA) 1978, Section 3-27-3.
- Based on information identified in the U.S. Fish & Wildlife Service National Wetlands Inventory Wetlands Mapper, the Site is not within 300 feet of a wetland (Figure F, Appendix B).
- Based on information identified in the NM Mining and Minerals Division's Geographic Information System (GIS) Maps and Mine Data database, the Site is not within an area overlying a subsurface mine (**Figure G**, **Appendix B**).
- The Site is not located within an unstable area per Paragraph (6) of Subsection U of 19.15.2.7 NMAC.
- Based on information provided by the Federal Emergency Management Agency (FEMA)
 National Flood Hazard Layer (NFHL) geospatial database, the Site is not within a 100-year
 floodplain (Figure H, Appendix B).

Based on available information Enterprise estimates the depth to water at the Site to be less than 50 feet bgs, resulting in a Tier I ranking. The closure criteria for Tier I soils remaining in place at the Site include:

Tier I Closure Criteria for Soils Impacted by a Release									
Constituent ¹	Method	Limit							
Chloride	EPA 300.0 or SM4500 CI B	600 mg/kg							
TPH (GRO+DRO+MRO) ²	EPA SW-846 Method 8015	100 mg/kg							
BTEX ³	EPA SW-846 Method 8021 or 8260	50 mg/kg							
Benzene	EPA SW-846 Method 8021 or 8260	10 mg/kg							

¹ – Constituent concentrations are in milligrams per kilogram (mg/kg).



² – Total Petroleum Hydrocarbons (TPH). Gasoline Range Organics (GRO). Diesel Range Organics (DRO). Motor Oil/Lube Oil Range Organics (MRO).

³ – Benzene, Toluene, Ethylbenzene, and Total Xylenes (BTEX).

3.0 SOIL REMEDIATION ACTIVITIES

On August 17, 2023, Enterprise initiated activities to repair the pipeline and remediate petroleum hydrocarbon impact resulting from the release. During the remediation and corrective action activities, West States Energy Contractors provided heavy equipment and labor support, while Ensolum provided environmental consulting support.

The final excavation measured approximately 40 feet long and 15 feet wide at the maximum extents. The maximum depth of the excavation measured approximately 12 feet bgs. The lithology encountered during the completion of remediation activities consisted primarily of silty sand underlain by sandstone.

Approximately 600 cubic yards (yd³) of petroleum hydrocarbon-affected soils were transported to the Envirotech, Inc., (Envirotech) landfarm in San Juan County, NM for disposal/remediation. The executed C-138 solid waste acceptance form is provided in **Appendix C**. The excavation was backfilled with imported fill and then contoured to the surrounding topography.

Figure 3 is a map that identifies approximate soil sample locations and depicts the approximate dimensions of the excavation with respect to the pipeline (**Appendix A**). Photographic documentation of the field activities is included in **Appendix D**.

4.0 SOIL SAMPLING PROGRAM

Ensolum field screened the soil samples from the excavation utilizing a calibrated Dexsil PetroFLAG® hydrocarbon analyzer system and a photoionization detector (PID) fitted with a 10.6 eV lamp to guide excavation extents.

Ensolum's soil sampling program included the collection of 11 composite soil samples (S-1 through S-11) from the excavation for laboratory analysis. The composite samples were comprised of five aliquots each and represent an estimated 200 square foot (ft²) or less sample area per guidelines outlined in Section D of 19.15.29.12 NMAC. The excavator bucket was utilized to obtain fresh aliquots from each area of the excavations. Regulatory correspondence is provided in **Appendix E**.

Sampling Event

On September 5, 2023, sampling was performed at the Site. The NM EMNRD OCD was notified of the sampling event although no representative was present during sampling activities. Composite soil samples S-1 (12'), S-2 (12'), and S-3 (12') were collected from the floor of the excavation. Composite soil samples S-4 (0' to 12'), S-5 (0' to 12'), S-6 (0' to 12'), S-7 (0' to 12'), S-8 (0' to 12'), S-9 (0' to 12'), S-10 (0' to 12'), and S-11 (0' to 12') were collected from the walls of the excavation.

All soil samples were collected and placed in laboratory-prepared glassware. The containers were labeled and sealed using the laboratory-supplied labels and custody seals and were stored on ice in a cooler. The samples were relinquished to the courier for Hall Environmental Analysis Laboratory of Albuquerque, NM, under proper chain-of-custody procedures.

5.0 SOIL LABORATORY ANALYTICAL METHODS

The composite soil samples were analyzed for BTEX using Environmental Protection Agency (EPA) SW-846 Method 8021; TPH GRO/DRO/MRO using EPA SW-846 Method 8015; and chlorides using EPA Method 300.0.



The laboratory analytical results are summarized in **Table 1** (**Appendix F**). The laboratory data sheets and executed chain-of-custody forms are provided in **Appendix G**.

6.0 SOIL DATA EVALUATION

Ensolum compared the benzene, BTEX, TPH, and chloride laboratory analytical results or laboratory practical quantitation limits (PQLs) / reporting limits (RLs) associated with the composite soil samples (S-1 through S-11) to the applicable NM EMNRD OCD closure criteria. The laboratory analytical results are summarized in **Table 1** (**Appendix F**).

- The laboratory analytical results for all composite soil samples indicate total benzene is not present at concentrations greater than the laboratory PQLs/RLs, which are less than the NM EMNRD OCD closure criteria of 10 mg/kg.
- The laboratory analytical results for composite soil samples S-6, S-7, and S-8 indicate total BTEX concentrations of 1.2 mg/kg, 0.73 mg/kg, and 0.62 mg/kg, respectively, which are less than the NM EMNRD OCD closure criteria of 50 mg/kg. The laboratory analytical results for all other composite soil samples indicate total BTEX is not present at concentrations greater than the laboratory PQLs/RLs, which are less than the NM EMNRD OCD closure criteria of 50 mg/kg.
- The laboratory analytical results for composite soil samples S-4, S-6, S-7, and S-8 indicate total combined TPH GRO/DRO/MRO concentrations of 10 mg/kg, 34 mg/kg, 28 mg/kg, and 26 mg/kg, respectively, which are less than the NM EMNRD OCD closure criteria of 100 mg/kg. The laboratory analytical results for all other composite soil samples indicate total combined TPH GRO/DRO/MRO is not present at concentrations greater than the laboratory PQLs/RLs, which are less than the NM EMNRD OCD closure criteria of 100 mg/kg.
- The laboratory analytical results for all composite soil samples indicate chloride is not present at concentrations greater than the laboratory PQLs/RLs, which is less than the NM EMNRD OCD closure criteria of 600 mg/kg.

7.0 RECLAMATION

The excavation was backfilled with imported fill and then contoured to the surrounding topography.

8.0 FINDINGS AND RECOMMENDATION

- Eleven composite soil samples were collected from the Site. Based on laboratory analytical results, no benzene, BTEX, chloride, or total combined TPH GRO/DRO/MRO exceedances were identified in the soils remaining at the Site.
- Approximately 600 yd³ of petroleum hydrocarbon-affected soils were transported to the Envirotech landfarm for disposal/remediation. The excavation was backfilled with imported fill and then contoured to the surrounding topography.

Based on field observations and laboratory analytical results, no additional investigation or corrective action appears warranted at this time.



9.0 STANDARDS OF CARE, LIMITATIONS, AND RELIANCE

9.1 Standard of Care

Ensolum's services were performed in accordance with standards customarily provided by a firm rendering the same or similar services in the area during the same time period. Ensolum makes no warranties, express or implied, as to the services performed hereunder. Additionally, Ensolum does not warrant the work of third parties supplying information used in the report (e.g., laboratories, regulatory agencies, or other third parties).

9.2 Limitations

Findings, conclusions, and recommendations resulting from these services are based upon information derived from the on-Site activities and other services performed under this scope of work, and it should be noted that this information is subject to change over time. Certain indicators of the presence of hazardous substances, petroleum products, or other constituents may have been latent, inaccessible, unobservable, or not present during these services, and Ensolum cannot represent that the Site contains no hazardous substances, toxic materials, petroleum products, or other latent conditions beyond those identified during the investigation. Environmental conditions at other areas or portions of the Site may vary from those encountered at actual sample locations. Ensolum's findings and recommendation are based solely upon data available to Ensolum at the time of these services.

9.3 Reliance

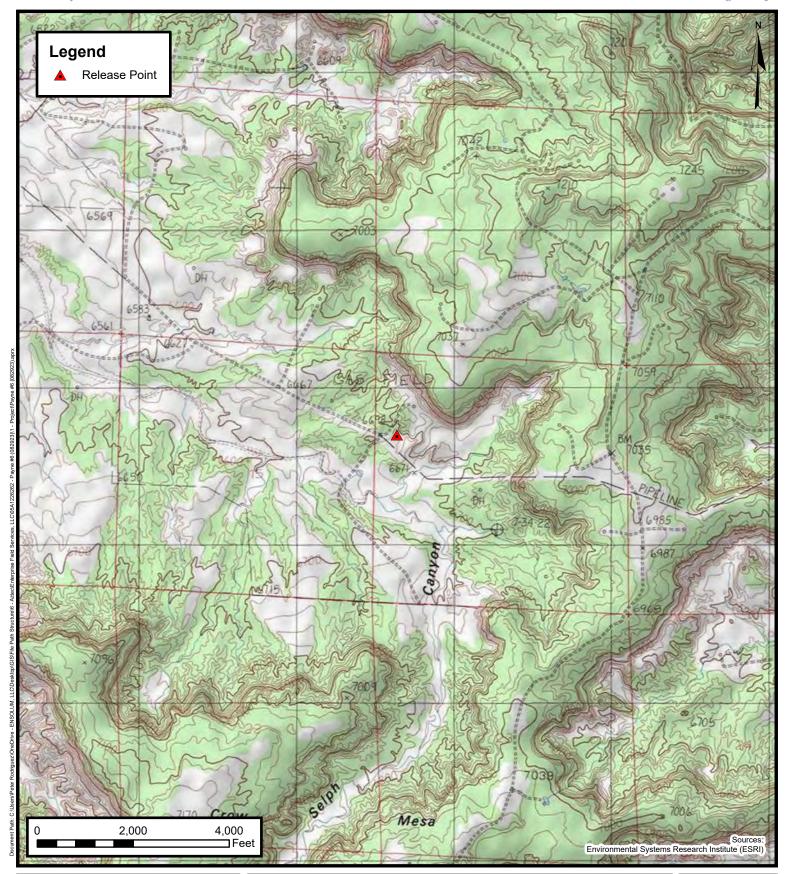
This report has been prepared for the exclusive use of Enterprise, and any authorization for use or reliance by any other party (except a governmental entity having jurisdiction over the Site) is prohibited without the express written authorization of Enterprise and Ensolum. Any unauthorized distribution or reuse is at the client's sole risk. Notwithstanding the foregoing, reliance by authorized parties will be subject to the terms, conditions, and limitations stated in the Closure Report and Ensolum's Master Services Agreement. The limitation of liability defined in the agreement is the aggregate limit of Ensolum's liability to the client.





APPENDIX A

Figures





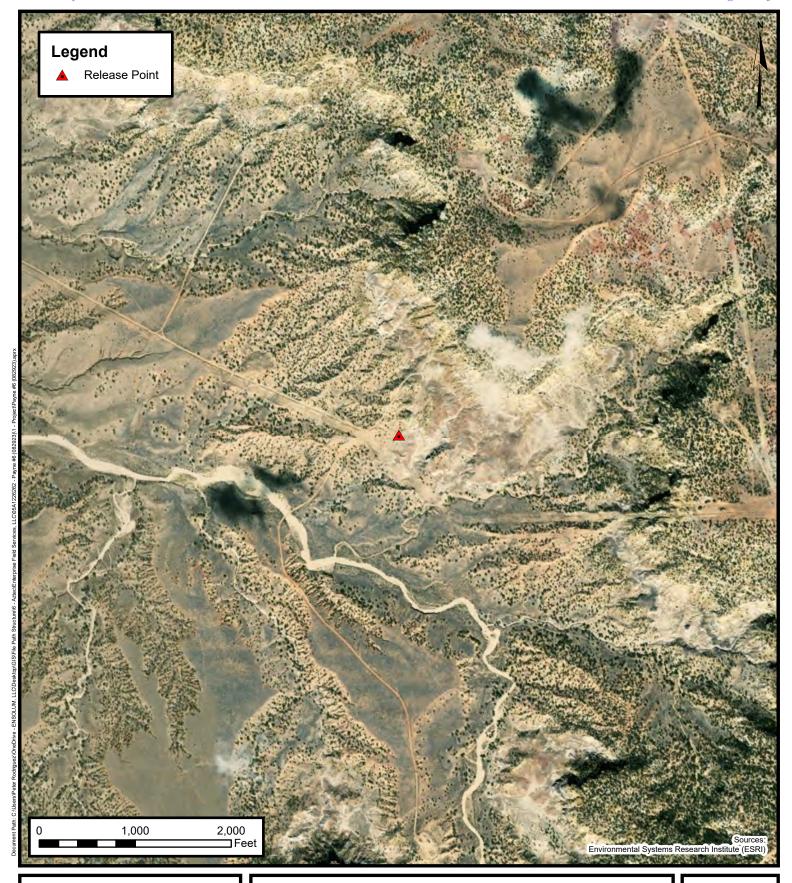
Topographic Map

Enterprise Field Services, LLC Payne #6 (08/29/23) Project Number: 05A1226262

Unit Letter E, S14 T25N R8W, San Juan County, New Mexico 36.40321, -107.65787

FIGURE

1





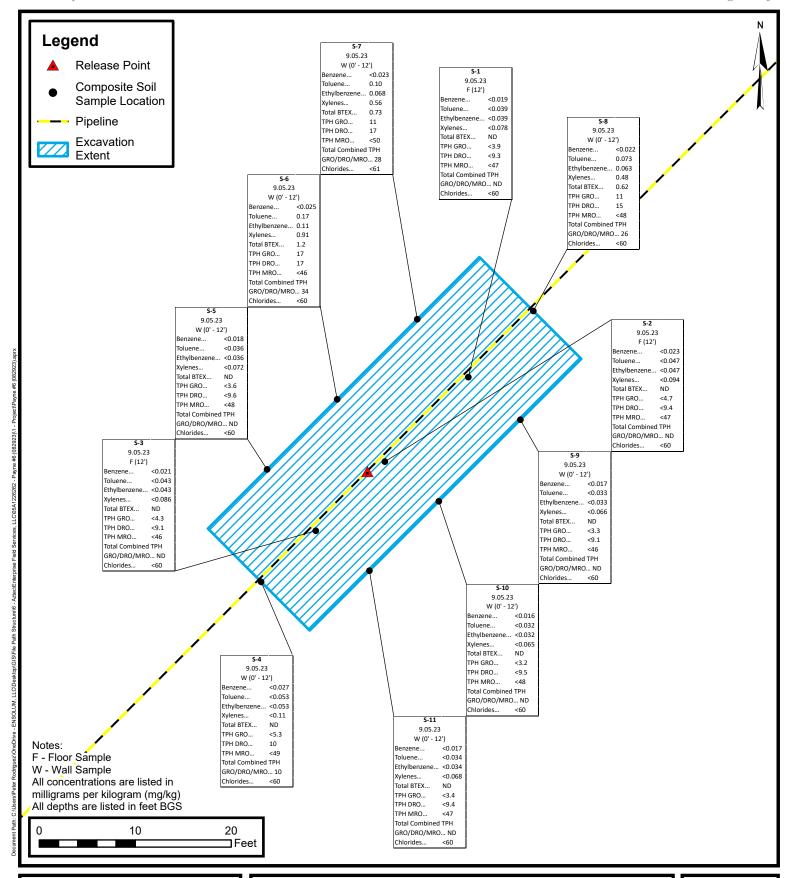
Site Vicinity Map

Enterprise Field Services, LLC Payne #6 (08/29/23) Project Number: 05A1226262

Unit Letter E, S14 T25N R8W, San Juan County, New Mexico 36.40321, -107.65787

FIGURE

2





Site Map with Soil Analytical Results

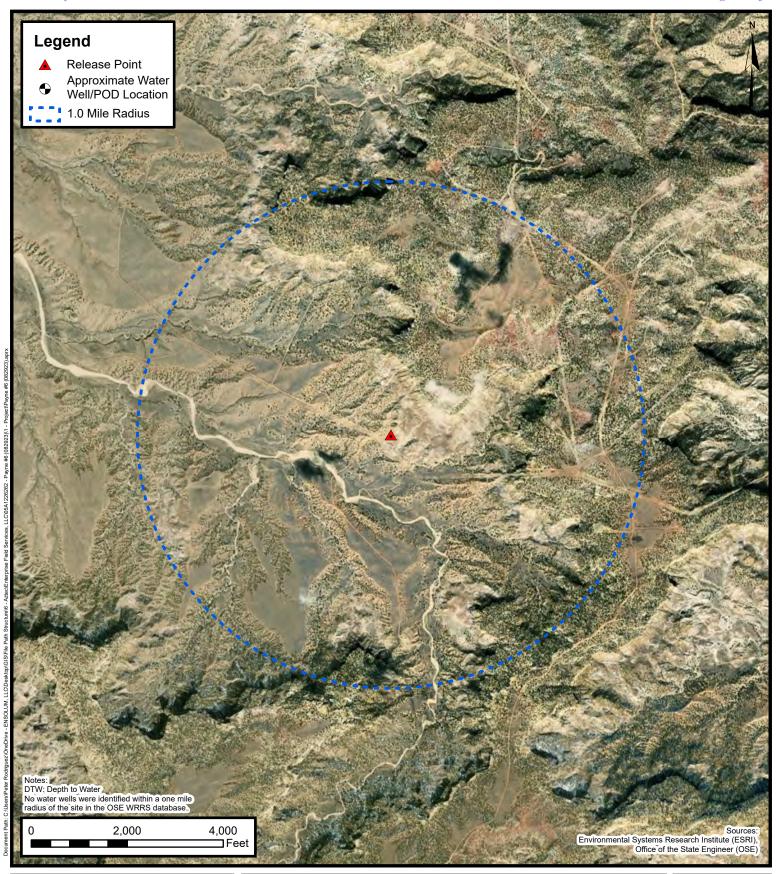
Enterprise Field Services, LLC Payne #6 (08/29/23) Project Number: 05A1226262

Unit Letter E, S14 T25N R8W, San Juan County, New Mexico 36.40321, -107.65787



APPENDIX B

Siting Figures and Documentation

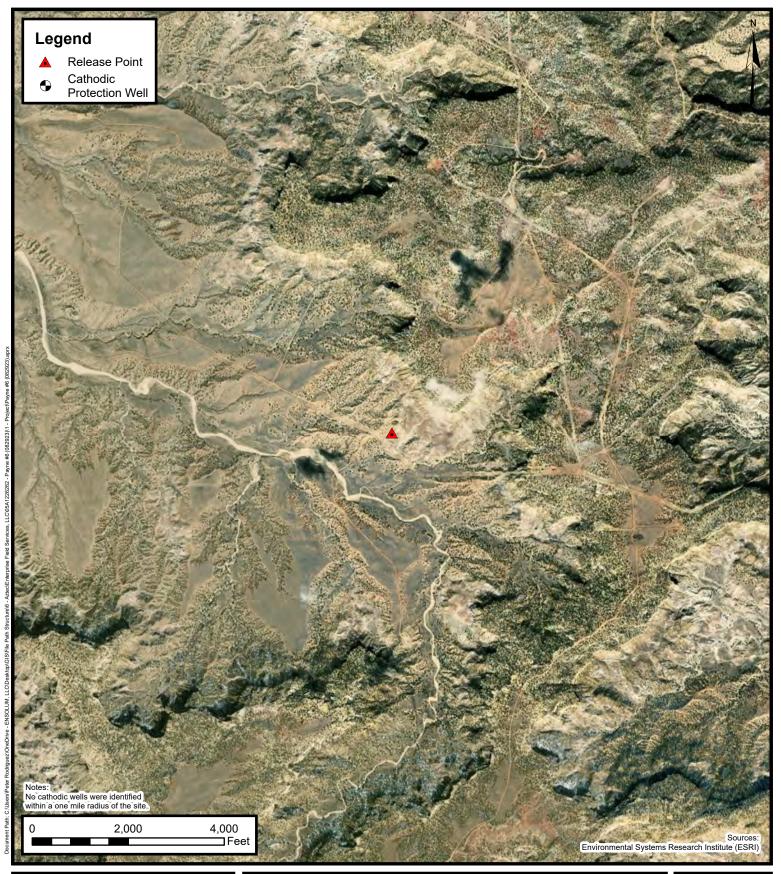




1.0 Mile Radius Water Well/POD Location Map

Enterprise Field Services, LLC Payne #6 (08/29/23) Project Number: 05A1226262

Unit Letter E, S14 T25N R8W, San Juan County, New Mexico 36.40321, -107.65787



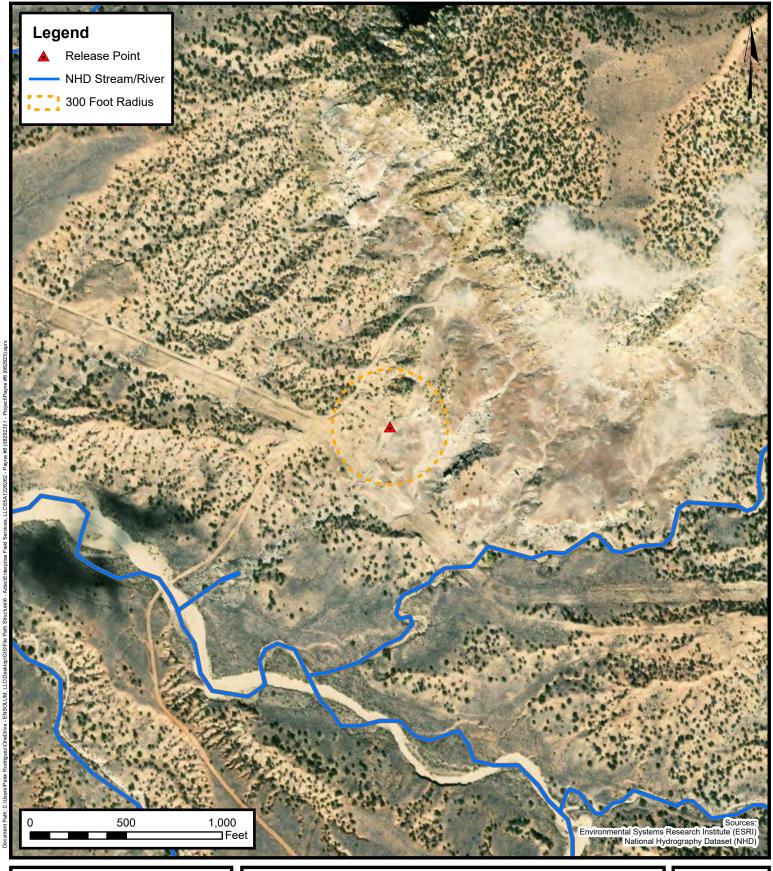


Cathodic Protection Well Recorded Depth to Water Enterprise Field Services, LLC

Enterprise Field Services, LLC Payne #6 (08/29/23) Project Number: 05A1226262

Unit Letter E, S14 T25N R8W, San Juan County, New Mexico 36.40321, -107.65787

|| B

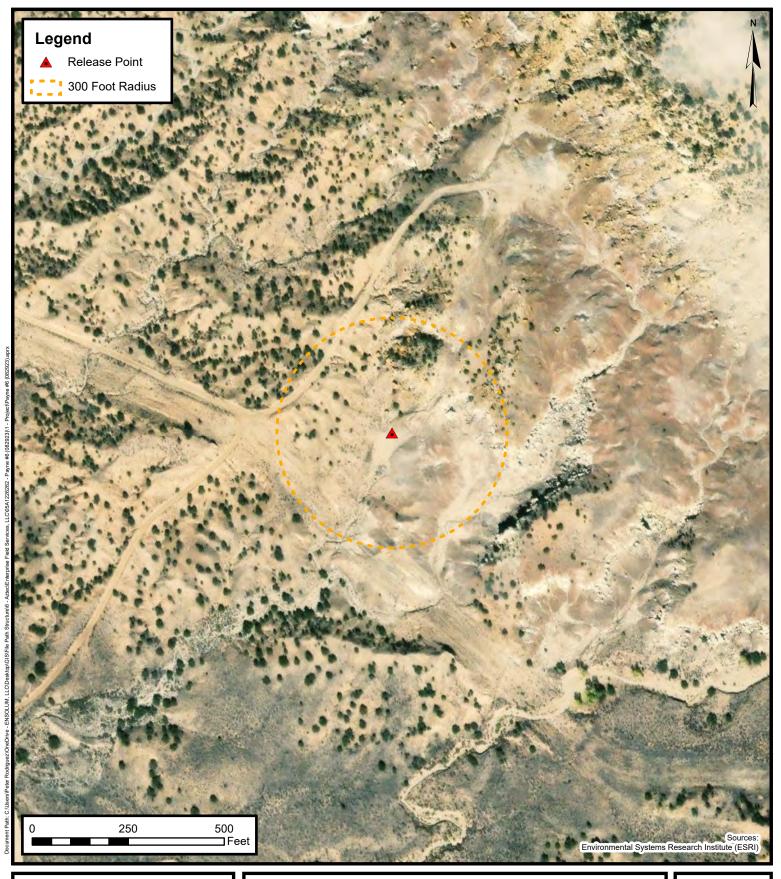




300 Foot Radius Watercourse and Drainage Identification

Enterprise Field Services, LLC Payne #6 (08/29/23) Project Number: 05A1226262

Unit Letter E, S14 T25N R8W, San Juan County, New Mexico 36.40321, -107.65787



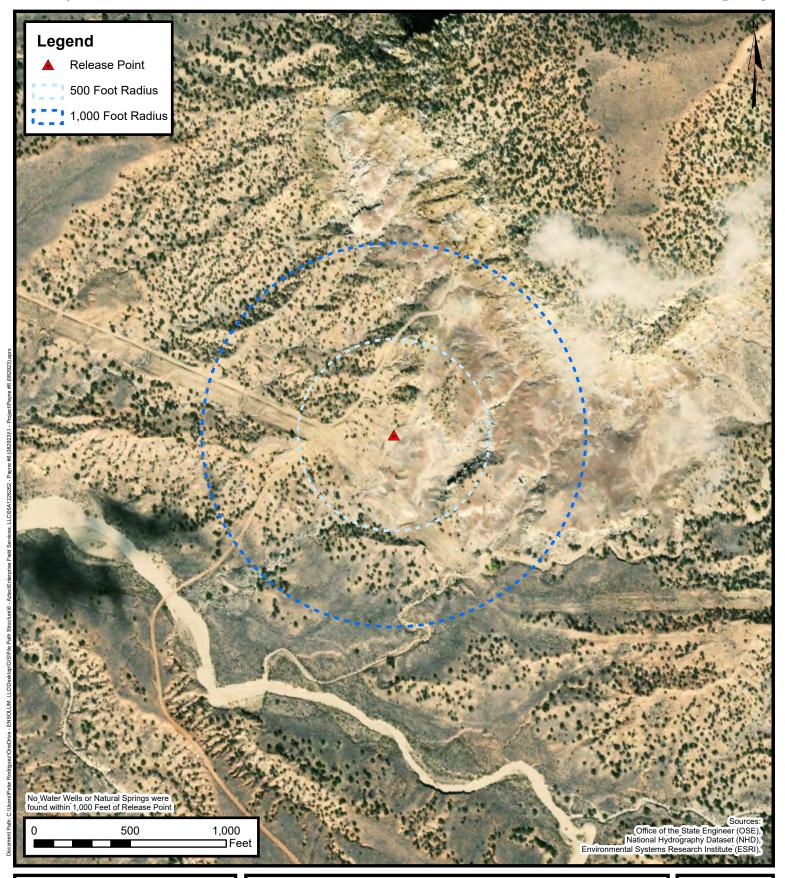


300 Foot Radius Occupied Structure Identification

Enterprise Field Services, LLC Payne #6 (08/29/23)

Project Number: 05A1226262

Unit Letter E, S14 T25N R8W, San Juan County, New Mexico 36.40321, -107.65787

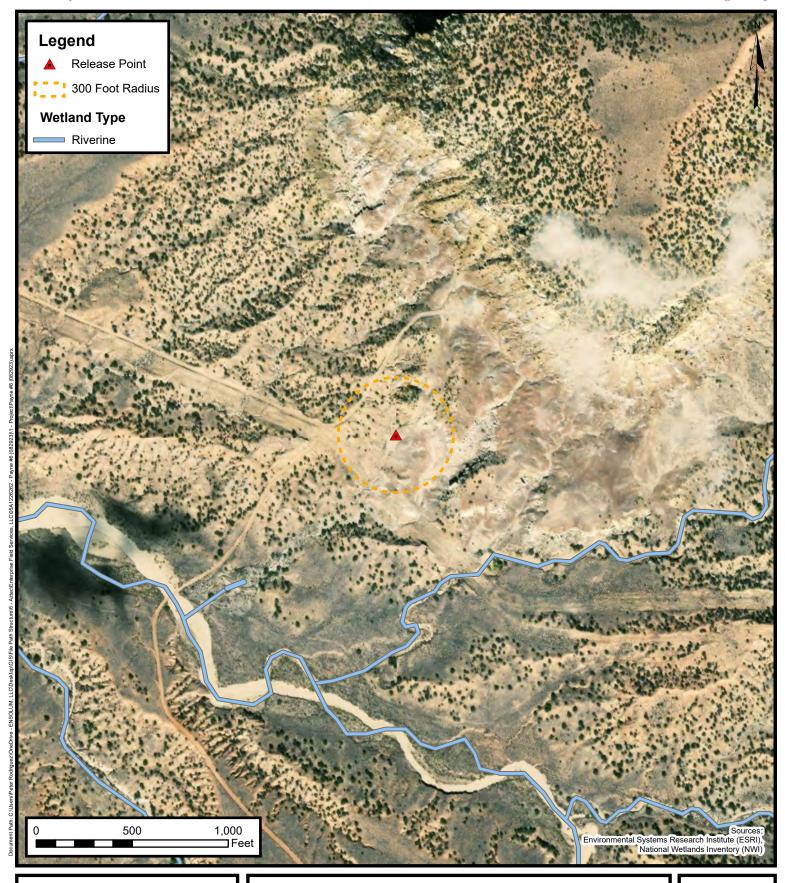




Water Well and Natural Spring Location

Enterprise Field Services, LLC Payne #6 (08/29/23) Project Number: 05A1226262

Unit Letter E, S14 T25N R8W, San Juan County, New Mexico 36.40321, -107.65787





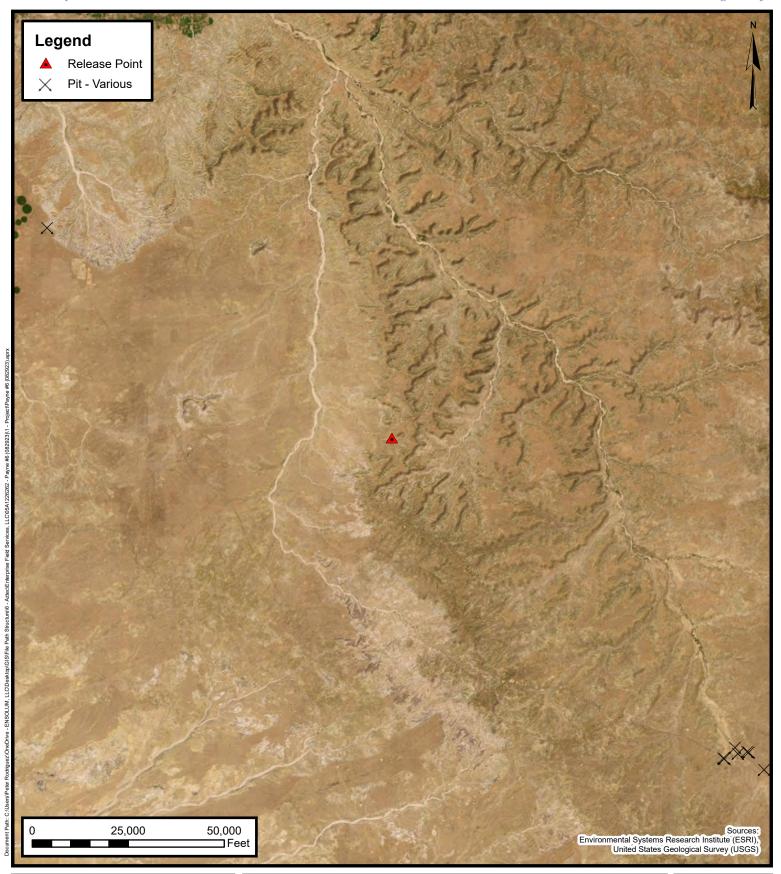
Wetlands

Enterprise Field Services, LLC Payne #6 (08/29/23) Project Number: 05A1226262

Unit Letter E, S14 T25N R8W, San Juan County, New Mexico 36.40321, -107.65787

FIGURE

F

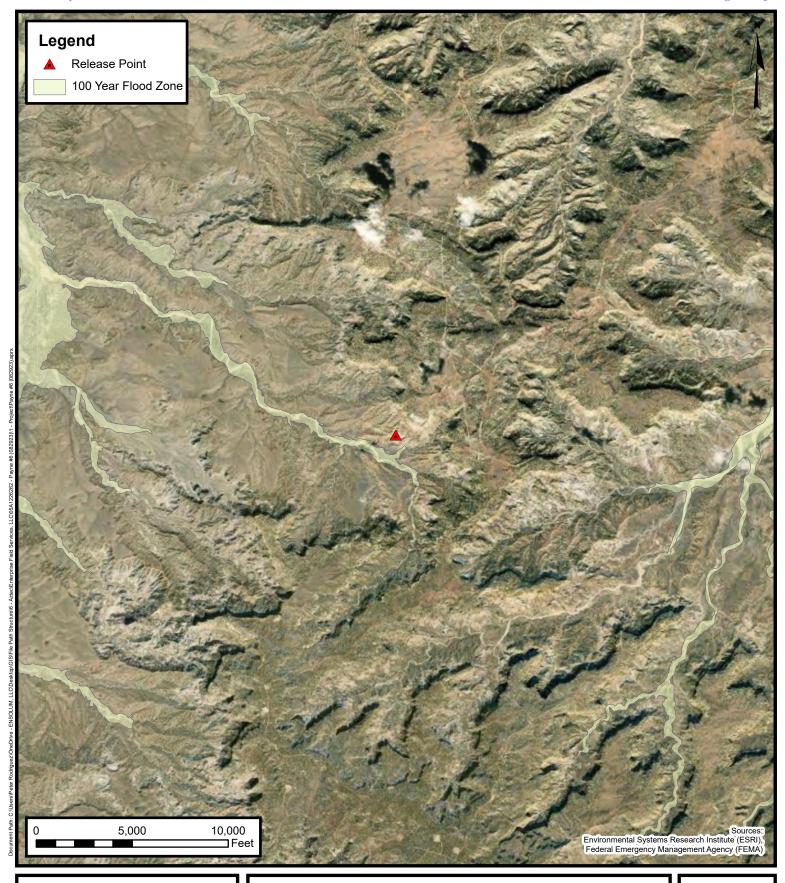




Mines, Mills, and Quarries

Enterprise Field Services, LLC Payne #6 (08/29/23) Project Number: 05A1226262

Unit Letter E, S14 T25N R8W, San Juan County, New Mexico 36.40321, -107.65787





100-Year Flood Plain Map

Enterprise Field Services, LLC Payne #6 (08/29/23) Project Number: 05A1226262

Unit Letter E, S14 T25N R8W, San Juan County, New Mexico 36.40321, -107.65787

FIGURE

H



New Mexico Office of the State Engineer Water Column/Average Depth to Water

No records found.

PLSS Search:

13, 15, 22, 23,

24



APPENDIX C

Executed C-138 Solid Waste Acceptance Form

Received by OCD: 12/1/2023 9:42:43 AM District I 1625 N. French Dr., Hobbs, NM 88240 District III
1301 W. Grand Avenue, Artesia, NM 88210
District III
1000 Rio Brazos Road, Aztec, NM 87410
District IV 1220 S. St. Francis Dr., Santa Fe, NM 87505

State of New Mexico **Energy Minerals and Natural Resources** Oil Conservation Division 1220 South St. Francis Dr. Santa Fe, NM 87505

Form C-138 Revised 08/01/11

*Surface Waste Management Facility Operator and Generator shall maintain and make this documentation available for Division inspection.

REQUEST FOR APPROVAL TO ACCEPT SOLID WASTE

	IEQUEST TOR MITROVILE TO ACCEST 5	OLID WASTE
Ent	Generator Name and Address: terprise Field Services, LLC, 614 Reilly Ave, Farmington NM 87401	PayKey:AM14058 PM: ME Eddleman AFE: N66908
2.	Originating Site: Payne #6	
3.	Location of Material (Street Address, City, State or ULSTR): UL E Section 14 T25N R8W; 36.402590, -107.685720	Aug/Sept.
Sou Des Esti	Source and Description of Waste: urce: Remediation activities associated with a natural gas pipeline leak. scription: Hydrocarbon/Condensate impacted soil associated natural gas pipeline release. imated Volume 50 yd3 / bbls Known Volume (to be entered by the operator at the end	
5.	GENERATOR CERTIFICATION STATEMENT OF WAS	TE STATUS
cert	homas Long, representative or authorized agent for Enterprise Products Operating Generator Signature cify that according to the Resource Conservation and Recovery Act (RCRA) and the US Enterprise Products Operating to the Resource Conservation and Recovery Act (RCRA) and the US Enterprise Products Operating the Section 2015 of the Conservation and Recovery Act (RCRA) and the US Enterprise Products Operating the Section 2015 of the Conservation and Recovery Act (RCRA) and the US Enterprise Products Operating the Section 2015 of the Conservation and Recovery Act (RCRA) and the US Enterprise Products Operating the Section 2015 of the Section 2015 of the Conservation	
	RCRA Exempt: Oil field wastes generated from oil and gas exploration and production exempt waste. **Operator Use Only: Waste Acceptance Frequency Monthly 1.	
	RCRA Non-Exempt: Oil field waste which is non-hazardous that does not exceed the characteristics established in RCRA regulations, 40 CFR 261.21-261.24, or listed hazardous subpart D, as amended. The following documentation is attached to demonstrate the above the appropriate items)	is waste as defined in 40 CFR, part 261,
	MSDS Information ☐ RCRA Hazardous Waste Analysis ☐ Process Knowledge ☐	Other (Provide description in Box 4)
	GENERATOR 19.15.36.15 WASTE TESTING CERTIFICATION STATEMI	ENT FOR LANDFARMS
	homas Long 8-16-2023, representative for Enterprise Products Operating author Generator Signature required testing/sign the Generator Waste Testing Certification.	rizes Envirotech, Inc. to complete
have of th 19.1	, representative for Envirotech, Inc. resentative samples of the oil field waste have been subjected to the paint filter test and teste been found to conform to the specific requirements applicable to landfarms pursuant to Se the representative samples are attached to demonstrate the above-described waste conform to 15.36 NMAC.	d for chloride content and that the samples action 15 of 19.15.36 NMAC. The results
	Transporter: Enterprise Contractors	
OCI	D Permitted Surface Waste Management Facility	
A	Name and Facility Permit #: Envirotech Inc. Soil Remediation Facility * Permit #: NM Address of Facility: Hilltop, NM Method of Treatment and/or Disposal: Evaporation Injection Treating Plant Landfarm La	
Was	ste Acceptance Status:	
	✓ APPROVED ☐ DENIED (N	Must Be Maintained As Permanent Record)
	NT NAME: Greg Crubres TITLE: Enviro Man TELEPHONE NO.: 505-632	



APPENDIX D

Photographic Documentation

Closure Report Enterprise Field Services, LLC Payne #6 (08/29/23) Ensolum Project No. 05A1226262



Photograph 1

Photograph Description: View of the inprocess excavation activities.



Photograph 2

Photograph Description: View of the inprocess excavation activities.



Photograph 3

Photograph Description: View of the final excavation.



SITE PHOTOGRAPHS

Closure Report Enterprise Field Services, LLC Payne #6 (08/29/23) Ensolum Project No. 05A1226262



Photograph 4

Photograph Description: View of the site after initial restoration.





APPENDIX E

Regulatory Correspondence

 From:
 Kyle Summers

 To:
 Chad D"Aponti

 Cc:
 Ranee Deechilly

Subject: FW: [EXTERNAL] Payne #6 - UL E Section 14 T25N R8W; 36.402590, -107.685720: NMOCD Incident #

nAPP2324151130

Date: Tuesday, September 5, 2023 11:05:51 AM

Attachments: Outlook-lgi5k3do.png

image003.png image004.png image005.png



Kyle Summers

Principal 903-821-5603 Ensolum, LLC

From: Velez, Nelson, EMNRD < Nelson. Velez@emnrd.nm.gov>

Sent: Tuesday, September 5, 2023 10:19 AM

Subject: Re: [EXTERNAL] Payne #6 - UL E Section 14 T25N R8W; 36.402590, -107.685720: NMOCD

Incident # nAPP2324151130

[**EXTERNAL EMAIL**]

Tom.

Thank you for the notice. Your variance request specifically addressing 19.15.29.12D (1a) NMAC is approved.

If an OCD representative is not on-site on the date &/or time given, please sample per 19.15.29 NMAC or from an OCD pre-approved sampling plan. For whatever reason, if the sampling timeframe is altered, please notify the OCD as soon as possible so we may adjust our schedule(s). Failure to notify the OCD of this change may result in the closure sample(s) not being accepted.

Please keep a copy of this communication for inclusion within the appropriate report submittal.

The OCD requires a copy of all correspondence relative to remedial activities be included in all proposals and/or final closure reports. Correspondence required to be included in reports may include, but not limited to, notifications for liner inspections, sample events,

spill/release/fire, and request for time extensions or variances.

Regards,

Nelson Velez • Environmental Specialist - Adv

Environmental Bureau | EMNRD - Oil Conservation Division

1000 Rio Brazos Road | Aztec, NM 87410

(505) 469-6146 | <u>nelson.velez@emnrd.nm.gov</u>

http://www.emnrd.state.nm.us/OCD/



From: Long, Thomas < tilong@eprod.com>
Sent: Tuesday, September 5, 2023 8:32 AM

To: Velez, Nelson, EMNRD < Nelson. Velez@emnrd.nm.gov >; 'aadeloye@blm.gov'

<aadeloye@blm.gov>

Cc: Stone, Brian <<u>bmstone@eprod.com</u>>; Kyle Summers <<u>ksummers@ensolum.com</u>>

Subject: [EXTERNAL] Payne #6 - UL E Section 14 T25N R8W; 36.402590, -107.685720: NMOCD

Incident # nAPP2324151130

CAUTION: This email originated outside of our organization. Exercise caution prior to clicking on links or opening attachments.

Nelson/Emmanuel,

I forgot to send notification last week for sampling today. Enterprise is requesting a variance for required 48 hour notification per 19.15.29.12D (1a) NMAC. Enterprise would like to collect soil samples for laboratory analysis today September 5, 2023, at 9:00 a.m. at the Payne #6 excavation. Please acknowledge acceptance of this variance request. If you have any questions, please call or email.

Thomas J. Long Senior Environmental Scientist Enterprise Products Company 614 Reilly Ave. Farmington, New Mexico 87401 505-599-2286 (office) 505-215-4727 (Cell) tjlong@eprod.com



This message (including any attachments) is confidential and intended for a specific individual and purpose. If you are not the intended recipient, please notify the sender immediately and delete this message.



APPENDIX F

Table 1 – Soil Analytical Summary

ENSOLUM

ND

ND

ND

<60

<60

<60

	TABLE 1 Payne #6 (08/29/23) SOIL ANALYTICAL SUMMARY												
Sample I.D.	Date	Sample Type C- Composite G - Grab	Sample Depth (feet)	Benzene (mg/kg)	Toluene (mg/kg)	Ethylbenzene (mg/kg)	Xylenes (mg/kg)	Total BTEX ¹ (mg/kg)	TPH GRO (mg/kg)	TPH DRO (mg/kg)	TPH MRO (mg/kg)	Total Combined TPH (GRO/DRO/MRO) ¹ (mg/kg)	Chloride (mg/kg)
	Depa onservation Div	eral & Natural f rtment rision Closure C er I)		10	NE	NE	NE	50	NE	NE	NE	100	600
						Excavation C	omposite Soil	Samples					
S-1	9.05.23	С	12	<0.019	<0.039	<0.039	<0.078	ND	<3.9	<9.3	<47	ND	<60
S-2	9.05.23	С	12	<0.023	<0.047	<0.047	<0.094	ND	<4.7	<9.4	<47	ND	<60
S-3	9.05.23	С	12	<0.021	<0.043	<0.043	<0.086	ND	<4.3	<9.1	<46	ND	<60
S-4	9.05.23	С	0 to 12	<0.027	<0.053	<0.053	<0.11	ND	<5.3	10	<49	10	<60
S-5	9.05.23	С	0 to 12	<0.018	<0.036	<0.036	<0.072	ND	<3.6	<9.6	<48	ND	<60
S-6	9.05.23	С	0 to 12	<0.025	0.17	0.11	0.91	1.2	17	17	<46	34	<60
S-7	9.05.23	С	0 to 12	<0.023	0.10	0.068	0.56	0.73	11	17	<50	28	<61
S-8	9.05.23	С	0 to 12	<0.022	0.073	0.063	0.48	0.62	11	15	<48	26	<60

< 0.066

< 0.065

< 0.068

ND

ND

ND

<3.3

<3.2

<3.4

<9.1

<9.5

<9.4

<46

<48

<47

< 0.017

< 0.016

< 0.017

< 0.033

< 0.032

< 0.034

< 0.033

< 0.032

< 0.034

0 to 12

0 to 12

0 to 12

ND = Not Detected above the Practical Quantitation Limits (PQLs) or Reporting Limits (RLs)

С

С

С

NA = Not Analyzed

S-9

S-10

S-11

NE = Not established

mg/kg = milligrams per kilogram

BTEX = Benzene, Toluene, Ethylbenzene, and Xylenes

9.05.23

9.05.23

9.05.23

TPH = Total Petroleum Hydrocarbons

GRO = Gasoline Range Organics

DRO = Diesel Range Organics

MRO = Motor Oil/Lube Oil Range Organics

^{1 =} Total combined concentrations are rounded to two (2) significant figures to match the laboratory resolution of the individual constituents.



APPENDIX G

Laboratory Data Sheets & Chain of Custody Documentation



Hall Environmental Analysis Laboratory 4901 Hawkins NE Albuquerque, NM 87109 TEL: 505-345-3975 FAX: 505-345-4107 Website: www.hallenvironmental.com

September 12, 2023

Kyle Summers

ENSOLUM

606 S. Rio Grande Suite A

Aztec, NM 87410

TEL: (903) 821-5603

FAX:

RE: Payne 6 OrderNo.: 2309148

Dear Kyle Summers:

Hall Environmental Analysis Laboratory received 11 sample(s) on 9/6/2023 for the analyses presented in the following report.

These were analyzed according to EPA procedures or equivalent. To access our accredited tests please go to www.hallenvironmental.com or the state specific web sites. In order to properly interpret your results, it is imperative that you review this report in its entirety. See the sample checklist and/or the Chain of Custody for information regarding the sample receipt temperature and preservation. Data qualifiers or a narrative will be provided if the sample analysis or analytical quality control parameters require a flag. When necessary, data qualifiers are provided on both the sample analysis report and the QC summary report, both sections should be reviewed. All samples are reported, as received, unless otherwise indicated. Lab measurement of analytes considered field parameters that require analysis within 15 minutes of sampling such as pH and residual chlorine are qualified as being analyzed outside of the recommended holding time.

Please don't hesitate to contact HEAL for any additional information or clarifications.

ADHS Cert #AZ0682 -- NMED-DWB Cert #NM9425 -- NMED-Micro Cert #NM0901

Sincerely,

Andy Freeman

Laboratory Manager

Indes

4901 Hawkins NE

Albuquerque, NM 87109

Date Reported: 9/12/2023

Hall Environmental Analysis Laboratory, Inc.

CLIENT: ENSOLUM Client Sample ID: S-1

 Project:
 Payne 6
 Collection Date: 9/5/2023 10:00:00 AM

 Lab ID:
 2309148-001
 Matrix: MEOH (SOIL)
 Received Date: 9/6/2023 7:00:00 AM

Result **RL Oual Units DF** Date Analyzed Batch Analyses **EPA METHOD 300.0: ANIONS** Analyst: JMT Chloride ND 60 mg/Kg 20 9/6/2023 11:40:46 AM 77320 **EPA METHOD 8015M/D: DIESEL RANGE ORGANICS** Analyst: PRD Diesel Range Organics (DRO) 9.3 mg/Kg 9/6/2023 10:15:32 AM 77314 Motor Oil Range Organics (MRO) ND mg/Kg 1 9/6/2023 10:15:32 AM 77314 47 Surr: DNOP 103 69-147 %Rec 9/6/2023 10:15:32 AM 77314 **EPA METHOD 8015D: GASOLINE RANGE** Analyst: KMN Gasoline Range Organics (GRO) ND 9/6/2023 10:49:00 AM G99469 3.9 mg/Kg 1 Surr: BFB 99.0 %Rec 9/6/2023 10:49:00 AM G99469 15-244 **EPA METHOD 8021B: VOLATILES** Analyst: KMN ND 0.019 9/6/2023 10:49:00 AM R99469 Benzene mg/Kg Toluene ND 0.039 mg/Kg 9/6/2023 10:49:00 AM R99469 Ethylbenzene ND 0.039 mg/Kg 1 9/6/2023 10:49:00 AM R99469 Xylenes, Total ND 0.078 mg/Kg 9/6/2023 10:49:00 AM R99469 Surr: 4-Bromofluorobenzene 90.2 39.1-146 %Rec 9/6/2023 10:49:00 AM R99469

Refer to the QC Summary report and sample login checklist for flagged QC data and preservation information.

Qualifiers:

- * Value exceeds Maximum Contaminant Level.
- D Sample Diluted Due to Matrix
- H Holding times for preparation or analysis exceeded
- ND Not Detected at the Reporting Limit
- PQL Practical Quanitative Limit
- S % Recovery outside of standard limits. If undiluted results may be estimated.
- B Analyte detected in the associated Method Blank
- E Above Quantitation Range/Estimated Value
- J Analyte detected below quantitation limits
- P Sample pH Not In Range
- RL Reporting Limit

Page 1 of 15

Date Reported: 9/12/2023

Hall Environmental Analysis Laboratory, Inc.

CLIENT: ENSOLUM Client Sample ID: S-2

 Project:
 Payne 6
 Collection Date: 9/5/2023 10:05:00 AM

 Lab ID:
 2309148-002
 Matrix: MEOH (SOIL)
 Received Date: 9/6/2023 7:00:00 AM

Analyses	Result	RL	Qual Units	DF	Date Analyzed	Batch
EPA METHOD 300.0: ANIONS					Analys	t: JMT
Chloride	ND	60	mg/Kg	20	9/6/2023 11:53:07 AM	77320
EPA METHOD 8015M/D: DIESEL RANGE ORG	SANICS				Analys	t: PRD
Diesel Range Organics (DRO)	ND	9.4	mg/Kg	1	9/6/2023 10:26:09 AM	77314
Motor Oil Range Organics (MRO)	ND	47	mg/Kg	1	9/6/2023 10:26:09 AM	77314
Surr: DNOP	95.9	69-147	%Rec	1	9/6/2023 10:26:09 AM	77314
EPA METHOD 8015D: GASOLINE RANGE					Analys	t: KMN
Gasoline Range Organics (GRO)	ND	4.7	mg/Kg	1	9/6/2023 11:10:00 AM	G99469
Surr: BFB	99.5	15-244	%Rec	1	9/6/2023 11:10:00 AM	G99469
EPA METHOD 8021B: VOLATILES					Analys	t: KMN
Benzene	ND	0.023	mg/Kg	1	9/6/2023 11:10:00 AM	R99469
Toluene	ND	0.047	mg/Kg	1	9/6/2023 11:10:00 AM	R99469
Ethylbenzene	ND	0.047	mg/Kg	1	9/6/2023 11:10:00 AM	R99469
Xylenes, Total	ND	0.094	mg/Kg	1	9/6/2023 11:10:00 AM	R99469
Surr: 4-Bromofluorobenzene	90.7	39.1-146	%Rec	1	9/6/2023 11:10:00 AM	R99469

Refer to the QC Summary report and sample login checklist for flagged QC data and preservation information.

Qualifiers:

- Value exceeds Maximum Contaminant Level.
- D Sample Diluted Due to Matrix
- H Holding times for preparation or analysis exceeded
- ND Not Detected at the Reporting Limit
- PQL Practical Quanitative Limit
- S % Recovery outside of standard limits. If undiluted results may be estimated.
- B Analyte detected in the associated Method Blank
- E Above Quantitation Range/Estimated Value
- J Analyte detected below quantitation limits
- P Sample pH Not In Range
- RL Reporting Limit

Page 2 of 15

CLIENT: ENSOLUM

Analytical Report

Lab Order **2309148**Date Reported: **9/12/2023**

Hall Environmental Analysis Laboratory, Inc.

Client Sample ID: S-3

Project: Payne 6 Collection Date: 9/5/2023 10:10:00 AM

Lab ID: 2309148-003 **Matrix:** MEOH (SOIL) **Received Date:** 9/6/2023 7:00:00 AM

Analyses	Result	RL	Qual Units	DF	Date Analyzed	Batch
EPA METHOD 300.0: ANIONS					Analys	: JMT
Chloride	ND	60	mg/Kg	20	9/6/2023 12:05:27 PM	77320
EPA METHOD 8015M/D: DIESEL RANGE ORG	ANICS				Analys	:: PRD
Diesel Range Organics (DRO)	ND	9.1	mg/Kg	1	9/6/2023 10:36:45 AM	77314
Motor Oil Range Organics (MRO)	ND	46	mg/Kg	1	9/6/2023 10:36:45 AM	77314
Surr: DNOP	93.3	69-147	%Rec	1	9/6/2023 10:36:45 AM	77314
EPA METHOD 8015D: GASOLINE RANGE					Analys	: KMN
Gasoline Range Organics (GRO)	ND	4.3	mg/Kg	1	9/6/2023 11:32:00 AM	G99469
Surr: BFB	98.4	15-244	%Rec	1	9/6/2023 11:32:00 AM	G99469
EPA METHOD 8021B: VOLATILES					Analys	: KMN
Benzene	ND	0.021	mg/Kg	1	9/6/2023 11:32:00 AM	R99469
Toluene	ND	0.043	mg/Kg	1	9/6/2023 11:32:00 AM	R99469
Ethylbenzene	ND	0.043	mg/Kg	1	9/6/2023 11:32:00 AM	R99469
Xylenes, Total	ND	0.086	mg/Kg	1	9/6/2023 11:32:00 AM	R99469
Surr: 4-Bromofluorobenzene	89.9	39.1-146	%Rec	1	9/6/2023 11:32:00 AM	R99469

Refer to the QC Summary report and sample login checklist for flagged QC data and preservation information.

Qualifiers:

- * Value exceeds Maximum Contaminant Level.
- D Sample Diluted Due to Matrix
- H Holding times for preparation or analysis exceeded
- ND Not Detected at the Reporting Limit
- PQL Practical Quantitative Limit
- S % Recovery outside of standard limits. If undiluted results may be estimated.
- B Analyte detected in the associated Method Blank
- E Above Quantitation Range/Estimated Value
- J Analyte detected below quantitation limits
- P Sample pH Not In Range
- RL Reporting Limit

Page 3 of 15

Date Reported: 9/12/2023

Hall Environmental Analysis Laboratory, Inc.

CLIENT: ENSOLUM Client Sample ID: S-4

 Project:
 Payne 6
 Collection Date: 9/5/2023 10:15:00 AM

 Lab ID:
 2309148-004
 Matrix: MEOH (SOIL)
 Received Date: 9/6/2023 7:00:00 AM

Result **RL Oual Units DF** Date Analyzed Batch Analyses **EPA METHOD 300.0: ANIONS** Analyst: JMT Chloride ND 60 mg/Kg 20 9/6/2023 12:17:48 PM 77320 **EPA METHOD 8015M/D: DIESEL RANGE ORGANICS** Analyst: PRD Diesel Range Organics (DRO) 10 9.7 mg/Kg 9/6/2023 10:47:19 AM 77314 Motor Oil Range Organics (MRO) ND mg/Kg 1 9/6/2023 10:47:19 AM 77314 49 Surr: DNOP 9/6/2023 10:47:19 AM 102 69-147 %Rec 77314 **EPA METHOD 8015D: GASOLINE RANGE** Analyst: KMN Gasoline Range Organics (GRO) ND 9/6/2023 11:54:00 AM G99469 5.3 mg/Kg 1 Surr: BFB 99.0 %Rec 9/6/2023 11:54:00 AM G99469 15-244 **EPA METHOD 8021B: VOLATILES** Analyst: KMN ND 0.027 9/6/2023 11:54:00 AM R99469 Benzene mg/Kg Toluene ND 0.053 mg/Kg 9/6/2023 11:54:00 AM R99469 Ethylbenzene ND 0.053 mg/Kg 1 9/6/2023 11:54:00 AM R99469 Xylenes, Total ND 0.11 mg/Kg 9/6/2023 11:54:00 AM R99469 Surr: 4-Bromofluorobenzene 89.1 39.1-146 %Rec 9/6/2023 11:54:00 AM R99469

Refer to the QC Summary report and sample login checklist for flagged QC data and preservation information.

Qualifiers:

- Value exceeds Maximum Contaminant Level.
- D Sample Diluted Due to Matrix
- H Holding times for preparation or analysis exceeded
- ND Not Detected at the Reporting Limit
- PQL Practical Quanitative Limit
- S % Recovery outside of standard limits. If undiluted results may be estimated.
- B Analyte detected in the associated Method Blank
- E Above Quantitation Range/Estimated Value
- J Analyte detected below quantitation limits
- P Sample pH Not In Range
- RL Reporting Limit

Page 4 of 15

Date Reported: 9/12/2023

Hall Environmental Analysis Laboratory, Inc.

CLIENT: ENSOLUM Client Sample ID: S-5

Project: Payne 6 Collection Date: 9/5/2023 10:20:00 AM Lab ID: 2309148-005 Matrix: MEOH (SOIL) Received Date: 9/6/2023 7:00:00 AM

Result **RL Oual Units DF** Date Analyzed Batch Analyses **EPA METHOD 300.0: ANIONS** Analyst: JMT Chloride ND 60 mg/Kg 20 9/6/2023 12:30:09 PM 77320 **EPA METHOD 8015M/D: DIESEL RANGE ORGANICS** Analyst: PRD Diesel Range Organics (DRO) 9.6 mg/Kg 9/6/2023 10:57:53 AM 77314 Motor Oil Range Organics (MRO) ND 48 mg/Kg 1 9/6/2023 10:57:53 AM 77314 Surr: DNOP 95.9 69-147 %Rec 9/6/2023 10:57:53 AM 77314 **EPA METHOD 8015D: GASOLINE RANGE** Analyst: KMN Gasoline Range Organics (GRO) ND 9/6/2023 12:16:00 PM G99469 3.6 mg/Kg 1 Surr: BFB 97.1 %Rec 9/6/2023 12:16:00 PM G99469 15-244 **EPA METHOD 8021B: VOLATILES** Analyst: KMN ND 0.018 9/6/2023 12:16:00 PM R99469 Benzene mg/Kg Toluene ND 0.036 mg/Kg 9/6/2023 12:16:00 PM R99469 Ethylbenzene ND 0.036 mg/Kg 1 9/6/2023 12:16:00 PM R99469 Xylenes, Total ND 0.072 mg/Kg 9/6/2023 12:16:00 PM R99469 Surr: 4-Bromofluorobenzene 9/6/2023 12:16:00 PM 87.8 39.1-146 %Rec R99469

Refer to the QC Summary report and sample login checklist for flagged QC data and preservation information.

Qualifiers:

- Value exceeds Maximum Contaminant Level.
- D Sample Diluted Due to Matrix
- Н Holding times for preparation or analysis exceeded
- ND Not Detected at the Reporting Limit
- Practical Quanitative Limit
- % Recovery outside of standard limits. If undiluted results may be estimated.
- Analyte detected in the associated Method Blank
- Е Above Quantitation Range/Estimated Value
- Analyte detected below quantitation limits
- Sample pH Not In Range
- Reporting Limit

Page 5 of 15

Date Reported: 9/12/2023

Hall Environmental Analysis Laboratory, Inc.

CLIENT: ENSOLUM Client Sample ID: S-6

 Project:
 Payne 6
 Collection Date: 9/5/2023 10:25:00 AM

 Lab ID:
 2309148-006
 Matrix: MEOH (SOIL)
 Received Date: 9/6/2023 7:00:00 AM

Analyses	Result	RL	Qual Units	DF	Date Analyzed	Batch
EPA METHOD 300.0: ANIONS					Analys	t: JMT
Chloride	ND	60	mg/Kg	20	9/6/2023 12:42:30 PM	77320
EPA METHOD 8015M/D: DIESEL RANGE ORG	SANICS				Analys	t: PRD
Diesel Range Organics (DRO)	17	9.3	mg/Kg	1	9/6/2023 11:08:27 AM	77314
Motor Oil Range Organics (MRO)	ND	46	mg/Kg	1	9/6/2023 11:08:27 AM	77314
Surr: DNOP	98.1	69-147	%Rec	1	9/6/2023 11:08:27 AM	77314
EPA METHOD 8015D: GASOLINE RANGE					Analys	t: KMN
Gasoline Range Organics (GRO)	17	5.0	mg/Kg	1	9/6/2023 12:37:00 PM	G99469
Surr: BFB	191	15-244	%Rec	1	9/6/2023 12:37:00 PM	G99469
EPA METHOD 8021B: VOLATILES					Analys	t: KMN
Benzene	ND	0.025	mg/Kg	1	9/6/2023 12:37:00 PM	R99469
Toluene	0.17	0.050	mg/Kg	1	9/6/2023 12:37:00 PM	R99469
Ethylbenzene	0.11	0.050	mg/Kg	1	9/6/2023 12:37:00 PM	R99469
Xylenes, Total	0.91	0.10	mg/Kg	1	9/6/2023 12:37:00 PM	R99469
Surr: 4-Bromofluorobenzene	110	39.1-146	%Rec	1	9/6/2023 12:37:00 PM	R99469

Refer to the QC Summary report and sample login checklist for flagged QC data and preservation information.

Qualifiers:

- Value exceeds Maximum Contaminant Level.
- D Sample Diluted Due to Matrix
- H Holding times for preparation or analysis exceeded
- ND Not Detected at the Reporting Limit
- PQL Practical Quantitative Limit
- S % Recovery outside of standard limits. If undiluted results may be estimated.
- B Analyte detected in the associated Method Blank
- E Above Quantitation Range/Estimated Value
- J Analyte detected below quantitation limits
- P Sample pH Not In Range
- RL Reporting Limit

Page 6 of 15

Date Reported: 9/12/2023

9/6/2023 12:59:00 PM

R99469

Hall Environmental Analysis Laboratory, Inc.

CLIENT: ENSOLUM Client Sample ID: S-7

Project: Payne 6 Collection Date: 9/5/2023 10:30:00 AM Lab ID: 2309148-007 Matrix: MEOH (SOIL) Received Date: 9/6/2023 7:00:00 AM

Result **RL Oual Units DF** Date Analyzed Batch Analyses **EPA METHOD 300.0: ANIONS** Analyst: JMT Chloride ND 61 mg/Kg 20 9/6/2023 12:54:51 PM 77320 **EPA METHOD 8015M/D: DIESEL RANGE ORGANICS** Analyst: PRD Diesel Range Organics (DRO) 17 10 mg/Kg 9/6/2023 11:29:36 AM 77314 Motor Oil Range Organics (MRO) ND 50 mg/Kg 1 9/6/2023 11:29:36 AM 77314 Surr: DNOP 99.3 69-147 %Rec 9/6/2023 11:29:36 AM 77314 **EPA METHOD 8015D: GASOLINE RANGE** Analyst: KMN Gasoline Range Organics (GRO) 9/6/2023 12:59:00 PM G99469 11 4.6 mg/Kg 1 Surr: BFB 163 %Rec 9/6/2023 12:59:00 PM G99469 15-244 **EPA METHOD 8021B: VOLATILES** Analyst: KMN ND 0.023 9/6/2023 12:59:00 PM R99469 Benzene mg/Kg Toluene 0.10 0.046 mg/Kg 9/6/2023 12:59:00 PM R99469 Ethylbenzene 0.068 0.046 mg/Kg 1 9/6/2023 12:59:00 PM R99469 Xylenes, Total 0.56 0.093 mg/Kg 9/6/2023 12:59:00 PM R99469 Surr: 4-Bromofluorobenzene

103

39.1-146

%Rec

Refer to the QC Summary report and sample login checklist for flagged QC data and preservation information.

Qualifiers:

- Value exceeds Maximum Contaminant Level.
- D Sample Diluted Due to Matrix
- Н Holding times for preparation or analysis exceeded
- ND Not Detected at the Reporting Limit
- Practical Quanitative Limit
- % Recovery outside of standard limits. If undiluted results may be estimated.
- Analyte detected in the associated Method Blank
- Е Above Quantitation Range/Estimated Value
- Analyte detected below quantitation limits
- Sample pH Not In Range
- Reporting Limit

Page 7 of 15

Date Reported: 9/12/2023

Hall Environmental Analysis Laboratory, Inc.

CLIENT: ENSOLUM Client Sample ID: S-8

 Project:
 Payne 6
 Collection Date: 9/5/2023 10:35:00 AM

 Lab ID:
 2309148-008
 Matrix: MEOH (SOIL)
 Received Date: 9/6/2023 7:00:00 AM

Result **RL Oual Units DF** Date Analyzed Batch Analyses **EPA METHOD 300.0: ANIONS** Analyst: JMT Chloride ND 60 mg/Kg 20 9/6/2023 1:07:12 PM 77320 **EPA METHOD 8015M/D: DIESEL RANGE ORGANICS** Analyst: PRD Diesel Range Organics (DRO) 15 9.5 mg/Kg 9/6/2023 11:40:11 AM 77314 Motor Oil Range Organics (MRO) ND 48 mg/Kg 1 9/6/2023 11:40:11 AM 77314 Surr: DNOP 103 9/6/2023 11:40:11 AM 69-147 %Rec 77314 **EPA METHOD 8015D: GASOLINE RANGE** Analyst: KMN Gasoline Range Organics (GRO) 9/6/2023 1:21:00 PM G99469 11 4.5 mg/Kg 1 Surr: BFB 167 %Rec 9/6/2023 1:21:00 PM G99469 15-244 **EPA METHOD 8021B: VOLATILES** Analyst: KMN ND 0.022 9/6/2023 1:21:00 PM R99469 Benzene mg/Kg Toluene 0.073 0.045 mg/Kg 9/6/2023 1:21:00 PM R99469 Ethylbenzene 0.063 0.045 mg/Kg 1 9/6/2023 1:21:00 PM R99469 Xylenes, Total 0.48 0.089 mg/Kg 9/6/2023 1:21:00 PM R99469 Surr: 4-Bromofluorobenzene 105 39.1-146 %Rec 9/6/2023 1:21:00 PM R99469

Refer to the QC Summary report and sample login checklist for flagged QC data and preservation information.

Qualifiers:

- Value exceeds Maximum Contaminant Level.
- D Sample Diluted Due to Matrix
- H Holding times for preparation or analysis exceeded
- ND Not Detected at the Reporting Limit
- PQL Practical Quanitative Limit
- S % Recovery outside of standard limits. If undiluted results may be estimated.
- B Analyte detected in the associated Method Blank
- E Above Quantitation Range/Estimated Value
- J Analyte detected below quantitation limits
- P Sample pH Not In Range
- RL Reporting Limit

Page 8 of 15

Date Reported: 9/12/2023

Hall Environmental Analysis Laboratory, Inc.

CLIENT: ENSOLUM Client Sample ID: S-9

Project: Payne 6 Collection Date: 9/5/2023 10:40:00 AM Lab ID: 2309148-009 Matrix: MEOH (SOIL) Received Date: 9/6/2023 7:00:00 AM

Result **RL Oual Units DF** Date Analyzed Batch Analyses **EPA METHOD 300.0: ANIONS** Analyst: JMT Chloride ND 60 mg/Kg 20 9/6/2023 1:44:13 PM 77320 **EPA METHOD 8015M/D: DIESEL RANGE ORGANICS** Analyst: PRD Diesel Range Organics (DRO) mg/Kg 9/6/2023 11:50:48 AM 77314 Motor Oil Range Organics (MRO) ND 46 mg/Kg 1 9/6/2023 11:50:48 AM 77314 Surr: DNOP 95.2 69-147 %Rec 9/6/2023 11:50:48 AM 77314 **EPA METHOD 8015D: GASOLINE RANGE** Analyst: KMN ND Gasoline Range Organics (GRO) 9/6/2023 1:43:00 PM G99469 3.3 mg/Kg 1 Surr: BFB 102 %Rec 9/6/2023 1:43:00 PM G99469 15-244 **EPA METHOD 8021B: VOLATILES** Analyst: KMN ND 0.017 9/6/2023 1:43:00 PM R99469 Benzene mg/Kg Toluene ND 0.033 mg/Kg 9/6/2023 1:43:00 PM R99469 Ethylbenzene ND 0.033 mg/Kg 1 9/6/2023 1:43:00 PM R99469 Xylenes, Total ND 0.066 mg/Kg 9/6/2023 1:43:00 PM R99469 Surr: 4-Bromofluorobenzene 9/6/2023 1:43:00 PM 92.7 39.1-146 %Rec R99469

Refer to the QC Summary report and sample login checklist for flagged QC data and preservation information.

Qualifiers:

Value exceeds Maximum Contaminant Level.

D Sample Diluted Due to Matrix

Н Holding times for preparation or analysis exceeded

ND Not Detected at the Reporting Limit

Practical Quanitative Limit

% Recovery outside of standard limits. If undiluted results may be estimated.

- Analyte detected in the associated Method Blank
- Е Above Quantitation Range/Estimated Value
- Analyte detected below quantitation limits
- Sample pH Not In Range
- Reporting Limit

Page 9 of 15

Date Reported: 9/12/2023

Hall Environmental Analysis Laboratory, Inc.

CLIENT: ENSOLUM Client Sample ID: S-10

 Project:
 Payne 6
 Collection Date: 9/5/2023 10:45:00 AM

 Lab ID:
 2309148-010
 Matrix: MEOH (SOIL)
 Received Date: 9/6/2023 7:00:00 AM

Result **RL Oual Units DF** Date Analyzed Batch Analyses **EPA METHOD 300.0: ANIONS** Analyst: JMT Chloride ND 60 mg/Kg 20 9/6/2023 1:56:35 PM 77320 **EPA METHOD 8015M/D: DIESEL RANGE ORGANICS** Analyst: PRD Diesel Range Organics (DRO) 9.5 mg/Kg 9/6/2023 12:01:23 PM 77314 Motor Oil Range Organics (MRO) ND 48 mg/Kg 1 9/6/2023 12:01:23 PM 77314 Surr: DNOP 100 9/6/2023 12:01:23 PM 69-147 %Rec 77314 **EPA METHOD 8015D: GASOLINE RANGE** Analyst: KMN ND Gasoline Range Organics (GRO) 9/6/2023 2:04:00 PM G99469 3.2 mg/Kg 1 Surr: BFB 102 %Rec 9/6/2023 2:04:00 PM G99469 15-244 **EPA METHOD 8021B: VOLATILES** Analyst: KMN ND 0.016 9/6/2023 2:04:00 PM R99469 Benzene mg/Kg Toluene ND 0.032 mg/Kg 1 9/6/2023 2:04:00 PM R99469 Ethylbenzene ND 0.032 mg/Kg 1 9/6/2023 2:04:00 PM R99469 Xylenes, Total ND 0.065 mg/Kg 9/6/2023 2:04:00 PM R99469 Surr: 4-Bromofluorobenzene 92.5 39.1-146 %Rec 9/6/2023 2:04:00 PM R99469

Refer to the QC Summary report and sample login checklist for flagged QC data and preservation information.

Qualifiers:

- Value exceeds Maximum Contaminant Level.
- D Sample Diluted Due to Matrix
- H Holding times for preparation or analysis exceeded
- ND Not Detected at the Reporting Limit
- PQL Practical Quanitative Limit
- S % Recovery outside of standard limits. If undiluted results may be estimated.
- B Analyte detected in the associated Method Blank
- E Above Quantitation Range/Estimated Value
- J Analyte detected below quantitation limits
- P Sample pH Not In Range
- RL Reporting Limit

Page 10 of 15

Date Reported: 9/12/2023

Hall Environmental Analysis Laboratory, Inc.

CLIENT: ENSOLUM Client Sample ID: S-11

Project: Payne 6 Collection Date: 9/5/2023 10:50:00 AM Lab ID: 2309148-011 Matrix: MEOH (SOIL) **Received Date:** 9/6/2023 7:00:00 AM

Analyses	Result	RL	Qual Units	DF	Date Analyzed	Batch
EPA METHOD 300.0: ANIONS					Analys	t: JMT
Chloride	ND	60	mg/Kg	20	9/6/2023 2:08:56 PM	77320
EPA METHOD 8015M/D: DIESEL RANGE ORG	ANICS				Analys	t: PRD
Diesel Range Organics (DRO)	ND	9.4	mg/Kg	1	9/6/2023 12:12:03 PM	77314
Motor Oil Range Organics (MRO)	ND	47	mg/Kg	1	9/6/2023 12:12:03 PM	77314
Surr: DNOP	94.8	69-147	%Rec	1	9/6/2023 12:12:03 PM	77314
EPA METHOD 8015D: GASOLINE RANGE					Analys	t: KMN
Gasoline Range Organics (GRO)	ND	3.4	mg/Kg	1	9/6/2023 2:48:00 PM	G99469
Surr: BFB	104	15-244	%Rec	1	9/6/2023 2:48:00 PM	G99469
EPA METHOD 8021B: VOLATILES					Analys	t: KMN
Benzene	ND	0.017	mg/Kg	1	9/6/2023 2:48:00 PM	R99469
Toluene	ND	0.034	mg/Kg	1	9/6/2023 2:48:00 PM	R99469
Ethylbenzene	ND	0.034	mg/Kg	1	9/6/2023 2:48:00 PM	R99469
Xylenes, Total	ND	0.068	mg/Kg	1	9/6/2023 2:48:00 PM	R99469
Surr: 4-Bromofluorobenzene	94.0	39.1-146	%Rec	1	9/6/2023 2:48:00 PM	R99469

Refer to the QC Summary report and sample login checklist for flagged QC data and preservation information.

Qualifiers:

- Value exceeds Maximum Contaminant Level.
- D Sample Diluted Due to Matrix
- H Holding times for preparation or analysis exceeded
- ND Not Detected at the Reporting Limit
- PQL Practical Quanitative Limit
- % Recovery outside of standard limits. If undiluted results may be estimated.
- Analyte detected in the associated Method Blank
- Е Above Quantitation Range/Estimated Value
- Analyte detected below quantitation limits
- Sample pH Not In Range
- RL Reporting Limit

Page 11 of 15

Hall Environmental Analysis Laboratory, Inc.

WO#: **2309148** 12-Sep-23

Client: ENSOLUM
Project: Payne 6

Sample ID: MB-77320 SampType: mblk TestCode: EPA Method 300.0: Anions

Client ID: PBS Batch ID: 77320 RunNo: 99476

Prep Date: 9/6/2023 Analysis Date: 9/6/2023 SeqNo: 3633424 Units: mg/Kg

Analyte Result PQL SPK value SPK Ref Val %REC LowLimit HighLimit %RPD RPDLimit Qual

Chloride ND 1.5

Sample ID: LCS-77320 SampType: Ics TestCode: EPA Method 300.0: Anions

Client ID: LCSS Batch ID: 77320 RunNo: 99476

Prep Date: 9/6/2023 Analysis Date: 9/6/2023 SeqNo: 3633425 Units: mg/Kg

Analyte Result PQL SPK value SPK Ref Val %REC LowLimit HighLimit %RPD RPDLimit Qual

Chloride 14 1.5 15.00 0 92.4 90 110

Qualifiers:

Value exceeds Maximum Contaminant Level.

D Sample Diluted Due to Matrix

H Holding times for preparation or analysis exceeded

ND Not Detected at the Reporting Limit

PQL Practical Quanitative Limit

S % Recovery outside of standard limits. If undiluted results may be estimated.

B Analyte detected in the associated Method Blank

E Above Quantitation Range/Estimated Value

J Analyte detected below quantitation limits

P Sample pH Not In Range

RL Reporting Limit

Page 12 of 15

Hall Environmental Analysis Laboratory, Inc.

WO#: 2309148 12-Sep-23

Client: ENSOLUM Project: Payne 6

Sample ID: LCS-77314	SampT	ype: LC	s	TestCode: EPA Method 8015M/D: Diesel Range Organics						
Client ID: LCSS	Batch	ID: 773	314	F	RunNo: 99472					
Prep Date: 9/6/2023	Analysis D	ate: 9/0	6/2023	SeqNo: 3631749		631749	Units: mg/Kg			
Analyte	Result	PQL	SPK value	SPK Ref Val	%REC	LowLimit	HighLimit	%RPD	RPDLimit	Qual
Diesel Range Organics (DRO)	47	10	50.00	0	94.8	61.9	130			
Surr: DNOP	4.8		5.000		95.4	69	147			

Sample ID: MB-77314	Samp	Гуре: МЕ	BLK	TestCode: EPA Method 8015M/D: Diesel Range Organics							
Client ID: PBS	Batcl	h ID: 77 3	314	RunNo: 99472							
Prep Date: 9/6/2023	Analysis [Date: 9/ 6	6/2023	5	SeqNo: 30	631750	50 Units: mg/Kg				
Analyte	Result	PQL	SPK value	SPK Ref Val	%REC	LowLimit	HighLimit	%RPD	RPDLimit	Qual	
Diesel Range Organics (DRO)	ND	10									
Motor Oil Range Organics (MRO)	ND	50									
Surr: DNOP	10		10.00		102	69	147				

Qualifiers:

- Value exceeds Maximum Contaminant Level.
- D Sample Diluted Due to Matrix
- Н Holding times for preparation or analysis exceeded
- Not Detected at the Reporting Limit
- PQL Practical Quanitative Limit
- % Recovery outside of standard limits. If undiluted results may be estimated.
- Analyte detected in the associated Method Blank
- Above Quantitation Range/Estimated Value
- Analyte detected below quantitation limits
- Sample pH Not In Range
- Reporting Limit

Page 13 of 15

Hall Environmental Analysis Laboratory, Inc.

WO#: **2309148**

12-Sep-23

Client:	ENSOLUM
Project:	Payne 6

Project:	Payne 6										
Sample ID:	2.5ug gro lcs	SampT	ype: LC	s	Tes	tCode: EF	PA Method	8015D: Gaso	line Range		
Client ID:	LCSS	Batch	ID: G 9	9469	F	RunNo: 99469					
Prep Date:		Analysis D	ate: 9/	6/2023	SeqNo: 3631629			Units: mg/Kg			
Analyte		Result	PQL	SPK value	SPK Ref Val	%REC	LowLimit	HighLimit	%RPD	RPDLimit	Qual
_	e Organics (GRO)	24	5.0	25.00	0	94.7	70	130			
Surr: BFB		2200		1000		222	15	244			
Sample ID:	mb	SampT	ype: ME	BLK	Tes	tCode: EF	PA Method	8015D: Gaso	line Range	•	
Client ID:	PBS	Batch	ID: G9	9469	F	RunNo: 99	9469				
Prep Date:		Analysis D	ate: 9/	6/2023	S	SeqNo: 30	631630	Units: mg/K	g		
Analyte		Result	PQL	SPK value	SPK Ref Val	%REC	LowLimit	HighLimit	%RPD	RPDLimit	Qual
Gasoline Rang Surr: BFB	e Organics (GRO)	ND 1000	5.0	1000		104	15	244			
	2309148-001ams	SampT						8015D: Gaso	line Range	•	
Client ID:	S-1		ID: G9			RunNo: 99					
Prep Date:		Analysis D	ate: 9/	6/2023	\$	SeqNo: 30	632327	Units: mg/K	g		
Analyte	(070)	Result	PQL			%REC	LowLimit	HighLimit	%RPD	RPDLimit	Qual
Gasoline Rang Surr: BFB	e Organics (GRO)	19 1700	3.9	19.38 775.2	0	97.6 223	70 15	130 244			
	2309148-001amsd	SampT	•					8015D: Gaso	line Range	!	
Client ID:	S-1		ID: G 9			RunNo: 99		Liste na			
Prep Date:		Analysis D				SeqNo: 30	632328	Units: mg/K	•		
Analyte	e Organics (GRO)	Result 18	PQL 3.9	SPK value 19.38	SPK Ref Val	%REC 93.6	LowLimit 70	HighLimit 130	%RPD 4.27	RPDLimit 20	Qual
Surr: BFB	e Organics (GRO)	1700	3.9	775.2	U	216	15	244	4.27	0	
Carrella ID:		Comm			Too	40 a da . ==		22455 2			
Client ID:	2.5ug gro lcs LCSS	SampT	ID: R9			RunNo: 9 9		8015D: Gaso	line Kange	•	
Prep Date:	LCSS	Analysis D				SeqNo: 3 (Units: %Red			
·		·								DDD1: ''	0 1
Analyte Surr: BFB		Result 2200	PQL	SPK value	SPK Ref Val	%REC 218	LowLimit 15	HighLimit 244	%RPD	RPDLimit	Qual
Sample ID:		SampT						8015D: Gaso	line Range	!	
Client ID:	PBS		ID: R9			RunNo: 99		I I de la com			
Prep Date:		Analysis D				SeqNo: 30	632338	Units: %Red			
Analyte		Result	PQL		SPK Ref Val	%REC	LowLimit	HighLimit	%RPD	RPDLimit	Qual
Surr: BFB		1000		1000		99.8	15	244			

Qualifiers:

- Value exceeds Maximum Contaminant Level.
- D Sample Diluted Due to Matrix
- H Holding times for preparation or analysis exceeded
- ND Not Detected at the Reporting Limit
- PQL Practical Quanitative Limit
- S % Recovery outside of standard limits. If undiluted results may be estimated.
- B Analyte detected in the associated Method Blank
- E Above Quantitation Range/Estimated Value
- J Analyte detected below quantitation limits
- P Sample pH Not In Range
- RL Reporting Limit

Page 14 of 15

Hall Environmental Analysis Laboratory, Inc.

2309148 12-Sep-23

WO#:

Client:	ENSOLUM
Project:	Payne 6

Sample ID: 100ng btex lcs	Samp ⁻	Туре: LC :	S	Tes	tCode: EF					
Client ID: LCSS	Batc	h ID: R9 9	9469	F	RunNo: 99					
Prep Date:	Analysis [Date: 9/ 6	6/2023	5	SeqNo: 30	631635	Units: mg/Kg			
Analyte	Result	PQL	SPK value	SPK Ref Val	%REC	LowLimit	HighLimit	%RPD	RPDLimit	Qual
Benzene	0.92	0.025	1.000	0	92.3	70	130			
Toluene	0.93	0.050	1.000	0	93.3	70	130			
Ethylbenzene	0.96	0.050	1.000	0	95.6	70	130			
Xylenes, Total	2.9	0.10	3.000	0	95.9	70	130			
Surr: 4-Bromofluorobenzene	0.95		1.000		95.2	39.1	146			

Sample ID: mb	SampT	Гуре: МЕ	BLK	Tes	TestCode: EPA Method 8021B: Volatiles							
Client ID: PBS	Batch ID: R99469			F	RunNo: 99469							
Prep Date:	Analysis Date: 9/6/2023			5	SeqNo: 30	631636	g					
Analyte	Result	PQL	SPK value	SPK Ref Val	%REC	LowLimit	HighLimit	%RPD	RPDLimit	Qual		
Benzene	ND	0.025										
Toluene	ND	0.050										
Ethylbenzene	ND	0.050										
Xylenes, Total	ND	0.10										
Surr: 4-Bromofluorobenzene	0.96		1.000		95.6	39.1	146					

Sample ID: 2309148-002ams	Samp ⁻	SampType: MS TestCode: EPA Method 80									
Client ID: S-2	Batc	h ID: R9	9469	F	RunNo: 9						
Prep Date:	Analysis [Date: 9/ 0	6/2023	5	SeqNo: 3632739			Units: mg/Kg			
Analyte	Result	PQL	SPK value	SPK Ref Val	%REC	LowLimit	HighLimit	%RPD	RPDLimit	Qual	
Benzene	0.84	0.023	0.9398	0	89.6	70	130				
Toluene	0.85	0.047	0.9398	0	90.6	70	130				
Ethylbenzene	0.87	0.047	0.9398	0	93.0	70	130				
Xylenes, Total	2.6	0.094	2.819	0	93.2	70	130				
Surr: 4-Bromofluorobenzene	0.88		0.9398		93.5	39.1	146				

Sample ID: 2309148-002amsd	SampT	ype: MS	SD.	Tes	tCode: Ef	PA Method	8021B: Volati	les		
Client ID: S-2	Batch	n ID: R9 9	9469	F	RunNo: 99	9469				
Prep Date:	Analysis D	oate: 9/6	6/2023	SeqNo: 3632740 Ur			Units: mg/K	g		
Analyte	Result	PQL	SPK value	SPK Ref Val	%REC	LowLimit	HighLimit	%RPD	RPDLimit	Qual
Benzene	0.84	0.023	0.9398	0	89.8	70	130	0.212	20	
Toluene	0.85	0.047	0.9398	0	90.6	70	130	0.100	20	
Ethylbenzene	0.87	0.047	0.9398	0	92.6	70	130	0.387	20	
Xylenes, Total	2.6	0.094	2.819	0	92.8	70	130	0.372	20	
Surr: 4-Bromofluorobenzene	0.89		0.9398		94.4	39.1	146	0	0	

Qualifiers:

- Value exceeds Maximum Contaminant Level.
- D Sample Diluted Due to Matrix
- Н Holding times for preparation or analysis exceeded
- Not Detected at the Reporting Limit
- PQL Practical Quanitative Limit
- % Recovery outside of standard limits. If undiluted results may be estimated.
- Analyte detected in the associated Method Blank
- Above Quantitation Range/Estimated Value
- Analyte detected below quantitation limits
- Sample pH Not In Range
- Reporting Limit

Page 15 of 15

Released to Imaging: 12/1/2023 10:52:02 AM

HALL
ENVIRONMENTAL
ANALYSIS
LABORATORY

Client Name: ENSOLUM	Work Order Num	ber: 2309148		RcptNo: 1
Received By: Tracy Casarrubias	9/6/2023 7:00:00 A	M		
Completed By: Tracy Casarrubias	9/6/2023 7:23:04 A	М		
Reviewed By: SCM 9/6/3				
Chain of Custody				
1. Is Chain of Custody complete?		Yes 🗌	No 🗸	Not Present
2. How was the sample delivered?		Courier		
<u>Log In</u>				
3. Was an attempt made to cool the samples?		Yes 🗹	No 🗌	NA 🗌
4. Were all samples received at a temperature of	>0° C to 6.0°C	Yes 🗸	No 🗌	NA 🗆
5. Sample(s) in proper container(s)?		Yes 🔽	No 🗌	
6. Sufficient sample volume for indicated test(s)?		Yes 🗸	No 🗌	
7. Are samples (except VOA and ONG) properly p	reserved?	Yes 🗹	No 🗌	
8. Was preservative added to bottles?		Yes	No 🗹	NA 🗌
9. Received at least 1 vial with headspace <1/4" for	or AQ VOA?	Yes 🗌	No 🗌	NA 🗹
10. Were any sample containers received broken?		Yes	No 🗹	# of preserved
11. Does paperwork match bottle labels? (Note discrepancies on chain of custody)		Yes 🗸	No 🗌	bottles checked for pH: (<2 or >12 unless noted)
12. Are matrices correctly identified on Chain of Cus	stody?	Yes 🗹	No 🗌	Adjusted?
13. Is it clear what analyses were requested?		Yes 🗹	No 🗌	
14. Were all holding times able to be met? (If no, notify customer for authorization.)		Yes 🗹	No 🗌	Checked by: 71-9/6/23
Special Handling (if applicable)				
15. Was client notified of all discrepancies with this	order?	Yes 🗌	No 🗌	NA 🗹
Person Notified:	Date:			
By Whom:	Via:	eMail P	hone Fax	In Person
Regarding:		*****		
Client Instructions: Phone number and E	mail/Fax are missin	g on COC- TMC	9/6/23	
16. Additional remarks:		-		

Hall Environmental Analysis Laboratory

TEL: 505-345-3975 FAX: 505-345-4107 Website: www.hallenvironmental.com

4901 Hawkins NE

Albuquerque. NM 87109

17. Cooler Information Cooler No

Temp °C

3.5

Condition

Good

Seal Intact

Yes

Seal No

Yogi

Seal Date

Signed By

E Name Cooler Temp(motuding cr): 3 Cooler T	ANALYSIS	Chain-of-Cu	Chain-of-Custody Record	Turn-Around Time:	. ше:	100%			_	¥	\exists	Z	IR	ON	HALL ENVIRONMENTAL	
14 (Full Validation Project #: Tought Marine Project #: Proj	14 (Full Validation Project Manager: Project	Ensolun		☐ Standard	₩ Rush	9-6-33			_	Ž	AL.	SI	SL	ABO	RATOR	
Project #: Abuqueque, NM 87109 Sampler: Abuqueque, NM 87109	### Project ## ### ### ### ### ### ### #### ####			Project Name:		,				WW	.halle	nviron	ment	al.com		
Project #: 4 (Tull Velidation)	Project #: Project #: Project Wanage:: 14 (Full Validation)	1	A.10 Cos	Far	الع	2		4901	Haw	kins N	•	Albuqu	rerqu	e, NM 87	109	
Project Manager: Sample:	Project Manager: 14 (Full Validation) Sampler:	A	110	Project #:	,			Tel.	505-3	45-36	22	Рах		345-410	Territorian and Territorian an	
Project Manager: Project Manager: Project Mana	Project Manager: Project Manager: Project Mana	ne #:		-							An	alysis		rest		
14 (Full Velidation)	14 (Full Validation Samples Sa	il or Fax#:		Project Manage	er:						9	terc		(jue		
Sampler: Sampler: Container Preservative HEAL No. Unci. Social Templementory: \$5.0-3.5 (**Co) PR. Container Preservative HEAL No. Unci. Type and # Type (**New State 1.7) Container Preservative HEAL No. 100.0 Social Collicon (Preservative 1.7) Container Preservative HEAL No. 100.0 Social Collicon (Preservative 1.7) Container Preservative HEAL No. 100.0 Social Collicon (Preservative 1.7) Container Preservative 1.7) Container Preservativ	Sample: Container Colores:	(C Package:	evel 4 (Full Validation	N	Semme	~			0.00	SMIS	. 66	17 <i>6</i> 1		edA\ti		
## of Coolers: ## of	Container Preservative HEAL No. Type and # T	. <u>:</u>			DAP							142921	(A	Preser		
Container Preservative HEAL No. Container Type and # Type 23.00.4 46. TPH:8015D 8081 Pestion Preservative HEAL No. Container Type and # Type 23.00.4 46. TPH:8015D 8081 Pestion Received by: Wai: A ST 100 000 000 000 000 000 000 000 000 00	Container Preservative HEAL No. Sold UC Type and # Type Type ABAL No. Type AB	De)		lers	2) w.		
Container Preservative HEAL No. 17pe and # Type and # T	Container Preservative HEAL No. 1796 and # Type and # T			Cooler Temp(Inc	3	-0-35 (oìilo		
5-6 5-7 6004 6005 6-7 6004 6005 6-7 6-7 6-7 6-7 6-7 6-7 6-7 6-7 6-7 6-7	5-5 5-5 6004 6009 60	i		0 0	reservative	HEAL No.					_			O lato		
56 56 56 56 56 56 56 57 58 510 5	54 5-5 56 57 56 57 58 58 58 58 51 7 7 8-ceived by: Via: April Time Remarks: 72 12 20 12 12 14 3 5 14 3 5 14 12 14 13 14 3 5 14 12 14 12 14 12 14 12 14 12 14 12 14 12 14 14 12 14 14 12 14 14 12 14 14 12 14 14 12 14 14 14 14 14 14 14 14 14 14 14 14 14	/////			When the same	05/15/06/					_	_		L	0.00	1
5-6 5-6 5-6 5-6 5-6 5-7 000 000 000 5-7 5-8 5-8 5-10 000 000 000 000 000 000 000 000 000	5-5 5-6 5-6 5-7 6004 6005 6005 6005 6005 6005 6005 6005		5-2			002	7	7	* 1	Î	`					3
5-6 5-5 5-6 5-7 6004 6004 6005	5-6 5-6 5-6 5-7 6004 6004 6005 6005 6005 6005 6005 6000 6005 6000	10,0	5-3			0.03	>	-			-3				1000	\dashv
5-5- 5-6- 5-7 900 900 -7 900 8-7 900 8-10 8-10 8-10 8-10 8-10 8-10 900 900 900 900 900 900 900	5-5 5-6 5-7 6004 6004 6005 6005 6005 6005 6005 6005	1015	17-5			600	Z									
5-6 5-7 6004 6005 7-8 -9 -9 5-10 8-10 Received by: Via: Date Time Remarks: 72 1439 Keceived by: Via: Date Time Remarks: 72 1439	5-6 5-7 600 600 600 600 600 600 600 600 600 60	1020 5	5-5			000	7	7	=				8			
5-7 5-8 5-8 6000 6000 7-8 -7 6000 6010 6010 6010 6010 6010 6010 601	5-7 5-8 5-8 5-10 5-10 8-10 Neceived by: Via: Date Time Remarks: 72 Long Standard Sta	2 2501	5-6			900	7	7	_				13.4		A Part of the second of the se	4
5-8 -9 -9 5-10 5-10 S-10 Meceived by: Via: Date Time Remarks: 72 x Long Received by: Via: Course Date Time A: 20	5-8 -9 000 5-10 5-11 Received by: Via: Course Time Remarks: 72 st. Long Alu (1/23 14/3) Received by: Via: Course Date Time 7:00	1030	5-7			100	2	7	-		2	1				
5-10 5-11 S-10 S-11 Received by: Via: Date Time Remarks: 72 m Lony S/23 1433 Received by: Via: Course Date Time	5-10 5-11 S-10 Received by: Via: Date Time Remarks: 72-11 Long Received by: Via: Cours Date Time Remarks: 72-11 Long	1035	5-8		1	008	7	$\frac{1}{2}$			1			1		
S-10	S-10	1040	5-9			000	1	2			-	-				
Received by: Via: Date Time Remarks: 12 m Long Received by: Via: Course Date Time Received by: Via: Course Date Time	Received by: Via: Date Time Remarks: 72 rd Long Received by: Via: Court Date Time	1045	5-10			010	7		\dashv			\downarrow				
Received by: Via: Date Time Remarks: 72 or Long Received by: Via: Caure Date Time 7:00	Received by: Via: Date Time Remarks: 72 rd Long Received by: Via: Cours Date Time 7 / 1/23 / 439	1050 5)1-5		1	001	1	\dashv				+				
Received by: Via: caure Date Time 7:00	Feceived by: Via: Caure Date Time 7:00	Time:	ned bv:	Received by:	V/a:	١ -	Rem	arks:	16	7	1					
Received by: Via: court Date Time	Received by: Via: Court Date Time 7:00	1439	1	1	R	9/5/23 143)		3				1.00	
	WANT OF THE PARTY	Time: Relinquist	ned by:	Received by:	Via: court	Ε									A A	

District I
1625 N. French Dr., Hobbs, NM 88240
Phone: (575) 393-6161 Fax: (575) 393-0720 District II

811 S. First St., Artesia, NM 88210 Phone:(575) 748-1283 Fax:(575) 748-9720 District III

1000 Rio Brazos Rd., Aztec, NM 87410 Phone:(505) 334-6178 Fax:(505) 334-6170

1220 S. St Francis Dr., Santa Fe, NM 87505 Phone:(505) 476-3470 Fax:(505) 476-3462

State of New Mexico Energy, Minerals and Natural Resources Oil Conservation Division 1220 S. St Francis Dr. **Santa Fe, NM 87505**

CONDITIONS

Action 290240

CONDITIONS

Operator:	OGRID:
Enterprise Field Services, LLC	241602
PO Box 4324	Action Number:
Houston, TX 77210	290240
	Action Type:
	[C-141] Release Corrective Action (C-141)

CONDITIONS

Created By	Condition	Condition Date
amaxwe	I None	12/1/2023