





talonlpe.com • 866.742.0742



Closure Report

Malaga SWD #004 Eddy County, New Mexico API ID # 30-015-44514 Incident # NAPP2319477477

Prepared For:

Matador Resources 5347 N. 26th Street 2nd Floor. Artesia, NM 88210

Prepared By:

Talon/LPE 408 W. Texas Avenue Artesia, New Mexico 88210

August 30, 2023



NMOCD

506 W. Texas Ave Artesia, NM 88210

Subject:

Closure Report

Malaga SWD #004

Eddy County, New Mexico

API # 30-015-44514

Incident # NAPP2319477477

To Whom It May Concern,

Matador Resources contracted Talon/LPE (Talon) to perform soil assessment and remediation services at the above referenced location. The incident description, soil sampling results, and the closure request are presented herein.

Site Information

The Malaga SWD #004 is located approximately 1 mile northeast of Malaga, New Mexico. The legal location for this release is Unit Letter E, Section 11, Township 24 South and Range 28 East in Eddy County, New Mexico. More specifically the latitude and longitude for the release are 32.23456 and -104.065378. A Site Location Map is presented in Appendix I.

According to the soil survey provided by the United States Department of Agriculture National Resources Conservation Services, the soil in this area is comprised of Reeves loam, 0 to 1 percent slopes. The referenced soil data is presented in Appendix II. Per the New Mexico Bureau of Geology and Mineral Resources, the local geology consists of Eolian and Piedmont deposits, Holocene to middle Pleistocene in age.

Groundwater and Site Characterization

Based on the New Mexico Office of the State Engineer Database, the nearest reported groundwater depth is 20 feet below ground surface (bgs) but is located greater than 0.5 miles from the subject site. The FEMA Flood Service Center does not locate the site in a 100-year flood plain. Further research of the Bureau of Land Management Karst data indicates that this site is situated within a low potential Karst area. See Appendix II for the site characterization data.

⊕ www.talonlpe.com

866.742.0742

Approximate Dept	th to Groundwater	20 feet bgs
∐Yes⊠No	Within 300 feet of any continuously flowing war any other significant watercourse	tercourse or
∐Yes⊠No	Within 200 feet of any lakebed, sinkhole or a p	laya lake
∐Yes ⊠No	Within 300 feet from an occupied permanent reschool, hospital, institution or church	esidence,
∐Yes ⊠No	Within 500 feet of a spring or a private, domes well used by less than five households for dom watering purposes	
∐Yes ⊠No	Within 1000 feet of any freshwater well or sprir	ng
∐Yes ⊠No	Within incorporated municipal boundaries or w municipal freshwater well field covered under a ordinance adopted pursuant to Section 3-2703	a municipal
□Yes ⊠No	Within 300 feet of a wetland	
□Yes ⊠No	Within the area overlying a subsurface mine	
□Yes ⊠No	Within an unstable area	
□Yes ⊠No	Within a 100-year floodplain	

With no depth to water source available that meets New Mexico Oil Conservation Division's (NMOCD) criteria within $\frac{1}{2}$ mile of the site, the responsible party must therefore adhere to the cleanup criteria for this site of groundwater less than 50 feet bgs, Table I, NMOCD Rule 19.15.29 NMAC.

Table I Closure Criteria for Soils Impacted by a Release									
Depth below horizontal extents of release to ground water less than 10,000 mg/l TDS	Constituent	Method	Limit						
≤ 50 feet	Total Chlorides	EPA 300.0 or SM4500 CI B	600 mg/kg						
	TPH (GRO+DRO+MRO)	EPA SW-846 Method 8015M	100 mg/kg						
	BTEX	EPA SW-846 Method 8021B or 8260B	50 mg/kg						
	Benzene	EPA SW-846 Method 8021B or 8260B	10 mg/kg						

Incident Description

On July 13, 2023, Matador personnel reported a produced water spill. The C-141 submitted to the NMOCD, incident number NAPP2319477477, stated a hole was noted in a fitting, resulting in the release of fifty-four barrels (bbls) of crude oil was released to the site and 0 bbls recovered. The site map is presented in Appendix I.

Site Assessment

On August 8th, 2023, Talon personnel mobilized to the site to conduct an initial site assessment. The impacted area was photographed, sampled utilizing a hand auger, and mapped. All soil samples were properly packaged, preserved, and transported to Cardinal laboratories with the chain of custody for analysis of Total Chlorides (Method SM4500Cl-B), TPH (EPA Method 8015M), and volatile Organics (BTEX, EPA Method 8021B). Sample locations are shown on the attached Figure 1 (Appendix I) and the results of our sampling event are presented on the following data table.

Table 1Initial Site Assessment

	Malaga SWD #004									
Sample ID	Sample Date	Depth (BGS)	Benzene mg/kg	BTEX mg/kg	GRO mg/kg	DRO mg/kg	MRO mg/kg	Total TPH mg/kg	Chlorides mg/kg	
NMOCD Table 1 Closure Criteria 19.15.29 NMAC		10 mg/kg	50 mg/kg		+ GRO + ned = 100		100 mg/kg	600 mg/kg		
	8/8/23	1'	ND	ND	ND	ND	ND	0	256	
S-1	8/8/23	2'	ND	ND	ND	ND	ND	0	688	
3-1	8/8/23	3'	ND	ND	ND	ND	ND	0	400	
	8/8/23	4'	ND	ND	ND	ND	ND	0	256	
S-2	8/8/23	1'	ND	ND	ND	ND	ND	0	528	
S-3	8/8/23	1'	ND	ND	ND	ND	ND	0	208	
S-4	8/8/23	1'	ND	ND	ND	ND	ND	0	112	
S-5	8/8/23	1'	ND	ND	ND	ND	ND	0	176	
S-6	8/8/23	1'	ND	ND	ND	ND	ND	0	256	
S-7	8/8/23	1'	ND	ND	ND	ND	ND	0	5120	
3-7	8/8/23	2'	ND	ND	ND	ND	ND	0	8260	
	8/8/23	1'	ND	ND	ND	ND	ND	0	10400	
S-8	8/8/23	2'	ND	ND	ND	ND	ND	0	3920	
	8/8/23	2.5R	ND	ND	ND	ND	ND	0	288	

NOTES:

mg/kg

TPH

BGS Below ground

surface

Milligrams per

kilogram

Total Petroleum

Hydrocarbons

GRO Gasoline range organics

DRO Diesel range organics

MRO Motor oil range organics

S Sample

R Refusal

ND Analyte Not

Detected

Highlighted cells indicate exceedance of NMOCD Table 1 Closure Criteria

Remediation Activities

On August 31, 2023, Talon personnel returned to location to remove impacted soils. Backhoe was used to excavate 6 feet bgs. of contaminated soils and confimation samples were collected. The samples were transported with the chain of custody to Envirotech Laboratories, for analysis of Total Chlorides (EPA 300.0/9056A), Total Petroleum Hydrocarbons (TPH, EPA Method 8015D) and Volatile Organics (BTEX, EPA Method 8021B).

The soil sample results from the laboratory analytical are summarized in the data table below. Sample locations are illustrated on Figure 2 in Appendix I and complete laboratory analytical reports are presented in Appendix V.

Table 2Composite Sampling

	Malaga SWD #004									
Sample ID	Sample Date	Depth (BGS)	Benzene mg/kg	BTEX mg/kg	GRO mg/kg	DRO mg/kg	MRO mg/kg	Total TPH mg/kg	Chlorides mg/kg	
NMOCD Table 1 Closure Criteria 19.15.29 NMAC		10 mg/kg	50 mg/kg		+ GRO + ned = 100		100 mg/kg	600 mg/kg		
C-1	8/31/23	6'	ND	ND	ND	ND	ND	0	325	
C-2	8/31/23	6'	ND	ND	ND	ND	ND	0	389	
C-3	8/31/23	6'	ND	ND	ND	ND	ND	0	267	
C-4	8/31/23	6'	ND	ND	ND	ND	ND	0	219	
C-5	8/31/23	6'	ND	ND	ND	ND	ND	0	364	
C-6	8/31/23	6'	ND	ND	ND	ND	ND	0	329	
SW-1	8/31/23	0-6'	ND	ND	ND	ND	ND	0	272	
SW-2	8/31/23	0-6'	ND	ND	ND	ND	ND	0	306	
SW-3	8/31/23	0-6'	ND	ND	ND	ND	ND	0	323	
SW-4	8/31/23	0-6'	ND	ND	ND	ND	ND	0	281	
SW-5	8/31/23	0-6'	ND	ND	ND	ND	ND	0	280	

NOTES:

C

BGS Below ground

surface

mg/kg Milligrams per

kilogram

TPH Total Petroleum

Hydrocarbons

GRO Gasoline range organics

DRO Diesel range organics

MRO Motor oil range organics

Confirmation

Sample

SW Sidewall Sample

ND Analyte Not

Detected

Highlighted cells indicate exceedance of NMOCD Table 1 Closure Criteria

Remedial Action Summary

- The impacted areas in pasture were excavated to depth of 6 feet bgs.
 Talon field titrated soil samples for total chlorides to guide the vertical and horizontal extents of the excavation process.
- Pursuant to NMOCD guidance, confirmation soil samples were collected at 200 square foot intervals and analyzed for TPH, BTEX and Total Chlorides to insure all areas had reached NMOCD closure criteria.
- The excavated areas were backfilled with new like material (topsoil), machine compacted, and contoured to match the surrounding location.
- Copies of the Final C-141s are presented in Appendix III.
- Photographic documentation is provided in Appendix IV.

Closure

On behalf of Matador Resources, we respectfully request that no further actions be required and that closure of this incident be granted.

Respectfully submitted,

Talon/LPE

Chad Hensley

Project Manager

Chad Horob

Attachments:

Appendix I Site Maps

Appendix II Groundwater Data, Soil Survey, FEMA Flood Map

Appendix III C-141 Form

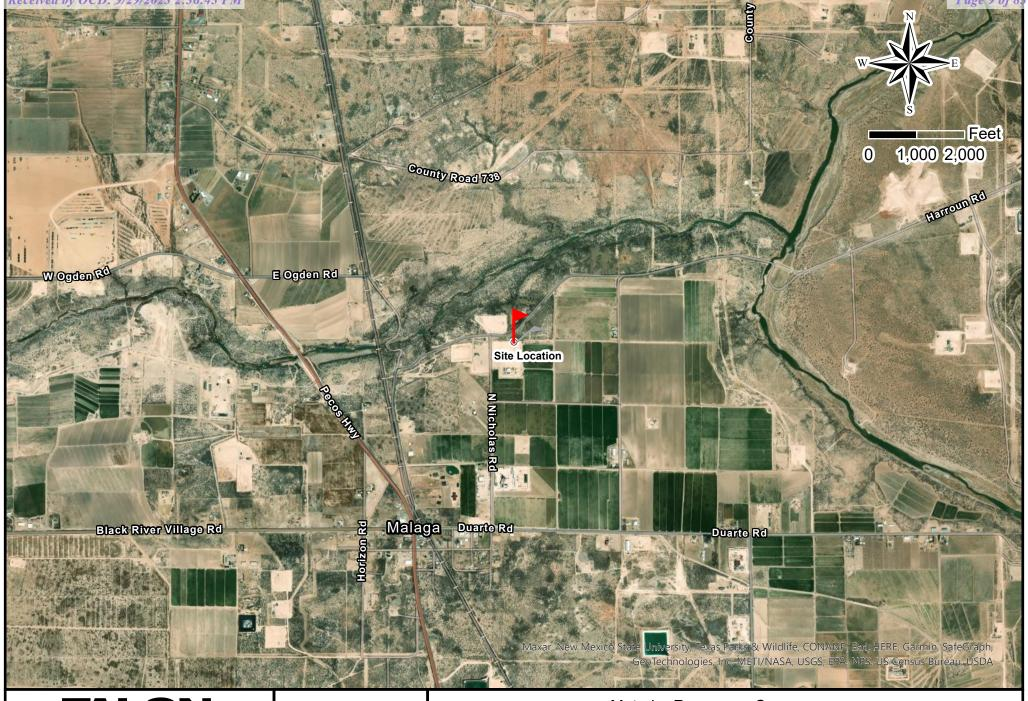
Appendix IV Photographic Documentation

Appendix V Laboratory Report



Appendix I

Site Maps





Drafted: 9/25/2023 1 in = 2,000 ft Drafted By: IJR Matador Resources Company Malaga SWD #04 Eddy County, NM Site Location Map



TALON
LPE

Released to Imaging: 2/15/2024 2:31:04 PM

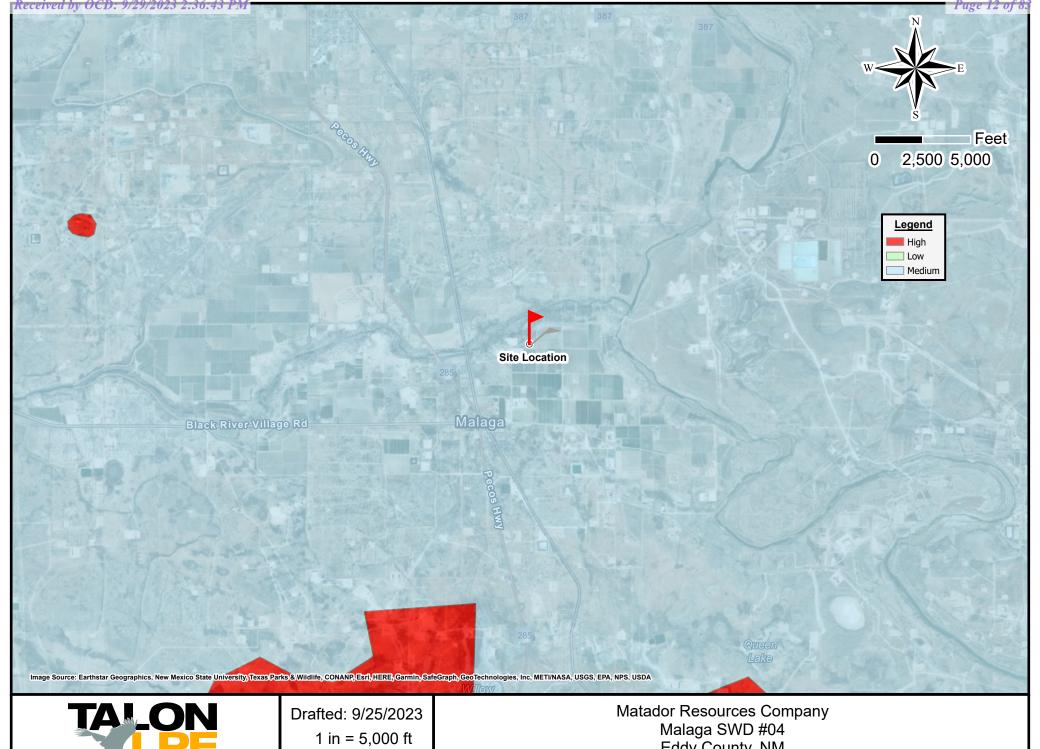
Drafted: 9/25/2023 1 in = 50 ft Drafted By: IJR Matador Resources Company Malaga SWD #04 Eddy County, NM Figure 1 - Assessment Map



TALON
LPE

Released to Imaging: 2/15/2024 2:31:04 PM

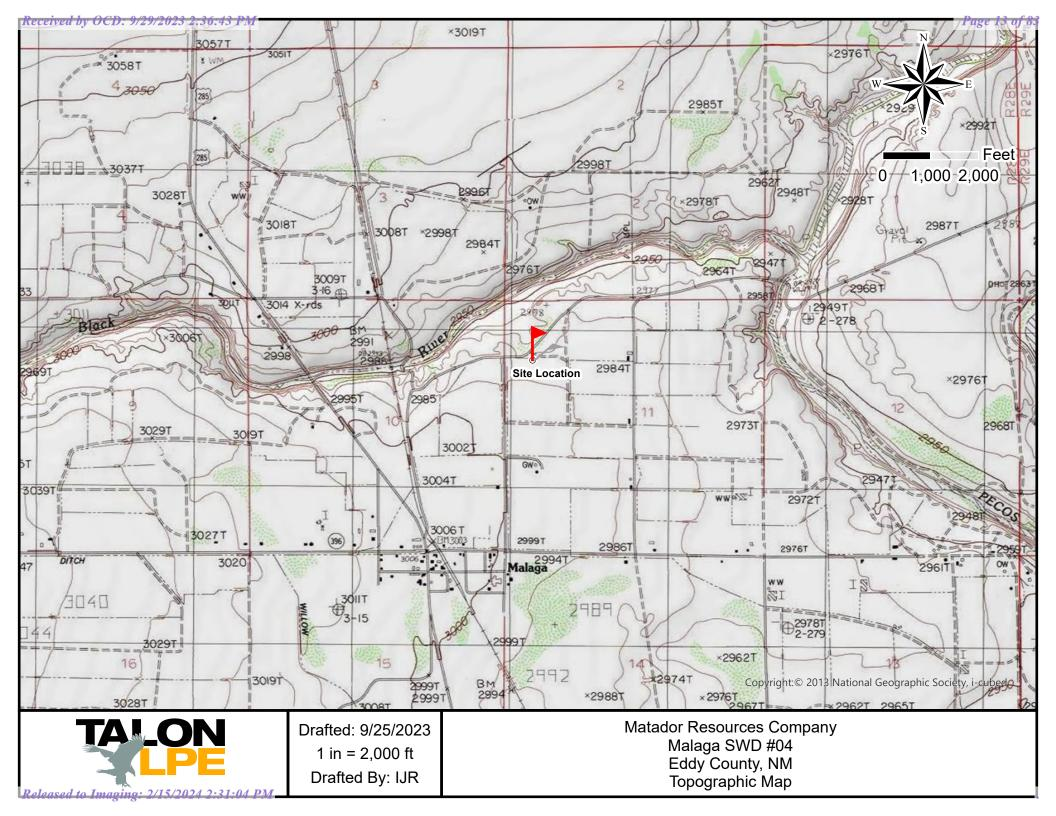
Drafted: 9/25/2023 1 in = 50 ft Drafted By: IJR Matador Resources Company Malaga SWD #04 Eddy County, NM Figure 2 - Excavation Map



Released to Imaging: 2/15/2024 2:31:04 PM

Drafted By: IJR

Eddy County, NM Karst Map





Appendix II

Groundwater Data
Soil Survey
FEMA Flood Map



New Mexico Office of the State Engineer

Water Column/Average Depth to Water

(A CLW#### in the POD suffix indicates the POD has been replaced & no longer serves a water right file.) (R=POD has been replaced, O=orphaned, C=the file is

closed)

(quarters are 1=NW 2=NE 3=SW 4=SE)

(quarters are smallest to largest) (NAD83 UTM in meters)

(In feet)

	Ź	POD Sub-		Q	Q	Q									Water
POD Number	Code	basin	County	64	16	4	Sec	Tws	Rng	X	\mathbf{Y}	DistanceDe	pthWellDe		
<u>C 01082</u>		CUB	ED	3	3	2	11	24S	28E	588832	3566693*	785	120		
<u>C 01442</u>		C	ED		1	2	10	24S	28E	587298	3567199*	848	100		
<u>C 01237</u>		C	ED	1	1	2	10	24S	28E	587197	3567298*	984	123		
C 02524 POD2		C	ED	2	2	2	15	24S	28E	587814	3565690*	1154	90	11	79
<u>C 00890</u>		CUB	ED	3	3	4	10	24S	28E	587211	3565897*	1250	50		
<u>C 00511</u>		C	ED		2	3	02	24S	28E	588518	3568001*	1269	268	140	128
<u>C 00346</u>		C	ED		2	2	15	24S	28E	587715	3565591*	1274	90	32	58
<u>C 00488</u>		C	ED	2	1	2	15	24S	28E	587412	3565688*	1301	64	8	56
C 04337 POD1		CUB	ED	4	1	4	03	24S	28E	587317	3567907	1316	60		
C 04382 POD1		CUB	ED	2	1	2	15	24S	28E	587401	3565647	1341	48	35	13
C 04383 POD1		CUB	ED	4	1	2	15	24S	28E	587389	3565499	1478	34	19	15
<u>C 00574</u>		CUB	ED	2	4	4	11	24S	28E	589452	3566081*	1578	200	20	180
<u>C 00570</u>		CUB	ED		1	1	10	24S	28E	586490	3567195*	1610	100	28	72
<u>C 00764</u>		CUB	ED	3	1	3	10	24S	28E	586399	3566292*	1738	118	25	93
C 03862 POD2		CUB	ED	3	3	3	01	24S	28E	589665	3567507	1749	30	10	20
C 03862 POD1		CUB	ED	3	3	3	01	24S	28E	589672	3567505	1756	17	10	7
<u>C 00962</u>		C	ED		3	3	10	24S	28E	586505	3565992*	1757	63	9	54
C 03862 POD3		CUB	ED	3	3	3	01	24S	28E	589685	3567500	1765	60	10	50

C 03862 POD4	CUB	ED	3 3 3 01	24S 28E	589705	3567490	1780	30	10	20
C 03862 POD5	CUB	ED	4 3 3 01	24S 28E	589785	3567458	1843	17	10	7
<u>C 03132</u>	C	ED	1 2 4 15	24S 28E	587616	3564877*	1990	90	19	71

Average Depth to Water: 24 feet

Minimum Depth: 8 feet

Maximum Depth: 140 feet

Record Count: 21

UTMNAD83 Radius Search (in meters):

Easting (X): 588056.26 **Northing (Y):** 3566818.48 **Radius:** 2000

*UTM location was derived from PLSS - see Help

The data is furnished by the NMOSE/ISC and is accepted by the recipient with the expressed understanding that the OSE/ISC make no warranties, expressed or implied, concerning the accuracy, completeness, reliability, usability, or suitability for any particular purpose of the data.

9/18/23 3:50 PM

WATER COLUMN/ AVERAGE DEPTH TO WATER



NRCS

Natural Resources Conservation Service A product of the National Cooperative Soil Survey, a joint effort of the United States Department of Agriculture and other Federal agencies, State agencies including the Agricultural Experiment Stations, and local participants

Custom Soil Resource Report for Eddy Area, New Mexico





MAP LEGEND

å

Ŷ

Δ

Water Features

Transportation

00

Background

Spoil Area

Stony Spot

Wet Spot

Other

Rails

US Routes

Major Roads

Local Roads

Very Stony Spot

Special Line Features

Streams and Canals

Interstate Highways

Aerial Photography

Area of Interest (AOI)

Area of Interest (AOI)

Soils

Soil Map Unit Polygons

-

Soil Map Unit Lines

Soil Map Unit Points

Special Point Features

(9)

Blowout

 \boxtimes

Borrow Pit

Ж

Clay Spot

 \Diamond

Closed Depression

 \times

Gravel Pit

00

Gravelly Spot

0

Landfill Lava Flow

٨

Marsh or swamp

尕

Mine or Quarry

0

Miscellaneous Water
Perennial Water

0

Rock Outcrop

+

Saline Spot

...

Sandy Spot

Slide or Slip

0

Severely Eroded Spot

Λ

Sinkhole

Ø

Sodic Spot

MAP INFORMATION

The soil surveys that comprise your AOI were mapped at 1:20.000.

Warning: Soil Map may not be valid at this scale.

Enlargement of maps beyond the scale of mapping can cause misunderstanding of the detail of mapping and accuracy of soil line placement. The maps do not show the small areas of contrasting soils that could have been shown at a more detailed scale.

Please rely on the bar scale on each map sheet for map measurements.

Source of Map: Natural Resources Conservation Service Web Soil Survey URL:

Coordinate System: Web Mercator (EPSG:3857)

Maps from the Web Soil Survey are based on the Web Mercator projection, which preserves direction and shape but distorts distance and area. A projection that preserves area, such as the Albers equal-area conic projection, should be used if more accurate calculations of distance or area are required.

This product is generated from the USDA-NRCS certified data as of the version date(s) listed below.

Soil Survey Area: Eddy Area, New Mexico Survey Area Data: Version 18, Sep 8, 2022

Soil map units are labeled (as space allows) for map scales 1:50,000 or larger.

Date(s) aerial images were photographed: Nov 12, 2022—Dec 2, 2022

The orthophoto or other base map on which the soil lines were compiled and digitized probably differs from the background imagery displayed on these maps. As a result, some minor shifting of map unit boundaries may be evident.

Map Unit Legend

Map Unit Symbol	Map Unit Name	Acres in AOI	Percent of AOI
At	Atoka loam, 1 to 3 percent slopes	9.4	11.4%
Kr	Karro loam, 0 to 1 percent slopes	46.6	56.6%
Ku	Karro loam, 1 to 3 percent slopes	7.7	9.3%
Pe	Pima silt loam, 0 to 1 percent slopes	2.5	3.1%
Rd	Reagan loam, 1 to 3 percent slopes	0.1	0.1%
Rn	Reeves loam, 1 to 3 percent slopes	1.0	1.2%
Rt	Reeves loam, shallow, 0 to 1 percent slopes	15.1	18.3%
Totals for Area of Interest		82.3	100.0%

Map Unit Descriptions

The map units delineated on the detailed soil maps in a soil survey represent the soils or miscellaneous areas in the survey area. The map unit descriptions, along with the maps, can be used to determine the composition and properties of a unit.

A map unit delineation on a soil map represents an area dominated by one or more major kinds of soil or miscellaneous areas. A map unit is identified and named according to the taxonomic classification of the dominant soils. Within a taxonomic class there are precisely defined limits for the properties of the soils. On the landscape, however, the soils are natural phenomena, and they have the characteristic variability of all natural phenomena. Thus, the range of some observed properties may extend beyond the limits defined for a taxonomic class. Areas of soils of a single taxonomic class rarely, if ever, can be mapped without including areas of other taxonomic classes. Consequently, every map unit is made up of the soils or miscellaneous areas for which it is named and some minor components that belong to taxonomic classes other than those of the major soils.

Most minor soils have properties similar to those of the dominant soil or soils in the map unit, and thus they do not affect use and management. These are called noncontrasting, or similar, components. They may or may not be mentioned in a particular map unit description. Other minor components, however, have properties and behavioral characteristics divergent enough to affect use or to require different management. These are called contrasting, or dissimilar, components. They generally are in small areas and could not be mapped separately because of the scale used. Some small areas of strongly contrasting soils or miscellaneous areas are identified by a special symbol on the maps. If included in the database for a given area, the contrasting minor components are identified in the map unit

descriptions along with some characteristics of each. A few areas of minor components may not have been observed, and consequently they are not mentioned in the descriptions, especially where the pattern was so complex that it was impractical to make enough observations to identify all the soils and miscellaneous areas on the landscape.

The presence of minor components in a map unit in no way diminishes the usefulness or accuracy of the data. The objective of mapping is not to delineate pure taxonomic classes but rather to separate the landscape into landforms or landform segments that have similar use and management requirements. The delineation of such segments on the map provides sufficient information for the development of resource plans. If intensive use of small areas is planned, however, onsite investigation is needed to define and locate the soils and miscellaneous areas.

An identifying symbol precedes the map unit name in the map unit descriptions. Each description includes general facts about the unit and gives important soil properties and qualities.

Soils that have profiles that are almost alike make up a *soil series*. Except for differences in texture of the surface layer, all the soils of a series have major horizons that are similar in composition, thickness, and arrangement.

Soils of one series can differ in texture of the surface layer, slope, stoniness, salinity, degree of erosion, and other characteristics that affect their use. On the basis of such differences, a soil series is divided into *soil phases*. Most of the areas shown on the detailed soil maps are phases of soil series. The name of a soil phase commonly indicates a feature that affects use or management. For example, Alpha silt loam, 0 to 2 percent slopes, is a phase of the Alpha series.

Some map units are made up of two or more major soils or miscellaneous areas. These map units are complexes, associations, or undifferentiated groups.

A *complex* consists of two or more soils or miscellaneous areas in such an intricate pattern or in such small areas that they cannot be shown separately on the maps. The pattern and proportion of the soils or miscellaneous areas are somewhat similar in all areas. Alpha-Beta complex, 0 to 6 percent slopes, is an example.

An *association* is made up of two or more geographically associated soils or miscellaneous areas that are shown as one unit on the maps. Because of present or anticipated uses of the map units in the survey area, it was not considered practical or necessary to map the soils or miscellaneous areas separately. The pattern and relative proportion of the soils or miscellaneous areas are somewhat similar. Alpha-Beta association, 0 to 2 percent slopes, is an example.

An *undifferentiated group* is made up of two or more soils or miscellaneous areas that could be mapped individually but are mapped as one unit because similar interpretations can be made for use and management. The pattern and proportion of the soils or miscellaneous areas in a mapped area are not uniform. An area can be made up of only one of the major soils or miscellaneous areas, or it can be made up of all of them. Alpha and Beta soils, 0 to 2 percent slopes, is an example.

Some surveys include *miscellaneous areas*. Such areas have little or no soil material and support little or no vegetation. Rock outcrop is an example.

Eddy Area, New Mexico

At—Atoka loam, 1 to 3 percent slopes

Map Unit Setting

National map unit symbol: 1w41 Elevation: 1,100 to 4,300 feet

Mean annual precipitation: 7 to 14 inches

Mean annual air temperature: 60 to 70 degrees F

Frost-free period: 200 to 240 days

Farmland classification: Farmland of statewide importance

Map Unit Composition

Atoka and similar soils: 98 percent Minor components: 2 percent

Estimates are based on observations, descriptions, and transects of the mapunit.

Description of Atoka

Setting

Landform: Plains

Landform position (three-dimensional): Riser

Down-slope shape: Convex Across-slope shape: Linear Parent material: Mixed alluvium

Typical profile

H1 - 0 to 8 inches: loam
H2 - 8 to 33 inches: loam
H3 - 33 to 37 inches: indurated

Properties and qualities

Slope: 1 to 3 percent

Depth to restrictive feature: 20 to 40 inches to petrocalcic

Drainage class: Well drained

Runoff class: High

Capacity of the most limiting layer to transmit water (Ksat): Very low to moderately

low (0.00 to 0.06 in/hr)

Depth to water table: More than 80 inches

Frequency of flooding: None Frequency of ponding: None

Calcium carbonate, maximum content: 15 percent

Maximum salinity: Very slightly saline to slightly saline (2.0 to 4.0 mmhos/cm)

Sodium adsorption ratio, maximum: 1.0

Available water supply, 0 to 60 inches: Moderate (about 6.4 inches)

Interpretive groups

Land capability classification (irrigated): 3e Land capability classification (nonirrigated): 7e

Hydrologic Soil Group: C

Ecological site: R070BC007NM - Loamy

Hydric soil rating: No

Minor Components

Atoka

Percent of map unit: 1 percent

Ecological site: R070BC007NM - Loamy

Hydric soil rating: No

Upton

Percent of map unit: 1 percent

Ecological site: R070BC025NM - Shallow

Hydric soil rating: No

Kr-Karro loam, 0 to 1 percent slopes

Map Unit Setting

National map unit symbol: 1w4v Elevation: 2,500 to 5,300 feet

Mean annual precipitation: 10 to 15 inches Mean annual air temperature: 57 to 64 degrees F

Frost-free period: 200 to 230 days

Farmland classification: Farmland of statewide importance

Map Unit Composition

Karro and similar soils: 99 percent Minor components: 1 percent

Estimates are based on observations, descriptions, and transects of the mapunit.

Description of Karro

Setting

Landform: Plains, alluvial fans

Landform position (three-dimensional): Riser, talf, rise

Down-slope shape: Convex, linear Across-slope shape: Linear Parent material: Mixed alluvium

Typical profile

H1 - 0 to 10 inches: loam H2 - 10 to 90 inches: clay loam

Properties and qualities

Slope: 0 to 1 percent

Depth to restrictive feature: More than 80 inches

Drainage class: Well drained Runoff class: Medium

Capacity of the most limiting layer to transmit water (Ksat): Moderately high (0.20

to 0.60 in/hr)

Depth to water table: More than 80 inches

Frequency of flooding: None Frequency of ponding: None

Calcium carbonate, maximum content: 60 percent

Maximum salinity: Nonsaline to slightly saline (0.0 to 4.0 mmhos/cm)

Sodium adsorption ratio, maximum: 1.0

Available water supply, 0 to 60 inches: High (about 10.5 inches)

Interpretive groups

Land capability classification (irrigated): 2s Land capability classification (nonirrigated): 6s

Hydrologic Soil Group: C

Ecological site: R070BC030NM - Limy

Hydric soil rating: No

Minor Components

Reeves

Percent of map unit: 1 percent

Ecological site: R070BC007NM - Loamy

Hydric soil rating: No

Ku—Karro loam, 1 to 3 percent slopes

Map Unit Setting

National map unit symbol: 1w4w Elevation: 2,500 to 5,300 feet

Mean annual precipitation: 10 to 15 inches
Mean annual air temperature: 57 to 70 degrees F

Frost-free period: 120 to 230 days

Farmland classification: Farmland of statewide importance

Map Unit Composition

Karro and similar soils: 98 percent Minor components: 2 percent

Estimates are based on observations, descriptions, and transects of the mapunit.

Description of Karro

Setting

Landform: Plains, alluvial fans

Landform position (three-dimensional): Riser, talf, rise

Down-slope shape: Convex, linear Across-slope shape: Linear Parent material: Mixed alluvium

Typical profile

H1 - 0 to 10 inches: loam H2 - 10 to 90 inches: loam

Properties and qualities

Slope: 1 to 3 percent

Depth to restrictive feature: More than 80 inches

Drainage class: Well drained

Runoff class: Medium

Capacity of the most limiting layer to transmit water (Ksat): Moderately high (0.20

to 0.60 in/hr)

Depth to water table: More than 80 inches

Frequency of flooding: None Frequency of ponding: None

Calcium carbonate, maximum content: 60 percent

Maximum salinity: Nonsaline to slightly saline (0.0 to 4.0 mmhos/cm)

Sodium adsorption ratio, maximum: 1.0

Available water supply, 0 to 60 inches: High (about 10.5 inches)

Interpretive groups

Land capability classification (irrigated): 2s Land capability classification (nonirrigated): 6s

Hydrologic Soil Group: C

Ecological site: R070BC030NM - Limy

Hydric soil rating: No

Minor Components

Karro

Percent of map unit: 1 percent

Ecological site: R070BC030NM - Limy

Hydric soil rating: No

Reeves

Percent of map unit: 1 percent

Ecological site: R070BC007NM - Loamy

Hydric soil rating: No

Pe—Pima silt loam, 0 to 1 percent slopes

Map Unit Setting

National map unit symbol: 1w58 Elevation: 600 to 4.200 feet

Mean annual precipitation: 8 to 25 inches

Mean annual air temperature: 60 to 70 degrees F

Frost-free period: 195 to 290 days

Farmland classification: Prime farmland if irrigated

Map Unit Composition

Pima and similar soils: 98 percent Minor components: 2 percent

Estimates are based on observations, descriptions, and transects of the mapunit.

Description of Pima

Setting

Landform: Flood plains, alluvial flats, alluvial fans Landform position (three-dimensional): Talf, rise

Down-slope shape: Convex, linear

Across-slope shape: Linear, convex

Parent material: Alluvium

Typical profile

H1 - 0 to 3 inches: silt loam H2 - 3 to 60 inches: silty clay loam

Properties and qualities

Slope: 0 to 1 percent

Depth to restrictive feature: More than 80 inches

Drainage class: Well drained Runoff class: Medium

Capacity of the most limiting layer to transmit water (Ksat): Moderately high (0.20

to 0.60 in/hr)

Depth to water table: More than 80 inches

Frequency of flooding: RareNone Frequency of ponding: None

Calcium carbonate, maximum content: 15 percent

Maximum salinity: Nonsaline to slightly saline (0.0 to 4.0 mmhos/cm)

Sodium adsorption ratio, maximum: 1.0

Available water supply, 0 to 60 inches: High (about 11.9 inches)

Interpretive groups

Land capability classification (irrigated): 1 Land capability classification (nonirrigated): 7c

Hydrologic Soil Group: C

Ecological site: R070BC017NM - Bottomland

Hydric soil rating: No

Minor Components

Reagan

Percent of map unit: 1 percent Ecological site: R070BC007NM - Loamy

Hydric soil rating: No

Dev

Percent of map unit: 1 percent

Ecological site: R070BC017NM - Bottomland

Hydric soil rating: No

Rd—Reagan loam, 1 to 3 percent slopes

Map Unit Setting

National map unit symbol: 1w5m Elevation: 1,100 to 4,400 feet

Mean annual precipitation: 7 to 15 inches

Mean annual air temperature: 60 to 70 degrees F

Frost-free period: 200 to 240 days

Farmland classification: Prime farmland if irrigated

Map Unit Composition

Reagan and similar soils: 98 percent Minor components: 2 percent

Estimates are based on observations, descriptions, and transects of the mapunit.

Description of Reagan

Setting

Landform: Fan remnants, alluvial fans Landform position (three-dimensional): Rise

Down-slope shape: Convex, linear Across-slope shape: Linear

Parent material: Alluvium and/or eolian deposits

Typical profile

H1 - 0 to 8 inches: loam H2 - 8 to 82 inches: loam

Properties and qualities

Slope: 1 to 3 percent

Depth to restrictive feature: More than 80 inches

Drainage class: Well drained

Runoff class: Low

Capacity of the most limiting layer to transmit water (Ksat): Moderately high to high

(0.60 to 2.00 in/hr)

Depth to water table: More than 80 inches

Frequency of flooding: None Frequency of ponding: None

Calcium carbonate, maximum content: 40 percent

Maximum salinity: Very slightly saline to moderately saline (2.0 to 8.0 mmhos/cm)

Sodium adsorption ratio, maximum: 1.0

Available water supply, 0 to 60 inches: Moderate (about 8.2 inches)

Interpretive groups

Land capability classification (irrigated): 2e Land capability classification (nonirrigated): 6e

Hydrologic Soil Group: B

Ecological site: R070BC007NM - Loamy

Hydric soil rating: No

Minor Components

Upton

Percent of map unit: 1 percent

Ecological site: R070BC025NM - Shallow

Hydric soil rating: No

Reagan

Percent of map unit: 1 percent

Ecological site: R070BC007NM - Loamy

Hydric soil rating: No

Rn—Reeves loam, 1 to 3 percent slopes

Map Unit Setting

National map unit symbol: 1w5q Elevation: 1,250 to 4,800 feet

Mean annual precipitation: 10 to 25 inches Mean annual air temperature: 57 to 70 degrees F

Frost-free period: 120 to 225 days

Farmland classification: Farmland of statewide importance

Map Unit Composition

Reeves and similar soils: 98 percent Minor components: 2 percent

Estimates are based on observations, descriptions, and transects of the mapunit.

Description of Reeves

Setting

Landform: Ridges, plains, hills

Landform position (two-dimensional): Shoulder, backslope, footslope, toeslope Landform position (three-dimensional): Side slope, head slope, nose slope, crest

Down-slope shape: Convex Across-slope shape: Linear

Parent material: Residuum weathered from gypsum

Typical profile

Ap - 0 to 8 inches: loam H2 - 8 to 32 inches: clay loam

H3 - 32 to 60 inches: gypsiferous material

Properties and qualities

Slope: 1 to 3 percent

Depth to restrictive feature: More than 80 inches

Drainage class: Well drained

Runoff class: High

Capacity of the most limiting layer to transmit water (Ksat): Very low to moderately

low (0.00 to 0.06 in/hr)

Depth to water table: More than 80 inches

Frequency of flooding: None Frequency of ponding: None

Calcium carbonate, maximum content: 25 percent

Gypsum, maximum content: 80 percent

Maximum salinity: Very slightly saline to moderately saline (2.0 to 8.0 mmhos/cm)

Sodium adsorption ratio, maximum: 4.0

Available water supply, 0 to 60 inches: Low (about 4.3 inches)

Interpretive groups

Land capability classification (irrigated): 3e Land capability classification (nonirrigated): 7e

Hydrologic Soil Group: B

Ecological site: R070BC007NM - Loamy

Hydric soil rating: No

Minor Components

Karro

Percent of map unit: 1 percent

Ecological site: R070BC030NM - Limy

Hydric soil rating: No

Cottonwood

Percent of map unit: 1 percent

Ecological site: R070BB006NM - Gyp Upland

Hydric soil rating: No

Rt—Reeves loam, shallow, 0 to 1 percent slopes

Map Unit Setting

National map unit symbol: 1w5s Elevation: 1,250 to 4,500 feet

Mean annual precipitation: 10 to 25 inches Mean annual air temperature: 57 to 66 degrees F

Frost-free period: 200 to 225 days

Farmland classification: Farmland of statewide importance

Map Unit Composition

Reeves and similar soils: 95 percent Minor components: 5 percent

Estimates are based on observations, descriptions, and transects of the mapunit.

Description of Reeves

Setting

Landform: Ridges, plains, hills

Landform position (two-dimensional): Shoulder, backslope, footslope, toeslope Landform position (three-dimensional): Side slope, head slope, nose slope, crest

Down-slope shape: Convex Across-slope shape: Linear

Parent material: Residuum weathered from gypsum

Typical profile

Ap - 0 to 18 inches: loam

H2 - 18 to 60 inches: gypsiferous material

Properties and qualities

Slope: 0 to 1 percent

Depth to restrictive feature: More than 80 inches

Drainage class: Well drained Runoff class: Very high

Capacity of the most limiting layer to transmit water (Ksat): Very low to moderately

low (0.00 to 0.06 in/hr)

Depth to water table: More than 80 inches

Frequency of flooding: None Frequency of ponding: None

Calcium carbonate, maximum content: 25 percent

Gypsum, maximum content: 80 percent

Maximum salinity: Very slightly saline to moderately saline (2.0 to 8.0 mmhos/cm)

Sodium adsorption ratio, maximum: 4.0

Available water supply, 0 to 60 inches: Very low (about 2.7 inches)

Interpretive groups

Land capability classification (irrigated): 3s Land capability classification (nonirrigated): 7s

Hydrologic Soil Group: B

Ecological site: R070BC007NM - Loamy

Hydric soil rating: No

Minor Components

Reeves

Percent of map unit: 2 percent

Ecological site: R070BC007NM - Loamy

Hydric soil rating: No

Cottonwood

Percent of map unit: 2 percent

Ecological site: R070BB006NM - Gyp Upland

Hydric soil rating: No

Reeves

Percent of map unit: 1 percent

Landform: Ridges, plains, hills, flood plains

Landform position (two-dimensional): Shoulder, backslope, footslope, toeslope Landform position (three-dimensional): Side slope, head slope, nose slope, crest,

talf

Down-slope shape: Convex

Across-slope shape: Linear, convex

Ecological site: R070BC036NM - Salt Flats

Hydric soil rating: Yes

250

500

1,000

1,500

2,000





Legend

SEE FIS REPORT FOR DETAILED LEGEND AND INDEX MAP FOR FIRM PANEL LAYOU

Without Base Flood Elevation (BFE) With BFE or Depth Zone AE, AO, AH, VE, A SPECIAL FLOOD **HAZARD AREAS Regulatory Floodway**

> 0.2% Annual Chance Flood Hazard, Amas of 1% annual chance flood with average depth less than one foot or with drain e areas of less than one square mile Zo **Future Conditions 1% Annual** Chance Flood Hazard Zone X Area with Reduced Flood Risk due to

OTHER AREAS OF FLOOD HAZARD

Area with Flood Risk due to Levee Zone

NO SCREEN Area of Minimal Flood Hazard Zone X Effective LOMRs

Levee. See Notes. Zone X

OTHER AREAS Area of Undetermined Flood Hazard Zone D - - - Channel, Culvert, or Storm Sewer

STRUCTURES | LILLI Levee, Dike, or Floodwall

20.2 Cross Sections with 1% Annual Chance Water Surface Elevation **Coastal Transect** ---- 513---- Base Flood Elevation Line (BFE) Limit of Study Jurisdiction Boundary

OTHER **FEATURES**

Coastal Transect Baseline Profile Baseline Hydrographic Feature

Digital Data Available

No Digital Data Available

MAP PANELS Unmapped

The pin displayed on the map is an approximate point selected by the user and does not represent an authoritative property location.

This map complies with FEMA's standards for the use of digital flood maps if it is not void as described below. The basemap shown complies with FEMA's basemap accuracy standards

The flood hazard information is derived directly from the authoritative NFHL web services provided by FEMA. This map was exported on 9/19/2023 at 12:55 PM and does not reflect changes or amendments subsequent to this date and time. The NFHL and effective information may change or become superseded by new data over time.

This map image is void if the one or more of the following map elements do not appear: basemap imagery, flood zone labels, legend, scale bar, map creation date, community identifiers, FIRM panel number, and FIRM effective date. Map images for unmapped and unmodernized areas cannot be used for regulatory purposes.



Appendix III

C-141 Forms

NMOCD Correspondence

District I
1625 N. French Dr., Hobbs, NM 88240
District II
811 S. First St., Artesia, NM 88210
District III
1000 Rio Brazos Road, Aztec, NM 87410
District IV
1220 S. St. Francis Dr., Santa Fe, NM 87505

State of New Mexico Energy Minerals and Natural Resources Department

Oil Conservation Division 1220 South St. Francis Dr. Santa Fe, NM 87505 Form C-141 Revised August 24, 2018 Submit to appropriate OCD District office

Incident ID	nAPP2319477477
District RP	
Facility ID	
Application ID	

Release Notification

Responsible Party

			•	•	•			
Responsible Party Matador Production Company					228937			
Contact Nam	e Clinton	Гalley		Contact To	Telephone 337-319-8398			
Contact emai	il clinton.ta	alley@matadorreso	ources.com	Incident #	(assigned by OCD) nAPP2319477477			
Contact mail	ing address	5400 LBJ Freew	ay, Suite 1500 Dal	las, Texas 75240				
			Location	of Release S	ource			
Latitude 3	2.235718		(NAD 83 in deci	Longitude _ imal degrees to 5 decin	-104.065378 imal places)			
Site Name	Malaga SWI	D #004		Site Type	SWD			
Date Release				API# (if app	pplicable) 30-015-44514			
Unit Letter	Section	Township	Range	Cour	nty			
Е	11	24S	28E	Edd	dy			
Surface Owner				Volume of 1				
Crude Oil		Volume Release		calculations or specific	c justification for the volumes provided below) Volume Recovered (bbls)			
X Produced	Water	Volume Release	ed (bbls) 54		Volume Recovered (bbls) 0			
		Is the concentrate produced water	ion of dissolved ch >10,000 mg/l?	loride in the				
Condensa	te	Volume Release	d (bbls)		Volume Recovered (bbls)			
☐ Natural G	as	Volume Release	d (Mcf)		Volume Recovered (Mcf)			
Other (des	scribe)	Volume/Weight	Released (provide	units)	Volume/Weight Recovered (provide units)			
Cause of Rele	ease	1						
Сс	orrosion on i	fitting						

Received by OCD: 9/29/2023 2:36:43 PM Form C-141 State of New Mexico Page 2 Oil Conservation Division

Page 34 of 83

Incident ID	nAPP2319477477
District RP	
Facility ID	
Application ID	

Was this a major	If YES, for what reason(s) does the respo	nsible party consider this a major release?
release as defined by 19.15.29.7(A) NMAC?		
` ,	>25 bbls	
X Yes No		
If YES, was immediate no	to the OCD? By whom? To w	nom? When and by what means (phone, email, etc)?
	,	• • • • • • • • •
Yes, by Clinton Talley	y through OCD portal Notice of Release at	9:24 PM
	Initial R	esponse
The responsible p		y unless they could create a safety hazard that would result in injury
X The source of the rele	ease has been stopped.	
	s been secured to protect human health and	the environment.
_ *	-	likes, absorbent pads, or other containment devices.
	ecoverable materials have been removed an	•
If all the actions described	d above have <u>not</u> been undertaken, explain	why:
has begun, please attach	a narrative of actions to date. If remedial	emediation immediately after discovery of a release. If remediation efforts have been successfully completed or if the release occurred blease attach all information needed for closure evaluation.
		best of my knowledge and understand that pursuant to OCD rules and
		fications and perform corrective actions for releases which may endanger OCD does not relieve the operator of liability should their operations have
failed to adequately investig	ate and remediate contamination that pose a three	at to groundwater, surface water, human health or the environment. In responsibility for compliance with any other federal, state, or local laws
and/or regulations.	1 a C-141 report does not reneve the operator of	responsibility for compliance with any other rederar, state, or local laws
Printed Name: Clinton	Talley	Title: EHS Supervisor
	t-Talley	
email:clinton.talley@1	matadorresources.com	Telephone: 337-319-8398
OCD Only		
Received by: Shelly We	ells	Date: _7/20/2023
Bliefly We		

	Page 35 of 8	3
Incident ID	NAPP2319477477	
District RP		
Facility ID		
Application ID		

Site Assessment/Characterization

This information must be provided to the appropriate district office no later than 90 days after the release discovery date.

What is the shallowest depth to groundwater beneath the area affected by the release?	(ft bgs)	
Did this release impact groundwater or surface water?	☐ Yes ☑ No	
Are the lateral extents of the release within 300 feet of a continuously flowing watercourse or any other significant watercourse?	☐ Yes ☑ No	
Are the lateral extents of the release within 200 feet of any lakebed, sinkhole, or playa lake (measured from the ordinary high-water mark)?	☐ Yes ☑ No	
Are the lateral extents of the release within 300 feet of an occupied permanent residence, school, hospital, institution, or church?	☐ Yes ☑ No	
Are the lateral extents of the release within 500 horizontal feet of a spring or a private domestic fresh water well used by less than five households for domestic or stock watering purposes?	☐ Yes ☑ No	
Are the lateral extents of the release within 1000 feet of any other fresh water well or spring?	☐ Yes ☑ No	
Are the lateral extents of the release within incorporated municipal boundaries or within a defined municipal fresh water well field?	☐ Yes 🗹 No	
Are the lateral extents of the release within 300 feet of a wetland?	☐ Yes ☑ No	
Are the lateral extents of the release overlying a subsurface mine?	☐ Yes ☑ No	
Are the lateral extents of the release overlying an unstable area such as karst geology?	☐ Yes ☑ No	
Are the lateral extents of the release within a 100-year floodplain?	☐ Yes ☑ No	
Did the release impact areas not on an exploration, development, production, or storage site?	☐ Yes ☑ No	
Attach a comprehensive report (electronic submittals in .pdf format are preferred) demonstrating the lateral and vertical extents of soil contamination associated with the release have been determined. Refer to 19.15.29.11 NMAC for specifics.		
Characterization Report Checklist: Each of the following items must be included in the report.		
Scaled site map showing impacted area, surface features, subsurface features, delineation points, and monitoring wells. Field data		
Data table of soil contaminant concentration data		
Depth to water determination		
Determination of water sources and significant watercourses within ½-mile of the lateral extents of the release		
✓ Boring or excavation logs✓ Photographs including date and GIS information		
Topographic/Aerial maps		
Laboratory data including chain of custody		

If the site characterization report does not include completed efforts at remediation of the release, the report must include a proposed remediation plan. That plan must include the estimated volume of material to be remediated, the proposed remediation technique, proposed sampling plan and methods, anticipated timelines for beginning and completing the remediation. The closure criteria for a release are contained in Table 1 of 19.15.29.12 NMAC, however, use of the table is modified by site- and release-specific parameters.

Received by OCD: 9/29/2023 2:36:43 PM Form C-141 State of New Mexico Page 4 Oil Conservation Division

Incident ID NAPP2319477477
District RP
Facility ID
Application ID

I hereby certify that the information given above is true and complete to the best of my knowledge and understand that pursuant to OCD rules and regulations all operators are required to report and/or file certain release notifications and perform corrective actions for releases which may endanger public health or the environment. The acceptance of a C-141 report by the OCD does not relieve the operator of liability should their operations have failed to adequately investigate and remediate contamination that pose a threat to groundwater, surface water, human health or the environment. In addition, OCD acceptance of a C-141 report does not relieve the operator of responsibility for compliance with any other federal, state, or local laws and/or regulations.		
Printed Name: Clinton Talley	Title: EHS	
Signature: Clint Tallsy	Date: 9/29/2023	
Signature: Clint Talley email: clinton.talley@matadorresources.com	Telephone: 337-319-8398	
OCD Only		
Received by:	Date:	

Page 37 of 83

Incident ID	NAPP2319477477
District RP	
Facility ID	
Application ID	

Closure

The responsible party must attach information demonstrating they have complied with all applicable closure requirements and any conditions or directives of the OCD. This demonstration should be in the form of a comprehensive report (electronic submittals in .pdf format are preferred) including a scaled site map, sampling diagrams, relevant field notes, photographs of any excavation prior to backfilling, laboratory data including chain of custody documents of final sampling, and a narrative of the remedial activities. Refer to 19.15.29.12 NMAC.

Closure Report Attachment Checklist: Each of the following items must be included in the closure report.

A scaled site and sampling diagram as described in 19.15.2	9.11 NMAC
Photographs of the remediated site prior to backfill or photomust be notified 2 days prior to liner inspection)	tos of the liner integrity if applicable (Note: appropriate OCD District office
Laboratory analyses of final sampling (Note: appropriate O	DC District office must be notified 2 days prior to final sampling)
Description of remediation activities	
and regulations all operators are required to report and/or file cer may endanger public health or the environment. The acceptance should their operations have failed to adequately investigate and human health or the environment. In addition, OCD acceptance compliance with any other federal, state, or local laws and/or reg	plete to the best of my knowledge and understand that pursuant to OCD rules tain release notifications and perform corrective actions for releases which of a C-141 report by the OCD does not relieve the operator of liability remediate contamination that pose a threat to groundwater, surface water, of a C-141 report does not relieve the operator of responsibility for gulations. The responsible party acknowledges they must substantially conditions that existed prior to the release or their final land use in e OCD when reclamation and re-vegetation are complete.
Printed Name: Clinton Talley	Title:EHS
Signature: Clint Talley	Date: 9/29/2023
Signature:ClintTallsyclinton.talley@matadorresources.com	Telephone:337-319-8398
OCD Only	
Received by:	Date:
	rty of liability should their operations have failed to adequately investigate and ce water, human health, or the environment nor does not relieve the responsible ad/or regulations.
Closure Approved by:	Date:
Printed Name:	Title:
_	

From: Wells, Shelly, EMNRD
To: Chad Hensley

Cc: Bratcher, Michael, EMNRD; Hamlet, Robert, EMNRD

Subject: RE: [EXTERNAL] Confirmation sampling event

Date: Tuesday, August 29, 2023 9:41:48 AM

Attachments: <u>image001.png</u>

image002.png

This message originated from an **External Source**. Please use proper judgment and caution when opening attachments, clicking links, or responding to this email.

Good morning Chad,

The OCD has received your notification. Include a copy of this and all notifications in the remedial and/or closure reports to ensure the notifications are documented in the project file.

Thank you,

Shelly

Shelly Wells * Environmental Specialist-Advanced Environmental Bureau EMNRD-Oil Conservation Division 1220 S. St. Francis Drive|Santa Fe, NM 87505 (505)469-7520|Shelly.Wells@emnrd.nm.gov http://www.emnrd.state.nm.us/OCD/

From: Chad Hensley <chensley@talonlpe.com>

Sent: Tuesday, August 29, 2023 7:59 AM

To: Enviro, OCD, EMNRD <OCD.Enviro@emnrd.nm.gov>; spills@slo.state.nm.us

Cc: spills@slo.state.nm.us; Nathaniel Rose <nrose@talonlpe.com>

Subject: [EXTERNAL] Confirmation sampling event

CAUTION: This email originated outside of our organization. Exercise caution prior to clicking on links or opening attachments.

Talon of behalf of Matador will be conducting a sampling event:

Site Name: MALAGA SWD #004

ID# NAPP2319477477 API: 30-015-44514

Sampling date: 8/31/23 10am

E-11-24S-28E

32.23546,-104.065378

Chad Hensley

Environmental Project Manager

Office: 575.746.8768 x708 Direct: 575.616.4023 Cell: 575.246.0032 Fax: 575.746.8905 Emergency: 866.742.0742 Web: www.talonlpe.com



At Talon/LPE, we are quality in all things, including communication. Have a question? Need a quote? Send an email to clientrelations@talonlpe.com.



Appendix IV

Photographic Documentation



Appendix V

Laboratory Reports

Report to:
Chad Hensley







5796 U.S. Hwy 64 Farmington, NM 87401

Phone: (505) 632-1881 Envirotech-inc.com





envirotech

Practical Solutions for a Better Tomorrow

Analytical Report

Talon LPE

Project Name: Malaga 4

Work Order: E309025

Job Number: 23042-0001

Received: 9/5/2023

Revision: 2

Report Reviewed By:

Walter Hinchman Laboratory Director 9/12/23

Envirotech Inc. certifies the test results meet all requirements of TNI unless noted otherwise.

Statement of Data Authenticity: Envirotech Inc, attests the data reported has not been altered in any way.

Partial or incomplete reproduction of this report is prohibited, unless approved by Envirotech Inc.

Envirotech Inc, holds the Utah TNI certification NM00979 for data reported.

Envirotech Inc, holds the Texas TNI certification T104704557 for data reported.

Date Reported: 9/12/23

Chad Hensley 408 W Texas Ave Artesia, NM 88210

Project Name: Malaga 4 Workorder: E309025

Date Received: 9/5/2023 8:15:00AM

Chad Hensley,

Thank you for choosing Envirotech, Inc. as your analytical testing laboratory for the sample(s) received on, 9/5/2023 8:15:00AM, under the Project Name: Malaga 4.

The analytical test results summarized in this report with the Project Name: Malaga 4 apply to the individual samples collected, identified and submitted bearing the project name on the enclosed chain-of-custody. Subcontracted sample analyses not conducted by Envirotech, Inc., are attached in full as issued by the subcontract laboratory.

Please review the Chain-of-Custody (COC) and Sample Receipt Checklist (SRC) for any issues reguarding sample receipt temperature, containers, preservation etc. To best understand your test results, review the entire report summarizing your sample data and the associated quality control batch data.

All reported data in this analytical report were analyzed according to the referenced method(s) and are in compliance with the latest NELAC/TNI standards, unless otherwise noted. Samples or analytical quality control parameters not meeting specific QC criteria are qualified with a data flag. Data flag definitions are located in the Notes and Definitions section of this analytical report.

If you have any questions concerning this report, please feel free to contact Envirotech, Inc.

Respectfully,

Walter Hinchman

Laboratory Director Office: 505-632-1881 Cell: 775-287-1762

whinchman@envirotech-inc.com

Raina Schwanz

Laboratory Administrator Office: 505-632-1881

rainaschwanz@envirotech-inc.com

Alexa Michaels

Sample Custody Officer Office: 505-632-1881

labadmin@envirotech-inc.com

Field Offices:

Southern New Mexico Area Lynn Jarboe

Technical Representative/Client Services

Office: 505-421-LABS(5227)

Cell: 505-320-4759

ljarboe@envirotech-inc.com

Envirotech Web Address: www.envirotech-inc.com

West Texas Midland/Odessa Area Rayny Hagan

Technical Representative Office: 505-421-LABS(5227)

Table of Contents

Title Page	1
Cover Page	2
Table of Contents	3
Sample Summary	4
Sample Data	5
C-1 6'	5
C-2 6'	6
C-3 6'	7
C-4 6'	8
C-5 6'	9
C-6 6'	10
SW-1	11
SW-2	12
SW-3	13
SW-4	14
SW-5	15
QC Summary Data	16
QC - Volatile Organics by EPA 8021B	16
QC - Nonhalogenated Organics by EPA 8015D - GRO	17
QC - Nonhalogenated Organics by EPA 8015D - DRO/ORO	18
QC - Anions by EPA 300.0/9056A	19
Definitions and Notes	20
Chain of Custody etc.	21

Sample Summary

ſ	Talon LPE	Project Name:	Malaga 4	Donoutodi
l	408 W Texas Ave	Project Number:	23042-0001	Reported:
l	Artesia NM, 88210	Project Manager:	Chad Hensley	09/12/23 13:21

Client Sample ID	Lab Sample ID	Matrix	Sampled	Received	Container
C-1 6'	E309025-01A	Soil	08/31/23	09/05/23	Glass Jar, 4 oz.
C-2 6'	E309025-02A	Soil	08/31/23	09/05/23	Glass Jar, 4 oz.
C-3 6'	E309025-03A	Soil	08/31/23	09/05/23	Glass Jar, 4 oz.
C-4 6'	E309025-04A	Soil	08/31/23	09/05/23	Glass Jar, 4 oz.
C-5 6'	E309025-05A	Soil	08/31/23	09/05/23	Glass Jar, 4 oz.
C-6 6'	E309025-06A	Soil	08/31/23	09/05/23	Glass Jar, 4 oz.
SW-1	E309025-07A	Soil	08/31/23	09/05/23	Glass Jar, 4 oz.
SW-2	E309025-08A	Soil	08/31/23	09/05/23	Glass Jar, 4 oz.
SW-3	E309025-09A	Soil	08/31/23	09/05/23	Glass Jar, 4 oz.
SW-4	E309025-10A	Soil	08/31/23	09/05/23	Glass Jar, 4 oz.
SW-5	E309025-11A	Soil	08/31/23	09/05/23	Glass Jar, 4 oz.



Talon LPE	Project Name:	Malaga 4	
408 W Texas Ave	Project Number:	23042-0001	Reported:
Artesia NM, 88210	Project Manager:	Chad Hensley	9/12/2023 1:21:14PM

C-1 6'

		E309023-01				
Analyte	Result	Reporting Limit	Dilution	Prepared	Analyzed	Notes
Volatile Organics by EPA 8021B	mg/kg	mg/kg	Analy	yst: IY		Batch: 2336023
Benzene	ND	0.0250	1	09/05/23	09/07/23	
Ethylbenzene	ND	0.0250	1	09/05/23	09/07/23	
Toluene	ND	0.0250	1	09/05/23	09/07/23	
o-Xylene	ND	0.0250	1	09/05/23	09/07/23	
p,m-Xylene	ND	0.0500	1	09/05/23	09/07/23	
Total Xylenes	ND	0.0250	1	09/05/23	09/07/23	
Surrogate: 4-Bromochlorobenzene-PID		97.0 %	70-130	09/05/23	09/07/23	
Nonhalogenated Organics by EPA 8015D - GRO	mg/kg	mg/kg	Analy	Analyst: IY		Batch: 2336023
Gasoline Range Organics (C6-C10)	ND	20.0	1	09/05/23	09/07/23	
Surrogate: 1-Chloro-4-fluorobenzene-FID		92.8 %	70-130	09/05/23	09/07/23	
Nonhalogenated Organics by EPA 8015D - DRO/ORO	mg/kg	mg/kg	Analy	Analyst: KM		Batch: 2336060
Diesel Range Organics (C10-C28)	ND	25.0	1	09/07/23	09/09/23	
Oil Range Organics (C28-C36)	ND	50.0	1	09/07/23	09/09/23	
Surrogate: n-Nonane		98.9 %	50-200	09/07/23	09/09/23	
Anions by EPA 300.0/9056A	mg/kg	mg/kg	Analy	Analyst: BA		Batch: 2336052
Chloride	325	20.0	1	09/06/23	09/08/23	

Talon LPE	Project Name:	Malaga 4	
408 W Texas Ave	Project Number:	23042-0001	Reported:
Artesia NM, 88210	Project Manager:	Chad Hensley	9/12/2023 1:21:14PM

C-2 6'

		Reporting				
Analyte	Result	Limit	Dilutio	on Prepared	Analyzed	Notes
Volatile Organics by EPA 8021B	mg/kg	mg/kg	A	nalyst: IY		Batch: 2336023
Benzene	ND	0.0250	1	09/05/23	09/07/23	
Ethylbenzene	ND	0.0250	1	09/05/23	09/07/23	
Toluene	ND	0.0250	1	09/05/23	09/07/23	
o-Xylene	ND	0.0250	1	09/05/23	09/07/23	
p,m-Xylene	ND	0.0500	1	09/05/23	09/07/23	
Total Xylenes	ND	0.0250	1	09/05/23	09/07/23	
Surrogate: 4-Bromochlorobenzene-PID		96.7 %	70-130	09/05/23	09/07/23	
Nonhalogenated Organics by EPA 8015D - GRO	mg/kg	mg/kg	Analyst: IY			Batch: 2336023
Gasoline Range Organics (C6-C10)	ND	20.0	1	09/05/23	09/07/23	
Surrogate: 1-Chloro-4-fluorobenzene-FID		90.1 %	70-130	09/05/23	09/07/23	
Nonhalogenated Organics by EPA 8015D - DRO/ORO	mg/kg	mg/kg	A	Analyst: KM		Batch: 2336060
Diesel Range Organics (C10-C28)	ND	25.0	1	09/07/23	09/09/23	
Oil Range Organics (C28-C36)	ND	50.0	1	09/07/23	09/09/23	
Surrogate: n-Nonane		99.1 %	50-200	09/07/23	09/09/23	
Anions by EPA 300.0/9056A	mg/kg mg/kg Analyst: BA			Batch: 2336052		
Chloride	389	40.0	2	09/06/23	09/08/23	



Analyte

Benzene Ethylbenzene Toluene o-Xylene p,m-Xylene

Volatile Organics by EPA 8021B

Anions by EPA 300.0/9056A

Chloride

Sample Data

Talon LPE	Project Name:	Malaga 4	
408 W Texas Ave	Project Number:	23042-0001	Reported:
Artesia NM, 88210	Project Manager:	Chad Hensley	9/12/2023 1:21:14PM

C-3 6'

	E309025-03					
Result	Reporting Limit	Dilution	Prepared	Analyzed	Notes	
Ttesure	2	Dilation	Trepared	111111111111111111111111111111111111111	110005	
mg/kg	mg/kg	Analyst:	IY		Batch: 2336023	
ND	0.0250	1	09/05/23	09/06/23		
ND	0.0250	1	09/05/23	09/06/23		
ND	0.0250	1	09/05/23	09/06/23		
ND	0.0250	1	09/05/23	09/06/23		
ND	0.0500	1	09/05/23	09/06/23		
ND	0.0250	1	09/05/23	09/06/23		

Analyst: BA

09/06/23

09/08/23

1

Total Xylenes	ND	0.0250		1	09/05/23	09/06/23	
Surrogate: 4-Bromochlorobenzene-PID		96.9 %	70-130		09/05/23	09/06/23	
Nonhalogenated Organics by EPA 8015D - GRO	mg/kg	mg/kg		Analy	yst: IY		Batch: 2336023
Gasoline Range Organics (C6-C10)	ND	20.0		1	09/05/23	09/06/23	
Surrogate: 1-Chloro-4-fluorobenzene-FID		92.3 %	70-130		09/05/23	09/06/23	
Nonhalogenated Organics by EPA 8015D - DRO/ORO	mg/kg	mg/kg		Analy	yst: KM		Batch: 2336060
Diesel Range Organics (C10-C28)	ND	25.0		1	09/07/23	09/09/23	
Oil Range Organics (C28-C36)	ND	50.0		1	09/07/23	09/09/23	
Surrogate: n-Nonane		97.6 %	50-200		09/07/23	09/09/23	

mg/kg

20.0

mg/kg

267

Batch: 2336052

Talon LPE	Project Name:	Malaga 4	
408 W Texas Ave	Project Number:	23042-0001	Reported:
Artesia NM, 88210	Project Manager:	Chad Hensley	9/12/2023 1:21:14PM

C-4 6'

	Reporting				
Result	Limit	Dilution	n Prepared	Analyzed	Notes
mg/kg	mg/kg	Ana	ılyst: IY		Batch: 2336023
ND	0.0250	1	09/05/23	09/07/23	
ND	0.0250	1	09/05/23	09/07/23	
ND	0.0250	1	09/05/23	09/07/23	
ND	0.0250	1	09/05/23	09/07/23	
ND	0.0500	1	09/05/23	09/07/23	
ND	0.0250	1	09/05/23	09/07/23	
	96.4 %	70-130	09/05/23	09/07/23	
mg/kg	mg/kg	Ana	alyst: IY		Batch: 2336023
ND	20.0	1	09/05/23	09/07/23	
	89.2 %	70-130	09/05/23	09/07/23	
mg/kg	mg/kg	Ana	ılyst: KM		Batch: 2336060
ND	25.0	1	09/07/23	09/09/23	
ND	50.0	1	09/07/23	09/09/23	
	97.9 %	50-200	09/07/23	09/09/23	
mg/kg	mg/kg	Ana	alyst: BA		Batch: 2336052
219	20.0	1	09/06/23	09/08/23	
219	20.0	1	09/06/23	09/08/23	
	mg/kg ND ND ND ND ND ND ND ND ND Mg/kg ND mg/kg	Result Limit mg/kg mg/kg ND 0.0250 ND 0.0250 ND 0.0250 ND 0.0500 ND 0.0250 MD 0.0250 MD 20.0250 MD 20.0 89.2 % mg/kg MD 25.0 ND 50.0 97.9 % mg/kg mg/kg mg/kg	Result Limit Dilution mg/kg mg/kg Ana ND 0.0250 1 ND 0.0250 1 ND 0.0250 1 ND 0.0250 1 ND 0.0500 1 ND 0.0250 1 MD 0.0250 1 MD 20.250 1 MB/kg mg/kg Ana ND 20.0 1 89.2 % 70-130 mg/kg mg/kg Ana ND 25.0 1 ND 50.0 1 97.9 % 50-200 mg/kg mg/kg Ana	Result Limit Dilution Prepared mg/kg mg/kg Analyst: IY ND 0.0250 1 09/05/23 ND 0.0250 1 09/05/23 ND 0.0250 1 09/05/23 ND 0.0500 1 09/05/23 ND 0.0250 1 09/05/23 ND 0.0250 1 09/05/23 mg/kg mg/kg Analyst: IY ND 20.0 1 09/05/23 mg/kg mg/kg Analyst: KM ND 25.0 1 09/07/23 ND 25.0 1 09/07/23 ND 50.0 1 09/07/23 mg/kg mg/kg Analyst: KM	Result Limit Dilution Prepared Analyzed mg/kg mg/kg Analyst: IY ND 0.0250 1 09/05/23 09/07/23 ND 0.0500 1 09/05/23 09/07/23 ND 0.0250 1 09/05/23 09/07/23 mg/kg mg/kg Analyst: IY ND 20.0 1 09/05/23 09/07/23 mg/kg mg/kg Analyst: KM ND 25.0 1 09/07/23 09/09/23 ND 25.0 1 09/07/23 09/09/23 ND 50.0 1 09/07/23 09/09/23 MD 50.0 1 09/07/23 09/09/23 MD 50.0 1 09/07/23 09/09/23 M

Talon LPE	Project Name: Malag	a 4
408 W Texas Ave	Project Number: 23042	-0001 Reported:
Artesia NM, 88210	Project Manager: Chad	Hensley 9/12/2023 1:21:14PM

C-5 6'

		D				
Analyte	Result	Reporting Limit	Dilution	Prepared	Analyzed	Notes
Volatile Organics by EPA 8021B	mg/kg	mg/kg	Ana	llyst: IY		Batch: 2336023
Benzene	ND	0.0250	1	09/05/23	09/07/23	
Ethylbenzene	ND	0.0250	1	09/05/23	09/07/23	
Toluene	ND	0.0250	1	09/05/23	09/07/23	
o-Xylene	ND	0.0250	1	09/05/23	09/07/23	
p,m-Xylene	ND	0.0500	1	09/05/23	09/07/23	
Total Xylenes	ND	0.0250	1	09/05/23	09/07/23	
Surrogate: 4-Bromochlorobenzene-PID		97.5 %	70-130	09/05/23	09/07/23	
Nonhalogenated Organics by EPA 8015D - GRO	mg/kg	mg/kg	Ana	lyst: IY		Batch: 2336023
Gasoline Range Organics (C6-C10)	ND	20.0	1	09/05/23	09/07/23	
Surrogate: 1-Chloro-4-fluorobenzene-FID		89.5 %	70-130	09/05/23	09/07/23	
Nonhalogenated Organics by EPA 8015D - DRO/ORO	mg/kg	mg/kg	Ana	llyst: KM		Batch: 2336060
Diesel Range Organics (C10-C28)	ND	25.0	1	09/07/23	09/09/23	
Oil Range Organics (C28-C36)	ND	50.0	1	09/07/23	09/09/23	
Surrogate: n-Nonane		97.8 %	50-200	09/07/23	09/09/23	
Anions by EPA 300.0/9056A	mg/kg	mg/kg	Ana	lyst: BA		Batch: 2336052
Chloride	364	40.0	2	09/06/23	09/08/23	



Talon LPE	Project Name:	Malaga 4	
408 W Texas Ave	Project Number:	23042-0001	Reported:
Artesia NM, 88210	Project Manager:	Chad Hensley	9/12/2023 1:21:14PM

C-6 6'

		E309025-06				
		Reporting				
Analyte	Result	Limit	Dilution	Prepared	Analyzed	Notes
Volatile Organics by EPA 8021B	mg/kg	mg/kg	Ana	lyst: IY		Batch: 2336023
Benzene	ND	0.0250	1	09/05/23	09/07/23	
Ethylbenzene	ND	0.0250	1	09/05/23	09/07/23	
Toluene	ND	0.0250	1	09/05/23	09/07/23	
o-Xylene	ND	0.0250	1	09/05/23	09/07/23	
p,m-Xylene	ND	0.0500	1	09/05/23	09/07/23	
Total Xylenes	ND	0.0250	1	09/05/23	09/07/23	
Surrogate: 4-Bromochlorobenzene-PID		96.5 %	70-130	09/05/23	09/07/23	
Nonhalogenated Organics by EPA 8015D - GRO	mg/kg	mg/kg	Ana	lyst: IY		Batch: 2336023
Gasoline Range Organics (C6-C10)	ND	20.0	1	09/05/23	09/07/23	
Surrogate: 1-Chloro-4-fluorobenzene-FID		91.0 %	70-130	09/05/23	09/07/23	
Nonhalogenated Organics by EPA 8015D - DRO/ORO	mg/kg	mg/kg	Ana	lyst: KM		Batch: 2336060
Diesel Range Organics (C10-C28)	ND	25.0	1	09/07/23	09/09/23	
Oil Range Organics (C28-C36)	ND	50.0	1	09/07/23	09/09/23	
Surrogate: n-Nonane		100 %	50-200	09/07/23	09/09/23	
Anions by EPA 300.0/9056A	mg/kg	mg/kg	Ana	lyst: BA		Batch: 2336052
Chloride	329	40.0	2	09/06/23	09/08/23	



Talon LPE	Project Name:	Malaga 4	
408 W Texas Ave	Project Number:	23042-0001	Reported:
Artesia NM, 88210	Project Manager:	Chad Hensley	9/12/2023 1:21:14PM

SW-1

		D				
Analyte	Result	Reporting Limit	Dilution	Prepared	Analyzed	Notes
Volatile Organics by EPA 8021B	mg/kg	mg/kg	Ana	llyst: IY		Batch: 2336023
Benzene	ND	0.0250	1	09/05/23	09/07/23	
Ethylbenzene	ND	0.0250	1	09/05/23	09/07/23	
Toluene	ND	0.0250	1	09/05/23	09/07/23	
o-Xylene	ND	0.0250	1	09/05/23	09/07/23	
p,m-Xylene	ND	0.0500	1	09/05/23	09/07/23	
Total Xylenes	ND	0.0250	1	09/05/23	09/07/23	
Surrogate: 4-Bromochlorobenzene-PID		96.7 %	70-130	09/05/23	09/07/23	
Nonhalogenated Organics by EPA 8015D - GRO	mg/kg	mg/kg	Ana	lyst: IY		Batch: 2336023
Gasoline Range Organics (C6-C10)	ND	20.0	1	09/05/23	09/07/23	
Surrogate: 1-Chloro-4-fluorobenzene-FID		90.2 %	70-130	09/05/23	09/07/23	
Nonhalogenated Organics by EPA 8015D - DRO/ORO	mg/kg	mg/kg	Ana	lyst: KM		Batch: 2336060
Diesel Range Organics (C10-C28)	ND	25.0	1	09/07/23	09/09/23	
Oil Range Organics (C28-C36)	ND	50.0	1	09/07/23	09/09/23	
Surrogate: n-Nonane		99.0 %	50-200	09/07/23	09/09/23	
Anions by EPA 300.0/9056A	mg/kg	mg/kg	Ana	lyst: BA		Batch: 2336052
Chloride	272	40.0	2	09/06/23	09/08/23	



Talon LPE	Project Name:	Malaga 4	
408 W Texas Ave	Project Number:	23042-0001	Reported:
Artesia NM, 88210	Project Manager:	Chad Hensley	9/12/2023 1:21:14PM

SW-2

		Reporting				
Analyte	Result	Limit	Dilutio	on Prepare	ed Analyzed	Notes
Volatile Organics by EPA 8021B	mg/kg	mg/kg	A	nalyst: IY		Batch: 2336023
Benzene	ND	0.0250	1	09/05/2	23 09/07/23	
Ethylbenzene	ND	0.0250	1	09/05/2	23 09/07/23	
Toluene	ND	0.0250	1	09/05/2	23 09/07/23	
o-Xylene	ND	0.0250	1	09/05/2	23 09/07/23	
p,m-Xylene	ND	0.0500	1	09/05/2	23 09/07/23	
Total Xylenes	ND	0.0250	1	09/05/2	23 09/07/23	
Surrogate: 4-Bromochlorobenzene-PID		96.9 %	70-130	09/05/2	23 09/07/23	
Nonhalogenated Organics by EPA 8015D - GRO	mg/kg	mg/kg	A	nalyst: IY		Batch: 2336023
Gasoline Range Organics (C6-C10)	ND	20.0	1	09/05/2	23 09/07/23	
Surrogate: 1-Chloro-4-fluorobenzene-FID		90.7 %	70-130	09/05/2	23 09/07/23	
Nonhalogenated Organics by EPA 8015D - DRO/ORO	mg/kg	mg/kg	A	nalyst: KM		Batch: 2336060
Diesel Range Organics (C10-C28)	ND	25.0	1	09/07/2	23 09/09/23	
Oil Range Organics (C28-C36)	ND	50.0	1	09/07/2	23 09/09/23	
Surrogate: n-Nonane		99.9 %	50-200	09/07/2	23 09/09/23	
Anions by EPA 300.0/9056A	mg/kg	mg/kg	A	nalyst: BA		Batch: 2336052
Chloride	306	40.0	2	09/06/2	23 09/08/23	



Talon LPE	Project Name:	Malaga 4	
408 W Texas Ave	Project Number:	23042-0001	Reported:
Artesia NM, 88210	Project Manager:	Chad Hensley	9/12/2023 1:21:14PM

SW-3

		D				
Analyte	Result	Reporting Limit	Dilution	n Prepared	Analyzed	Notes
Volatile Organics by EPA 8021B	mg/kg	mg/kg	Ana	alyst: IY		Batch: 2336023
Benzene	ND	0.0250	1	09/05/23	09/07/23	
Ethylbenzene	ND	0.0250	1	09/05/23	09/07/23	
Toluene	ND	0.0250	1	09/05/23	09/07/23	
o-Xylene	ND	0.0250	1	09/05/23	09/07/23	
p,m-Xylene	ND	0.0500	1	09/05/23	09/07/23	
Total Xylenes	ND	0.0250	1	09/05/23	09/07/23	
Surrogate: 4-Bromochlorobenzene-PID		96.5 %	70-130	09/05/23	09/07/23	
Nonhalogenated Organics by EPA 8015D - GRO	mg/kg	mg/kg	Ana	alyst: IY		Batch: 2336023
Gasoline Range Organics (C6-C10)	ND	20.0	1	09/05/23	09/07/23	
Surrogate: 1-Chloro-4-fluorobenzene-FID		90.0 %	70-130	09/05/23	09/07/23	
Nonhalogenated Organics by EPA 8015D - DRO/ORO	mg/kg	mg/kg	Ana	alyst: KM		Batch: 2336060
Diesel Range Organics (C10-C28)	ND	25.0	1	09/07/23	09/09/23	
Oil Range Organics (C28-C36)	ND	50.0	1	09/07/23	09/09/23	
Surrogate: n-Nonane		100 %	50-200	09/07/23	09/09/23	
Anions by EPA 300.0/9056A	mg/kg	mg/kg	Ana	alyst: BA		Batch: 2336052
Chloride	323	100	5	09/06/23	09/08/23	



Talon LPE	Project Name:	Malaga 4	
408 W Texas Ave	Project Number:	23042-0001	Reported:
Artesia NM, 88210	Project Manager:	Chad Hensley	9/12/2023 1:21:14PM

SW-4

		Domontin o				
Analyte	Result	Reporting Limit	Dilution	n Prepared	Analyzed	Notes
Volatile Organics by EPA 8021B	mg/kg	mg/kg	Ana	alyst: IY		Batch: 2336023
Benzene	ND	0.0250	1	09/05/23	09/07/23	
Ethylbenzene	ND	0.0250	1	09/05/23	09/07/23	
Toluene	ND	0.0250	1	09/05/23	09/07/23	
o-Xylene	ND	0.0250	1	09/05/23	09/07/23	
p,m-Xylene	ND	0.0500	1	09/05/23	09/07/23	
Total Xylenes	ND	0.0250	1	09/05/23	09/07/23	
Surrogate: 4-Bromochlorobenzene-PID		97.1 %	70-130	09/05/23	09/07/23	
Nonhalogenated Organics by EPA 8015D - GRO	mg/kg	mg/kg	Ana	alyst: IY		Batch: 2336023
Gasoline Range Organics (C6-C10)	ND	20.0	1	09/05/23	09/07/23	
Surrogate: 1-Chloro-4-fluorobenzene-FID		89.7 %	70-130	09/05/23	09/07/23	
Nonhalogenated Organics by EPA 8015D - DRO/ORO	mg/kg	mg/kg	Ana	alyst: KM		Batch: 2336060
Diesel Range Organics (C10-C28)	ND	25.0	1	09/07/23	09/09/23	
Oil Range Organics (C28-C36)	ND	50.0	1	09/07/23	09/09/23	
Surrogate: n-Nonane		99.0 %	50-200	09/07/23	09/09/23	
Anions by EPA 300.0/9056A	mg/kg	mg/kg	Ana	nlyst: BA		Batch: 2336052
Chloride	281	40.0	2	09/06/23	09/08/23	



Talon LPE	Project Name:	Malaga 4	
408 W Texas Ave	Project Number:	23042-0001	Reported:
Artesia NM, 88210	Project Manager:	Chad Hensley	9/12/2023 1:21:14PM

SW-5

		Reporting				
Analyte	Result	Limit	Dilutio	n Prepared	Analyzed	Notes
Volatile Organics by EPA 8021B	mg/kg	mg/kg	An	alyst: IY		Batch: 2336023
Benzene	ND	0.0250	1	09/05/23	09/07/23	
Ethylbenzene	ND	0.0250	1	09/05/23	09/07/23	
Toluene	ND	0.0250	1	09/05/23	09/07/23	
o-Xylene	ND	0.0250	1	09/05/23	09/07/23	
o,m-Xylene	ND	0.0500	1	09/05/23	09/07/23	
Total Xylenes	ND	0.0250	1	09/05/23	09/07/23	
Surrogate: 4-Bromochlorobenzene-PID		97.1 %	70-130	09/05/23	09/07/23	
Nonhalogenated Organics by EPA 8015D - GRO	mg/kg	mg/kg	An	alyst: IY		Batch: 2336023
Gasoline Range Organics (C6-C10)	ND	20.0	1	09/05/23	09/07/23	
Surrogate: 1-Chloro-4-fluorobenzene-FID		88.5 %	70-130	09/05/23	09/07/23	
Nonhalogenated Organics by EPA 8015D - DRO/ORO	mg/kg	mg/kg	An	alyst: KM		Batch: 2336060
Diesel Range Organics (C10-C28)	ND	25.0	1	09/07/23	09/09/23	
Oil Range Organics (C28-C36)	ND	50.0	1	09/07/23	09/09/23	
Surrogate: n-Nonane		101 %	50-200	09/07/23	09/09/23	
Anions by EPA 300.0/9056A	mg/kg	mg/kg	An	alyst: BA		Batch: 2336052
Chloride	280	20.0	1	09/06/23	09/08/23	



Talon LPE Project Name: Malaga 4 Reported: 408 W Texas Ave Project Number: 23042-0001 Artesia NM, 88210 Project Manager: Chad Hensley 9/12/2023 1:21:14PM **Volatile Organics by EPA 8021B** Analyst: IY Reporting Spike Source Rec RPD Analyte Result Limit Level Result Rec Limits RPD Limit mg/kg mg/kg mg/kg mg/kg % % % % Notes Blank (2336023-BLK1) Prepared: 09/05/23 Analyzed: 09/06/23 ND 0.0250 ND Ethylbenzene 0.0250 Toluene ND 0.0250 ND o-Xylene 0.0250 ND p,m-Xylene 0.0500 Total Xylenes ND 0.0250 Surrogate: 4-Bromochlorobenzene-PID 7.65 8.00 95.6 70-130 LCS (2336023-BS1) Prepared: 09/05/23 Analyzed: 09/06/23 5.53 111 70-130 5.00 Benzene 0.0250 Ethylbenzene 5.50 0.0250 5.00 110 70-130 5.59 0.0250 5.00 112 70-130 Toluene 111 o-Xylene 5.53 0.0250 5.00 70-130 11.1 10.0 111 70-130 0.0500 p.m-Xvlene 111 70-130 16.7 15.0 Total Xylenes 0.0250 8.00 95.8 70-130 Surrogate: 4-Bromochlorobenzene-PID 7.67 Matrix Spike (2336023-MS1) Source: E309025-03 Prepared: 09/05/23 Analyzed: 09/06/23 5.02 0.0250 5.00 ND 54-133 Benzene ND 61-133 Ethylbenzene 5.00 0.0250 5.00 100 Toluene 5.05 0.0250 5.00 ND 101 61-130 5.02 ND 100 63-131 5.00 0.0250 o-Xylene p,m-Xylene 10.2 0.0500 10.0 ND 102 63-131 15.2 0.0250 15.0 ND 63-131 Total Xylenes 7.72 70-130 Surrogate: 4-Bromochlorobenzene-PID 8.00

Source: E309025-03

101

102

101

102

102

97.5

54-133

61-133

61-130

63-131

63-131

63-131

70-130

0.637

0.513

0.693

0.425

0.517

0.487

ND

ND

ND

ND

ND

ND



Prepared: 09/05/23 Analyzed: 09/06/23

20

20

20

20

20

20

Matrix Spike Dup (2336023-MSD1)

Surrogate: 4-Bromochlorobenzene-PID

Ethylbenzene Toluene

o-Xylene

p,m-Xylene

Total Xylenes

5.06

5.03

5.09

5.04

10.2

15.3

7.80

0.0250

0.0250

0.0250

0.0250

0.0500

0.0250

5.00

5.00

5.00

5.00

10.0

15.0

8.00

Talon LPE	Project Name: M	Nalaga 4	Reported:
408 W Texas Ave	Project Number: 23	3042-0001	
Artesia NM, 88210	Project Manager: C	Chad Hensley	9/12/2023 1:21:14PM

Artesia NM, 88210		Project Manage	r: Ch	ad Hensley				9/	12/2023 1:21:14PM	
	Nor	Nonhalogenated Organics by EPA 8015D - GRO						Analyst: IY		
Analyte	Result mg/kg	Reporting Limit mg/kg	Spike Level mg/kg	Source Result mg/kg	Rec %	Rec Limits %	RPD %	RPD Limit %	Notes	
Blank (2336023-BLK1)							Prepared: 0	9/05/23 Ana	lyzed: 09/06/23	
Gasoline Range Organics (C6-C10)	ND	20.0								
Surrogate: 1-Chloro-4-fluorobenzene-FID	7.44		8.00		93.0	70-130				
LCS (2336023-BS2)							Prepared: 0	9/05/23 Ana	lyzed: 09/06/23	
Gasoline Range Organics (C6-C10)	48.4	20.0	50.0		96.8	70-130				
Surrogate: 1-Chloro-4-fluorobenzene-FID	7.48		8.00		93.5	70-130				
Matrix Spike (2336023-MS2)				Source:	E309025-	03	Prepared: 0	9/05/23 Ana	lyzed: 09/06/23	
Gasoline Range Organics (C6-C10)	49.2	20.0	50.0	ND	98.4	70-130				
Surrogate: 1-Chloro-4-fluorobenzene-FID	7.43		8.00		92.9	70-130				
Matrix Spike Dup (2336023-MSD2)				Source:	E309025-	03	Prepared: 0	9/05/23 Ana	lyzed: 09/06/23	
Gasoline Range Organics (C6-C10)	52.4	20.0	50.0	ND	105	70-130	6.17	20		
Surrogate: 1-Chloro-4-fluorobenzene-FID	7.51		8.00		93.9	70-130				



Talon LPE	Project Name: Malaga 4	Reported:
408 W Texas Ave	Project Number: 23042-0001	•
Artesia NM, 88210	Project Manager: Chad Hensley	9/12/2023 1:21:14PM

Artesia NM, 88210		Project Manage	r: Ch	ad Hensley				9/1	2/2023 1:21:14PM
Nonhalogenated Organics by EPA 8015D - DRO/ORO Analyst: KM									
Analyte	Result	Reporting Limit	Spike Level	Source Result	Rec	Rec Limits	RPD	RPD Limit	
	mg/kg	mg/kg	mg/kg	mg/kg	%	%	%	%	Notes
Blank (2336060-BLK1)							Prepared: 0	9/06/23 Anal	yzed: 09/09/23
Diesel Range Organics (C10-C28)	ND	25.0							
Dil Range Organics (C28-C36)	ND	50.0							
Surrogate: n-Nonane	50.8		50.0		102	50-200			
LCS (2336060-BS1)							Prepared: 0	9/06/23 Anal	yzed: 09/09/23
Diesel Range Organics (C10-C28)	258	25.0	250		103	38-132			
Surrogate: n-Nonane	46.1		50.0		92.3	50-200			
Matrix Spike (2336060-MS1)				Source:	E309015-0	01	Prepared: 0	9/06/23 Anal	yzed: 09/11/23
Diesel Range Organics (C10-C28)	18200	1250	250	19500	NR	38-132			M4
Surrogate: n-Nonane	46.7		50.0		93.3	50-200			
Matrix Spike Dup (2336060-MSD1)				Source:	E309015-	01	Prepared: 0	9/06/23 Anal	yzed: 09/11/23
Diesel Range Organics (C10-C28)	18400	1250	250	19500	NR	38-132	1.36	20	M4
Surrogate: n-Nonane	46.4		50.0		92.7	50-200			

Talon LPE		Project Name:		alaga 4					Reported:
408 W Texas Ave Artesia NM, 88210		Project Number: Project Manager:		042-0001 had Hensley					9/12/2023 1:21:14PM
		Anions	by EPA 3	00.0/9056 <i>A</i>	A				Analyst: BA
Analyte	Result	Reporting Limit	Spike Level	Source Result	Rec	Rec Limits	RPD	RPD Limit	
	mg/kg	mg/kg	mg/kg	mg/kg	%	%	%	%	Notes
Blank (2336052-BLK1)							Prepared: (09/06/23	Analyzed: 09/08/23
Chloride	ND	20.0							
LCS (2336052-BS1)							Prepared: (09/06/23	Analyzed: 09/08/23
Chloride	255	20.0	250		102	90-110			
Matrix Spike (2336052-MS1)				Source:	E309024-2	21	Prepared: (09/06/23	Analyzed: 09/08/23
Chloride	869	100	250	608	104	80-120			
Matrix Spike Dup (2336052-MSD1)				Source:	E309024-2	21	Prepared: (09/06/23	Analyzed: 09/08/23
Chloride	883	100	250	608	110	80-120	1.54	20	

QC Summary Report Comment:

Calculations are based off of the raw (non-rounded) data. However, for reporting purposes all QC data is rounded to three significant figures. Therefore, hand calculated values may differ slightly.



Definitions and Notes

ſ	Talon LPE	Project Name:	Malaga 4	
l	408 W Texas Ave	Project Number:	23042-0001	Reported:
١	Artesia NM, 88210	Project Manager:	Chad Hensley	09/12/23 13:21

M4 Matrix spike recovery value is suspect since the analyte concentration in the sample is disproportionate to the spike level. The

associated LCS spike recovery was acceptable.

ND Analyte NOT DETECTED at or above the reporting limit

NR Not Reported

RPD Relative Percent Difference

DNI Did Not Ignite

Note (1): Methods marked with ** are non-accredited methods.

Note (2): Soil data is reported on an "as received" weight basis, unless reported otherwise.



Project Information
Client: Talon LPE

Chain of Custody

Page	+	of_ <u>Q</u> _	Received by OCD: 9/29/2023 2:36:43 PM
EF	PA Pi	ogram	0
C۷	VA	SDWA	8
		RCRA	2
			%
Sta	ite		92
5	ΑZ	TX	S .
			ن
Rem	arks		6:43
	-		PM

Client: Ta	ion L	ΣĒ							Bill To		4.5		L	ab Us	e Onl	V	. Salah in l			T/	AT		EPA P	ogram
ProjectM							- 1 Ta	Attention:			Lab	wo	#		Job N	lum			2D	3D		ndard	CWA	SDWA
<u>Project N</u>	lanage	r:						Address:			LE:	30°	102	5	23	742	·0001				х			
Address:							1.	City, State, Zip									nd Meth							RCRA
City, Stat	e, Zip	Artes	sia, NM 8	8210				Phone:				þ												
Phone:	75-746	-876	8					Email:			1	80	ŀ		1				1				State	
Email: c	hensley	@ta	lonipe.co	m			4.7					80	=	اها		8		ξ		╽╻╽		NM CO	UT AZ	TX
Report d	ue by:											8	/8021	8260	9	8		- 1		논		X		
Time Sampled	Date Sample	d	Matrix	No. Contai		Sample ID				Lab Number		TPH GRO/DRO/ORO by	BTEX by	VOC by	Metals 6010	Chloride 300.0		BGDOC		врос			Remarks	
10:01	8-31-	23 9	soil	1		C-1 6'	1			1		X	X			X								_
10:07	\perp					C-2			· · · · · · · · · · · · · · · · · · ·	2		\prod												
1611				Ц		C-3				3		Ц				Ш								
16:14						C-4				4		Ш												
1015						C-5				5						Ш								
1019						C-6	-			9						Ш								
1031				Ш		SW-1				7														
1036						SW-2				8														
644						SW-3				9													_	
1049			<u>ــــــــــــــــــــــــــــــــــــ</u>	1	,	SW-4				10		1	- 1			L					ı			
Addition	al Inst	ructi	ions:																					
						tity of this sample. ay be grounds for l			or intentionally mislabelling in the property of the property													n ice the day th ubsequent day		d or received
Relinquish	d by: (s	ignat	ure)		Date 9	1/23 Time	182		ignature)	Date 9-1-6	23	Time		0	Recei	ived	on ice:		ab U:	se On	ly			
Relinquish		_4	Jan .		Date.	1.23 Time	8 3:	Received by: (S	Mostan Marken	Q. /. 2	23	Time	84	Š	T1.			T2				тз		
Relinguish	Her	,	נדעון)		Date Q.	2.23 6	711	5 Received by (s	u Man	9/5/2	3	Time	15	•	AVG :	Tem	p °C	1						
						ueous, O - Other				Container		e: g -	glass,	p - pc	ly/pla	stic,	ag - ami	ber gla						
Note: Sam	ples are	disca	rded 30 d	lays aft	er res	ults are reported	unle	ss other arrangements	are made. Hazardous												eport	for the anal	ysis of the a	bove
									iability of the laborators												-		-	

envirotech 83

Project Manager: E309025 23042.000 x	Project In	formatio	n									Chain	of Cus	stody	/													Page <u>•</u>	2_of_
Address: 408 W. Texas Ave (ItV. State, Zip Artella, Min 88210 Phone: Email: Email: Determination Date Sumple							A	ttentic	on:		Bill To				Lab	WO#		14.00	Job	Numl		1	LD 2	D		Stand	ard		Program
City, State, Zip Artesia, NM 88210 Phone: 575-48-5768 Email: chemsley@talonipe.com Report due by: Time Sampled Sampled Matrix Commons Sample ID Lab Number Lab Number Lab Number Lab Number Lab Number Additional Instructions: Simples of the validity and authenticity of this sample. I am aware that tampering with or intentionally middle-filing the sample location, Simples requiring themsel preversion must be recolved on late the tay bey are assembled or need according to the sample of the s	Project M	anager:					1 1-								E?	<u> 202</u>	SO								×				
Phone: 575-746-8768 Email: demander semantic contains a sample ID Lab Number Remarks Remarks							1 1			<u>ip</u>		-		_		_	- 1		Analy	sis an	d Met	hod				_	o vigis i i		RCRA
Additional Instructions: 1, (field sampler), attent to the validity and authenticity of this sample. I am aware that tampering with or intentionally mislabelling the sample location, asked on ice with the sample of the sample	City, State	75-746-87	'68	0210			1									(S)										<u> </u>		Chaha	
Additional Instructions: 1, (field sampler), attent to the validity and authenticity of this sample. I am aware that tampering with or intentionally mislabelling the sample location, asked on ice with the sample of the sample						•		Hall:					-			ļē,				ا ہ	ļ		٦			NIN	ما دما		7 T T V T
Additional Instructions: 1, (field sampler), attent to the validity and authenticity of this sample. I am aware that tampering with or intentionally mislabelling the sample location, asked on ice with the sample of the sample						-										ğ	8021	260	99	98		- 1			¥	V	100	01 AZ	- '^ -
Additional Instructions: I, (field sampler), attest to the validity and authenticity of this sample. I am aware that tampering with or intentionally mislabelling the sample location, asked in ice at an any tamp above 0 but lass than 6°C on subsequent days. Relinquished by (Signature) Time Received by (Signature) Time Received by (Signature) Time Received by (Signature) Date 1.7.23 Time Date 1.7.24 Time Date 1.7.25 Time Date 1.7.26	Time	Date	Matrix		Sample I	D	1									TPH GRC 8015	втех by	VOC by 8	Metals 6	Chloride			верос		В			Remark	<u> </u>
I, (field sampler), attest to the validity and authenticity of this sample. I am aware that tampering with or intentionally mislabelling the sample location, date or time of collection is considered fraud and may be grounds for legal action. Relinquished by: (Signature) Date 9.1.23 Time Received by: (Signature) Date 11 T2 T3 T3	७९०	8-31-23	soil	1	SW-5	5							//			X	Х			Х									
I, (field sampler), attest to the validity and authenticity of this sample. I am aware that tampering with or intentionally mislabelling the sample location, date or time of collection is considered fraud and may be grounds for legal action. Relinquished by: (Signature) Date 9 1 23 Time Received by: (Signature) Date 9 1 2 Time Received by: (Signature) Date 9 1 2 Time 1 2 Time 1 3 Time Received by: (Signature) Date 9 1 2 Time 1 3 Time Received by: (Signature) Date 1 Time 1 Ti																													
I, (field sampler), attest to the validity and authenticity of this sample. I am aware that tampering with or intentionally mislabelling the sample location, date or time of collection is considered fraud and may be grounds for legal action. Relinquished by: (Signature) Date 9.1.23 Time Received by: (Signature) Date 11 T2 T3 T3		_											: .	-3,														_	
I, (field sampler), attest to the validity and authenticity of this sample. I am aware that tampering with or intentionally mislabelling the sample location, date or time of collection is considered fraud and may be grounds for legal action. Relinquished by: (Signature) Date 9.1.23 Time Received by: (Signature) Date Time Tim														- 4															
I, (field sampler), attest to the validity and authenticity of this sample. I am aware that tampering with or intentionally mislabelling the sample location, date or time of collection is considered fraud and may be grounds for legal action. Relinquished by: (Signature) Date Time Received by: (Signature) Time Received by: (Signature) Time Received by: (Signature) Time Time Received by: (Signature) Time Received by: (Signature) Time Received by: (Signature) Time Received by: (Signature) Time T														å													_		
I, (field sampler), attest to the validity and authenticity of this sample. I am aware that tampering with or intentionally mislabelling the sample location, date or time of collection is considered fraud and may be grounds for legal action. Relinquished by: (Signature) Date 1 Time Received by: (Signature) Date 1 Time																													
I, (field sampler), attest to the validity and authenticity of this sample. I am aware that tampering with or intentionally mislabelling the sample location, date or time of collection is considered fraud and may be grounds for legal action. Relinquished by: (Signature) Date Time Received by: (Signature) Time														Į.															
I, (field sampler), attest to the validity and authenticity of this sample. I am aware that tampering with or intentionally mislabelling the sample location, date or time of collection is considered fraud and may be grounds for legal action. Relinquished by: (Signature) Date 1 Time Received by: (Signature) Date 1 Time							_						4																
I, (field sampler), attest to the validity and authenticity of this sample. I am aware that tampering with or intentionally mislabelling the sample location, date or time of collection is considered fraud and may be grounds for legal action. Relinquished by: (Signature) Date Time Received by: (Signature) Time Received by: (Signature) Time Received by: (Signature) Time Time Received by: (Signature) Time Received by: (Signature) Time Received by: (Signature) Time Received by: (Signature) Time T																													
I, (field sampler), attest to the validity and authenticity of this sample. I am aware that tampering with or intentionally mislabelling the sample location, date or time of collection is considered fraud and may be grounds for legal action. Relinquished by: (Signature) Date 1 Time Received by: (Signature) Date 1 Time																													
date or time of collection is considered fraud and may be grounds for legal action. Relinquished by: (Signature) Date 91/23 Time Received by: (Signature) Packed in ice at an avg temp above 0 but less than 6°C on subsequent days. Packed in ice at an avg temp above 0 but less than 6°C on subsequent days. Packed in ice at an avg temp above 0 but less than 6°C on subsequent days. Time 91/23 Time Received by: (Signature) Packed in ice at an avg temp above 0 but less than 6°C on subsequent days. Received by: (Signature) Packed in ice at an avg temp above 0 but less than 6°C on subsequent days. Packed in ice at an avg temp above 0 but less than 6°C on subsequent days. Time 1/20 N Received by: (Signature) Packed in ice at an avg temp above 0 but less than 6°C on subsequent days. Packed in ice at an avg temp above 0 but less than 6°C on subsequent days. Packed in ice at an avg temp above 0 but less than 6°C on subsequent days. Packed in ice at an avg temp above 0 but less than 6°C on subsequent days.	Addition	al Instruc	tions:																										
Relinquished by: (Signature) Date 91.23 Time Received by: (Signature) Pate 91.23 Time Received on ice: 17.1 Time Time Time Time Received by: (Signature) Received by: (Signature) Pate 12.2 Time Received by: (Signature) Pate 12.2 Time Time Time Time Time Time Time Time		••	•		-	•			amperir	-		nally mislabel	ling the s	ample	locatio	on,													oled or receive
Reclinquished by: (Signature) Date 1: 23 735 Received by: (Signature) Date 1: Time Received by: (Signature) Date Time				Date	, ,	Time		Rec	ceived			1	Date q.	1.7	ノて		Y 7	_		- da			Lab	Use			**************************************		
Rety duished by (signature) Date Time Received by (signature) Date Time	Relinquishe	ed by: (Sign	eture)	Date		Time		. lRed	celyed/	by: (Sign	ature	nerso	_	/. ~	23	Time	<u>, ,</u>	<u>~</u> くく	T1	ived	OH ICE	;.	رس اس	IN		Т2			
Wilden I Color	Returquishe	ed by Sign	ature)	Date	•	Time			yed I	by (Sign:				-12	<u></u> 3	Time	15		Δ\/C	Tem	o °C	4			<u> </u>	<u>13</u>			
Sample Matrix: S - Soil, Sd - Solid, Sg - Sludge, A - Aqueous, O - Other Container Type: g - glass, p - poly/plastic, ag - amber glass, v - VOA	Sample Mati	rix: \$ - Soil. S e						- 🗸	<u></u>				Cont	ainer	Type	<u>. () `</u> ∷ g - ₽	lass.					nber	glass	v - V	/OA	<u> </u>		Algorithms (Algorithms)	· · · · · · · · · · · · · · · · · · ·



Printed: 9/5/2023 1:04:47PM

Envirotech Analytical Laboratory

Sample Receipt Checklist (SRC)

Instructions: Please take note of any NO checkmarks.

If we receive no response concerning these items within 24 hours of the date of this notice, all the samples will be analyzed as requested.

Client:	Talon LPE	Date Received:	09/05/23	08:15	Work Order ID:	E309025
Phone:	(575) 746-8768	Date Logged In:	09/05/23	10:31	Logged In By:	Caitlin Mars
Email:	chensley@talonlpe.com	Due Date:	09/11/23	17:00 (4 day TAT)		
Chain a	f Custody (COC)					
			Yes			
	the sample ID match the COC? The number of samples per sampling site location match.	th the COC				
	samples dropped off by client or carrier?		Yes Yes	Carrier: Courier		
	ne COC complete, i.e., signatures, dates/times, request	ed analyses?	Yes	Carrier. <u>Courier</u>		
	all samples received within holding time?		Yes			
	Note: Analysis, such as pH which should be conducted in i.e, 15 minute hold time, are not included in this disucssion				Comment	s/Resolution
	<u> Turn Around Time (TAT)</u>					
	e COC indicate standard TAT, or Expedited TAT?		Yes			
Sample						
	sample cooler received?		Yes			
•	was cooler received in good condition?		Yes			
	ne sample(s) received intact, i.e., not broken?		Yes			
	custody/security seals present?		No			
11. If yes	s, were custody/security seals intact?		NA			
	he sample received on ice? If yes, the recorded temp is 4°C, i Note: Thermal preservation is not required, if samples are minutes of sampling visible ice, record the temperature. Actual sample	received w/i 15	Yes <u>C</u>			
Sample	<u>Container</u>	_				
	aqueous VOC samples present?		No			
15. Are \	VOC samples collected in VOA Vials?		NA			
16. Is the	e head space less than 6-8 mm (pea sized or less)?		NA			
17. Was	a trip blank (TB) included for VOC analyses?		NA			
18. Are 1	non-VOC samples collected in the correct containers?		Yes			
19. Is the	appropriate volume/weight or number of sample contained	ers collected?	Yes			
Field La	<u>bel</u>					
	field sample labels filled out with the minimum infor	mation:				
	Sample ID?		Yes			
	Date/Time Collected? Collectors name?		Yes			
	Preservation		No			
	the COC or field labels indicate the samples were pre-	eserved?	No			
	sample(s) correctly preserved?		NA			
	o filteration required and/or requested for dissolved mo	etals?	No			
	ase Sample Matrix					
	the sample have more than one phase, i.e., multiphas	e?	No			
	s, does the COC specify which phase(s) is to be analyze		NA			
	ract Laboratory		1111			
	samples required to get sent to a subcontract laborator	a9	No			
	a subcontract laboratory specified by the client and if		NA	Subcontract Lab: na		
Client I	<u>nstruction</u>					
						_



August 16, 2023

CHAD HENSLEY

TALON LPE

408 W. TEXAS AVE.

ARTESIA, NM 88210

RE: MATADOR MALAGA SWD #004

Enclosed are the results of analyses for samples received by the laboratory on 08/10/23 13:30.

Cardinal Laboratories is accredited through Texas NELAP under certificate number T104704398-22-15. Accreditation applies to drinking water, non-potable water and solid and chemical materials. All accredited analytes are denoted by an asterisk (*). For a complete list of accredited analytes and matrices visit the TCEQ website at www.tceq.texas.gov/field/ga/lab accred certif.html.

Cardinal Laboratories is accreditated through the State of Colorado Department of Public Health and Environment for:

Method EPA 552.2 Haloacetic Acids (HAA-5)
Method EPA 524.2 Total Trihalomethanes (TTHM)
Method EPA 524.4 Regulated VOCs (V1, V2, V3)

Accreditation applies to public drinking water matrices.

Celey D. Keene

This report meets NELAP requirements and is made up of a cover page, analytical results, and a copy of the original chain-of-custody. If you have any questions concerning this report, please feel free to contact me.

Sincerely,

Celey D. Keene

Lab Director/Quality Manager



Analytical Results For:

TALON LPE
CHAD HENSLEY
408 W. TEXAS AVE.
ARTESIA NM, 88210
Fax To: (575) 745-8905

Received: 08/10/2023 Sampling Date: 08/08/2023

Reported: 08/16/2023 Sampling Type: Soil

Project Name: MATADOR MALAGA SWD #004 Sampling Condition: Cool & Intact
Project Number: 702520.067.01 Sample Received By: Shalyn Rodriguez

Project Location: EDDY

Sample ID: S - 1 1' (H234306-01)

BTEX 8021B	mg/	'kg	Analyze	d By: MS					
Analyte	Result	Reporting Limit	Analyzed	Method Blank	BS	% Recovery	True Value QC	RPD	Qualifier
Benzene*	<0.050	0.050	08/15/2023	ND	2.01	101	2.00	0.732	
Toluene*	<0.050	0.050	08/15/2023	ND	1.91	95.5	2.00	1.05	
Ethylbenzene*	<0.050	0.050	08/15/2023	ND	1.96	97.8	2.00	0.213	
Total Xylenes*	<0.150	0.150	08/15/2023	ND	5.88	98.1	6.00	0.294	
Total BTEX	<0.300	0.300	08/15/2023	ND					
Surrogate: 4-Bromofluorobenzene (PID	99.2	% 71.5-13	4						
Chloride, SM4500CI-B	mg/	'kg	Analyze	d By: AC					
Analyte	Result	Reporting Limit	Analyzed	Method Blank	BS	% Recovery	True Value QC	RPD	Qualifier
Chloride	256	16.0	08/14/2023	ND	416	104	400	3.77	

Cardinal Laboratories *=Accredited Analyte

PLEASE NOTE: Liability and Damages. Cardinal's liability and client's exclusive remedy for any claim arising, whether based in contract or tort, shall be limited to the amount paid by client for analyses. All claims, including those for negligence and any other cause whistoever shall be deemed waived unless made in writing and received by Cardinal within thirty (30) days after completion of the applicable service. In no event shall Cardinal be liable for incidental or consequential damages, including, without limitation, business interruptions, loss of use, or loss of profits incurred by client, its subsidiaries, affiliates or successors arising out of or related to the performance of the services hereunder by Cardinal, regardless of whether such claim is based upon any of the above stated reasons or otherwise. Results related only to the samples identified above. This report shall not be reproduced except in full with written approval of Cardinal Laboratories.

Celey D. Keine



Analytical Results For:

TALON LPE
CHAD HENSLEY
408 W. TEXAS AVE.
ARTESIA NM, 88210
Fax To: (575) 745-8905

Received: 08/10/2023 Sampling Date: 08/08/2023

Reported: 08/16/2023 Sampling Type: Soil

Project Name: MATADOR MALAGA SWD #004 Sampling Condition: Cool & Intact
Project Number: 702520.067.01 Sample Received By: Shalyn Rodriguez

Project Location: EDDY

mg/kg

Sample ID: S - 1 2' (H234306-02)

BTEX 8021B

98.3 % mg/k Result		Analyzed	d By: AC Method Blank	BS	% Recovery	True Value QC	RPD	Qualifier
			d By: AC					
98.3 %	71.5-134	1						
0.300	0.300	08/15/2023	ND					
0.150	0.150	08/15/2023	ND	5.88	98.1	6.00	0.294	
0.050	0.050	08/15/2023	ND	1.96	97.8	2.00	0.213	
0.050	0.050	08/15/2023	ND	1.91	95.5	2.00	1.05	
0.050	0.050	08/15/2023	ND	2.01	101	2.00	0.732	
Result	Reporting Limit	Analyzed	Method Blank	BS	% Recovery	True Value QC	RPD	Qualifier
	Result 0.050 0.050 0.050 0.050	0.050	Result Reporting Limit Analyzed 0.050 0.050 08/15/2023 0.050 0.050 08/15/2023 0.050 0.050 08/15/2023 0.150 0.150 08/15/2023	Result Reporting Limit Analyzed Method Blank 0.050 0.050 08/15/2023 ND 0.050 0.050 08/15/2023 ND 0.050 0.050 08/15/2023 ND 0.150 0.150 08/15/2023 ND	Result Reporting Limit Analyzed Method Blank BS 0.050 0.050 08/15/2023 ND 2.01 0.050 0.050 08/15/2023 ND 1.91 0.050 0.050 08/15/2023 ND 1.96 0.150 0.150 08/15/2023 ND 5.88	Result Reporting Limit Analyzed Method Blank BS % Recovery 0.050 0.050 08/15/2023 ND 2.01 101 0.050 0.050 08/15/2023 ND 1.91 95.5 0.050 0.050 08/15/2023 ND 1.96 97.8 0.150 0.150 08/15/2023 ND 5.88 98.1	Result Reporting Limit Analyzed Method Blank BS % Recovery True Value QC 0.050 0.050 08/15/2023 ND 2.01 101 2.00 0.050 0.050 08/15/2023 ND 1.91 95.5 2.00 0.050 0.050 08/15/2023 ND 1.96 97.8 2.00 0.150 0.150 08/15/2023 ND 5.88 98.1 6.00	Result Reporting Limit Analyzed Method Blank BS % Recovery True Value QC RPD 0.050 0.050 08/15/2023 ND 2.01 101 2.00 0.732 0.050 0.050 08/15/2023 ND 1.91 95.5 2.00 1.05 0.050 0.050 08/15/2023 ND 1.96 97.8 2.00 0.213 0.150 0.150 08/15/2023 ND 5.88 98.1 6.00 0.294

Analyzed By: MS

Cardinal Laboratories *=Accredited Analyte

PLEASE NOTE: Liability and Damages. Cardinal's liability and client's exclusive remedy for any claim arising, whether based in contract or tort, shall be limited to the amount paid by client for analyses. All claims, including those for negligence and any other cause whistoever shall be deemed waived unless made in writing and received by Cardinal within thirty (30) days after completion of the applicable service. In no event shall Cardinal be liable for incidental or consequential damages, including, without limitation, business interruptions, loss of use, or loss of profits incurred by client, its subsidiaries, affiliates or successors arising out of or related to the performance of the services hereunder by Cardinal, regardless of whether such claim is based upon any of the above stated reasons or otherwise. Results relate only to the samples identified above. This report shall not be reproduced except in full with written approval of Cardinal Laboratories.

Celeg D. Keene



Analytical Results For:

TALON LPE
CHAD HENSLEY
408 W. TEXAS AVE.
ARTESIA NM, 88210
Fax To: (575) 745-8905

Received: 08/10/2023 Sampling Date: 08/08/2023

Reported: 08/16/2023 Sampling Type: Soil

Project Name: MATADOR MALAGA SWD #004 Sampling Condition: Cool & Intact
Project Number: 702520.067.01 Sample Received By: Shalyn Rodriguez

Project Location: EDDY

Sample ID: S - 1 3' (H234306-03)

BTEX 8021B	mg	/kg	Analyze	d By: MS					
Analyte	Result	Reporting Limit	Analyzed	Method Blank	BS	% Recovery	True Value QC	RPD	Qualifier
Benzene*	<0.050	0.050	08/15/2023	ND	2.01	101	2.00	0.732	
Toluene*	<0.050	0.050	08/15/2023	ND	1.91	95.5	2.00	1.05	
Ethylbenzene*	<0.050	0.050	08/15/2023	ND	1.96	97.8	2.00	0.213	
Total Xylenes*	<0.150	0.150	08/15/2023	ND	5.88	98.1	6.00	0.294	
Total BTEX	<0.300	0.300	08/15/2023	ND					
Surrogate: 4-Bromofluorobenzene (PID	96.6	% 71.5-13	4						
Chloride, SM4500Cl-B	mg,	/kg	Analyze	d By: AC					
Analyte	Result	Reporting Limit	Analyzed	Method Blank	BS	% Recovery	True Value QC	RPD	Qualifier
Chloride	400	16.0	08/14/2023	ND	416	104	400	3.77	
TPH 8015M	mg,	/kg	Analyze	d By: MS					
Analyte	Result	Reporting Limit	Analyzed	Method Blank	BS	% Recovery	True Value QC	RPD	Qualifier
GRO C6-C10*	<10.0	10.0	08/14/2023	ND	172	86.0	200	4.87	
DRO >C10-C28*	<10.0	10.0	08/14/2023	ND	165	82.3	200	0.217	
EXT DRO >C28-C36	<10.0	10.0	08/14/2023	ND					
Surrogate: 1-Chlorooctane	104	% 48.2-13	4						
Surrogate: 1-Chlorooctadecane	118	% 49.1-14	8						

Cardinal Laboratories

*=Accredited Analyte

PLEASE NOTE: Liability and Damages. Cardinal's liability and client's exclusive remedy for any claim arising, whether based in contract or tort, shall be limited to the amount paid by client for analyses. All claims, including those for negligence and any other cause whistoever shall be deemed waived unless made in writing and received by Cardinal within thirty (30) days after completion of the applicable service. In no event shall Cardinal be liable for incidental or consequential damages, including, without limitation, business interruptions, loss of use, or loss of profits incurred by client, its subsidiaries, affiliates or successors arising out of or related to the performance of the services hereunder by Cardinal, regardless of whether such claim is based upon any of the above stated reasons or otherwise. Results relate only to the samples identified above. This report shall not be reproduced except in full with written approval of Cardinal Laboratories.

Celeg & Frence



Analytical Results For:

TALON LPE **CHAD HENSLEY** 408 W. TEXAS AVE. ARTESIA NM, 88210 Fax To: (575) 745-8905

Received: 08/10/2023 Sampling Date: 08/08/2023

Reported: 08/16/2023 Sampling Type: Soil

Project Name: MATADOR MALAGA SWD #004 Sampling Condition: Cool & Intact Sample Received By: Project Number: 702520.067.01 Shalyn Rodriguez

Project Location: **EDDY**

Sample ID: S - 1 4' (H234306-04)

BTEX 8021B	mg/	/kg	Analyze	d By: MS					
Analyte	Result	Reporting Limit	Analyzed	Method Blank	BS	% Recovery	True Value QC	RPD	Qualifier
Benzene*	<0.050	0.050	08/15/2023	ND	2.01	101	2.00	0.732	
Toluene*	<0.050	0.050	08/15/2023	ND	1.91	95.5	2.00	1.05	
Ethylbenzene*	<0.050	0.050	08/15/2023	ND	1.96	97.8	2.00	0.213	
Total Xylenes*	<0.150	0.150	08/15/2023	ND	5.88	98.1	6.00	0.294	
Total BTEX	<0.300	0.300	08/15/2023	ND					
Surrogate: 4-Bromofluorobenzene (PID	98.7	% 71.5-13	4						
Chloride, SM4500Cl-B	mg/	/kg	Analyze	d By: AC					
Analyte	Result	Reporting Limit	Analyzed	Method Blank	BS	% Recovery	True Value QC	RPD	Qualifier
Chloride	256	16.0	08/14/2023	ND	416	104	400	3.77	
TPH 8015M	mg/	/kg	Analyze	d By: MS					
Analyte	Result	Reporting Limit	Analyzed	Method Blank	BS	% Recovery	True Value QC	RPD	Qualifier
GRO C6-C10*	<10.0	10.0	08/14/2023	ND	172	86.0	200	4.87	
DRO >C10-C28*	<10.0	10.0	08/14/2023	ND	165	82.3	200	0.217	
EXT DRO >C28-C36	<10.0	10.0	08/14/2023	ND					
Surrogate: 1-Chlorooctane	97.6	% 48.2-13	4						
Surrogate: 1-Chlorooctadecane	110 9	% 49.1-14	8						

Cardinal Laboratories *=Accredited Analyte

PLEASE NOTE: Liability and Damages. Cardinal's liability and client's exclusive remedy for any claim arising, whether based in contract or tort, shall be limited to the amount paid by client for analyses. All claims, including those for negligence and any other cause whatsoever shall be deemed waived unless made in writing and received by Cardinal within thirty (30) days after completion of the applicable service. In no event shall Cardinal be liable for incidental or consequential damages, including, without limitation, business interruptions, loss of use, or loss of profits incurred by client, its subsidiaries, affiliates or successors arising out of or related to the performance of the services hereunder by Cardinal, regardless of whether such claim is based upon any of the above stated reasons or otherwise. Results relate only to the samples identified above. This report shall not be reproduced except in full with written approval of Cardinal Laboratories.

Celey D. Keene



Analytical Results For:

TALON LPE **CHAD HENSLEY** 408 W. TEXAS AVE. ARTESIA NM, 88210

Fax To: (575) 745-8905

Received: 08/10/2023 Sampling Date: 08/08/2023

Reported: 08/16/2023 Sampling Type: Soil

Project Name: MATADOR MALAGA SWD #004 Sampling Condition: Cool & Intact Sample Received By: Project Number: 702520.067.01 Shalyn Rodriguez

Project Location: **EDDY**

Sample ID: S - 2 1' (H234306-05)

BTEX 8021B	mg	'kg	Analyze	d By: MS					
Analyte	Result	Reporting Limit	Analyzed	Method Blank	BS	% Recovery	True Value QC	RPD	Qualifier
Benzene*	<0.050	0.050	08/15/2023	ND	2.01	101	2.00	0.732	
Toluene*	<0.050	0.050	08/15/2023	ND	1.91	95.5	2.00	1.05	
Ethylbenzene*	<0.050	0.050	08/15/2023	ND	1.96	97.8	2.00	0.213	
Total Xylenes*	<0.150	0.150	08/15/2023	ND	5.88	98.1	6.00	0.294	
Total BTEX	<0.300	0.300	08/15/2023	ND					
Surrogate: 4-Bromofluorobenzene (PID	97.6	% 71.5-13	4						
Chloride, SM4500CI-B	mg,	'kg	Analyze	d By: AC					
Analyte	Result	Reporting Limit	Analyzed	Method Blank	BS	% Recovery	True Value QC	RPD	Qualifier
Chloride	528	16.0	08/14/2023	ND	416	104	400	3.77	
TPH 8015M	mg,	/kg	Analyze	d By: MS					
Analyte	Result	Reporting Limit	Analyzed	Method Blank	BS	% Recovery	True Value QC	RPD	Qualifier
GRO C6-C10*	<10.0	10.0	08/14/2023	ND	172	86.0	200	4.87	
DRO >C10-C28*	<10.0	10.0	08/14/2023	ND	165	82.3	200	0.217	
EXT DRO >C28-C36	<10.0	10.0	08/14/2023	ND					
Surrogate: 1-Chlorooctane	94.8	% 48.2-13	4						
Surrogate: 1-Chlorooctadecane	107	% 49.1-14	8						

Cardinal Laboratories *=Accredited Analyte

PLEASE NOTE: Liability and Damages. Cardinal's liability and client's exclusive remedy for any claim arising, whether based in contract or tort, shall be limited to the amount paid by client for analyses. All claims, including those for negligence and any other cause whatsoever shall be deemed waived unless made in writing and received by Cardinal within thirty (30) days after completion of the applicable service. In no event shall Cardinal be liable for incidental or consequential damages, including, without limitation, business interruptions, loss of use, or loss of profits incurred by client, its subsidiaries, affiliates or successors arising out of or related to the performance of the services hereunder by Cardinal, regardless of whether such claim is based upon any of the above stated reasons or otherwise. Results relate only to the samples identified above. This report shall not be reproduced except in full with written approval of Cardinal Laboratories.

Celey D. Keene



Analytical Results For:

TALON LPE
CHAD HENSLEY
408 W. TEXAS AVE.
ARTESIA NM, 88210
Fax To: (575) 745-8905

Received: 08/10/2023 Sampling Date: 08/08/2023

Reported: 08/16/2023 Sampling Type: Soil

Project Name: MATADOR MALAGA SWD #004 Sampling Condition: Cool & Intact
Project Number: 702520.067.01 Sample Received By: Shalyn Rodriguez

Analyzed By: MS

Project Location: EDDY

mg/kg

Sample ID: S - 3 1' (H234306-06)

BTEX 8021B

DILX GOZID	mg/	, kg	Andryzo	u by. 1-15					
Analyte	Result	Reporting Limit	Analyzed	Method Blank	BS	% Recovery	True Value QC	RPD	Qualifier
Benzene*	<0.050	0.050	08/15/2023	ND	2.01	101	2.00	0.732	
Toluene*	<0.050	0.050	08/15/2023	ND	1.91	95.5	2.00	1.05	
Ethylbenzene*	<0.050	0.050	08/15/2023	ND	1.96	97.8	2.00	0.213	
Total Xylenes*	<0.150	0.150	08/15/2023	ND	5.88	98.1	6.00	0.294	
Total BTEX	<0.300	0.300	08/15/2023	ND					
Surrogate: 4-Bromofluorobenzene (PID	97.3	% 71.5-13	4						
Chloride, SM4500Cl-B	mg,	/kg	Analyze	d By: AC					
Analyte	Result	Reporting Limit	Analyzed	Method Blank	BS	% Recovery	True Value QC	RPD	Qualifier
Chloride	208	16.0	08/14/2023	ND	416	104	400	3.77	
TPH 8015M	mg,	/kg	Analyze	d By: MS					
Analyte	Result	Reporting Limit	Analyzed	Method Blank	BS	% Recovery	True Value QC	RPD	Qualifier
GRO C6-C10*	<10.0	10.0	08/14/2023	ND	172	86.0	200	4.87	
DRO >C10-C28*	<10.0	10.0	08/14/2023	ND	165	82.3	200	0.217	
EXT DRO >C28-C36	<10.0	10.0	08/14/2023	ND					
Surrogate: 1-Chlorooctane	91.3	% 48.2-13	4						
Surrogate: 1-Chlorooctadecane	105	% 49.1-14	8						

Cardinal Laboratories *=Accredited Analyte

PLEASE NOTE: Liability and Damages. Cardinal's liability and client's exclusive remedy for any claim arising, whether based in contract or tort, shall be limited to the amount paid by client for analyses. All claims, including those for negligence and any other cause whistoever shall be deemed waived unless made in writing and received by Cardinal within thirty (30) days after completion of the applicable service. In no event shall Cardinal be liable for incidental or consequential damages, including, without limitation, business interruptions, loss of use, or loss of profits incurred by client, its subsidiaries, affiliates or successors arising out of or related to the performance of the services hereunder by Cardinal, regardless of whether such claim is based upon any of the above stated reasons or otherwise. Results relate only to the samples identified above. This report shall not be reproduced except in full with written approval of Cardinal Laboratories.

Celey D. Keene



Analytical Results For:

TALON LPE **CHAD HENSLEY** 408 W. TEXAS AVE. ARTESIA NM, 88210 Fax To: (575) 745-8905

Received: 08/10/2023 Sampling Date: 08/08/2023

Reported: 08/16/2023 Sampling Type: Soil

Project Name: MATADOR MALAGA SWD #004 Sampling Condition: Cool & Intact Sample Received By: Project Number: 702520.067.01 Shalyn Rodriguez

Project Location: **EDDY**

Sample ID: S - 4 1' (H234306-07)

BTEX 8021B	mg/	kg	Analyze	d By: MS					
Analyte	Result	Reporting Limit	Analyzed	Method Blank	BS	% Recovery	True Value QC	RPD	Qualifier
Benzene*	<0.050	0.050	08/15/2023	ND	2.01	101	2.00	0.732	
Toluene*	<0.050	0.050	08/15/2023	ND	1.91	95.5	2.00	1.05	
Ethylbenzene*	<0.050	0.050	08/15/2023	ND	1.96	97.8	2.00	0.213	
Total Xylenes*	<0.150	0.150	08/15/2023	ND	5.88	98.1	6.00	0.294	
Total BTEX	<0.300	0.300	08/15/2023	ND					
Surrogate: 4-Bromofluorobenzene (PID	98.3	% 71.5-13	4						
Chloride, SM4500Cl-B	mg/	kg	Analyze	d By: AC					
Analyte	Result	Reporting Limit	Analyzed	Method Blank	BS	% Recovery	True Value QC	RPD	Qualifier
Chloride	112	16.0	08/14/2023	ND	416	104	400	0.00	
TPH 8015M	mg/	'kg	Analyze	d By: MS					
Analyte	Result	Reporting Limit	Analyzed	Method Blank	BS	% Recovery	True Value QC	RPD	Qualifier
GRO C6-C10*	<10.0	10.0	08/14/2023	ND	172	86.0	200	4.87	
DRO >C10-C28*	<10.0	10.0	08/14/2023	ND	165	82.3	200	0.217	
EXT DRO >C28-C36	<10.0	10.0	08/14/2023	ND					
Surrogate: 1-Chlorooctane	89.6	% 48.2-13	4						
Surrogate: 1-Chlorooctadecane	99.8	% 49.1-14	8						

Cardinal Laboratories *=Accredited Analyte

PLEASE NOTE: Liability and Damages. Cardinal's liability and client's exclusive remedy for any claim arising, whether based in contract or tort, shall be limited to the amount paid by client for analyses. All claims, including those for negligence and any other cause whatsoever shall be deemed waived unless made in writing and received by Cardinal within thirty (30) days after completion of the applicable service. In no event shall Cardinal be liable for incidental or consequential damages, including, without limitation, business interruptions, loss of use, or loss of profits incurred by client, its subsidiaries, affiliates or successors arising out of or related to the performance of the services hereunder by Cardinal, regardless of whether such claim is based upon any of the above stated reasons or otherwise. Results relate only to the samples identified above. This report shall not be reproduced except in full with written approval of Cardinal Laboratories.

Celey D. Keene



Analytical Results For:

TALON LPE
CHAD HENSLEY
408 W. TEXAS AVE.
ARTESIA NM, 88210
Fax To: (575) 745-8905

Received: 08/10/2023 Sampling Date: 08/08/2023

Reported: 08/16/2023 Sampling Type: Soil

Project Name: MATADOR MALAGA SWD #004 Sampling Condition: Cool & Intact
Project Number: 702520.067.01 Sample Received By: Shalyn Rodriguez

Applyzod By: MC

Project Location: EDDY

ma/ka

Sample ID: S - 5 1' (H234306-08)

RTFY 8021R

B1EX 8021B	mg	/кд	Anaiyze	а ву: м5					
Analyte	Result	Reporting Limit	Analyzed	Method Blank	BS	% Recovery	True Value QC	RPD	Qualifier
Benzene*	<0.050	0.050	08/15/2023	ND	2.01	101	2.00	0.732	
Toluene*	<0.050	0.050	08/15/2023	ND	1.91	95.5	2.00	1.05	
Ethylbenzene*	<0.050	0.050	08/15/2023	ND	1.96	97.8	2.00	0.213	
Total Xylenes*	<0.150	0.150	08/15/2023	ND	5.88	98.1	6.00	0.294	
Total BTEX	<0.300	0.300	08/15/2023	ND					
Surrogate: 4-Bromofluorobenzene (PID	98.0	% 71.5-13	4						
Chloride, SM4500Cl-B	mg,	/kg	Analyze	d By: AC					
Analyte	Result	Reporting Limit	Analyzed	Method Blank	BS	% Recovery	True Value QC	RPD	Qualifier
Chloride	176	16.0	08/14/2023	ND	416	104	400	0.00	
TPH 8015M	mg,	/kg	Analyze	d By: MS					
Analyte	Result	Reporting Limit	Analyzed	Method Blank	BS	% Recovery	True Value QC	RPD	Qualifier
GRO C6-C10*	<10.0	10.0	08/14/2023	ND	172	86.0	200	4.87	
DRO >C10-C28*	<10.0	10.0	08/14/2023	ND	165	82.3	200	0.217	
EXT DRO >C28-C36	<10.0	10.0	08/14/2023	ND					
Surrogate: 1-Chlorooctane	85.8	% 48.2-13	4						
Surrogate: 1-Chlorooctadecane	93.9	% 49.1-14	8						

Cardinal Laboratories *=Accredited Analyte

PLEASE NOTE: Liability and Damages. Cardinal's liability and client's exclusive remedy for any claim arising, whether based in contract or tort, shall be limited to the amount paid by client for analyses. All claims, including those for negligence and any other cause whistoever shall be deemed waived unless made in writing and received by Cardinal within thirty (30) days after completion of the applicable service. In no event shall Cardinal be liable for incidental or consequential damages, including, without limitation, business interruptions, loss of use, or loss of profits incurred by client, its subsidiaries, affiliates or successors arising out of or related to the performance of the services hereunder by Cardinal, regardless of whether such claim is based upon any of the above stated reasons or otherwise. Results relate only to the samples identified above. This report shall not be reproduced except in full with written approval of Cardinal Laboratories.

Celey D. Keene



08/08/2023

Analytical Results For:

TALON LPE **CHAD HENSLEY** 408 W. TEXAS AVE. ARTESIA NM, 88210 Fax To: (575) 745-8905

Received: 08/10/2023 Sampling Date:

Reported: 08/16/2023 Sampling Type: Soil

Project Name: MATADOR MALAGA SWD #004 Sampling Condition: Cool & Intact Sample Received By: Project Number: 702520.067.01 Shalyn Rodriguez

Project Location: **EDDY**

Sample ID: S - 6 1' (H234306-09)

BTEX 8021B	mg	/kg	Analyze	d By: MS					
Analyte	Result	Reporting Limit	Analyzed	Method Blank	BS	% Recovery	True Value QC	RPD	Qualifier
Benzene*	<0.050	0.050	08/15/2023	ND	2.01	101	2.00	0.732	
Toluene*	<0.050	0.050	08/15/2023	ND	1.91	95.5	2.00	1.05	
Ethylbenzene*	<0.050	0.050	08/15/2023	ND	1.96	97.8	2.00	0.213	
Total Xylenes*	<0.150	0.150	08/15/2023	ND	5.88	98.1	6.00	0.294	
Total BTEX	<0.300	0.300	08/15/2023	ND					
Surrogate: 4-Bromofluorobenzene (PID	97.9	% 71.5-13	4						
Chloride, SM4500Cl-B	mg,	/kg	Analyze	d By: AC					
Analyte	Result	Reporting Limit	Analyzed	Method Blank	BS	% Recovery	True Value QC	RPD	Qualifier
Chloride	256	16.0	08/14/2023	ND	416	104	400	0.00	
TPH 8015M	mg,	/kg	Analyze	d By: MS					
Analyte	Result	Reporting Limit	Analyzed	Method Blank	BS	% Recovery	True Value QC	RPD	Qualifier
GRO C6-C10*	<10.0	10.0	08/14/2023	ND	172	86.0	200	4.87	
DRO >C10-C28*	<10.0	10.0	08/14/2023	ND	165	82.3	200	0.217	
EXT DRO >C28-C36	<10.0	10.0	08/14/2023	ND					
Surrogate: 1-Chlorooctane	87.7	% 48.2-13	4						
Surrogate: 1-Chlorooctadecane	96.7	% 49.1-14	8						

Cardinal Laboratories *=Accredited Analyte

PLEASE NOTE: Liability and Damages. Cardinal's liability and client's exclusive remedy for any claim arising, whether based in contract or tort, shall be limited to the amount paid by client for analyses. All claims, including those for negligence and any other cause whatsoever shall be deemed waived unless made in writing and received by Cardinal within thirty (30) days after completion of the applicable service. In no event shall Cardinal be liable for incidental or consequential damages, including, without limitation, business interruptions, loss of use, or loss of profits incurred by client, its subsidiaries, affiliates or successors arising out of or related to the performance of the services hereunder by Cardinal, regardless of whether such claim is based upon any of the above stated reasons or otherwise. Results relate only to the samples identified above. This report shall not be reproduced except in full with written approval of Cardinal Laboratories.

Celey D. Keene



Analytical Results For:

TALON LPE **CHAD HENSLEY** 408 W. TEXAS AVE. ARTESIA NM, 88210 Fax To: (575) 745-8905

Received: 08/10/2023 Sampling Date: 08/08/2023

Reported: 08/16/2023 Sampling Type: Soil

Project Name: MATADOR MALAGA SWD #004 Sampling Condition: Cool & Intact Sample Received By: Project Number: 702520.067.01 Shalyn Rodriguez

Project Location: **EDDY**

Sample ID: S - 7 1' (H234306-10)

BTEX 8021B	mg/	'kg	Analyze	d By: MS					
Analyte	Result	Reporting Limit	Analyzed	Method Blank	BS	% Recovery	True Value QC	RPD	Qualifier
Benzene*	<0.050	0.050	08/15/2023	ND	2.01	101	2.00	0.732	
Toluene*	<0.050	0.050	08/15/2023	ND	1.91	95.5	2.00	1.05	
Ethylbenzene*	<0.050	0.050	08/15/2023	ND	1.96	97.8	2.00	0.213	
Total Xylenes*	<0.150	0.150	08/15/2023	ND	5.88	98.1	6.00	0.294	
Total BTEX	<0.300	0.300	08/15/2023	ND					
Surrogate: 4-Bromofluorobenzene (PID	98.4	% 71.5-13	4						
Chloride, SM4500Cl-B mg/kg		Analyzed By: AC							
Analyte	Result	Reporting Limit	Analyzed	Method Blank	BS	% Recovery	True Value QC	RPD	Qualifier
Chloride	5120	16.0	08/14/2023	ND	416	104	400	0.00	
TPH 8015M	mg/	'kg	Analyze	d By: MS					
Analyte	Result	Reporting Limit	Analyzed	Method Blank	BS	% Recovery	True Value QC	RPD	Qualifier
GRO C6-C10*	<10.0	10.0	08/14/2023	ND	172	86.0	200	4.87	
DRO >C10-C28*	<10.0	10.0	08/14/2023	ND	165	82.3	200	0.217	
EXT DRO >C28-C36	<10.0	10.0	08/14/2023	ND					
Surrogate: 1-Chlorooctane	88.2	% 48.2-13	4						
Surrogate: 1-Chlorooctadecane	97.3	% 49.1-14	8						

Cardinal Laboratories *=Accredited Analyte

PLEASE NOTE: Liability and Damages. Cardinal's liability and client's exclusive remedy for any claim arising, whether based in contract or tort, shall be limited to the amount paid by client for analyses. All claims, including those for negligence and any other cause whatsoever shall be deemed waived unless made in writing and received by Cardinal within thirty (30) days after completion of the applicable service. In no event shall Cardinal be liable for incidental or consequential damages, including, without limitation, business interruptions, loss of use, or loss of profits incurred by client, its subsidiaries, affiliates or successors arising out of or related to the performance of the services hereunder by Cardinal, regardless of whether such claim is based upon any of the above stated reasons or otherwise. Results relate only to the samples identified above. This report shall not be reproduced except in full with written approval of Cardinal Laboratories.

Celey D. Keene



Analytical Results For:

TALON LPE
CHAD HENSLEY
408 W. TEXAS AVE.
ARTESIA NM, 88210
Fax To: (575) 745-8905

Received: 08/10/2023 Sampling Date: 08/08/2023

Reported: 08/16/2023 Sampling Type: Soil

Project Name: MATADOR MALAGA SWD #004 Sampling Condition: Cool & Intact
Project Number: 702520.067.01 Sample Received By: Shalyn Rodriguez

Analyzed By: MS

Project Location: EDDY

mg/kg

Sample ID: S - 7 2' (H234306-11)

BTEX 8021B

	9/	9	7	,					
Analyte	Result	Reporting Limit	Analyzed	Method Blank	BS	% Recovery	True Value QC	RPD	Qualifier
Benzene*	<0.050	0.050	08/15/2023	ND	2.01	101	2.00	0.732	
Toluene*	<0.050	0.050	08/15/2023	ND	1.91	95.5	2.00	1.05	
Ethylbenzene*	<0.050	0.050	08/15/2023	ND	1.96	97.8	2.00	0.213	
Total Xylenes*	<0.150	0.150	08/15/2023	ND	5.88	98.1	6.00	0.294	
Total BTEX	<0.300	0.300	08/15/2023	ND					
Surrogate: 4-Bromofluorobenzene (PID	99.3	% 71.5-13	4						
Chloride, SM4500CI-B	mg/kg		Analyzed By: AC						
Analyte	Result	Reporting Limit	Analyzed	Method Blank	BS	% Recovery	True Value QC	RPD	Qualifier
Chloride	8260	16.0	08/14/2023	ND	416	104	400	0.00	
TPH 8015M	mg/kg		Analyzed By: MS						
Analyte	Result	Reporting Limit	Analyzed	Method Blank	BS	% Recovery	True Value QC	RPD	Qualifier
GRO C6-C10*	<10.0	10.0	08/14/2023	ND	172	86.0	200	4.87	
DRO >C10-C28*	<10.0	10.0	08/14/2023	ND	165	82.3	200	0.217	
EXT DRO >C28-C36	<10.0	10.0	08/14/2023	ND					
Surrogate: 1-Chlorooctane	89.3	% 48.2-13	4						
Surrogate: 1-Chlorooctadecane	98.3	% 49.1-14	8						

Cardinal Laboratories *=Accredited Analyte

PLEASE NOTE: Liability and Damages. Cardinal's liability and client's exclusive remedy for any claim arising, whether based in contract or tort, shall be limited to the amount paid by client for analyses. All claims, including those for negligence and any other cause whistoever shall be deemed waived unless made in writing and received by Cardinal within thirty (30) days after completion of the applicable service. In no event shall Cardinal be liable for incidental or consequential damages, including, without limitation, business interruptions, loss of use, or loss of profits incurred by client, its subsidiaries, affiliates or successors arising out of or related to the performance of the services hereunder by Cardinal, regardless of whether such claim is based upon any of the above stated reasons or otherwise. Results relate only to the samples identified above. This report shall not be reproduced except in full with written approval of Cardinal Laboratories.

Celey D. Keene



Analytical Results For:

TALON LPE **CHAD HENSLEY** 408 W. TEXAS AVE. ARTESIA NM, 88210 Fax To: (575) 745-8905

Received: 08/10/2023 Sampling Date: 08/08/2023

Reported: 08/16/2023 Sampling Type: Soil

Project Name: MATADOR MALAGA SWD #004 Sampling Condition: Cool & Intact Sample Received By: Project Number: 702520.067.01 Shalyn Rodriguez

Project Location: **EDDY**

Sample ID: S - 8 1' (H234306-12)

BTEX 8021B	mg/	kg	Analyze	d By: MS					
Analyte	Result	Reporting Limit	Analyzed	Method Blank	BS	% Recovery	True Value QC	RPD	Qualifier
Benzene*	<0.050	0.050	08/15/2023	ND	2.01	101	2.00	0.732	
Toluene*	<0.050	0.050	08/15/2023	ND	1.91	95.5	2.00	1.05	
Ethylbenzene*	<0.050	0.050	08/15/2023	ND	1.96	97.8	2.00	0.213	
Total Xylenes*	<0.150	0.150	08/15/2023	ND	5.88	98.1	6.00	0.294	
Total BTEX	<0.300	0.300	08/15/2023	ND					
Surrogate: 4-Bromofluorobenzene (PID	97.9	% 71.5-13	4						
Chloride, SM4500Cl-B m		mg/kg Analyzed By: AC							
Analyte	Result	Reporting Limit	Analyzed	Method Blank	BS	% Recovery	True Value QC	RPD	Qualifier
Chloride	10400	16.0	08/14/2023	ND	416	104	400	0.00	
TPH 8015M	mg/	kg	Analyze	d By: MS					
Analyte	Result	Reporting Limit	Analyzed	Method Blank	BS	% Recovery	True Value QC	RPD	Qualifier
GRO C6-C10*	<10.0	10.0	08/14/2023	ND	172	86.0	200	4.87	
DRO >C10-C28*	<10.0	10.0	08/14/2023	ND	165	82.3	200	0.217	
EXT DRO >C28-C36	<10.0	10.0	08/14/2023	ND					
Surrogate: 1-Chlorooctane	91.2	% 48.2-13	4						
Surrogate: 1-Chlorooctadecane	98.9	% 49.1-14	8						

Cardinal Laboratories *=Accredited Analyte

PLEASE NOTE: Liability and Damages. Cardinal's liability and client's exclusive remedy for any claim arising, whether based in contract or tort, shall be limited to the amount paid by client for analyses. All claims, including those for negligence and any other cause whatsoever shall be deemed waived unless made in writing and received by Cardinal within thirty (30) days after completion of the applicable service. In no event shall Cardinal be liable for incidental or consequential damages, including, without limitation, business interruptions, loss of use, or loss of profits incurred by client, its subsidiaries, affiliates or successors arising out of or related to the performance of the services hereunder by Cardinal, regardless of whether such claim is based upon any of the above stated reasons or otherwise. Results relate only to the samples identified above. This report shall not be reproduced except in full with written approval of Cardinal Laboratories.

Celey D. Keene



Analytical Results For:

TALON LPE
CHAD HENSLEY
408 W. TEXAS AVE.
ARTESIA NM, 88210
Fax To: (575) 745-8905

Received: 08/10/2023 Sampling Date: 08/08/2023

Reported: 08/16/2023 Sampling Type: Soil

Project Name: MATADOR MALAGA SWD #004 Sampling Condition: Cool & Intact
Project Number: 702520.067.01 Sample Received By: Shalyn Rodriguez

Project Location: EDDY

Sample ID: S - 8 2' (H234306-13)

BTEX 8021B	mg	/kg	Analyze	ed By: JH/					
Analyte	Result	Reporting Limit	Analyzed	Method Blank	BS	% Recovery	True Value QC	RPD	Qualifier
Benzene*	<0.050	0.050	08/15/2023	ND	2.05	103	2.00	4.51	
Toluene*	<0.050	0.050	08/15/2023	ND	1.90	94.9	2.00	1.90	
Ethylbenzene*	< 0.050	0.050	08/15/2023	ND	1.88	93.9	2.00	2.34	
Total Xylenes*	<0.150	0.150	08/15/2023	ND	5.49	91.6	6.00	2.51	
Total BTEX	<0.300	0.300	08/15/2023	ND					
Surrogate: 4-Bromofluorobenzene (PID	106	% 71.5-13	4						
Chloride, SM4500CI-B	mg/kg		Analyzed By: AC						
Analyte	Result	Reporting Limit	Analyzed	Method Blank	BS	% Recovery	True Value QC	RPD	Qualifier
Chloride	3920	16.0	08/14/2023	ND	416	104	400	0.00	
TPH 8015M	mg,	/kg	Analyze	ed By: MS					
Analyte	Result	Reporting Limit	Analyzed	Method Blank	BS	% Recovery	True Value QC	RPD	Qualifier
GRO C6-C10*	<10.0	10.0	08/14/2023	ND	172	86.0	200	4.87	
DRO >C10-C28*	<10.0	10.0	08/14/2023	ND	165	82.3	200	0.217	
EXT DRO >C28-C36	<10.0	10.0	08/14/2023	ND					
Surrogate: 1-Chlorooctane	94.1	% 48.2-13	4						
Surrogate: 1-Chlorooctadecane	104	% 49.1-14	8						

Cardinal Laboratories

*=Accredited Analyte

PLEASE NOTE: Liability and Damages. Cardinal's liability and client's exclusive remedy for any claim arising, whether based in contract or tort, shall be limited to the amount paid by client for analyses. All claims, including those for negligence and any other cause whistoever shall be deemed waived unless made in writing and received by Cardinal within thirty (30) days after completion of the applicable service. In no event shall Cardinal be liable for incidental or consequential damages, including, without limitation, business interruptions, loss of use, or loss of profits incurred by client, its subsidiaries, affiliates or successors arising out of or related to the performance of the services hereunder by Cardinal, regardless of whether such claim is based upon any of the above stated reasons or otherwise. Results relate only to the samples identified above. This report shall not be reproduced except in full with written approval of Cardinal Laboratories.

Celey D. Keine



Analytical Results For:

TALON LPE **CHAD HENSLEY** 408 W. TEXAS AVE. ARTESIA NM, 88210 Fax To: (575) 745-8905

Received: 08/10/2023 Sampling Date: 08/08/2023

Reported: 08/16/2023 Sampling Type: Soil

Project Name: MATADOR MALAGA SWD #004 Sampling Condition: Cool & Intact Sample Received By: Project Number: 702520.067.01 Shalyn Rodriguez

Project Location: **EDDY**

Sample ID: S - 8 2.5' R (H234306-14)

BTEX 8021B	mg/	'kg	Analyze	d By: JH/					
Analyte	Result	Reporting Limit	Analyzed	Method Blank	BS	% Recovery	True Value QC	RPD	Qualifier
Benzene*	<0.050	0.050	08/15/2023	ND	2.05	103	2.00	4.51	
Toluene*	<0.050	0.050	08/15/2023	ND	1.90	94.9	2.00	1.90	
Ethylbenzene*	<0.050	0.050	08/15/2023	ND	1.88	93.9	2.00	2.34	
Total Xylenes*	<0.150	0.150	08/15/2023	ND	5.49	91.6	6.00	2.51	
Total BTEX	<0.300	0.300	08/15/2023	ND					
Surrogate: 4-Bromofluorobenzene (PID	110 9	% 71.5-13	4						
Chloride, SM4500Cl-B mg/kg		Analyzed By: AC							
Analyte	Result	Reporting Limit	Analyzed	Method Blank	BS	% Recovery	True Value QC	RPD	Qualifier
Chloride	288	16.0	08/14/2023	ND	416	104	400	0.00	
TPH 8015M		/kg	Analyzed By: MS				400		
Analyte	Result	Reporting Limit	Analyzed	Method Blank	BS	% Recovery	True Value QC	RPD	Qualifier
GRO C6-C10*	<10.0	10.0	08/14/2023	ND	166	83.1	200	2.61	
DRO >C10-C28*	<10.0	10.0	08/14/2023	ND	185	92.3	200	0.458	
EXT DRO >C28-C36	<10.0	10.0	08/14/2023	ND					
Surrogate: 1-Chlorooctane	101 9	% 48.2-13	4						
Surrogate: 1-Chlorooctadecane	117 9	% 49.1-14	8						

Cardinal Laboratories *=Accredited Analyte

PLEASE NOTE: Liability and Damages. Cardinal's liability and client's exclusive remedy for any claim arising, whether based in contract or tort, shall be limited to the amount paid by client for analyses. All claims, including those for negligence and any other cause whatsoever shall be deemed waived unless made in writing and received by Cardinal within thirty (30) days after completion of the applicable service. In no event shall Cardinal be liable for incidental or consequential damages, including, without limitation, business interruptions, loss of use, or loss of profits incurred by client, its subsidiaries, affiliates or successors arising out of or related to the performance of the services hereunder by Cardinal, regardless of whether such claim is based upon any of the above stated reasons or otherwise. Results relate only to the samples identified above. This report shall not be reproduced except in full with written approval of Cardinal Laboratories.

Celey D. Keene



Notes and Definitions

ND Analyte NOT DETECTED at or above the reporting limit

RPD Relative Percent Difference

** Samples not received at proper temperature of 6°C or below.

*** Insufficient time to reach temperature.

- Chloride by SM4500Cl-B does not require samples be received at or below 6°C

Samples reported on an as received basis (wet) unless otherwise noted on report

Cardinal Laboratories *=Accredited Analyte

PLEASE NOTE: Liability and Damages. Cardinal's liability and client's exclusive remedy for any claim arising, whether based in contract or tort, shall be limited to the amount paid by client for analyses. All claims, including those for negligence and any other cause whistoever shall be deemed waived unless made in writing and received by Cardinal within thirty (30) days after completion of the applicable service. In no event shall Cardinal be liable for incidental or consequential damages, including, without limitation, business interruptions, loss of use, or loss of profits incurred by client, its subsidiaries, affiliates or successors arising out of or related to the performance of the services hereunder by Cardinal, regardless of whether such claim is based upon any of the above stated reasons or otherwise. Results related only to the samples identified above. This report shall not be reproduced except in full with written approval of Cardinal Laboratories.

Celeg D. Freene

Relinquished By:

Time:

Received By

Sample Condition

CHECKED BY:

c

1

N

Delivered By: (Circle One)
Sampler - UPS - Bus - Other:

† Cardinal cannot accept verbal changes. Please fax written changes to (575) 393-2326



CHAIN-OF-CUSTODY AND ANALYSIS REQUEST

101 East Marland, Hobbs, NM 88240 (575) 393-2326 FAX (575) 393-2476

company Name: alon LPE		BILL TO	ANALYSIS REOLIEST
Project Manager: C. Hensley		P.O. #:	
Address: 408 W. Texas Ave		Company:	
city: Artesia state: NM	zip: 88210	Attn:	
Phone #: 575.746.8768 Fax #:		Address:	
Project #: 702520.067.01 Project Owner: Matador		City:	
Project Name: MatadorMalagaSWD#004			
Project Location: Eddy		Dhan #	
Sampler Name: N. Rose		Tox #:	
FOR LAB USE ONLY	L	1	
		PRESERV. SAMPLING	
Lab I.D. Sample I.D. ₩23430	G)RAB OR (C)C # CONTAINERS GROUNDWATE WASTEWATER SOIL DIL SLUDGE	DTHER: CE/COOL DTHER: DATE	BTEX IPH
<u>-</u> S-1	<	8/8/23 1010	\rightarrow
_		1013	
2		1014	<
1 2 2	<	1018	
5 0-2 -		1120	<
1671	. <	1131	<
0074	. <	1144	√ √
0000		1158	
		1215	
EASE NOTE: Lightify and Damages Cardinals lightify and State	<	上 1221 方	\\\\\\\\\\\\\\\\\\\\\\\\\\\\\\\\\\\\\\
alyses. All claims including those for negligence and any other cause whatsoever shall be deemed waived unless made in writing and received by Cardinal within 30 days after completion of the apolicable.	y claim arising whether based in contract or semed waived unless made in writing and re	tort, shall be limited to the amount paid by the client for the ceived by Cardinal within 30 days after completion of the applicable.	
litates of successors arising out of or related to the performance deservices hereunder by Cardinal, regardless of whether such claim is based upon any of the above stated reasons or otherwise. Proposition 4 Pro	without limitation, business interruptions, loss dinal, regardless of whether such claim is because it is a supervisor of the such claim is because it is a supervisor of the	es, incluring without limitation, tusiness interruptions, loss of use, or loss of profits incurred by client, its subsidiaries, eumder by Cardinal, regardless of whether such claim is based upon any of the above stated reasons or otherwise.	
810133	neceived by.	Ħ	ON O
Times 30	とくる	REMARKS:	res
	1 100 11 11 101	7	

† Cardinal cannot accept verbal changes. Please fax written changes to (575) 393-2326



CHAIN-OF-CUSTODY AND ANALYSIS REQUEST

101 East Marland, Hobbs, NM 88240 (575) 393-2326 FAX (575) 393-2476

company name: Talon LPE		
Project Manager: C. Hensley	P.O. #: ANALYSIS REQUEST	
Address: 408 W. Texas Ave	Company:	
city: Artesia state: NM zip: 88210	Affn:	
	Address:	
Project #: 702520.067.01 Project owner: Matador	City:	
V lalagaS	State: Zin:	
Project Location: EDDY	*	
Sampler Name: N. Rose	Fay #:	
FOR LAB USE ONLY MATRIX	- QA #.	_
RS TER ER	TRESERV. SAMPLING	
H2343% G)RAB OR (C) CONTAINEF GROUNDWATE VASTEWATE GOIL	CLUDGE OTHER: CID/BASE: CE/COOL THER: DATE CL BTEX PH	
<u></u>	8/8/23 1236 🗸 🗸	
12001	<u> </u>	
2	1251 🗸 🗸	
סיעכ	1259 🗸 🗸	
+	<	
LEASE NOTE: Liability and Damages. Cardinal's liability and client's exclusive remedy for any claim arising whether based in contract or tort, shall be limited to the amount oad by the client for the	fract or tort, shall be limited to the amount oad by the client for tor.	
ervice. In no event shall Cardinal be liable for incidental or consequental damages, and use use the valved unless made in withing and received by Cardinal within 30 days after completion of the applicable illiates or successors arising out of or related to the performance of services hereunder by Cardinal, regardless of whether such claim is based upon any of the above stated resons or otherwise. Comparison of the comp	pplicable	
	REMARKS:	
Sample Condition Sample Condition Sample Condition Cool Intert	ition CHECKED BY: (Initials)	

District I
1625 N. French Dr., Hobbs, NM 88240
Phone: (575) 393-6161 Fax: (575) 393-0720 District II

811 S. First St., Artesia, NM 88210 Phone:(575) 748-1283 Fax:(575) 748-9720 District III

1000 Rio Brazos Rd., Aztec, NM 87410 Phone:(505) 334-6178 Fax:(505) 334-6170

1220 S. St Francis Dr., Santa Fe, NM 87505 Phone:(505) 476-3470 Fax:(505) 476-3462

State of New Mexico Energy, Minerals and Natural Resources Oil Conservation Division 1220 S. St Francis Dr. **Santa Fe, NM 87505**

CONDITIONS

Action 270832

CONDITIONS

Operator:	OGRID:
MATADOR PRODUCTION COMPANY	228937
One Lincoln Centre	Action Number:
Dallas, TX 75240	270832
	Action Type:
	[C-141] Release Corrective Action (C-141)

CONDITIONS

Created By	Condition	Condition Date
rhamlet	We have received your Remediation Closure Report for Incident #NAPP2319477477 MALAGA SWD #004, thank you. This Remediation Closure Report is approved. Areas reasonably needed for production or subsequent drilling operations will need to be reclaimed and revegetated as soon as they are no longer reasonably needed. A report for reclamation and revegetation including pictures of the contoured backfilled excavation surface and a thorough discussion on reseeding mixture, vegetation ratio, timelines, etc, will need to be submitted and approved prior to this incident receiving the final status of "Restoration Complete".	2/15/2024