

February 5, 2024

New Mexico Oil Conservation Division

New Mexico Energy, Minerals, and Natural Resources Department 1220 South St. Francis Drive Santa Fe, New Mexico 87505

Re: Closure Request EVGSAU 2437-001

Incident Numbers NAPP2303273838 and NAPP2334650001

Lea County, New Mexico

To Whom It May Concern:

Ensolum, LLC (Ensolum), on behalf of Maverick Permian, LLC (Maverick), has prepared this *Closure Request* as a follow-up to the *Remediation Work Plan* (*Work Plan*) submitted to the New Mexico Oil Conservation Division (NMOCD) on July 13, 2023, and approved by NMOCD on October 6, 2023. This *Closure Request* documents excavation, delineation, and liner installation activities performed at the EVGSAU 2437-001 (Site) to address impacts to soil resulting from two releases of crude oil and produced water at the Site. Based on the remediation activities completed as outlined in the approved *Work Plan*, Maverick is submitting this *Closure Request*, describing remediation that has occurred and requesting closure for Incident Numbers NAPP2303273838 and NAPP2334650001.

SITE DESCRIPTION AND RELEASE SUMMARY

The Site is located in Unit P, Section 24, Township 17 South, Range 34 East, in Lea County, New Mexico (32.816832° N, -103.506018° W) and is associated with oil and gas exploration and production operations on state land managed by the New Mexico State Land Office (SLO).

On January 10, 2023, corrosion of a flow line resulted in the release of approximately 2.67 barrels (bbls) of crude oil and 6.23 bbls of produced water into the surrounding pasture. No fluids were recovered. The release occurred on the surface of a historical/reclaimed Phillips Petroleum well pad (API 30-025-27337). Maverick reported the release to the New Mexico Oil Conservation Division (NMOCD) on a Release Notification Form C-141 (Form C-141) on January 19, 2023. The release was assigned Incident Number NAPP2303273838.

On December 11, 2023, the same flow line released approximately 18 bbls of crude oil and 6 bbls of produced water into the open excavation associated with remediation activities for Incident Number NAPP2303273838. The released fluids were contained in the open excavation and a vacuum truck was used to recover approximately 9 bbls of crude oil and 6 bbls of produced water. Maverick reported the release to the NMOCD and NMSLO on a Form C-141 on December 21, 2023. The release was assigned Incident Number nAPP2334650001.

Since the release area was in the pasture, the release location was assessed for determination of whether the release encroached into undisturbed areas to comply with the Cultural Properties Protection

Ensolum, LLC | Environmental, Engineering & Hydrogeologic Consultants 3122 National Parks Highway | Carlsbad, NM 88220 | ensolum.com

Page 2

Rule (CPP). Ensolum contracted Beaver Creek Archeology to conduct an Archaeological Records Management System (ARMS) review. Based on a review of prior cultural resource surveys that overlap the release extent, no cultural resources were identified within and/or around the release extent requiring oversight or modifications to remediation efforts. No additional cultural resource surveys were completed in connection with this release. The NMSLO was initially notified of excavation and remediation activities required in the pasture on a Right of Entry Request for Remediation form, submitted to the NMSLO on March 17, 2023. The request included a copy of the Form C-141, a topographic location map, and a satellite image of the location. The Right of Entry (ROE) Permit (RE-6494) was fully executed by the NMSLO and received by Maverick on April 11, 2023. A copy of the fully executed ROE Permit and the NMSLO Cultural Resources Cover Sheet, is included as Appendix A.

SITE CHARACTERIZATION AND CLOSURE CRITERIA

The Site was characterized to assess applicability of Table I, Closure Criteria for Soils Impacted by a Release, of Title 19, Chapter 15, Part 29 (19.15.29) of the New Mexico Administrative Code (NMAC). Results from the characterization desktop review are presented on page 3 of the Form C-141, Site Assessment/Characterization. Potential Site receptors are identified on Figure 1.

Depth to groundwater at the Site is estimated to be between 51 and 100 feet below ground surface (bgs) based on the nearest groundwater well data. The closest permitted groundwater well with depth to groundwater data is United States Geologic Survey (USGS) Well 324854103301101, located approximately 925 feet southeast of the Site. The groundwater well has a reported depth to groundwater of 76.7 feet bgs and a total depth of 226 feet bgs. All wells used for depth to groundwater determination are depicted on Figure 1 and the referenced well records are included in Appendix B.

The closest continuously flowing or significant watercourse to the Site is a dry playa, located approximately 825 feet east of the Site. The Site is greater than 200 feet from a lakebed, sinkhole, or playa lake and greater than 300 feet from an occupied residence, school, hospital, institution, church, or wetland. The Site is greater than 1,000 feet to a spring and is not within a 100-year floodplain or overlying a subsurface mine. The Site is not underlain by unstable geology (low potential karst designation area). The Site is less than 1,000 feet to a water well. Site receptors are identified on Figure 1.

Based on the results of the Site Characterization, the following NMOCD Table 1 Closure Criteria (Closure Criteria) apply:

- Benzene: 10 milligrams per kilogram (mg/kg)
- Benzene, toluene, ethylbenzene, and total xylenes (BTEX): 50 mg/kg
- Total petroleum hydrocarbons (TPH): 100 mg/kg
- Chloride: 600 mg/kg

BACKGROUND

As detailed in the approved *Work Plan*, Ensolum personnel were at the Site between January 18, 2023, and May 8, 2023, to oversee excavation activities based on visible staining in the release area and laboratory analytical results for assessment soil samples SS01 through SS05. During excavation activities, visible indications of a historical pit were encountered at approximately 3 feet bgs. Upon encountering the historical pit, vertical excavation was halted. The excavation proceeded laterally within the release extent until sidewall samples were compliant with the Site Closure Criteria. Potholes PH01 and PH02 were advanced via track mounted backhoe within the 3-foot-deep excavation to depths of 11 feet and 7 feet bgs, respectively, to delineate the vertical extent of the impacted soil within the historical pit. Laboratory analytical results for the excavation sidewall samples were compliant with the Site



Page 3

Closure Criteria. Laboratory analytical results for the final depth delineation samples from potholes PH01 and PH02, collected at depths of 10 feet and 7 feet bgs, indicated all COC concentrations were compliant with the Site Closure Criteria and provided vertical delineation of impacted soil within the historical pit.

Based on the laboratory analytical results, a *Work Plan* was submitted to the NMOCD on July 13, 2023. The *Work Plan* proposed excavation of impacted soil to a depth of 4 feet bgs and installation of a liner in the floor of the excavation (over the historical pit) to mitigate further impacts to the subsurface. Additional details regarding the excavation, delineation, soil sampling activities, and proposed work plan can be referenced in the July 13, 2023, *Work Plan*. The *Work Plan* was approved by the NMOCD on October 6, 2023, with no conditions. The *Work Plan* was approved by the NMSLO on November 2, 2023, with the condition that the installed liner must be a clay liner not a poly liner.

On December 11, 2023, prior to commencement of remediation activities, a second flow line release occurred at the Site (Incident Number NAPP2334650001). The released fluids impacted the open excavation associated with Incident Number NAPP2303273838. The NMOCD and NMSLO were contacted to discuss the continued application of the approved *Work Plan*. The NMOCD and NMSLO agreed to proceed with the approved *Work Plan* with the following conditions:

- The excavation will be deepened to a depth of 4 feet bgs, per the approved Work Plan.
- The sidewalls of the excavation will be extended as necessary to remove the impacted soil associated with the new release. Sidewall samples will be collected from the final excavation extent to confirm compliance with the Site Closure Criteria in the top four feet.
- New potholes will be advanced within the release extent to re-confirm the vertical extent of impacted soil after the second release occurred.
- A clay liner will be installed over the historical pit to mitigate further impacts to the subsurface. The clay liner will be installed at 4 feet bgs within the open excavation.
 - Based on the pothole delineation data and liner installation in the floor of the excavation, no floor samples were proposed in the approved Work Plan.

EXCAVATION AND DELINEATION ACTIVITIES

Between January 12, 2024, and January 18, 2024, Ensolum personnel were at the Site to oversee delineation, excavation, and liner installation activities as outlined in the approved *Work Plan* and in accordance with the NMOCD/NMSLO conditions detailed above.

Assessment soil samples SS06 through SS09 were collected around the release from a depth of approximately 0.5 feet bgs, to confirm the surface extent of the second release. The soil samples were field screened for volatile organic compounds (VOCs) utilizing a calibrated photoionization detector (PID) and chloride using Hach® chloride QuanTab® test strips. The release extent and assessment soil sample locations were mapped utilizing a handheld Global Positioning System (GPS) unit and are depicted on Figure 2.

The existing open excavation was extended laterally to remove impacted soil from the excavation sidewalls, that were impacted by the second release. To direct excavation activities, soil was field screened for VOCs and chloride. The excavation was extended vertically to a total depth of 4 feet bgs across the entire release extent. Following lateral and vertical excavation of the impacted soil, 5-point composite soil samples were collected every 200 square feet from the sidewalls of the excavation. The 5-point composite samples were collected by placing five equivalent aliquots of soil into a 1-gallon, resealable plastic bag and homogenizing the samples by thoroughly mixing. Composite soil samples SW01 through SW03, SW04/SW04A, SW05, and SW06 were collected from the sidewalls of the



Page 4

excavation at depths ranging from the ground surface to 4 feet bgs. The excavation extent and soil sample locations were mapped utilizing a handheld GPS and are presented on Figure 3.

Two potholes (PH01 and PH02) were advanced within the open excavation to depths of 9 feet and 8 feet bgs, respectively. Soil from the potholes was field screened at 1-foot intervals for VOCs and chloride. Final depth of the potholes was determined by field screening results indicating compliance with the Site Closure Criteria. Field screening results and observations for the potholes were logged on lithologic soil sampling logs, which are included in Appendix C. Discrete delineation samples were selected from each pothole for laboratory analysis; the samples with the highest field screening results and the sample from the final pothole depth. The pothole and delineation soil sample locations are presented on Figure 2. Photographic documentation was completed during the excavation and delineation activities. A photographic log is included in Appendix D.

The assessment, delineation, and excavation soil samples were placed directly into pre-cleaned glass jars, labeled with the location, date, time, sampler name, method of analysis, and immediately placed on ice. The soil samples were transported at or below 4 degrees Celsius (°C) under strict chain-of-custody procedures to Cardinal Laboratories (Cardinal) in Carlsbad, New Mexico, for analysis of the following contaminants of concern (COC): BTEX following United States Environmental Protection Agency (EPA) Method 8021B; TPH-gasoline range organics (GRO), TPH-diesel range organics (DRO), and TPH-oil range organics (ORO) following EPA Method 8015M/D; and chloride following Standard Method SM 4500.

The excavation measured approximately 5,500 square feet in areal extent. A total of approximately 830 cubic yards of impacted soil was excavated, transported, and properly disposed at R360 Environmental Solutions in Hobbs, New Mexico.

LABORATORY ANALYTICAL RESULTS

Laboratory analytical results for assessment samples SS06 through SS09, collected around the release extent, indicated all COC concentrations were compliant with the Site Closure Criteria, and successfully defined the lateral extent of the surface release.

Laboratory analytical results for excavation sidewall samples SW01 through SW03, SW04A, SW05, and SW06, collected from the final excavation extent, indicated all COC concentrations were compliant with the Site Closure Criteria and confirmed removal of impacted soil from the top 4 feet of the release extent. Sidewall sample SW04 initially exceeded the Site Closure Criteria for chloride, additional soil was removed from the sidewall and subsequent sidewall sample SW04A was compliant.

Laboratory analytical results and field screening results for the pothole PH01 and PH02 delineation samples indicated that chloride concentrations exceeded the Site Closure Criteria within the historical pit at depths ranging from 4 feet to 8 feet bgs. Laboratory analytical results for the final depth pothole delineation samples, collected at depths of 8 feet and 9 feet bgs, indicated all COC concentrations were compliant with the Site Closure Criteria and provided vertical delineation of impacted soil within the historical pit. The laboratory analytical results are summarized on the attached Table 1 and the complete laboratory analytical reports are included in Appendix E.

CLAY LINER INSTALLATION AND RECLAMATION ACTIVITIES

Upon completion of the excavation and delineation activities, and receipt of final laboratory analytical results, the clay liner was installed. The clay liner was installed in the floor of the open excavation at a depth of 4 feet bgs to mitigate further impacts to the subsurface. Photographic documentation was completed during the liner installation activities. A photographic log is included in Appendix D.



Page 5

Upon completion of liner installation, the excavation was backfilled with caliche and topsoil and the disturbed area was recontoured to match the surrounding topography. The disturbed area was seeded on January 23, 2024. The Reclamation Plan submitted with the July 13, 2023, *Work Plan* was followed at this Site. Vegetation monitoring will be completed as outlined in the Reclamation Plan, which is included in Appendix F.

CLOSURE REQUEST

Excavation, delineation, and liner installation activities were conducted at the Site to address the January 10, 2023, and December 11, 2023 releases of crude oil and produced water. Laboratory analytical results for the excavation sidewall samples, collected from the final excavation extent, indicated all COC concentrations were compliant with the Site Closure Criteria and reclamation requirements. Additionally, the impacted soil was vertically delineated to below the most stringent Table I Closure Criteria and a clay liner was installed in the floor of the 4-foot-deep excavation to mitigate further impacts to the subsurface. Based on the excavation and delineation activities, and installation of a clay liner as outlined in the approved *Work Plan*, no further remediation is required.

Maverick believes the remedial actions completed are protective of human health, the environment, and groundwater and respectfully requests closure for Incident Numbers NAPP2303273838 and NAPP2334650001. NMOCD notifications are included in Appendix G and a copy of the approved *Remediation Work Plan* is included as Appendix H.

If you have any questions or comments, please contact Ms. Aimee Cole at (720) 384-7365 or acole@ensolum.com.

Sincerely,

Ensolum, LLC

Hadlie Green

Madrie Dreen

Project Geologist

Aimee Cole

Linee Cole

Senior Managing Scientist

cc: Bryce Wagoner, Maverick Natural Resources

New Mexico State Land Office

Appendices:

Figure 1 Site Receptor Map

Figure 2 Delineation Soil Sample Locations

Figure 3 Excavation Soil Sample Locations and Liner Extent

Table 1 Soil Sample Analytical Results

Appendix A ROE Request for Remediation Form and ROE Permit

Appendix B Referenced Well Records
Appendix C Lithologic Soil Sampling Logs

Appendix D Photographic Log

Appendix E Laboratory Analytical Reports & Chain of Custody Documentation

Appendix F NMSLO Reclamation Plan Appendix G NMOCD Notifications

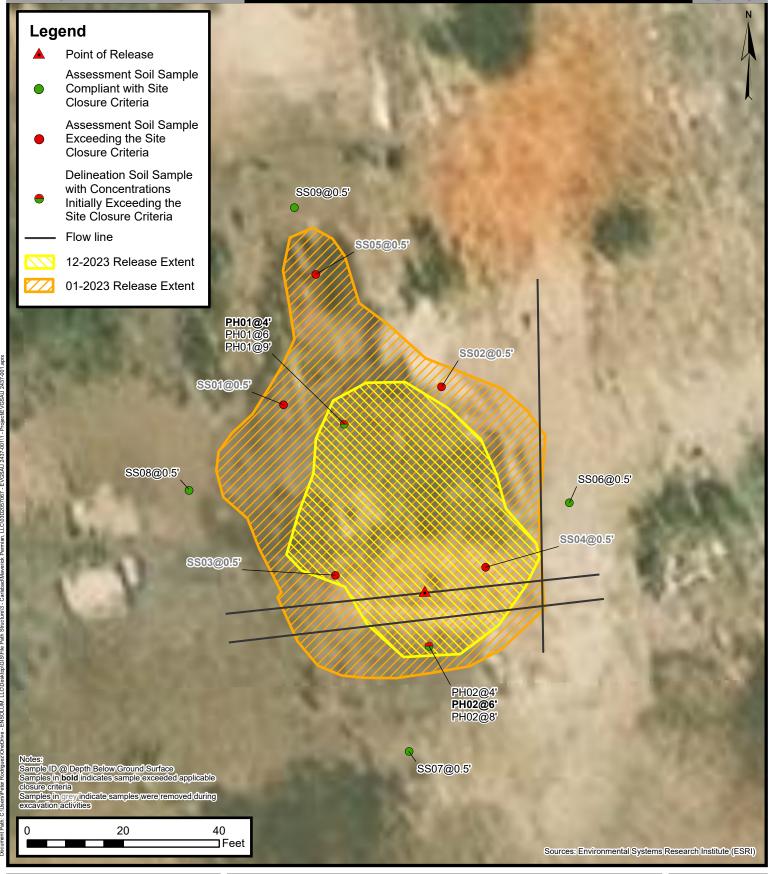
Appendix H Remediation Work Plan (July 2023)





FIGURES

Lea County, New Mexico



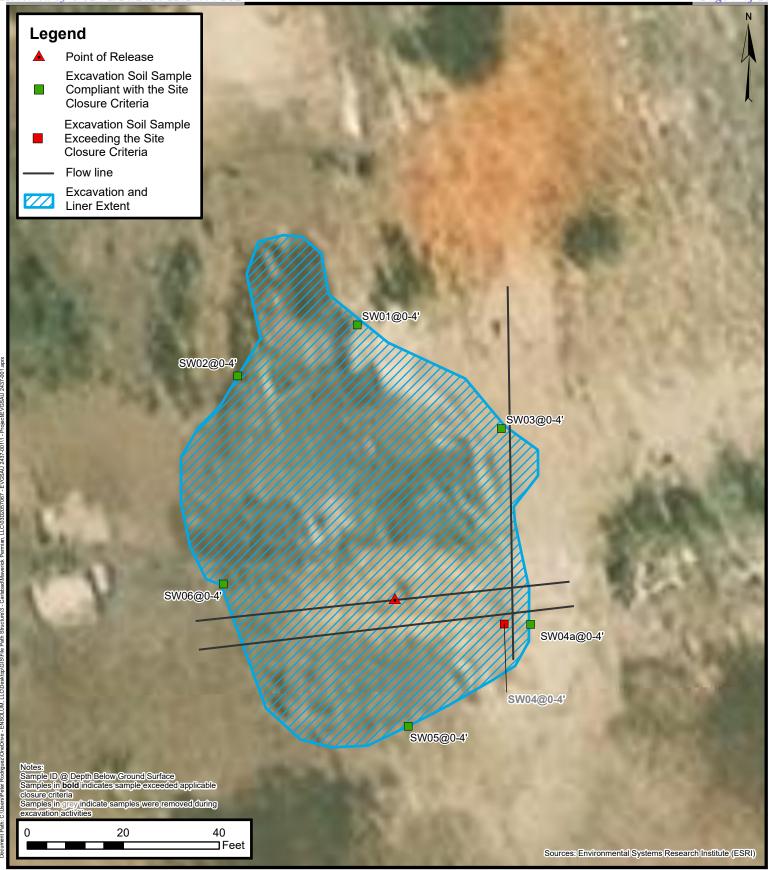


Delineation Soil Sample Locations

Maverick Permian, LLC EVGSAU 2437-001

Incident ID: NAPP2303273838 and NAPP2334650001

Unit P, Sec 24, T17S, R34E Lea County, New Mexico FIGURE 2





Excavation Soil Sample Locationsand Liner Extent

Maverick Permian, LLC EVGSAU 2437-001

Incident ID: NAPP2303273838 and NAPP2334650001

Unit P, Sec 24, T17S, R34E Lea County, New Mexico FIGURE

3



TABLES

Received by OCD: 2/16/2024 12:17:04 PM

Page 11 of 130



TABLE 1 SOIL SAMPLE ANALYTICAL RESULTS EVGSAU 2437-001 Mayerick Permian, LLC

				Lea County,	ermian, LLC New Mexico								
Sample Designation	Date	Depth (feet bgs)	Benzene (mg/kg)	Total BTEX (mg/kg)	TPH GRO (mg/kg)	TPH DRO (mg/kg)	TPH ORO (mg/kg)	Total TPH (mg/kg)	Chloride (mg/kg)				
NMOCD Table I	Closure Criteria	(NMAC 19.15.29)	10	50	NE	NE	NE	100	600				
	Assessment Soil Samples												
SS01	01/11/2023	0.5	12.7	297	4,660	32,100	4,570	41,330	10,200				
SS02	01/11/2023	0.5	9.37	289	3,960	31,900	4,320	40,180	8,290				
SS03	01/11/2023	0.5	38.4	451	3,390	12,000	1,730	17,120	13,400				
SS04	01/11/2023	0.5	9.62	260	2,190	17,600	2,350	22,140	13,600				
SS05	01/11/2023	0.5	0.152	0.825	7,210	<49.9	<49.9	7,210	49.1				
SS06	1/17/2024	0.5	<0.050	<0.300	<10.0	<10.0	<10.0	<10.0	16.0				
SS07	1/17/2024	0.5	<0.050	<0.300	<10.0	<10.0	<10.0	<10.0	64.0				
SS08	1/17/2024	0.5	<0.050	<0.300	<10.0	<10.0	<10.0	<10.0	64.0				
SS09	1/17/2024	0.5	<0.050	<0.300	<10.0	<10.0	<10.0	<10.0	48.0				
				Delineation S	Soil Samples								
PH01	01/12/2024	4	<0.050	<0.300	<10.0	10.4	<10.0	10.4	1,020				
PH01	01/12/2024	6	<0.050	<0.300	<10.0	<10.0	<10.0	<10.0	1,800				
PH01	01/12/2024	9	<0.050	<0.300	<10.0	<10.0	<10.0	<10.0	80.0				
PH02	01/12/2024	4	<0.050	<0.300	<10.0	<10.0	<10.0	<10.0	80.0				
PH02	01/12/2024	6	<0.050	<0.300	<10.0	<10.0	<10.0	<10.0	992				
PH02	01/12/2024	8	<0.050	<0.300	<10.0	<10.0	<10.0	<10.0	128				

Received by OCD: 2/16/2024 12:17:04 PM



TABLE 1 SOIL SAMPLE ANALYTICAL RESULTS

EVGSAU 2437-001 Maverick Permian, LLC Lea County, New Mexico

	Lou County, New Moxico												
Sample Date Depth (feet bgs)		Benzene Total BTEX TPH GRO (mg/kg) (mg/kg)		TPH GRO (mg/kg)	TPH DRO (mg/kg)	TPH ORO (mg/kg)	Total TPH (mg/kg)	Chloride (mg/kg)					
NMOCD Table I Closure Criteria (NMAC 19.15.29)			10	50	NE	NE	NE	100	600				
				Excavation S	Soil Samples								
SW01	01/12/2024	0-4	<0.050	<0.300	<10.0	<10.0	<10.0	<10.0	288				
SW02	01/15/2024	0-4	<0.050	<0.300	<10.0	15.4	<10.0	15.4	224				
SW03	01/15/2024	0-4	<0.050	<0.300	<10.0	<10.0	<10.0	<10.0	160				
SW04	01/17/2024	0-4	<0.050	<0.300	<10.0	62.1	<10.0	62.1	1,440				
SW04A	01/18/2024	0-4	<0.050	<0.300	<10.0	<10.0	<10.0	<10.0	160				
SW05	01/17/2024	0-4	<0.050	<0.300	<10.0	60.0	11.4	71.4	80.0				
SW06	01/17/2024	0-4	<0.050	<0.300	<10.0	<10.0	<10.0	<10.0	32.0				

Notes:

bgs: below ground surface mg/kg: milligrams per kilogram

NMOCD: New Mexico Oil Conservation Division BTEX: Benzene, Toluene, Ethylbenzene, and Xylenes TPH: Total Petroleum Hydrocarbon

GRO: Gasoline Range Organics DRO: Diesel Range Organics ORO: Oil Range Organics

Grey text represents samples that have been excavated Concentrations in **bota** exceed the NINIOCD Table I Closure Chiena of reclamation standard where applicable



APPENDIX A
ROE Request for Remediation Form
and ROE Permit



Stephanie Garcia Richard, Commissioner of Public Lands State of New Mexico

NMSLO Cultural Resources Cover Sheet Exhibit

NMCRIS Activity Number:

Exhibit Type (select one)

(if applicable)

ARMS Inspection/Review - Summarize the results (select one):

- (A) The entire area of potential effect or project area has been previously surveyed to current standards and **no cultural properties** were found within the survey area.
- (B) The entire area of potential effect or project area has been previously surveyed to current standards and **cultural properties were found** within the survey area.
- (C) The entire area of potential effect or project area has not been previously surveyed or has not been surveyed to current standards. A complete archaeological survey will be conducted and submitted for review.

Archaeological Survey

Findings:

Negative - No further archaeological review is required.

Positive - Have avoidance and protection measures been devised? Select one:

Comments:

Project Details	5	:
-----------------	---	---

NMSLO Lease Number (if available):

Cultural Resources Consultant:

Project Proponent (Applicant):

Project Title/Description:

Project Location:

County(ies):

PLSS/Section/Township/Range):

For NMSLO Agency Use Only:

NMSLO Lease Number:

Acknowledgment-Only:

Lease Analyst:

Date Exhibit Routed to Cultural Resources Office:

No person may alter the wording of the questions or layout of the cover sheet. The completion of this cover sheet by itself does not authorize anyone to engage in new surface disturbing activity before the review and approvals required by the Cultural Properties Protections Rule.

Form Revised 12 22

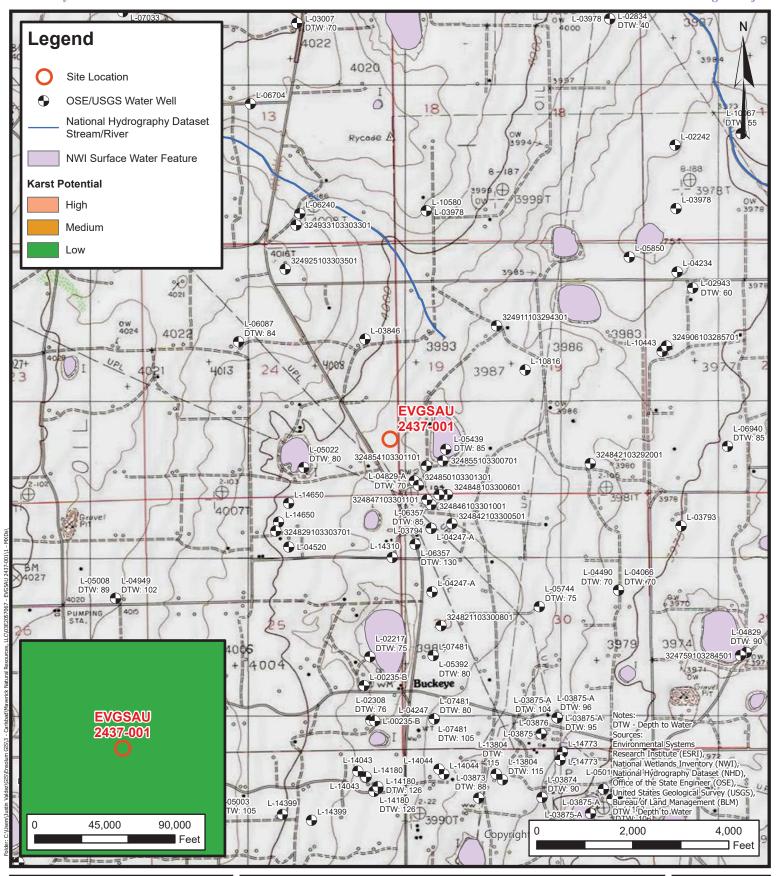


Stephanie Garcia Richard Commissioner of Public Lands

RIGHT OF ENTRY REQUEST FOR REMEDIATION

Company Nam	e Maverick Natural Resources, LLC
Address	1410 NW County Rd
City, State, Zip	Hobbs, NM 88240
Contact Person	Bryce Wagoner
Telephone #:	(928) 241-1862
Email:	Bryce.Wagoner@mavresources.com
Purpose of rea	<code>lest:</code> Request to remediate soil impacted by a release of crude oil and produced water
1 1	will be excavated and transported to a licensed disposal facility. All remediation activities
will comply with NM	OCD spill rules (19.15.29 NMAC). We expect to complete activities within 3 weeks.
Section 24	Township 178 Range 34E Unit Letter P
Qtr/Qtr SE/SE	County Lea
GPS Location	decimal degrees): Latitude 32.81668 W Longitude -103.50599 N
If this is a reme	ediation for a spill please attach a copy of the OCD C-141 form.
Is the complete	d C-141 attached? Yes ■ No □
Square footage	of spill impacted surface: 4,162 sq. ft.
Estimated squa	re footage of total disturbance: 63,275 sq. ft.
	an (attach addl. sheet if necessary) Maverick will backfill the excavation with clean g purchased topsoil for the upper 4 ft, if the excavation reaches that depth.
	will be contoured to match natural surroundings and seeded with an approved BLM seed mixture.
From intersection o	ons from nearest state highway or road (attach a map of the location): f CR-50 (Buckeye Rd) and NM-238 N, head North on NM-238 N and continue for 0.72 miles. Turn d access road and continue for 0.32 miles. Turn left and follow to Site approximately 0.14 miles.
Lease number	associated with the ROE request: _B014040008
Well Name and	l/or Operator (if applicable): EVGSAU 2437-001
Time expected	to complete remediation: 3 weeks
Personnel preso	ent on State Land crew and environmental oversight
Equipment & r	naterials present on State Land Yes; backhoe or trackhoe and loader
\$50.00 applica	tion fee and \$500.00 permit amount (based on 180 days) renewable for up to 3 yrs.
•	The Commissioner of Public Lands P. O. Box 1148 Santa Fe, NM 87504-1148

^{*} When you provide a check as payment, you authorize the State of New Mexico to either use information from your check to make a one-time electronic fund transfer from your account or to process the payment as a check transaction.

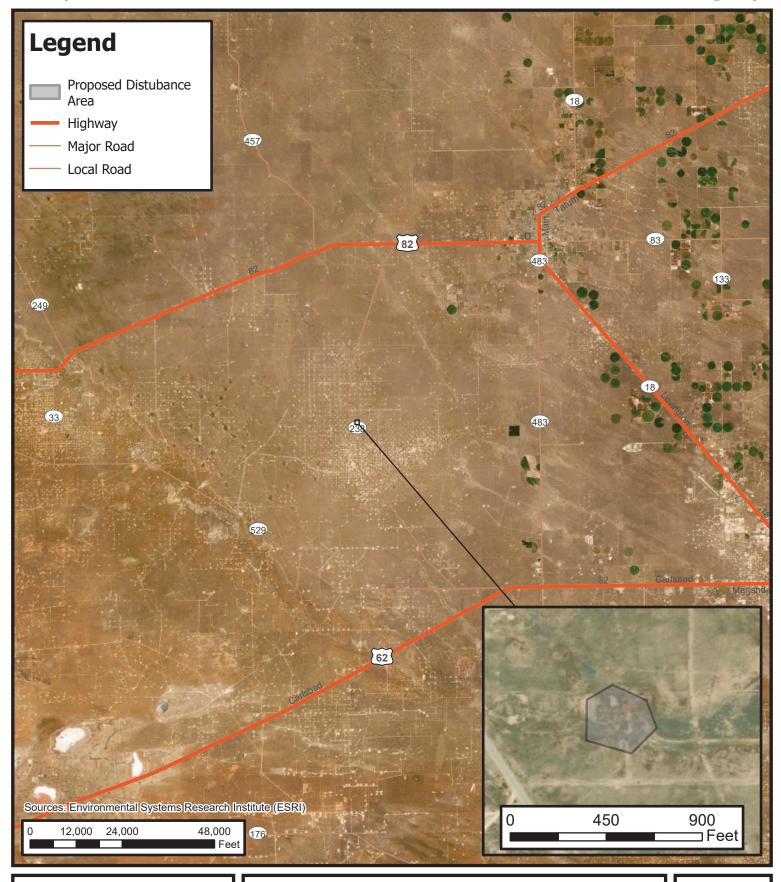




Site Receptor Map

Maverick Permian, LLC EVGSAU 2437-001 Incident ID: NAPP2303273838 SESE, Sec 24, T17S, R34E Lea County, New Mexico FIGURE

1





Right of Entry Site Map

Maverick Permian, LLC EVGSAU 2437-001 Incident ID: NAPP2303273838 SESE, Sec 24, T17S, R34E Lea County, New Mexico FIGURE

2



State of New Mexico Commissioner of Public Lands

Stephanie Garcia Richard COMMISSIONER

310 OLD SANTA FE TRAIL P.O. BOX 1148 SANTA FE, NEW MEXICO 87504-1148 COMMISSIONER'S OFFICE Phone (505) 827-5760 Fax (505) 827-5766 www.nmstatelands.org

April 11, 2023

Maverick Natural Resources, LLC 1410 NW County Rd Hobbs, NM 88240

Attn: BryceWagoner

Re: Right-of-Entry Permit No.: RE-6494/EVGSAU 2437-01

Dear Applicant:

Enclosed is the completed captioned Right-of-Entry permit. If any corrections are necessary, please let us know and we will retype or amend this permit as necessary.

The New Mexico State Land Office requires you to notify any surface lessees that will be impacted by your project prior to construction.

If you have any questions, or if we may be of further assistance, please do not hesitate to contact Amy Velazquez of my staff at (505) 827-5789.

Sincerely,

James S. Bordegaray

Director, Commercial Resources Division

JSB/alv



NEW MEXICO STATE LAND OFFICE

Commissioner of Public Lands Stephanie Garcia Richard New Mexico State Land Office Building P.O. Box 1148, Santa Fe, NM 87504-1148

RIGHT OF ENTRY PERMIT CONTRACT NO. RE – 6494

This Agreement is made and entered into between the COMMISSIONER OF PUBLIC LANDS (the "Commissioner") and

Maverick Natural Resources, LLC 1410 NW County Rd Hobbs, NM 88240

("Permittee"). The parties agree as follows:

1. RIGHT OF ENTRY ("ROE")

The Commissioner grants to Permittee, and its authorized representatives, employees, and contractors, permission to use the state trust lands identified below (the "Premises"), and ingress and egress to the Premises, for the sole purposes of (1) surveying/conducting an environmental investigation on the site of a produced water and crude oil spill (the "Premises"), **EVGSAU 2437-001**, Incident No. nAPP2303273838, and (2) conducting surface reclamation activities, including removal of equipment and debris, and any required remediation per 19.2.100.67 NMAC.

The Premises is situated in the following location in **Lea County**, New Mexico:

Section	Township	Range	Subdivision	County	Longitude/Latitude
24	17S	34E	SE4SE4	Lea	32.81668,-103.50599

2. TERM AND TERMINATION

Right of entry is granted for a term of 180 days, commencing on the execution date of this document by the Commissioner of Public Lands.

3. FEES

\$ 50.00 Application Fee \$ 500.00 Permit Fee \$ 550.00 Total Fee

Page 1 of 3

RE-6494

4. CONDITIONS OF USE

- A. The issuance of this ROE does not guarantee that any subsequent lease, permit or any other instrument will be issued to Permittee for the Premises.
- B. No blading or widening of any roads that provide access to the Premises is permitted under this ROE.
- C. No sale of any material extracted from the Premises is allowed under this ROE.
- D. Permittee shall observe all applicable federal, state and local laws and regulations.
- E. Permittee shall take all reasonable precautions to prevent and suppress forest, brush and grass fires and prevent pollution of waters on or in the vicinity of the Premises.
- F. Permittee shall not block or disrupt roads or trails commonly in use.
- G. This ROE is subject to any and all easements and rights-of-way previously granted and now in force and affect.
- H. Permittee shall be responsible for repair and restitution for damage to any Premises or improvements as a result of activities related to this ROE.
- I. Prior to entering the Premises, Permittee must identify and contact any existing surface lessees. The grant of this ROE does not allow access across private lands.
- J. Permittee may utilize this ROE upon its execution for inspection of the Premises and to conduct any necessary tests or inspections. Permittee may not conduct remediation or reclamation work until it has submitted a written plan for such work, and received State Land Office approval.
- K. Personnel present on State Land: Maverick Natural Resources personnel and contractors.
- L. Equipment and materials present on State Land: Heavy equipment, trucks, and associated materials.

5. SITE CONDITIONS

- A. No surface disturbance, other than soil sampling, except as described in a reclamation plan submitted to and approved by the State Land Office.
- B. Access to the Premises shall be over existing roads.
- C. The natural environmental conditions that exist contemporaneously with this grant of ROE shall be preserved and protected. Permittee must follow all applicable environmental and cultural resource protection laws and regulations.

6. INDEMNITY

Permittee shall save, hold harmless, indemnify and defend the State of New Mexico, the Commissioner and Commissioner's employees, agents and contractors, in both their official and individual capacities, from any and all liability, claims, losses, damages, or expenses of any character or nature whatsoever, including but not limited to attorney's fees, court costs, loss of land value or use, third party claims, penalties, or removal, remedial or restoration costs arising out of, or alleged to arise out of Permittee's operations or presence on the Premises (or operations or presence of his representatives, employees, or contractors).

7. SURVIVAL OF TERMS

Permittee's obligations regarding indemnity, site conditions, and compliance with applicable standards and laws, shall survive the termination, cancellation or relinquishment of this Agreement, and any cause of action of the Commissioner to enforce any right, liability, claim, loss, damage or expense under those paragraphs shall not be deemed to accrue until the Commissioner's actual discovery of said right, liability, claim, loss, damage or expense.

8. NOTIFICATION

Permittee must notify the State Land Office immediately in the event Permittee or his representatives, employees, or contractors observe any spill, fire, or other emergency on the Premises, or if Permittee or his representatives, employees, or contractors experience any serious injury while on the Premises.

WITNESS	the hands	of PERMIT	TEE and	I COMMI	SSIONER	on the	day(s)	and year	r entered
below.									

PERMITTEE SIGNATURE	DATE:
Bryce Wagoner	v
HSE Specialist	
PERMITTEE NAME AND TITLE (PRINT)	
SEAL:	BY: Man John Man Stephanie Garcia Richard Commissioner of Public Lands
	DATE: 04/11/2023



APPENDIX B

Referenced Well Records



New Mexico Office of the State Engineer

Point of Diversion Summary

(quarters are 1=NW 2=NE 3=SW 4=SE)

(quarters are smallest to largest)

(NAD83 UTM in meters)

Well Tag **POD Number**

Q64 Q16 Q4 Sec Tws Rng

L 04829 POD7

3 19 17S 35E

640012 3631688*

Driller License: 99

Driller Company:

O.R. MUSSELWHITE WATER WELL SE

Driller Name:

MUSSELWHITE, O.R. (LD)

Drill Start Date: 03/25/1968

Drill Finish Date:

03/30/1968

Plug Date:

Log File Date:

04/04/1968

PCW Rcv Date:

Depth Well:

06/24/1968

210 feet

Source:

Shallow

Pump Type: Casing Size: **SUBMER**

10.75

Pipe Discharge Size:

200

Estimated Yield: Depth Water:

70 feet

The data is furnished by the NMOSE/ISC and is accepted by the recipient with the expressed understanding that the OSE/ISC make no warranties, expressed or implied, concerning the accuracy, completeness, reliability, usability, or suitability for any particular purpose of the data.

1/17/23 9:00 AM

POINT OF DIVERSION SUMMARY

Received by OCD: 2/16/2024 12:17:04 PM

^{*}UTM location was derived from PLSS - see Help

USGS Home **Contact USGS** Search USGS

Data Category:		Geographic Area:	
Groundwater	~	United States	~ [

Click to hideNews Bulletins

• See the <u>Water Data for the Nation Blog</u> for the latest news and updates.

Groundwater levels for the Nation

Important: Next Generation Monitoring Location Page

Search Results -- 1 sites found

Agency code = usgs site_no list =

• 324854103301101

Minimum number of levels = 1

Save file of selected sites to local disk for future upload

USGS 324854103301101 17S.35E.19.3332231

Lea County, New Mexico Latitude 32°48'54", Longitude 103°30'11" NAD27 Land-surface elevation 3,992.5 feet above NGVD29 The depth of the well is 226 feet below land surface. The depth of the hole is 226 feet below land surface.

This well is completed in the High Plains aquifer (N100HGHPLN) national aquifer.

This well is completed in the Ogallala Formation (1210GLL) local aquifer.

Output formats

ble of data
b-separated data
raph of data
eselect period

Date	Time	? Water- level date- time accuracy	? Parameter code	Water level, feet below land surface	Water level, feet above specific vertical datum	Referenced vertical datum	? Status	? Method of measurement	? Measuring agency	? Source of measurement	? Water- level approval status
1980-09-30		D	62610		3915.84	NGVD29	1	S			Α
1980-09-30		D	62611		3917.35	NAVD88	1	S			А
1980-09-30		D	72019	76.66			1	S			Α

Explanation

Section	Code	Description
Water-level date-time accuracy	D	Date is accurate to the Day
Parameter code	62610	Groundwater level above NGVD 1929, feet
Parameter code	62611	Groundwater level above NAVD 1988, feet
Parameter code	72019	Depth to water level, feet below land surface
Referenced vertical datum	NAVD88	North American Vertical Datum of 1988
Referenced vertical datum	NGVD29	National Geodetic Vertical Datum of 1929
Status	1	Static
Method of measurement	S	Steel-tape measurement.
Measuring agency		Not determined
Source of measurement		Not determined
Water-level approval status	А	Approved for publication Processing and review completed.

Questions about sites/data? Feedback on this web site Automated retrievals <u>Help</u> Data Tips Explanation of terms
Subscribe for system changes <u>News</u>

Accessibility FOIA Policies and Notices

<u>U.S. Department of the Interior</u> | <u>U.S. Geological Survey</u> **Title: Groundwater for USA: Water Levels**

URL: https://nwis.waterdata.usgs.gov/nwis/gwlevels?

Privacy

Page Contact Information: <u>USGS Water Data Support Team</u>



Received by OCD: 2/16/2024 12:17:04 PM

Page Last Modified: 2023-01-16 15:04:20 EST 0.3 0.24 nadww01



APPENDIX C

Lithologic Soil Sampling Logs

								Sample Name: PH01	Date: 1/12/24			
							B. 4	Site Name: EVGSAU-2437	2000. 2/ 22/ 2 :			
			N	3	OL	. U		Incident Number: NAPP230327383	38			
								Job Number: : 03D2057067				
LITHOLOGIC / SOIL SAMPLING LOG								Logged By: Ronni Hayes	Method: Trackhoe			
Coord	linates: 32							Hole Diameter: ~3 ft	Total Depth: 10'			
Comm	ents: Field	screenir	ng co	nducted wi	ith HACH Chl	oride Test St	trips and f	PID for chloride and vapor, respecti	vely. Chloride			
test pe	test performed with 1:4 dilution factor of soil to distilled water. 40% correction factor included.											
Moisture Content	Content Chloride (ppm) Vapor (ppm) Samble ID Sample ID USCS/Rock Symbol							Lithologic Descriptions				
D D					I	L - 1 - 2 - 2 - 3		Open excavation	0-4 feet			
D	1,025	4.8	N	PH01	4 - -	- - - 4	SW	SAND: fine to medium grain medium sized gravel, poorly stained, strong hydrocarbor	graded, heavily			
D	1,300	0.6	N		- - -	- 5 -	SW	SAA GRAVEL: medium to fine gra	nined trace amounts			
D	1,624	0.6	N	PH01	6 -	- - 6 -	GM	of silty sand, poorly graded, strong hydrocarbon odor.	heavily stained,			
D	1,025	0.1	N		- - -	- - 7 -	GM	GRAVEL: medium to fine gra silty sand, poorly graded, he hydrocarbon odor.	-			
D	1,109	0.1	N		- -	- - 8 -	GM	SAA				
D	<156.8	0.0	N	PH01	9 -	- - 9 -	GM	GRAVEL: medium to fine gra silty sand, poorly graded, he hydrocarbon odor.	•			
D	<156.8	0.0	N		-	- 10 - 10 	GM	SAA TD at 10 ft bgs				
					-	-						

								Sample Name: PH02	Date: 1/12/24
	7				~ I			Site Name: EVGSAU-2437	Dutc. 1/12/24
ENSOLUM							Incident Number: NAPP2303273838		
							Job Number: : 03D2057067		
LITHOLOGIC / SOIL SAMPLING LOG							Logged By: Ronni Hayes	Method: Trackhoe	
Coordinates: 32.816715, -103.506042								Hole Diameter: ~3 ft	Total Depth: 8 ft bgs
Comments: Field screening conducted with HACH Chloride Test Strips and PI									
test performed with 1:4 dilution factor of soil to distilled water. 40% correction factor included.									
Moisture Content	Chloride (ppm)	Vapor (ppm)	Staining	Sample ID	Sample Depth (ft bgs)	Depth (ft bgs)	USCS/Rock Symbol	Lithologic Des	scriptions
						L - 1 2 3		Open excavation SAND: fine to medium grain	
D	<156.8		N	PH02	4 -	- 4 	SW	medium sized gravel, poorly stained, strong hydrocrbon	y graded, heavily
D D	<156.8 1,080	0.8	N	PH02	6 -	- 5 - - - 6	SW	GRAVEL: medium to fine grained, trace amounts of silty sand, poorly graded, slight hydrocarbon odor.	
D	526.4	0.2			-	- - - 7 -	GM	GRAVEL: medium to fine grasilty sand, poorly graded, no	
D	364	0.0	N	PH02	8	8	GM	SAA TD at 8 ft bgs	



APPENDIX D

Photographic Log



Photographic Log Maverick Natural Resources, LLC EVGSAU 2437-001 NAPP2303273838



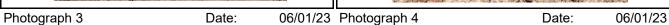


Photograph 1 Date: 01/11/23 Photograph 2 Date: 06/01/23

Description: Soil staining in release footprint Description: Excavation activities

View: Northeast View: Northwest





Description: Historical pit

View: East

Description: Historical pit

View: West

Page 1 of 3



Photographic Log Maverick Natural Resources, LLC EVGSAU 2437-001 NAPP2303273838





Photograph 5 Date: 06/01/23 Photograph 6 Date: 06/01/23

View: West View: South





Photograph 7 Date: 06/14/23 Photograph 8 Date: 06/14/23

View: West View: East



Photographic Log Maverick Natural Resources, LLC EVGSAU 2437-001 NAPP2303273838





Photograph 9 Date: 01/12/24 Photograph 10 Date: 01/19/24

View: West View: North





Photograph 11 Date: 01/22/24 Photograph 12 Date: 01/23/24

Description: Liner Installation Description: Backfilled Excavation

View: Northwest View: Northeast



APPENDIX E

Laboratory Analytical Reports & Chain of Custody Documentation

Environment Testing

ANALYTICAL REPORT

PREPARED FOR

Attn: Kalei Jennings Ensolum 601 N. Marienfeld St. Suite 400 Midland, Texas 79701

Generated 1/18/2023 1:38:25 PM

JOB DESCRIPTION

EVGSU 2437-001 SDG NUMBER Lea County

JOB NUMBER

890-3833-1

Eurofins Carlsbad 1089 N Canal St. Carlsbad NM 88220

Eurofins Carlsbad

Job Notes

Analytical test results meet all requirements of the associated regulatory program (i.e., NELAC (TNI), DoD, and ISO 17025) unless otherwise noted under the individual analysis.

Authorization

Generated 1/18/2023 1:38:25 PM

Authorized for release by Jessica Kramer, Project Manager <u>Jessica.Kramer@et.eurofinsus.com</u> (432)704-5440

Eurofins Carisbad is a laboratory within Eurofins Environment Testing South Central, LLC, a company within Eurofins Environment Testing Group of Companies

9

3

4

5

7

8

4.6

4 4

12

Client: Ensolum Laboratory Job ID: 890-3833-1 Project/Site: EVGSU 2437-001

SDG: Lea County

Table of Contents

Cover Page	1
Table of Contents	3
Definitions/Glossary	4
Case Narrative	5
Client Sample Results	6
Surrogate Summary	13
QC Sample Results	14
QC Association Summary	20
Lab Chronicle	23
	26
Method Summary	27
Sample Summary	28
Chain of Custody	29
Receipt Checklists	30

Definitions/Glossary

Client: Ensolum Job ID: 890-3833-1

Project/Site: EVGSU 2437-001 SDG: Lea County

Qualifiers

· V	

Qualifier	Qualifier Description
*+	LCS and/or LCSD is outside acceptance limits, high biased.
F1	MS and/or MSD recovery exceeds control limits.
F2	MS/MSD RPD exceeds control limits
S1+	Surrogate recovery exceeds control limits, high biased.
U	Indicates the analyte was analyzed for but not detected.
GC Semi V	DA COMPANIENTE DE LA COMPANIENTE DEL COMPANIENTE DE LA COMPANIENTE

Qualifier	Qualifier Description
S1+	Surrogate recovery exceeds control limits, high biased.
U	Indicates the analyte was analyzed for but not detected.

HPLC/IC

Qualifier	Qualifier Description
4	MS, MSD: The analyte present in the original sample is greater than 4 times the matrix spike concentration; therefore, control limits are not
	applicable.
E	Result exceeded calibration range.
U	Indicates the analyte was analyzed for but not detected.

Glossarv

Glossary	
Abbreviation	These commonly used abbreviations may or may not be present in this report.
¤	Listed under the "D" column to designate that the result is reported on a dry weight basis
%R	Percent Recovery
CFL	Contains Free Liquid
CFU	Colony Forming Unit
CNF	Contains No Free Liquid
DER	Duplicate Error Ratio (normalized absolute difference)
Dil Fac	Dilution Factor
DL	Detection Limit (DoD/DOE)
DL, RA, RE, IN	Indicates a Dilution, Re-analysis, Re-extraction, or additional Initial metals/anion analysis of the sample
DLC	Decision Level Concentration (Radiochemistry)
EDL	Estimated Detection Limit (Dioxin)
LOD	Limit of Detection (DoD/DOE)

LOQ	Limit of Quantitation (DoD/DOE)
MCL	EPA recommended "Maximum Contaminant Level"
MDA	Minimum Detectable Activity (Radiochemistry)
MDC	Minimum Detectable Concentration (Radiochemistry)

MDL	Method Detection Limit
ML	Minimum Level (Dioxin)
MPN	Most Probable Number
MQL	Method Quantitation Limit

NC Not Calculate

ND Not Detected at the re	eporting limit (or MDL or EDL if shown)
---------------------------	---

Negative / Absent
Positive / Present
Practical Quantitation Limit

PRES	Presumptive
QC	Quality Control

ry	J	1		,	/		,		١	r	l	Ì	į	Į	1	1	;	1	1	1	1	İ	Į	į	į	į	į	į	į	į	į	į	į	į	t	t	į	t	İ	1	1	1	1	1	1	1	1	1	1	1	1	;	;	1	1	1	1	;	;	;	;	3	3	3	3	3	3	3	5	5		į	İ	į	į	l	1	Ì	l	;	ŝ	6	١	Į)	C	J	כ	(į	į	Į	t	C	(ı	3	ć	ć	ζ	7	F	(1)	כ	C	jį	t	а	16	₹	5	F	ı	r	10	C	r	r	r	r	Ξ	E	E)	E	/ (٧	١
1)	У	У	У)))	1		1	l	Ì	į	į	1	1	;	1	1	1	1	İ	į	į	į	į	į	į	į	į	į	į	į	į	t	t	Į	t	İ	1	1	1	1	1	1	1	1	1	1	1	1	;	;	1	1	1	1	;	;	;	;	3	3	3	3	3	3	3	5	5		į	İ	į	į	l	1	Ì	l	;	ŝ	6	١	Į)	C	J	כ	(į	į	Į	t	C	(ı	3	ć	ć	ζ	7	F	(1)	כ	C	jį	t	а	16	₹	5	F	ı	r	10	C	r	r	r	r	Ξ	E	E)	E	/ (٧	١

RL Reporting Limit or Requested Limit (Radiochemistry)

RPD Relative Percent Difference, a measure of the relative difference between two points

TEF Toxicity Equivalent Factor (Dioxin) Toxicity Equivalent Quotient (Dioxin) TEQ

TNTC Too Numerous To Count

Case Narrative

Client: Ensolum

Project/Site: EVGSU 2437-001

Job ID: 890-3833-1

SDG: Lea County

Job ID: 890-3833-1

Laboratory: Eurofins Carlsbad

Narrative

Job Narrative 890-3833-1

Receipt

The samples were received on 1/11/2023 4:35 PM. Unless otherwise noted below, the samples arrived in good condition, and, where required, properly preserved and on ice. The temperature of the cooler at receipt time was 4.0°C

Receipt Exceptions

The following samples were received and analyzed from an unpreserved bulk soil jar: SS01 (890-3833-1), SS02 (890-3833-2), SS03 (890-3833-3), SS04 (890-3833-4), SS05 (890-3833-5), SS06 (890-3833-6), SS07 (890-3833-7) and SS08 (890-3833-8).

GC VOA

Method 8021B: Surrogate recovery for the following samples were outside control limits: SS01 (890-3833-1) and SS02 (890-3833-2). Evidence of matrix interference is present; therefore, re-extraction and/or re-analysis was not performed.

Method 8021B: Surrogate recovery for the following samples were outside control limits: SS03 (890-3833-3) and SS04 (890-3833-4). Evidence of matrix interference is present; therefore, re-extraction and/or re-analysis was not performed.

Method 8021B: The matrix spike / matrix spike duplicate (MS/MSD) recoveries and precision for preparation batch 880-43910 and analytical batch 880-43961 was outside control limits. Sample matrix interference and/or non-homogeneity is suspected.

Method 8021B: LCSD biased high. Since only an acceptable LCS is required per the method, the data has been qualified and reported. (LCSD 880-43910/2-A)

Method 8021B: Surrogate recovery for the following samples were outside control limits: SS01 (890-3833-1) and SS02 (890-3833-2). Evidence of matrix interference is present; therefore, re-extraction and/or re-analysis was not performed.

Method 8021B: The matrix spike / matrix spike duplicate (MS/MSD) recoveries for preparation batch 880-43991 and analytical batch 880-44129 were outside control limits for one or more analytes, see QC Sample Results for detail. Sample matrix interference and/or non-homogeneity are suspected because the associated laboratory control sample (LCS) recovery is within acceptance limits.

No additional analytical or quality issues were noted, other than those described above or in the Definitions/ Glossary page.

GC Semi VOA

Method 8015MOD NM: Surrogate recovery for the following samples were outside control limits: SS01 (890-3833-1), SS02 (890-3833-2), SS03 (890-3833-3), SS04 (890-3833-4), SS05 (890-3833-5), SS07 (890-3833-7), SS08 (890-3833-8), (MB 880-43909/1-A) and (890-3831-A-1-A). Evidence of matrix interferences is not obvious.

No additional analytical or quality issues were noted, other than those described above or in the Definitions/ Glossary page.

HPLC/IC

Method 300 ORGFM 28D: The native sample, matrix spike, and matrix spike duplicate (MS/MSD) associated with preparation batch 880-43970 and analytical batch 880-44164 were performed at the same dilution. Due to the additional level of analyte present in the spiked samples, the concentration of Chloride in the MS/MSD was above the instrument calibration range. The data have been reported and qualified.

Method 300_ORGFM_28D: The matrix spike / matrix spike duplicate (MS/MSD) recoveries and precision for preparation batch 880-43970 and analytical batch 880-44164 were outside control limits. Sample matrix interference and/or non-homogeneity are suspected because the associated laboratory control sample / laboratory sample control duplicate (LCS/LCSD) precision was within acceptance limits.

No additional analytical or quality issues were noted, other than those described above or in the Definitions/ Glossary page.

Lab Sample ID: 890-3833-1

Client Sample Results

Client: Ensolum Job ID: 890-3833-1 Project/Site: EVGSU 2437-001 SDG: Lea County

Client Sample ID: SS01

Date Collected: 01/11/23 13:15 Date Received: 01/11/23 16:35

Sample Depth: 0.5'

Analyte	Result	Qualifier	RL	Unit	D	Prepared	Analyzed	Dil Fa
Benzene	12.7		0.498	mg/Kg		01/16/23 14:35	01/17/23 15:34	25
Toluene	93.1		0.498	mg/Kg		01/16/23 14:35	01/17/23 15:34	25
Ethylbenzene	85.9		0.498	mg/Kg		01/16/23 14:35	01/17/23 15:34	25
m-Xylene & p-Xylene	70.0		0.996	mg/Kg		01/16/23 14:35	01/17/23 15:34	25
o-Xylene	35.0		0.498	mg/Kg		01/16/23 14:35	01/17/23 15:34	250
Xylenes, Total	105		0.996	mg/Kg		01/16/23 14:35	01/17/23 15:34	25
Surrogate	%Recovery	Qualifier	Limits			Prepared	Analyzed	Dil Fa
4-Bromofluorobenzene (Surr)	471	S1+	70 - 130			01/13/23 13:50	01/16/23 16:24	5
1,4-Difluorobenzene (Surr)	70		70 - 130			01/13/23 13:50	01/16/23 16:24	5
Method: TAL SOP Total BTEX	- Total BTEX Cald	culation						
Analyte	Result	Qualifier	RL	Unit	D	Prepared	Analyzed	Dil Fa
Total BTEX	297		0.996	mg/Kg			01/17/23 14:40	
Method: SW846 8015 NM - Dies	sel Range Organ	ice (DBO) (GC)					
Analyte		Qualifier	RL	Unit	D	Prepared	Analyzed	Dil Fa
Total TPH	41300		500	mg/Kg			01/16/23 16:51	
Method: SW846 8015B NM - Di	esel Range Orga	nics (DRO)	(GC)					
Analyte		Qualifier	RL	Unit	D	Prepared	Analyzed	Dil Fa
Gasoline Range Organics (GRO)-C6-C10	4660		500	mg/Kg		01/13/23 13:11	01/16/23 03:17	10
Diesel Range Organics (Over C10-C28)	32100		500	mg/Kg		01/13/23 13:11	01/16/23 03:17	10
Oll Range Organics (Over C28-C36)	4570		500	mg/Kg		01/13/23 13:11	01/16/23 03:17	1
Surrogate	%Recovery	Qualifier	Limits			Prepared	Analyzed	Dil Fa
1-Chlorooctane	196	S1+	70 - 130			01/13/23 13:11	01/16/23 03:17	1
o-Terphenyl	184	S1+	70 - 130			01/13/23 13:11	01/16/23 03:17	1
Method: MCAWW 300.0 - Anio	ns, Ion Chromato	graphy - S	oluble					
Analyte	Result	Qualifier	RL	Unit	D	Prepared	Analyzed	Dil Fa

Client Sample ID: SS02 Lab Sample ID: 890-3833-2 Matrix: Solid

Date Collected: 01/11/23 13:20 Date Received: 01/11/23 16:35

Sample Depth: 0.5'

Analyte	Result	Qualifier	RL	Unit	D	Prepared	Analyzed	Dil Fac
Benzene	9.37	*+	0.0998	mg/Kg		01/13/23 13:50	01/16/23 16:44	50
Toluene	79.0		0.497	mg/Kg		01/16/23 14:35	01/17/23 15:55	250
Ethylbenzene	85.7		0.497	mg/Kg		01/16/23 14:35	01/17/23 15:55	250
m-Xylene & p-Xylene	74.6		0.994	mg/Kg		01/16/23 14:35	01/17/23 15:55	250
o-Xylene	40.5		0.497	mg/Kg		01/16/23 14:35	01/17/23 15:55	250
Xylenes, Total	115		0.994	mg/Kg		01/16/23 14:35	01/17/23 15:55	250

Lab Sample ID: 890-3833-2

Client: Ensolum Job ID: 890-3833-1 Project/Site: EVGSU 2437-001 SDG: Lea County

Client Sample ID: SS02

Date Collected: 01/11/23 13:20 Date Received: 01/11/23 16:35

Sample Depth: 0.5'						
Surrogate	%Recovery	Qualifier	Limits	Prepared	Analyzed	Dil Fac
4 D (1		04:	70 400	04/40/00 40 50	04/40/00 40 44	

Surrogate	70Necovery	Qualifier	LIIIIII	riepaieu	Allalyzeu	DII Fac
4-Bromofluorobenzene (Surr)	561	S1+	70 - 130	01/13/23 13:50	01/16/23 16:44	50
1,4-Difluorobenzene (Surr)	121		70 - 130	01/13/23 13:50	01/16/23 16:44	50
_						

Method: TAL SOP Total BTEX - Tot	al BTEX Calculation						
Analyte	Result Qualifier	RL	Unit	D	Prepared	Analyzed	Dil Fac
Total BTEX	289	0.994	mg/Kg			01/17/23 14:40	1

Method: SW846 8015 NM - Diesel Range	Organ	ics (DRO) (G	C)					
Analyte	Result	Qualifier	RL	Unit	D	Prepared	Analyzed	Dil Fac
Total TPH	40200		499	mg/Kg			01/16/23 16:51	1

Analyte	Result Qualifier	RL	Unit	D	Prepared	Analyzed	Dil Fac
Gasoline Range Organics (GRO)-C6-C10	3960	499	mg/Kg		01/13/23 13:11	01/16/23 03:38	10
Diesel Range Organics (Over C10-C28)	31900	499	mg/Kg		01/13/23 13:11	01/16/23 03:38	10
Oll Range Organics (Over C28-C36)	4320	499	mg/Kg		01/13/23 13:11	01/16/23 03:38	10

Surrogate	%Recovery	Qualifier	Limits	Prepared	Analyzed	Dil Fac
1-Chlorooctane	195	S1+	70 - 130	01/13/23 13:11	01/16/23 03:38	10
o-Terphenyl	187	S1+	70 - 130	01/13/23 13:11	01/16/23 03:38	10

Method: MCAWW 300.0 - Anions, I	on Chromatography - Solu	ibie					
Analyte	Result Qualifier	RL	Unit	D	Prepared	Analyzed	Dil Fac
Chloride	8290	50.3	mg/Kg			01/17/23 17:09	10

Lab Sample ID: 890-3833-3 **Client Sample ID: SS03** Date Collected: 01/11/23 13:25 **Matrix: Solid**

Date Received: 01/11/23 16:35

Sample Depth: 0.5'

Analyte

Total BTEX

Analyte	Result	Qualifier	RL	Unit	D	Prepared	Analyzed	Dil Fa
Benzene	38.4		0.994	mg/Kg		01/16/23 14:35	01/17/23 20:02	500
Toluene	170		0.994	mg/Kg		01/16/23 14:35	01/17/23 20:02	500
Ethylbenzene	111		0.994	mg/Kg		01/16/23 14:35	01/17/23 20:02	500
m-Xylene & p-Xylene	90.6		1.99	mg/Kg		01/16/23 14:35	01/17/23 20:02	500
o-Xylene	41.3		0.994	mg/Kg		01/16/23 14:35	01/17/23 20:02	500
Xylenes, Total	132		1.99	mg/Kg		01/16/23 14:35	01/17/23 20:02	500
Surrogate	%Recovery	Qualifier	Limits			Prepared	Analyzed	Dil Fa
4-Bromofluorobenzene (Surr)	466	S1+	70 - 130			01/13/23 13:50	01/16/23 21:35	50
1,4-Difluorobenzene (Surr)	77		70 - 130			01/13/23 13:50	01/16/23 21:35	50

RL

1.99

Unit

mg/Kg

Eurofins Carlsbad

Analyzed

01/17/23 14:40

Prepared

Result Qualifier

451

1/18/2023

Dil Fac

Lab Sample ID: 890-3833-3

Client Sample Results

Client: Ensolum Job ID: 890-3833-1 Project/Site: EVGSU 2437-001 SDG: Lea County

Client Sample ID: SS03

Date Collected: 01/11/23 13:25 Date Received: 01/11/23 16:35

Sample Depth: 0.5'

Method: SW846 8015 NM - Diesel F	Range Organ	ics (DRO) (GC)					
Analyte	Result	Qualifier	RL	Unit	D	Prepared	Analyzed	Dil Fac
Total TPH	17100		250	mg/Kg			01/16/23 16:51	1

Analyte	Result	Qualifier	RL	Unit	D	Prepared	Analyzed	Dil Fac
Gasoline Range Organics (GRO)-C6-C10	3390		250	mg/Kg		01/13/23 13:11	01/16/23 04:00	5
Diesel Range Organics (Over C10-C28)	12000		250	mg/Kg		01/13/23 13:11	01/16/23 04:00	5
Oll Range Organics (Over C28-C36)	1730		250	mg/Kg		01/13/23 13:11	01/16/23 04:00	5
Surrogate	%Recovery	Qualifier	Limits			Prepared	Analyzed	Dil Fac
1-Chlorooctane	153	S1+	70 - 130			01/13/23 13:11	01/16/23 04:00	5

Method: MCAWW 300.0 - Anions, Ion Chromatography - Soluble							
Analyte	Result Qualifier	RL	Unit	D	Prepared	Analyzed	Dil Fac
Chloride	13400	100	mg/Kg			01/17/23 17:15	20

70 - 130

171 S1+

Client Sample ID: SS04 Lab Sample ID: 890-3833-4 **Matrix: Solid**

Date Collected: 01/11/23 13:30 Date Received: 01/11/23 16:35

Sample Depth: 0.5'

o-Terphenyl

Analyte	Result	Qualifier	RL	Unit	D	Prepared	Analyzed	Dil Fa
Benzene	9.62		1.00	mg/Kg		01/16/23 14:35	01/17/23 20:22	500
Toluene	74.8		1.00	mg/Kg		01/16/23 14:35	01/17/23 20:22	500
Ethylbenzene	73.8		1.00	mg/Kg		01/16/23 14:35	01/17/23 20:22	500
m-Xylene & p-Xylene	65.8		2.00	mg/Kg		01/16/23 14:35	01/17/23 20:22	500
o-Xylene	36.4		1.00	mg/Kg		01/16/23 14:35	01/17/23 20:22	500
Xylenes, Total	102		2.00	mg/Kg		01/16/23 14:35	01/17/23 20:22	500
Surrogate	%Recovery	Qualifier	Limits			Prepared	Analyzed	Dil Fac
4-Bromofluorobenzene (Surr)	423	S1+	70 - 130			01/13/23 13:50	01/16/23 21:56	50
1,4-Difluorobenzene (Surr) Method: TAL SOP Total BTEX	120 - Total BTEX Cald	culation	70 - 130			01/13/23 13:50	01/16/23 21:56	5(
Method: TAL SOP Total BTEX Analyte	- Total BTEX Cald	culation Qualifier	RL	Unit	<u>D</u>	01/13/23 13:50 Prepared	Analyzed	Dil Fac
Method: TAL SOP Total BTEX Analyte Total BTEX	- Total BTEX Cald Result 260	Qualifier	RL 2.00	Unit mg/Kg	<u>D</u>			Dil Fac
Method: TAL SOP Total BTEX Analyte Total BTEX Method: SW846 8015 NM - Dies	- Total BTEX Calc Result 260 sel Range Organ	Qualifier ics (DRO) (RL 2.00	mg/Kg		Prepared	Analyzed 01/17/23 14:40	Dil Fac
Method: TAL SOP Total BTEX Analyte Total BTEX Method: SW846 8015 NM - Die: Analyte	- Total BTEX Cald Result 260 sel Range Organ Result	Qualifier	RL 2.00	mg/Kg	<u>D</u>		Analyzed 01/17/23 14:40 Analyzed	Dil Fac
Method: TAL SOP Total BTEX Analyte Total BTEX Method: SW846 8015 NM - Die: Analyte Total TPH	- Total BTEX Calc Result 260 sel Range Organ Result 22100	Qualifier ics (DRO) (RL 2.00 RL 250	mg/Kg		Prepared	Analyzed 01/17/23 14:40	Dil Fac
Method: TAL SOP Total BTEX Analyte Total BTEX Method: SW846 8015 NM - Dies Analyte Total TPH Method: SW846 8015B NM - Diese	- Total BTEX Calc Result 260 sel Range Organ Result 22100 iesel Range Orga	Qualifier ics (DRO) (Qualifier nics (DRO)	RL 2.00 GC) RL 250 (GC)	mg/Kg Unit mg/Kg	<u>D</u>	Prepared Prepared	Analyzed 01/17/23 14:40 Analyzed 01/16/23 16:51	Dil Fac
Method: TAL SOP Total BTEX Analyte Total BTEX Method: SW846 8015 NM - Dies Analyte Total TPH Method: SW846 8015B NM - Dies Analyte	- Total BTEX Calc Result 260 sel Range Organ Result 22100 iesel Range Orga Result	Qualifier ics (DRO) (RL 2.00 GC) RL 250 (GC) RL	mg/Kg Unit mg/Kg Unit		Prepared Prepared	Analyzed 01/17/23 14:40 Analyzed 01/16/23 16:51 Analyzed	Dil Fac
Method: TAL SOP Total BTEX Analyte Total BTEX Method: SW846 8015 NM - Die: Analyte	- Total BTEX Calc Result 260 sel Range Organ Result 22100 iesel Range Orga	Qualifier ics (DRO) (Qualifier nics (DRO)	RL 2.00 GC) RL 250 (GC)	mg/Kg Unit mg/Kg	<u>D</u>	Prepared Prepared	Analyzed 01/17/23 14:40 Analyzed 01/16/23 16:51	Dil Fac

Matrix: Solid

Lab Sample ID: 890-3833-4

Lab Sample ID: 890-3833-5

Client Sample Results

Client: Ensolum Job ID: 890-3833-1 Project/Site: EVGSU 2437-001 SDG: Lea County

Client Sample ID: SS04

Date Collected: 01/11/23 13:30 Date Received: 01/11/23 16:35

Sample Depth: 0.5'

Method: SW846 8015B NM - Diesel Range Organics (DRO) (GC) (Continued)								
Analyte	Result	Qualifier	RL	Unit	D	Prepared	Analyzed	Dil Fac
Oll Range Organics (Over C28-C36)	2350		250	mg/Kg		01/13/23 13:11	01/16/23 04:21	5

Surrogate	%Recovery	Qualifier	Limits	Prepared	Analyzed	Dil Fac
1-Chlorooctane	161	S1+	70 - 130	01/13/23 13:11	01/16/23 04:21	5
o-Terphenyl	171	S1+	70 - 130	01/13/23 13:11	01/16/23 04:21	5

Method: MCAWW 300.0 - Anions, Ion Chromatography - Soluble

Analyte	Result Qualifier	RL	Unit	D	Prepared	Analyzed	Dil Fac
Chloride	13600	99.6	mg/Kg			01/17/23 17:21	20

Client Sample ID: SS05

Date Collected: 01/11/23 13:35 Date Received: 01/11/23 16:35

Sample Depth: 0.5'

Method: SW846 8021B - Volat	tile Organic Comp	ounds (GC)						
Analyte	Result	Qualifier	RL	Unit	D	Prepared	Analyzed	Dil Fac
Benzene	0.152	*+	0.0498	mg/Kg		01/13/23 13:50	01/16/23 22:17	25
Toluene	0.297		0.0498	mg/Kg		01/13/23 13:50	01/16/23 22:17	25
Ethylbenzene	0.145	*+	0.0498	mg/Kg		01/13/23 13:50	01/16/23 22:17	25
m-Xylene & p-Xylene	0.148		0.0996	mg/Kg		01/13/23 13:50	01/16/23 22:17	25
o-Xylene	0.0830		0.0498	mg/Kg		01/13/23 13:50	01/16/23 22:17	25
Xylenes, Total	0.231		0.0996	mg/Kg		01/13/23 13:50	01/16/23 22:17	25

Surrogate	%Recovery	Qualifier	Limits	Prepared	Analyzed	Dil Fac
4-Bromofluorobenzene (Surr)	103		70 - 130	01/13/23 13:50	01/16/23 22:17	25
1,4-Difluorobenzene (Surr)	121		70 - 130	01/13/23 13:50	01/16/23 22:17	25

Method: TAL SOP Total BTEX - Total BTEX Calculation

Analyte	Result Qualifier	RL	Unit	D	Prepared	Analyzed	Dil Fac
Total BTEX	0.825	0.0996	mg/Kg			01/17/23 14:40	1

Analyte	Result	Qualifier	RL	Unit	D	Prepared	Analyzed	Dil Fac
Total TPH	7210		49.9	mg/Kg			01/16/23 16:51	1

Method: SW846 8015B NM - Diesel Range Organics (DRO) (GC)

Analyte	Result	Qualifier	KL	Unit	D	Prepared	Anaiyzed	DII Fac
Gasoline Range Organics	7210		49.9	mg/Kg		01/13/23 13:11	01/16/23 01:29	1
(GRO)-C6-C10								
Diesel Range Organics (Over	<49.9	U	49.9	mg/Kg		01/13/23 13:11	01/16/23 01:29	1
C10-C28)								
Oll Range Organics (Over C28-C36)	<49.9	U	49.9	mg/Kg		01/13/23 13:11	01/16/23 01:29	1

Surrogate	%Recovery	Qualifier	Limits	Prepared	Analyzed	Dil Fac
1-Chlorooctane	113		70 - 130	01/13/23 13:11	01/16/23 01:29	1
o-Terphenyl	137	S1+	70 - 130	01/13/23 13:11	01/16/23 01:29	1

١				
	Method: MCAWW	300.0 - Anions	. Ion Chromatogra	phy - Soluble

Analyte	Result	Qualifier	RL	Unit	D	Prepared	Analyzed	Dil Fac
Chloride	49.1		4.97	mg/Kg			01/17/23 17:26	1

Eurofins Carlsbad

Page 9 of 31 Released to Imaging: 4/10/2024 3:07:51 PM

Lab Sample ID: 890-3833-6

Client Sample Results

Client: Ensolum

Project/Site: EVGSU 2437-001

SDG: Lea County

Client Sample ID: SS06

Date Collected: 01/11/23 13:40 Date Received: 01/11/23 16:35

Sample Depth: 0.5'

Analyte	Result	Qualifier	RL	Unit	D	Prepared	Analyzed	Dil Fac
Benzene	<0.0495	U *+	0.0495	mg/Kg		01/13/23 13:50	01/16/23 22:37	25
Toluene	0.155		0.0495	mg/Kg		01/13/23 13:50	01/16/23 22:37	25
Ethylbenzene	0.126	*+	0.0495	mg/Kg		01/13/23 13:50	01/16/23 22:37	25
m-Xylene & p-Xylene	0.148		0.0990	mg/Kg		01/13/23 13:50	01/16/23 22:37	25
o-Xylene	0.0994		0.0495	mg/Kg		01/13/23 13:50	01/16/23 22:37	25
Xylenes, Total	0.247		0.0990	mg/Kg		01/13/23 13:50	01/16/23 22:37	25
Surrogate	%Recovery	Qualifier	Limits			Prepared	Analyzed	Dil Fac
4-Bromofluorobenzene (Surr)	101		70 - 130			01/13/23 13:50	01/16/23 22:37	25
1,4-Difluorobenzene (Surr)	123		70 - 130			01/13/23 13:50	01/16/23 22:37	25
Method: TAL SOP Total BTEX - 1	otal BTEX Cald	culation						
Analyte	Result	Qualifier	RL	Unit	D	Prepared	Analyzed	Dil Fac
Total BTEX	0.528		0.0990	mg/Kg			01/17/23 14:40	1
Method: SW846 8015 NM - Diese	al Range Organ	ics (DRO) ((3C)					
Analyte	0 0	Qualifier	RL	Unit	D	Prepared	Analyzed	Dil Fac
Total TPH	50.1		50.0	mg/Kg			01/16/23 16:51	1
Method: SW846 8015B NM - Dies	sel Range Orga	nics (DRO)	(GC)					
Analyte	Result	Qualifier	RL	Unit	D	Prepared	Analyzed	Dil Fac
Gasoline Range Organics				mg/Kg	<u>D</u>	Prepared 01/13/23 13:11	Analyzed 01/16/23 00:24	
			RL		<u> </u>			1
Gasoline Range Organics (GRO)-C6-C10 Diesel Range Organics (Over	<50.0	U	RL 50.0	mg/Kg	<u>D</u>	01/13/23 13:11	01/16/23 00:24	1
Gasoline Range Organics (GRO)-C6-C10 Diesel Range Organics (Over C10-C28)	<50.0 50.1	U	50.0 50.0	mg/Kg	<u>D</u>	01/13/23 13:11	01/16/23 00:24	1
Gasoline Range Organics (GRO)-C6-C10 Diesel Range Organics (Over C10-C28) Oll Range Organics (Over C28-C36)	<50.0 50.1 <50.0	U	FL 50.0 50.0 50.0	mg/Kg	<u>D</u>	01/13/23 13:11 01/13/23 13:11 01/13/23 13:11	01/16/23 00:24 01/16/23 00:24 01/16/23 00:24	1 1 1 1 Dil Fac
Gasoline Range Organics (GRO)-C6-C10 Diesel Range Organics (Over C10-C28) Oll Range Organics (Over C28-C36) Surrogate	<50.0 50.1 <50.0 <i>%Recovery</i>	U	50.0 50.0 50.0 <i>Limits</i>	mg/Kg	<u>D</u>	01/13/23 13:11 01/13/23 13:11 01/13/23 13:11 <i>Prepared</i>	01/16/23 00:24 01/16/23 00:24 01/16/23 00:24 Analyzed	1 1 1 1 1 1 1 1 1 1 1 1 1 1 1 1 1 1 1
Gasoline Range Organics (GRO)-C6-C10 Diesel Range Organics (Over C10-C28) Oll Range Organics (Over C28-C36) Surrogate 1-Chlorooctane	<50.0 50.1 <50.0 %Recovery 108 127	U Qualifier	RL 50.0 50.0 50.0 Limits 70 - 130 70 - 130	mg/Kg	<u>D</u>	01/13/23 13:11 01/13/23 13:11 01/13/23 13:11 Prepared 01/13/23 13:11	01/16/23 00:24 01/16/23 00:24 01/16/23 00:24 Analyzed 01/16/23 00:24	1 1 1 1 1 1 1 1 1 1 1 1 1 1 1 1 1 1 1
Gasoline Range Organics (GRO)-C6-C10 Diesel Range Organics (Over C10-C28) OII Range Organics (Over C28-C36) Surrogate 1-Chlorooctane o-Terphenyl	<50.0 50.1 <50.0 %Recovery 108 127 5, lon Chromato	U Qualifier	RL 50.0 50.0 50.0 Limits 70 - 130 70 - 130	mg/Kg	<u>D</u>	01/13/23 13:11 01/13/23 13:11 01/13/23 13:11 Prepared 01/13/23 13:11	01/16/23 00:24 01/16/23 00:24 01/16/23 00:24 Analyzed 01/16/23 00:24	

Client Sample ID: SS07

Date Collected: 01/11/23 13:45 Date Received: 01/11/23 16:35

Sample Depth: 0.5'

Analyte	Result	Qualifier	RL	Unit	D	Prepared	Analyzed	Dil Fac
Benzene	<0.0497	U *+	0.0497	mg/Kg		01/13/23 13:50	01/16/23 22:58	25
Toluene	0.0839		0.0497	mg/Kg		01/13/23 13:50	01/16/23 22:58	25
Ethylbenzene	< 0.0497	U *+	0.0497	mg/Kg		01/13/23 13:50	01/16/23 22:58	25
m-Xylene & p-Xylene	<0.0994	U	0.0994	mg/Kg		01/13/23 13:50	01/16/23 22:58	25
o-Xylene	< 0.0497	U	0.0497	mg/Kg		01/13/23 13:50	01/16/23 22:58	25
Xylenes, Total	<0.0994	U	0.0994	mg/Kg		01/13/23 13:50	01/16/23 22:58	25
Surrogate	%Recovery	Qualifier	Limits			Prepared	Analyzed	Dil Fac
4-Bromofluorobenzene (Surr)	97		70 - 130			01/13/23 13:50	01/16/23 22:58	25

Eurofins Carlsbad

Lab Sample ID: 890-3833-7

Matrix: Solid

Lab Sample ID: 890-3833-7

Job ID: 890-3833-1

Client: Ensolum Project/Site: EVGSU 2437-001 SDG: Lea County

Client Sample ID: SS07

Date Collected: 01/11/23 13:45 Date Received: 01/11/23 16:35

Sample Depth: 0.5'

Method: SW846 8021B	Volatile Organic Compounds	(GC) (Continued)
MELITOU. SYVOTO OUZ ID	voiatile Organic Compounds	(GC) (Continueu)

Surrogate	%Recovery Qualifier	Limits	Prepared	Analyzed	Dil Fac
1,4-Difluorobenzene (Surr)	122	70 - 130	01/13/23 13:50	01/16/23 22:58	25

Method: TAL SOP Total BTEX - Total BTEX Calculation

Analyte	Result	Qualifier	RL	Unit	D	Prepared	Analyzed	Dil Fac
Total BTEX	< 0.0994	U	0.0994	mg/Kg			01/17/23 14:40	1

Analyte	Result	Qualifier	RL	Unit	D	Prepared	Analyzed	Dil Fac
Total TPH	<50.0	U	50.0	mg/Kg			01/16/23 16:51	1

Method: SW846 8	ROISE NM -	Diosal Panga	Organics	(DRO)	(CC)	
Method. 344046	OU IOD IAINI -	· Diesei Kange	Organics	(DKO) ((GC)	

Analyte	Result	Qualifier	RL	Unit	D	Prepared	Analyzed	Dil Fac
Gasoline Range Organics (GRO)-C6-C10	<50.0	U	50.0	mg/Kg		01/13/23 13:11	01/16/23 00:45	1
Diesel Range Organics (Over C10-C28)	<50.0	U	50.0	mg/Kg		01/13/23 13:11	01/16/23 00:45	1
Oll Range Organics (Over C28-C36)	<50.0	U	50.0	mg/Kg		01/13/23 13:11	01/16/23 00:45	1
Surrogate	%Recovery	Qualifier	Limits			Prepared	Analyzed	Dil Fac

Surrogate	%Recovery Qualifier	Limits	Prepared	Analyzed	Dil Fac
1-Chlorooctane	129	70 - 130	01/13/23 13:11	01/16/23 00:45	1
o-Terphenyl	145 S1+	70 - 130	01/13/23 13:11	01/16/23 00:45	1

Method: MCAWW 300.0 - Anions, Ion Chromatography - Soluble

Analyte	Result	Qualifier	RL	Unit	D	Prepared	Analyzed	Dil Fac
Chloride	347		5.01	mg/Kg			01/17/23 17:38	1

Client Sample ID: SS08 Lab Sample ID: 890-3833-8

Date Collected: 01/11/23 13:50 Date Received: 01/11/23 16:35

Sample Depth: 0.5'

Method: SW846 8021B - Volatile Organic Compounds (GC)

Mothica. Official following	atilo Organio Comp	ourius (CO	,					
Analyte	Result	Qualifier	RL	Unit	D	Prepared	Analyzed	Dil Fac
Benzene	<0.00200	U *+	0.00200	mg/Kg		01/13/23 13:50	01/16/23 19:51	1
Toluene	<0.00200	U	0.00200	mg/Kg		01/13/23 13:50	01/16/23 19:51	1
Ethylbenzene	<0.00200	U *+	0.00200	mg/Kg		01/13/23 13:50	01/16/23 19:51	1
m-Xylene & p-Xylene	<0.00399	U	0.00399	mg/Kg		01/13/23 13:50	01/16/23 19:51	1
o-Xylene	<0.00200	U	0.00200	mg/Kg		01/13/23 13:50	01/16/23 19:51	1
Xylenes, Total	<0.00399	U	0.00399	mg/Kg		01/13/23 13:50	01/16/23 19:51	1
Surrogate	%Recovery	Qualifier	Limits			Prepared	Analyzed	Dil Fac
4-Bromofluorobenzene (Surr)	103		70 - 130			01/13/23 13:50	01/16/23 19:51	1

Surrogate	%Recovery	Qualifier	Limits	Prepared	Analyzed	DII Fac
4-Bromofluorobenzene (Surr)	103		70 - 130	01/13/23 13:50	01/16/23 19:51	1
1,4-Difluorobenzene (Surr)	107		70 - 130	01/13/23 13:50	01/16/23 19:51	1

Method: TAL SOP Total BTEX - Total BTEX Calculation

Analyte	Result	Qualifier	RL	Unit	D	Prepared	Analyzed	Dil Fac
Total BTEX	< 0.00399	U	0.00399	mg/Kg			01/17/23 14:40	1

Method: SW846 8015 NM - Diesel Range Organics (DRO) (GC)

Analyte	Result	Qualifier	RL	Unit	D	Prepared	Analyzed	Dil Fac
Total TPH	<50.0	U	50.0	mg/Kg			01/16/23 16:51	1

Eurofins Carlsbad

Matrix: Solid

Lab Sample ID: 890-3833-8

Client Sample Results

Client: Ensolum
Project/Site: EVGSU 2437-001
Job ID: 890-3833-1
SDG: Lea County

Client Sample ID: SS08

Date Collected: 01/11/23 13:50 Date Received: 01/11/23 16:35

Sample Depth: 0.5'

Analyte	Result	Qualifier	RL	Unit	D	Prepared	Analyzed	Dil Fac
Gasoline Range Organics (GRO)-C6-C10	<50.0	U	50.0	mg/Kg		01/13/23 13:11	01/16/23 01:50	1
Diesel Range Organics (Over C10-C28)	<50.0	U	50.0	mg/Kg		01/13/23 13:11	01/16/23 01:50	1
OII Range Organics (Over C28-C36)	<50.0	U	50.0	mg/Kg		01/13/23 13:11	01/16/23 01:50	1
Surrogate	%Recovery	Qualifier	Limits			Prepared	Analyzed	Dil Fac
1-Chlorooctane	131	S1+	70 - 130			01/13/23 13:11	01/16/23 01:50	1
o-Terphenyl	144	S1+	70 - 130			01/13/23 13:11	01/16/23 01:50	1

Method: MCAWW 300.0 - Anions, Ion Chromatography - Soluble									
Analyte	Result	Qualifier	RL	Unit	D	Prepared	Analyzed	Dil Fac	
Chloride	234		24.9	mg/Kg			01/17/23 17:43	5	

Released to Imaging: 4/10/2024 3:07:51 PM Page 12 of 31

Surrogate Summary

Client: Ensolum Job ID: 890-3833-1 Project/Site: EVGSU 2437-001 SDG: Lea County

Method: 8021B - Volatile Organic Compounds (GC)

Matrix: Solid Prep Type: Total/NA

				Percent Surrogate Recovery (Acceptance Limits)
		BFB1	DFBZ1	
Lab Sample ID	Client Sample ID	(70-130)	(70-130)	
890-3832-A-8-E MS	Matrix Spike	107	102	
890-3832-A-8-F MSD	Matrix Spike Duplicate	109	98	
890-3833-1	SS01	471 S1+	70	
890-3833-2	SS02	561 S1+	121	
890-3833-3	SS03	466 S1+	77	
890-3833-4	SS04	423 S1+	120	
890-3833-5	SS05	103	121	
890-3833-6	SS06	101	123	
890-3833-7	SS07	97	122	
890-3833-8	SS08	103	107	
890-3838-A-61-E MS	Matrix Spike	102	84	
890-3838-A-61-F MSD	Matrix Spike Duplicate	134 S1+	93	
LCS 880-43910/1-A	Lab Control Sample	99	101	
LCS 880-43991/1-A	Lab Control Sample	108	97	
LCSD 880-43910/2-A	Lab Control Sample Dup	104	104	
LCSD 880-43991/2-A	Lab Control Sample Dup	111	100	
**B 000 10010/5 1	Method Blank	99	100	
MB 880-43910/5-A		85	90	

DFBZ = 1,4-Difluorobenzene (Surr)

Method: 8015B NM - Diesel Range Organics (DRO) (GC)

Matrix: Solid Prep Type: Total/NA

				Percent Surrogate Recovery (Acceptance Limits)
		1CO1	OTPH1	
Lab Sample ID	Client Sample ID	(70-130)	(70-130)	
890-3831-A-1-B MS	Matrix Spike	102	114	
890-3831-A-1-C MSD	Matrix Spike Duplicate	107	119	
390-3833-1	SS01	196 S1+	184 S1+	
390-3833-2	SS02	195 S1+	187 S1+	
390-3833-3	SS03	153 S1+	171 S1+	
390-3833-4	SS04	161 S1+	171 S1+	
390-3833-5	SS05	113	137 S1+	
390-3833-6	SS06	108	127	
390-3833-7	SS07	129	145 S1+	
390-3833-8	SS08	131 S1+	144 S1+	
LCS 880-43909/2-A	Lab Control Sample	104	126	
LCSD 880-43909/3-A	Lab Control Sample Dup	105	126	
MB 880-43909/1-A	Method Blank	179 S1+	227 S1+	
Surrogate Legend				

Eurofins Carlsbad

OTPH = o-Terphenyl

Job ID: 890-3833-1 Client: Ensolum Project/Site: EVGSU 2437-001 SDG: Lea County

Method: 8021B - Volatile Organic Compounds (GC)

Lab Sample ID: MB 880-43910/5-A

Lab Sample ID: LCS 880-43910/1-A

Matrix: Solid

Analysis Batch: 43961

Matrix: Solid Analysis Batch: 43961

MD MD

Client	Sample	ID:	Method	Blank

Prep Type: Total/NA

Prep Batch: 43910

	INID	IVID						
Analyte	Result	Qualifier	RL	Unit	D	Prepared	Analyzed	Dil Fac
Benzene	<0.00200	U	0.00200	mg/Kg		01/13/23 13:50	01/16/23 14:39	1
Toluene	<0.00200	U	0.00200	mg/Kg		01/13/23 13:50	01/16/23 14:39	1
Ethylbenzene	<0.00200	U	0.00200	mg/Kg		01/13/23 13:50	01/16/23 14:39	1
m-Xylene & p-Xylene	<0.00400	U	0.00400	mg/Kg		01/13/23 13:50	01/16/23 14:39	1
o-Xylene	<0.00200	U	0.00200	mg/Kg		01/13/23 13:50	01/16/23 14:39	1
Xylenes, Total	< 0.00400	U	0.00400	mg/Kg		01/13/23 13:50	01/16/23 14:39	1

MB MB

Surrogate	%Recovery Qualifie	r Limits	Prepared	Analyzed	Dil Fac
4-Bromofluorobenzene (Surr)	77	1+ - 03+	+0/03/: 3 0356+	+0/02/: 3 04537	0
0,4-Difluorobenzene (Surr)	0++	1+ - 03+	+0/03/: 3 0356+	+0/02/: 3 04537	0

Client Sample ID: Lab Control Sample

Prep Type: Total/NA

Prep Batch: 43910

Prep Type: Total/NA

Prep Batch: 43910

LCS LCS Spike Analyte Added Result Qualifier Unit %Rec Limits Benzene 0.100 0.1229 mg/Kg 123 70 - 130 Toluene 0.100 0.1128 mg/Kg 113 70 - 130 0.100 0.1225 122 Ethylbenzene mg/Kg 70 - 130 0.200 0.2218 111 70 - 130 m-Xylene & p-Xylene mg/Kg 0.100 0.1119 70 - 130 o-Xylene mg/Kg 112

LCS LCS

Surrogate	%Recovery Qualifier	Limits
4-Bromofluorobenzene (Surr)	77	1+ - 03+
0,4-Difluorobenzene (Surr)	0+0	1+ - 03+

Client Sample ID: Lab Control Sample Dup

Matrix: Solid

Analysis Batch: 43961

Lab Sample ID: LCSD 880-43910/2-A

	Spike	LCSD	LCSD				%Rec		RPD
Analyte	Added	Result	Qualifier	Unit	D	%Rec	Limits	RPD	Limit
Benzene	0.100	0.1348	*+	mg/Kg		135	70 - 130	9	35
Toluene	0.100	0.1189		mg/Kg		119	70 - 130	5	35
Ethylbenzene	0.100	0.1308	*+	mg/Kg		131	70 - 130	7	35
m-Xylene & p-Xylene	0.200	0.2375		mg/Kg		119	70 - 130	7	35
o-Xylene	0.100	0.1194		mg/Kg		119	70 - 130	7	35

LCSD LCSD

F1

Surrogate	%Recovery Qualifier	Limits
4-Bromofluorobenzene (Surr)	0+4	1+ - 03+
0,4-Difluorobenzene (Surr)	0+4	1+ - 03+

Lab Sample ID: 890-3832-A-8-E MS

Matrix: Solid									Prep '	Type: Total/NA
Analysis Batch: 43961									Prep	Batch: 43910
	Sample	Sample	Spike	MS	MS				%Rec	
Analyte	Result	Qualifier	Added	Result	Qualifier	Unit	D	%Rec	Limits	
Benzene	<0.00202	U *+ F2	0.101	0.09977		mg/Kg		99	70 - 130	

Eurofins Carlsbad

Client Sample ID: Matrix Spike

QC Sample Results

Job ID: 890-3833-1 Client: Ensolum Project/Site: EVGSU 2437-001 SDG: Lea County

Method: 8021B - Volatile Organic Compounds (GC) (Continued)

Lab Sample ID: 890-3832-A-8-E MS Client Sample ID: Matrix Spike **Matrix: Solid** Prep Type: Total/NA Analysis Batch: 43961 Prep Batch: 43910

	Sample	Sample	Spike	MS	MS				%Rec	
Analyte	Result	Qualifier	Added	Result	Qualifier	Unit	D	%Rec	Limits	
Toluene	<0.00202	U F2 F1	0.101	0.07955		mg/Kg		79	70 - 130	
Ethylbenzene	<0.00202	U *+ F2	0.101	0.08884		mg/Kg		88	70 - 130	
		F1								
m-Xylene & p-Xylene	<0.00403	U F2 F1	0.202	0.1628		mg/Kg		81	70 - 130	
o-Xylene	<0.00202	U F2 F1	0.101	0.08464		mg/Kg		84	70 - 130	
	MS	MS								
Surrogate	%Recovery	Qualifier	Limits							

4-Bromofluorobenzene (Surr) 0+1 1+ - 03+ 0,4-Difluorobenzene (Surr) 0+: 1+ - 03+

Lab Sample ID: 890-3832-A-8-F MSD Client Sample ID: Matrix Spike Duplicate **Matrix: Solid**

Analysis Batch: 43961									Prep	Batch:	43910
	Sample	Sample	Spike	MSD	MSD				%Rec		RPD
Analyte	Result	Qualifier	Added	Result	Qualifier	Unit	D	%Rec	Limits	RPD	Limit
Benzene	<0.00202	U *+ F2	0.0990	0.007699	F2 F1	mg/Kg		8	70 - 130	171	35
		F1									
Toluene	<0.00202	U F2 F1	0.0990	0.01331	F2 F1	mg/Kg		13	70 - 130	143	35
Ethylbenzene	<0.00202	U *+ F2	0.0990	0.007250	F2 F1	mg/Kg		7	70 - 130	170	35
		F1									
m-Xylene & p-Xylene	<0.00403	U F2 F1	0.198	0.007591	F2 F1	mg/Kg		4	70 - 130	182	35
o-Xylene	<0.00202	U F2 F1	0.0990	0.003161	F2 F1	mg/Kg		3	70 - 130	186	35

MSD MSD %Recovery Qualifier Limits Surrogate 4-Bromofluorobenzene (Surr) 0+7 1+ - 03+ 0,4-Difluorobenzene (Surr) 7C 1+ - 03+

Lab Sample ID: MB 880-43991/5-A Client Sample ID: Method Blank Matrix: Solid Prep Type: Total/NA

Analysis Batch: 44129

MB MB Analyte Result Qualifier Unit Prepared Analyzed Dil Fac Benzene <0.00200 U 0.00200 mg/Kg 01/16/23 14:35 01/17/23 12:29 Toluene <0.00200 U 0.00200 mg/Kg 01/16/23 14:35 01/17/23 12:29 Ethylbenzene <0.00200 U 0.00200 01/16/23 14:35 01/17/23 12:29 mg/Kg m-Xylene & p-Xylene 0.00400 01/17/23 12:29 <0.00400 U mg/Kg 01/16/23 14:35 <0.00200 U 0.00200 01/17/23 12:29 o-Xylene mg/Kg 01/16/23 14:35 Xylenes, Total <0.00400 U 0.00400 01/16/23 14:35 01/17/23 12:29 mg/Kg

	MB N	МВ					
Surrogate	%Recovery 0	Qualifier	Limits	Prepared	Analyzed	Dil Fac	
4-Bromofluorobenzene (Surr)			1+ - 03+	+0/02/: 3 04536	+0/01/: 3 0: 5 7		
0.4-Difluorobenzene (Surr)	7+		1+ - 03+	+0/02/: 3 04536	+0/01/: 3 0: 5 7	0	

Lab Sample ID: LCS 880-43991/1-A

Matrix: Solid

Analysis Batch: 44129							Prep	Dalcii. 4	10221
	Spike	LCS	LCS				%Rec		
Analyte	Added	Result	Qualifier	Unit	D	%Rec	Limits		
Benzene	0.100	0.09402		mg/Kg		94	70 - 130		

Eurofins Carlsbad

Prep Type: Total/NA

Prep Type: Total/NA

Client Sample ID: Lab Control Sample

Prep Batch: 43991

QC Sample Results

Client: Ensolum Job ID: 890-3833-1 Project/Site: EVGSU 2437-001 SDG: Lea County

Method: 8021B - Volatile Organic Compounds (GC) (Continued)

Lab Sample ID: LCS 880-43991/1-A

Matrix: Solid

Prep Type: Total/NA Analysis Batch: 44129 Prep Batch: 43991

	Бріке	LUS	LUS				%Rec	
Analyte	Added	Result	Qualifier	Unit	D	%Rec	Limits	
Toluene	0.100	0.1033		mg/Kg		103	70 - 130	
Ethylbenzene	0.100	0.09664		mg/Kg		97	70 - 130	
m-Xylene & p-Xylene	0.200	0.2150		mg/Kg		107	70 - 130	
o-Xylene	0.100	0.1176		mg/Kg		118	70 - 130	

LCS LCS

Surrogate	%Recovery Qualifier	Limits
4-Bromofluorobenzene (Surr)	0+C	1+ - 03+
0,4-Difluorobenzene (Surr)	71	1+ - 03+

Lab Sample ID: LCSD 880-43991/2-A Client Sample ID: Lab Control Sample Dup

Matrix: Solid

Analysis Batch: 44129

Prep Type: Total/NA

Prep Batch: 43991

Client Sample ID: Lab Control Sample

Spike LCSD LCSD %Rec RPD Result Qualifier Limit Analyte Added Unit %Rec Limits **RPD** Benzene 0.100 0.1023 102 70 - 130 8 35 mg/Kg Toluene 0.100 0.1067 mg/Kg 107 70 - 130 35 3 Ethylbenzene 0.100 0.09902 mg/Kg 99 70 - 130 2 35 0.200 m-Xylene & p-Xylene 0.2172 109 70 - 130 35 mg/Kg o-Xylene 0.100 0.1197 mg/Kg 120 70 - 130

LCSD LCSD

Surrogate	%Recovery Q	ualifier Limits
4-Bromofluorobenzene (Surr)	000	1+ - 03+
0,4-Difluorobenzene (Surr)	0++	1+ - 03+

Lab Sample ID: 890-3838-A-61-E MS

Matrix: Solid

Analysis Batch: 44129

Client Sample ID: Matrix Spike

Prep Type: Total/NA

Prep Batch: 43991

Sample	Sample	Spike	MS	MS				%Rec
Analyte Result	Qualifier	Added	Result	Qualifier	Unit	D	%Rec	Limits
Benzene <0.00199	U F1	0.0998	0.06666	F1	mg/Kg		67	70 - 130
Toluene <0.00199	U	0.0998	0.08616		mg/Kg		86	70 - 130
Ethylbenzene <0.00199	U	0.0998	0.09887		mg/Kg		99	70 - 130
m-Xylene & p-Xylene <0.00398	U	0.200	0.1769		mg/Kg		89	70 - 130
o-Xylene <0.00199	U	0.0998	0.09305		mg/Kg		93	70 - 130

MS MS

Surrogate	%Recovery Qualifier	Limits
4-Bromofluorobenzene (Surr)	0+:	1+ - 03+
0,4-Difluorobenzene (Surr)	C4	1+ - 03+

Lab Sample ID: 890-3838-A-61-F MSD

Matrix: Solid

Analysis Batch: 44129

Client Sample ID: Matrix Spike Duplicate

Prep Type: Total/NA

Prep Batch: 43991

	Sample	Sample	Spike	MSD	MSD				%Rec		RPD	
Analyte	Result	Qualifier	Added	Result	Qualifier	Unit	D	%Rec	Limits	RPD	Limit	
Benzene	<0.00199	U F1	0.100	0.06608	F1	mg/Kg		66	70 - 130	1	35	
Toluene	< 0.00199	U	0.100	0.07566		mg/Kg		76	70 - 130	13	35	
Ethylbenzene	< 0.00199	U	0.100	0.08076		mg/Kg		81	70 - 130	20	35	
m-Xvlene & p-Xvlene	<0.00398	U	0.200	0.1847		ma/Ka		92	70 - 130	4	35	

o-Xylene

35

102

mg/Kg

70 - 130

QC Sample Results

Client: Ensolum

Project/Site: EVGSU 2437-001

SDG: Lea County

Method: 8021B - Volatile Organic Compounds (GC) (Continued)

<0.00199 U

Lab Sample ID: 890-3838-A-61-F MSD Client Sample ID: Matrix Spike Duplicate **Matrix: Solid** Prep Type: Total/NA Analysis Batch: 44129 Prep Batch: 43991 Sample Sample Spike MSD MSD %Rec RPD Analyte Result Qualifier Added Result Qualifier Unit %Rec Limits RPD Limit

0.1021

0.100

	MSD	MSD	
Surrogate	%Recovery	Qualifier	Limits
4-Bromofluorobenzene (Surr)	034	S0h	1+ - 03+
0,4-Difluorobenzene (Surr)	73		1+ - 03+

Method: 8015B NM - Diesel Range Organics (DRO) (GC)

Lab Sample ID: MB 880-43909/1-A

Matrix: Solid

Analysis Batch: 43947

Client Sample ID: Method Blank
Prep Type: Total/NA
Prep Batch: 43909

	MB	MB						
Analyte	Result	Qualifier	RL	Unit	D	Prepared	Analyzed	Dil Fac
Gasoline Range Organics	<50.0	U	50.0	mg/Kg		01/13/23 13:11	01/15/23 19:47	1
(GRO)-C6-C10								
Diesel Range Organics (Over	<50.0	U	50.0	mg/Kg		01/13/23 13:11	01/15/23 19:47	1
C10-C28)								
OII Range Organics (Over C28-C36)	<50.0	U	50.0	mg/Kg		01/13/23 13:11	01/15/23 19:47	1
	Gasoline Range Organics (GRO)-C6-C10 Diesel Range Organics (Over C10-C28)	Analyte Result Gasoline Range Organics <50.0 (GRO)-C6-C10 Diesel Range Organics (Over <50.0 C10-C28) Oll Range Organics (Over C28-C36) <50.0	Gasoline Range Organics <50.0 U (GRO)-C6-C10 Diesel Range Organics (Over <50.0 U C10-C28)	Analyte Result Qualifier RL Gasoline Range Organics <50.0	Analyte Result Qualifier RL Unit Gasoline Range Organics (GRO)-C6-C10 <50.0	Analyte Result Qualifier RL Unit D Gasoline Range Organics (GRO)-C6-C10 <50.0	Analyte Result Qualifier RL Unit D Prepared Gasoline Range Organics (GRO)-C6-C10 <50.0	Analyte Result Qualifier RL Unit D Prepared Analyzed Gasoline Range Organics (SCO) U 50.0 mg/Kg 01/13/23 13:11 01/15/23 19:47 GRO)-C6-C10 Diesel Range Organics (Over C50.0 U 50.0 mg/Kg 01/13/23 13:11 01/15/23 19:47 C10-C28) DII Range Organics (Over C28-C36) <50.0 U 50.0 mg/Kg 01/13/23 13:11 01/15/23 19:47

	INID	INID				
Surrogate	%Recovery	Qualifier	Limits	Prepared	Analyzed	Dil Fac
0-c t lorooa9Tne	017	S0h	1+ - 03+	+0/03/: 3 03500	+0/06/: 3 07541	0
o-peryt en8l	::1	S0h	1+ - 03+	+0/03/: 3 03500	+0/06/: 3 07541	0
	0-c t lorooa9Tne	Surrogate %Recovery 0-c t lorooa9Tne 017	Surrogate %Recovery Qualifier 0-c t lorooa9Tne 017 S0h	Surrogate %Recovery Qualifier Limits 0-c t lorooa9Tne 017 S0h 1+ - 03+	0-ct lorooa9Tne 017 S0h 1+ - 03+ +0/03/: 3 03500	Surrogate %Recovery 0-ct lorooa9Tne Qualifier 0.00

Lab Sample ID: LCS 880-43909/2-A

Matrix: Solid

Analysis Batch: 43947

Client Sample ID: Lab Control Sample

Prep Type: Total/NA

Prep Batch: 43909

	Spike	LCS	LCS				%Rec
Analyte	Added	Result	Qualifier	Unit	D	%Rec	Limits
Gasoline Range Organics (GRO)-C6-C10	1000	945.3		mg/Kg		95	70 - 130
Diesel Range Organics (Over C10-C28)	1000	932.4		mg/Kg		93	70 - 130

	LCS LCS	
Surrogate	%Recovery Qualifier	Limits
0-c t lorooa9Tne	0+4	1+ - 03+
o-peryt en8l	0: 2	1+ - 03+

Lab Sample ID: LCSD 880-4	D 880-43909/3-A Client Sal									ample ID: Lab Control Sample Dup					
Matrix: Solid									Prep 1	Type: To	tal/NA				
Analysis Batch: 43947									Prep	Batch:	43909				
			Spike	LCSD	LCSD				%Rec		RPD				
Analyte			Added	Result	Qualifier	Unit	D	%Rec	Limits	RPD	Limit				
Gasoline Range Organics			1000	907.9	-	mg/Kg		91	70 - 130	4	20				
(GRO)-C6-C10															
Diesel Range Organics (Over			1000	939.3		mg/Kg		94	70 - 130	1	20				
C10-C28)															
	LCSD	LCSD													
Surrogate	%Recovery	Qualifier	Limits												
0-c t Iorooa9Tne	0+6		1+ - 03+												

Job ID: 890-3833-1

Client: Ensolum Project/Site: EVGSU 2437-001 SDG: Lea County

Method: 8015B NM - Diesel Range Organics (DRO) (GC) (Continued)

Lab Sample ID: LCSD 880-43909/3-A Client Sample ID: Lab Control Sample Dup **Matrix: Solid** Prep Type: Total/NA

Analysis Batch: 43947 Prep Batch: 43909

LCSD LCSD Surrogate %Recovery Qualifier Limits o-peryt en8l 0.2 1+ - 03+

Lab Sample ID: 890-3831-A-1-B MS Client Sample ID: Matrix Spike

Matrix: Solid Prep Type: Total/NA

Analysis Batch: 43947 Prep Batch: 43909

MS MS Sample Sample Spike %Rec Analyte Result Qualifier Added Result Qualifier Unit D %Rec Limits Gasoline Range Organics <49.9 U 998 907.3 mg/Kg 88 70 - 130 (GRO)-C6-C10 Diesel Range Organics (Over <49.9 U 998 1114 mg/Kg 108 70 - 130 C10-C28)

MS MS Limits %Recovery Qualifier Surrogate 0-c t lorooa9Tne 1+ - 03+ 0+: 004 o-peryt en8l 1+ - 03+

Lab Sample ID: 890-3831-A-1-C MSD Client Sample ID: Matrix Spike Duplicate

Matrix: Solid Prep Type: Total/NA Analysis Batch: 43947 Prep Batch: 43909

Sample Sample Spike MSD MSD %Rec RPD Result Qualifier Added Result Qualifier RPD Limit Analyte Unit %Rec Limits Gasoline Range Organics <49.9 997 944.2 92 70 - 130 20 mg/Kg (GRO)-C6-C10 997 Diesel Range Organics (Over <49.9 U 1175 mg/Kg 115 70 - 130 20 C10-C28)

MSD MSD Surrogate %Recovery Qualifier Limits 0-c t lorooa9Tne 0+1 1+ - 03+ 007 1+ - 03+ o-peryt en8l

Method: 300.0 - Anions, Ion Chromatography

Lab Sample ID: MB 880-43970/1-A Client Sample ID: Method Blank **Matrix: Solid Prep Type: Soluble**

Analysis Batch: 44164

MB MB Analyte Result Qualifier RL Unit Dil Fac D Prepared Analyzed Chloride <5.00 U 5.00 01/17/23 14:54 mg/Kg

Lab Sample ID: LCS 880-43970/2-A Client Sample ID: Lab Control Sample Matrix: Solid **Prep Type: Soluble**

Analysis Batch: 44164

Spike LCS LCS %Rec Analyte Added Result Qualifier Limits Unit %Rec Chloride 250 99 246.3 mg/Kg 90 - 110

QC Sample Results

Client: Ensolum Job ID: 890-3833-1 Project/Site: EVGSU 2437-001

SDG: Lea County

Method: 300.0 - Anions, Ion Chromatography (Continued)

Lab Sample ID: LCSD 880-43970/3-A Client Sample ID: Lab Control Sample Dup **Matrix: Solid Prep Type: Soluble**

Analysis Batch: 44164

Spike LCSD LCSD %Rec RPD Analyte Added Result Qualifier Unit %Rec Limits RPD Limit Chloride 250 245.9 mg/Kg 98 90 - 110

Lab Sample ID: 890-3835-A-1-H MS Client Sample ID: Matrix Spike Matrix: Solid

Prep Type: Soluble

Analysis Batch: 44164

Sample Sample Spike MS MS %Rec Result Qualifier Added Analyte Result Qualifier Unit D %Rec Limits Chloride 1370 248 1517 E4 mg/Kg 59 90 - 110

Lab Sample ID: 890-3835-A-1-I MSD Client Sample ID: Matrix Spike Duplicate

Matrix: Solid **Prep Type: Soluble**

Analysis Batch: 44164

Sample Sample MSD MSD %Rec RPD Spike Analyte Result Qualifier Added Result Qualifier Unit Limits **RPD** Limit Chloride 1370 248 1515 E 4 58 90 - 110 20 mg/Kg

QC Association Summary

Client: Ensolum Job ID: 890-3833-1 Project/Site: EVGSU 2437-001 SDG: Lea County

GC VOA

Prep Batch: 43910

Lab Sample ID	Client Sample ID	Prep Type	Matrix	Method	Prep Batcl
890-3833-1	SS01	Total/NA	Solid	5035	
890-3833-2	SS02	Total/NA	Solid	5035	
890-3833-3	SS03	Total/NA	Solid	5035	
890-3833-4	SS04	Total/NA	Solid	5035	
890-3833-5	SS05	Total/NA	Solid	5035	
890-3833-6	SS06	Total/NA	Solid	5035	
890-3833-7	SS07	Total/NA	Solid	5035	
890-3833-8	SS08	Total/NA	Solid	5035	
MB 880-43910/5-A	Method Blank	Total/NA	Solid	5035	
LCS 880-43910/1-A	Lab Control Sample	Total/NA	Solid	5035	
LCSD 880-43910/2-A	Lab Control Sample Dup	Total/NA	Solid	5035	
890-3832-A-8-E MS	Matrix Spike	Total/NA	Solid	5035	
890-3832-A-8-F MSD	Matrix Spike Duplicate	Total/NA	Solid	5035	

Analysis Batch: 43961

Lab Sample ID	Client Sample ID	Prep Type	Matrix	Method	Prep Batch
890-3833-1	SS01	Total/NA	Solid	8021B	43910
890-3833-2	SS02	Total/NA	Solid	8021B	43910
890-3833-3	SS03	Total/NA	Solid	8021B	43910
890-3833-4	SS04	Total/NA	Solid	8021B	43910
890-3833-5	SS05	Total/NA	Solid	8021B	43910
890-3833-6	SS06	Total/NA	Solid	8021B	43910
890-3833-7	SS07	Total/NA	Solid	8021B	43910
890-3833-8	SS08	Total/NA	Solid	8021B	43910
MB 880-43910/5-A	Method Blank	Total/NA	Solid	8021B	43910
LCS 880-43910/1-A	Lab Control Sample	Total/NA	Solid	8021B	43910
LCSD 880-43910/2-A	Lab Control Sample Dup	Total/NA	Solid	8021B	43910
890-3832-A-8-E MS	Matrix Spike	Total/NA	Solid	8021B	43910
890-3832-A-8-F MSD	Matrix Spike Duplicate	Total/NA	Solid	8021B	43910

Prep Batch: 43991

Lab Sample ID	Client Sample ID	Prep Type	Matrix	Method	Prep Batch
890-3833-1	SS01	Total/NA	Solid	5035	
890-3833-2	SS02	Total/NA	Solid	5035	
890-3833-3	SS03	Total/NA	Solid	5035	
890-3833-4	SS04	Total/NA	Solid	5035	
MB 880-43991/5-A	Method Blank	Total/NA	Solid	5035	
LCS 880-43991/1-A	Lab Control Sample	Total/NA	Solid	5035	
LCSD 880-43991/2-A	Lab Control Sample Dup	Total/NA	Solid	5035	
890-3838-A-61-E MS	Matrix Spike	Total/NA	Solid	5035	
890-3838-A-61-F MSD	Matrix Spike Duplicate	Total/NA	Solid	5035	

Analysis Batch: 44129

Lab Sample ID	Client Sample ID	Prep Type	Matrix	Method	Prep Batch
890-3833-1	SS01	Total/NA	Solid	8021B	43991
890-3833-2	SS02	Total/NA	Solid	8021B	43991
890-3833-3	SS03	Total/NA	Solid	8021B	43991
890-3833-4	SS04	Total/NA	Solid	8021B	43991
MB 880-43991/5-A	Method Blank	Total/NA	Solid	8021B	43991
LCS 880-43991/1-A	Lab Control Sample	Total/NA	Solid	8021B	43991
LCSD 880-43991/2-A	Lab Control Sample Dup	Total/NA	Solid	8021B	43991

QC Association Summary

Client: Ensolum

Project/Site: EVGSU 2437-001

SDG: Lea County

GC VOA (Continued)

Analysis Batch: 44129 (Continued)

Lab Sample ID	Client Sample ID	Prep Type	Matrix	Method	Prep Batch
890-3838-A-61-E MS	Matrix Spike	Total/NA	Solid	8021B	43991
890-3838-A-61-F MSD	Matrix Spike Duplicate	Total/NA	Solid	8021B	43991

Analysis Batch: 44174

Lab Sample ID	Client Sample ID	Prep Type	Matrix	Method	Prep Batch
890-3833-1	SS01	Total/NA	Solid	Total BTEX	
890-3833-2	SS02	Total/NA	Solid	Total BTEX	
890-3833-3	SS03	Total/NA	Solid	Total BTEX	
890-3833-4	SS04	Total/NA	Solid	Total BTEX	
890-3833-5	SS05	Total/NA	Solid	Total BTEX	
890-3833-6	SS06	Total/NA	Solid	Total BTEX	
890-3833-7	SS07	Total/NA	Solid	Total BTEX	
890-3833-8	SS08	Total/NA	Solid	Total BTEX	

GC Semi VOA

Prep Batch: 43909

Lab Sample ID	Client Sample ID	Prep Type	Matrix	Method	Prep Batch
890-3833-1	SS01	Total/NA	Solid	8015NM Prep	
890-3833-2	SS02	Total/NA	Solid	8015NM Prep	
890-3833-3	SS03	Total/NA	Solid	8015NM Prep	
890-3833-4	SS04	Total/NA	Solid	8015NM Prep	
890-3833-5	SS05	Total/NA	Solid	8015NM Prep	
890-3833-6	SS06	Total/NA	Solid	8015NM Prep	
890-3833-7	SS07	Total/NA	Solid	8015NM Prep	
890-3833-8	SS08	Total/NA	Solid	8015NM Prep	
MB 880-43909/1-A	Method Blank	Total/NA	Solid	8015NM Prep	
LCS 880-43909/2-A	Lab Control Sample	Total/NA	Solid	8015NM Prep	
LCSD 880-43909/3-A	Lab Control Sample Dup	Total/NA	Solid	8015NM Prep	
890-3831-A-1-B MS	Matrix Spike	Total/NA	Solid	8015NM Prep	
890-3831-A-1-C MSD	Matrix Spike Duplicate	Total/NA	Solid	8015NM Prep	

Analysis Batch: 43947

Lab Sample ID	Client Sample ID	Prep Type	Matrix	Method	Prep Batch
890-3833-1	SS01	Total/NA	Solid	8015B NM	43909
890-3833-2	SS02	Total/NA	Solid	8015B NM	43909
890-3833-3	SS03	Total/NA	Solid	8015B NM	43909
890-3833-4	SS04	Total/NA	Solid	8015B NM	43909
890-3833-5	SS05	Total/NA	Solid	8015B NM	43909
890-3833-6	SS06	Total/NA	Solid	8015B NM	43909
890-3833-7	SS07	Total/NA	Solid	8015B NM	43909
890-3833-8	SS08	Total/NA	Solid	8015B NM	43909
MB 880-43909/1-A	Method Blank	Total/NA	Solid	8015B NM	43909
LCS 880-43909/2-A	Lab Control Sample	Total/NA	Solid	8015B NM	43909
LCSD 880-43909/3-A	Lab Control Sample Dup	Total/NA	Solid	8015B NM	43909
890-3831-A-1-B MS	Matrix Spike	Total/NA	Solid	8015B NM	43909
890-3831-A-1-C MSD	Matrix Spike Duplicate	Total/NA	Solid	8015B NM	43909

Analysis Batch: 44066

Lab Sample ID	Client Sample ID	Prep Type	Matrix	Method	Prep Batch
890-3833-1	SS01	Total/NA	Solid	8015 NM	

Eurofins Carlsbad

3

4

_

8

9

11

12

14

QC Association Summary

Client: Ensolum

Project/Site: EVGSU 2437-001

SDG: Lea County

GC Semi VOA (Continued)

Analysis Batch: 44066 (Continued)

Lab Sample ID	Client Sample ID	Prep Type	Matrix	Method	Prep Batch
890-3833-2	SS02	Total/NA	Solid	8015 NM	
890-3833-3	SS03	Total/NA	Solid	8015 NM	
890-3833-4	SS04	Total/NA	Solid	8015 NM	
890-3833-5	SS05	Total/NA	Solid	8015 NM	
890-3833-6	SS06	Total/NA	Solid	8015 NM	
890-3833-7	SS07	Total/NA	Solid	8015 NM	
890-3833-8	SS08	Total/NA	Solid	8015 NM	

HPLC/IC

Leach Batch: 43970

Lab Sample ID	Client Sample ID	Prep Type	Matrix	Method	Prep Batcl
890-3833-1	SS01	Soluble	Solid	DI Leach	
890-3833-2	SS02	Soluble	Solid	DI Leach	
890-3833-3	SS03	Soluble	Solid	DI Leach	
890-3833-4	SS04	Soluble	Solid	DI Leach	
890-3833-5	SS05	Soluble	Solid	DI Leach	
890-3833-6	SS06	Soluble	Solid	DI Leach	
890-3833-7	SS07	Soluble	Solid	DI Leach	
890-3833-8	SS08	Soluble	Solid	DI Leach	
MB 880-43970/1-A	Method Blank	Soluble	Solid	DI Leach	
LCS 880-43970/2-A	Lab Control Sample	Soluble	Solid	DI Leach	
LCSD 880-43970/3-A	Lab Control Sample Dup	Soluble	Solid	DI Leach	
890-3835-A-1-H MS	Matrix Spike	Soluble	Solid	DI Leach	
890-3835-A-1-I MSD	Matrix Spike Duplicate	Soluble	Solid	DI Leach	

Analysis Batch: 44164

Lab Sample ID	Client Sample ID	Prep Type	Matrix	Method	Prep Batch
890-3833-1	SS01	Soluble	Solid	300.0	43970
890-3833-2	SS02	Soluble	Solid	300.0	43970
890-3833-3	SS03	Soluble	Solid	300.0	43970
890-3833-4	SS04	Soluble	Solid	300.0	43970
890-3833-5	SS05	Soluble	Solid	300.0	43970
890-3833-6	SS06	Soluble	Solid	300.0	43970
890-3833-7	SS07	Soluble	Solid	300.0	43970
890-3833-8	SS08	Soluble	Solid	300.0	43970
MB 880-43970/1-A	Method Blank	Soluble	Solid	300.0	43970
LCS 880-43970/2-A	Lab Control Sample	Soluble	Solid	300.0	43970
LCSD 880-43970/3-A	Lab Control Sample Dup	Soluble	Solid	300.0	43970
890-3835-A-1-H MS	Matrix Spike	Soluble	Solid	300.0	43970
890-3835-A-1-I MSD	Matrix Spike Duplicate	Soluble	Solid	300.0	43970

Eurofins Carlsbad

2

4

_

Ω

9

10

12

13

| | 4

Job ID: 890-3833-1

Client: Ensolum Project/Site: EVGSU 2437-001 SDG: Lea County

Client Sample ID: SS01 Date Collected: 01/11/23 13:15 Lab Sample ID: 890-3833-1

Matrix: Solid

Date Received: 01/11/23 16:35

	Batch	Batch		Dil	Initial	Final	Batch	Prepared		
Prep Type	Type	Method	Run	Factor	Amount	Amount	Number	or Analyzed	Analyst	Lab
Total/NA	Prep	5035			5.02 g	5 mL	43910	01/13/23 13:50	MNR	EET MID
Total/NA	Analysis	8021B		50	5 mL	5 mL	43961	01/16/23 16:24	MNR	EET MID
Total/NA	Prep	5035			5.02 g	5 mL	43991	01/16/23 14:35	MNR	EET MID
Total/NA	Analysis	8021B		250	5 mL	5 mL	44129	01/17/23 15:34	MNR	EET MID
Total/NA	Analysis	Total BTEX		1			44174	01/17/23 14:40	SM	EET MID
Total/NA	Analysis	8015 NM		1			44066	01/16/23 16:51	AJ	EET MID
Total/NA	Prep	8015NM Prep			10.00 g	10 mL	43909	01/13/23 13:11	DM	EET MID
Total/NA	Analysis	8015B NM		10	1 uL	1 uL	43947	01/16/23 03:17	AJ	EET MID
Soluble	Leach	DI Leach			5.03 g	50 mL	43970	01/16/23 09:20	KS	EET MID
Soluble	Analysis	300.0		10			44164	01/17/23 16:52	CH	EET MID

Client Sample ID: SS02 Lab Sample ID: 890-3833-2

Date Collected: 01/11/23 13:20 Matrix: Solid

Date Received: 01/11/23 16:35

	Batch	Batch		Dil	Initial	Final	Batch	Prepared		
Prep Type	Туре	Method	Run	Factor	Amount	Amount	Number	or Analyzed	Analyst	Lab
Total/NA	Prep	5035			5.01 g	5 mL	43910	01/13/23 13:50	MNR	EET MID
Total/NA	Analysis	8021B		50	5 mL	5 mL	43961	01/16/23 16:44	MNR	EET MID
Total/NA	Prep	5035			5.03 g	5 mL	43991	01/16/23 14:35	MNR	EET MID
Total/NA	Analysis	8021B		250	5 mL	5 mL	44129	01/17/23 15:55	MNR	EET MID
Total/NA	Analysis	Total BTEX		1			44174	01/17/23 14:40	SM	EET MID
Total/NA	Analysis	8015 NM		1			44066	01/16/23 16:51	AJ	EET MID
Total/NA	Prep	8015NM Prep			10.03 g	10 mL	43909	01/13/23 13:11	DM	EET MID
Total/NA	Analysis	8015B NM		10	1 uL	1 uL	43947	01/16/23 03:38	AJ	EET MID
Soluble	Leach	DI Leach			4.97 g	50 mL	43970	01/16/23 09:20	KS	EET MID
Soluble	Analysis	300.0		10			44164	01/17/23 17:09	CH	EET MID

Lab Sample ID: 890-3833-3 **Client Sample ID: SS03** Matrix: Solid

Date Collected: 01/11/23 13:25 Date Received: 01/11/23 16:35

	Batch	Batch		Dil	Initial	Final	Batch	Prepared		
Prep Type	Type	Method	Run	Factor	Amount	Amount	Number	or Analyzed	Analyst	Lab
Total/NA	Prep	5035			4.97 g	5 mL	43910	01/13/23 13:50	MNR	EET MID
Total/NA	Analysis	8021B		50	5 mL	5 mL	43961	01/16/23 21:35	MNR	EET MID
Total/NA	Prep	5035			5.03 g	5 mL	43991	01/16/23 14:35	MNR	EET MID
Total/NA	Analysis	8021B		500	5 mL	5 mL	44129	01/17/23 20:02	MNR	EET MID
Total/NA	Analysis	Total BTEX		1			44174	01/17/23 14:40	SM	EET MID
Total/NA	Analysis	8015 NM		1			44066	01/16/23 16:51	AJ	EET MID
Total/NA	Prep	8015NM Prep			10.01 g	10 mL	43909	01/13/23 13:11	DM	EET MID
Total/NA	Analysis	8015B NM		5	1 uL	1 uL	43947	01/16/23 04:00	AJ	EET MID
Soluble	Leach	DI Leach			5 g	50 mL	43970	01/16/23 09:20	KS	EET MID
Soluble	Analysis	300.0		20			44164	01/17/23 17:15	CH	EET MID

Job ID: 890-3833-1

Client: Ensolum Project/Site: EVGSU 2437-001 SDG: Lea County

Client Sample ID: SS04 Lab Sample ID: 890-3833-4 Date Collected: 01/11/23 13:30 Matrix: Solid Date Received: 01/11/23 16:35

	Batch	Batch		Dil	Initial	Final	Batch	Prepared		
Prep Type	Туре	Method	Run	Factor	Amount	Amount	Number	or Analyzed	Analyst	Lab
Total/NA	Prep	5035			4.96 g	5 mL	43910	01/13/23 13:50	MNR	EET MID
Total/NA	Analysis	8021B		50	5 mL	5 mL	43961	01/16/23 21:56	MNR	EET MID
Total/NA	Prep	5035			4.99 g	5 mL	43991	01/16/23 14:35	MNR	EET MID
Total/NA	Analysis	8021B		500	5 mL	5 mL	44129	01/17/23 20:22	MNR	EET MID
Total/NA	Analysis	Total BTEX		1			44174	01/17/23 14:40	SM	EET MID
Total/NA	Analysis	8015 NM		1			44066	01/16/23 16:51	AJ	EET MID
Total/NA	Prep	8015NM Prep			10.02 g	10 mL	43909	01/13/23 13:11	DM	EET MID
Total/NA	Analysis	8015B NM		5	1 uL	1 uL	43947	01/16/23 04:21	AJ	EET MID
Soluble	Leach	DI Leach			5.02 g	50 mL	43970	01/16/23 09:20	KS	EET MID
Soluble	Analysis	300.0		20			44164	01/17/23 17:21	CH	EET MID

Client Sample ID: SS05 Lab Sample ID: 890-3833-5 Date Collected: 01/11/23 13:35 Matrix: Solid

Date Received: 01/11/23 16:35

	Batch	Batch		Dil	Initial	Final	Batch	Prepared		
Prep Type	Туре	Method	Run	Factor	Amount	Amount	Number	or Analyzed	Analyst	Lab
Total/NA	Prep	5035			5.02 g	5 mL	43910	01/13/23 13:50	MNR	EET MID
Total/NA	Analysis	8021B		25	5 mL	5 mL	43961	01/16/23 22:17	MNR	EET MID
Total/NA	Analysis	Total BTEX		1			44174	01/17/23 14:40	SM	EET MID
Total/NA	Analysis	8015 NM		1			44066	01/16/23 16:51	AJ	EET MID
Total/NA	Prep	8015NM Prep			10.02 g	10 mL	43909	01/13/23 13:11	DM	EET MID
Total/NA	Analysis	8015B NM		1	1 uL	1 uL	43947	01/16/23 01:29	AJ	EET MID
Soluble	Leach	DI Leach			5.03 g	50 mL	43970	01/16/23 09:20	KS	EET MIC
Soluble	Analysis	300.0		1			44164	01/17/23 17:26	CH	EET MID

Client Sample ID: SS06 Lab Sample ID: 890-3833-6 Matrix: Solid

Date Collected: 01/11/23 13:40 Date Received: 01/11/23 16:35

	Batch	Batch		Dil	Initial	Final	Batch	Prepared		
Prep Type	Type	Method	Run	Factor	Amount	Amount	Number	or Analyzed	Analyst	Lab
Total/NA	Prep	5035			5.05 g	5 mL	43910	01/13/23 13:50	MNR	EET MID
Total/NA	Analysis	8021B		25	5 mL	5 mL	43961	01/16/23 22:37	MNR	EET MID
Total/NA	Analysis	Total BTEX		1			44174	01/17/23 14:40	SM	EET MID
Total/NA	Analysis	8015 NM		1			44066	01/16/23 16:51	AJ	EET MID
Total/NA	Prep	8015NM Prep			10.01 g	10 mL	43909	01/13/23 13:11	DM	EET MID
Total/NA	Analysis	8015B NM		1	1 uL	1 uL	43947	01/16/23 00:24	AJ	EET MID
Soluble	Leach	DI Leach			4.98 g	50 mL	43970	01/16/23 09:20	KS	EET MID
Soluble	Analysis	300.0		1			44164	01/17/23 17:32	CH	EET MID

Lab Chronicle

Client: Ensolum
Project/Site: EVGSU 2437-001
SDG: Lea County

Client Sample ID: SS07

Lab Sample ID: 890-3833-7

Matrix: Solid

Date Collected: 01/11/23 13:45 Date Received: 01/11/23 16:35

	Batch	Batch		Dil	Initial	Final	Batch	Prepared		
Prep Type	Туре	Method	Run	Factor	Amount	Amount	Number	or Analyzed	Analyst	Lab
Total/NA	Prep	5035			5.03 g	5 mL	43910	01/13/23 13:50	MNR	EET MID
Total/NA	Analysis	8021B		25	5 mL	5 mL	43961	01/16/23 22:58	MNR	EET MID
Total/NA	Analysis	Total BTEX		1			44174	01/17/23 14:40	SM	EET MID
Total/NA	Analysis	8015 NM		1			44066	01/16/23 16:51	AJ	EET MID
Total/NA	Prep	8015NM Prep			10.01 g	10 mL	43909	01/13/23 13:11	DM	EET MID
Total/NA	Analysis	8015B NM		1	1 uL	1 uL	43947	01/16/23 00:45	AJ	EET MID
Soluble	Leach	DI Leach			4.99 g	50 mL	43970	01/16/23 09:20	KS	EET MID
Soluble	Analysis	300.0		1			44164	01/17/23 17:38	CH	EET MID

Client Sample ID: SS08

Lab Sample ID: 890-3833-8

Date Collected: 01/11/23 13:50

Matrix: Solid

Date Collected: 01/11/23 13:50
Date Received: 01/11/23 16:35

Dil Initial Final Batch Batch Batch Prepared Prep Type Туре Method Run Factor Amount Amount Number or Analyzed Analyst Lab 5035 Total/NA Prep 5.01 g 5 mL 43910 01/13/23 13:50 MNR EET MID 8021B Total/NA 5 mL 01/16/23 19:51 **EET MID** Analysis 1 5 mL 43961 MNR Total/NA Total BTEX 44174 01/17/23 14:40 Analysis 1 SM **EET MID** Total/NA Analysis 8015 NM 44066 01/16/23 16:51 ΑJ **EET MID** 43909 01/13/23 13:11 Total/NA Prep 8015NM Prep 10.00 g 10 mL DM **EET MID** Total/NA Analysis 8015B NM 1 uL 1 uL 43947 01/16/23 01:50 ΑJ **EET MID** Soluble 43970 KS Leach DI Leach 5.02 g 50 mL 01/16/23 09:20 **EET MID** Soluble Analysis 300.0 5 44164 01/17/23 17:43 СН EET MID

Laboratory References:

EET MID = Eurofins Midland, 1211 W. Florida Ave, Midland, TX 79701, TEL (432)704-5440

Released to Imaging: 4/10/2024 3:07:51 PM

2

3

5

7

9

10

12

1 1

Accreditation/Certification Summary

Client: Ensolum Job ID: 890-3833-1 Project/Site: EVGSU 2437-001

SDG: Lea County

Laboratory: Eurofins Midland

Unless otherwise noted, all analytes for this laboratory were covered under each accreditation/certification below.

Authority	Pr	ogram	Identification Number	Expiration Date	
Texas		ELAP	T104704400-22-25	06-30-23	
The following analytes	are included in this report, bu	ut the laboratory is not certifi	ed by the governing authority. This list ma	y include analytes fo	
the agency does not of	fer certification.				
the agency does not of Analysis Method	fer certification . Prep Method	Matrix	Analyte		
0 ,		Matrix Solid	Analyte Total TPH		

Method Summary

Client: Ensolum Project/Site: EVGSU 2437-001 Job ID: 890-3833-1 SDG: Lea County

Method **Method Description** Protocol Laboratory 8021B Volatile Organic Compounds (GC) SW846 EET MID **Total BTEX Calculation** Total BTEX TAL SOP EET MID 8015 NM Diesel Range Organics (DRO) (GC) SW846 EET MID 8015B NM Diesel Range Organics (DRO) (GC) SW846 **EET MID** 300.0 Anions, Ion Chromatography MCAWW **EET MID** 5035 SW846 Closed System Purge and Trap EET MID 8015NM Prep Microextraction SW846 EET MID DI Leach **Deionized Water Leaching Procedure** ASTM **EET MID**

Protocol References:

ASTM = ASTM International

MCAWW = "Methods For Chemical Analysis Of Water And Wastes", EPA-600/4-79-020, March 1983 And Subsequent Revisions. SW846 = "Test Methods For Evaluating Solid Waste, Physical/Chemical Methods", Third Edition, November 1986 And Its Updates.

TAL SOP = TestAmerica Laboratories, Standard Operating Procedure

Laboratory References:

EET MID = Eurofins Midland, 1211 W. Florida Ave, Midland, TX 79701, TEL (432)704-5440

Eurofins Carlsbad

1

3

4

_

9

11

12

14

Sample Summary

Client: Ensolum

Project/Site: EVGSU 2437-001

Job ID: 890-3833-1

SDG: Lea County

Lab Sample ID	Client Sample ID	Matrix	Collected	Received	Depth
890-3833-1	SS01	Solid	01/11/23 13:15	01/11/23 16:35	0.5'
890-3833-2	SS02	Solid	01/11/23 13:20	01/11/23 16:35	0.5'
890-3833-3	SS03	Solid	01/11/23 13:25	01/11/23 16:35	0.5'
890-3833-4	SS04	Solid	01/11/23 13:30	01/11/23 16:35	0.5'
890-3833-5	SS05	Solid	01/11/23 13:35	01/11/23 16:35	0.5'
890-3833-6	SS06	Solid	01/11/23 13:40	01/11/23 16:35	0.5'
890-3833-7	SS07	Solid	01/11/23 13:45	01/11/23 16:35	0.5'
890-3833-8	SS08	Solid	01/11/23 13:50	01/11/23 16:35	0.5'

3

4

5

7

8

9

4 4

12

13

112

Page 29 of 31



Environment Testing Xenco

Chain of Custody

Houston, TX (281) 240-4200, Dallas, TX (214) 902-0300 Midland, TX (432) 704-5440, San Antonio, TX (210) 509-3334 EL Paso, TX (915) 585-3443, Lubbock, TX (806) 794-1296 Hobbs, NM (575) 392-7550, Carlsbad, NM (575) 988-3199

Work Order No:	
Work Order No:	

Project Manager:	Kalei	Jen	ning		Bill to: (if o	different)	a	ccon	nting	Pen s	olu	n.co	in				Order C	Comments	
Company Name:	Ensolu	n)		Company	Name:			7					Program:	UST/P:	T PR	P Bro	ownfields RRC	☐ Superfund ☐
Address:	3122 Na		parks	Hwy	Address:									State of Pr	oject:				
City, State ZIP:	Carlstand			220	City, State	ZIP:								Reporting:	Level II	Leve	el III 🗌	PST/UST TRRP	Level IV
Phone:	81768		03	Email:	Kje	inings	Ders	lum	cam.	-				Deliverable	es: E0	D 🗌	ADa	aPT Other:	
Project Name:	EVGSI	1 24	37-001	Turn	Around						Α	NALYSI	S REQU	EST				Preservati	ve Codes
Project Number:	03020			Routine	Rush	Pr Co												None: NO	DI Water: H ₂ O
Project Location: Sampler's Name: PO #:	Lea C J. Gab	٠٥.		Due Date: TAT starts the the lab, if rece	eived by 4:30)pm	7 [5.8015	0			 	 					Cool: Cool HCL: HC H ₂ SO ₄ : H ₂	MeOH: Me HNO 3: HN NaOH: Na
SAMPLE RECEIPT Samples Received Inta Cooler Custody Seals:	Yes No)No	Yes No Thermomete Correction F	actor:	TIME	807	X 807	1130	الح		890-38	333 Ch:	ain of C	ustody				H ₃ PO ₄ : HP NaHSO ₄ : NABIS Na ₂ S ₂ O ₃ : NaSO Zn Acetate+NaO	1
Sample Custody Seals Total Containers:	: Yes No	IVA /		emperature:	4.	3	1	2	lor	-	,	1	1		,		/	NaOH+Ascorbic	
Sample Identi	ification	Matrix	Date Sampled	Time Sampled	Depth	Grab/ # Comp Co	1 0	5 6	Ch									Sample Co	omments
5501		5	1/11/23	1315	.5	G	X	X	X										
5502		1	l i	13,280	.5	1		1	1										
5503				1325	.5			\perp											
5504				1330	.5	1													
5505				1335	.5			\perp											
5506				1340	.5		Ш	$\perp \perp$											
5507		1		1345	.5	1	1			-									
5508		5	1/11/23	1350	.5	G	X	· ×	X				+		+				
						HE E	+												
Total 200.7 / 601 Circle Method(s)														Mn MoN Se Ag TIU				r TI Sn U V Zn 1 / 7470 / 7471	

Notice: Signature of this document and relinquishment of samples constitutes a valid purchase order from client company to Eurofins Xenco, its affiliates and subcontractors. It assigns standard terms and conditions of service. Eurofins Xenco will be liable only for the cost of samples and shall not assume any responsibility for any losses or expenses incurred by the client if such losses are due to circumstances beyond the control of Eurofins Xenco. A minimum charge of \$85.00 will be applied to each project and a charge of \$5 for each sample submitted to Eurofins Xenco, but not analyzed. These terms will be enforced unless previously negotiated.

Relinquished by: (Signature)	Received by: (Signature)	Date/Time	Relinquished by: (Signature)	Received by: (Signature)	Date/Time
my All	merca Itil	1/11/23 1635	2		
3		g e gre.	4		
5			6		
	<u> </u>	<u> </u>			Revised Date: 08/25/2020 Rev. 2020.2



January 15, 2024

AIMEE COLE

ENSOLUM

3122 NATIONAL PARKS HWY

CARLSBAD, NM 88220

RE: EVGSAU 2437 - 001

Enclosed are the results of analyses for samples received by the laboratory on 01/12/24 13:21.

Cardinal Laboratories is accredited through Texas NELAP under certificate number T104704398-23-16. Accreditation applies to drinking water, non-potable water and solid and chemical materials. All accredited analytes are denoted by an asterisk (*). For a complete list of accredited analytes and matrices visit the TCEQ website at www.tceq.texas.gov/field/ga/lab accred certif.html.

Cardinal Laboratories is accreditated through the State of Colorado Department of Public Health and Environment for:

Method EPA 552.2 Haloacetic Acids (HAA-5)
Method EPA 524.2 Total Trihalomethanes (TTHM)
Method EPA 524.4 Regulated VOCs (V1, V2, V3)

Celey D. Keine

Accreditation applies to public drinking water matrices.

This report meets NELAP requirements and is made up of a cover page, analytical results, and a copy of the original chain-of-custody. If you have any questions concerning this report, please feel free to contact me.

Sincerely,

Celey D. Keene

Lab Director/Quality Manager



Analytical Results For:

ENSOLUM AIMEE COLE 3122 NATIONAL PARKS HWY CARLSBAD NM, 88220 Fax To:

 Received:
 01/12/2024
 Sampling Date:
 01/12/2024

 Reported:
 01/15/2024
 Sampling Type:
 Soil

Reported: 01/15/2024 Sampling Type: Soil
Project Name: EVGSAU 2437 - 001 Sampling Condition: Coo

Project Name: EVGSAU 2437 - 001 Sampling Condition: Cool & Intact
Project Number: 03E2057067 Sample Received By: Shalyn Rodriguez

Analyzed By: JH

Project Location: MAVERICK 32.81668-103.50599

mg/kg

Sample ID: SW 01 @ 0-4' (H240147-01)

BTEX 8021B

BIEX 6021B	ilig	/ Kg	Allalyze	Allalyzeu by: Jn					
Analyte	Result	Reporting Limit	Analyzed	Method Blank	BS	% Recovery	True Value QC	RPD	Qualifier
Benzene*	<0.050	0.050	01/12/2024	ND	1.94	96.9	2.00	1.98	
Toluene*	<0.050	0.050	01/12/2024	ND	2.06	103	2.00	2.36	
Ethylbenzene*	<0.050	0.050	01/12/2024	ND	2.08	104	2.00	2.74	
Total Xylenes*	<0.150	0.150	01/12/2024	ND	6.28	105	6.00	2.70	
Total BTEX	<0.300	0.300	01/12/2024	ND					
Surrogate: 4-Bromofluorobenzene (PID	114	% 71.5-13	4						
Chloride, SM4500CI-B	mg/kg		Analyze	d By: HM					
Analyte	Result	Reporting Limit	Analyzed	Method Blank	BS	% Recovery	True Value QC	RPD	Qualifier
Chloride	288	16.0	01/15/2024	ND	432	108	400	0.00	
TPH 8015M	mg	/kg	Analyzed By: MS						
Analyte	Result	Reporting Limit	Analyzed	Method Blank	BS	% Recovery	True Value QC	RPD	Qualifier
GRO C6-C10*	<10.0	10.0	01/13/2024	ND	198	99.2	200	2.17	
DRO >C10-C28*	<10.0	10.0	01/13/2024	ND	206	103	200	0.521	
EXT DRO >C28-C36	<10.0	10.0	01/13/2024	ND					
Surrogate: 1-Chlorooctane	79.0	% 48.2-13	4						
Surrogate: 1-Chlorooctadecane	88.1	% 49.1-14	8						

Cardinal Laboratories *=Accredited Analyte

PLEASE NOTE: Liability and Damages. Cardinal's liability and client's exclusive remedy for any claim arising, whether based in contract or tort, shall be limited to the amount paid by client for analyses. All claims, including those for negligence and any other cause whistoever shall be deemed waived unless made in writing and received by Cardinal within thirty (30) days after completion of the applicable service. In no event shall Cardinal be liable for incidental or consequential damages, including, without limitation, business interruptions, loss of use, or loss of profits incurred by client, its subsidiaries, affiliates or successors arising out of or related to the performance of the services hereunder by Cardinal, regardless of whether such claim is based upon any of the above stated reasons or otherwise. Results related only to the samples identified above. This report shall not be reproduced except in full with written approval of Cardinal Laboratories.

Celey D. Keene



Analytical Results For:

ENSOLUM AIMEE COLE 3122 NATIONAL PARKS HWY CARLSBAD NM, 88220 Fax To:

Received: 01/12/2024 Sampling Date: 01/12/2024

Reported: 01/15/2024 Sampling Type: Soil

Project Name: EVGSAU 2437 - 001 Sampling Condition: Cool & Intact
Project Number: 03E2057067 Sample Received By: Shalyn Rodriguez

Project Location: MAVERICK 32.81668-103.50599

Sample ID: PH 01 @ 4' (H240147-02)

BTEX 8021B	mg	/kg	Analyze	ed By: JH					
Analyte	Result	Reporting Limit	Analyzed	Method Blank	BS	% Recovery	True Value QC	RPD	Qualifier
Benzene*	<0.050	0.050	01/12/2024	ND	1.94	96.9	2.00	1.98	
Toluene*	<0.050	0.050	01/12/2024	ND	2.06	103	2.00	2.36	
Ethylbenzene*	<0.050	0.050	01/12/2024	ND	2.08	104	2.00	2.74	
Total Xylenes*	<0.150	0.150	01/12/2024	ND	6.28	105	6.00	2.70	
Total BTEX	<0.300	0.300	01/12/2024	ND					
Surrogate: 4-Bromofluorobenzene (PID	114	% 71.5-13	4						
Chloride, SM4500CI-B	mg	/kg	Analyze	ed By: HM					
Analyte	Result	Reporting Limit	Analyzed	Method Blank	BS	% Recovery	True Value QC	RPD	Qualifier
Chloride	1020	16.0	01/15/2024	ND	432	108	400	0.00	
TPH 8015M	mg	/kg	Analyze	ed By: MS					
Analyte	Result	Reporting Limit	Analyzed	Method Blank	BS	% Recovery	True Value QC	RPD	Qualifier
GRO C6-C10*	<10.0	10.0	01/13/2024	ND	198	99.2	200	2.17	
DRO >C10-C28*	10.4	10.0	01/13/2024	ND	206	103	200	0.521	
EXT DRO >C28-C36	<10.0	10.0	01/13/2024	ND					
Surrogate: 1-Chlorooctane	88.7	% 48.2-13	4						
Surrogate: 1-Chlorooctadecane	99.6	% 49.1-14	8						

Cardinal Laboratories *=Accredited Analyte

PLEASE NOTE: Liability and Damages. Cardinal's liability and client's exclusive remedy for any claim arising, whether based in contract or tort, shall be limited to the amount paid by client for analyses. All claims, including those for negligence and any other cause whistoever shall be deemed waived unless made in writing and received by Cardinal within thirty (30) days after completion of the applicable service. In no event shall Cardinal be liable for incidental or consequential damages, including, without limitation, business interruptions, loss of use, or loss of profits incurred by client, its subsidiaries, affiliates or successors arising out of or related to the performance of the services hereunder by Cardinal, regardless of whether such claim is based upon any of the above stated reasons or otherwise. Results relate only to the samples identified above. This report shall not be reproduced except in full with written approval of Cardinal Laboratories.

Celey D. Keine



Analytical Results For:

ENSOLUM AIMEE COLE 3122 NATIONAL PARKS HWY CARLSBAD NM, 88220 Fax To:

Received: 01/12/2024 Sampling Date: 01/12/2024

Reported: 01/15/2024 Sampling Type: Soil

Project Name: EVGSAU 2437 - 001 Sampling Condition: Cool & Intact Sample Received By: Project Number: 03E2057067 Shalyn Rodriguez

Project Location: MAVERICK 32.81668-103.50599

Sample ID: PH 01 @ 6' (H240147-03)

BTEX 8021B	mg/	'kg	Analyze	d By: JH					
Analyte	Result	Reporting Limit	Analyzed	Method Blank	BS	% Recovery	True Value QC	RPD	Qualifier
Benzene*	<0.050	0.050	01/12/2024	ND	1.94	96.9	2.00	1.98	
Toluene*	<0.050	0.050	01/12/2024	ND	2.06	103	2.00	2.36	
Ethylbenzene*	<0.050	0.050	01/12/2024	ND	2.08	104	2.00	2.74	
Total Xylenes*	<0.150	0.150	01/12/2024	ND	6.28	105	6.00	2.70	
Total BTEX	<0.300	0.300	01/12/2024	ND					
Surrogate: 4-Bromofluorobenzene (PID	115 9	% 71.5-13	4						
Chloride, SM4500CI-B	mg/	/kg	Analyzed By: HM						
Analyte	Result	Reporting Limit	Analyzed	Method Blank	BS	% Recovery	True Value QC	RPD	Qualifier
Chloride	1800	16.0	01/15/2024	ND	432	108	400	0.00	
TPH 8015M	mg/	/kg	Analyze	d By: MS					
Analyte	Result	Reporting Limit	Analyzed	Method Blank	BS	% Recovery	True Value QC	RPD	Qualifier
GRO C6-C10*	<10.0	10.0	01/13/2024	ND	198	99.2	200	2.17	
DRO >C10-C28*	<10.0	10.0	01/13/2024	ND	206	103	200	0.521	
EXT DRO >C28-C36	<10.0	10.0	01/13/2024	ND					
Surrogate: 1-Chlorooctane	rogate: 1-Chlorooctane 85.9 % 48.2-13-		4						
Surrogate: 1-Chlorooctadecane	97.4	% 49.1-14	8						

Cardinal Laboratories *=Accredited Analyte

PLEASE NOTE: Liability and Damages. Cardinal's liability and client's exclusive remedy for any claim arising, whether based in contract or tort, shall be limited to the amount paid by client for analyses. All claims, including those for negligence and any other cause whatsoever shall be deemed waived unless made in writing and received by Cardinal within thirty (30) days after completion of the applicable service. In no event shall Cardinal be liable for incidental or consequential damages, including, without limitation, business interruptions, loss of use, or loss of profits incurred by client, its subsidiaries, affiliates or successors arising out of or related to the performance of the services hereunder by Cardinal, regardless of whether such claim is based upon any of the above stated reasons or otherwise. Results relate only to the samples identified above. This report shall not be reproduced except in full with written approval of Cardinal Laboratories.

Celey D. Keene



Analytical Results For:

ENSOLUM AIMEE COLE 3122 NATIONAL PARKS HWY CARLSBAD NM, 88220 Fax To:

Received: 01/12/2024 Sampling Date: 01/12/2024

Reported: 01/15/2024 Sampling Type: Soil

Project Name: EVGSAU 2437 - 001 Sampling Condition: Cool & Intact
Project Number: 03E2057067 Sample Received By: Shalyn Rodriguez

Analyzed By: 14

Project Location: MAVERICK 32.81668-103.50599

Sample ID: PH 01 @ 9' (H240147-04)

RTFY 8021R

BIEX 8021B	тд/кд		Analyzed By: JH						
Analyte	Result	Reporting Limit	Analyzed	Method Blank	BS	% Recovery	True Value QC	RPD	Qualifier
Benzene*	<0.050	0.050	01/12/2024	ND	1.94	96.9	2.00	1.98	
Toluene*	<0.050	0.050	01/12/2024	ND	2.06	103	2.00	2.36	
Ethylbenzene*	<0.050	0.050	01/12/2024	ND	2.08	104	2.00	2.74	
Total Xylenes*	<0.150	0.150	01/12/2024	ND	6.28	105	6.00	2.70	
Total BTEX	<0.300	0.300	01/12/2024	ND					
Surrogate: 4-Bromofluorobenzene (PID	114	% 71.5-13	4						
Chloride, SM4500CI-B	mg	/kg	Analyzed By: HM						
Analyte	Result	Reporting Limit	Analyzed	Method Blank	BS	% Recovery	True Value QC	RPD	Qualifier
Chloride	80.0	16.0	01/15/2024	ND	432	108	400	0.00	
TPH 8015M	mg/kg		Analyzed By: MS						
Analyte	Result	Reporting Limit	Analyzed	Method Blank	BS	% Recovery	True Value QC	RPD	Qualifier
GRO C6-C10*	<10.0	10.0	01/13/2024	ND	198	99.2	200	2.17	
DRO >C10-C28*	<10.0	10.0	01/13/2024	ND	206	103	200	0.521	
EXT DRO >C28-C36	<10.0	10.0	01/13/2024	ND					
Surrogate: 1-Chlorooctane	89.4	% 48.2-13	4						
Surrogate: 1-Chlorooctadecane	99.4	% 49.1-14	8						

Cardinal Laboratories *=Accredited Analyte

PLEASE NOTE: Liability and Damages. Cardinal's liability and client's exclusive remedy for any claim arising, whether based in contract or tort, shall be limited to the amount paid by client for analyses. All claims, including those for negligence and any other cause whistoever shall be deemed waived unless made in writing and received by Cardinal within thirty (30) days after completion of the applicable service. In no event shall Cardinal be liable for incidental or consequential damages, including, without limitation, business interruptions, loss of use, or loss of profits incurred by client, its subsidiaries, affiliates or successors arising out of or related to the performance of the services hereunder by Cardinal, regardless of whether such claim is based upon any of the above stated reasons or otherwise. Results related only to the samples identified above. This report shall not be reproduced except in full with written approval of Cardinal Laboratories.

Celey D. Keine



Analytical Results For:

ENSOLUM AIMEE COLE 3122 NATIONAL PARKS HWY CARLSBAD NM, 88220 Fax To:

Received: 01/12/2024 Sampling Date: 01/12/2024

Reported: 01/15/2024 Sampling Type: Soil

Project Name: EVGSAU 2437 - 001 Sampling Condition: Cool & Intact
Project Number: 03E2057067 Sample Received By: Shalyn Rodriguez

Analyzed By: 14

Project Location: MAVERICK 32.81668-103.50599

Sample ID: PH 02 @ 4' (H240147-05)

RTFY 8021R

B1EX 8021B	тд/кд		Analyzed By: JH						
Analyte	Result	Reporting Limit	Analyzed	Method Blank	BS	% Recovery	True Value QC	RPD	Qualifier
Benzene*	<0.050	0.050	01/12/2024	ND	1.94	96.9	2.00	1.98	
Toluene*	<0.050	0.050	01/12/2024	ND	2.06	103	2.00	2.36	
Ethylbenzene*	<0.050	0.050	01/12/2024	ND	2.08	104	2.00	2.74	
Total Xylenes*	<0.150	0.150	01/12/2024	ND	6.28	105	6.00	2.70	
Total BTEX	<0.300	0.300	01/12/2024	ND					
Surrogate: 4-Bromofluorobenzene (PID	114	% 71.5-13	4						
Chloride, SM4500CI-B	mg,	/kg	Analyzed By: HM						
Analyte	Result	Reporting Limit	Analyzed	Method Blank	BS	% Recovery	True Value QC	RPD	Qualifier
Chloride	80.0	16.0	01/15/2024	ND	432	108	400	0.00	
TPH 8015M	mg/kg		Analyzed By: MS						
Analyte	Result	Reporting Limit	Analyzed	Method Blank	BS	% Recovery	True Value QC	RPD	Qualifier
GRO C6-C10*	<10.0	10.0	01/13/2024	ND	198	99.2	200	2.17	
DRO >C10-C28*	<10.0	10.0	01/13/2024	ND	206	103	200	0.521	
EXT DRO >C28-C36	<10.0	10.0	01/13/2024	ND					
Surrogate: 1-Chlorooctane	78.5	% 48.2-13	4						
Surrogate: 1-Chlorooctadecane	86.7	% 49.1-14	8						

Cardinal Laboratories *=Accredited Analyte

PLEASE NOTE: Liability and Damages. Cardinal's liability and client's exclusive remedy for any claim arising, whether based in contract or tort, shall be limited to the amount paid by client for analyses. All claims, including those for negligence and any other cause whistoever shall be deemed waived unless made in writing and received by Cardinal within thirty (30) days after completion of the applicable service. In no event shall Cardinal be liable for incidental or consequential damages, including, without limitation, business interruptions, loss of use, or loss of profits incurred by client, its subsidiaries, affiliates or successors arising out of or related to the performance of the services hereunder by Cardinal, regardless of whether such claim is based upon any of the above stated reasons or otherwise. Results relate only to the samples identified above. This report shall not be reproduced except in full with written approval of Cardinal Laboratories.

Celey D. Keine



Analytical Results For:

ENSOLUM AIMEE COLE 3122 NATIONAL PARKS HWY CARLSBAD NM, 88220 Fax To:

Received: 01/12/2024 Sampling Date: 01/12/2024

Reported: 01/15/2024 Sampling Type: Soil

Project Name: EVGSAU 2437 - 001 Sampling Condition: Cool & Intact
Project Number: 03E2057067 Sample Received By: Shalyn Rodriguez

Analyzed By: 14

Project Location: MAVERICK 32.81668-103.50599

Sample ID: PH 02 @ 6' (H240147-06)

RTFY 8021R

B1EX 8021B	тд/кд		Analyzed By: JH						
Analyte	Result	Reporting Limit	Analyzed	Method Blank	BS	% Recovery	True Value QC	RPD	Qualifier
Benzene*	<0.050	0.050	01/12/2024	ND	1.94	96.9	2.00	1.98	
Toluene*	<0.050	0.050	01/12/2024	ND	2.06	103	2.00	2.36	
Ethylbenzene*	<0.050	0.050	01/12/2024	ND	2.08	104	2.00	2.74	
Total Xylenes*	<0.150	0.150	01/12/2024	ND	6.28	105	6.00	2.70	
Total BTEX	<0.300	0.300	01/12/2024	ND					
Surrogate: 4-Bromofluorobenzene (PID	115	% 71.5-13	4						
Chloride, SM4500Cl-B	mg,	/kg	Analyzed By: HM						
Analyte	Result	Reporting Limit	Analyzed	Method Blank	BS	% Recovery	True Value QC	RPD	Qualifier
Chloride	992	16.0	01/15/2024	ND	432	108	400	0.00	
TPH 8015M	mg/kg		Analyzed By: MS						
Analyte	Result	Reporting Limit	Analyzed	Method Blank	BS	% Recovery	True Value QC	RPD	Qualifier
GRO C6-C10*	<10.0	10.0	01/13/2024	ND	198	99.2	200	2.17	
DRO >C10-C28*	<10.0	10.0	01/13/2024	ND	206	103	200	0.521	
EXT DRO >C28-C36	<10.0	10.0	01/13/2024	ND					
Surrogate: 1-Chlorooctane	104	% 48.2-13	4						
Surrogate: 1-Chlorooctadecane	114 9	% 49.1-14	8						

Cardinal Laboratories *=Accredited Analyte

PLEASE NOTE: Liability and Damages. Cardinal's liability and client's exclusive remedy for any claim arising, whether based in contract or tort, shall be limited to the amount paid by client for analyses. All claims, including those for negligence and any other cause whistoever shall be deemed waived unless made in writing and received by Cardinal within thirty (30) days after completion of the applicable service. In no event shall Cardinal be liable for incidental or consequential damages, including, without limitation, business interruptions, loss of use, or loss of profits incurred by client, its subsidiaries, affiliates or successors arising out of or related to the performance of the services hereunder by Cardinal, regardless of whether such claim is based upon any of the above stated reasons or otherwise. Results related only to the samples identified above. This report shall not be reproduced except in full with written approval of Cardinal Laboratories.

Celey D. Keene



Analytical Results For:

ENSOLUM AIMEE COLE 3122 NATIONAL PARKS HWY CARLSBAD NM, 88220 Fax To:

Received: 01/12/2024 Sampling Date: 01/12/2024

Reported: 01/15/2024 Sampling Type: Soil

Project Name: EVGSAU 2437 - 001 Sampling Condition: Cool & Intact
Project Number: 03E2057067 Sample Received By: Shalyn Rodriguez

Analyzed By: 14

Project Location: MAVERICK 32.81668-103.50599

Sample ID: PH 02 @ 8' (H240147-07)

RTFY 8021R

BIEX 8021B	тд/кд		Analyzed By: JH						
Analyte	Result	Reporting Limit	Analyzed	Method Blank	BS	% Recovery	True Value QC	RPD	Qualifier
Benzene*	<0.050	0.050	01/12/2024	ND	1.94	96.9	2.00	1.98	
Toluene*	<0.050	0.050	01/12/2024	ND	2.06	103	2.00	2.36	
Ethylbenzene*	<0.050	0.050	01/12/2024	ND	2.08	104	2.00	2.74	
Total Xylenes*	<0.150	0.150	01/12/2024	ND	6.28	105	6.00	2.70	
Total BTEX	<0.300	0.300	01/12/2024	ND					
Surrogate: 4-Bromofluorobenzene (PID	114	% 71.5-13	4						
Chloride, SM4500CI-B	mg,	/kg	Analyzed By: HM						
Analyte	Result	Reporting Limit	Analyzed	Method Blank	BS	% Recovery	True Value QC	RPD	Qualifier
Chloride	128	16.0	01/15/2024	ND	432	108	400	0.00	
TPH 8015M	mg/kg		Analyzed By: MS						
Analyte	Result	Reporting Limit	Analyzed	Method Blank	BS	% Recovery	True Value QC	RPD	Qualifier
GRO C6-C10*	<10.0	10.0	01/13/2024	ND	198	99.2	200	2.17	
DRO >C10-C28*	<10.0	10.0	01/13/2024	ND	206	103	200	0.521	
EXT DRO >C28-C36	<10.0	10.0	01/13/2024	ND					
Surrogate: 1-Chlorooctane	82.9	% 48.2-13	4						
Surrogate: 1-Chlorooctadecane	92.7	% 49.1-14	8						

Cardinal Laboratories *=Accredited Analyte

PLEASE NOTE: Liability and Damages. Cardinal's liability and client's exclusive remedy for any claim arising, whether based in contract or tort, shall be limited to the amount paid by client for analyses. All claims, including those for negligence and any other cause whistoever shall be deemed waived unless made in writing and received by Cardinal within thirty (30) days after completion of the applicable service. In no event shall Cardinal be liable for incidental or consequential damages, including, without limitation, business interruptions, loss of use, or loss of profits incurred by client, its subsidiaries, affiliates or successors arising out of or related to the performance of the services hereunder by Cardinal, regardless of whether such claim is based upon any of the above stated reasons or otherwise. Results relate only to the samples identified above. This report shall not be reproduced except in full with written approval of Cardinal Laboratories.

Celey D. Kreene



Notes and Definitions

ND Analyte NOT DETECTED at or above the reporting limit

RPD Relative Percent Difference

** Samples not received at proper temperature of 6°C or below.

*** Insufficient time to reach temperature.

- Chloride by SM4500Cl-B does not require samples be received at or below 6°C

Samples reported on an as received basis (wet) unless otherwise noted on report

Cardinal Laboratories *=Accredited Analyte

PLEASE NOTE: Liability and Damages. Cardinal's liability and client's exclusive remedy for any claim arising, whether based in contract or tort, shall be limited to the amount paid by client for analyses. All claims, including those for negligence and any other cause whistoever shall be deemed waived unless made in writing and received by Cardinal within thirty (30) days after completion of the applicable service. In no event shall Cardinal be liable for incidental or consequential damages, including, without limitation, business interruptions, loss of use, or loss of profits incurred by client, its subsidiaries, affiliates or successors arising out of or related to the performance of the services hereunder by Cardinal, regardless of whether such claim is based upon any of the above stated reasons or otherwise. Results related only to the samples identified above. This report shall not be reproduced except in full with written approval of Cardinal Laboratories.

Celeg D. Freene

Received by OCD: 2/16/2024

Page 10 of 10

CHAIN-OF-CUSTODY AND ANALYSIS REQUEST

101 East Marland, Hobbs, NM 88240 (575) 393-2326 FAX (575) 393-2476

Company Name: Ensolum Lh	<i>C.</i>			*				BI	LL TO					-	NALY	SIS F	REQU	JEST		_	$\overline{}$
Project Manager: Amer (a)	e.					P.	0. #:												-		
Address: 3172 Numorul	Parks Hu	ц	7			Co	mpai	ny:													
City: Carl stand	State: NM Zi	p: 8	82	20		At	tn:														
Phone #: 720 384 736						Ad	dres	s:				*									
Project #: 63 E 7057067		Ma	erla	ch		Ci	ty:														
Project Name: EVG SAU 2	437-001					St	ate:		Zip:												
Project Location: 32.81668		9				Pł	none i	#:													
Sampler Name: Romm' + au						Fa	x #:														-
FOR LAB USE ONLY				MAT	RIX	-	PRE	SERV.	SAME	LING											
Lab I.D. Sample	I.D.	AN	GROUNDWATER	WASTEWATER	OIL	SLUDGE OTHER:	ACID/BASE:	ICE / COOL OTHER:	DATE	TIME	BTEX	C(',	TPH			-					
1. Swol	30-4'	- 1		×			1	X	HZ/ZM	0845	×	X	У.			_	-		+	+	_
2 PHO1	@ 4'	3		1						WZS	1	1	1			+	-	-	-	-	-
3 PHOI	6) (0)							1		1033		-				+	-	+	-	-	-
	@ 91 G		-	-		+		-		1047						-	-	+		-	
A 1 1	@4'	1				+		-		1147	1					-					
	06'	2 1	\vdash	1		+		1	64	1205	1	1	A	- Ke1							
1 P P102	98'	1		Ť		-			4-	.00											

PLEASE NOTE: Liability and Damages. Cardinal's liability and client's exclusive remedy for any claim arising whether based in contract or tort, shall be limited to the amount paid by the client for the analyses. All claims including those for negligence and any other cause whatsoever shall be deemed waived unless made in writing and received by Cardinal within 30 dayes after completion of the applicable service. In no event shall Cardinal be liable for incidental or consequental damages, including without limitation, business interruptions, loss of use, or loss of profits incurred by client, its subsidiaries, service.

affiliates or successors arising out of or related the performance		ardinal, regardless of whether such claim is based upon any of the above siz Anti-	Verbal Result: ☐ Yes ☐ No Add'l Phone #:
Relinguished By:	Date:	Received By:	
W ,)	1-6-24	(1)	All Results are emailed. Please provide Email address:
Apply.	Time: 1321	Trodizionely	a cole @ensplum.com
Relinguished By:	Date:	Received By:	REMARKS:
Reiniquistied by.	Date.	110001100 27	
	_		
1	Time:		
		ALIENZEE BY	Turnaround Time: Standard Bacteria (only) Sample Condition
Delivered By: (Circle One)	bserved Temp. °C	Campic Condition	Turnarouna Timo:
	/	Cool Intact (Initials)	
Sampler - UPS - Bus - Other: Co	orrected Temp. °C		Thermometer ID #140 24 17 19 Yes Yes
Sampler - OFS - Bus - Other.	orrected remp. o	□ No □ No	Correction Factor 0°¢ / No No Corrected Temp. °C
FORM-000 R 3.4 07/11/25		140 140	2 and a Habra was as a



January 18, 2024

AIMEE COLE

ENSOLUM

3122 NATIONAL PARKS HWY

CARLSBAD, NM 88220

RE: EVGSAU 2437 - 001

Enclosed are the results of analyses for samples received by the laboratory on 01/17/24 16:18.

Cardinal Laboratories is accredited through Texas NELAP under certificate number T104704398-23-16. Accreditation applies to drinking water, non-potable water and solid and chemical materials. All accredited analytes are denoted by an asterisk (*). For a complete list of accredited analytes and matrices visit the TCEQ website at www.tceq.texas.gov/field/ga/lab accred certif.html.

Cardinal Laboratories is accreditated through the State of Colorado Department of Public Health and Environment for:

Method EPA 552.2 Haloacetic Acids (HAA-5)
Method EPA 524.2 Total Trihalomethanes (TTHM)
Method EPA 524.4 Regulated VOCs (V1, V2, V3)

Celey D. Keine

Accreditation applies to public drinking water matrices.

This report meets NELAP requirements and is made up of a cover page, analytical results, and a copy of the original chain-of-custody. If you have any questions concerning this report, please feel free to contact me.

Sincerely,

Celey D. Keene

Lab Director/Quality Manager



Analytical Results For:

ENSOLUM AIMEE COLE 3122 NATIONAL PARKS HWY CARLSBAD NM, 88220 Fax To:

Received: 01/17/2024 Sampling Date: 01/17/2024

Reported: 01/18/2024 Sampling Type: Soil

Project Name: EVGSAU 2437 - 001 Sampling Condition: Cool & Intact
Project Number: 03E2057067 Sample Received By: Tamara Oldaker

A I J D. ... 711

Project Location: MAVERICK 32.81668-103.50599

Sample ID: SW 04 @ 0-4' (H240202-01)

BTEX 8021B	mg,	'kg	Analyze	d By: JH					
Analyte	Result	Reporting Limit	Analyzed	Method Blank	BS	% Recovery	True Value QC	RPD	Qualifier
Benzene*	<0.050	0.050	01/17/2024	ND	2.16	108	2.00	5.06	
Toluene*	<0.050	0.050	01/17/2024	ND	2.14	107	2.00	4.91	
Ethylbenzene*	<0.050	0.050	01/17/2024	ND	2.13	106	2.00	5.35	
Total Xylenes*	<0.150	0.150	01/17/2024	ND	6.22	104	6.00	5.53	
Total BTEX	<0.300	0.300	01/17/2024	ND					
Surrogate: 4-Bromofluorobenzene (PID	97.9	% 71.5-13	4						
Chloride, SM4500CI-B	mg,	'kg	Analyze	d By: AC					
Analyte	Result	Reporting Limit	Analyzed	Method Blank	BS	% Recovery	True Value QC	RPD	Qualifier
Chloride	1440	16.0	01/18/2024	ND	432	108	400	3.64	
TPH 8015M	mg,	/kg	Analyze	d By: MS					
Analyte	Result	Reporting Limit	Analyzed	Method Blank	BS	% Recovery	True Value QC	RPD	Qualifier
GRO C6-C10*	<10.0	10.0	01/17/2024	ND	175	87.4	200	3.83	
DRO >C10-C28*	62.1	10.0	01/17/2024	ND	181	90.3	200	1.12	
EXT DRO >C28-C36	<10.0	10.0	01/17/2024	ND					
Surrogate: 1-Chlorooctane	86.9	% 48.2-13	4						
Surrogate: 1-Chlorooctadecane	88.6	% 49.1-14	8						

Cardinal Laboratories *=Accredited Analyte

PLEASE NOTE: Liability and Damages. Cardinal's liability and client's exclusive remedy for any claim arising, whether based in contract or tort, shall be limited to the amount paid by client for analyses. All claims, including those for negligence and any other cause whistoever shall be deemed waived unless made in writing and received by Cardinal within thirty (30) days after completion of the applicable service. In no event shall Cardinal be liable for incidental or consequential damages, including, without limitation, business interruptions, loss of use, or loss of profits incurred by client, its subsidiaries, affiliates or successors arising out of or related to the performance of the services hereunder by Cardinal, regardless of whether such claim is based upon any of the above stated reasons or otherwise. Results relate only to the samples identified above. This report shall not be reproduced except in full with written approval of Cardinal Laboratories.

Celey D. Keene



Analytical Results For:

ENSOLUM AIMEE COLE 3122 NATIONAL PARKS HWY CARLSBAD NM, 88220 Fax To:

Received: 01/17/2024 Sampling Date: 01/17/2024

Reported: 01/18/2024 Sampling Type: Soil

Project Name: EVGSAU 2437 - 001 Sampling Condition: Cool & Intact
Project Number: 03E2057067 Sample Received By: Tamara Oldaker

Applyzod By: 14

Project Location: MAVERICK 32.81668-103.50599

Sample ID: SW 05 @ 0-4' (H240202-02)

RTFY 8021R

B1EX 8021B	mg	/кд	Anaiyze	a By: JH					
Analyte	Result	Reporting Limit	Analyzed	Method Blank	BS	% Recovery	True Value QC	RPD	Qualifier
Benzene*	<0.050	0.050	01/17/2024	ND	2.16	108	2.00	5.06	
Toluene*	<0.050	0.050	01/17/2024	ND	2.14	107	2.00	4.91	
Ethylbenzene*	<0.050	0.050	01/17/2024	ND	2.13	106	2.00	5.35	
Total Xylenes*	<0.150	0.150	01/17/2024	ND	6.22	104	6.00	5.53	
Total BTEX	<0.300	0.300	01/17/2024	ND					
Surrogate: 4-Bromofluorobenzene (PID	98.1	% 71.5-13	4						
Chloride, SM4500Cl-B	mg	/kg	Analyze	d By: AC					
Analyte	Result	Reporting Limit	Analyzed	Method Blank	BS	% Recovery	True Value QC	RPD	Qualifier
Chloride	80.0	16.0	01/18/2024	ND	432	108	400	3.64	
TPH 8015M	mg	/kg	Analyze	d By: MS					
Analyte	Result	Reporting Limit	Analyzed	Method Blank	BS	% Recovery	True Value QC	RPD	Qualifier
GRO C6-C10*	<10.0	10.0	01/17/2024	ND	175	87.4	200	3.83	
DRO >C10-C28*	60.0	10.0	01/17/2024	ND	181	90.3	200	1.12	
EXT DRO >C28-C36	11.4	10.0	01/17/2024	ND					
Surrogate: 1-Chlorooctane	78.0	% 48.2-13	4						
Surrogate: 1-Chlorooctadecane	79.9	% 49.1-14	8						

Cardinal Laboratories *=Accredited Analyte

PLEASE NOTE: Liability and Damages. Cardinal's liability and client's exclusive remedy for any claim arising, whether based in contract or tort, shall be limited to the amount paid by client for analyses. All claims, including those for negligence and any other cause whistoever shall be deemed waived unless made in writing and received by Cardinal within thirty (30) days after completion of the applicable service. In no event shall Cardinal be liable for incidental or consequential damages, including, without limitation, business interruptions, loss of use, or loss of profits incurred by client, its subsidiaries, affiliates or successors arising out of or related to the performance of the services hereunder by Cardinal, regardless of whether such claim is based upon any of the above stated reasons or otherwise. Results related only to the samples identified above. This report shall not be reproduced except in full with written approval of Cardinal Laboratories.

Celey D. Keene



Analytical Results For:

ENSOLUM AIMEE COLE 3122 NATIONAL PARKS HWY CARLSBAD NM, 88220 Fax To:

Received: 01/17/2024 Sampling Date: 01/17/2024

Reported: 01/18/2024 Sampling Type: Soil

Project Name: EVGSAU 2437 - 001 Sampling Condition: Cool & Intact
Project Number: 03E2057067 Sample Received By: Tamara Oldaker

Analyzed By: JH

Project Location: MAVERICK 32.81668-103.50599

Sample ID: SW 06 @ 0-4' (H240202-03)

BTEX 8021B

	9/	9	7	,					
Analyte	Result	Reporting Limit	Analyzed	Method Blank	BS	% Recovery	True Value QC	RPD	Qualifier
Benzene*	<0.050	0.050	01/17/2024	ND	2.16	108	2.00	5.06	
Toluene*	<0.050	0.050	01/17/2024	ND	2.14	107	2.00	4.91	
Ethylbenzene*	<0.050	0.050	01/17/2024	ND	2.13	106	2.00	5.35	
Total Xylenes*	<0.150	0.150	01/17/2024	ND	6.22	104	6.00	5.53	
Total BTEX	<0.300	0.300	01/17/2024	ND					
Surrogate: 4-Bromofluorobenzene (PID	98.1	% 71.5-13	4						
Chloride, SM4500CI-B	mg,	/kg	Analyze	d By: AC					
Analyte	Result	Reporting Limit	Analyzed	Method Blank	BS	% Recovery	True Value QC	RPD	Qualifier
Chloride	32.0	16.0	01/18/2024	ND	432	108	400	3.64	
TPH 8015M	mg,	/kg	Analyze	d By: MS					
Analyte	Result	Reporting Limit	Analyzed	Method Blank	BS	% Recovery	True Value QC	RPD	Qualifier
GRO C6-C10*	<10.0	10.0	01/17/2024	ND	175	87.4	200	3.83	
DRO >C10-C28*	<10.0	10.0	01/17/2024	ND	181	90.3	200	1.12	
EXT DRO >C28-C36	<10.0	10.0	01/17/2024	ND					
Surrogate: 1-Chlorooctane	86.6	% 48.2-13	4						
Surrogate: 1-Chlorooctadecane	86.9	% 49.1-14	8						

Cardinal Laboratories *=Accredited Analyte

PLEASE NOTE: Liability and Damages. Cardinal's liability and client's exclusive remedy for any claim arising, whether based in contract or tort, shall be limited to the amount paid by client for analyses. All claims, including those for negligence and any other cause whistoever shall be deemed waived unless made in writing and received by Cardinal within thirty (30) days after completion of the applicable service. In no event shall Cardinal be liable for incidental or consequential damages, including, without limitation, business interruptions, loss of use, or loss of profits incurred by client, its subsidiaries, affiliates or successors arising out of or related to the performance of the services hereunder by Cardinal, regardless of whether such claim is based upon any of the above stated reasons or otherwise. Results relate only to the samples identified above. This report shall not be reproduced except in full with written approval of Cardinal Laboratories.

Celey D. Kreene



Notes and Definitions

ND Analyte NOT DETECTED at or above the reporting limit

RPD Relative Percent Difference

** Samples not received at proper temperature of 6°C or below.

*** Insufficient time to reach temperature.

Chloride by SM4500Cl-B does not require samples be received at or below 6°C

Samples reported on an as received basis (wet) unless otherwise noted on report

Cardinal Laboratories *=Accredited Analyte

PLEASE NOTE: Liability and Damages. Cardinal's liability and client's exclusive remedy for any claim arising, whether based in contract or tort, shall be limited to the amount paid by client for analyses. All claims, including those for negligence and any other cause whistoever shall be deemed waived unless made in writing and received by Cardinal within thirty (30) days after completion of the applicable service. In no event shall Cardinal be liable for incidental or consequential damages, including, without limitation, business interruptions, loss of use, or loss of profits incurred by client, its subsidiaries, affiliates or successors arising out of or related to the performance of the services hereunder by Cardinal, regardless of whether such claim is based upon any of the above stated reasons or otherwise. Results related only to the samples identified above. This report shall not be reproduced except in full with written approval of Cardinal Laboratories.

Celeg D. Freene

Received by OCD: 2/16/2024 12:17:04 PM

9

Page 6 of

CHAIN-OF-CUSTODY AND ANALYSIS REQUEST

101 East Marland, Hobbs, NM. 88240 (575) 393-2326 FAX (575) 393-2476

Name:	(373) 330-2020 1767 (615)		BILL TO		ANALYSIS	REQUEST
Company Name:			P.O. #:			
Project Manager:	Ashee Cole	· U		1		
Address: 3/	22 Numbrul Park	5 Fluy	Company:			
city: Cav	15ba State: 20-384-7365 Fax #:	MM Zip: 88000	Attn:			
Phone #:	20-384-1365 Fax#:		Address:			
Project #: 83	EZOS 7067 Project	Owner: Wante U	City:		. .	
Project Name:	EVGSAU 2437-	001	State: Zip:			
Project Location	32.8/668,-10	3.50599	Phone #:			
Sampler Name:	Ronni Hayes		Fax #: PRESERV SAMPLING	-		
FOR LAB USE ONLY		MATRIX	PRESERV. SAMPLING			
		OR (C)OMP AINERS DWATER WATER				
		(G)RAB OR (C)OA # CONTAINERS GROUNDWATER WASTEWATER SOIL	ii J	一世王		
Lab I.D.	Sample I.D.		SLUDGE OTHER: ACID/BASE: ICE / COOL, OTHER:	762		
		(G)RAB # CONT GROUN WASTE SOIL	SLUDGE OTHER: OTHER: OTHER: OTHER:	0 - !		
H340202	?					
1	5W04@6-4'	C 1 X	× 1/17/24 1150			
2	5WOS @0-41 SWOW @0-41	1 1 1 1 1 1 1 1 1 1 1 1 1 1 1 1 1 1 1 1	V 1144			
3	5WOW @0-4'	VV	1 1945			
*						
	- Demograp Cordinal's liability and client's exclusive	remedy for any claim arising whether based in	contract or tort, shall be limited to the amount paid by the clie iting and received by Cardinal within 30 days after completio	ent for the		
analyses. All claims includi	ing those for negligence and any other cause whatsor		ortions, loss of use, or loss of profits incurred by client, its sul	bsidiaries,		
affilia > or successors aris	ing out of or related to the performance of services he	reunder by Cardinal, regardless of whether sur	Vorba	Docult: Yes	No Add'l Pnone	#:
Relinquished B	y: Date:	7-24 Received 5.	All Res	sults are emailed. Please		
-M	Time:	180 //11/10	40 Allelate 80		ensolum 1000	И
Relinquished B	by: Date:	Received By:	REMA	ARKS:		
	Time:					
*		emp. °C 7 Sample C	ondition CHECKED BY: Turnar	round Time: Stan		eria (only) Sample Condition Intact Observed Temp. °C
Delivered By: (0		50 Cool In	tact (Initials)	ometer ID #140	Hhx DY	es 🗆 Yes
Sampler - LIPS -	Bus - Other: Corrected 1	Temp. °C ☐ Yes ☐	Yes Thermo	tion Factor 0°C		No No Corrected Temp. °C



January 18, 2024

AIMEE COLE

ENSOLUM

3122 NATIONAL PARKS HWY

CARLSBAD, NM 88220

RE: EVGSAU 2437 - 001

Enclosed are the results of analyses for samples received by the laboratory on 01/15/24 12:37.

Cardinal Laboratories is accredited through Texas NELAP under certificate number T104704398-23-16. Accreditation applies to drinking water, non-potable water and solid and chemical materials. All accredited analytes are denoted by an asterisk (*). For a complete list of accredited analytes and matrices visit the TCEQ website at www.tceq.texas.gov/field/ga/lab_accred_certif.html.

Cardinal Laboratories is accreditated through the State of Colorado Department of Public Health and Environment for:

Method EPA 552.2 Haloacetic Acids (HAA-5)
Method EPA 524.2 Total Trihalomethanes (TTHM)
Method EPA 524.4 Regulated VOCs (V1, V2, V3)

Accreditation applies to public drinking water matrices.

Celey D. Keine

This report meets NELAP requirements and is made up of a cover page, analytical results, and a copy of the original chain-of-custody. If you have any questions concerning this report, please feel free to contact me.

Sincerely,

Celey D. Keene

Lab Director/Quality Manager



Analytical Results For:

ENSOLUM AIMEE COLE 3122 NATIONAL PARKS HWY CARLSBAD NM, 88220 Fax To:

Received: 01/15/2024 Sampling Date: 01/15/2024

Reported: 01/18/2024 Sampling Type: Soil

Project Name: EVGSAU 2437 - 001 Sampling Condition: Cool & Intact
Project Number: 03D2057067 Sample Received By: Dionica Hinojos

Applyand By 14

Project Location: MAVERICK 32.81668-103.50599

Sample ID: SW02 0-4' (H240162-01)

DTEV 0021D

BTEX 8021B	mg,	/kg	Analyze	d By: JH					
Analyte	Result	Reporting Limit	Analyzed	Method Blank	BS	% Recovery	True Value QC	RPD	Qualifier
Benzene*	<0.050	0.050	01/15/2024	ND	2.08	104	2.00	2.06	
Toluene*	<0.050	0.050	01/15/2024	ND	2.07	103	2.00	2.23	
Ethylbenzene*	<0.050	0.050	01/15/2024	ND	2.06	103	2.00	2.71	
Total Xylenes*	<0.150	0.150	01/15/2024	ND	6.00	99.9	6.00	2.75	
Total BTEX	<0.300	0.300	01/15/2024	ND					
Surrogate: 4-Bromofluorobenzene (PID	97.4	% 71.5-13	4						
Chloride, SM4500Cl-B	mg,	/kg	Analyze	d By: CT					
Analyte	Result	Reporting Limit	Analyzed	Method Blank	BS	% Recovery	True Value QC	RPD	Qualifier
Chloride	224	16.0	01/15/2024	ND	416	104	400	7.41	
TPH 8015M	mg,	/kg	Analyze	d By: MS					
Analyte	Result	Reporting Limit	Analyzed	Method Blank	BS	% Recovery	True Value QC	RPD	Qualifier
GRO C6-C10*	<10.0	10.0	01/15/2024	ND	176	88.0	200	4.03	
DRO >C10-C28*	15.4	10.0	01/15/2024	ND	166	82.9	200	1.78	
EXT DRO >C28-C36	<10.0	10.0	01/15/2024	ND					
Surrogate: 1-Chlorooctane	83.7	% 48.2-13	4						
Surrogate: 1-Chlorooctadecane	89.8	% 49.1-14	8						

Cardinal Laboratories *=Accredited Analyte

PLEASE NOTE: Liability and Damages. Cardinal's liability and client's exclusive remedy for any claim arising, whether based in contract or tort, shall be limited to the amount paid by client for analyses. All claims, including those for negligence and any other cause whistoever shall be deemed waived unless made in writing and received by Cardinal within thirty (30) days after completion of the applicable service. In no event shall Cardinal be liable for incidental or consequential damages, including, without limitation, business interruptions, loss of use, or loss of profits incurred by client, its subsidiaries, affiliates or successors arising out of or related to the performance of the services hereunder by Cardinal, regardless of whether such claim is based upon any of the above stated reasons or otherwise. Results relate only to the samples identified above. This report shall not be reproduced except in full with written approval of Cardinal Laboratories.

Celey D. Keine



Analytical Results For:

ENSOLUM AIMEE COLE 3122 NATIONAL PARKS HWY CARLSBAD NM, 88220 Fax To:

Received: 01/15/2024 Sampling Date: 01/15/2024

Reported: 01/18/2024 Sampling Type: Soil

Project Name: EVGSAU 2437 - 001 Sampling Condition: Cool & Intact
Project Number: 03D2057067 Sample Received By: Dionica Hinojos

Analyzed By: JH

Project Location: MAVERICK 32.81668-103.50599

mg/kg

Sample ID: SW03 0-4' (H240162-02)

BTEX 8021B

Analyte	Result	Reporting Limit	Analyzed	Method Blank	BS	% Recovery	True Value QC	RPD	Qualifier
Benzene*	<0.050	0.050	01/15/2024	ND	2.08	104	2.00	2.06	
Toluene*	<0.050	0.050	01/15/2024	ND	2.07	103	2.00	2.23	
Ethylbenzene*	<0.050	0.050	01/15/2024	ND	2.06	103	2.00	2.71	
Total Xylenes*	<0.150	0.150	01/15/2024	ND	6.00	99.9	6.00	2.75	
Total BTEX	<0.300	0.300	01/15/2024	ND					
Surrogate: 4-Bromofluorobenzene (PID	97.5	% 71.5-13	4						
Chloride, SM4500CI-B	mg,	/kg	Analyze	d By: CT					
Analyte	Result	Reporting Limit	Analyzed	Method Blank	BS	% Recovery	True Value QC	RPD	Qualifier
Chloride	160	16.0	01/15/2024	ND	416	104	400	7.41	
TPH 8015M	mg,	/kg	Analyze	d By: MS					
Analyte	Result	Reporting Limit	Analyzed	Method Blank	BS	% Recovery	True Value QC	RPD	Qualifier
GRO C6-C10*	<10.0	10.0	01/15/2024	ND	176	88.0	200	4.03	
DRO >C10-C28*	<10.0	10.0	01/15/2024	ND	166	82.9	200	1.78	
EXT DRO >C28-C36	<10.0	10.0	01/15/2024	ND					
Surrogate: 1-Chlorooctane	81.1	% 48.2-13	4						
Surrogate: 1-Chlorooctadecane	85.3	% 49.1-14	8						

Cardinal Laboratories *=Accredited Analyte

PLEASE NOTE: Liability and Damages. Cardinal's liability and client's exclusive remedy for any claim arising, whether based in contract or tort, shall be limited to the amount paid by client for analyses. All claims, including those for negligence and any other cause whistoever shall be deemed waived unless made in writing and received by Cardinal within thirty (30) days after completion of the applicable service. In no event shall Cardinal be liable for incidental or consequential damages, including, without limitation, business interruptions, loss of use, or loss of profits incurred by client, its subsidiaries, affiliates or successors arising out of or related to the performance of the services hereunder by Cardinal, regardless of whether such claim is based upon any of the above stated reasons or otherwise. Results relate only to the samples identified above. This report shall not be reproduced except in full with written approval of Cardinal Laboratories.

Celey D. Keene



Notes and Definitions

ND Analyte NOT DETECTED at or above the reporting limit

RPD Relative Percent Difference

** Samples not received at proper temperature of 6°C or below.

*** Insufficient time to reach temperature.

- Chloride by SM4500Cl-B does not require samples be received at or below 6°C

Samples reported on an as received basis (wet) unless otherwise noted on report

Cardinal Laboratories *=Accredited Analyte

PLEASE NOTE: Liability and Damages. Cardinal's liability and client's exclusive remedy for any claim arising, whether based in contract or tort, shall be limited to the amount paid by client for analyses. All claims, including those for negligence and any other cause whistoever shall be deemed waived unless made in writing and received by Cardinal within thirty (30) days after completion of the applicable service. In no event shall Cardinal be liable for incidental or consequential damages, including, without limitation, business interruptions, loss of use, or loss of profits incurred by client, its subsidiaries, affiliates or successors arising out of or related to the performance of the services hereunder by Cardinal, regardless of whether such claim is based upon any of the above stated reasons or otherwise. Results related only to the samples identified above. This report shall not be reproduced except in full with written approval of Cardinal Laboratories.

Celeg D. Freene

Project Manager:

Carlshad

Address:

Released to Imaging: 4/10/2024 3:07:51

CARDINAL

CHAIN-OF-CUSTODY AND ANALYSIS REQUEST

ANALYSIS REQUEST

101 East Marland, Hobbs, NM 88240 (575) 393-2326 FAX (575) 393-2476 Company Name: Ensolum, LLC

Time

MALA

31-44770

sle

	91919: MI.	210:	1000	<i>x</i>		Aun:				1	I	1		1		1			1	
Phone #: 720 384 7365	Fax fr.					Addr	ess:					E CONTRACTOR DE							Constitution of the Consti	
Project#: 03 E 7057067	Project Owner	m M	aven	ch		City:						out the same								
Project Name: EVGSAU 24	37-601					State):	Zip:				OW-CO-CO-CO-CO-CO-CO-CO-CO-CO-CO-CO-CO-CO-								
Project Location: 32.81668	-103.5059	9				Phor	ie 於			1										
Sampler Name: Ronni Hay	15		*******			Fax i		***************************************				upodoses.			Attractions					
FOR LAB USE ONLY			I	MATR	The state of the s		RESERV	SAR	RPLING	at particular										1
ta4.0162		MP.	_	TT						opposition in the control of the con							respondent l		- Company	
i i	Depth	(G)RAB OR (C)OMP. # CONTAINERS	GROUNDWATER			CHANGE	1			X						A COLUMN TO THE PERSON TO THE				
Lab I.D. Sample I.D.	(feet)	A NE	WAT			isi	ŏ			广	1	Het								
	(1.000)	B EN	N E		DGE	ER A	8 8			00	0	F								
		(G)RAB OR (C)C # CONTAINERS	GRC	SOF	SLU	A S	ICE / COOL OTHER:	DATE	TIME	Athertos			1							
1 5002	0-41	01		X			x	1/15/2	10915	\times	X	×			1				-	+
2 SW63	0-41	CI		X		Mentana	X	4	1)20	×	×	×							-	-
																			_	
				11																
			igsqcup	\sqcup		-														
	The filtrage and the second control of the s					\pm														
EASE NOTE: Liability and Damages, Carding's liability and of	ants owlisis tomodu for an		Щ		Щ															
dyses. All claims including those for negligence and any other vice. In no event shall Cardhall be fiable for incidental or const lates or successors neighbor set of or related to the perfect of the second											е									
lates or successors arising out of or related to the performance elinquished By:	e of services hereunder by Car	rdinal, regard	diess of wh	tether such	claim is l	based up	ou and of the	above stated re	asoms or otherwise		name and the second second									
1 Short	1/15/24	Receiv	eo By	:					Verbal Res All Results	are em	☐ Yes	Please	No provi	Add'l i	hone i	ess:				
	Thme: 12:37		10	1	~				E2	1		solup							,	
dinquished By:	Date:	Receiv	ed By	;		-			REMARKS			70,00					- 1	1 00	+-	
	Time:												_	12h	J.	as p	er C	1/1	124	Madaphing
elivered By: (Circle One)	served Temp. "Ch	LOL		ple Co		R	CHECK		Turnaround	Time:		Stand	ard	B	Bacter	ia (only) Samp	le Cond	lition	
ampler - UPS - Bus - Other: C.			Coc	al inte	ICE		(Imiti	als)		MI		Rush		N	Cool is	niaci	Ohs	erved To	emp. °C	100
00	rroated Temp. *C	INA	H	Yes E	A68	On the second	114		Thermometer			(4	8hv	3	Yes	☐ Yes☐ No			emp. °C	-

BILL TO

P.O. #:

Company:



January 22, 2024

AIMEE COLE

ENSOLUM

3122 NATIONAL PARKS HWY

CARLSBAD, NM 88220

RE: EVGSAU 2437 - 001

Enclosed are the results of analyses for samples received by the laboratory on 01/17/24 16:18.

Cardinal Laboratories is accredited through Texas NELAP under certificate number T104704398-23-16. Accreditation applies to drinking water, non-potable water and solid and chemical materials. All accredited analytes are denoted by an asterisk (*). For a complete list of accredited analytes and matrices visit the TCEQ website at www.tceq.texas.gov/field/ga/lab accred certif.html.

Cardinal Laboratories is accreditated through the State of Colorado Department of Public Health and Environment for:

Method EPA 552.2 Haloacetic Acids (HAA-5)
Method EPA 524.2 Total Trihalomethanes (TTHM)
Method EPA 524.4 Regulated VOCs (V1, V2, V3)

Celey D. Keine

Accreditation applies to public drinking water matrices.

This report meets NELAP requirements and is made up of a cover page, analytical results, and a copy of the original chain-of-custody. If you have any questions concerning this report, please feel free to contact me.

Sincerely,

Celey D. Keene

Lab Director/Quality Manager



Analytical Results For:

ENSOLUM AIMEE COLE 3122 NATIONAL PARKS HWY CARLSBAD NM, 88220 Fax To:

Received: 01/17/2024 Sampling Date: 01/17/2024
Reported: 01/22/2024 Sampling Type: Soil

Project Name: EVGSAU 2437 - 001 Sampling Condition: Cool & Intact
Project Number: 03E2057067 Sample Received By: Tamara Oldaker

Analyzed By: JH

Project Location: MAVERICK 32.81668-103.50599

mg/kg

Sample ID: SS 06 @ 0.5' (H240203-01)

BTEX 8021B

DIEX 8021B	ilig	/ Ky	Allalyze	и ву: эп					
Analyte	Result	Reporting Limit	Analyzed	Method Blank	BS	% Recovery	True Value QC	RPD	Qualifier
Benzene*	<0.050	0.050	01/18/2024	ND	2.04	102	2.00	11.3	
Toluene*	<0.050	0.050	01/18/2024	ND	2.02	101	2.00	11.3	
Ethylbenzene*	<0.050	0.050	01/18/2024	ND	2.01	101	2.00	11.4	
Total Xylenes*	<0.150	0.150	01/18/2024	ND	5.88	98.0	6.00	11.7	
Total BTEX	<0.300	0.300	01/18/2024	ND					
Surrogate: 4-Bromofluorobenzene (PID	97.6	% 71.5-13	4						
Chloride, SM4500CI-B	mg,	/kg	Analyze	ed By: AC					
Analyte	Result	Reporting Limit	Analyzed	Method Blank	BS	% Recovery	True Value QC	RPD	Qualifier
Chloride	16.0	16.0	01/18/2024	ND	432	108	400	3.64	
TPH 8015M	mg	/kg	Analyze	ed By: MS					
Analyte	Result	Reporting Limit	Analyzed	Method Blank	BS	% Recovery	True Value QC	RPD	Qualifier
GRO C6-C10*	<10.0	10.0	01/17/2024	ND	175	87.4	200	3.83	
DRO >C10-C28*	<10.0	10.0	01/17/2024	ND	181	90.3	200	1.12	
EXT DRO >C28-C36	<10.0	10.0	01/17/2024	ND					
Surrogate: 1-Chlorooctane	89.4	% 48.2-13	4						
Surrogate: 1-Chlorooctadecane	87.5	% 49.1-14	8						

Cardinal Laboratories *=Accredited Analyte

PLEASE NOTE: Liability and Damages. Cardinal's liability and client's exclusive remedy for any claim arising, whether based in contract or tort, shall be limited to the amount paid by client for analyses. All claims, including those for negligence and any other cause whistoever shall be deemed waived unless made in writing and received by Cardinal within thirty (30) days after completion of the applicable service. In no event shall Cardinal be liable for incidental or consequential damages, including, without limitation, business interruptions, loss of use, or loss of profits incurred by client, its subsidiaries, affiliates or successors arising out of or related to the performance of the services hereunder by Cardinal, regardless of whether such claim is based upon any of the above stated reasons or otherwise. Results related only to the samples identified above. This report shall not be reproduced except in full with written approval of Cardinal Laboratories.

Celey D. Keine



Analytical Results For:

ENSOLUM AIMEE COLE 3122 NATIONAL PARKS HWY CARLSBAD NM, 88220 Fax To:

Received: 01/17/2024 Sampling Date: 01/17/2024

Reported: 01/22/2024 Sampling Type: Soil

Project Name: EVGSAU 2437 - 001 Sampling Condition: Cool & Intact
Project Number: 03E2057067 Sample Received By: Tamara Oldaker

Analyzed By: JH

Project Location: MAVERICK 32.81668-103.50599

Sample ID: SS 07 @ 0.5' (H240203-02)

BTEX 8021B

Analyte	Result	Reporting Limit	Analyzed	Method Blank	BS	% Recovery	True Value QC	RPD	Qualifier
Benzene*	<0.050	0.050	01/18/2024	ND	2.04	102	2.00	11.3	
Toluene*	<0.050	0.050	01/18/2024	ND	2.02	101	2.00	11.3	
Ethylbenzene*	<0.050	0.050	01/18/2024	ND	2.01	101	2.00	11.4	
Total Xylenes*	<0.150	0.150	01/18/2024	ND	5.88	98.0	6.00	11.7	
Total BTEX	<0.300	0.300	01/18/2024	ND					
Surrogate: 4-Bromofluorobenzene (PID	97.2	% 71.5-13	4						
Chloride, SM4500Cl-B	mg,	/kg	Analyze	d By: AC					
Analyte	Result	Reporting Limit	Analyzed	Method Blank	BS	% Recovery	True Value QC	RPD	Qualifier
Chloride	64.0	16.0	01/18/2024	ND	432	108	400	3.64	
TPH 8015M	mg,	/kg	Analyze	d By: MS					
Analyte	Result	Reporting Limit	Analyzed	Method Blank	BS	% Recovery	True Value QC	RPD	Qualifier
GRO C6-C10*	<10.0	10.0	01/17/2024	ND	175	87.4	200	3.83	
DRO >C10-C28*	<10.0	10.0	01/17/2024	ND	181	90.3	200	1.12	
EXT DRO >C28-C36	<10.0	10.0	01/17/2024	ND					
Surrogate: 1-Chlorooctane	80.2	% 48.2-13	4						
Surrogate: 1-Chlorooctadecane	77.8	% 49.1-14	8						

Cardinal Laboratories *=Accredited Analyte

PLEASE NOTE: Liability and Damages. Cardinal's liability and client's exclusive remedy for any claim arising, whether based in contract or tort, shall be limited to the amount paid by client for analyses. All claims, including those for negligence and any other cause whistoever shall be deemed waived unless made in writing and received by Cardinal within thirty (30) days after completion of the applicable service. In no event shall Cardinal be liable for incidental or consequential damages, including, without limitation, business interruptions, loss of use, or loss of profits incurred by client, its subsidiaries, affiliates or successors arising out of or related to the performance of the services hereunder by Cardinal, regardless of whether such claim is based upon any of the above stated reasons or otherwise. Results relate only to the samples identified above. This report shall not be reproduced except in full with written approval of Cardinal Laboratories.

Celey D. Keene



Analytical Results For:

ENSOLUM AIMEE COLE 3122 NATIONAL PARKS HWY CARLSBAD NM, 88220 Fax To:

Received: 01/17/2024 Sampling Date: 01/17/2024

Reported: 01/22/2024 Sampling Type: Soil

Project Name: EVGSAU 2437 - 001 Sampling Condition: Cool & Intact
Project Number: 03E2057067 Sample Received By: Tamara Oldaker

Analyzed By: JH

Project Location: MAVERICK 32.81668-103.50599

Sample ID: SS 08 @ 0.5' (H240203-03)

BTEX 8021B

	<u> </u>			. ,					
Analyte	Result	Reporting Limit	Analyzed	Method Blank	BS	% Recovery	True Value QC	RPD	Qualifier
Benzene*	<0.050	0.050	01/18/2024	ND	2.04	102	2.00	11.3	
Toluene*	<0.050	0.050	01/18/2024	ND	2.02	101	2.00	11.3	
Ethylbenzene*	<0.050	0.050	01/18/2024	ND	2.01	101	2.00	11.4	
Total Xylenes*	<0.150	0.150	01/18/2024	ND	5.88	98.0	6.00	11.7	
Total BTEX	<0.300	0.300	01/18/2024	ND					
Surrogate: 4-Bromofluorobenzene (PID	97.9	% 71.5-13	4						
Chloride, SM4500CI-B	mg	/kg	Analyze	d By: AC					
Analyte	Result	Reporting Limit	Analyzed	Method Blank	BS	% Recovery	True Value QC	RPD	Qualifier
Chloride	64.0	16.0	01/18/2024	ND	432	108	400	3.64	
TPH 8015M	mg	/kg	Analyze	d By: MS					
Analyte	Result	Reporting Limit	Analyzed	Method Blank	BS	% Recovery	True Value QC	RPD	Qualifier
GRO C6-C10*	<10.0	10.0	01/17/2024	ND	175	87.4	200	3.83	
DRO >C10-C28*	<10.0	10.0	01/17/2024	ND	181	90.3	200	1.12	
EXT DRO >C28-C36	<10.0	10.0	01/17/2024	ND					
Surrogate: 1-Chlorooctane	78.2	% 48.2-13	4						
Surrogate: 1-Chlorooctadecane	77.8	% 49.1-14	8						

Cardinal Laboratories *=Accredited Analyte

PLEASE NOTE: Liability and Damages. Cardinal's liability and client's exclusive remedy for any claim arising, whether based in contract or tort, shall be limited to the amount paid by client for analyses. All claims, including those for negligence and any other cause whistoever shall be deemed waived unless made in writing and received by Cardinal within thirty (30) days after completion of the applicable service. In no event shall Cardinal be liable for incidental or consequential damages, including, without limitation, business interruptions, loss of use, or loss of profits incurred by client, its subsidiaries, affiliates or successors arising out of or related to the performance of the services hereunder by Cardinal, regardless of whether such claim is based upon any of the above stated reasons or otherwise. Results related only to the samples identified above. This report shall not be reproduced except in full with written approval of Cardinal Laboratories.

Celey D. Keene



Analytical Results For:

ENSOLUM AIMEE COLE 3122 NATIONAL PARKS HWY CARLSBAD NM, 88220 Fax To:

Received: 01/17/2024 Sampling Date: 01/17/2024

Reported: 01/22/2024 Sampling Type: Soil

Project Name: EVGSAU 2437 - 001 Sampling Condition: Cool & Intact
Project Number: 03E2057067 Sample Received By: Tamara Oldaker

Analyzed By: JH

Project Location: MAVERICK 32.81668-103.50599

Sample ID: SS 09 @ 0.5' (H240203-04)

BTEX 8021B

	9/	9	7						
Analyte	Result	Reporting Limit	Analyzed	Method Blank	BS	% Recovery	True Value QC	RPD	Qualifier
Benzene*	<0.050	0.050	01/18/2024	ND	2.04	102	2.00	11.3	
Toluene*	<0.050	0.050	01/18/2024	ND	2.02	101	2.00	11.3	
Ethylbenzene*	<0.050	0.050	01/18/2024	ND	2.01	101	2.00	11.4	
Total Xylenes*	<0.150	0.150	01/18/2024	ND	5.88	98.0	6.00	11.7	
Total BTEX	<0.300	0.300	01/18/2024	ND					
Surrogate: 4-Bromofluorobenzene (PID	98.3	% 71.5-13	4						
Chloride, SM4500CI-B	mg/kg		Analyzed By: AC						
Analyte	Result	Reporting Limit	Analyzed	Method Blank	BS	% Recovery	True Value QC	RPD	Qualifier
Chloride	48.0	16.0	01/18/2024	ND	432	108	400	3.64	
TPH 8015M	mg/kg		Analyzed By: MS						
Analyte	Result	Reporting Limit	Analyzed	Method Blank	BS	% Recovery	True Value QC	RPD	Qualifier
GRO C6-C10*	<10.0	10.0	01/17/2024	ND	175	87.4	200	3.83	
DRO >C10-C28*	<10.0	10.0	01/17/2024	ND	181	90.3	200	1.12	
EXT DRO >C28-C36	<10.0	10.0	01/17/2024	ND					
Surrogate: 1-Chlorooctane	95.5	% 48.2-13	4						
Surrogate: 1-Chlorooctadecane	91.8	% 49.1-14	8						

Cardinal Laboratories *=Accredited Analyte

PLEASE NOTE: Liability and Damages. Cardinal's liability and client's exclusive remedy for any claim arising, whether based in contract or tort, shall be limited to the amount paid by client for analyses. All claims, including those for negligence and any other cause whistoever shall be deemed waived unless made in writing and received by Cardinal within thirty (30) days after completion of the applicable service. In no event shall Cardinal be liable for incidental or consequential damages, including, without limitation, business interruptions, loss of use, or loss of profits incurred by client, its subsidiaries, affiliates or successors arising out of or related to the performance of the services hereunder by Cardinal, regardless of whether such claim is based upon any of the above stated reasons or otherwise. Results relate only to the samples identified above. This report shall not be reproduced except in full with written approval of Cardinal Laboratories.

Celey & Keene



Notes and Definitions

QR-03 The RPD value for the sample duplicate or MS/MSD was outside of QC acceptance limits due to matrix interference. QC batch accepted based on LCS and/or LCSD recovery and/or RPD values.

The spike recovery was outside acceptance limits for the MS and/or MSD. The batch was accepted based on acceptable LCS

recovery.

ND Analyte NOT DETECTED at or above the reporting limit

RPD Relative Percent Difference

QM-07

** Samples not received at proper temperature of 6°C or below.

*** Insufficient time to reach temperature.

- Chloride by SM4500Cl-B does not require samples be received at or below 6°C

Samples reported on an as received basis (wet) unless otherwise noted on report

Cardinal Laboratories *=Accredited Analyte

PLEASE NOTE: Liability and Damages. Cardinal's liability and client's exclusive remedy for any claim arising, whether based in contract or tort, shall be limited to the amount paid by client for analyses. All claims, including those for negligence and any other cause whistoever shall be deemed waived unless made in writing and received by Cardinal within thirty (30) days after completion of the applicable service. In no event shall Cardinal be liable for incidental or consequential damages, including, without limitation, business interruptions, loss of use, or loss of profits incurred by client, its subsidiaries, affiliates or successors arising out of or related to the performance of the services hereunder by Cardinal, regardless of whether such claim is based upon any of the above stated reasons or otherwise. Results relate only to the samples identified above. This report shall not be reproduced except in full with written approval of Cardinal Laboratories.

Celeg D. Freene

Page 7 of

CHA!N-OF-CUSTODY AND ANALYSIS REQUEST

101 East Marland, Hobbs, NM 88240 (575) 202 2226 EAV (575) 202 2476

Time:

Observed Temp. °C

Corrected Temp. °C

Delivered By: (Circle One)

Sampler - UPS - Bus - Other:

opject Manager: A code Colo	BILL TO	BILL TO ANALYSIS REQUEST		
MITTHEE 9010	P.O. #:		THE TOIC	INCOUST
Idress: 3/22 National Parks Hary	Company:	1		
ty: Carebad State: NM zip: 88220	Attn:			
one #: 726 384 7365 Fax #:	Address:			
oject #: 63 E 205 7067 Project Owner: Mayer ch	City:			
DJect Name: 15 VG SAW 2437 -601	State: Zip:			
oject Location: 32. 81668 -103. 50599	Phone #:			
mpler Name: Ronni Hayes	Fax #:			
R LAB USE ONLY MA				
A A				
(G)RAB OR (C)OMP #CONTAINERS GROUNDWATER WASTEWATER SOIL		1 × -	1 1 1	
ab I.D. Sample I.D.	SE	一四大		
(G)RAB OR (C)C (G)RAB OR (C)C	SLUDGE OTHER: ACID/BASE: ICE / COOL OTHER:	067		
(G)RAB # CONT.	SLUDGI SLUDGI OTHER OTHER			
5506 @ 6.5' GI X	x V/7/24 1330	XXX	+ + +	
· 2 3567 @6.5'	.	Illi	+	
3 5508 @0.51	1340		- "	
4 5569 @0.5' V V	V V 1345	MAM		
NOTE: Liability and Damages. Cardinal's liability and client's exclusive remedy for any claim arising whether based it. All claims including those for negligence and any other cause whatsoever shall be deemed waived unless made in				
In no event shall Cardinal be liable for incidental or consequental demand in the	ig and received by Cardinal within 30 days after completion of the	applicable		
or successors arising out of or related to the performance of serv. > hereunder by Cardinal, regardless of whether s	ions, loss of use, or loss of profits incurred by client, its subsidiaries claim is based upon any of the above stated reasons or otherwise.			
1-17-24 Received by:	Verbal Resu	it	Add'l Phone #:	
Time; C	All Results a	re emailed. Please provid	de Email address:	

Cool Intact
Yes Yes
No No † Cardinal cannot accept verbal changes. Please email changes to celey.keene@cardinallabsnm.com

CHECKED BY:

(Initials)

Turnaround Time:

Thermometer ID #140 Correction Factor 0°C

Standard

Bacteria (only) Sample Condition

Observed Temp. °C

Corrected Temp. °C

Sample Condition

Cool Intact

Yes Yes



January 19, 2024

AIMEE COLE

ENSOLUM

3122 NATIONAL PARKS HWY

CARLSBAD, NM 88220

RE: EVGSAU 2437 - 001

Enclosed are the results of analyses for samples received by the laboratory on 01/18/24 13:02.

Cardinal Laboratories is accredited through Texas NELAP under certificate number T104704398-23-16. Accreditation applies to drinking water, non-potable water and solid and chemical materials. All accredited analytes are denoted by an asterisk (*). For a complete list of accredited analytes and matrices visit the TCEQ website at www.tceq.texas.gov/field/ga/lab accred certif.html.

Cardinal Laboratories is accreditated through the State of Colorado Department of Public Health and Environment for:

Method EPA 552.2 Haloacetic Acids (HAA-5)
Method EPA 524.2 Total Trihalomethanes (TTHM)
Method EPA 524.4 Regulated VOCs (V1, V2, V3)

Accreditation applies to public drinking water matrices.

Celey D. Keine

This report meets NELAP requirements and is made up of a cover page, analytical results, and a copy of the original chain-of-custody. If you have any questions concerning this report, please feel free to contact me.

Sincerely,

Celey D. Keene

Lab Director/Quality Manager



Analytical Results For:

ENSOLUM AIMEE COLE 3122 NATIONAL PARKS HWY CARLSBAD NM, 88220 Fax To:

Received: 01/18/2024 Sampling Date: 01/18/2024

Reported: 01/19/2024 Sampling Type: Soil

Project Name: EVGSAU 2437 - 001 Sampling Condition: Cool & Intact
Project Number: 03E2057067 Sample Received By: Tamara Oldaker

Project Location: MAVERICK 32.81668-103.50599

Sample ID: SW 04 A (H240214-01)

BTEX 8021B	mg	/kg	Analyze	d By: JH					
Analyte	Result	Reporting Limit	Analyzed	Method Blank	BS	% Recovery	True Value QC	RPD	Qualifier
Benzene*	<0.050	0.050	01/18/2024	ND	2.14	107	2.00	11.0	
Toluene*	<0.050	0.050	01/18/2024	ND	2.16	108	2.00	6.37	
Ethylbenzene*	<0.050	0.050	01/18/2024	ND	2.22	111	2.00	8.56	
Total Xylenes*	<0.150	0.150	01/18/2024	ND	6.60	110	6.00	8.99	
Total BTEX	<0.300	0.300	01/18/2024	ND					
Surrogate: 4-Bromofluorobenzene (PID	106	% 71.5-13	4						
Chloride, SM4500CI-B	mg,	/kg	Analyzed By: HM						
Analyte	Result	Reporting Limit	Analyzed	Method Blank	BS	% Recovery	True Value QC	RPD	Qualifier
Chloride	160	16.0	01/18/2024	ND	432	108	400	0.00	
TPH 8015M	mg,	/kg	Analyze	d By: MS					
Analyte	Result	Reporting Limit	Analyzed	Method Blank	BS	% Recovery	True Value QC	RPD	Qualifier
GRO C6-C10*	<10.0	10.0	01/18/2024	ND	190	95.0	200	2.91	
DRO >C10-C28*	<10.0	10.0	01/18/2024	ND	179	89.5	200	2.15	
EXT DRO >C28-C36	<10.0	10.0	01/18/2024	ND					
Surrogate: 1-Chlorooctane	99.9	% 48.2-13	4						
Surrogate: 1-Chlorooctadecane	107	% 49.1-14	8						

Cardinal Laboratories *=Accredited Analyte

PLEASE NOTE: Liability and Damages. Cardinal's liability and client's exclusive remedy for any claim arising, whether based in contract or tort, shall be limited to the amount paid by client for analyses. All claims, including those for negligence and any other cause whistoever shall be deemed waived unless made in writing and received by Cardinal within thirty (30) days after completion of the applicable service. In no event shall Cardinal be liable for incidental or consequential damages, including, without limitation, business interruptions, loss of use, or loss of profits incurred by client, its subsidiaries, affiliates or successors arising out of or related to the performance of the services hereunder by Cardinal, regardless of whether such claim is based upon any of the above stated reasons or otherwise. Results relate only to the samples identified above. This report shall not be reproduced except in full with written approval of Cardinal Laboratories.

Celey D. Keine



Notes and Definitions

QM-07 The spike recovery was outside acceptance limits for the MS and/or MSD. The batch was accepted based on acceptable LCS

recovery.

ND Analyte NOT DETECTED at or above the reporting limit

RPD Relative Percent Difference

** Samples not received at proper temperature of 6°C or below.

*** Insufficient time to reach temperature.

- Chloride by SM4500Cl-B does not require samples be received at or below 6°C

Samples reported on an as received basis (wet) unless otherwise noted on report

Cardinal Laboratories *=Accredited Analyte

PLEASE NOTE: Liability and Damages. Cardinal's liability and client's exclusive remedy for any claim arising, whether based in contract or tort, shall be limited to the amount paid by client for analyses. All claims, including those for negligence and any other cause whistoever shall be deemed waived unless made in writing and received by Cardinal within thirty (30) days after completion of the applicable service. In no event shall Cardinal be liable for incidental or consequential damages, including, without limitation, business interruptions, loss of use, or loss of profits incurred by client, its subsidiaries, affiliates or successors arising out of or related to the performance of the services hereunder by Cardinal, regardless of whether such claim is based upon any of the above stated reasons or otherwise. Results relate only to the samples identified above. This report shall not be reproduced except in full with written approval of Cardinal Laboratories.

Celeg D. Freene



CHAIN-OF-CUSTODY AND ANALYSIS REQUEST

Project Manager: Affice Cole Address: 3 122 Northand Parks Hury Company: City: Carlstad State: MZip: 88220 Attn: Phone #: 720 384 7365Fax #: Project Mame: FVGSAM 2437-001 State: Zip: Project Location: 3 2 8 1668, 103.50599 Phone #: FOR LAB USE ONLY Lab I.D. Sample I.D. MARTIX PRESERY SAMPLING MATRIX PRESERY SAMPLING	
City: Carbbad State: MZip: 78720 Attn: Phone #: 720 384 7365 Fax #: Project #: 0 3 = 705 706 7 Project Owner: March City: Project Name: EVGSAU 2437-001 State: Zip: Project Location: 3 2 . 51668 , 103 . 50599 Phone #: Sampler Name: Porni Hance Fax #: FOR LAB USE ONLY Lab I.D. Sample I.D. MATRIX PRESERV. SAMPLING	
Project #: 03 = 70	
Project #: 0 3 = 70 S 70 Ca 7 Project Owner: Manageh City: Project Name: E V GSAU 2437-00 State: Zip: Project Location: 3 2 8 6 8 8 40 3 . S 0 59 9 Phone #: Sampler Name: For LAB USE ONLY Lab I.D. Sample I.D. Sample I.D. Sample I.D. Sample I.D. Sample I.D. DATE TIME	
Project Location: 3 2 . 81 668 , 103 . 50 599 Phone #: FOR LAB USE ONLY Lab I.D. Sample I.D. State: Zip: Phone #: Fax #: MATRIX PRESERV. SAMPLING MATRIX PRESERV. SAMPLING MATRIX PRESERV. SAMPLING DATE TIME	
Phone #: Sampler Name: FOR LAB USE ONLY Lab I.D. Sample I.D. Sample I.D. Sample I.D. Sample I.D. Sample I.D. DATE TIME	
Lab I.D. Sample I.D. Sample I.D. WATRIX PRESERV. SAMPLING COUNTY OF COUNT	
Lab I.D. Sample I.D. Sample I.D. WASTEWATER SOIL OIL CE COOL ACID/BASE OIL ACID/BASE DATE TIME TABLE MATRIX PRESERV. SAMPLING BY ACID/BASE DATE TIME ACID/BASE TIME ACID/BASE ACID/	
Tab I.D. Sample I.D. (G)RAB OR (C)OMP # CONTAINERS SOIL OIL SLUDGE OTHER: OIL OIL OIL OTHER: OTH	
ASOUL SUNDER I.D. (G)RAB OR ACID/BASE: OIL OIL OIL OIL OIL OIL OIL OI	
# CONTAININ WASTEWAT SOIL OIL SLUDGE OTHER: OTHER: OTHER: ACID/BASE: OTHER: ACID/BASE: OTHER: ACID/BASE: OTHER: ACID/BASE: OTHER: ACID/BASE	
V 1/18/74 1/20 V V V	
X 1/18/24/155 X X X	
	$\perp \perp$
	\perp
	+
	+
	+
	+1
	+
SE NOTE: Liability and Damages. Cardinal's liability and client's exclusive remedy for any claim arising whether based in contract or fort, shall be limited to the	
ASE NOTE: Liability and Damages. Cardinal's liability and client's exclusive remedy for any claim arising whether based in contract or tort, shall be limited to the amount paid by the client for the ce. In no event shall Cardinal be liable for incidental or consequental damages, including without limitation, successor, existing out of or related to the performance of services hereunder by Cardinal, regardless of whether study clients in contract or tort, shall be limited to the amount paid by the client for the certain study of the client for the certain study of the contract or tort, shall be limited to the amount paid by the client for the certain study of the client for the certain study of the contract or tort, shall be limited to the amount paid by the client for the certain study of the client for the certain study of the client for the certain study of the client for the certain study of the client for the certain study of the client for the certain study of the client for the certain study of the client for the certain study of the client for the certain study of the certain study of the client for the certain study of the certain study of the certain study of the certain study of the certain study of the certain study of the certain study of the certain study o	-



APPENDIX F
NMSLO Reclamation Plan

Reclamation Plan

The release occurred in a pasture area and as such, reclamation requirements set forth in 19.15.29.13.D (1) NMAC for the top 4 feet of areas that will be reclaimed following remediation were applied.

The following Reclamation Plan addresses reclamation of the off-pad excavation area and has been developed through review and application of the *Revegetation Guidelines Handbook for Southeastern New Mexico* – Version 1-1, authored by NMSLO and dated 2018, and 19.2.100.67 NMAC – *Surface Reclamation on State Oil and Gas Leases*:

- The excavation will be backfilled with locally sourced caliche and topsoil to match surrounding grade. A minimum of 1-foot of topsoil will be placed on top of the caliche to support vegetative growth within the disturbed area;
- Soil in the vicinity of the release in the pasture will be assessed for the proper application of *Table 3 Revegetation Plans*, *Codes*, *and Soil Types for Southeastern New Mexico*;
- The backfilled areas will be seeded utilizing a weed-free seed mix designed listed in the table below:

Common Name and Preferred Variety	Scientific Name	PLS Per Acre		
Annual Quick-cover Grass				
Oats	Avena sativa	1.00		
Cool Season Grass				
Western Wheatgrass	Agropyron smithii	2.50		
Warm-Season Grass				
Black or Blue Grama	Boutela gracilis var. Alma	1.50		
Little Bluestem	Schizachyrium scoparium	0.50		
Sand Dropseed	Sporobolus cryptandrus	0.50		
Sand Bluestem	Andropogon hallii	1.00		
Indiangrass	Sorghastrum nutans	0.50		
Sideoats Grama	Bouteloua curtipendula var. Vaughn	2.00		
Wildflowers/ Forbs				
White prairie clover	Dalea candida	0.10		
Scarlet globemallow	Sphaeralcea coccinea	0.10		
Chia Sage	Salvia columbariae	0.10		
Annual sunflower	Helianthus annuus	0.10		
Annual buckwheat	Eriogonum annuum	0.10		

- The seed mixture will be distributed with one or more of the following methods: push broadcaster seed spreader, tractor operated broadcast seed spreader, and/or drill seeding based on Site conditions and contractor availability;
- Application of the seed mixture will be at a coverage of 10 pounds of seeds per acre of reclaimed pasture with distribution by a drilling method or 20 pounds of seeds per acre of reclaimed pasture with distribution by a broadcast method;

- Erosion control management is not anticipated since the proposed excavation area is relatively flat; however, in the event erosion control management is necessary to support vegetation growth and minimize erosion until the root structures take hold, the application of the following best management practices (BMPs) could potentially include:
 - Prompt revegetation with mulching and contouring the ground surface to limit surface water flow:
 - The placement of waddles in areas with a propensity for high run off rates;
 - Straw cover if high winds are anticipated to support moisture retention and limit wind from blowing seeds away before they have had time to germinate; and/or
 - Other erosional control best management practices (BMP) as necessary to support timely and healthy regrowth of vegetation in disturbed areas;
- Seeding is anticipated to be completed in the when temperatures and precipitation are most conducive for vegetation growth. In general, seeding should occur approximately one month after the last frost in the Spring up until approximately one month prior to the first fall frost. NMSLO has recognized the optimal time to seed is between July and early September, which will be the preferred timeframe for this Site;
- Annual inspections (at a minimum) will take place at the location until revegetation is
 consistent with local natural vegetation density. The Site will be inspected the
 following growing season to assess the success of regrowth. If necessary, an
 additional application of the NMSLO-approved pure live seed mixture will be applied as
 well as any needed BMPs will be installed to support growth and limit erosion; and
- Upon completion of revegetation, a copy of the C-103 submitted to NMOCD will also be submitted to NMSLO for final inspection and release.



APPENDIX G

NMOCD Notifications

From: Aimee Cole
To: Aimee Cole

Subject: FW: [EXTERNAL] Maverick Permian, LLC - Extension Request - EVGSAU 2437-001 (Incident ID

NAPP2303273838)

Date: Wednesday, December 20, 2023 1:52:45 PM

Attachments: image001.png

image002.png image003.png image004.png Outlook-00cayy0x.png



Aimee Cole

Senior Managing Scientist 720-384-7365

Ensolum, LLC

From: Velez, Nelson, EMNRD < Nelson. Velez@emnrd.nm.gov>

Sent: Wednesday, December 20, 2023 1:39 PM

To: Aimee Cole <acole@ensolum.com>

Cc: Bratcher, Michael, EMNRD <mike.bratcher@emnrd.nm.gov>

Subject: Re: [EXTERNAL] Maverick Permian, LLC - Extension Request - EVGSAU 2437-001 (Incident ID

NAPP2303273838)

[**EXTERNAL EMAIL**]

Good afternoon Aimee,

Your 60-day time extension is approved. Remediation Due date has been updated to March 4, 2024.

Please keep a copy of this communication for inclusion within the appropriate report submittal.

Regards,

Nelson Velez • Environmental Specialist - Adv

Environmental Bureau | EMNRD - Oil Conservation Division

1000 Rio Brazos Road | Aztec, NM 87410

(505) 469-6146 | nelson.velez@emnrd.nm.gov

http://www.emnrd.state.nm.us/OCD/



From: Wells, Shelly, EMNRD < Shelly. Wells@emnrd.nm.gov>

Sent: Wednesday, December 20, 2023 1:07 PM

To: Velez, Nelson, EMNRD < Nelson.Velez@emnrd.nm.gov > **Cc:** Bratcher, Michael, EMNRD < mike.bratcher@emnrd.nm.gov >

Subject: FW: [EXTERNAL] Maverick Permian, LLC - Extension Reguest - EVGSAU 2437-001 (Incident

ID NAPP2303273838)

From: Aimee Cole <acole@ensolum.com>

Sent: Wednesday, December 20, 2023 12:42 PM

To: Enviro, OCD, EMNRD < OCD. Enviro@emnrd.nm.gov>

Subject: [EXTERNAL] Maverick Permian, LLC - Extension Request - EVGSAU 2437-001 (Incident ID

NAPP2303273838)

CAUTION: This email originated outside of our organization. Exercise caution prior to clicking on links or opening attachments.

To Whom It May Concern,

Extension Reguest - EVGSAU 2437-001 (NAPP2303273838)

Maverick Permian, LLC (Maverick) is requesting an extension of the current January 2, 2024, deadline for submitting a report required in 9.15.29.12.B.(1) NMAC, detailing remedial actions at the EVGSAU 2437-001 (Incident ID NAPP2303273838). A Remediation Work Plan for this release was approved by the NMOCD on October 2, 2023, and remediation activities were scheduled. Prior to completing the remediation activities, a second release occurred at the site (Incident ID nAPP2334650001) which affected the existing open excavation. Initial response efforts have been completed for the second release and Maverick intends to complete remediation for both releases simultaneously. In order to complete additional excavation and remediation activities, review the soil sample laboratory analytical results, and prepare a closure report for both releases at the site, Maverick requests a 60-day extension until March 2, 2024.

Thank you,

Aimee Cole

Senior Managing Scientist



720-384-7365 Ensolum, LLC From: Enviro, OCD, EMNRD
To: Kalei Jennings

Cc: Bratcher, Michael, EMNRD; Nobui, Jennifer, EMNRD

Subject: RE: [EXTERNAL] Maverick Permian - Sampling Notification (Week of 5/15/2023)

Date: Friday, May 12, 2023 3:08:14 PM

Attachments: <u>image005.jpg</u> <u>image006.png</u>

image007.png image008.png image009.png

[**EXTERNAL EMAIL**]

Kalei,

Thank you for the notification. Please include a copy of this and all notifications in the remedial and/or closure reports to ensure the notifications are documented in the project file.

JH

Jocelyn Harimon • Environmental Specialist

Environmental Bureau
EMNRD - Oil Conservation Division
1220 South St. Francis Drive | Santa Fe, NM 87505
(505)469-2821 | Jocelyn.Harimon@emnrd.nm.gov

http://www.emnrd.nm.gov



From: Kalei Jennings <kjennings@ensolum.com>

Sent: Friday, May 12, 2023 2:47 PM

To: Enviro, OCD, EMNRD < OCD. Enviro@emnrd.nm.gov>

Subject: [EXTERNAL] Maverick Permian - Sampling Notification (Week of 5/15/2023)

CAUTION: This email originated outside of our organization. Exercise caution prior to clicking on links or opening attachments.

All,

Maverick Permian, LLC (Maverick) plans to complete sampling activities at the following site the week of May 15, 2023.

EVGSAU 2418-001 / NAPP2231954757

• Sampling Date: 5/17/2023 & 5/18/2023

EVGSAU 2963-001/ NAPP2235371799

• Sampling Date: 5/17/2023 & 5/18/2023

- MCA 400 / NAPP2305455050
 - Sampling Date: 5/17/2023
- EVGSAU 2437-001/ NAPP2303273838
 - Sampling Date: 5/17/2023 & 5/18/2023

Thank you,



Kalei Jennings Senior Scientist 817-683-2503 Ensolum, LLC

From: Enviro, OCD, EMNRD
To: Kalei Jennings

Cc: Bratcher, Michael, EMNRD; Velez, Nelson, EMNRD

Subject: RE: [EXTERNAL] Maverick Permian - Sampling Notification (Week of 5/29/2023)

Date: Friday, May 26, 2023 10:31:14 AM

Attachments: <u>image005.jpg</u>

image006.png image007.png image008.png image009.png

[**EXTERNAL EMAIL**]

Kalei,

Thank you for the notification. Please include a copy of this and all notifications in the remedial and/or closure reports to ensure the notifications are documented in the project file.

JH

Jocelyn Harimon • Environmental Specialist

Environmental Bureau
EMNRD - Oil Conservation Division
1220 South St. Francis Drive | Santa Fe, NM 87505
(505)469-2821 | Jocelyn.Harimon@emnrd.nm.gov

http://www.emnrd.nm.gov



From: Kalei Jennings <kjennings@ensolum.com>

Sent: Thursday, May 25, 2023 3:53 PM

To: Enviro, OCD, EMNRD < OCD. Enviro@emnrd.nm.gov>

Subject: [EXTERNAL] Maverick Permian - Sampling Notification (Week of 5/29/2023)

CAUTION: This email originated outside of our organization. Exercise caution prior to clicking on links or opening attachments.

All,

Maverick Permian, LLC (Maverick) plans to complete sampling activities at the following site the week of May 29, 2023.

- EVGSAU 2963-001/ NAPP2235371799
 - Sampling Date: 6/1/2023 & 6/2/2023
- EVGSAU 2437-001/ NAPP2303273838
 - Sampling Date: 5/30/2023 & 5/31/2023

- MCA 351/ NAPP2302034681
 - Sampling Date: 6/1/2023 & 6/2/2023

Thank you,



Kalei Jennings Senior Scientist 817-683-2503 Ensolum, LLC

From: Buchanan, Michael, EMNRD

To: Kalei Jennings; Enviro, OCD, EMNRD; Velez, Nelson, EMNRD

Cc: Aimee Cole

Subject: RE: [EXTERNAL] Maverick- Sampling Notification (Week of 7/3/2023)

Date: Monday, July 3, 2023 1:01:25 PM

Attachments: <u>image005.jpg</u>

image006.png image007.png image008.png image009.png

[**EXTERNAL EMAIL**]

Good afternoon,

Thank you for the notification. Please include a copy of this and all notifications in the C-141, remedial and/or closure reports to ensure the notifications are documented in the project file.

Regards,

Mike Buchanan • Environmental Specialist

Environmental Bureau
EMNRD - Oil Conservation Division
8801 Horizon Blvd. NE | Albuquerque, NM 87113

| michael.buchanan@emnrd.nm.gov http://www.emnrd.nm.gov/ocd



From: Kalei Jennings <kjennings@ensolum.com>

Sent: Monday, July 3, 2023 1:14 PM

To: Enviro, OCD, EMNRD < OCD. Enviro@emnrd.nm.gov>

Cc: Aimee Cole <acole@ensolum.com>

Subject: [EXTERNAL] Maverick- Sampling Notification (Week of 7/3/2023)

CAUTION: This email originated outside of our organization. Exercise caution prior to clicking on links or opening attachments.

All,

Maverick Permian, LLC plans to complete sampling activities at the following site the week of July 3, 2023.

- MCA 204 / NAPP2311751602
 - Sampling Date: 7/6/2023 & 7/7/2023

MCA #1 South Transfer Line / NAPP2314650185

• Sampling Date: 7/6/2023

• EVGSAU 2437-001 / NAPP2303273838

• Sampling Date: 7/6/2023

Thank you,



Kalei Jennings Senior Scientist 817-683-2503 Ensolum, LLC



APPENDIX H

REMEDIATION WORK PLAN (July 2023)



July 11, 2023

New Mexico Oil Conservation Division

New Mexico Energy, Minerals, and Natural Resources Department 1220 South St. Francis Drive Santa Fe, New Mexico 87505

Re: Remediation Work Plan

EVGSAU 2437-001

Incident Number NAPP2303273838

Lea County, New Mexico

To Whom It May Concern:

Ensolum, LLC (Ensolum) on behalf of Maverick Permian, LLC (Maverick), has prepared the following *Remediation Work Plan* (*Work Plan*) to document the site assessment and excavation activities completed to date and propose a work plan to address the historical impacted soil identified at the EVGSAU 2437-001 flow line release (Site). The following *Work Plan* proposes additional excavation of impacted soil and installation of a 20-mil impermeable liner in the floor of the excavation.

SITE DESCRIPTION AND RELEASE SUMMARY

The Site is located in Unit P, Section 24, Township 17 South, Range 34 East, in Lea County, New Mexico (32.816832° N, -103.506018° W) and is associated with oil and gas exploration and production operations on New Mexico State Land.

On January 10, 2023, corrosion of a flow line resulted in the release of approximately 2.67 barrels (bbls) of crude oil and 6.23 bbls of produced water into the surrounding pasture. No fluids were recovered. The release occurred on the surface of a historical/reclaimed Phillips Petroleum well pad (API 30-025-27337). Maverick reported the release to the New Mexico Oil Conservation Division (NMOCD) on a Release Notification Form C-141 (Form C-141) on January 19, 2023. The release was assigned Incident Number NAPP2303273838.

The NMSLO was notified of excavation and remediation activities required in the pasture on a Right of Entry Request for Remediation form, submitted to the NMSLO on March 17, 2023. The request included a copy of the Form C-141, a topographic location map, and a satellite image of the location. The Right of Entry (ROE) Permit (RE-6494) was fully executed by the NMSLO and received by Maverick on April 11, 2023. No additional cultural resource surveys were completed in connection with this release. A copy of the ROE Request for Remediation form and fully executed ROE Permit, are included in Appendix A.

SITE CHARATERIZATION AND CLOSURE CRITERIA

The Site was characterized to assess applicability of Table 1, Closure Criteria for Soils Impacted by a Release, of Title 19, Chapter 15, Part 29 (19.15.29) of the New Mexico Administrative Code (NMAC).

Ensolum, LLC | Environmental, Engineering & Hydrogeologic Consultants 3122 National Parks Highway | Carlsbad, New Mexico 88220 | ensolum.com

Results from the characterization desktop review are presented on page 3 of the Form C-141, Site Assessment/Characterization. Potential site receptors are identified on Figure 1.

Depth to groundwater at the Site is estimated to be between 51 and 100 feet below ground surface (bgs) based on the nearest groundwater well data. The closest permitted groundwater well with depth to groundwater data is United States Geologic Survey (USGS) Well 324854103301101, located approximately 925 feet southeast of the Site. The groundwater well has a reported depth to groundwater of 76.7 feet bgs and a total depth of 226 feet bgs. All wells used for depth to groundwater determination are depicted on Figure 1 and the referenced well records are included in Appendix B.

The closest continuously flowing or significant watercourse to the Site is a dry playa, located approximately 825 feet east of the Site. The Site is greater than 200 feet from a lakebed, sinkhole, or playa lake and greater than 300 feet from an occupied residence, school, hospital, institution, church, or wetland. The Site is greater than 1,000 feet to a spring and is not within a 100-year floodplain or overlying a subsurface mine. The Site is not underlain by unstable geology (low potential karst designation area). The Site is less than 1,000 feet to a water well. Site receptors are identified on Figure 1.

Based on the results of the Site Characterization, the following NMOCD Table 1 Closure Criteria (Closure Criteria) apply:

- Benzene: 10 milligrams per kilogram (mg/kg)
- Benzene, toluene, ethylbenzene, and total xylenes (BTEX): 50 mg/kg
- Total petroleum hydrocarbons (TPH): 100 mg/kg
- Chloride: 600 mg/kg

SITE ASSESSMENT ACTIVITIES

On January 11, 2023, Ensolum personnel completed a Site visit to evaluate the release extent based on information provided on the Form C-141 and visual observations. Assessment soil samples SS01 through SS09 were collected within and around the release from a depth of approximately 0.5 feet bgs, to assess the extent of the release. The soil samples were field screened for volatile organic compounds (VOCs) utilizing a calibrated photoionization detector (PID) and chloride using Hach® chloride QuanTab® test strips. The release extent and assessment soil sample locations were mapped utilizing a handheld Global Positioning System (GPS) unit and are depicted on Figure 2. Photographic documentation was completed during the Site visit and a photographic log is included in Appendix C.

The soil samples were placed directly into pre-cleaned glass jars, labeled with the location, date, time, sampler name, method of analysis, and immediately placed on ice. The soil samples were transported at or below 4 degrees Celsius (°C) under strict chain-of-custody procedures to Cardinal Laboratories (Cardinal) in Carlsbad, New Mexico, for analysis of the following contaminants of concern (COC): BTEX following United States Environmental Protection Agency (EPA) Method 8021B; TPH-gasoline range organics (GRO), TPH-diesel range organics (DRO), and TPH-oil range organics (ORO) following EPA Method 8015M/D; and chloride following EPA Method 300.0.

Laboratory analytical results for assessment soil samples SS01 through SS05, collected within the release extent, indicated that BTEX, TPH, and chloride concentrations exceeded the Site Closure Criteria. Laboratory analytical results for assessment samples SS06 through SS09, collected around the release extent, indicated all COC concentrations were compliant with the most stringent Table I Closure Criteria, and successfully defined the lateral extent of the release. The laboratory analytical results are summarized on the attached Table 1.



Based on visible staining in the release area, elevated field screening results, and laboratory analytical results for assessment soil samples SS01 through SS05, delineation and excavation activities were warranted.

EXCAVATION AND DELINEATION ACTIVITIES

Between January 18, 2023, and May 8, 2023, Ensolum personnel were at the Site to oversee excavation activities based on visible staining in the release area and laboratory analytical results for the assessment soil samples SS01 through SS05. Excavation activities were performed using a backhoe and transport vehicles. To direct excavation activities, soil was field screened for VOCs and chloride using a PID and chloride Hach® chloride QuanTab® test strips, respectively. Field screening results were declining with excavation depth, as expected, until a depth of approximately 3 feet bgs. At a 3 feet bgs, field screening results increased and there were visible indications of a historical pit on the reclaimed Phillips Petroleum well pad (API 30-025-27337). Upon encountering the historical pit, vertical excavation was halted. The excavation proceeded laterally within the release extent until field screening results indicated that excavation sidewalls were compliant with the Site Closure Criteria.

Following lateral excavation of the impacted soil, 5-point composite soil samples were collected every 200 square feet from the sidewalls of the excavation. The 5-point composite samples were collected by placing five equivalent aliquots of soil into a 1-gallon, resealable plastic bag and homogenizing the samples by thoroughly mixing. Composite soil samples SW01 through SW04 were collected from the sidewalls of the excavation at depths ranging from the ground surface to 3 feet bgs. The excavation extent and soil sample locations were mapped utilizing a handheld GPS and are presented on Figure 2. Photographic documentation was completed during the excavation activities. A photographic log is included in Appendix C. The soil samples were collected, handled, and analyzed as described above.

The excavation measured approximately 5,000 square feet in areal extent. A total of approximately 600 cubic yards of impacted soil was excavated, transported, and properly disposed at R360 Environmental Solutions in Hobbs, New Mexico.

On June 16, 2023, Ensolum personnel returned to the Site to complete vertical delieation of the historical pit encountered in the floor of the open excavation. Potholes PH01 and PH02 were advanced via track mounted backhoe within the 3-foot deep excavation to depths of 11 feet and 7 feet bgs, respectively. Soil from the potholes was field screened at depths ranging from 4 feet to 11 feet bgs using a PID and chloride Hach® chloride QuanTab® test strips. Field screening results indicated elevated TPH and/or chloride concentrations in pothole PH01 at depths ranging from 4 feet to 10 feet bgs and in pothole PH02 at depths ranging from 4 feet to 6 feet bgs. Two delineation samples were submitted for laboratory analysis from each pothole (PH01A/PH01G and PH02A/PH02D) from depths ranging from 4 feet to 10 feet bgs. Field screening results and observations from the potholes were documented on lithologic/soil sampling logs, which are included in Appendix C. The pothole locations are presented on Figure 2.

Laboratory analytical results for excavation sidewall samples SW01 through SW04 indicated all COC concentrations were compliant with the Site Closure Criteria. Laboratory analytical results for pothole delineation samples PH01A and PH02A, collected at a depth of 4 feet bgs, indicated that TPH and/or chloride concentrations exceeded the Site Closure Criteria within the historical pit. Laboratory analytical results for pothole delineation samples PH01G and PH02D, collected at depths of 10 feet and 7 feet bgs, respectively, indicated all COC concentrations were compliant with the Site Closure Criteria and provided vertical delineation of impacted soil within the historical pit. The laboratory analytical results are summarized on the attached Table 1 and the complete laboratory analytical reports are included in Appendix D.



PROPOSED REMEDIATION WORK PLAN

Maverick excavated approximately 600 cubic yards of impacted soil associated with the January 10, 2023, flow line release. However, historical impacts associated with a buried historical pit on the reclaimed Phillips Petroleum well pad were encountered in the floor of the excavation. Analytical results from the delineation soil sampling indicated soil containing elevated TPH and/or chloride concentrations is present across the 5,000 square foot excavation area and extends from a depth of 3 feet bgs to a maximum depth of 10 feet bgs. The impacted soil below 3 feet bgs is associated with a historical pit containing large pieces of concrete and has a discernable visible difference between the recent release and historical impacts (photos 3 and 4). Maverick is not responsible for remediation of historical impacts on another Operators well pad; however, in order to be protective of the environment, Maverick proposes excavation of the top four feet of soil within the release footprint and installation of a liner in the floor of the open excavation to mitigate further impacts to the subsurface.

Maverick requests approval to complete the following remediation activities:

- Removal of an additional 1-foot of impacted soil from the floor of the excavation, resulting in a final excavation depth of 4 feet bgs.
- An additional estimated 185 cubic yards of impacted soil will be excavated and disposed of at a licensed disposal facility.
- Upon completion of excavation activities, a 20-mil impermeable liner will be installed over the historical pit to mitigate further impacts to the subsurface. The liner will be installed at 4 feet bgs within the open excavation.
- The excavation will be backfilled and recontoured to match pre-existing conditions. The disturbed pasture will be re-seeded with an approved seed mixture. A Reclamation Plan for the disturbed pasture area is included in Appendix F for NMSLO review.

Maverick will complete the excavation and liner installation activities within 90 days of the date of approval of this *Work Plan* by the NMOCD Notifications are included in Appendix G and the Form C-141 is included in Appendix H.

If you have any questions or comments, please contact please contact Ms. Kalei Jennings at (817) 683-2503 or kjennings@ensolum.com.

Sincerely, **Ensolum**, **LLC**

Kalei Jennings Senior Scientist

Kalui Jennings

Aimee Cole Senior Managing Scientist

cc: Bryce Wagoner, Maverick Permian, LLC

New Mexico State Land Office

Appendices:

Figure 1 Site Receptor Map

Figure 2 Excavation and Delineation Soil Sample Locations

Table 1 Soil Sample Analytical Results

Appendix A ROE Request for Remediation Form and ROE Permit

Appendix B Referenced Well Records

Appendix C Photographic Log

Appendix D Lithologic Soil Sampling Logs

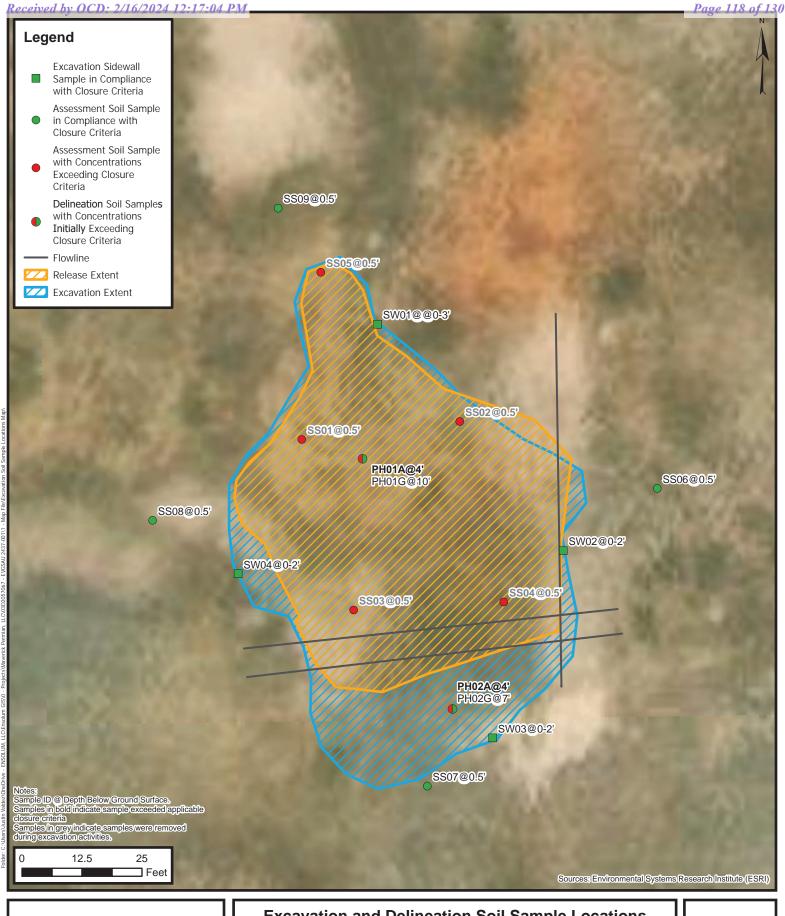
Appendix E Laboratory Analytical Reports & Chain-of-Custody Documentation

Appendix F NMSLO Reclamation Plan Appendix G NMOCD Notifications

Appendix H Final C-141



FIGURES





Excavation and Delineation Soil Sample Locations

Maverick Permian, LLC EVGSAU 2437-001 Incident Number: NAPP2303273838 Unit P, Sec 24, T17S, R34E Lea County, New Mexico

FIGURE 2



TABLES

Received by OCD: 2/16/2024 12:17:04 PM



TABLE 1 SOIL SAMPLE ANALYTICAL RESULTS EVGSAU 2437-001 Maverick Permian, LLC Lea County, New Mexico

	Lea County, New Mexico								
Sample Designation	Date	Depth (feet bgs)	Benzene (mg/kg)	Total BTEX (mg/kg)	TPH GRO (mg/kg)	TPH DRO (mg/kg)	TPH ORO (mg/kg)	Total TPH (mg/kg)	Chloride (mg/kg)
NMOCD Table I	Closure Criteria	(NMAC 19.15.29)	10	50	NE	NE	NE	100	600
				Assessment	Soil Samples				
SS01	01/11/2023	0.5	12.7	297	4,660	32,100	4,570	41,330	10,200
SS02	01/11/2023	0.5	9.37	289	3,960	31,900	4,320	40,180	8,290
SS03	01/11/2023	0.5	38.4	451	3,390	12,000	1,730	17,120	13,400
SS04	01/11/2023	0.5	9.62	260	2,190	17,600	2,350	22,140	13,600
SS05	01/11/2023	0.5	0.152	0.825	7,210	<49.9	<49.9	7,210	49.1
SS06	01/11/2023	0.5	<0.0495	0.528	<50.0	50.1	<50.0	50.1	64.1
SS07	01/11/2023	0.5	<0.0497	<0.0994	<50.0	<50.0	<50.0	<50.0	347
SS08	01/11/2023	0.5	<0.00200	<0.00399	<50.0	<50.0	<50.0	<50.0	234
SS09	06/01/2023	0.5	< 0.050	<0.300	<10.0	<10.0	<10.0	<10.0	48.0
				Excavation	Soil Samples				
SW01	06/05/2023	0-3	<0.050	0.300	<10.0	<10.0	<10.0	<10.0	80.0
SW02	06/05/2023	0-2	<0.050	0.300	<10.0	<10.0	<10.0	<10.0	64.0
SW03	06/05/2023	0-2	< 0.050	0.300	<10.0	<10.0	<10.0	<10.0	80.0
SW04	06/14/2023	0-2	< 0.050	<0.300	<10.0	<10.0	<10.0	<10.0	48.0
				Delineation	Soil Samples				
PH01A	06/16/2023	4	<0.100	40.2	1,320	10,900	1,770	13,990	17,200
PH01G	06/16/2023	10	<0.050	<0.300	<10.0	<10.0	12.8	12.8	160
PH02A	06/16/2023	4	<0.050	3.87	44.3	399	57.2	501	1,230
PH02D	06/16/2023	7	<0.050	<0.300	<10.0	<10.0	<10.0	<10.0	400

Notes:

bgs: below ground surface mg/kg: milligrams per kilogram

NMOCD: New Mexico Oil Conservation Division BTEX: Benzene, Toluene, Ethylbenzene, and Xylenes TPH: Total Petroleum Hydrocarbon

GRO: Gasoline Range Organics

DRO: Diesel Range Organics

ORO: Oil Range Organics

Grey text represents samples that have been excavated

Concentrations in **bold** exceed the NMOCD Table I Closure Criteria or reclamation standard where applicable.

				Pooled F	luids on the S	urface				
	Length (ft.)	Width (ft.)	Depth (in)	# of Boundaries *edges of pool where depth is 0 . don't count shared boundaries	Oil-Water Ratio (%)	Pooled Area (ft²)	Estimated Average Depth (ft.)	Pooled Volume (bbl.)	Volume of Oil in Subsurface (bbl.)	Volume of Water in Subsurface (bbl.)
Rectangle A						0.0	#DIV/0!	#DIV/0!	#DIV/0!	#DIV/0!
Rectangle B						0.0	#DIV/0!	#DIV/0!	#DIV/0!	#DIV/0!
Rectangle C						0.000	#DIV/0!	#DIV/0!	#DIV/0!	#DIV/0!
Rectangle D						0.000	#DIV/0!	#DIV/0!	#DIV/0!	#DIV/0!
Rectangle E						0.000	#DIV/0!	#DIV/0!	#DIV/0!	#DIV/0!
	Total Volume (bbls): 0.00 0.00						0.00			

				Sul	osurface Fluids	6				
	Length (ft.)	Width (ft.)	Depth (in.)	Saturation (%) *10% in consolidated sediments after rain to 50% in sand with no precipitation	Oil-Water Ratio (%)	Area (ft²)	Volume (bbl.)	Estimated Volume in Subsurface (bbl.)	Volume of Oil in Subsurface (bbl.)	Volume of Water in Subsurface (bbl.)
Rectangle A	50.0	50.0	0.8	0.3	0.30	2500.0	29.7	8.9	2.67	6.2
Rectangle B						0.0	0.0	0.0	0.00	0.0
Rectangle C						0.0	0.0	0.0	0.00	0.0
Rectangle D						0.0	0.0	0.0	0.00	0.0
Rectangle E						0.0	0.0	0.0	0.00	0.0
Rectangle F						0.0	0.0	0.0	0.00	0.0
Rectangle G						0.0	0.0	0.0	0.00	0.0
Rectangle H						0.0	0.0	0.0	0.00	0.0
Rectangle I						0.0	0.0	0.0	0.00	0.0
Rectangle J						0.0	0.0	0.0	0.00	0.0
	Total Volume (bbls						ume (bbls):	8.90	2.67	6.23

TOTAL RELEASE VOLUME (bbls): 8.9

<u>District I</u> 1625 N. French Dr., Hobbs, NM 88240 Phone:(575) 393-6161 Fax:(575) 393-0720

District II 811 S. First St., Artesia, NM 88210 Phone:(575) 748-1283 Fax:(575) 748-9720

District III 1000 Rio Brazos Rd., Aztec, NM 87410 Phone:(505) 334-6178 Fax:(505) 334-6170

1220 S. St Francis Dr., Santa Fe, NM 87505 Phone:(505) 476-3470 Fax:(505) 476-3462

State of New Mexico Energy, Minerals and Natural Resources Oil Conservation Division 1220 S. St Francis Dr. **Santa Fe, NM 87505**

QUESTIONS

Action 315196

QUESTIONS

Operator:	OGRID:
Maverick Permian LLC	331199
1000 Main Street, Suite 2900	Action Number:
Houston, TX 77002	315196
	Action Type:
	[C-141] Reclamation Report C-141 (C-141-v-Reclamation)

QUESTIONS

Prerequisites				
Incident ID (n#)	nAPP2303273838			
Incident Name	NAPP2303273838 EVGSAU 2437-001 @ 0			
Incident Type	Other			
Incident Status	Reclamation Report Received			

ocation of Release Source				
Please answer all the questions in this group.				
Site Name	EVGSAU 2437-001			
Date Release Discovered	01/10/2023			
Surface Owner	State			

ncident Details				
Please answer all the questions in this group.				
Incident Type	Other			
Did this release result in a fire or is the result of a fire	No			
Did this release result in any injuries	No			
Has this release reached or does it have a reasonable probability of reaching a watercourse	No			
Has this release endangered or does it have a reasonable probability of endangering public health	No			
Has this release substantially damaged or will it substantially damage property or the environment	No			
Is this release of a volume that is or may with reasonable probability be detrimental to fresh water	No			

Nature and Volume of Release				
Material(s) released, please answer all that apply below. Any calculations or specific justifications t	or the volumes provided should be attached to the follow-up C-141 submission.			
Crude Oil Released (bbls) Details	Cause: Corrosion Flow Line - Production Crude Oil Released: 3 BBL Recovered: 0 BB Lost: 3 BBL.			
Produced Water Released (bbls) Details	Cause: Corrosion Flow Line - Production Produced Water Released: 6 BBL Recovered: 0 BBL Lost: 6 BBL.			
Is the concentration of chloride in the produced water >10,000 mg/l	No			
Condensate Released (bbls) Details	Not answered.			
Natural Gas Vented (Mcf) Details	Not answered.			
Natural Gas Flared (Mcf) Details	Not answered.			
Other Released Details	Not answered.			
Are there additional details for the questions above (i.e. any answer containing Other, Specify, Unknown, and/or Fire, or any negative lost amounts)	Not answered.			

District I
1625 N. French Dr., Hobbs, NM 88240
Phone: (575) 393-6161 Fax: (575) 393-0720 District II

811 S. First St., Artesia, NM 88210 Phone: (575) 748-1283 Fax: (575) 748-9720 District III
1000 Rio Brazos Rd., Aztec, NM 87410

Phone:(505) 334-6178 Fax:(505) 334-6170

<u>District IV</u> 1220 S. St Francis Dr., Santa Fe, NM 87505

State of New Mexico Energy, Minerals and Natural Resources Oil Conservation Division 1220 S. St Francis Dr. **Santa Fe, NM 87505**

QUESTIONS, Page 2

Action 315196

Phone:(505) 476-3470 Fax:(505) 476-3462				
QUEST	IONS (continued)			
Operator: Maverick Permian LLC 1000 Main Street, Suite 2900 Houston, TX 77002	OGRID:			
QUESTIONS				
Nature and Volume of Release (continued)				
Is this a gas only submission (i.e. only significant Mcf values reported)	No, according to supplied volumes this does not appear to be a "gas only" report.			
Was this a major release as defined by Subsection A of 19.15.29.7 NMAC	No			
Reasons why this would be considered a submission for a notification of a major release	Unavailable.			
With the implementation of the 19.15.27 NMAC (05/25/2021), venting and/or flaring of natural gas (i.	e. gas only) are to be submitted on the C-129 form.			
Initial Response The responsible party must undertake the following actions immediately unless they could create a s	safety hazard that would result in injury.			
The source of the release has been stopped	True			
The impacted area has been secured to protect human health and the environment	True			
Released materials have been contained via the use of berms or dikes, absorbent pads, or other containment devices	True			
All free liquids and recoverable materials have been removed and managed appropriately	True			
If all the actions described above have not been undertaken, explain why	Not answered.			
	idation immediately after discovery of a release. If remediation has begun, please prepare and attach a narrative o ted or if the release occurred within a lined containment area (see Subparagraph (a) of Paragraph (5) of valuation in the follow-up C-141 submission.			
to report and/or file certain release notifications and perform corrective actions for rele- the OCD does not relieve the operator of liability should their operations have failed to	knowledge and understand that pursuant to OCD rules and regulations all operators are required ases which may endanger public health or the environment. The acceptance of a C-141 report by adequately investigate and remediate contamination that pose a threat to groundwater, surface t does not relieve the operator of responsibility for compliance with any other federal, state, or			
I hereby agree and sign off to the above statement	Name: Aimee Cole Email: acole@ensolum.com Date: 02/16/2024			

District I
1625 N. French Dr., Hobbs, NM 88240
Phone: (575) 393-6161 Fax: (575) 393-0720

District II 811 S. First St., Artesia, NM 88210 Phone:(575) 748-1283 Fax:(575) 748-9720

District III 1000 Rio Brazos Rd., Aztec, NM 87410 Phone:(505) 334-6178 Fax:(505) 334-6170

1220 S. St Francis Dr., Santa Fe, NM 87505 Phone:(505) 476-3470 Fax:(505) 476-3462

State of New Mexico Energy, Minerals and Natural Resources Oil Conservation Division 1220 S. St Francis Dr. **Santa Fe, NM 87505**

QUESTIONS, Page 3

Action 315196

QUESTIONS (continued)

Operator:	OGRID:
Maverick Permian LLC	331199
1000 Main Street, Suite 2900	Action Number:
Houston, TX 77002	315196
	Action Type:
	[C-141] Reclamation Report C-141 (C-141-v-Reclamation)

QUESTIONS

Site Characterization					
Please answer all the questions in this group (only required when seeking remediation plan approval and beyond). This information must be provided to the appropriate district office no later than 90 days after the release discovery date.					
What is the shallowest depth to groundwater beneath the area affected by the release in feet below ground surface (ft bgs)	Between 51 and 75 (ft.)				
What method was used to determine the depth to ground water	U.S. Geological Survey				
Did this release impact groundwater or surface water	No				
What is the minimum distance, between the closest lateral extents of the release ar	nd the following surface areas:				
A continuously flowing watercourse or any other significant watercourse	Between 500 and 1000 (ft.)				
Any lakebed, sinkhole, or playa lake (measured from the ordinary high-water mark)	Between 500 and 1000 (ft.)				
An occupied permanent residence, school, hospital, institution, or church	Between 1 and 5 (mi.)				
A spring or a private domestic fresh water well used by less than five households for domestic or stock watering purposes	Between 500 and 1000 (ft.)				
Any other fresh water well or spring	Between 500 and 1000 (ft.)				
Incorporated municipal boundaries or a defined municipal fresh water well field	Between 1 and 5 (mi.)				
A wetland	Between 500 and 1000 (ft.)				
A subsurface mine	Between 1 and 5 (mi.)				
An (non-karst) unstable area	Greater than 5 (mi.)				
Categorize the risk of this well / site being in a karst geology	Low				
A 100-year floodplain	Greater than 5 (mi.)				
Did the release impact areas not on an exploration, development, production, or storage site	Yes				

Remediation Plan	
Please answer all the questions that apply or are indicated. This information must be p	provided to the appropriate district office no later than 90 days after the release discovery date.
Requesting a remediation plan approval with this submission	Yes
Attach a comprehensive report demonstrating the lateral and vertical extents of soil co	intamination associated with the release have been determined, pursuant to 19.15.29.11 NMAC and 19.15.29.13 NMAC.
Have the lateral and vertical extents of contamination been fully delineate	ed Yes
Was this release entirely contained within a lined containment area	No
Soil Contamination Sampling: (Provide the highest observable value for ex	ach, in milligrams per kilograms.)
Chloride (EPA 300.0 or SM4500 Cl B)	1800
TPH (GRO+DRO+MRO) (EPA SW-846 Method 8015M)	71.4
GRO+DRO (EPA SW-846 Method 8015M)	60
BTEX (EPA SW-846 Method 8021B or 8260B)	0
Benzene (EPA SW-846 Method 8021B or 8260B) 0
Per Subsection B of 19.15.29.11 NMAC unless the site characterization report includes which includes the anticipated timelines for beginning and completing the remediation	s completed efforts at remediation, the report must include a proposed remediation plan in accordance with 19.15.29.12 NMAC, n.
On what estimated date will the remediation commence	01/12/2024
On what date will (or did) the final sampling or liner inspection occur	01/17/2024
On what date will (or was) the remediation complete(d)	01/22/2024
What is the estimated surface area (in square feet) that will be reclaimed	d 5500
What is the estimated volume (in cubic yards) that will be reclaimed	830
What is the estimated surface area (in square feet) that will be remediate	ed 5500
What is the estimated volume (in cubic yards) that will be remediated	830
These estimated dates and measurements are recognized to be the best guess or calcu	ulation at the time of submission and may (be) change(d) over time as more remediation efforts are completed.
The OCD recognizes that proposed remediation measures may have to be minimally a	djusted in accordance with the physical realities encountered during remediation. If the responsible party has any need to

significantly deviate from the remediation plan proposed, then it should consult with the division to determine if another remediation plan submission is required.

District I

1625 N. French Dr., Hobbs, NM 88240 Phone:(575) 393-6161 Fax:(575) 393-0720

<u>District II</u> 811 S. First St., Artesia, NM 88210 Phone:(575) 748-1283 Fax:(575) 748-9720 **District III**

1000 Rio Brazos Rd., Aztec, NM 87410 Phone:(505) 334-6178 Fax:(505) 334-6170

1220 S. St Francis Dr., Santa Fe, NM 87505 Phone:(505) 476-3470 Fax:(505) 476-3462 State of New Mexico
Energy, Minerals and Natural Resources
Oil Conservation Division
1220 S. St Francis Dr.
Santa Fe, NM 87505

QUESTIONS, Page 4

Action 315196

QUESTIONS (continued)

Operator:	OGRID:
Maverick Permian LLC	331199
1000 Main Street, Suite 2900	Action Number:
Houston, TX 77002	315196
	Action Type:
	[C-141] Reclamation Report C-141 (C-141-v-Reclamation)

QUESTIONS

Remediation Plan (continued)	
Please answer all the questions that apply or are indicated. This information must be provided to the appropriate district office no later than 90 days after the release discovery date.	
This remediation will (or is expected to) utilize the following processes to remediate / reduce contaminants:	
(Select all answers below that apply.)	
(Ex Situ) Excavation and off-site disposal (i.e. dig and haul, hydrovac, etc.)	Yes
Which OCD approved facility will be used for off-site disposal	R360 Artesia LLC LANDFARM [fEEM0112340644]
OR which OCD approved well (API) will be used for off-site disposal	Not answered.
OR is the off-site disposal site, to be used, out-of-state	Not answered.
OR is the off-site disposal site, to be used, an NMED facility	Not answered.
(Ex Situ) Excavation and on-site remediation (i.e. On-Site Land Farms)	No
(In Situ) Soil Vapor Extraction	No
(In Situ) Chemical processing (i.e. Soil Shredding, Potassium Permanganate, etc.)	No
(In Situ) Biological processing (i.e. Microbes / Fertilizer, etc.)	No
(In Situ) Physical processing (i.e. Soil Washing, Gypsum, Disking, etc.)	No
Ground Water Abatement pursuant to 19.15.30 NMAC	No
OTHER (Non-listed remedial process)	No

Per Subsection B of 19.15.29.11 NMAC unless the site characterization report includes completed efforts at remediation, the report must include a proposed remediation plan in accordance with 19.15.29.12 NMAC, which includes the anticipated timelines for beginning and completing the remediation.

I hereby certify that the information given above is true and complete to the best of my knowledge and understand that pursuant to OCD rules and regulations all operators are required to report and/or file certain release notifications and perform corrective actions for releases which may endanger public health or the environment. The acceptance of a C-141 report by the OCD does not relieve the operator of liability should their operations have failed to adequately investigate and remediate contamination that pose a threat to groundwater, surface water, human health or the environment. In addition, OCD acceptance of a C-141 report does not relieve the operator of responsibility for compliance with any other federal, state, or local laws and/or regulations.

I hereby agree and sign off to the above statement

Name: Aimee Cole Email: acole@ensolum.com Date: 02/16/2024

The OCD recognizes that proposed remediation measures may have to be minimally adjusted in accordance with the physical realities encountered during remediation. If the responsible party has any need to significantly deviate from the remediation plan proposed, then it should consult with the division to determine if another remediation plan submission is required.

District I 1625 N. French Dr., Hobbs, NM 88240 Phone: (575) 393-6161 Fax: (575) 393-0720 District II

811 S. First St., Artesia, NM 88210 Phone:(575) 748-1283 Fax:(575) 748-9720

District III 1000 Rio Brazos Rd., Aztec, NM 87410 Phone:(505) 334-6178 Fax:(505) 334-6170

1220 S. St Francis Dr., Santa Fe, NM 87505 Phone:(505) 476-3470 Fax:(505) 476-3462

State of New Mexico Energy, Minerals and Natural Resources Oil Conservation Division 1220 S. St Francis Dr. **Santa Fe, NM 87505**

QUESTIONS, Page 5

Action 315196

QUESTIONS (continued)

Operator:	OGRID:
Maverick Permian LLC	331199
1000 Main Street, Suite 2900	Action Number:
Houston, TX 77002	315196
	Action Type:
	[C-141] Reclamation Report C-141 (C-141-v-Reclamation)

QUESTIONS

Deferral Requests Only Only answer the questions in this group if seeking a deferral upon approval this submission. Each of the following items must be confirmed as part of any request for deferral of remediation. Requesting a deferral of the remediation closure due date with the approval of this No submission

District I

1625 N. French Dr., Hobbs, NM 88240 Phone:(575) 393-6161 Fax:(575) 393-0720

<u>District II</u> 811 S. First St., Artesia, NM 88210 Phone:(575) 748-1283 Fax:(575) 748-9720 **District III**

1000 Rio Brazos Rd., Aztec, NM 87410 Phone:(505) 334-6178 Fax:(505) 334-6170

1220 S. St Francis Dr., Santa Fe, NM 87505 Phone:(505) 476-3470 Fax:(505) 476-3462 State of New Mexico
Energy, Minerals and Natural Resources
Oil Conservation Division
1220 S. St Francis Dr.
Santa Fe, NM 87505

QUESTIONS, Page 6

Action 315196

QUESTIONS (continued)

Operator:	OGRID:
Maverick Permian LLC	331199
1000 Main Street, Suite 2900	Action Number:
Houston, TX 77002	315196
	Action Type:
	[C-141] Reclamation Report C-141 (C-141-v-Reclamation)

QUESTIONS

Sampling Event Information	
Last sampling notification (C-141N) recorded	303547
Sampling date pursuant to Subparagraph (a) of Paragraph (1) of Subsection D of 19.15.29.12 NMAC	01/17/2024
What was the (estimated) number of samples that were to be gathered	3
What was the sampling surface area in square feet	500

Remediation Closure Request		
Only answer the questions in this group if seeking remediation closure for this release because all remediation steps have been completed.		
Requesting a remediation closure approval with this submission	Yes	
Have the lateral and vertical extents of contamination been fully delineated	Yes	
Was this release entirely contained within a lined containment area	No	
All areas reasonably needed for production or subsequent drilling operations have been stabilized, returned to the sites existing grade, and have a soil cover that prevents ponding of water, minimizing dust and erosion	Yes	
What was the total surface area (in square feet) remediated	5500	
What was the total volume (cubic yards) remediated	830	
All areas not reasonably needed for production or subsequent drilling operations have been reclaimed to contain a minimum of four feet of non-waste contain earthen material with concentrations less than 600 mg/kg chlorides, 100 mg/kg TPH, 50 mg/kg BTEX, and 10 mg/kg Benzene	Yes	
What was the total surface area (in square feet) reclaimed	5500	
What was the total volume (in cubic yards) reclaimed	830	
Summarize any additional remediation activities not included by answers (above)	A clay liner was installed in the floor of the 4' deep excavation prior to backfilling.	

The responsible party must attach information demonstrating they have complied with all applicable closure requirements and any conditions or directives of the OCD. This demonstration should be in the form of a comprehensive report (in .pdf format) including a scaled site map, sampling diagrams, relevant field notes, photographs of any excavation prior to backfilling, laboratory data including chain of custody documents of final sampling, and a narrative of the remedial activities. Refer to 19.15.29.12 NMAC.

I hereby certify that the information given above is true and complete to the best of my knowledge and understand that pursuant to OCD rules and regulations all operators are required to report and/or file certain release notifications and perform corrective actions for releases which may endanger public health or the environment. The acceptance of a C-141 report by the OCD does not relieve the operator of liability should their operations have failed to adequately investigate and remediate contamination that pose a threat to groundwater, surface water, human health or the environment. In addition, OCD acceptance of a C-141 report does not relieve the operator of responsibility for compliance with any other federal, state, or local laws and/or regulations. The responsible party acknowledges they must substantially restore, reclaim, and re-vegetate the impacted surface area to the conditions that existed prior to the release or their final land use in accordance with 19.15.29.13 NMAC including notification to the OCD when reclamation and re-vegetation are complete.

Name: Aimee Cole
Email: acole@ensolum.com
Date: 02/16/2024

District I

1625 N. French Dr., Hobbs, NM 88240 Phone:(575) 393-6161 Fax:(575) 393-0720

District II 811 S. First St., Artesia, NM 88210 Phone:(575) 748-1283 Fax:(575) 748-9720

District III 1000 Rio Brazos Rd., Aztec, NM 87410 Phone:(505) 334-6178 Fax:(505) 334-6170

1220 S. St Francis Dr., Santa Fe, NM 87505 Phone:(505) 476-3470 Fax:(505) 476-3462

State of New Mexico Energy, Minerals and Natural Resources Oil Conservation Division 1220 S. St Francis Dr. Santa Fe, NM 87505

QUESTIONS, Page 7

Action 315196

QUESTIONS (continued)

Operator:	OGRID:
Maverick Permian LLC	331199
1000 Main Street, Suite 2900	Action Number:
Houston, TX 77002	315196
	Action Type:
	[C-141] Reclamation Report C-141 (C-141-v-Reclamation)

QUESTIONS

Reclamation Report		
Only answer the questions in this group if all reclamation steps have been completed.		
Requesting a reclamation approval with this submission	Yes	
What was the total reclamation surface area (in square feet) for this site	5500	
What was the total volume of replacement material (in cubic yards) for this site	800	
Per Paragraph (1) of Subsection D of 19.15.29.13 NMAC the reclamation must contain a minimum of four feet of non-waste containing, uncontaminated, earthen material with chloride concentrations less than 600 mg/kg as analyzed by EPA Method 300.0, or other test methods approved by the division. The soil cover must include a top layer, which is either the background thickness of topsoil or one foot of suitable material to establish vegetation at the site, whichever is greater.		
Is the soil top layer complete and is it suitable material to establish vegetation	Yes	
On what (estimated) date will (or was) the reseeding commence(d)	01/23/2024	
Summarize any additional reclamation activities not included by answers (above)	The excavation was backfilled and seeded with an NMSLO approved seed mix, as detailed in the Remediation Work Plan for this site. Photographs of the backfilled excavation are included in Appendix D. Vegetation monitoring will be completed, at a minimum, on an annual basis.	
The responsible party must attach information demonstrating they have complied with all applicable reclamation requirements and any conditions or directives of the OCD. This demonstration should be in the form of attachments (in .pdf format) including a scaled site map, any proposed reseeding plans or relevant field notes, photographs of reclaimed area, and a narrative of the reclamation activities. Refer to 19.15.29.13 NMAC.		

I hereby certify that the information given above is true and complete to the best of my knowledge and understand that pursuant to OCD rules and regulations all operators are required to report and/or file certain release notifications and perform corrective actions for releases which may endanger public health or the environment. The acceptance of a C-141 report by the OCD does not relieve the operator of liability should their operations have failed to adequately investigate and remediate contamination that pose a threat to groundwater, surface water, human health or the environment. In addition, OCD acceptance of a C-141 report does not relieve the operator of responsibility for compliance with any other federal, state, or local laws and/or regulations. The responsible party acknowledges they must substantially restore, reclaim, and re-vegetate the impacted surface area to the conditions that existed prior to the release or their final land use in accordance with 19.15.29.13 NMAC including notification to the OCD when reclamation and re-vegetation are complete

Name: Aimee Cole I hereby agree and sign off to the above statement Email: acole@ensolum.com Date: 02/16/2024

District I
1625 N. French Dr., Hobbs, NM 88240
Phone: (575) 393-6161 Fax: (575) 393-0720

District II 811 S. First St., Artesia, NM 88210 Phone: (575) 748-1283 Fax: (575) 748-9720 District III

1000 Rio Brazos Rd., Aztec, NM 87410 Phone:(505) 334-6178 Fax:(505) 334-6170

1220 S. St Francis Dr., Santa Fe, NM 87505 Phone:(505) 476-3470 Fax:(505) 476-3462

State of New Mexico Energy, Minerals and Natural Resources Oil Conservation Division 1220 S. St Francis Dr. **Santa Fe, NM 87505**

QUESTIONS, Page 8

Action 315196

QUESTIONS (continued)

Operator:	OGRID:
Maverick Permian LLC	331199
1000 Main Street, Suite 2900	Action Number:
Houston, TX 77002	315196
	Action Type:
	[C-141] Reclamation Report C-141 (C-141-v-Reclamation)

QUESTIONS

Revegetation Report	
Only answer the questions in this group if all surface restoration, reclamation and re-vegetation obligations have been satisfied.	
Requesting a restoration complete approval with this submission	No
Per Paragraph (4) of Subsection (D) of 19.15.29.13 NMAC for any major or minor release containing liquids, the responsible party must notify the division when reclamation and re-vegetation are complete.	

District I
1625 N. French Dr., Hobbs, NM 88240
Phone: (575) 393-6161 Fax: (575) 393-0720

District II 811 S. First St., Artesia, NM 88210 Phone:(575) 748-1283 Fax:(575) 748-9720

District III 1000 Rio Brazos Rd., Aztec, NM 87410 Phone:(505) 334-6178 Fax:(505) 334-6170

1220 S. St Francis Dr., Santa Fe, NM 87505 Phone:(505) 476-3470 Fax:(505) 476-3462

State of New Mexico Energy, Minerals and Natural Resources Oil Conservation Division 1220 S. St Francis Dr. **Santa Fe, NM 87505**

CONDITIONS

Action 315196

CONDITIONS

Operator:	OGRID:
Maverick Permian LLC	331199
1000 Main Street, Suite 2900	Action Number:
Houston, TX 77002	315196
	Action Type:
	[C-141] Reclamation Report C-141 (C-141-v-Reclamation)

CONDITIONS

Created By	Condition	Condition Date
nvelez	None	4/10/2024