BEFORE THE OIL CONSERVATION DIVISION EXAMINER HEARING MAY 06, 2021

CASE NOS. 21799-21800

JADE 34-3 FED COM 2BS #5H WELL JADE 34-3 FED COM 1BS #9H WELL JADE 34-3 FED COM 2BS #6H WELL JADE 34-3 FED COM 1BS #10H WELL

LEA COUNTY, NEW MEXICO



STATE OF NEW MEXICO DEPARTMENT OF ENERGY, MINERALS AND NATURAL RESOURCES OIL CONSERVATION DIVISION

APPLICATIONS OF CHISHOLM ENERGY OPERATING, LLC FOR COMPULSORY POOLING, LEA COUNTY, NEW MEXICO.

CASE NOS. 21799, 21800

TABLE OF CONTENTS

Chisholm Exhibit A – Affidavit of Luke Shelton, Landman

Chisholm Exhibit A-1 — C-102

Chisholm Exhibit A-2 – Tract/Unit Recap

Chisholm Exhibit A-3 – Well Proposal/AFE

Chisholm Exhibit A-4 — Chronology of Contact with Uncommitted Interests

Chisholm Exhibit B – Affidavit of Josh Kuhn, Geologist

Chisholm Exhibit B-1 – Project Locator Map

Chisholm Exhibit B-2 First Bone Structure & Cross-Section Map

Chisholm Exhibit B-3 – First Bone Cross-Section

Chisholm Exhibit B-4 – Second Bone Structure & Cross-Section Map

Chisholm Exhibit B-5 — Second Bone Cross-Section

Chisholm Exhibit C – Compulsory Pooling Application Checklists

Chisholm Exhibit D – Applications of Chisholm Energy Operating, LLC for Compulsory

Pooling, Lea County, New Mexico

Chisholm Exhibit E – Notice Affidavit

Chisholm Exhibit F - Notice of Publication

STATE OF NEW MEXICO DEPARTMENT OF ENERGY, MINERALS AND NATURAL RESOURCES OIL CONSERVATION DIVISION

APPLICATIONS OF CHISHOLM ENERGY OPERATING, LLC FOR COMPULSORY POOLING, LEA COUNTY, NEW MEXICO.

CASE NOS. 21799, 21800

AFFIDAVIT OF LUKE SHELTON, LANDMAN

Luke Shelton, of lawful age and being first duly sworn, declares as follows:

- My name is Luke Shelton and I am employed by Chisholm Energy Operating, LLC ("Chisholm") as a Landman.
- 2. I have previously testified before the New Mexico Oil Conservation Division as an expert witness in petroleum land matters. My credentials as a petroleum landman have been accepted by the Division and made a matter of record.
- 3. I am familiar with the applications filed by Chisholm in these consolidated cases and I am familiar with the status of the lands in the subject areas.
 - 4. I do not expect opposition to the presentation of these case by affidavits.
- 5. In these consolidated cases, Chisholm seeks orders pooling all uncommitted interests in the Bone Spring formation [Teas; Bone Spring (58960)] underlying two standard horizontal spacing units comprised of (1) the W/2 W/2 of Section 34, Township 19 South, Range 33 East, NMPM, Lea County, New Mexico, and (2) the E/2 W/2 of Section 34, Township 19 South, Range 33 East, and the E/2 W/2 of Section 3, Township 20 South, Range 33 East, NMPM, Lea County, New Mexico.
 - In <u>Case No. 21799</u>, Chisholm seeks to form and initially dedicate the W/2 W/2 of said Sections 34 and 3, comprising 320.12-acres, more or less, to (1) the **Jade 34-3 Fed**

Com 2BS #5H well to be horizontally drilled from a surface location in the NW/4 NW/4 (Unit D) of said Section 34 to a bottom hole location in the SW/4 SW/4 (Unit M) of said Section 3 and (2) the Jade 34-3 Fed Com 1BS #9H well to be horizontally drilled from a surface location in the NE/4 NW/4 (Unit C) of said Section 34 to a bottom hole location in the SW/4 SW/4 (Unit M) of said Section 3.

- In <u>Case No. 21800</u>, Chisholm seeks to form and initially dedicate the E/2 W/2 of said Sections 34 and 3, comprising 320.03-acre, more or less, to (1) the **Jade 34-3 Fed Com**2BS #6H well and (2) the **Jade 34-3 Fed Com 1BS #10H well**, both of which are to be horizontally drilled from a common surface location in the NE/4 NW/4 (Unit C) of said Section 34 to bottom hole locations in the SE/4 SW/4 (Unit N) of said Section 3.
- 6. This acreage contains federal lands and no ownership depth severances exist in the Bone Spring formation underlying the subject acreage. There are no unleased mineral interest owners.
- 7. **Chisholm Exhibit A-1** contains Form C-102s for the proposed initial wells for each spacing unit. They reflect that each well will comply with the standard setback requirements for horizontal oil wells.
- 8. Chisholm Exhibit A-2 identifies the tracts of lands comprising each proposed spacing units, the working interests in each tract and their respective percentage interest in the horizontal spacing unit. The working interest owners and the overriding royalty interest owners that remain to be pooled for each spacing unit are indicated in italics.
- 9. Chisholm has conducted a diligent search of company records, county records, telephone directors and conducted computer searches to locate the contact information for each of

the mineral owners that it seeks to pool. All of the pooled working interest owners have been located.

- 10. **Chisholm Exhibit A-3** contains a sample of the well proposal letters and AFE's Chisholm sent to the working interest owners. The costs reflected in each AFE are consistent with what Chisholm and other operators have incurred for drilling similar horizontal wells in this formation in this area.
- 11. **Chisholm Exhibit A-4** contains a chronology of the contacts with the uncommitted working interest owners. It reflects that Chisholm has made a good faith effort to obtain voluntary joinder of these owners in the proposed wells.
- 12. If Chisholm reaches an agreement with any of the parties Chisholm seeks to pool before the Division enters any order, I will let the Division know that Chisholm is no longer seeking to pool that party.
- 13. Chisholm seeks approval of overhead and administrative rates of \$7,500/month while drilling and \$750/month while producing. These rates are consistent with what Chisholm and other operators are charging in this area for these types of wells.
- 14. I provided the law firm of Holland & Hart LLP a list of names and addresses of the mineral owners that Chisholm seeks to pool and instructed that they be notified of this hearing.
- 15. **Chisholm Exhibits A-1 through A-4** were either prepared by me or compiled under my direction and supervision.

FURTHER AFFIANT SAYETH NOT.

Luke Shelton

STATE OF TEXAS)
COUNTY OF TARRANT)
SUBSCRIBED and SWORN	I to before me this 30th day of April 2021 by
Luke Shelton.	
JACKIE SOLOMON Notary Public, State of Texas Comm. Expires 06-12-2021 Notary ID 1943188	NOTARY PUBLIC
My Commission Expires:	
<u>[- 12-21</u>	

BEFORE THE OIL CONSERVATION DIVISION

Santa Fe, New Mexico Exhibit No. A1

Submitted by: Chisholm Energy Operating, LLC

State of New Mexico

Case Nos. 21799-21800

Revised August 1, 2011

Energy, Minerals and Natural Resources Department

Submit one copy to appropriate District Office

DISTRICT I 1625 N. French Dr., Hobbs, NM 88240 Phone (575) 393-6161 Fax: (575) 393-0720 DISTRICT II 811 S. First St., Artesia, NM 88210 Phone (575) 748-1283 Fax: (575) 748-9720 DISTRICT III

OIL CONSERVATION DIVISION 1000 Rio Brazos Rd., Aztec, NM 87410 Phone (505) 334-6178 Fax: (505) 334-6170

1226 South St. Francis Dr. Santa Fe, New Mexico 87505

AMENDED REPORT

DISTRICT IV 1226 S. St. Francis Dr., Santa Fe, NM 87505 Phone (505) 476-3460 Fax: (505) 476-3462 WELL LOCATION AND ACREAGE DEDICATION PLAT

API Number Pool Code Pool Name TEAS; BONE SPRING 30-025-45407 58960 Property Code Property Name Well Number 5H JADE 34-3 FED 2BS COM OGRID No. Operator Name Elevation 3565' 372137 CHISHOLM ENERGY OPERATING, LLC

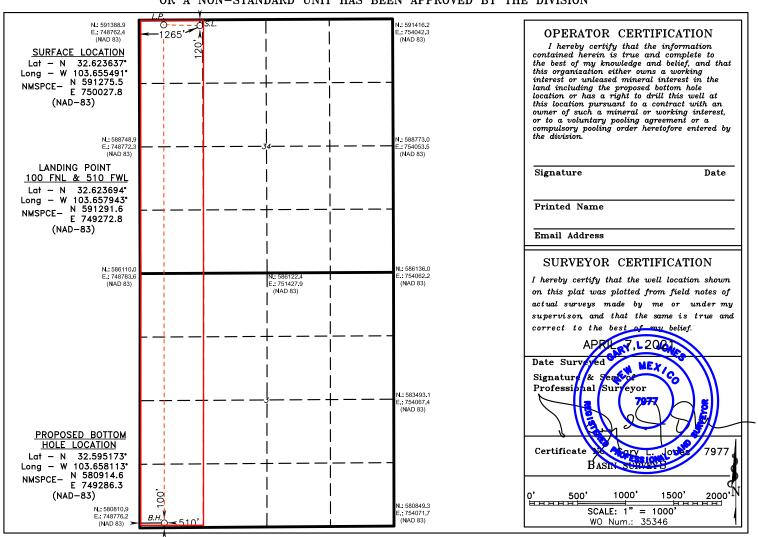
Surface Location

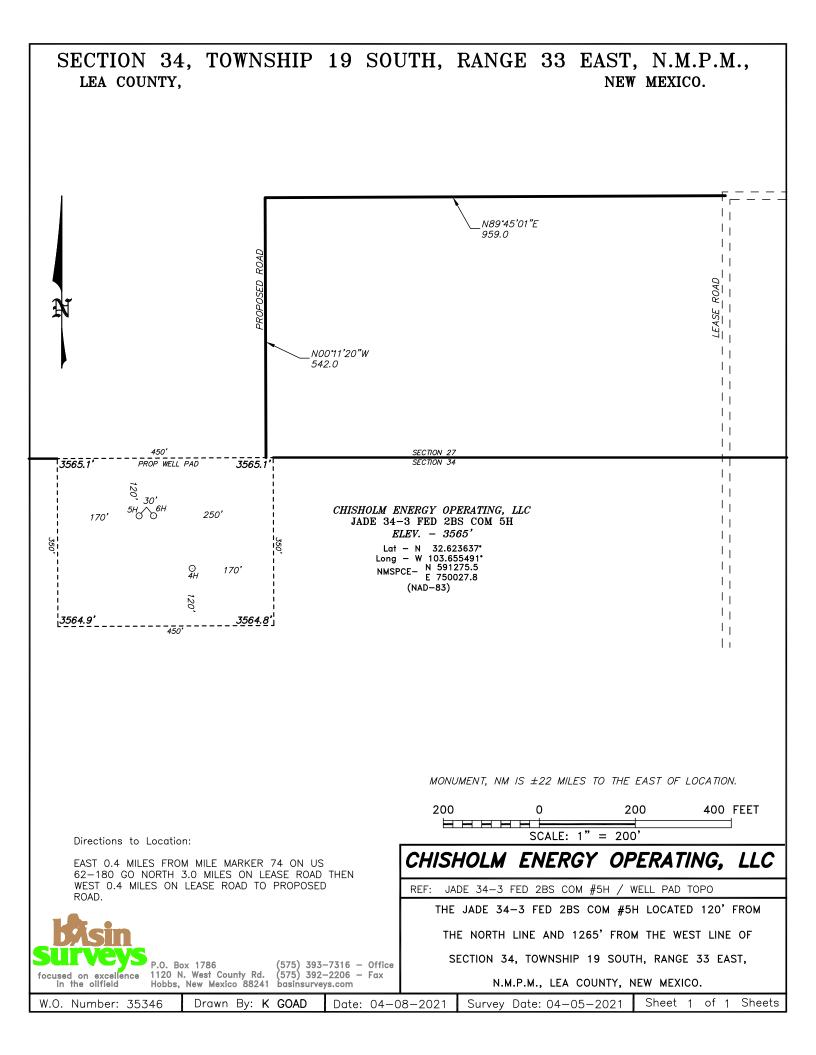
UL or lot No.	Section	Township	Range	Lot Idn	FEET from the	North/South line	FEET from the	East/West line	County
D	34	19 S	33 E		120	NORTH	1265	WEST	LEA

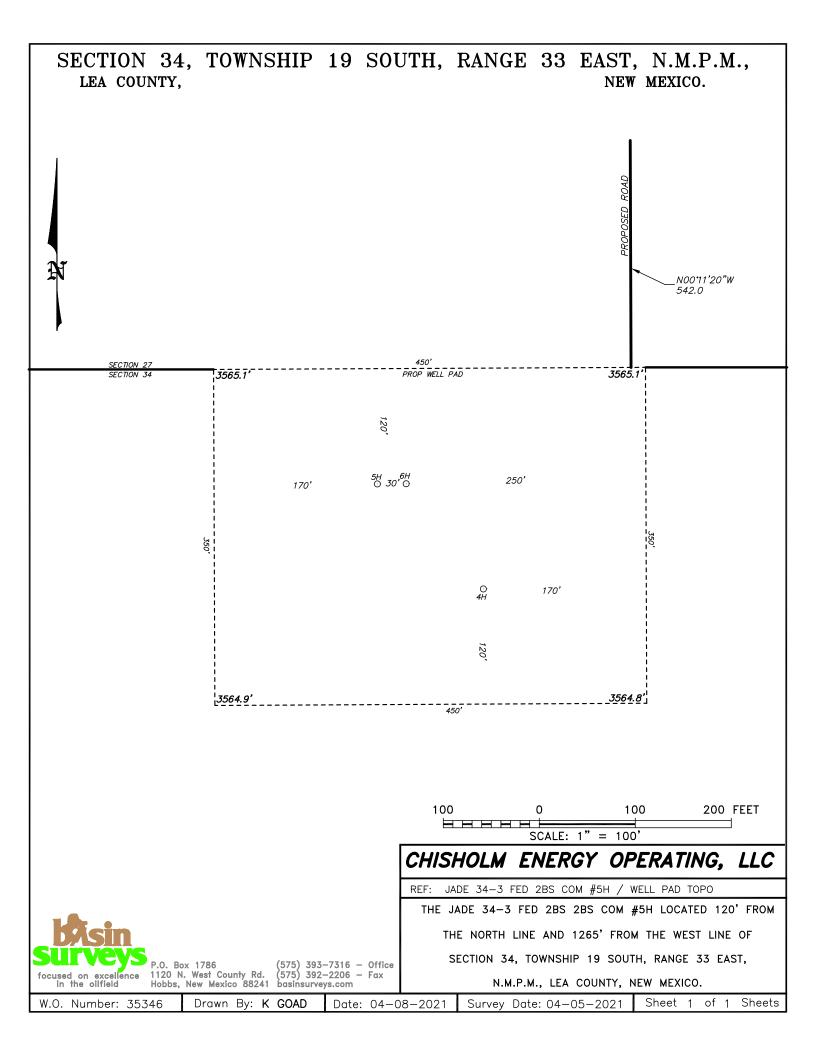
Bottom Hole Location If Different From Surface

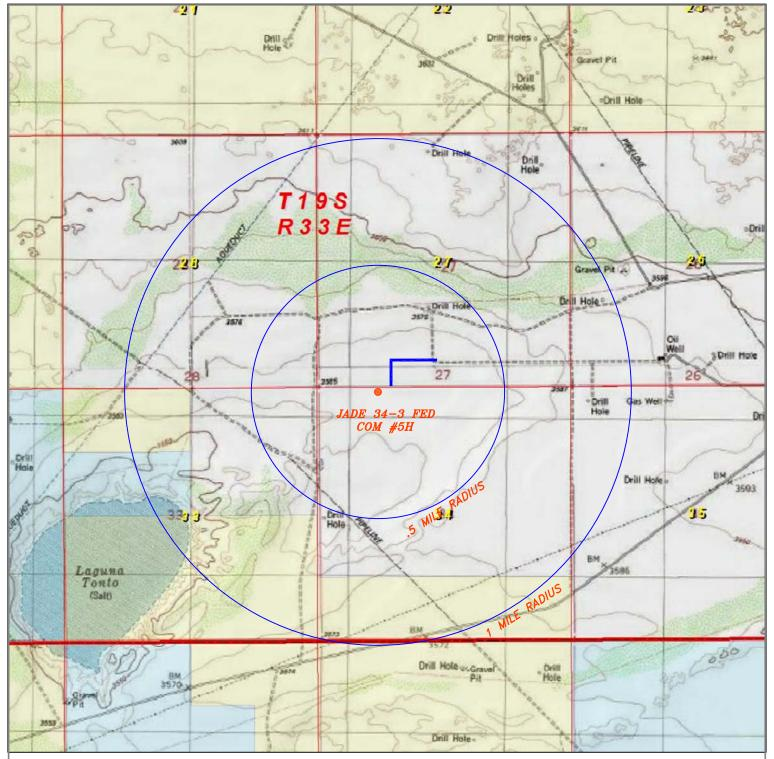
UL or lot No.	Section	Township	Range	Lot Idn	FEET from the	North/South line	FEET from the	East/West line	County
M	3	20 S	33 E		100	SOUTH	510	WEST	LEA
Dedicated Acre	s Joint o	r Infill Co	nsolidation (Code Or	der No.	•			
320									

NO ALLOWABLE WILL BE ASSIGNED TO THIS COMPLETION UNTIL ALL INTERESTS HAVE BEEN CONSOLIDATED OR A NON-STANDARD UNIT HAS BEEN APPROVED BY THE DIVISION









JADE 34-3 FED 2BS COM #5H

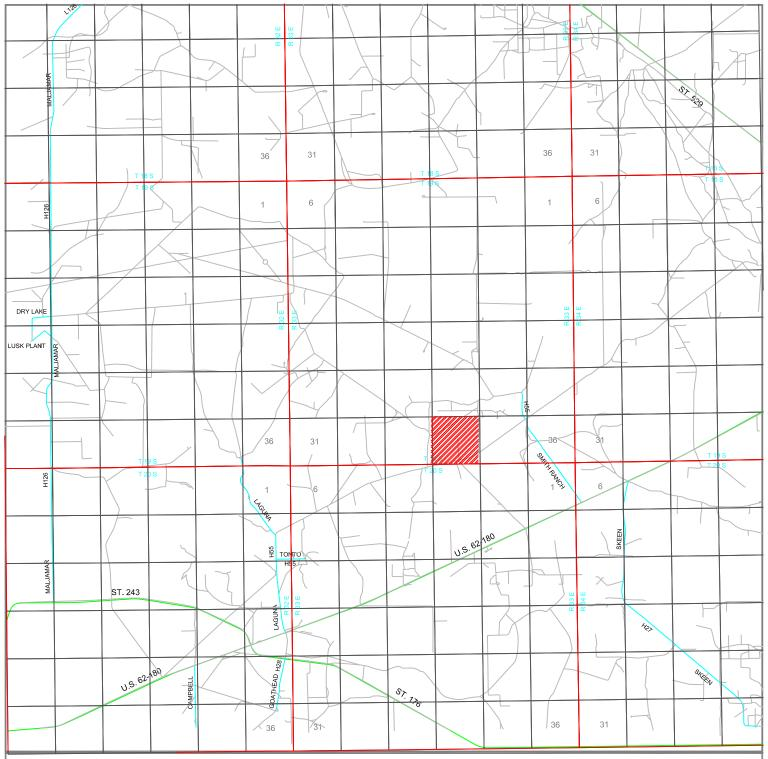
Located 120' FNL and 1265' FWL Section 34, Township 19 South, Range 33 East, N.M.P.M., Lea County, New Mexico.



P.O. Box 1786 1120 N. West County Rd. Hobbs, New Mexico 88241 (575) 393-7316 - Office (575) 392-2206 - Fax basinsurveys.com

0' 1000' 2000' 3000' 4000' SCALE: 1" = 2000'	
W.O. Number: 35347	
Survey Date: 04-05-2021	 ¶
YELLOW TINT — USA LAND BLUE TINT — STATE LAND NATURAL COLOR — FEE LAND	1

CHISHOLM ENERGY OPERATING, LLC



JADE 34-3 FED 2BS COM #5H

Located 120' FNL and 1265' FWL Section 34, Township 19 South, Range 33 East, N.M.P.M., Lea County, New Mexico.



in the oilfield

P.O. Box 1786 1120 N. West County Rd. Hobbs, New Mexico 88241 (575) 393-7316 - Office (575) 392-2206 - Fax basinsurveys.com

	0 1 MI 2 MI 3 MI 4 MI SCALE: 1" = 2 MILES	
ı	W.O. Number: 35347	{
•	Survey Date: 04-05-2021	4
	YELLOW TINT — USA LAND BLUE TINT — STATE LAND NATURAL COLOR — FEE LAND	

CHISHOLM ENERGY OPERATING, LLC



JADE 34-3 FED 2BS COM #5H Located 120' FNL and 1265' FWL Section 34, Township 19 South, Range 33 East, N.M.P.M., Lea County, New Mexico.



P.O. Box 1786 1120 N. West County Rd. Hobbs, New Mexico 88241 (575) 393—7316 — Office (575) 392—2206 — Fax basinsurveys.com

	0' 1000' 2000' 3000' 4000' SCALE: 1" = 2000'	
I	W.O. Number: 35347	
I	Survey Date: 04-05-2021	4
	YELLOW TINT — USA LAND BLUE TINT — STATE LAND NATURAL COLOR — FEE LAND	

CHISHOLM ENERGY OPERATING, LLC 1625 N. French Dr., Hobbs, NM 88240 Phone (675) 393-6161 Fax: (576) 393-0720 DISTRICT II 811 S. First St., Artesia, NM 88210 Phone (575) 748-1283 Fax: (575) 748-9720

1000 Rio Brazos Rd., Aztec, NM 87410 Phone (505) 334-6178 Fax: (505) 334-6170

1226 S. St. Francis Dr., Santa Fe, NM 87505 Phone (505) 476-3460 Fax: (505) 476-3462

DISTRICT III

DISTRICT IV

State of New Mexico Energy, Minerals and Natural Resources Department

Revised August 1, 2011

Submit one copy to appropriate District Office

OIL CONSERVATION DIVISION

1226 South St. Francis Dr. Santa Fe, New Mexico 87505

WELL LOCATION AND ACREAGE DEDICATION PLAT

☐ AMENDED REPORT

API Number 30-025-45408	Pool Code 58960	TEAS; BONE SPRING	
Property Code		FED 2BS COM	Well Number 6H
0GRID No. 372137	Oper	rator Name GY OPERATING, LLC	Elevation 3565'

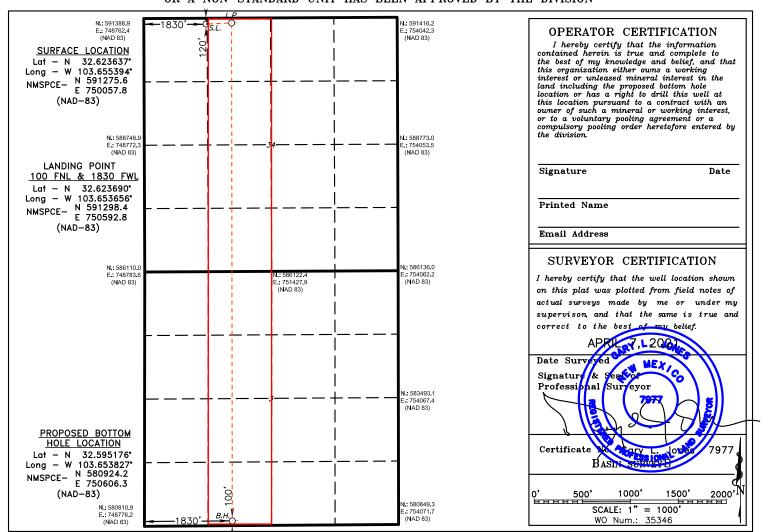
Surface Location

UL or lot No.	Section	Township	Range	Lot Idn	FEET from the	North/South line	FEET from the	East/West line	County
D	34	19 S	33 E		120	NORTH	1295	WEST	LEA

Bottom Hole Location If Different From Surface

UL or lot No.	Section	Township	Range	Lot Idn	FEET from the	North/South line	FEET from the	East/West line	County
M	3	20 S	33 E		100	SOUTH	1830	WEST	LEA
Dedicated Acres	Joint o	r Infill Co	nsolidation	Code Or	der No.				

NO ALLOWABLE WILL BE ASSIGNED TO THIS COMPLETION UNTIL ALL INTERESTS HAVE BEEN CONSOLIDATED OR A NON-STANDARD UNIT HAS BEEN APPROVED BY THE DIVISION



District I

1625 N. French Dr., Hobbs, NM 88240 Phone: (575) 393-6161 Fax: (575) 393-0720 District II

811 S. First St., Artesia, NM 88210

Phone: (575) 748-1283 Fax: (575) 748-9720 <u>District III</u>
1000 Rio Brazos Road, Aztec, NM 87410

Phone: (505) 334-6178 Fax: (505) 334-6170 <u>District IV</u>

1220 S. St. Francis Dr., Santa Fe, NM 87505 Phone: (505) 476-3460 Fax: (505) 476-3462

State of New Mexico

Energy, Minerals & Natural Resources Department OIL CONSERVATION DIVISION 1220 South St. Francis Dr. Santa Fe, NM 87505

Form C-102
Revised August 1,
2011
Submit one copy to appropriate
District Office

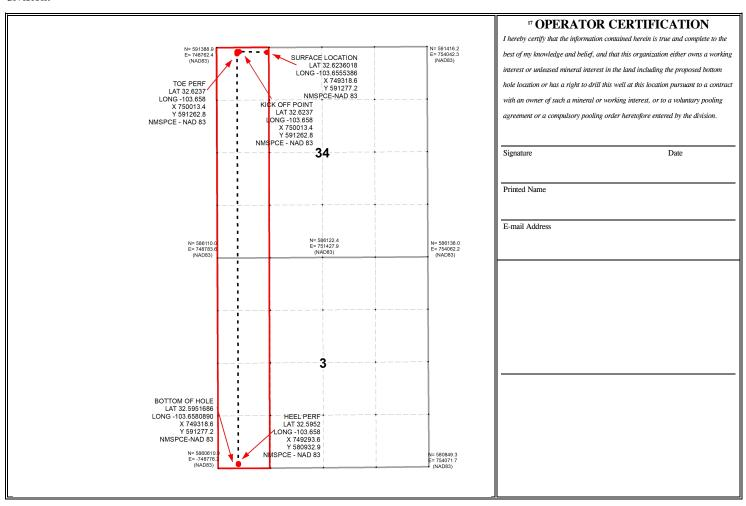
☐ AMENDED REPORT

WELL LOCATION AND ACREAGE DEDICATION PLAT

¹ API Numb	er	² Pool Code	³ Pool Name	
		58960	TEAS; BONE SPRING	
⁴ Property Code		⁵ Pr	roperty Name	⁶ Well Number
		JADE 34-3 FED	COM 1BS	9H
⁷ OGRID No.		8 O _I	perator Name	⁹ Elevation
372137		CHISHOLM ENEI	RGY OPERATING, LLC	3565
		10 Su	urface Location	

UL or lot no.	Section	Township	Range	Lot Idn	Feet from the	North/South line	Feet from the	East/West line	County
C	34	19 S	33 E		120	NORTH	1365	WEST	LEA
			пВ	ottom H	ole Location	If Different Fro	om Surface		
UL or lot no.	Section	Township	Range	Lot Idn	Feet from the	North/South line	Feet from the	East/West line	County
M	3	19 S	33 E		100	SOUTH	510	WEST	LEA
12 Dedicated Acres	s 13 Joint	or Infill	Consolidation	1 Code			15 Order No.		
320.12									

No allowable will be assigned to this completion until all interests have been consolidated or a non-standard unit has been approved by the division.



\sim					Γ	Dunner d. Al					MAZELLAL L
Оре	erator Nar	ne:				Property Name	:				Well Number
CHI	SHOLM	ENERGY C	PERATI	NG, LL	С	THUND	ERBIRD 18	8-7 FE	D 1BS	СОМ	1H
ck (Off Point ((KOP)									
JL	Section 18	Township 19S	Range 33E	Lot 4	Feet 225	From N/S SOUTH	Feet 940	Fron WE	n E/W E ST	County LEA	
atit		36681			Longitud	103.70811	13			NAD 83	}
rst [·]	Take Poin	t (FTP)									
JL	Section 18	Township 19S	Range 33E	Lot 4	Feet 100	From N/S SOUTH	Feet 400	Fron WE	n E/W	County LEA	
atit	ude 32.653	3279	l	1	Longitud	 le 103.709865 !	5	1		NAD 83	}
	Section	Township	Range	Lot 1	Feet	From N/S Fee	t Fron	n E/W	Count	y	
JL	Section 7	Township 19S	Range 33 E	Lot 1	Feet 100	NORTH 40	0 WE	n E/W E ST	Count LEA		
JL	Section 7	Township	Range 33E		100	NORTH 40	0 WE	n E/W E ST	LEA	y 83	
JL .atit	Section 7	Township 19S	33E	1	Longitud	NORTH 40	0 WE	n E/W	LEA		
JL .atiti	Section 7 aude 32.6	Township 19S 818049	33E	1	Longitud	NORTH 40	0 WE	n E/W	LEA		
atiti this	Section 7 32.6 Swell the	Township 19S 818049 defining w	ell for the	Horiz	Longitud	NORTH 40	0 WE	ST	NAD NAD	83	
atiti this	Section 7 32.6 s well the s well an i	Township 19S 818049 defining w	ell for the	Horiz	Longitud	NORTH 40 de 103.709896 cing Unit?	0 WE	ST	NAD NAD	83	

District I

1625 N. French Dr., Hobbs, NM 88240 Phone: (575) 393-6161 Fax: (575) 393-0720 District II

811 S. First St., Artesia, NM 88210 Phone: (575) 748-1283 Fax: (575) 748-9720

District III 1000 Rio Brazos Road, Aztec, NM 87410

Phone: (505) 334-6178 Fax: (505) 334-6170 <u>District IV</u>

320.12

1220 S. St. Francis Dr., Santa Fe, NM 87505 Phone: (505) 476-3460 Fax: (505) 476-3462

State of New Mexico

Energy, Minerals & Natural Resources Department OIL CONSERVATION DIVISION 1220 South St. Francis Dr. Santa Fe, NM 87505

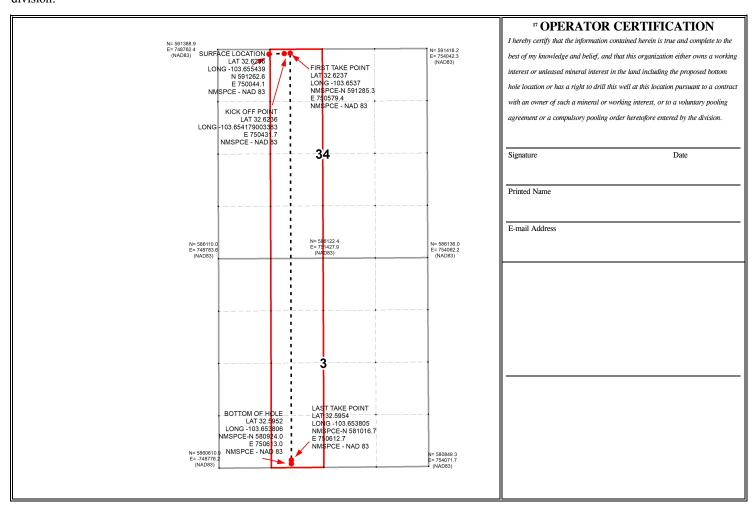
Form C-102
Revised August 1,
2011
Submit one copy to appropriate
District Office

☐ AMENDED REPORT

WELL LOCATION AND ACREAGE DEDICATION PLAT

¹ API Number				² Pool Code		³ Pool Name					
				58960	TEAS; BONE SPRING						
⁴ Property Code				⁵ Property Name				⁶ Well Number			
				JADE 3	4-3 FED COM	1BS			10H		
⁷ OGRID No.					8 Operator	Name			⁹ Elevation		
372137			(CHISHOL	SHOLM ENERGY OPERATING, LLC					3565	
	*				¹⁰ Surface	Location					
UL or lot no.	Section	Township	Range	Lot Idn	Feet from the	North/South line	Feet from the	East/We	est line	County	
С	34	19 S 33 E			120	NORTH	1395	WES	ST	LEA	
	¹¹ Bottom Hole Location If Different From Surface										
UL or lot no.	or lot no. Section Township Range Lot Id			Lot Idn	Feet from the	North/South line	Feet from the	East/We	est line	County	
N	3	19 S 33 E 100 SOUTH 1830 WE		WES	ST	LEA					
12 Dedicated Acres	¹³ Joint	or Infill	Consolidation	ı Code			15 Order No.		'		

No allowable will be assigned to this completion until all interests have been consolidated or a non-standard unit has been approved by the division.



\sim					Γ	Dunner d. Al					MAZELLAL L
Оре	erator Nar	ne:				Property Name	:				Well Number
CHISHOLM ENERGY OPERATING, LLC				С	THUNDERBIRD 18-7 FED 1BS COM				СОМ	1H	
ck (Off Point ((KOP)									
JL	Section 18	Township 19S	Range 33E	Lot 4	Feet 225	From N/S SOUTH	Feet 940	Fron WE	n E/W E ST	County LEA	
atit		36681			Longitud	103.70811	13			NAD 83	}
rst [·]	Take Poin	t (FTP)									
JL	Section 18	Township 19S	Range 33E	Lot 4	Feet 100	From N/S SOUTH	Feet 400	Fron WE	n E/W	County LEA	
atit	ude 32.653	3279	l	1	Longitud	 le 103.709865 !	5	1		NAD 83	}
	Section	Township	Range	Lot 1	Feet	From N/S Fee	t Fron	n E/W	Count	y	
JL	Section 7	Township 19S	Range 33 E	Lot 1	Feet 100	NORTH 40	0 WE	n E/W E ST	Count LEA		
JL	Section 7	Township	Range 33E		100	NORTH 40	0 WE	n E/W E ST	LEA	y 83	
JL .atit	Section 7	Township 19S	33E	1	Longitud	NORTH 40	0 WE	n E/W	LEA		
JL .atiti	Section 7 aude 32.6	Township 19S 818049	33E	1	Longitud	NORTH 40	0 WE	n E/W	LEA		
atiti this	Section 7 32.6 Swell the	Township 19S 818049 defining w	ell for the	Horiz	Longitud	NORTH 40	0 WE	ST	NAD NAD	83	
atiti this	Section 7 32.6 s well the s well an i	Township 19S 818049 defining w	ell for the	Horiz	Longitud	NORTH 40 de 103.709896 cing Unit?	0 WE	ST	NAD NAD	83	

JADE 34-3 FED COM 2BS #5H AND JADE 34-3 FED COM 1BS #9H

T19S-R33E-Section 34 T20S-R33E-Section 3 Lea County, NM

W2W2

Tract 1: W2 NW4 Section 34		
Tract 2: W2 SW4 Section 34		
	i	i
Tract 3: Lot 4, SW4 NW4 Section 3		
Lot 4, SW4 NW4		
Lot 4, SW4 NW4		

BEFORE THE OIL CONSERVATION DIVISION
Santa Fe, New Mexico
Exhibit No. A2
Submitted by: Chisholm Energy Operating, LLC
Hearing Date: May 06, 2021
Case Nos. 21799-21800

Tract 1: W2 NW4, Section 34-T19S-R33E, 80 ac

CHISHOLM ENERGY AGENT, INC.	58.30%
DEVON ENERGY PRODUCTION, L.P.	12.00%
FR ENERGY, LLC	22.00%
TIMOTHY R. MACDONALD	0.15%
MAVERICK OIL & GAS CORPORATION	0.05%
MARATHON OIL PERMIAN, LLC	7.50%
Total:	100.00%

Tract 2: W2 SW4, Section 34-T19S-R33E, 80 ac

CHISHOLM ENERGY AGENT, INC.	29.05%
LEGACY RESERVES OPERATING, LP	29.25%
DEVON ENERGY PRODUCTION, L.P.	12.00%
FR ENERGY, LLC	22.00%
TIMOTHY R. MACDONALD	0.15%
MAVERICK OIL & GAS CORPORATION	0.05%
MARATHON OIL PERMIAN, LLC	7.50%
Total:	100.00%

Tract 3: Lot 4, SW4 NW4, Section 3-T20S-R33E, 80.12 ac

CHISHOLM ENERGY AGENT, INC.	51.39%
COG OPERATING LLC	30.00%
EOG RESOURCES, INC.	18.61%
Total:	100.00%

Tract 4: NW4 SW4, Section 3-T20S-R33E, 40 ac

CHISHOLM ENERGY AGENT, INC.	69.98%
COG OPERATING LLC	30.00%
TIMOTHY R. MACDONALD	0.01%
MAVERICK OIL & GAS CORPORATION	0.01%
Total:	100.00%

Tract 5: SW4 SW4, Section 3-T20S-R33E, 40 ac

COG OPERATING LLC	30.00%
SHACKLEFORD OIL COMPANY	28.00%
TAP ROCK RESOURCES, LLC	24.98%
MARSHALL & WINSTON, INC.	14.00%
MURCHISON OIL & GAS, LLC	2.32%
MEC PETROLEUM CORP.	0.70%
Total:	100.00%

UNIT RECAPITULATION JADE 34-3 FED COM 2BS #5H AND JADE 34-3 FED COM 1BS #9H

T19S-R33E-Section 34 T20S-R33E-Section 3 Lea County, NM 320.12 ac

CHISHOLM ENERGY AGENT, INC.	43.44%
COG OPERATING LLC	15.01%
FR ENERGY, LLC	11.00%
LEGACY RESERVES OPERATING, LP	7.31%
DEVON ENERGY PRODUCTION, L.P.	6.00%
EOG RESOURCES, INC.	4.66%
MARATHON OIL PERMIAN, LLC	3.75%
SHACKLEFORD OIL COMPANY	3.50%
TAP ROCK RESOURCES, LLC	3.12%
MARSHALL & WINSTON, INC.	1.75%
MURCHISON OIL & GAS, LLC	0.29%
MEC PETROLEUM CORP.	0.09%
TIMOTHY R. MACDONALD	0.08%
MAVERICK OIL & GAS CORPORATION	0.03%
TOTAL:	100.00%

OVERRIDING ROYALTY INTERESTS:

W. B. STRANGE, MONCIA HAUFLER, AND CHERI FUTCH, CO-
TRUSTEES OF THE CHARLES E. STRANGE 1976 TRUST NO. 1
WING RESOURCES IV, LLC
MARK T. MANNING

NEARBURG PRODUCING COMPANY FBO NEARBURG PRODUCING
COMPANY EMPLOYEE FUND
BURLINGTON RESOURCES OIL & GAS COMPANY LP
MAP2004-OK
TECKLA OIL CO., LLC
NEARBURG EXPLORATION COMPANY, LLC
SES INVESTMENTS, LTD.
JAREED PARTNER, LTD.
PAUL R. BARWIS
KINGDOM INVESTMENTS, LIMITED
KIMBELL ROYALTY HOLDINGS, LLC
MICHAEL J. PETRAITIS
DARREN PRINTZ
PENWELL EMPLOYEE ROYALTY POOL
CORNERSTONE FAMILY TRUST DATED JUNE 9, 2006: JOHN KYLE
THOMA, TRUSTEE
CROWNROCK MINERALS, LP
RAVE ENERGY, INC. D/B/A/GEP III
J.D. MURCHISON INTERESTS, INC.
RUSK CAPITAL MANAGEMENT, LLC
THE TAURUS ROYALTY, LLC
RAVE ENERGY, INC.
GEORGE VAUGHT, JR.

Interests seeking to Compulsory Pool

JADE 34-3 FED COM 2BS #6H AND JADE 34-3 FED COM 1BS #10H

T19S-R33E-Section 34 T20S-R33E-Section 3 Lea County, NM

E2W2

Tract 1: E2 NW4 Section 34	
Tract 2: E2 SW4 Section 34	
Tract 3: Lot 3, Section 3	
Tract 4: SE4 NW4 Section 3	
Tract 5: NE4 SW4 Section 3	
Tract 6: SE4 SW4 Section 3	

Tract 1: E2 NW4, Section 34-T19S-R33E, 80 ac

CHISHOLM ENERGY AGENT, INC.	58.30%
DEVON ENERGY PRODUCTION, L.P.	12.00%
FR ENERGY, LLC	22.00%
TIMOTHY R. MACDONALD	0.15%
MAVERICK OIL & GAS CORPORATION	0.05%
MARATHON OIL PERMIAN, LLC	7.50%
Total:	100.00%

Tract 2: E2 SW4, Section 34-T19S-R33E, 80 ac

CHISHOLM ENERGY AGENT, INC.	29.05%
LEGACY RESERVES OPERATING, LP	29.25%
DEVON ENERGY PRODUCTION, L.P.	12.00%
FR ENERGY, LLC	22.00%
TIMOTHY R. MACDONALD	0.15%
MAVERICK OIL & GAS CORPORATION	0.05%
MARATHON OIL PERMIAN, LLC	7.50%
Total:	100.00%

Tract 3: Lot 3, Section 3-T20S-R33E, 40.03 ac

CHISHOLM ENERGY AGENT, INC.	51.39%
COG OPERATING LLC	30.00%
EOG RESOURCES, INC.	18.61%
Total:	100.00%

Tract 4: SE4 NW4, Section 3-T20S-R33E, 40 ac

CHISHOLM ENERGY AGENT, INC.	51.39%
COG OPERATING LLC	30.00%
EOG RESOURCES, INC.	18.61%
Total:	100.00%

Tract 5: NE4 SW4, Section 3-T20S-R33E, 40 ac

CHISHOLM ENERGY AGENT, INC.	69.98%
COG OPERATING LLC	30.00%
TIMOTHY R. MACDONALD	0.01%
MAVERICK OIL & GAS CORPORATION	0.01%
Total:	100.00%

Tract 6: S4 SW4, Section 3-T20S-R33E, 40 ac

COG OPERATING LLC	30.00%
SHACKLEFORD OIL COMPANY	28.00%
TAP ROCK RESOURCES, LLC	24.98%
MARSHALL & WINSTON, INC.	14.00%
MURCHISON OIL & GAS, LLC	2.32%
MEC PETROLEUM CORP.	0.70%
Total:	100.00%

UNIT RECAPITULATION

JADE 34-3 FED COM 2BS #6H AND JADE 34-3 FED COM 1BS #10H

T19S-R33E-Section 34 T20S-R33E-Section 3 Lea County, NM 320.03 ac

CHISHOLM ENERGY AGENT, INC.	43.43%
COG OPERATING LLC	15.00%
FR ENERGY, LLC	11.00%
LEGACY RESERVES OPERATING, LP	7.31%
DEVON ENERGY PRODUCTION, L.P.	6.00%
EOG RESOURCES, INC.	4.65%
MARATHON OIL PERMIAN, LLC	3.75%
SHACKLEFORD OIL COMPANY	3.50%
TAP ROCK RESOURCES, LLC	3.12%
MARSHALL & WINSTON, INC.	1.75%
MURCHISON OIL & GAS, LLC	0.29%
MEC PETROLEUM CORP.	0.09%
TIMOTHY R. MACDONALD	0.08%
MAVERICK OIL & GAS CORPORATION	0.03%
TOTALS:	100.00%

OVERRIDING ROYALTY INTERESTS:

PAUL R. BARWIS
KINGDOM INVESTMENTS, LIMITED
KIMBELL ROYALTY HOLDINGS, LLC
MICHAEL J. PETRAITIS
DARREN PRINTZ
PENWELL EMPLOYEE ROYALTY POOL
CORNERSTONE FAMILY TRUST DATED JUNE 9, 2006:
JOHN KYLE THOMA, TRUSTEE
CROWNROCK MINERALS, LP
RAVE ENERGY, INC. D/B/A/GEP III
J.D. MURCHISON INTERESTS, INC.
RUSK CAPITAL MANAGEMENT, LLC
THE TAURUS ROYALTY, LLC
RAVE ENERGY, INC.
GEORGE VAUGHT, JR.

Interests seeking to Compulsory Pool



VIA CERTIFIED MAIL

COG OPERATING LLC

One Concho Center 600 W. Illinois Ave. Midland, TX 79701

RE: Jade 34-3 Fed Com 2BS 5H W/2 W/2, Section 34: T19S-R33E W/2 W/2, Section 3: T20S-R33E Lea County, New Mexico

To whom it may concern,

Chisholm Energy Operating, LLC ("Chisholm") hereby proposes the drilling of a horizontal 2^{nd} Bone Spring well to TVD of approximately 10,140' and a MD of approximately 20,104'.

Approximate surface hole locations:

At a legal location in Unit C, Sec. 34-T19S-R33E

Approximate bottom hole locations:

At a legal location in Unit M, Sec. 3-T20S-R33E

Chisholm is proposing to drill this well under the terms of a modified 1989 AAPL form Operating Agreement covering the W/2 of Section 3, T20S-R33E and W/2 of Section 34, T19S-R33E, Lea Co., New Mexico. Said Operating Agreement will be made available for your review upon request and contains the following general provision.

- 10<mark>0/300 Non-consenting penalty</mark>
- \$7,500/\$750 Drilling and Production Rate
- Chisholm Energy Operating, LLC named as Operator

Enclosed is our Authority for Expenditure ("AFEs").

Please indicate your election in the space provided below and return one copy of this letter to the undersigned. If you elect to participate under this well proposal, please sign and return one copy of the AFE.

Feel free to call or email me to further discuss our proposal.

Chisholm Energy Operating, LLC

Luke Shelton Senior Landman

Ishelton 817-953	@chisholmenergy.com 8-0359
Enclosu	res
	Elect to participate in the drilling of the Jade 34-3 Fed Com 2BS 5H.
	Elect to farmout/assign our interest in the Jade 34-3 Fed Com 2BS 5H.
COG OP	ERATING LLC
Ву:	
Name:	
Title:	

BEFORE THE OIL CONSERVATION DIVISION
Santa Fe, New Mexico
Exhibit No. A3
Submitted by: Chisholm Energy Operating, LLC
Hearing Date: May 06, 2021
Case Nos. 21799-21800



VIA CERTIFIED MAIL

COG OPERATING LLC

One Concho Center 600 W. Illinois Ave. Midland, TX 79701

RE: Jade 34-3 Fed Com 2BS 6H E/2 W/2, Section 34: T19S-R33E E/2 W/2, Section 3: T20S-R33E Lea County, New Mexico

To whom it may concern,

Chisholm Energy Operating, LLC ("Chisholm") hereby proposes the drilling of a horizontal 2^{nd} Bone Spring well to TVD of approximately 10,140' and a MD of approximately 20,832'.

Approximate surface hole locations:

At a legal location in Unit C, Sec. 34-T19S-R33E

Approximate bottom hole locations:

At a legal location in Unit N, Sec. 3-T20S-R33E

Chisholm is proposing to drill this well under the terms of a modified 1989 AAPL form Operating Agreement covering the W/2 of Section 3, T20S-R33E and W/2 of Section 34, T19S-R33E, Lea Co., New Mexico. Said Operating Agreement will be made available for your review upon request and contains the following general provision.

- 100/300 Non-consenting penalty
- \$7,500/\$750 Drilling and Production Rate
- Chisholm Energy Operating, LLC named as Operator

Enclosed is our Authority for Expenditure ("AFEs").

Please indicate your election in the space provided below and return one copy of this letter to the undersigned. If you elect to participate under this well proposal, please sign and return one copy of the AFE.

Feel free to call or email me to further discuss our proposal.

Chisholm Energy Operating, LLC

Luke Shelton Senior Landman Ishelton@chisholmenergy.com 817-953-0359

Enclosu	ıres
	Elect to participate in the drilling of the Jade 34-3 Fed Com 2BS 6H.
	Elect to farmout/assign our interest in the Jade 34-3 Fed Com 2BS 6H.
COG O	PERATING LLC
By: Name: Title:	



VIA CERTIFIED MAIL

COG OPERATING LLC

One Concho Center 600 W. Illinois Ave. Midland, TX 79701

RE: Jade 34-3 Fed Com 1BS 9H W/2 W/2, Section 34: T19S-R33E W/2 W/2, Section 3: T20S-R33E Lea County, New Mexico

To whom it may concern,

Chisholm Energy Operating, LLC ("Chisholm") hereby proposes the drilling of a horizontal 1st Bone Spring well to TVD of approximately 9,246' and a MD of approximately 19,200'.

Approximate surface hole locations:

At a legal location in Unit D, Sec. 34-T19S-R33E

Approximate bottom hole locations:

At a legal location in Unit M, Sec. 3-T20S-R33E

Chisholm is proposing to drill this well under the terms of a modified 1989 AAPL form Operating Agreement covering the W/2 of Section 3, T20S-R33E and W/2 of Section 34, T19S-R33E, Lea Co., New Mexico. Said Operating Agreement will be made available for your review upon request and contains the following general provision.

- 100/300 Non-consenting penalty
- \$7,500/\$750 Drilling and Production Rate
- Chisholm Energy Operating, LLC named as Operator

Enclosed is our Authority for Expenditure ("AFEs").

Please indicate your election in the space provided below and return one copy of this letter to the undersigned. If you elect to participate under this well proposal, please sign and return one copy of the AFE.

Feel free to call or email me to further discuss our proposal.

Chisholm Energy Operating, LLC

Luke Shelton Senior Landman Ishelton@chisholmenergy.com 817-953-0359

817-95	3-0359
Enclos	ures
	Elect to participate in the drilling of the Jade 34-3 Fed Com 1BS 9H.
	Elect to farmout/assign our interest in the Jade 34-3 Fed Com 1BS 9H.
cog o	PERATING LLC
Ву:	
Name:	
Title:	
Data:	



VIA CERTIFIED MAIL

COG OPERATING LLC

One Concho Center 600 W. Illinois Ave. Midland, TX 79701

RE: Jade 34-3 Fed Com 1BS 10H E/2 W/2, Section 34: T19S-R33E E/2 W/2, Section 3: T20S-R33E Lea County, New Mexico

To whom it may concern,

Chisholm Energy Operating, LLC ("Chisholm") hereby proposes the drilling of a horizontal 1st Bone Spring well to TVD of approximately 9,246' and a MD of approximately 19,200'.

Approximate surface hole locations:

At a legal location in Unit C, Sec. 34-T19S-R33E

Approximate bottom hole locations:

At a legal location in Unit N, Sec. 3-T20S-R33E

Chisholm is proposing to drill this well under the terms of a modified 1989 AAPL form Operating Agreement covering the W/2 of Section 3, T20S-R33E and W/2 of Section 34, T19S-R33E, Lea Co., New Mexico. Said Operating Agreement will be made available for your review upon request and contains the following general provision.

- 100/300 Non-consenting penalty
- \$7,500/\$750 Drilling and Production Rate
- Chisholm Energy Operating, LLC named as Operator

Enclosed is our Authority for Expenditure ("AFEs").

Please indicate your election in the space provided below and return one copy of this letter to the undersigned. If you elect to participate under this well proposal, please sign and return one copy of the AFE.

Feel free to call or email me to further discuss our proposal.

Chisholm Energy Operating, LLC

Luke Shelton Senior Landman Ishelton@chisholmenergy.com 817-953-0359

317-953-0359	
inclosures	
Elect to participate in the drilling of the Jade 34-3 Fed Com 1BS 10H.	
Elect to farmout/assign our interest in the Jade 34-3 Fed Com 1BS 10	01
COG OPERATING LLC	
y:	
Jame: "itle:	
Date:	

	Name	Address	Attention	Proposal Date	Tracking Number	Green Card	Contact	Comments	wi
1	COG OPERATING LLC/CONOCO PHILLIPS	One Concho Center 600 W. Illinois Ave. Midland, TX 79701	Attn: Outside Operated Properties	2/9/21	7018 1830 0001 3777 7989	2/22/21	Baylor Mitchell baylor.mitchell@conocophillips.com 432-253-9745	2/22/21-Email from Baylor Mitchell at COP requesting WI/NRI 3/20/21-Sent JOA by request	0.15005623
2	FR ENERGY, LLC	2 Greenway Plaza Houston, TX 77046	Attn: Land Department	2/9/21	7018 1830 0001 3777 8016	2/13/21	Vanessa Peace vpeace@fortunaresourcesllc.com 281-404-4441	2/23/21-Email from Vanessa Peace requesting WI/NRI 3/2/21-Elected to Participate- No JOA 3/2/21-Sent JOA	0.10995877
3	LEGACY RESERVES OPERATING, LP	P.O. Box 207418 Dallas, TX 75320-7418	Attn: Land Department	2/9/21	7018 1830 0001 3777 8023	2/12/21	Michael Owen mowen@legacyreserves.com 432-689-5208	2/26/21- Email requesting info, new management may want to trade out 3/3/21- Executed CA regarding shape exchange for trade purposes Multiple trades options in review	0.07309759
4	DEVON ENERGY PRODUCTION, L.P.	333 West Sheridan Oklahoma City, OK 73102-5015	Attn: Land Department	2/9/21	7018 1830 0001 3777 8047	2/11/21	Kirby Foster Hurd kirby.fosterhurd@dvn.com	2/17/21-Email from Kirby Foster Hurd requesting WI/NRI and FO offer, made offer to purchase	0.05997751
5	EOG RESOURCES, INC.	P.O. Box 2267 Midland, TX 79702	Attn: Land Department	2/9/21	7018 1830 0001 3777 8078	2/11/21	Chris Leyendecker chris_leyendecker@eogresources.com 432-686-3673	2/11/21-Email from Chris Leyendecker with multiple questions, curious about JOA, I requested Phil to review 3/22-Would like to trade out, involving Hanson 13 Trade under review by EOG	0.04657982
6	MARATHON OIL PERMIAN, LLC	5555 San Felipe Houston, TX 77056	Attn: Land Department	2/9/21	7018 1830 0001 3777 8054	2/22/21		No response	0.03748594
7	SHACKLEFORD OIL COMPANY	11417 W. County Rd. 33 Midland, TX 79707	Attn: Land Department	3/1/21	7018 1830 0001 3777 7811		Brady Shackelford bradyshackelford@sbcglobal.net	4/16-Phone conversation and proposals and notices sent, updated address	0.03498688
8	TAP ROCK RESOURCES, LLC	523 Park Point Drive, Ste. 200 Golden, CO 80401	Attn: Land Department	2/9/21	7018 1830 0001 3777 8108	2/13/21	Erica Hixson ehixson@taprk.com 720-460-3316	2/17/21-Email from Erica Hixson with multiple requests 3/19-Would like to explore a trade 3/29-No great trade options, made offer to purchase	0.03121267
9	MARSHALL & WINSTON, INC.	P.O. Box 50880 Midland, TX 79710	Attn: Land Department	2/9/21	7018 1830 0001 3777 8061	2/11/21	Omar Sanchez osanchez@mar-win.com 432-684-7373	3/3-Verified interest, reviewing further 3/8- Election to participate, no JOA	0.01749344
10	MURCHISON OIL & GAS, LLC.	7250 Dallas Pkwy, Ste. 1400 Plano, TX 75024	Attn: Land Department	2/9/21	7018 1830 0001 3777 8085	2/11/21	Eric S. Buddenbohn ebuddenbohn@jdmii.com 469-573-6448	3/24-Elected to Participate, No JOA yet	0.00289954
11	MEC PETROLEUM CORP.	P.O. Box 11265 Midland, TX 79702		2/9/21	7018 1830 0001 3777 7996	2/16/21	Gary Causey gcausey@rocketmail.com 432-686-1059	2/19/21-Email/Phone with Gary Causey requesting WI/NRI, etc. 2/23/21-Email from Gary Causey with questions, requested signed CEH signature pages for JOA	0.00087467
12	TIMOTHY R. MACDONALD	3003 Paleo Point College Station, TX 77845		2/9/21	7018 1830 0001 3777 8009	2/11/21		3/3/21-Non-Consent	0.00075497
13	MAVERICK OIL & GAS CORPORATION	1001 W. Wall Street Midland, TX 79701-3383		2/9/21	7018 1830 0001 3777 8030	2/19/21		No response	0.00025687

	Name	Address	Attention	Proposal Date	Tracking Number	Green Card Received	Contact	Comments	WI
1	COG OPERATING LLC	One Concho Center 600 W. Illinois Ave. Midland, TX 79701	Attn: Outside Operated Properties	2/9/21	7018 1830 0001 3777 7989		Baylor Mitchell baylor.mitchell@conocophillips.com 432-253-9745	2/22/21-Email from Baylor Mitchell at COP requesting WI/NRI 3/20/21-Sent JOA by request	0.15001406
2	FR ENERGY, LLC	2 Greenway Plaza Houston, TX 77046	Attn: Land Department	2/9/21	7018 1830 0001 3777 8016	2/13/21	Vanessa Peace vpeace@fortunaresourceslkc.com 281-404-4441	2/23/21-Email from Vanessa Peace requesting WI/NRI 3/2/21-Elected to Participate- No JOA 3/2/21-Sent JOA	0.10998969
3	LEGACY RESERVES OPERATING, LP	P.O. Box 207418 Dallas, TX 75320-7418	Attn: Land Department	2/9/21	7018 1830 0001 3777 8023	2/12/21	Michael Owen mowen@legacyreserves.com 432-689-5208	2/26/21- Email requesting info, new management may want to trade out 3/3/21- Executed CA regarding shape exchange for trade purposes Multiple trades options in review	0.07311815
4	DEVON ENERGY PRODUCTION, L.P.	333 West Sheridan Oklahoma City, OK 73102-5015	Attn: Land Department	2/9/21	7018 1830 0001 3777 8047	2/11/21	Kirby Foster Hurd kirby.fosterhurd@dvn.com	2/17/21-Email from Kirby Foster Hurd requesting WI/NRI and FO offer, made offer to purchase	0.05999438
5	EOG RESOURCES, INC.	P.O. Box 2267 Midland, TX 79702	Attn: Land Department	2/9/21	7018 1830 0001 3777 8078	2/11/21	Chris Leyendecker chris_leyendecker@eogresources.com 432-686-3673	2/11/21-Email from Chris Leyendecker with multiple questions, curious about JOA, I requested Phil to review 3/22-Would like to trade out, involving Hanson 13 Trade under review by EOG	0.04654058
6	MARATHON OIL PERMIAN, LLC	5555 San Felipe Houston, TX 77056	Attn: Land Department	2/9/21	7018 1830 0001 3777 8054	2/22/21		No response	0.03749648
7	SHACKLEFORD OIL COMPANY	11417 W. County Rd. 33 Midland, TX 79707	Attn: Land Department	3/1/21	7018 1830 0001 3777 7811			4/16-Phone conversation and proposals and notices sent, updated address	0.03499672
8	TAP ROCK RESOURCES, LLC	523 Park Point Drive, Ste. 200 Golden, CO 80401	Attn: Land Department	2/9/21	7018 1830 0001 3777 8108	2/13/21	Erica Hixson ehixson@taprk.com 720-460-3316	2/17/21-Email from Erica Hixson with multiple requests 3/19-Would like to explore a trade 3/29-No great trade options, made offer to purchase	0.03122145
9	MARSHALL & WINSTON, INC.	P.O. Box 50880 Midland, TX 79710	Attn: Land Department	2/9/21	7018 1830 0001 3777 8061	2/11/21	Omar Sanchez osanchez@mar-win.com 432-684-7373	3/3-Verified interest, reviewing further 3/8- Election to participate, no JOA	0.01749836
10	MURCHISON OIL & GAS, LLC.	7250 Dallas Pkwy, Ste. 1400 Plano, TX 75024	Attn: Land Department	2/9/21	7018 1830 0001 3777 8085	2/11/21	Eric S. Buddenbohn ebuddenbohn@jdmii.com 469-573-6448	3/24-Elected to Participate, No JOA yet	0.00290035
11	MEC PETROLEUM CORP.	P.O. Box 11265 Midland, TX 79702		2/9/21	7018 1830 0001 3777 7996	2/16/21	Gary Causey gcausey@rocketmail.com 432-686-1059	2/19/21-Email/Phone with Gary Causey requesting WI/NRI, etc. 2/23/21-Email from Gary Causey with questions, requested signed CEH signature pages for JOA	0.00087492
12	TIMOTHY R. MACDONALD	3003 Paleo Point College Station, TX 77845		2/9/21	7018 1830 0001 3777 8009	2/11/21		3/3/21-Non-Consent	0.00075518
13	MAVERICK OIL & GAS CORPORATION	1001 W. Wall Street Midland, TX 79701-3383		2/9/21	7018 1830 0001 3777 8030	2/19/21		No response	0.00025695

6H and 10H- E2 W2
CHISHOLM ENERGY AGENT, INC.
TOTAL:

BEFORE THE OIL CONSERVATION DIVISION Santa Fe, New Mexico

Exhibit No. A4
Submitted by: Chisholm Energy Operating, LLC
Hearing Date: May 06, 2021
Case Nos. 21799-21800

STATE OF NEW MEXICO DEPARTMENT OF ENERGY, MINERALS AND NATURAL RESOURCES OIL CONSERVATION DIVISION

APPLICATIONS OF CHISHOLM ENERGY OPERATING, LLC FOR COMPULSORY POOLING, LEA COUNTY, NEW MEXICO.

CASE NOS. 21799, 21800

AFFIDAVIT OF JOSH KUHN

Josh Kuhn, of lawful age and being first duly sworn, declares as follows:

My name is Josh Kuhn. I work for Chisholm Energy Operating, LLC ("Chisholm") 1.

as a Geologist.

2. I have previously testified before the New Mexico Oil Conservation Division as an

expert witness in petroleum geology. My credentials as a petroleum geologist have been accepted

by the Division and made a matter of record.

3. I am familiar with the applications filed by Chisholm in these cases, and I have

conducted a geologic study of the lands in the subject areas.

4. In Case Nos. 21799 and 21800, Chisholm is targeting the Bone Spring formation.

5. Chisholm Exhibit D-1 shows project location maps depicting the sections

comprising the proposed standard horizontal spacing units in these cases in relation to the

surrounding area. The first map shows the proposed locations for the Jade 34-3 Fed Com 1BS

#9H and #10H wells, which will target the First Bone Spring interval within the formation. The

second map shows the proposed locations for the Jade 34-3 Fed Com 2BS #5H and #6H wells,

which will target the Second Bone Spring zone within the formation.

6. Chisholm Exhibit D-2 is a subsea structure map that I prepared on the top of the

First Bone Spring Sandstone. Within Sections 34 and 3, dashed lines reflect the approximate paths

BEFORE THE OIL CONSERVATION DIVISION

Santa Fe. New Mexico

of the proposed wellbores within each proposed spacing unit for the Jade 34-3 Fed Com 1BS #9H well and the Jade 34-3 Fed Com 1BS #10H that will target this interval. The contour interval is 50 feet. The structure map shows that the targeted interval is dipping gently to the southeast. The structure appears consistent in this section. I do not observe any faulting, pinchouts, or other geologic hazards to developing a horizontal well.

- 7. **Chisholm Exhibit D-3** is a subsea structure map that I prepared on the top of the Second Bone Spring Sandstone. Within Sections 34 and 3, dashed lines reflect the approximate paths of the proposed wellbores within each proposed spacing unit for the Jade 34-3 Fed Com 2BS #5H well and the Jade 34-3 Fed Com 2BS #6H well that will target this interval. The contour interval is 50 feet. The structure map shows that the targeted interval is dipping gently to the southeast. The structure appears consistent in this section. I do not observe any faulting, pinchouts, or other geologic hazards to developing a horizontal well.
- 8. **Chisholm Exhibits D-2** shows the location of four wells that were also used to construct a cross-section, depicted by the blue line from B to B', highlighting the First Bone Spring Sandstone. I consider these wells to be representative of the geology of the area.
- 9. Similarly, **Chisholm Exhibits D-3** also shows the location of the same four wells that were used to construct a cross-section, depicted by the blue line from A to A', highlighting the Second Bone Spring Sandstone. I consider these wells to be representative of the geology of the area.
- 10. Chisholm Exhibit D-4 is a stratigraphic cross section prepared by me for the four representative wells from B to B' highlighting the First Bone Spring Sandstone. The exhibit shows logs for gamma ray, resistivity, and porosity for the wells. The proposed targeted interval for the wells in the First Bone Spring Sandstone is labeled and depicted with a green shading. The logs in

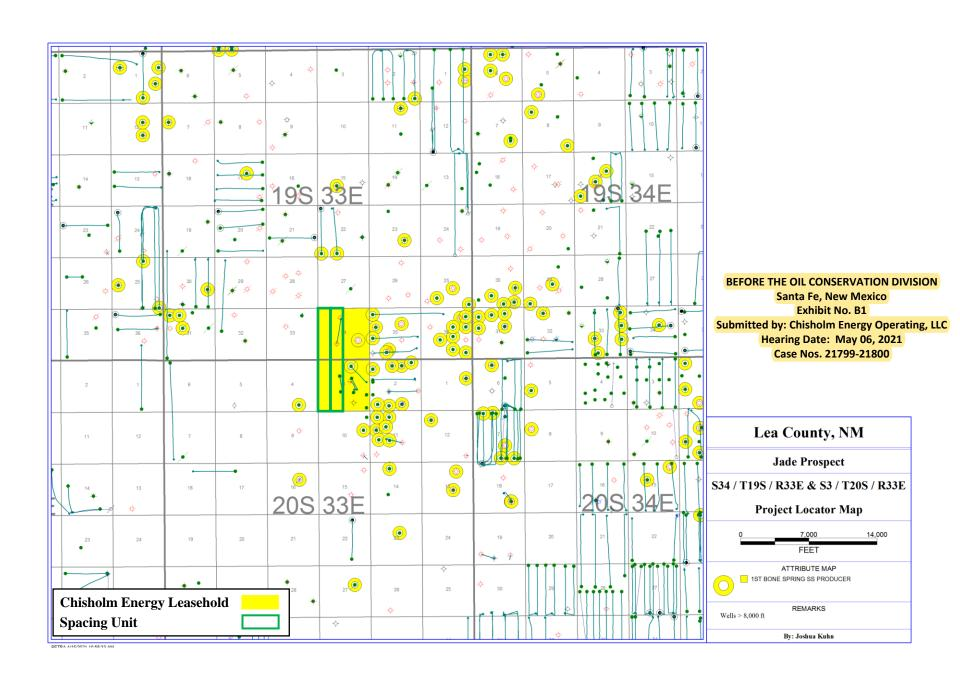
the cross-section demonstrate that the targeted interval is consistent in thickness, across the entire spacing unit.

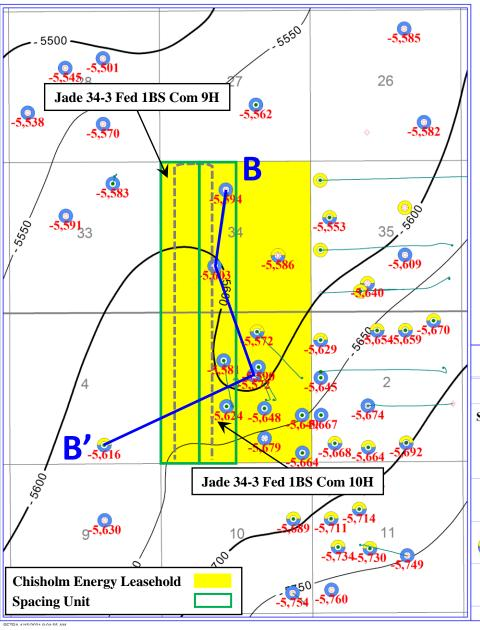
- 11. **Chisholm Exhibit D-5** is a stratigraphic cross section prepared by me for the same four wells from A to A' highlighting the Second Bone Spring Sandstone. The exhibit shows logs for gamma ray, resistivity, and porosity for the wells. The proposed targeted interval for the wells in the Second Bone Spring Sandstone is labeled and depicted with a green shading. The logs in the cross-section demonstrate that the targeted interval is consistent in thickness, across the entire spacing unit.
- 12. Based on my geologic study, I have not identified any geologic impediments to drilling horizontal wells in the area.
- 13. In my opinion, each tract comprising the proposed spacing unit will be productive and contribute more-or-less equally to production from the wellbore.
- 14. In my opinion, the stand-up orientation of the proposed wells is the preferred orientation for horizontal well development in this area and is appropriate to efficiently and effectively develop the subject acreage.
- 15. In my opinion, the granting of Chisholm application in this case is in the best interest of conservation, the prevention of waste, and protection of correlative rights.
- 16. **Chisholm Exhibits D-1 through D-5** were either prepared by me or compiled under my direction and supervision.

FURTHER AFFIANT SAYETH NOT.

JOSHKUHN

STATE OF TEXAS)
COUNTY OF TARRANT))
SUBSCRIBED and SV	WORN to before me this30+h day of April 2021 by Josh
Kuhn.	Jackin Soloma
	NOTARY PUBLIC
My Commission Expires:	JACKIE SOLOMON Notary Public, State of Texas Comm. Expires 06-12-2021
	Notary ID 1943188





BEFORE THE OIL CONSERVATION DIVISION Santa Fe, New Mexico

Exhibit No. B2

Submitted by: Chisholm Energy Operating, LLC

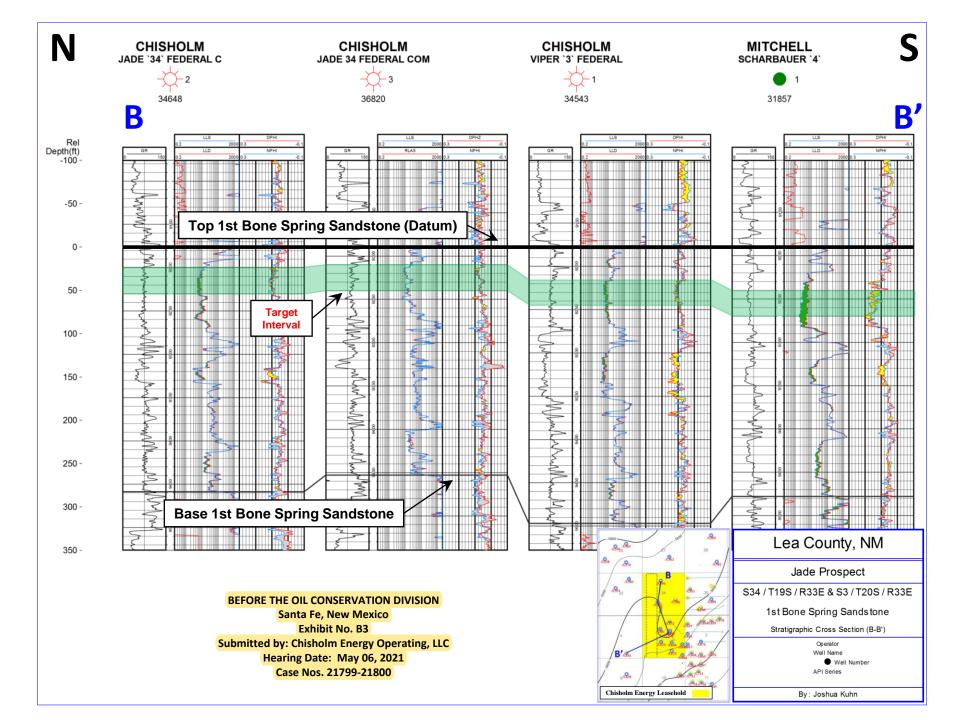
Hearing Date: May 06, 2021

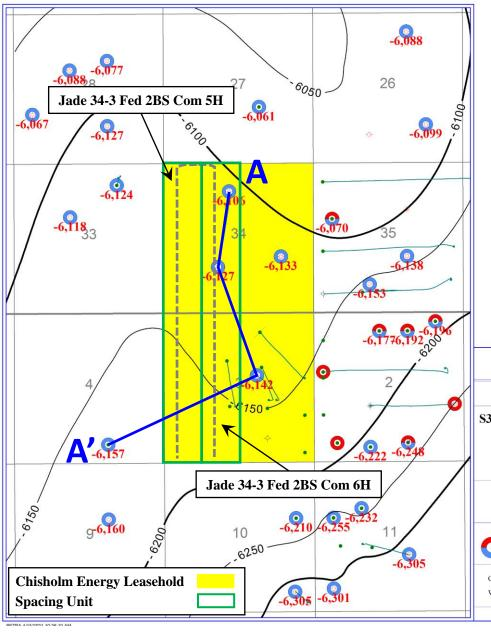
Case Nos. 21799-21800

Jade Prospect S34 / T19S / R33E & S3 / T20S / R33E Top 1st Bone Spring Sandstone Subsea Structure Map O 2,500 5,000 FEET ATTRIBUTE MAP 1ST BONE SPRING SS PRODUCER TOP 1ST BONE SPRING SS PICK REMARKS

By: Joshua Kuhn

Contour Interval: 50 ft Wells > 8,000 ft





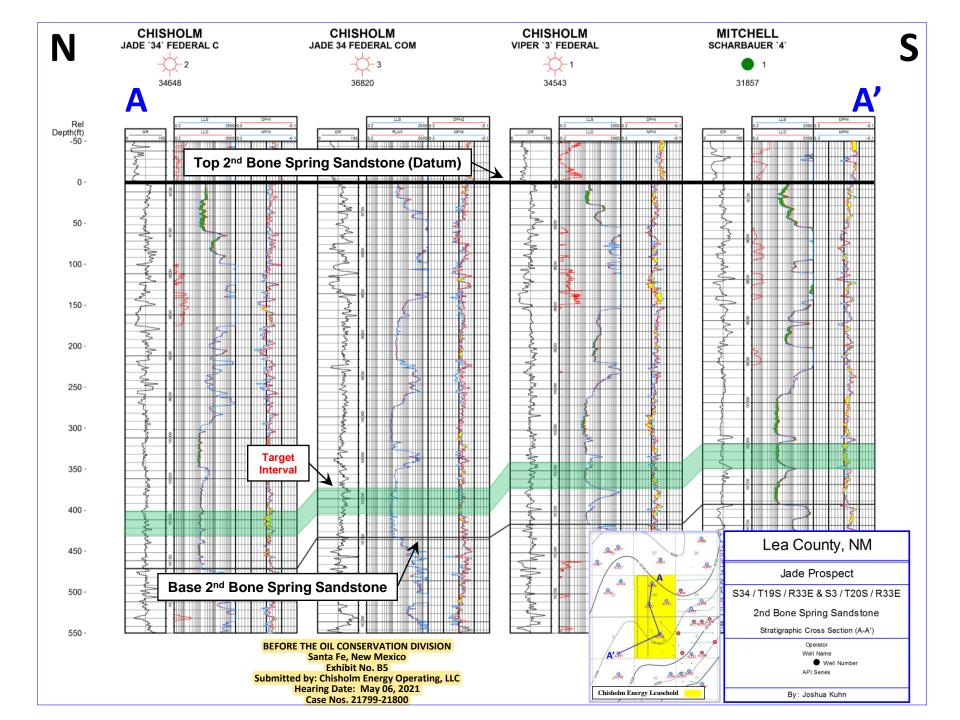
BEFORE THE OIL CONSERVATION DIVISION

Santa Fe, New Mexico Exhibit No. B4

Submitted by: Chisholm Energy Operating, LLC
Hearing Date: May 06, 2021

Case Nos. 21799-21800





COMPULSORY POOLING APPLICATION CHECKLIST

ALL INFORMATION IN THE APPLICATION MUST BE SUPPORTED BY SIGNED AFFIDAVITS

Case: 21799	APPLICANT'S RESPONSE					
Date: May 6, 2021						
Applicant	Chisholm Energy Operating, LLC					
Designated Operator & OGRID (affiliation if applicable)	Chisholm Energy Operating, LLC (OGRID No. 327137)					
Applicant's Counsel:	Holland & Hart LLP					
Case Title:	APPLICATION OF CHISHOLM ENERGY OPERATING, LLC FOR COMPULSORY POOLING, LEA COUNTY, NEW MEXICO					
Entries of Appearance/Intervenors:	EOG Resources, Inc.; Tap Rock Resources; COG Operating LLC					
Well Family	Jade 34-3 Fed Com wells					
Formation/Pool						
Formation Name(s) or Vertical Extent:	Bone Spring					
Primary Product (Oil or Gas):	Oil					
Pooling this vertical extent:	N/A					
Pool Name and Pool Code:	Teas; Bone Spring (Pool Code 58960)					
Well Location Setback Rules:	Standard					
Spacing Unit Size:	320-acres					
Spacing Unit						
Type (Horizontal/Vertical)	Horizontal					
Size (Acres)	320-acres					
Building Blocks:	Quarter-Quarter sections					
Orientation:	North-South					
Description: TRS/County	W/2 W/2 of Section 34, Township 19 South, Range 33 East and the W/2 W/2 of Section 3, Township 20 South, Range 33 East, NMPM, Lea County, New Mexico					
Standard Horizontal Well Spacing Unit (Y/N), If No, describe	Yes					
Other Situations						
Depth Severance: Y/N. If yes, description	No					
Proximity Tracts: If yes, description	No					
Proximity Defining Well: if yes, description	N/A					
Applicant's Ownership in Each Tract	Exhibit A-2					
Well(s)	BEFORE THE OIL CONSERVATION DIVISION					
Name & API (if assigned), surface and bottom hole location, footages, completion target, orientation, completion status (standard or non-standard)	Santa Fe, New Mexico Exhibit No. C Submitted by: Chisholm Energy Operating, LLC Hearing Date: May 06, 2021 Case Nos. 21799-21800					

F	1 1 00 0 T 10 0 000 UT 1 1 1 1 1 1 1 1 1 1 1 1 1 1 1 1 1 1
Well #1	Jade 34-3 Fed Com 2BS #5H well, API No. 30-025-pending SHL:120' FNL & 1265' FWL (Unit D) of Sec. 34, T19S, R33E
	BHL:100' FSL & 510' FWL (Unit M) of Sec. 3, T20S, R33E
	Completion Target: Bone Spring formation
	Well Orientation:North to South Completion Location expected to be:Standard
Well #2	Jade 34-3 Fed Com 1BS #9H well, API No. 30-025-pending
WCII 112	SHL:120' FNL & 1365' FWL (Unit C) of Sec. 34, T195, R33E BHL:100' FSL & 510' FWL (Unit M) of Sec. 3, T205, R33E
	Completion Target: Bone Spring formation Well Orientation:North to South
	Completion Location expected to be:Standard
Horizontal Well First and Last Take Points	See Exhibit A-1
Completion Target (Formation, TVD and MD)	See Exhibit A-3
AFE Capex and Operating Costs	
Drilling Supervision/Month \$	\$7,500
Production Supervision/Month \$	\$750
Justification for Supervision Costs	Exhibit A
Requested Risk Charge	200%
Notice of Hearing	
Proposed Notice of Hearing	Exhibit D
Proof of Mailed Notice of Hearing (20 days before hearing)	Exhibit E
Proof of Published Notice of Hearing (10 days before hearing)	Exhibit F
Ownership Determination	
Land Ownership Schematic of the Spacing Unit	Exhibit A-2
Tract List (including lease numbers and owners)	Exhibit A-2
Pooled Parties (including ownership type)	Exhibit A-2
Unlocatable Parties to be Pooled	Exhibit C
Ownership Depth Severance (including percentage above &	
below)	N/A
Joinder	
Sample Copy of Proposal Letter	Exhibit A-3
List of Interest Owners (ie Exhibit A of JOA)	Exhibit A-2
Chronology of Contact with Non-Joined Working Interests	Exhibit A-4
Overhead Rates In Proposal Letter	Exhibit A-3
Cost Estimate to Drill and Complete	Exhibit A-3
Cost Estimate to Equip Well	Exhibit A-3

Cost Estimate for Production Facilities	Exhibit A-3
Geology	
Summary (including special considerations)	Exhibit B
Spacing Unit Schematic	Exhibit B-2
Gunbarrel/Lateral Trajectory Schematic	Exhibit B-2 and Exhibit A-1
Well Orientation (with rationale)	Exhibit B
Target Formation	Exhibit B
HSU Cross Section	Exhibit B-3
Depth Severance Discussion	N/A
Forms, Figures and Tables	
C-102	Exhibit A-1
Tracts	Exhibit A-2
Summary of Interests, Unit Recapitulation (Tracts)	Exhibit A-2
General Location Map (including basin)	Exhibit B-1
Well Bore Location Map	Exhibit A-1 and B-2
Structure Contour Map - Subsea Depth	Exhibit B-2
Cross Section Location Map (including wells)	Exhibit B-2
Cross Section (including Landing Zone)	Exhibit B-3
Additional Information	
Special Provisions/Stipulations	N/A
CERTIFICATION: I hereby certify that the information prov	vided in this checklist is complete and accurate.
Printed Name (Attorney or Party Representative):	Kaitlyn A. Luck
Signed Name (Attorney or Party Representative):	
Date:	4-May-21

COMPULSORY POOLING APPLICATION CHECKLIST

ALL INFORMATION IN THE APPLICATION MUST BE SUPPORTED BY SIGNED AFFIDAVITS

Case: 21799	APPLICANT'S RESPONSE		
Date: May 6, 2021			
Applicant	Chisholm Energy Operating, LLC		
Designated Operator & OGRID (affiliation if applicable)	Chisholm Energy Operating, LLC (OGRID No. 327137)		
Applicant's Counsel:	Holland & Hart LLP		
Case Title:	APPLICATION OF CHISHOLM ENERGY OPERATING, LLC FOR COMPULSORY POOLING, LEA COUNTY, NEW MEXICO		
Entries of Appearance/Intervenors:	EOG Resources, Inc.; Tap Rock Resources; COG Operating LLC		
Well Family	Jade 34-3 Fed Com wells		
Formation/Pool			
Formation Name(s) or Vertical Extent:	Bone Spring		
Primary Product (Oil or Gas):	Oil		
Pooling this vertical extent:	N/A		
Pool Name and Pool Code:	Teas; Bone Spring (Pool Code 58960)		
Well Location Setback Rules:	Standard		
Spacing Unit Size:	320-acres		
Spacing Unit			
Type (Horizontal/Vertical)	Horizontal		
Size (Acres)	320-acres		
Building Blocks:	Quarter-Quarter sections		
Orientation:	North-South		
Description: TRS/County	W/2 W/2 of Section 34, Township 19 South, Range 33 East and the W/2 W/2 of Section 3, Township 20 South, Range 33 East, NMPM, Lea County, New Mexico		
Standard Horizontal Well Spacing Unit (Y/N), If No, describe	Yes		
Other Situations			
Depth Severance: Y/N. If yes, description	No		
Proximity Tracts: If yes, description	No		
Proximity Defining Well: if yes, description	N/A		
Applicant's Ownership in Each Tract	Exhibit A-2		
Well(s)			
Name & API (if assigned), surface and bottom hole location, footages, completion target, orientation, completion status (standard or non-standard)			

	L L CART LE CORUNE II ADIAL CO COST. II
Well #1	Jade 34-3 Fed Com 2BS #6H well, API No. 30-025-pending SHL:120' FNL & 1295' FWL (Unit D) of Sec. 34, T195, R33E
	BHL:100' FSL & 1830' FWL (Unit M) of Sec. 3, T20S, R33E
	Completion Target: Bone Spring formation
	Well Orientation:North to South Completion Location expected to be:Standard
Well #2	Jade 34-3 Fed Com 1BS #10H well, API No. 30-025-pending
WCII 112	SHL:120' FNL & 1395' FWL (Unit C) of Sec. 34, T195, R33E BHL:100' FSL & 1830' FWL (Unit N) of Sec. 3, T205, R33E
	Completion Target: Bone Spring formation Well Orientation:North to South
	Completion Location expected to be:Standard
Horizontal Well First and Last Take Points	See Exhibit A-1
Completion Target (Formation, TVD and MD)	See Exhibit A-3
AFE Capex and Operating Costs	
Drilling Supervision/Month \$	\$7,500
Production Supervision/Month \$	\$750
Justification for Supervision Costs	Exhibit A
Requested Risk Charge	200%
Notice of Hearing	
Proposed Notice of Hearing	Exhibit D
Proof of Mailed Notice of Hearing (20 days before hearing)	Exhibit E
Proof of Published Notice of Hearing (10 days before hearing)	Exhibit F
Ownership Determination	
Land Ownership Schematic of the Spacing Unit	Exhibit A-2
Tract List (including lease numbers and owners)	Exhibit A-2
Pooled Parties (including ownership type)	Exhibit A-2
Unlocatable Parties to be Pooled	Exhibit C
Ownership Depth Severance (including percentage above &	
below)	N/A
Joinder	
Sample Copy of Proposal Letter	Exhibit A-3
List of Interest Owners (ie Exhibit A of JOA)	Exhibit A-2
Chronology of Contact with Non-Joined Working Interests	Exhibit A-4
Overhead Rates In Proposal Letter	Exhibit A-3
Cost Estimate to Drill and Complete	Exhibit A-3
Cost Estimate to Equip Well	Exhibit A-3

Cost Estimate for Production Facilities	Exhibit A-3
Geology	
Summary (including special considerations)	Exhibit B
Spacing Unit Schematic	Exhibit B-2
Gunbarrel/Lateral Trajectory Schematic	Exhibit B-2 and Exhibit A-1
Well Orientation (with rationale)	Exhibit B
Target Formation	Exhibit B
HSU Cross Section	Exhibit B-3
Depth Severance Discussion	N/A
Forms, Figures and Tables	
C-102	Exhibit A-1
Tracts	Exhibit A-2
Summary of Interests, Unit Recapitulation (Tracts)	Exhibit A-2
General Location Map (including basin)	Exhibit B-1
Well Bore Location Map	Exhibit A-1 and B-2
Structure Contour Map - Subsea Depth	Exhibit B-2
Cross Section Location Map (including wells)	Exhibit B-2
Cross Section (including Landing Zone)	Exhibit B-3
Additional Information	
Special Provisions/Stipulations	N/A
CERTIFICATION: I hereby certify that the information prov	vided in this checklist is complete and accurate.
Printed Name (Attorney or Party Representative):	Kaitlyn A. Luck
Signed Name (Attorney or Party Representative):	
Date:	4-May-21

STATE OF NEW MEXICO ENERGY, MINERALS AND NATURAL RESOURCES DEPARTMENT OIL CONSERVATION DIVISION

APPLICATION OF CHISHOLM ENERGY OPERATING, LLC FOR COMPULSORY POOLING, LEA COUNTY, NEW MEXICO.

CASE NO. <u>21799</u>

APPLICATION

Chisholm Energy Operating, LLC ("Applicant" or "Chisholm") (OGRID No. 372137),

through its undersigned attorneys, hereby files this application with the Oil Conservation Division

pursuant to the provisions of NMSA 1978, § 70-2-17, for an order pooling all uncommitted

interests in the Bone Spring formation underlying a standard 320.12-acre, more or less, horizontal

spacing unit comprised of the W/2 W/2 of Section 34, Township 19 South, Range 33 East, and the

W/2 W/2 of Section 3, Township 20 South, Range 33 East, NMPM, Lea County, New Mexico. In

support of its application, Chisholm states:

1. Applicant is a working interest owner in the proposed horizontal spacing unit and

has the right to drill thereon.

2. Applicant seeks to dedicate the above-referenced horizontal spacing unit to the

following proposed initial wells:

(1) Jade 34-3 Fed Com 2BS #5H well to be horizontally drilled from a surface location in

the NE/4 NW/4 (Unit C) of Section 34 to a bottom hole location in the SW/4 SW/4 (Unit

M) of Section 3; and

(2) Jade 34-3 Fed Com 1BS #9H well to be horizontally drilled from a surface location

in the NW/4 NW/4 (Unit D) of Section 34 to a bottom hole location in the SW/4 SW/4

(Unit M) of Section 3.

BEFORE THE OIL CONSERVATION DIVISION Santa Fe, New Mexico Exhibit No. D

Submitted by: Chisholm Energy Operating, LLC Hearing Date: May 06, 2021

Case Nos. 21799-21800

- 3. The completed intervals of the proposed wells will comply with Statewide setbacks for oil wells.
- 4. Applicant has sought and been unable to obtain voluntary agreement for the development of these lands from all the working interest owners in the subject spacing unit.
- 5. The pooling of interests will avoid the drilling of unnecessary wells, will prevent waste, and will protect correlative rights.
- 6. In order to permit Applicant to obtain its just and fair share of the oil and gas underlying the subject lands, all uncommitted interests in this horizontal spacing unit should be pooled, and Applicant should be designated the operator of the proposed horizontal wells and spacing unit.

WHEREFORE, Applicant requests that this application be set for hearing before an Examiner of the Oil Conservation Division on April 8, 2021, and, after notice and hearing as required by law, the Division enter an order:

- A. Pooling all uncommitted interests in the horizontal spacing unit;
- B. Designating Applicant operator of this horizontal spacing unit and the horizontal wells to be drilled thereon;
- C. Authorizing Applicant to recover its costs of drilling, equipping, and completing the wells;
- D. Approving the actual operating charges and costs of supervision while drilling and after completion, together with a provision adjusting the rates pursuant to the COPAS accounting procedures; and

E. Imposing a 200% charge for the risk assumed by Applicant in drilling and completing the well against any working interest owner who does not voluntarily participate in the drilling of the wells.

Respectfully submitted,

HOLLAND & HART LLP

By:

Michael H. Feldewert
Adam G. Rankin
Julia Broggi
Kaitlyn A. Luck
Post Office Box 2208
Santa Fe, New Mexico 87504-2208
(505) 988-4421
(505) 983-6043 Facsimile
mfeldewert@hollandhart.com
agrankin@hollandhart.com
jbroggi@hollandhart.com

ATTORNEYS FOR CHISHOLM ENERGY OPERATING, LLC

kaluck@hollandhart.com

STATE OF NEW MEXICO ENERGY, MINERALS AND NATURAL RESOURCES DEPARTMENT OIL CONSERVATION DIVISION

APPLICATION OF CHISHOLM ENERGY OPERATING, LLC FOR COMPULSORY POOLING, LEA COUNTY, NEW MEXICO.

CASE NO. 21800

APPLICATION

Chisholm Energy Operating, LLC ("Applicant" or "Chisholm") (OGRID No. 372137), through its undersigned attorneys, hereby files this application with the Oil Conservation Division pursuant to the provisions of NMSA 1978, § 70-2-17, for an order pooling all uncommitted interests in the Bone Spring formation underlying a standard 320.03-acre, more or less, horizontal spacing unit comprised of the E/2 W/2 of Section 34, Township 19 South, Range 33 East, and the E/2 W/2 of Section 3, Township 20 South, Range 33 East, NMPM, Lea County, New Mexico. In support of its application, Chisholm states:

- 1. Applicant is a working interest owner in the proposed horizontal spacing unit and has the right to drill thereon.
- 2. Applicant seeks to dedicate the above-referenced horizontal spacing unit to the following proposed initial wells: (1) the **Jade 34-3 Fed Com 2BS #6H well**, and (2) **Jade 34-3 Fed Com 1BS #10H well**, both of which are to be horizontally drilled from a common surface location in the NE/4 NW/4 (Unit C) of Section 34 to bottom hole locations in the SE/4 SW/4 (Unit N) of Section 3.
- 3. The completed intervals of the proposed wells will comply with Statewide setbacks for oil wells.

- 4. Applicant has sought and been unable to obtain voluntary agreement for the development of these lands from all the working interest owners in the subject spacing unit.
- 5. The pooling of interests will avoid the drilling of unnecessary wells, will prevent waste, and will protect correlative rights.
- 6. In order to permit Applicant to obtain its just and fair share of the oil and gas underlying the subject lands, all uncommitted interests in this horizontal spacing unit should be pooled, and Applicant should be designated the operator of the proposed horizontal wells and spacing unit.

WHEREFORE, Applicant requests that this application be set for hearing before an Examiner of the Oil Conservation Division on April 8, 2021, and, after notice and hearing as required by law, the Division enter an order:

- A. Pooling all uncommitted interests in the horizontal spacing unit;
- B. Designating Applicant operator of this horizontal spacing unit and the horizontal wells to be drilled thereon;
- C. Authorizing Applicant to recover its costs of drilling, equipping, and completing the wells;
- D. Approving the actual operating charges and costs of supervision while drilling and after completion, together with a provision adjusting the rates pursuant to the COPAS accounting procedures; and
- E. Imposing a 200% charge for the risk assumed by Applicant in drilling and completing the well against any working interest owner who does not voluntarily participate in the drilling of the wells.

Respectfully submitted,

HOLLAND & HART LLP

By:

Michael H. Feldewert
Adam G. Rankin
Julia Broggi
Kaitlyn A. Luck
Post Office Box 2208
Santa Fe, New Mexico 87504-2208
(505) 988-4421
(505) 983-6043 Facsimile
mfeldewert@hollandhart.com
agrankin@hollandhart.com
jbroggi@hollandhart.com
kaluck@hollandhart.com

ATTORNEYS FOR CHISHOLM ENERGY OPERATING, LLC

STATE OF NEW MEXICO DEPARTMENT OF ENERGY, MINERALS AND NATURAL RESOURCES OIL CONSERVATION DIVISION

APPLICATIONS OF CHISHOLM ENERGY OPERATING, LLC FOR COMPULSORY POOLING, LEA COUNTY, NEW MEXICO.

CASE NOS. 21799, 21800

AFFIDAVIT

STATE OF NEW MEXICO)
•) ss.
COUNTY OF SANTA FE)

Kaitlyn A. Luck, attorney in fact and authorized representative of Chisholm Energy Operating, LLC, the Applicant herein, being first duly sworn, upon oath, states that the above-referenced Applications have been provided under the notice letters and proof of receipts attached hereto.


Kaitlyn A. Luck

Notary Public

SUBSCRIBED AND SWORN to before me this 4th day of May, 2021 by Kaitlyn A. Luck.

My Commission Expires:

January 28, 2023



BEFORE THE OIL CONSERVATION DIVISION Santa Fe, New Mexico

Exhibit No. E
Submitted by: Chisholm Energy Operating,
LLC Hearing Date: May 06, 2021
Case Nos. 21799-21800



Michael H. Feldewert **Phone** (505) 988-4421 **Fax** (505) 983-6043 mfeldewert@hollandhart.com

March 19, 2021

VIA CERTIFIED MAIL CERTIFIED RECEIPT REQUESTED

TO: ALL INTEREST OWNERS SUBJECT TO POOLING PROCEEDINGS

Application of Chisholm Energy Operating LLC for compulsory pooling, Lea Re:

County, New Mexico.

Jade 34-3 Fed Com 2BS #5H well & Jade 34-3 Fed Com 1BS #9H well

Ladies & Gentlemen:

This letter is to advise you that Chisholm Energy Operating, LLC has filed the enclosed application with the New Mexico Oil Conservation Division.

During the COVID-19 Pubic Health Emergency, state buildings are closed to the public and hearings will be conducted remotely. The hearing will be conducted on April 8, 2021 beginning at 8:15 a.m. To participate in the electronic hearing, see the instructions posted **OCD** Hearings website: http://www.emnrd.state.nm.us/OCD/announcements.html.

You are not required to attend this hearing, but as an owner of an interest that may be affected by this application, you may appear and present testimony. Failure to appear at that time and become a party of record will preclude you from challenging the matter at a later date. Parties appearing in cases are required by Division Rule 19.15.4.13.B to file a Pre-hearing Statement four business days in advance of a scheduled hearing. This statement must be filed online or in person at the Division's Santa Fe office and should include: the names of the parties and their attorneys; a concise statement of the case; the names of all witnesses the party will call to testify at the hearing; the approximate time the party will need to present its case; and identification of any procedural matters that are to be resolved prior to the hearing.

If you have any questions about this matter, please contact Luke Shelton at (817) 953-0359, or lshelton@chisholmenergy.com.

Sincerely,

Michael H. Feldewert

rusto allers

ATTORNEY FOR CHISHOLM ENERGY OPERATING, LLC

Montana



Michael H. Feldewert **Phone** (505) 988-4421 **Fax** (505) 983-6043 mfeldewert@hollandhart.com

March 19, 2021

VIA CERTIFIED MAIL CERTIFIED RECEIPT REQUESTED

TO: ALL INTEREST OWNERS SUBJECT TO POOLING PROCEEDINGS

Re: Application of Chisholm Energy Operating LLC for compulsory pooling, Lea

County, New Mexico.

Jade 34-3 Fed Com 2BS #6H well & Jade 34-3 Fed Com 1BS #10H well

Ladies & Gentlemen:

This letter is to advise you that Chisholm Energy Operating, LLC has filed the enclosed application with the New Mexico Oil Conservation Division.

During the COVID-19 Pubic Health Emergency, state buildings are closed to the public and hearings will be conducted remotely. The hearing will be conducted on April 8, 2021 beginning at 8:15 a.m. To participate in the electronic hearing, see the instructions posted on the **OCD** Hearings website: http://www.emnrd.state.nm.us/OCD/announcements.html.

You are not required to attend this hearing, but as an owner of an interest that may be affected by this application, you may appear and present testimony. Failure to appear at that time and become a party of record will preclude you from challenging the matter at a later date. Parties appearing in cases are required by Division Rule 19.15.4.13.B to file a Pre-hearing Statement four business days in advance of a scheduled hearing. This statement must be filed online or in person at the Division's Santa Fe office and should include: the names of the parties and their attorneys; a concise statement of the case; the names of all witnesses the party will call to testify at the hearing; the approximate time the party will need to present its case; and identification of any procedural matters that are to be resolved prior to the hearing.

If you have any questions about this matter, please contact Luke Shelton at (817) 953-0359, or lshelton@chisholmenergy.com.

Sincerely,

Michael H. Feldewert

ATTORNEY FOR CHISHOLM ENERGY OPERATING, LLC

Montana



April 2, 2021

VIA CERTIFIED MAIL CERTIFIED RECEIPT REQUESTED

TO: ALL INTEREST OWNERS SUBJECT TO POOLING PROCEEDINGS

Application of Chisholm Energy Operating LLC for compulsory pooling, Lea Re:

County, New Mexico.

Jade 34-3 Fed Com 2BS #5H well & Jade 34-3 Fed Com 1BS #9H well

Ladies & Gentlemen:

This letter is to advise you that Chisholm Energy Operating, LLC has filed the enclosed application with the New Mexico Oil Conservation Division.

During the COVID-19 Pubic Health Emergency, state buildings are closed to the public and hearings will be conducted remotely. The hearing will be conducted on April 22, 2021 beginning at 8:15 a.m. To participate in the electronic hearing, see the instructions Hearings website: posted OCD http://www.emnrd.state.nm.us/OCD/announcements.html.

You are not required to attend this hearing, but as an owner of an interest that may be affected by this application, you may appear and present testimony. Failure to appear at that time and become a party of record will preclude you from challenging the matter at a later date. Parties appearing in cases are required by Division Rule 19.15.4.13.B to file a Pre-hearing Statement four business days in advance of a scheduled hearing. This statement must be filed online or in person at the Division's Santa Fe office and should include: the names of the parties and their attorneys; a concise statement of the case; the names of all witnesses the party will call to testify at the hearing; the approximate time the party will need to present its case; and identification of any procedural matters that are to be resolved prior to the hearing.

If you have any questions about this matter, please contact Luke Shelton at (817) 953-0359, or lshelton@chisholmenergy.com.

Sincerely.

ATTORNEY FOR CHISHOLM ENERGY OPERATING, LLC



April 2, 2021

VIA CERTIFIED MAIL CERTIFIED RECEIPT REQUESTED

TO: ALL INTEREST OWNERS SUBJECT TO POOLING PROCEEDINGS

Re: Application of Chisholm Energy Operating LLC for compulsory pooling, Lea

County, New Mexico.

Jade 34-3 Fed Com 2BS #6H well & Jade 34-3 Fed Com 1BS #10H well

Ladies & Gentlemen:

This letter is to advise you that Chisholm Energy Operating, LLC has filed the enclosed application with the New Mexico Oil Conservation Division.

During the COVID-19 Pubic Health Emergency, state buildings are closed to the public and hearings will be conducted remotely. The hearing will be conducted on April 22, 2021 beginning at 8:15 a.m. To participate in the electronic hearing, see instructions the posted the OCD Hearings website: on http://www.emnrd.state.nm.us/OCD/announcements.html.

You are not required to attend this hearing, but as an owner of an interest that may be affected by this application, you may appear and present testimony. Failure to appear at that time and become a party of record will preclude you from challenging the matter at a later date. Parties appearing in cases are required by Division Rule 19.15.4.13.B to file a Pre-hearing Statement four business days in advance of a scheduled hearing. This statement must be filed online or in person at the Division's Santa Fe office and should include: the names of the parties and their attorneys; a concise statement of the case; the names of all witnesses the party will call to testify at the hearing; the approximate time the party will need to present its case; and identification of any procedural matters that are to be resolved prior to the hearing.

If you have any questions about this matter, please contact Luke Shelton at (817) 953-0359, or lshelton@chisholmenergy.com.

Sincerely,

Adam G. Rankin

ATTORNEY FOR CHISHOLM ENERGY OPERATING, LLC

Montana



April 20, 2021

VIA CERTIFIED MAIL CERTIFIED RECEIPT REQUESTED

TO: ALL INTEREST OWNERS SUBJECT TO POOLING PROCEEDINGS

Re: Application of Chisholm Energy Operating LLC for compulsory pooling, Lea

County, New Mexico.

Jade 34-3 Fed Com 2BS #5H well & Jade 34-3 Fed Com 1BS #9H well

Ladies & Gentlemen:

This letter is to advise you that Chisholm Energy Operating, LLC has filed the enclosed application with the New Mexico Oil Conservation Division.

During the COVID-19 Pubic Health Emergency, state buildings are closed to the public and hearings will be conducted remotely. The hearing will be conducted on May 06, 2021 beginning at 8:15 a.m. To participate in the electronic hearing, see the instructions posted on the OCD Hearings website: http://www.emnrd.state.nm.us/OCD/announcements.html.

You are not required to attend this hearing, but as an owner of an interest that may be affected by this application, you may appear and present testimony. Failure to appear at that time and become a party of record will preclude you from challenging the matter at a later date. Parties appearing in cases are required by Division Rule 19.15.4.13.B to file a Pre-hearing Statement four business days in advance of a scheduled hearing. This statement must be filed online or in person at the Division's Santa Fe office and should include: the names of the parties and their attorneys; a concise statement of the case; the names of all witnesses the party will call to testify at the hearing; the approximate time the party will need to present its case; and identification of any procedural matters that are to be resolved prior to the hearing.

If you have any questions about this matter, please contact Luke Shelton at (817) 953-0359, or lshelton@chisholmenergy.com.

Sincerely,

Adam G. Rankin

ATTORNEY FOR CHISHOLM ENERGY OPERATING, LLC



April 20, 2021

<u>VIA CERTIFIED MAIL</u> <u>CERTIFIED RECEIPT REQUESTED</u>

TO: ALL INTEREST OWNERS SUBJECT TO POOLING PROCEEDINGS

Re: Application of Chisholm Energy Operating LLC for compulsory pooling, Lea

County, New Mexico.

Jade 34-3 Fed Com 2BS #6H well & Jade 34-3 Fed Com 1BS #10H well

Ladies & Gentlemen:

This letter is to advise you that Chisholm Energy Operating, LLC has filed the enclosed application with the New Mexico Oil Conservation Division.

During the COVID-19 Pubic Health Emergency, state buildings are closed to the public and hearings will be conducted remotely. The hearing will be conducted on May 06, 2021 beginning at 8:15 a.m. To participate in the electronic hearing, see the instructions posted on the OCD Hearings website: http://www.emnrd.state.nm.us/OCD/announcements.html.

You are not required to attend this hearing, but as an owner of an interest that may be affected by this application, you may appear and present testimony. Failure to appear at that time and become a party of record will preclude you from challenging the matter at a later date. Parties appearing in cases are required by Division Rule 19.15.4.13.B to file a Pre-hearing Statement four business days in advance of a scheduled hearing. This statement must be filed online or in person at the Division's Santa Fe office and should include: the names of the parties and their attorneys; a concise statement of the case; the names of all witnesses the party will call to testify at the hearing; the approximate time the party will need to present its case; and identification of any procedural matters that are to be resolved prior to the hearing.

If you have any questions about this matter, please contact Luke Shelton at (817) 953-0359, or lshelton@chisholmenergy.com.

Sincerely,

Adam G. Rankin

ATTORNEY FOR CHISHOLM ENERGY OPERATING, LLC

Montana

Nevada

New Mexico

Chisholm - Jade 5H, 9H, 6H, 10H Case Nos. 21799 21800 Postal Delivery Report 3-19

TrackingNo	ToName	DeliveryAddress	City	State	Zip	USPS_Status
	W. B. Strange, Moncia Haufler, And Cheri					
	Futch, Co-Trustees Of The Charles E. Strange					Your item was delivered at 4:47 pm on March 29, 2021
9414811898765898552994	1976 Trust No. 1	PO Box 3066	Ocala	FL	34478-3066	in OCALA, FL 34478.
						This is a reminder to arrange for redelivery of your
9414811898765898552376	SES Investments, Ltd.	PO Box 10886	Midland	TX	79702-7886	item or your item will be returned to sender.
						Your item was delivered at 10:38 am on March 30,
9414811898765898552024	Jareed Partner, Ltd.	PO Box 51451	Midland	TX	79710-1451	2021 in MIDLAND, TX 79705.
	·					Your item was delivered at 12:15 pm on March 30,
9414811898765898552413	Paul R. Barwis	PO Box 230	Midland	TX	79702-0230	2021 in MIDLAND, TX 79701.
						Your item was delivered to the front desk, reception
		2101 Cedar Springs Rd				area, or mail room at 10:36 am on March 23, 2021 in
9414811898765898552437	Kingdom Investments, Limited	Ste 600	Dallas	TX	75201-1591	DALLAS, TX 75201.
3 11 10110307 03030332 137	I I I I I I I I I I I I I I I I I I I	0.000	Danas	174	73201 1331	Your item was delivered to the front desk, reception
						area, or mail room at 12:19 pm on March 24, 2021 in
9414811898765898552505	Kimbell Royalty Holdings, LLC	777 Taylor St Ste 810	Fort Worth	TX	76102-4936	FORT WORTH, TX 76102.
5414011030703030332303	Initial Hoyalty Holalings, Ele	777 Taylor St Stc S10	TOTE WOTEH	17	70102 4330	This is a reminder to arrange for redelivery of your
9414811898765898552536	Michael I Petraitis	PO Box 10886	Midland	TX	79702-7886	item or your item will be returned to sender.
5414011050705050552550	Wildiaci 3. i Ciratis	1 O BOX 10000	Iviidiand	17	73702 7000	item of your item will be returned to sender.
						Your item was delivered to an individual at the address
9414811898765898550228	Darron Brintz	223 W Wall St Ste 900	Midland	TX	70701 4567	at 2:19 pm on March 26, 2021 in MIDLAND, TX 79701.
9414611696763696330226	Darren Filitz	223 W Wall St Ste 900	IVIIUIAIIU	17	79701-4507	at 2.19 pill oil March 20, 2021 ill MidLAND, 1X 79701.
						Vour package is moving within the LICES network and
		200 N. Lavaina Ct Cta				Your package is moving within the USPS network and
244444000765000550040	December of December 1	200 N Loraine St Ste			70704 4765	is on track to be delivered to its final destination. It is
9414811898765898550242	Penwell Employee Royalty Pool	1550	Midland	TX	79701-4765	currently in transit to the next facility.
	Cornerstone Family Trust Dated June 9, 2006		_			Your item was delivered at 11:13 am on March 27,
9414811898765898550273	John Kyle Thoma, Trustee	PO Box 558	Peyton	СО	80831-0558	2021 in PEYTON, CO 80831.
						Your item was picked up at the post office at 12:13 pm
9414811898765898550860	Crownrock Minerals, LP	PO Box 51933	Midland	TX	79710-1933	on March 26, 2021 in MIDLAND, TX 79710.
						Your item was delivered to the front desk, reception
		2100 McKinney Ave				area, or mail room at 11:47 am on March 23, 2021 in
9414811898765898552932	Wing Resources IV, LLC	Ste 1540	Dallas	TX	75201-2140	DALLAS, TX 75201.
						Your item was delivered at 3:51 pm on April 7, 2021 in
9414811898765898550846	Rave Energy, Inc. D/B/A/Gep III	PO Box 3087	Houston	TX	77253-3087	HOUSTON, TX 77002.
		7250 Dallas Pkwy Ste				Your item was delivered to the front desk, reception
		1400 Legacy Tower				area, or mail room at 12:04 pm on March 25, 2021 in
9414811898765898550877	J.D. Murchison Interests, Inc.	One	Plano	TX	75024-5002	PLANO, TX 75024.
		7600 W Tidwell Rd Ste				Your item was delivered to an individual at the address
9414811898765898550723	Rusk Capital Management, LLC	800	Houston	TX	77040-6718	at 1:46 pm on March 24, 2021 in HOUSTON, TX 77040.
						Your item was delivered at 8:35 am on March 25, 2021
9414811898765898550785	The Taurus Royalty, LLC	PO Box 1477	Little Elm	TX	75068-1477	in LITTLE ELM, TX 75068.
						Your item was delivered at 3:51 pm on April 7, 2021 in
9414811898765898550952	Rave Energy, Inc.	PO Box 3087	Houston	TX	77253-3087	HOUSTON, TX 77002.

Chisholm - Jade 5H, 9H, 6H, 10H Case Nos. 21799 21800 Postal Delivery Report 3-19

						Your item was delivered at 2:46 pm on March 24, 2021
9414811898765898550990	George Vaught, Jr.	PO Box 13557	Denver	CO	80201-3557	in DENVER, CO 80202.
						Your item was delivered to an individual at the address
						at 9:41 am on March 23, 2021 in BAKERSFIELD, CA
9414811898765898552628	Mark T. Manning	2500 Beech St	Bakersfield	CA	93301-2614	93301.
	Nearburg Producing Company Fbo Nearburg					Your item was delivered at 1:06 pm on March 24, 2021
9414811898765898552642	Producing Company Employee Fund	PO Box 823085	Dallas	TX	75382-3085	in DALLAS, TX 75231.
						Your package is moving within the USPS network and
		PO Box 22295				is on track to be delivered to its final destination. It is
9414811898765898552116	Burlington Resources Oil & Gas Company LP	Network Place	Chicago	IL	60673-0001	currently in transit to the next facility.
						Your item was delivered at 5:05 am on March 24, 2021
9414811898765898552123	Map2004-Ok	PO Box 268988	Oklahoma City	ОК	73126-8988	in OKLAHOMA CITY, OK 73125.
						Your item was delivered at 4:47 pm on March 29, 2021
9414811898765898552185	Teckla Oil Co., LLC	PO Box 3066	Ocala	FL	34478-3066	in OCALA, FL 34478.
						Your item was delivered at 1:06 pm on March 24, 2021
9414811898765898552352	Nearburg Exploration Company, LLC	PO Box 823085	Dallas	TX	75382-3085	in DALLAS, TX 75231.
						Your item was delivered at 12:36 pm on March 31,
9414811898765898552390	John K. Manning	PO Box 1376	Las Cruces	NM	88004-1376	2021 in LAS CRUCES, NM 88001.

Chisholm - Jade 5H-6H, 9H-10H Case Nos. 21799-21800 additional parties 4-2 Postal Delivery Report

TrackingNo	ToName	DeliveryAddress	City	State	Zip	USPS_Status
9414811898765890721787	COG Operating / Conoco Phillips	600 W Illinois Ave One Concho Center	Midland	TX	79701-4882	Your item was delivered at 8:41 am on April 12, 2021 in MIDLAND, TX 79701.
						Your item was delivered to the front desk, reception area, or mail room at 12:26
9414811898765890721947	Murchison Oil & Gas, LLC.	7250 Dallas Pkwy Ste 1400	Plano	TX	75024-5002	pm on April 6, 2021 in PLANO, TX 75024.
9414811898765890721985	MEC Petroleum Corp.	PO Box 11265	Midland	TX	79702-8265	Your item was delivered at 9:04 am on April 19, 2021 in MIDLAND, TX 79701.
						Your item was delivered to an individual at the address at 12:14 pm on April 9,
9414811898765890721930	Timothy R. MacDonald	3003 Paleo Pt	College Station	TX	77845-6153	2021 in COLLEGE STATION, TX 77845.
						Your package will arrive later than expected, but is still on its way. It is currently
9414811898765890721978	Maverick Oil & Gas Corporation	1001 W Wall St	Midland	TX	79701-6637	in transit to the next facility.
						Your item has been delivered to an agent for final delivery in HOUSTON, TX
9414811898765890721732	FR Energy, LLC	2 Greenway Plz	Houston	TX	77046-0297	77046 on April 8, 2021 at 11:17 am.
9414811898765890721770	Legacy Reserves Operating, LP	PO Box 207418	Dallas	TX	75320-7418	Your item was delivered at 1:21 am on April 6, 2021 in DALLAS, TX 75260.
						Your item was delivered at 7:46 am on April 8, 2021 in OKLAHOMA CITY, OK
9414811898765890721916	Devon Energy Production, L.P.	333 W Sheridan Ave	Oklahoma City	ОК	73102-5010	73102.
						Your item was picked up at a postal facility at 7:39 am on April 9, 2021 in
9414811898765890721954	EOG Resources, Inc.	PO Box 2267	Midland	TX	79702-2267	MIDLAND, TX 79701.
						Your item was delivered to the front desk, reception area, or mail room at 2:49
9414811898765890721961	Marathon Oil Permian, LLC	5555 San Felipe St	Houston	TX	77056-2701	pm on April 8, 2021 in HOUSTON, TX 77056.
						This is a reminder to arrange for redelivery of your item or your item will be
9414811898765890721923	Shackleford Oil Company	203 W Wall St Ste 200	Midland	TX	79701-4510	returned to sender.
						Your item has been delivered to an agent for final delivery in GOLDEN, CO 80401
9414811898765890721909	Tap Rock Resources, LLC	523 Park Point Dr Ste 200	Golden	СО	80401-9387	on April 5, 2021 at 1:04 pm.
						Your item was picked up at the post office at 10:43 am on April 13, 2021 in
9414811898765890721992	Marshall & Winston, Inc.	PO Box 50880	Midland	TX	79710-0880	MIDLAND, TX 79710.

Chisholm - Jade - notice list Shackleford Case Nos. 21799-21800 4-21-21 Postal Delivery Report

TrackingNo	ToName	DeliveryAddress	City	State	Zip	USPS_Status
						Your package will arrive later than expected, but is still
9414811898765896453378	Shackleford Oil Company, Attn Land Department	11417 W County Road 33	Midland	TX	79707-9027	on its way. It is currently in transit to the next facility.

Affidavit of Publication

STATE OF NEW MEXICO COUNTY OF LEA


I, Daniel Russell, Publisher of the Hobbs News-Sun, a newspaper published at Hobbs, New Mexico, solemnly swear that the clipping attached hereto was published in the regular and entire issue of said newspaper, and not a supplement thereof for a period of 1 issue(s).

> Beginning with the issue dated April 13, 2021 and ending with the issue dated April 13, 2021.

Publisher

Sworn and subscribed to before me this 13th day of April 2021.

Business Manager



This newspaper is duly qualified to publish legal notices or advertisements within the meaning of Section 3, Chapter 167, Laws of 1937 and payment of fees for said

LEGAL NOTICE April 13, 2021

STATE OF NEW MEXICO
ENERGY, MINERALS AND NATURAL RESOURCES DEPARTMENT
OIL CONSERVATION DIVISION
SANTA FE, NEW MEXICO

The State of New Mexico, Energy Minerals and Natural Resources Department, Oil Conservation Division (Division") hereby gives notice that the Division will hold public hearings before a hearing examiner on the following case. During the COVID-19 Public Health Emergency, state buildings are closed to the public and Division hearings will be conducted remotely. The public hearing for the following case will be electronic and conducted remotely. The hearing will be conducted on Thursday April 22, 2021, beginning at 8:15 a.m. To participate in the electronic hearing, the docket with instructions may be viewed at http://www.emnrd.state.nm.us/OCD/hearings.html or obtained from Marlene Salvidrez, at Marlene.Salvidrez@state.nm.us.Documents filed in the case may be viewed at http://ocdimage.emnrd.state.nm.us/imaging/CaseFileCriteria.aspx. If you are an individual with a disability who needs a reader, amplifier, qualified sign language interpreter, or other form of auxiliary aid or service to attend or participate in a hearing, contact Marlene Salvidrez at Marlene.Salvidrez@state.nm.us, or the New Mexico Relay Network at 1-800-659-1779, no later than April 11, 2021.

STATE OF NEW MEXICO TO: All named parties and persons having any right, title, interest or claim in the following case and notice to the public.

(NOTE: All land descriptions herein refer to the New Mexico Principal Meridian whether or not so stated.)

To: All pooled parties, including: COG Operating LLC/ConocoPhillips; FR Energy, LLC: Legacy Reserves Operating, LP; Devon Energy Production, L.P.; EOG Resources, Inc.; Marathon Oil Permian, LLC; Shackleford Oil Company; Tap Rock Resources, LLC; Marshall & Winston, Inc.; Murchison Oil & Gas, LLC.; MEC Petroleum Corp.; Timothy R. MacDonald, his hers and devisees and Maverick Oil & Gas Corporation.

Case No. 21799: Application of Chisholm Energy Operating, LLC for compulsory pooling, Lea County, New Mexico. Applicant in the above-styled cause seeks an order pooling all uncommi ted interest owners in the Bone Spring formation underlying a standard 320. 2-acre, more or less, horizontal spacing unit comprised of the W/2 W/2 of Section 34, Township 19 South, Range 33 East, and the W/2 W/2 of Section 3. Township 20 South, Range 33 East, NMPM, Lea County, New Mexico. The above-referenced unit will be dedicated to the following initial wells:

(1) Jade 34-3 Fed Com 2BS #5H well to be horizontally drilled from a surface location in the NE/4 NW/4 (Unit C) of Section 34 to a bottom hole location in the SW/4 SW/4 (Unit M) of Section 3; and

SW/4 SW/4 (Unit M) of Section 3; and
(2) Jade 34-3 Fed Com 1BS #9H well to be horizontally drilled from a surface location in the NW/4 NW/4 (Unit D) of Section 34 to a bottom hole location in the SW/4 SW/4 (Unit M) of Section 3.

The completed interval of the proposed well will comply with Statewide setbacks for oil wells. Also, to be considered will be the cost of drilling and completing the wells, the allocation of the cost thereof, the actual operating costs and charges for supervision, the designation of applicant as operator, and a 200% charge for risk involved in drilling and completing each well. Said area is located approximately 20 miles south of Maljamar, New Mexico. #36403

67100754

00253105

HOLLAND & HART LLC PO BOX 2208 SANTA FE,, NM 87504-2208

BEFORE THE OIL CONSERVATION DIVISION
Santa Fe, New Mexico
Exhibit No. F
Submitted by: Chisholm Energy Operating,
LLC Hearing Date: May 06, 2021

Case Nos. 21799-21800

Affidavit of Publication

STATE OF NEW MEXICO COUNTY OF LEA

I, Daniel Russell, Publisher of the Hobbs News-Sun, a newspaper published at Hobbs, New Mexico, solemnly swear that the clipping attached hereto was published in the regular and entire issue of said newspaper, and not a supplement thereof for a period of 1 issue(s).

> Beginning with the issue dated April 13, 2021 and ending with the issue dated April 13, 2021.

Publisher

Sworn and subscribed to before me this 13th day of April 2021.

Business Manager

My commission expires

January 29, 2023

STORES OF

OFFICIAL SEAL
GUSSIE BLACK
Notary Public
State of New Mexico
My Commission Expires

This newspaper is duly qualified to publish legal notices or advertisements within the meaning of Section 3, Chapter 167, Laws of 1937 and payment of fees for said

LEGAL NOTICE April 13, 2021

STATE OF NEW MEXICO
ENERGY, MINERALS AND NATURAL RESOURCES DEPARTMENT
OIL CONSERVATION DIVISION
SANTA FE, NEW MEXICO

The State of New Mexico, Energy Minerals and Natural Resources Department, Oil Conservation Division ("Division") hereby gives notice that the Division will hold public hearings before a hearing examiner on the following case. During the COVID-19 Pubic Health Emergency, state buildings are closed to the public and Division hearings will be conducted remotely. The public hearing for the following case will be electronic and conducted remotely. The hearing will be conducted on Thursday, April 22, 2021, beginning at 8:15 a.m. To participate in the electronic hearing, the docket with instructions may be viewed at http://www.emnrd.state.nm.us/OCD/hearings.html or obtained from Marlene Salvidrez, at Marlene.Salvidrez@state.nm.us.Documents filed in the case may be viewed at http://ocdimage.emnrd.state.nm.us/imaging/CaseFileCriteria.aspx. If you are an individual with a disability who needs a reader, amplifier, qualified sign language interpreter, or other form of auxiliary aid or service to attend or participate in a hearing, contact Marlene Salvidrez at Marlene.Salvidrez@state.nm.us, or the New Mexico Relay Network at 1-800-659-1779, no later than April 11, 2021.

STATE OF NEW MEXICO TO: All named parties and persons having any right, title, interest or claim in the following case and notice to the public.

(NOTE: All land descriptions herein refer to the New Mexico Principal Meridian whether or not so stated.)

To: All pooled parties, including: COG Operating LLC/ConocoPhillips; FR Energy, LLC; Legacy Reserves Operating, LP; Devon Energy Production, L.P.; EOG Resources, Inc.; Marathon Oil Permian, LLC; Shackleford Oil Company; Tap Rock Resources, LLC; Marshall & Winston, Inc.; Murchison Oil & Gas, LLC.; MEC Petroleum Corp.; Timothy R. MacDonald, his hers and devisees; and Maverick Oil & Gas Corporation.

Case No. 21800: Application of Chisholm Energy Operating, LLC for compulsory pooling, Lea County, New Mexico. Applicant in the above-styled cause seeks an order pooling all uncommitted interest owners in the Bone Spring formation underlying a standard 320.03-acre, more or less, horizontal spacing unit comprised of the E/2 W/2 of Section 34. Township 19 South, Range 33 East, and the E/2 W/2 of Section 3, Township 20 South, Range 33 East, NMPM, Lea County, New Mexico. The above-referenced unit will be dedicated to the following proposed initial wells: (1) the Jade 34-3 Fed Com 2BS #6H well, and (2) Jade 34-3 Fed Com 1BS #10H well, both of which are to be horizontally drilled from a common surface location in the NE/4 NW/4 (Unit C) of Section 34 to bottom hole locations in the SE/4 SW/4 (Unit N) of Section 3. The completed interval of the proposed well will comply with Statewide setbacks for oil wells. Also, to be considered will be the cost of drilling and completing the wells, the allocation of the cost thereof, the actual operating costs and charges for supervision, the designation of applicant as operator, and a 200% charge for risk involved in drilling and completing each well. Said area is located approximately 20 miles south of Maljamar, New Mexico.

67100754

00253107

HOLLAND & HART LLC PO BOX 2208 SANTA FE,, NM 87504-2208