Form 3160-5 (August 2007)

UNITED STATES DEPARTMENT OF THE INTERIOR BUREAU OF LAND MANAGEMENT

OCD Artesta

FORM APPROVED OMB NO. 1004-0135 Expires: July 31, 2010

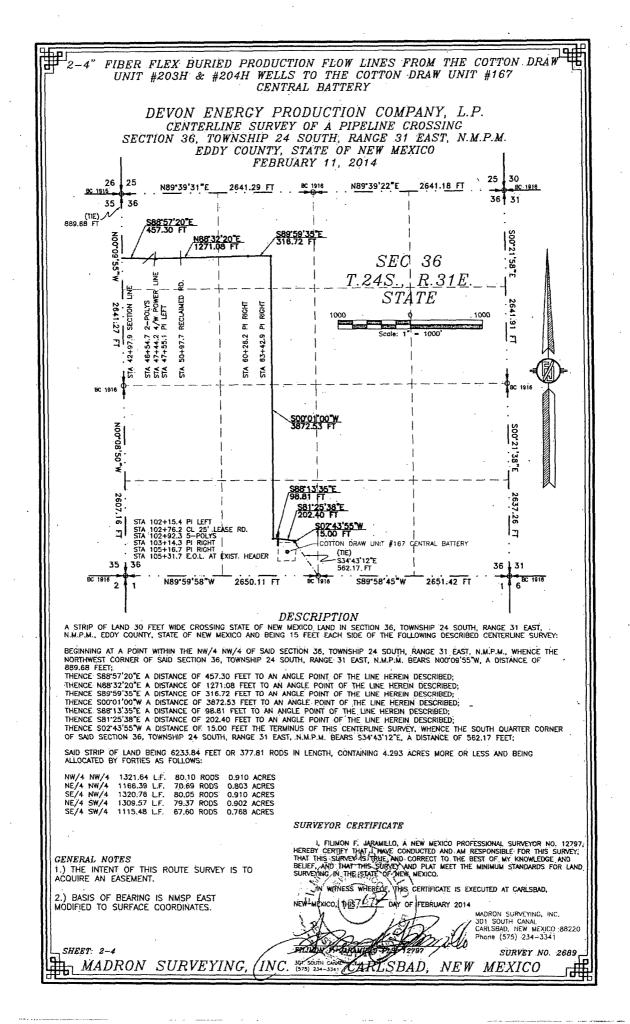
٠.	Lease Serial No.	
	NMNM012121	

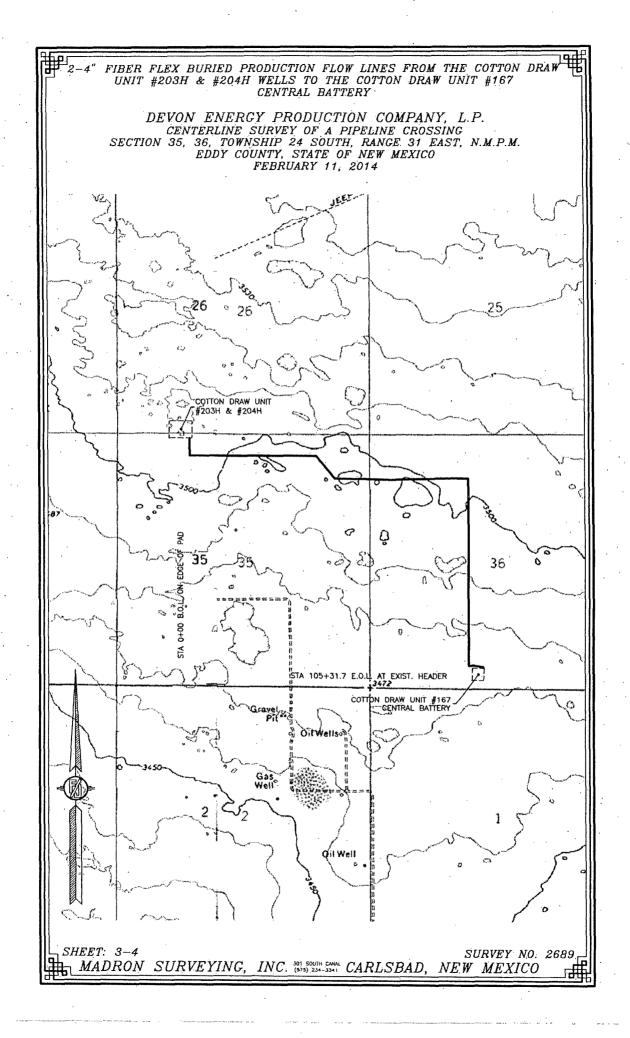
SUNDRY NOTICES AND REPORTS ON WELLS Do not use this form for proposals to drill or to re-enter an abandoned well. Use form 3160-3 (APD) for such proposals.					NMNM012121 6. If Indian, Allottee or Tribe Name				
SUBMIT IN TRIPLICATE - Other instructions on reverse side.					7. If Unit or CA/Agreement, Name and/or No. 891005247X				
I. Type of Well	8. Well Name and No. COTTON DRAW UNIT 203H								
Oil Well Gas Well Oth									
Name of Operator DEVON ENERGY PRODUCT	Contact: ION CO EPMail: msankey@	NE Y		9. API Well No. 30-015-41847-00-X1					
3a. Address 333 WEST SHERIDAN AVE OKLAHOMA CITY, OK 73102	3b. Phone No. (include area code) Ph: 512-779-3991			10. Field and Pool, or Exploratory PADUCA					
4. Location of Well (Footage, Sec., T				11. County or Parish, and State					
Sec 26 T24S R31E SESW 01 32.181487 N Lat, 103.752720				EDDY COUNTY, NM					
12. CHECK APPI	ROPRIATE BOX(ES) T	O INDICATE	NATURE OF	NOTICE, RI	EPORT, OR OTHE	R DATA			
TYPE OF SUBMISSION			ТҮРЕ О	F ACTION					
☑ Notice of Intent	☐ Acidize	_ Dee	pen	☐ Product	ion (Start/Resume)	☐ Water	Shu	t-Off	
	☐ Alter Casing	Frac	ture Treat	□ Reclam	ation	☐ Well I	■ Well Integrity		
☐ Subsequent Report	Casing Repair	□ Ney	/ Construction	☐ Recomp	olete	Other	⊠ Other		
☐ Final Abandonment Notice	☐ Change Plans		g and Abandon	☐ Tempor	arily Abandon	Surface Disturbance			
	☐ Convert to Injection	n 🔲 Plug	g Back	☐ Water [Disposal				
13. Describe Proposed or Completed Op If the proposal is to deepen direction Attach the Bond under which the wo following completion of the involver testing has been completed. Final Al determined that the site is ready for f To lay two buried 4" fiber flex in the NE/4NW/4 of Section 3	ally or recomplete horizontally rk will be performed or provid l operations. If the operation r bandonment Notices shall be f inal inspection.) flow lines from the Cotto	y, give subsurface to the Bond No. o results in a multip filed only after all on Draw Unit #	locations and meas in file with BLM/BI. le completion or rec requirements, inclu	ured and true vo A. Required sul- completion in a siding reclamation	ertical depths of all perti- bsequent reports shall be new interval, a Form 310 n, have been completed,	nent markers : e filed within : 60-4 shall be t	and zo 30 day filed c	ones. ys once	
the SE/4SW/4 of Section 36, These flow lines are expected	T24S-R31E.			•	ch NM OIL CON		101	4	
The spacing for the flow lines	is 30 feet wide by 10,53	1.69 feet (638	29 rods), contai	ning 7.253	DISTRIÇT				
acres.					MAY 1 1 2015				
See attached plat #2689.	•					•			
	A.C.	capial lo			RECE	IVED			
	SW) 18.100	5/14/1	5				· 	
14. I hereby certify that the foregoing is	Electronic Submission For DEVON ENE	RGY PRODUC	TION CO LP, ser	nt to the Hobb	າຮ້		•		
Namc (Printed/Typed) SCOTT S	ommitted to AFMSS for pr	ocessing by Li	l	n 06/10/2014 (DRIZED AGE	•				
	,	· · · · · · · · · · · · · · · · · · ·	70111	JANZED AGE					
Signature (Electronic	Submission)		Date 04/18/2	2014	. ·				
	THIS SPACE F	OR FEDERA	L OR STATE	OFFICE U	SE		, .		
Approved By /S/ STE	PHEN J. CAFFEY		Title			MA	<u> </u>	7 2015	
Conditions of approval, if any, are attached certify that the applicant holds legal or equivien would entitle the applicant to condition	uitable title to those rights in tl		Office						


FIBER FLEX BURIED PRODUCTION FLOW LINES FROM THE COTTON DRAW UNIT #203H & #204H WELLS TO THE COTTON DRAW UNIT #167 CENTRAL BATTERY DEVON ENERGY PRODUCTION COMPANY, L.P. CENTERLINE SURVEY OF A PIPELINE CROSSING SECTION 35, TOWNSHIP 24 SOUTH, RANGE 31 EAST, N.M.P.M. EDDY COUNTY, STATE OF NEW MEXICO FEBRUARY 11, 2014 #203H & #204H 2642.15 FT BC 1918 25. 127 1916 N89'38'56 N89'37'52"E 2642.35 FT BC 1918 (TIE) 35 36 34 35 N88 12'38"E 1074.84 FT _(TIE) | 889.68 FT \$39'44'56" 600.03 FT 588 57 20 T 726.02 FT SEC 35 T.24S., R.31E BLM뾜 17+59.7 17+87.1 29+17.8 ### ### \$ \$\$ \$ \$ **= 1000** 35 1 36 BC 1916 N89'57'26"W BC 1916 2646.76 FT N89"58'22"W 2643.09 FT DESCRIPTION A STRIP OF LAND 30 FEET WIDE CROSSING BUREAU OF LAND MANAGEMENT LAND IN SECTION 35, TOWNSHIP 24 SOUTH, RANGE 31 EAST, N.M.P.M., EDDY COUNTY, STATE OF NEW MEXICO AND BEING 15 FEET EACH SIDE OF THE FOLLOWING DESCRIBED CENTERLINE SURVEY: BEGINNING AT A POINT WITHIN THE NE/4 NW/4 OF SAID SECTION 35, TOWNSHIP 24 SOUTH, RANGE 31 EAST, N.M.P.M., WHENCE THE NORTH QUARTER CORNER OF SAID SECTION 35, TOWNSHIP 24 SOUTH, RANGE 31 EAST, N.M.P.M. BEARS N88'12'38'E, A DISTANCE OF 1074.84 FEET; 1074.84 FEET;
THENCE SOOTO3'34"W A DISTANCE OF 361.82 FEET TO AN ANGLE POINT OF THE LINE HEREIN DESCRIBED;
THENCE S89'56'26"E A DISTANCE OF 2609.98 FEET TO AN ANGLE POINT OF THE LINE HEREIN DESCRIBED;
THENCE S39'44'56"E A DISTANCE OF 600.03 FEET TO AN ANGLE POINT OF THE LINE HEREIN DESCRIBED;
THENCE S88'57'20"E A DISTANCE OF 726.02 FEET THE TERMINUS OF THIS CENTÉRLINE SURVEY, WHENCE THE NORTHEAST CORNER OF SAID SECTION 35, TOWNSHIP 24 SOUTH, RANGE 31 EAST, N.M.P.M. BEARS NOO'09'55"W, A DISTANCE OF 889.68 FEET; SAID STRIP OF LAND BEING 4297.85 FEET OR 260.48 RODS IN LENGTH, CONTAINING 2.960 ACRES MORE OR LESS AND BEING ALLOCATED BY FORTIES AS FOLLOWS:
 NE/4
 NW/4
 1437.53
 LF.
 87.12
 RÓDS
 0.990
 ACRES

 NW/4
 NE/4
 1321.24
 LF.
 80.08
 RODS
 0.910
 ACRES

 NE/4
 NE/4
 1539.08
 LF.
 93.28
 RODS
 1.060
 ACRES
 SURVEYOR CERTIFICATE I, FILIMON F. WARAMILLO, A NEW MEXICO PROFESSIONAL SURVEYOR NO. 12797, HEREBY CERTIFY, THAT IL HAVE CONDUCTED AND AM RESPONSIBLE FOR THIS SURVEY, THAT THIS SURVEY IS TRUE AND CORRECT TO THE BEST OF MY KNOWLEDGE AND BELLET, AND THAT THIS SURVEY AND PLAT MEET THE MINIMUM STANDARDS FOR LAND SURVEYING IN THE STATE OF NEW MEXICO. GENERAL NOTES 1.) THE INTENT OF THIS ROUTE SURVEY IS TO ACQUIRE AN EASEMENT. IN MITNESS WHEREOF THIS CERTIFICATE IS EXECUTED AT CARLSBAD, 2.) BASIS OF BEARING IS NMSP EAST MODIFIED TO SURFACE COORDINATES. MADRON SURVEYING, INC. ANDRON SOLTH CANAL 301 SOUTH CANAL CARLSBAD, NEW MEXICO 88220 Phone (575) 234-3341 SURVEY NO. 2689 MADRON SURVEYING INC. 301 SOUTH CANA CARLSBAD NEW*MEXICO*







SHEET: 4-4
SURVEY NO. 2689
MADRON SURVEYING, INC. (975) 234-334; CARLSBAD, NEW MEXICO