
-							
Form 316675 UNITED STATES (March 2012) DEPARTMENT OF THE INTERIOR BUREAU OF LAND MANAGEMENT			OCD Artesla		FORM APPROVED OMB No. 1004-0137 Expires: October 31, 2014		
					5. Lease Serial No. NMLC-029395B		
SUNDRY N			6. If Indian, Allottee or Tribe Name				
	orm for proposals to Use Form 3160-3 (AF						
SUBMIT IN TRIPLICATE – Other instructions on page 2.					7. If Unit of CA/Agreement, Name and/or No.		
Oil Well Gas Well Other				<u>-</u>	8. Well Name and No. LEE FEDERAL #66		
2. Name of Operator Apache Corporation	9. API Well No. 30-015-41110						
03 Veterans Airpark Ln #3000			none No. <i>(include area code)</i> 18–1167		10. Field and Pool or Exploratory Area Red Lake; Glorieta-Yeso, NE		
4. Location of Well (Footage, Sec., T., R., M., or Survey Description) Sec. 20, T17S, R31E, 1625' FNL & 410' FWL					11. County or Parish, State Eddy, NM		
12. CHEC	CK THE APPROPRIATE BOX	(ES) TO INDI	CATE NATURE	OF NOTIO	CE, REPORT OR OTHE	ER DATA	
TYPE OF SUBMISSION TYPE OF ACT					ION		
Notice of Intent	Acidize	Deepe	n	Prod	uction (Start/Resume)	Water Shut-Off	
	Alter Casing		re Treat	Ξ	amation	Well Integrity	
Subsequent Report	Casing Repair		Construction ind Abandon	Ξ	omplete porarily Abandon	Other	
Final Abandonment Notice	Convert to Injection	Plug F			er Disposal	· · · · · · · · · · · · · · · · · · ·	
testing has been completed. Final determined that the site is ready fo Interim reclamation has been compl	r final inspection.)		i an requirements,	mendanig		11/20/15- Ind for record	
	N		NSERVATIO	ONAcc	onted for Rec	ord Purposes.	
ARTESIA DISTRICT Approva NOV 1 6 2015 If BLM C addition Date:					broval Subject LM Objectives litional work n	to Onsite Inspection. s are not achieved, nay be required.	
		REC	CEIVED	Sig	nature:	mo a. Como	
14. I hereby certify that the foregoing is t	true and correct. Name (Printed	(Typed)			-		
Jennifer Van Çuren			Title Project Environmental Scientist - Apache Rep.				
Signature Juniter burlen Date 0012312015 7/4/1.					4/15		
	THIS SPACE F	OR FEDE	RAL OR STA	TE OF	FICE USE		
Approved by							
			Title		D	Date	
Conditions of approval, if any, are attache that the applicant holds legal or equitable entitle the applicant to conduct operations	title to those rights in the subject	not warrant or c t lease which wo	ertify puld Office				
Title 18 U.S.C. Section 1001 and Title 43 fictitious or fraudulent statements or repr				d willfully	to make to any departmen	t or agency of the United States any false,	

APACHE CORPORATION INTERIM RECLAMATION

LEE FEDERAL #66; Sec. 20, T17S, R31E; 625' FNL & 410' FWL; 30-015-41110; NMLC-029395B









1.00

APACHE CORPORATION INTERIM RECLAMATION








APACHE CORPORATION INTERIM RECLAMATION





Corners rounded off to gain more in reclamation since these areas are not used for daily operations. IR followed plan in AAPD with IR added to the south side taking to a 3:1 slope. Pad is bermed.

Remaining surface needed for daily operations is 185' x 205' or 0.87 acres.

Other information: well pad clean of spills, pump jack shale green, and secondary containment netted.



i.