Form 3160-5 (March 2012)

NM OIL CONSERVATION ARTESIA DISTRICT

UNITED STATES DEPARTMENT OF THE INTERIOR BUREAU OF LAND MANAGEMENT

NOV 1 6 2015

5. Lease Serial No. NMLC-029395A

FORM APPROVED OMB No. 1004-0137 Expires: October 31, 2014

SUNDRY NOTICES AND REPORTS ON WELLS
of use this form for proposals to drill or to re-enter an

6. If Indian, Allottee or Tribe Name


abandoned well. Use Form 3160-3 (APD) for such proposals.							
SUBMIT IN TRIPLICATE – Other instructions on page 2.					7. If Unit of CA/Agreement, Name and/or No.		
I. Type of Well Oil Well Gas Well Other					8. Well Name and No. Tony Federal # 41		
2. Name of Operator Apache Corporation					9. API Well No. 30-015-41320		
3a. Address 3g3 Veterans Airpark Ln #3000					10. Field and Pool or Exploratory Area		
Midland, TX 79705 432-818-1167					Cedar Lake; Glorieta-Yeso 11. County or Parish, State		
4. Location of Well (Footage, Sec., T., P. Sec. 18, T17S, R31E, 330 FSL & 860 FEL				Eddy County, NM			
12. CHEC	K THE APPROPRIATE BO	X(ES) TO INDICAT	E NATURE	OF NOTIC	E, REPORT OR OTHE	R DATA	
TYPE OF SUBMISSION TYPE OF ACT					ON		
Notice of Intent ✓ Subsequent Report	Alter Casing		Deepen Fracture Treat New Construction		Production (Start/Resume) Water Shut-Off Reclamation Well Integrity Recomplete Other		
Final Abandonment Notice	Change Plans Convert to Injection	☐ Plug and Abandon☐ Plug Back			Temporarily Abandon Water Disposal		
Accepted for I Approval Sub If BLM Object additional wo					II/W/IS Expled for record NMOCD Record Purposes. bject to Onsite Inspection. ctives are not achieved, ork may be required. I-7-15 America A. America		
14. I hereby certify that the foregoing is t Jennifer Van Curen							
		Title	Title Project Environmen		ntal Scientist - Apache Rep.		
Signatur Juny Variation Date 07/06/20					2015		
/	THIS SPACE	FOR FEDERAL	L OR STA	ATE OF	ICE USE		
Approved by			T	-			
Conditions of approval, if any, are attached. Approval of this notice does not warrant or certi			Title		D	ate	
Conditions of approval, if any, are attached that the applicant holds legal or equitable sentitle the applicant to conduct operations	itle to those rights in the subje		Office				
Title 18 U.S.C. Section 1001 and Title 43	U.S.C. Section 1212, make it	a crime for any person	knowingly an	d willfully t	o make to any department	or agency of the United States any false,	

fictitious or fraudulent statements or representations as to any matter within its jurisdiction.


APACHE CORPORATION INTERIM RECLAMATION

Tony Federal 41; Sec. 18, T17S, R31E; 330' FSL & 860' FEL; 30-015-41320; NMLC-029395A







APACHE CORPORATION INTERIM RECLAMATION





APACHE CORPORATION INTERIM RECLAMATION





IR on all sides of location. Location bermed, slopes greater than 3:1, rips across the slope, corners rounded off to reclaim areas not needed for daily operations.

Remaining surface needed for daily operations is 145' x 240'including road running through location or 0.79 acres.

Other information: well pad clean of spills, pump jack shale green, and secondary containment netted.

