
х 	OCD Artesia						
Form 3160-5 (March 2012) UNITED STATES DEPARTMENT OF THE INTERIOR BUREAU OF LAND MANAGEMENT				FORM APPROVED OMB No. 1004-0137 Expires: October 31, 2014 5. Lease Serial No. NMLC-029548A			
SUNDRY NOTICES AND REPORTS ON WELLS Do not use this form for proposals to drill or to re-enter an abandoned well. Use Form 3160-3 (APD) for such proposals.					6. If Indian, Allottee or	Tribe Name	
SUBMIT IN TRIPLICATE – Other instructions on page 2.					7. If Unit of CA/Agree	ment, Name and/or No.	
1. Type of Well   Image: Oil Well   Image: Oil Well   Image: Oil Well   Image: Other					8. Well Name and No. Coffee Federal #13		
2. Name of Operator Apache Corporation					9. API Well No. 30-015-40958		
3a. Address 303 Veterans Airpark Ln #3000 Midland, TX 79705		<ul><li>Bb. Phone No. (include area code)</li><li>432-818-1167</li></ul>			10. Field and Pool or Exploratory Area Cedar Lake		
4. Location of Well (Footage, Sec., T.,R.,M., or Survey Description) B. Sec. 18, T17S, R31E 980' FNL & 2180' FEL				11. County or Parish, State Eddy, NM		itate	
12. CHEC	K THE APPROPRIATE BOX(ES) TO		CATE NATURE	OF NOTIO	CE, REPORT OR OTHE	ER DATA	
TYPE OF SUBMISSION	TYPE OF ACT				TON		
Notice of Intent	Acidize	Deeper		_	amation (Start/Resume) Water Shut-Off		
Subsequent Report		5	onstruction	Ξ	omplete	Other	
. Final Abandonment Notice	Change Plans	] Plug a Plug B	nd Abandon ack		porarily Abandon er Disposal		
following completion of the involv	eted. Please see attachements.	s in a mu only after	Itiple completion all requirements	n or recomp s, including	eletion in a new interval,	a Form 3160-4 must be filed once	
NM OIL CONSERVATION ARTESIA DISTRICT							
			App If B CEIVED add Dat				
				Sig	nature:	es G. Oms	
14. I hereby certify that the foregoing is the	rue and correct. Name (Printed/Typed)		·····		$\bigcirc$		
Jennifer Van Curen			Title Project Environmental Scientist - Apache Rep				
Signature Mayer L	an Curen		Date 03/23/20	15			
	THIS SPACE FOR F	EDE	RAL OR ST	ATE OF			
Approved by Conditions of approval, if any, are attached that the applicant holds legal or equitable t entitle the applicant to conduct operations Title 18 U.S.C. Section 1001 and Title 43 fictitious or fraudulent statements or repro-	title to those rights in the subject lease withereon. U.S.C. Section 1212, make it a crime fo	which wou	Ild Office	nd willfully		Date	
(Instructions on page 2)							


2

## **APACHE CORPORATION INTERIM RECLAMATION**

## <u>Coffee Federal #13; B. Sec.18, T17S, R31E; 980' FNL & 2180' FEL; 30-015-40958 ;</u> <u>NMLC-089548A</u>




Overview of well pad



IR on east with berming of well pad



## **APACHE CORPORATION INTERIM RECLAMATION**



IR on south with contouring up to cut



Back of well pad showing berming of pad

Remaining surface needed for daily operations is 198' x 152' or 0.69 acres.

Other information: well pad clean of trash, pump jack shale green, secondary containment is netted.



1 . .