Form 3160-5 (August 2007)

# UNITED STATES CARISBAD Field Office DEPARTMENT OF THE INTERIOR STATES BUREAU OF LAND MANAGEMENT OF A PLOSING STATES Lease Series Leave Series Lease Serie

FORM APPROVED OMB NO. 1004-0135 Expires: July 31, 2010

		N.
SUNDRY NOTICES	AND DEDODTS	: ^ N W/ETH
JUNDINI NUTICES	AND REFURIS	OIA AAFF

2CD Artesia 5. Lease Serial No. Multiple--See Attached

abandoned wej	s form for proposals to drill or i i. Use form 3160-3 (APD) for su	to re-enter an uch proposals.	6. If Indian, Allottee or	Tribe Name
SUBMIT IN TRI	PLICATE - Other instructions of	n reverse side.	7. If Unit or CA/Agree MultipleSee Att	ment, Name and/or No. ached
Type of Well     ☐ Gas Well ☐ Oth	er		8. Well Name and No. Multiple-See Attac	ched
Name of Operator     COG OPERATING LLC	Contact: KANICI. E-Mail: kcastillo@concho.co		.9. API Well No. MultipleSee At	ached
3a. Address 600 W ILLINOIS AVENUE MIDLAND, TX 79701		one No. (include area code) 32-685-4332	10. Field and Pool, or DODD - GLORIE	Exploratory ETA-UPPER YESO
4. Location of Well (Footage, Sec., T	, R., M., or Survey Description)		11. County or Parish, a	and State
MultipleSee Attached			EDDY COUNTY	, NM
12. CHECK APP	ROPRIATE BOX(ES) TO INDIC	CATE NATURE OF N	OTICE, REPORT, OR OTHE	R DATA
TYPE OF SUBMISSION		TYPE OF	ACTION	
Notice of Intent     ■	☐ Acidize ☐	] Deepen	☐ Production (Start/Resume)	■ Water Shut-Off
<del>-</del>	☐ Alter Casing	Fracture Treat	□ Reclamation	■ Well Integrity
☐ Subsequent Report	☐ Casing Repair ☐	New Construction	Recomplete	Other
☐ Final Abandonment Notice	Change Plans	] Plug and Abandon	☐ Temporarily Abandon	Surface Commingling
•	☐ Convert to Injection ☐	J Plug Back	☐ Water Disposal	
testing has been completed. Final At determined that the site is ready for final COG Operating LLC respectful Submarine 10 Federal Com 1 NMLC028731b NMLC068722 API 30-015-41300 Sec 10 T17S R29E NENE 460 Submarine 10 Federal Com 2 NMLC028731b NMLC068722 CANMNM129933	ully requests approval for surface H A-NM 129933 DFSL 285FEL H	commingle on the follo	ing reclamation, have been completed,	and the operator has
14. I hereby certify that the foregoing is  Corr  Name (Printed/Typed) KANICIA (	Electronic Submission #337974 v For COG OPERATI mitted to AFMSS for processing b	NG LLC, sent to the Ca	arisbad n 04/29/2016 (16PP1047SE)	
Signature (Electronic S	Submission)	Date 04/29/20	016	
	THIS SPACE FOR FED	ERAL OR STATE	OFFICE USE	
Approved By DUNCAN WHITLOC	:K	TitleTECHNICA	AL LPET	Date 07/26/2016
Conditions of approval, if any, are attached certify that the applicant holds legal or equ which would entitle the applicant to condu	itable title to those rights in the subject le	ont or case Office Carlsbac	1	
Title 18 U.S.C. Section 1001 and Title 43 States any false, fictitious or fraudulent s	U.S.C. Section 1212, make it a crime for tatements or representations as to any ma	any person knowingly and atter within its jurisdiction.	willfully to make to any department or	agency of the United

#### Additional data for EC transaction #337974 that would not fit on the form

#### 5. Lease Serial No., continued

NMLC068722 NMNM125007

#### 7. If Unit or CA/Agreement, Name and No., continued

NMNM129231 NMNM129933 NMNM129991 NMNM130988

#### Wells/Facilities, continued

Agreement	Lease	Well/Fac Name, Number	API Number	Location
NMNM129933	NMLC068722	SUBMARINE 10 FED COM 2H	30-015-40358-00-S1	Sec 10 T17S R29E NENE 945FNL 15FEL
NMNM130988	NMLC068722	SUBMARINE 10 FED COM 3H	30-015-40543-00-S1	Sec 10 T17S R29E SENE 1605FNL 85FEL
NMNM130988	NMLC068722	SUBMARINE 10 FED COM 4H	30-015-40545-00-S1	Sec 10 T17S R29E SENE 2285FNL 40FEL
NMLC068722	NMLC068722	SUBMARINE 10 FED COM 1H	30-015-41300-00-X1	Sec 10 T17S R29E NENE 460FNL 285FEL
NMNM125007	NMNM125007	SUBMARINE 11 FED COM 1H	30-015-41301-00-X1	Sec 11 T17S R29E NWNW 330FNL 10FWL
NMNM129231	NMNM125007	SUBMARINE 11 FED COM 2H	30-015-40359-00-\$1	Sec 11 T17S R29E NWNW 945FNL 155FWL
-NMNM129991	NMNM125007	SUBMARINE 11 FED COM 3H	30-015-40546-00-S1	Sec 11 T17S R29E SWNW 1605FNL 85FWL
NMNM129991	NMNM125007	SUBMARINE 11 FEDERAL COM	1 4BIO-015-40360-00-S1	Sec 11 T17\$ R29E SWNW 2285FNL 130FWL

#### 32. Additional remarks, continued

API 30-015-40358 Sec 10 T17S R29E NENE 945FNL 15FEL

Submarine 10 Federal Com 3H NMLC028731b NMNM068722 CANMNM130988 API 30-015-40543

Sec 10 T17S R29E SENE 1605FNL 85FEL

Submarine 10 Federal Com 4H NMLC028731b NMLC068722 CANMNM130988 API 30-015-40545 Sec 10 T17S R29E SENE 2285FNL 40FEL

Submarine 11 Federal Com 1H NMLC028731b CA-NM 129231 NMNM125007 API 30-015-41301 Sec 11 T17S R29E NWNW 330FNL 10FWL

Submarine 11 Federal Com 2H NMLC028731b NMNM125007 CANMNM129231 API 30-015-40359 Sec 11 T17S R29E NWNW 945FNL 155FWL

Submarine 11 Federal Com 3H NMLC028731b NMNM125007 CANMNM129991 API 30-015-40546 Sec 11 T17S R29E SWNW 1650FNL 85FWL

Submarine 11 Federal Com 4H NMLC028731b NMNM125007 CANMNM129991 API 30-015-40360 Sec 11 T17S R29E SWNW 2285FNL 130FWL

Consolidating production to one battery will extend the economic life for these wells and lessen surface disturbance. Commingle will not reduce value of production.

# 32. Additional remarks, continued

All interest owners have been notified. Please see attachments.

# APPLICATION FOR A CENTRAL TANK BATTERY, LEASE COMMINGLE, OFF LEASE MEASUREMENT, SALES, & STORAGE

#### Central Tank Battery Proposal for the Submarine 10 & 11 Wells:

COG Operating is requesting approval for the Central Tank Battery, Lease Commingle, Off Lease Measurement, Sales, & Storage for the following wells:

Federal Lease: NMLC0287 Federal Lease NMLC0687	731B (Rate: 12.5%) – Aug 8th 22 (12.5%)		DHC-4565	Oil			
Well Name	Location	API#	Pool 97917	BOPD	Gravities	MCFPD	BTU
CA NMNM129933				"			
	NENE Sec. 10-T17S-R29E-A	30-015-41300	Dodd;Glorieta Upper Yeso (75%) Pool 96610 Undes.Empire;Glorieta- Yeso East (25%)	16*	36.9*	24*	1308.7*
CA NMNM129933	•			•			
Submarine 10 Fed Com 2H	NENE Sec. 10-T17S-R29E-A	30-015-40358	Dodd;Glorieta Upper Yeso (75%) Pool 96610 Undes.Empirc;Glorieta- Yeso East (25%)	38	37.1	88	1306.6
Federal Lease: NMLC028	731B (Rate: 12.5%) - Aug 8th						
Federal Lease NMLC0687			DHC-4565	Oil			
Well Name	Location	API#	Pool 97917	BOPD	Gravities	MCFPD	BTU
CA NMNM130988	·	ALIT	1 001 27217	БОГБ	Gravities	MCIID	<u> </u>
	SENE Sec. 10-T17S-R29E-H	30-015-40543	Dodd;Glorieta Upper Yeso (75%) Pool 96610 Undes Empire;Glorieta-	31	36.9	79	1308.7
G . NINANINA 20000			Yeso East (25%)				
CA NMNM130988 Submarine 10 Fed Com 4H	SENE Sec. 10-T17S-R29E-H	30-015-40545	Dodd;Glorieta Upper Yeso(75%) Pool 96610 Undes.Empire;Glorieta- Yeso East (25%)	38	37.9	106	1265.5
Federal Lease: NMLC0287	731R (Rate: 12 50/)						
Federal Lease: NMNM 125			DHC-4565	Oil			•
Well Name	Location	API#	Pool 97917	BOPD	Gravities	MCFPD	BTU
CA NMNM129231	Location	ALLIT	1001 97917	DOLD	Gravittes	MCFID	<u> Dic</u>
	NWNW Sec. 11-T17S-R29E-D	30-015-41301	Dodd;Glorieta Upper Yeso (75%) Pool 96610 Undes.Empire;Glorieta- Yeso East (25%)	20*	37.4*	77 <b>*</b>	1260.1*
CA NMNM129231			\ · -/				
	NWNW Sec. 11-T17S-R29E-D	30-015-40359	Dodd:Glorieta Upper Yeso (75%) Pool 96610 Undes Empire;Glorieta- Yeso East (25%)	36	37.4	98 .	1260.1

Federal Lease: NMLC0287	,						
Federal Lease: NMNM 125	5007 (Sch B: 12.5% -25% )		DHC-4565	Oil			
Well Name	Location	API#	Pool 97917	<u>BOPD</u>	Gravities	MCFPD_	<u>BTU</u>
CA NMNM129991							
Submarine 11 Fed Com 3H	SWNW Sec. 11-T17S-R29E-E	30-015-40546	Dodd;Glorieta Upper Yeso (75%) Pool 96610 Undes.Empire;Glorieta- Yeso East (25%)	50	36.9	85	1357.1
CA NMNM129991							
Submarine 11 Fed Com 4H	SWNW Sec. 11-T17S-R29E-E	30-015-40360	Dodd;Glorieta Upper Yeso (75%) Pool 96610 Undes.Empire;Glorieta- Yeso East (25%)	25	35.8	65	1319.1

<sup>\*</sup>These are proposed totals for these wells; once these wells are drilled the production information will be amended. I will submit BOPD & MCFPD for the Submarine 10 Federal Com #1H & Submarine 11 Federal Com #1H upon receipt.

Attached is a map displays the federal leases and well locations in Section 10 & 11 -T17S-R29E.

The BLM's interest in two of the leases have the same royalty rates of 12.5%. The third lease is a Sch. B, 12.5% - 25%. We have attached production data to show that our sliding scale lease has not produced at a higher royalty rate than 12.5%. Average production per well per day would have to be above 50bbls. Please see the data attached to the economics page.

#### Oil & Gas metering:

The central tank battery is located on the pad for the Submarine 10 Fed Com #2H well located in NENE Sec. 10 & NWNW Sec. 11 - T17S-R29E on federal lease NMLC 028731B. Flowlines from producing wells terminate into the test/production header which serves as the inlet to the tank battery. From the header, two wells can be put in test while the remaining wells are combined in the production header for separation and storage of produced fluids.

The 3-phase horizontal test separator and associated metering devices for Sec. 10 wells have been sized for the expected range of fluid rates from the production wells. The sizing and calibration of this equipment ensures accurate measurement of produced fluids from a well in test. Separate meters are used for measuring oil, water and gas. After fluids are separated, oil and water flow rates are measured using turbine meters (PO) #393791, and the gas flow rate is measured using an orifice meter (PG) #D-140328. This process is also used to measure production with a 3-phase horizontal test separator from Sec. 11 wells and oil is measured using turbine meter (PO) TBD and the gas flow rate is measured using an orifice meter (PG) TBD.

Monthly gas and oil production will be allocated based on the percentage of each wells contribution as determined through well tests. This battery will handle a total of 8 horizontal wells. Each well will be tested at least once a month and the duration of each test will be a minimum of three days. The oil test meter will be proven as per API, NMOCD, and BLM specifications, when installed, once per month for the first 3 months (to establish a consistent repeatability factor), and then quarterly thereafter, the factor obtained will be used to allocate the production volumes. The gas test meter will be calibrated on a regular basis per API, NMOCD and BLM specifications.

Combined fluids from the production header will be routed to a 2-phase separator where gas and liquids are separated. Gas separated at this point is sent to the Frontier CDP meter #631229. If Frontier is unable to take the gas for any reason, there is an offload DCP Midstream CDP meter #745254-00 that can be used to sell gas. Liquids from the test separators are routed to the FWKO for processing before the water is sent to the water tanks and oil is sent to the heater treater. Any gas that flashes off during the additional processing stages is tied directly into the gas sales system upstream of both CDP meters. These meters will be calibrated on a regular basis per API, NMOCD and BLM specifications.

The Submarine 10 Fed Com #2H battery will have three 500 BBL oil tanks that all wells will utilize. These oil tanks have a common delivery point on the northwest side of the location where oil is hauled via trucking by Holly Transportation. Oil sales volume is

determined by gauging of sealed tanks before and after the truck is loaded in accordance with applicable API, NMOCD, and BLM specifications.

Water from all producing wells will be separated through the use of a FWKO and heater-treater prior to being routed to the two 500 BBL water tanks. Water will then be transferred out of the tanks and tied into a Company owned SWD system. Bulk water leaving the facility is measured using a turbine meter.

Submarine 10 Fed Com #1H, 2H, 3H and 4H production will flow into the test/production header and is routed through the process as described above. No other unique metering devices are included on this individual well.

Submarine 11 Fed Com #1H, 2H, 3H and 4H production flows into the test/production header and is routed through the process as described above. No other unique metering devices are included on this individual well.

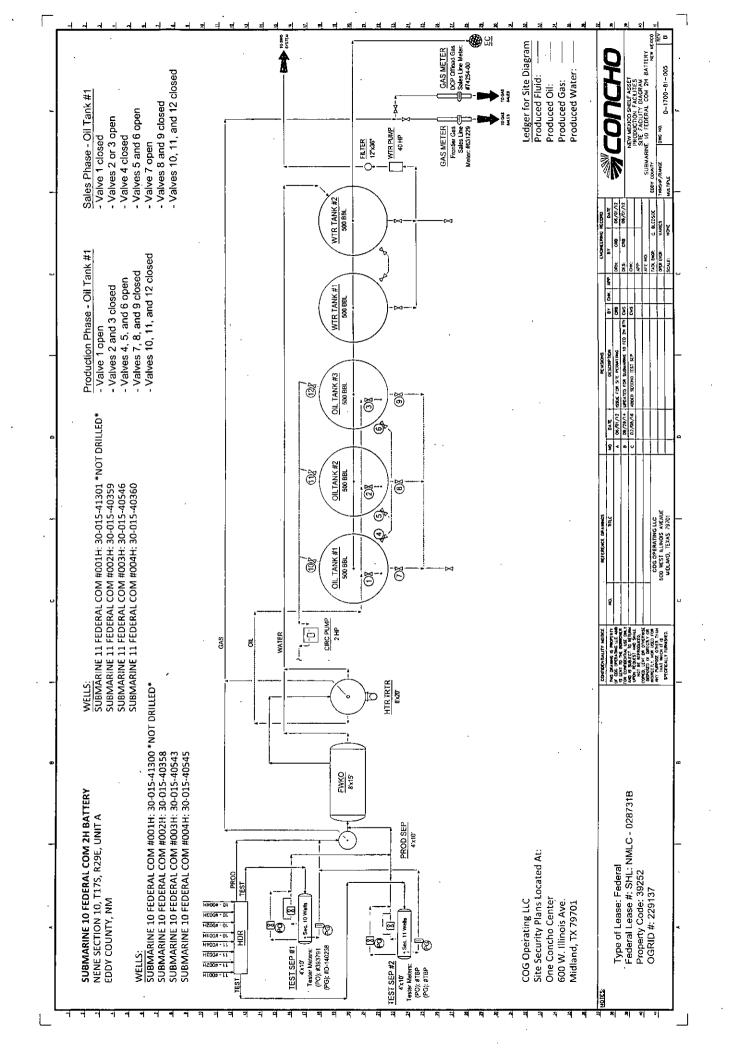
#### **Process and Flow Descriptions:**

The flow of produced fluids is shown in detail on the enclosed facility diagram, along with a map which shows the lease boundaries, communization agreement boundaries, and location of wells, facility, and gas sales meter. The proposed commingling is appropriate based on the BLM's guidance in IM 2013-152. The proposed commingling will maximize the ultimate recovery of oil and/or gas from the federal leases and will reduce environmental impacts by minimizing surface disturbance and emissions. The proposed commingling will reduce not adversely affect federal royalty income, production accountability, or the distribution of royalty.

Working, royalty, and overriding interest owners have been notified of this proposal via certified mail (see attached).

Signed:
Printed Name: Kanicia Castillo
Title: Lead Regulatory Analyst

Date: 05/20/2016




Oil Production - Bbts		1,2014	2.2014	3.2014	4.2014	5.2014	6.2014	7.2014	B 2014	9.2014	10.2014	11.2014	12.2014
Lease NM125007 Abocating Production 80/160 scres													
Submarine 11 Fed Com# 2H		443					768	401	372	289	401	516	
Submarine 11 Fed Com#3H		1543					1655	1182	1261	820	928	868	
Submarine 11 Fed Com# 4H		498					727	488	523	170	1082	291	
	Total Production Lease 125007	1242					1575	1035.5	2156	639.5	1195.5	837.5	987
	Monthly Average # of Bbls	13.3548	13,3095	19.6290	21.2944	15.2849	17.5000	11.13441	23.1828	7,105556	12.85484	9.005376	


\* Average production calculated based from production allocated from sliding scale lease NM125007 contributing 80 of 160 acres. Production divided by total # of wells and total # of days in each month

Oil Production - Bb/s		1,2015	2,2015	3,2015	4.2015	52015	6.2015	7.2015	8.2015	9.2015	10.2015	11,2015	12.2015
Lease NM125007 Allocating Production 60/160 acres	,												
Submarine 11 Fed Corn # 2H		493	421	282	266	235	234	200	258	231	344	264	353
Submarine 11 Fed Com # 3H		1134	1068	1158	1056	983	1071	927	274	583	184	74	28
Submarine 11 Fed Com # 4H		167	238	930	9	255	618	710	524	505	893	548	347
	Total Production Lease 125007	897	863.5	985	706.5	736.5	961.5	918.5	825	512.5	710.5	443	364
	Monthly Average # of Bbis	9.6452	9.2849	10.5914	7.5968	7.9194	10.3387	9.8763	5.6774	5.5108	7.6398	4.7634	3.9140

Average production calculated based from production allocated from sliding scale lease
 NM125007 contributing 80 of 160 acres. Production divided by total # of wells and total # of days in each month







Run Time: 10:21 AM

Page 1 of 1

Run Date:

05/10/2016

(MASS) Serial Register Page

01 02-25-1920;041STAT0437;30USC181

**Total Acres** 

Serial Number

Commodity 410:

Case Type 318310: O&G COMMUNITZATION AGRMT

160.000

NMNM -- - 129933

Case Disposition: AUTHORIZED

NATURAL GAS

Serial Number: NMNM-- - 129933

Serial Number: NMNM-- - 129933

Int Rel

% Interest

Name & Address BLM CARLSBAD FO

620 E GREENE ST

CARLSBAD NM 88220

OFFICE OF RECORD

COG OPERATING LLC

0.000000000

550 W TEXAS AVE STE 100

MIDLAND TX 797014287

OPERATOR

100.000000000

Mer Twp Rng Sec

SNr Suff Subdivision

District/Field Office

County

Mgmt Agency

23 01705 0290E 010

1

N2N2;

CARLSBAD FIELD OFFICE

EDDY

**BUREAU OF LAND MGMT** 

Act Date	Code	Action	Action Remark	Pending Office
03/01/2012	387	CASE ESTABLISHED		
03/01/2012	516	FORMATION	YESO BELOW 5000'	
03/01/2012	, 525	ACRES-NONFEDERAL	160; 100%	
03/01/2012	868	EFFECTIVE DATE	30-015-40358	
11/12/2012	643	PRODUCTION DETERMINATION	•	
11/12/2012	654	AGRMT PRODUCING		
11/12/2012	658	MEMO OF 1ST PROD-ACTUAL		
02/15/2013	334	AGRMT APPROVED		

Line Nr	Remarks		Serial Number: NMNM 129933	
0001	RECAPITULATION EFFEC	TIVE 03/01/2012		
0002	TR# LEASE SERIAL#	AC COMMITTED	%INTEREST	•
0003	1 LC-068722 ·	40.00	25.00 12.595	
0004	2 LC-028731B	120.00	75.00 AUG 874	
0005	TOTAL	160.00	100.00	
0006	YESO FORMATION TO IN	CLUDE ONLY THE DE	EPTH	•
0007	BELOW 5,000 FEET		,	

10:25 AM

Page 1 of 1

Run Date:

05/10/2016

(MASS) Serial Register Page

01 02-25-1920;041STAT0437;30USC181

**Total Acres** 

Serial Number

Commodity 410:

Case Type 318310: O&G COMMUNITZATION AGRMT

160,000

NMNM-- - 130988

Case Disposition: AUTHORIZED

NATURAL GAS

Serial Number: NMNM-- - 130988

Name & Address

Int Rel

Run Time:

% Interest

**BLM CARLSBAD FO** 

620 E GREENE ST

CARLSBAD NM 88220

OFFICE OF RECORD

0.000000000 100.000000000

CONCHO OIL & GAS LLC

600 W ILLINOIS AVE, ONE CONCHO CEI MIDLAND TX 797014882

OPERATOR

Serial Number: NMNM-- - 130988

Mer Twp Rng Sec

STyp

SNr Suff Subdivision 52N2:

District/Field Office

County

Mgmt Agency

23 01705 0290E 010 ALIQ

CARLSBAD FIELD OFFICE

EDDY

**BUREAU OF LAND MGMT** 

Serial Number: NMNM-- - 130988

Act Date	Code	Action	Action Remark	Pending Office	
03/01/2012	387	CASE ESTABLISHED			
03/01/2012	516	FORMATION.	YESO	,	
03/01/2012	526	ACRES-FED INT 100%	160; 100%		
03/01/2012	868	EFFECTIVE DATE	30-015-40545		•
01/29/2013	643	PRODUCTION DETERMINATION			
07/30/2013	658	MEMO OF 1ST PROD-ACTUAL			
08/12/2013	334	AGRMT APPROVED	•		

Line Nr	Remarks			
0001	RECAPITULATION EFFEC	TIVE 03/01/2013		
0002	TR# LEASE SERIAL#	AC COMMITTED	%INTEREST	
0003	1 LC068722	40.00	25.00 12,590	
0004	2 LC028731B	120.00	75.00 AUG 87H	
0005	TOTAL	160.00	100.00	

Run Time: 10:26 AM

Page 1 of 1

Run Date:

05/10/2016

(MASS) Serial Register Page

01 02-25-1920;041STAT0437;30USC181

**Total Acres** 

Serial Number

Commodity 410:

Case Type 318310: O&G COMMUNITZATION AGRMT

160.000

NMNM -- - 129231

Case Disposition: AUTHORIZED

**NATURAL GAS** 

Serial Number: NMNM-- - 129231

Name	&	Ad	dress
------	---	----	-------

% Interest

BLM CARLSBAD FO

**620 E GREENE ST** 

CARLSBAD NM 88220

OFFICE OF RECORD

0.000000000

COG PRODUCTION LLC

600 W ILLINOIS AVE, ONE CONCHO CEI MIDLAND TX 79701

**OPERATOR** 

Int Rel

100.000000000

Serial Number: NMNM -- - 129231

Mer Twp Rng Sec 23 01705 0290E 011

SNr Suff Subdivision N2N2;

District/Field Office CARLSBAD FIELD OFFICE County EDDY

Mgmt Agency

**BUREAU OF LAND MGMT** 

Act Date	Code	Action		Action Remark	Pending Office	
03/01/2012	387	CASE ESTABLISHED		2H SUBMARINE 11 FED		
03/01/2012	516	FORMATION		YESO BELOW 5000'		•
03/01/2012	526	ACRES-FED INT 100%		160; 100%		
03/01/2012	868	EFFECTIVE DATE	)			
10/17/2012	334	AGRMT APPROVED				
11/11/2012	643	PRODUCTION DETERMINATION				
11/11/2012	654	AGRMT PRODUCING				•
11/11/2012	658	MEMO OF 1ST PROD-ACTUAL				

Line Nr	Remarks	Serial Number: NMNM 129231
0001	RECAPITULATION EFFECTIVE 03/01/201	12
0002	TR# LEASE SERIAL# AC COMMITTE	
0003	1 LC-028731B 80.00	50.00 A 6 8 7#
0004	2 NM-125007 80.00	50.00 SCHB 12.5-2590
0005	TOTAL 160.00	100.00
0006	YESO FORMATION TO INCLUDE ONLY THE	DEPTHS .
0007	BELOW 5,000 FEET .	

Run Time:

10:27 AM

Page 1 of 1

Run Date:

05/10/2016

(MASS) Serial Register Page

01 02-25-1920;041STAT0437;30USC181

**Total Acres** 

Serial Number

Case Type 318310: O&G COMMUNITZATION AGRMT

160.000

NMNM -- - 129991

Commodity 410: Case Disposition: AUTHORIZED

**NATURAL GAS** 

Serial Number: NMNM-- - 129991

Int Rel

% Interest

Name & Address BLM CARLSBAD FO

**620 E GREENE ST** 

CARLSBAD NM 88220

OFFICE OF RECORD

0.000000000

COG ACREAGE LP

600 W ILLINOIS AVE, ONE CONCHO CEI MIDLAND TX 79701

**OPERATOR** 

100.000000000

Serial Number: NMNM -- - 129991

Mer Twp Rng Sec

SNr Suff Subdivision

District/Field Office CARLSBAD FIELD OFFICE County

Mgmt Agency

23 0170S 0290E 011

S2N2;

**EDDY** 

BUREAU OF LAND MGMT

Act Date	Code	Action	Action Remark	Pending Office	
03/01/2012	387	CASE ESTABLISHED	·	· · · · · · · · · · · · · · · · · · ·	
03/01/2012	516	FORMATION	YESO	•	
03/01/2012	526	ACRES-FED INT 100%	160; 100%		
03/01/2012	868	EFFECTIVE DATE	30-015-40360	• •	
01/17/2013	643	PRODUCTION DETERMINATION		•	
01/17/2013	654	AGRMT PRODUCING			
01/17/2013	658	MEMO OF 1ST PROD-ACTUAL	•		
02/26/2013	334	AGRMT APPROVED			•

Line Nr	Remarks		Serial Number: NMNM 129991
0001	RECAPITULATION E	FFECTIVE 03/01/2012	
0002	TR# LEASE SERIA	L# AC COMMITTED	%INTEREST
0003	1 LC028731B	80.00	50.00 Au687H
0004	2 NM125007	. 80.00	50.00 SCH B 12.5- 255.
0005	TOTAL	160.00	100.00

Run Time: 01:04 PM

Page 1 of 6

Run Date:

05/24/2016

(MASS) Serial Register Page

01 02-25-1920;041STAT0437;30USC226

Case Type 310771: O&Ġ EXCHANGE LEASE - PD Commodity 459: OIL & GAS

Case Disposition: AUTHORIZED

Total Acres

Serial Number NMLC-- 0 028731B

Serial Number: NMLC-- 0 028731B

Name & Address			Int Rel	% Interest
BETTIS BROTHERS INC	500 W TEXAS #830	MIDLAND TX 79701	OPERATING RIGHTS	0.000000000
BP AMERICA PRODUCTION CO	PO BOX 3092	HOUSTON TX 772533092	OPERATING RIGHTS	0.000000000
CHANDLER DOUG	1603 W RIDGE	CARLSBAD NM 88220	OPERATING RIGHTS	0.000000000
CHANDLER TERRY	1603 W RIDGE	CARLSBAD NM 88220	OPERATING RIGHTS	0.000000000
COG OPERATING LLC	600 W ILLINOIS AVE	MIDLAND TX 797014882	OPERATING RIGHTS	0.000000000
COG OPERATING LLC	600 W ILLINOIS AVE	MIDLAND TX 797014882	LESSEE	95.000000000
CONCHO OIL & GAS LLC	600 W ILLINOIS AVE, ONE CONCHO CE	MIDLAND TX 797014882	OPERATING RIGHTS	0.000000000
CONCHO OIL & GAS LLC	600 W ILLINOIS AVE, ONE CONCHO CEI	MIDLAND TX 797014882	LESSEE	5.000000000
CONOCOPHILLIPS CO	PO BOX 7500	BARTLESVILLE OK 740057500	OPERATING RIGHTS	0.000000000
EOG RESOURCES INC	333 CLAY ST #4200	HOUSTON TX 77002	OPERATING RIGHTS	0.000000000
GRAY JOHN R TRUST	PO BOX 1182	ARTESIA NM 88210	OPERATING RIGHTS	0.000000000
GRAY JOHNNY C	PO BOX 34	CARLSBAD NM 88220	OPERATING RIGHTS	0.000000000
GRAY TERRY E	PO BOX 34	CARLSBAD NM 88220	OPERATING RIGHTS	0.000000000
KERR-MCGEE OG ONSHORE LP	1999 BROADWAY #3700	DENVER CO 80202	OPERATING RIGHTS	0.000000000
KHODY LAND & MINERALS CO	210 PARK AVE STE 700	OKLAHOMA CITY OK 731025600	OPERATING RIGHTS	0.000000000
MARBOB ENERGY CORP	PO BOX 227	ARTESIA NM 882110227	OPERATING RIGHTS	0.000000000
OCCIDENTAL PERMIAN LP	PO BOX 50250	MIDLAND TX 797100250	OPERATING RIGHTS	0.000000000
OXY USA WTP LP	6 DESTA DR #6000	MIDLAND TX 797055505	OPERATING RIGHTS	0.000000000
PITCH ENERGY CORP	PO BOX 304	ARTESIA NM 882110304	OPERATING RIGHTS	0.000000000
PXP PRODUCING CO LLC	717 TEXAS ST STE 2100	HOUSTON TX 770022753	OPERATING RIGHTS	0.000000000
RICKEY HOWARD	PO BOX 281	ARTESIA NM 88210	OPERATING RIGHTS	0.000000000
RICKEY RITA	PO BOX 281 .	ARTESIA NM 88210	OPERATING RIGHTS	0.000000000
SWN PRODUCTION COMPANY LLC	PO BOX 12359	SPRING TX 773912359	OPERATING RIGHTS	0.000000000

Serial Number: NMLC-- 0 028731B

Mer Twp Rng Sec	STyp	SNr Suff Subdivision	District/Field Office	County	Mgmt Agency
23 01705 0290E 010	ALIQ	E2,E2W2;	CARLSBAD FIELD OFFICE	EDDY	BUREAU OF LAND MGMT
23 0170S 0290E 011	ALIQ	W2;	CARLSBAD FIELD OFFICE	EDDY	BUREAU OF LAND MGMT
23 01705 0290E 014	ALIQ	E2,NW,NESW;	CARLSBAD FIELD OFFICE	EDDY	BUREAU OF LAND MGMT
23 0170S 0290E 015	ALIQ	NE;	CARLSBAD FIELD OFFICE	EDDY	BUREAU OF LAND MGMT

### Relinquished/Withdrawn Lands

Serial Number: NMLC-- 0 028731B

23 0170S 0290E 711

FF

E2 ASGN:

CARLSBAD FIELD OFFICE

EDDY

**BUREAU OF LAND MGMT** 

AU6. 8

Serial Number: NMLC-- 0 028731B

Act Date	Code	Action	Action Remark	Pending Office
07/21/1933	124	APLN RECD		
06/29/1934	237	LEASE ISSUED		
06/29/1934	868	EFFECTIVE DATE		
07/29/1934	496	FUND CODE	05;145003	
09/11/1940	570	CASE SEGREGATED BY ASGN	INTO NMLC058362;	
10/08/1940	570	CASE SEGREGATED BY ASGN	INTO NMLC058429;	
11/18/1940	650	HELD BY PROD - ACTUAL	/1/	
11/18/1940	658	MEMO OF 1ST PROD-ACTUAL	/1/	
05/13/1941	570	CASE SEGREGATED BY ASGN	INTO NMLC059083;	
01/01/1960	237	LEASE ISSUED		
01/01/1960	534	RLTY RATE-SLIDING-SCH D	SEENEXT	PAGE REMARKS

Run Time: 01:04 PM

Serial Number: NMLC-- 0 028731B

Page 6 of 6

Run Date:	05/24/201	6 (MASS) Se	erial Register Page	
06/21/2011	933	TRF OPER RGTS APPROVED	EFF 05/01/11;25	
06/21/2011	933	TRF OPER RGTS APPROVED	EFF 05/01/11;26	
06/21/2011	933	TRF OPER RGTS APPROVED	EFF 05/01/11;27	
06/21/2011	933	TRF OPER RGTS APPROVED	EFF 05/01/11;28	
06/21/2011	933	TRF OPER RGTS APPROVED	EFF 05/01/11;29	·
06/21/2011	933	TRF OPER RGTS APPROVED .	EFF 05/01/11;30	•
06/21/2011	933	TRF OPER RGTS APPROVED	EFF 05/01/11;7	
06/21/2011	933	TRF OPER RGTS APPROVED	EFF 05/01/11;8	
06/21/2011	933	TRF OPER RGTS APPROVED	EFF: 05/01/11;9	
06/21/2011	974	AUTOMATED RECORD VERIF	MJD	
07/12/2011	139	ASGN APPROVED	EFF 05/01/11;	
07/12/2011	974	AUTOMATED RECORD VERIF	MV .	·
08/10/2011	933	TRF OPER RGTS APPROVED	EFF 06/01/11;	
08/10/2011	974	AUTOMATED RECORD VERIF	MV	•
11/11/2011	624	RLTY REDUCTION FILED		,
03/01/2012	246	LEASE COMMITTED TO CA	/4/NMNM129231;SUBM 11	
03/01/2012	246	LEASE COMMITTED TO CA	/5/NMNM129933;SUBM 10	
03/01/2012	246	LEASE COMMITTED TO CA	NM NM129991;	
06/19/2012	940	NAME CHANGE RECOGNIZED	POGO/PXP	
11/11/2012	658	MEMO OF 1ST PROD-ACTUAL	/4/NMNM129231;	
11/12/2012	643	PRODUCTION DETERMINATION	/5/ ,	
11/12/2012	658	MEMO OF 1ST PROD-ACTUAL	/5/NMNM129933;	
10/13/2013	530	RLTY RATE - 12 1/2%	YESO FM;/C/	
10/13/2013	625	RLTY REDUCTION APPV	EFF 10/07/06;/C/	
01/05/2015	940	NAME CHANGE RECOGNIZED	SOUTHWESTERN/SWN;	
07/07/2015	899	TRF OF ORR FILED	3	

0003	10/01/2001 - MARBOB ENE CORP - NM2056 SW/NM	
0004	/A/ AC 534 RLTY RATE-SLIDING SCH D EFF 6/29/1934	
0005	THRU 12/31/1959	
0006	/B/ THE OPERATOR MUST USE THE PRODUCTION HISTORY	·
0007	FROM THE 1ST CLAIM YEAR IN ORDER TO CALCULATE A	
8000	SUBSEQUENT REDUCTION IN THE ESTABLISHED STRIPPER	

0009 REDUCED ROYALTY RATE TO BE USED DURING THE 2ND CLAIM 0010 YEAR.

0011 BONDED OPERATORS/LESSEES

0012 06/26/2003 - MARBOB ENE CORP - NM2056 SW/NM 0013 04/10/2006 - MARBOB BONDED LESSEE NM2056/SW

0014 04/25/2007 -LOBOS ENERGY PARTNERS LLC NMB000260 S/W;

0015 06/17/2011 - COG OPERTATING

Remarks

Line Nr

0016 10/13/2013 /C/ACT OF 08/08/1976 ROYALTY REDUCTION 0017 RLTY 12.5% FOR T. 17 S., R. 29 E., SEC 14, NENE IN

0018 THE YESO FORMATION ONLY.

Run Time: 12:39 PM

Page 1 of 2

Run Date:

04/29/2016

(MASS) Serial Register Page

01 02-25-1920;041STAT0437;30USC226

Case Type 311111: O&G LSE NONCOMP PUB LAND Commodity 459: OIL & GAS Case Disposition: AUTHORIZED

**Total Acres** 160.000

Serial Number

NMLC-- 0 068722

Serial Number: NMLC-- 0 068722

Name & Address		Int Rei	% Interest	
ALAMO RESOURCES II LLC	820 GESSNER SUTE 1650	HOUSTON TX 77024	OPERATING RIGHTS	0 000000000
MACK C CHASE TRUSTÉE	PO BOX 693	ARTESIA NM 88210	OPERATING RIGHTS	0 000000000
MACK ENERGY CORP	PO BOX 960	ARTESIA NM 88211	OPERATING RIGHTS	0 000000000
SLAYTON PAUL	BOX 2035	ROSWELL NM 882022035	LESSEE	100 000000000

Serial Number: NMLC-- 0 068722

Mer Twp Rng Sec	ŞТур	5Nr Suff Subdivision	District/Field Office	County	Mgmt Agency
23 01705 0290E 010	ALIQ	W2W2,	CARLSBAD FIELD OFFICE	EDDY	BUREAU OF LAND MGMT

Serial Number: NMLC-- 0 068722

Act Date	Code	Action	Action Remark	Pending Office
08/16/1948	124	APLN RECD		
08/30/1949	237	LEASE ISSUED		
09/01/1949	496	FUND CODE	05;145003	
09/01/1949	530	RLTY RATE - 12 1/2%		•
09/01/1949	868	EFFECTIVE DATE		
11/06/1956	650	HELD BY PROD - ACTUAL	/2/	
11/06/1956	658	MEMO OF 1ST PROD-ACTUAL	/1/	
03/28/1957	102	NOTICE SENT-PROD STATUS		
06/18/1987	963	CASE MICROFILMED/SCANNED	CNUM 101,423 DS	
05/26/1986	140	ASGN FILED	FEATHERSTONE/SLAYTON	
06/20/1988	:39	ASGN APPROVED	EFF 06/01/88;	
05/25/1990	932	TRF OPER RGTS FILED	AMCO PROD/MACK ENE	
07/24/1990	933	TRF OPER RGTS APPROVED	EFF 06/01/90;	
03/02/1992	933	TRF OPER RGTS APPROVED	EFF 12/01/91;	
10/01/1992	621	RLTY RED-STRIPPER WELL	2.1%;/1/	•
02/10/1993	625	RLTY REDUCTION APPV	/1/	
04/07/1993	909	BOND ACCEPTED	EFF 04/05/93;NM2151	
03/24/1995	932	TRF OPER RGTS FILED	MACK ENERGY/CHASE TR	
06/08/1995	933	TRF OPER RGTS APPROVED	EFF 04/01/95;	
02/01/2002	621	RLTY RED-STRIPPER WELL	1.3%;/2/	•
04/01/2003	621	RLTY RED-STRIPPER WELL	1.3%;/3/	•
04/08/2003	625	RLTY REDUCTION APPV	/2/	
09/07/2004	625	RLTY REDUCTION APPV	/3/	•
11/08/2004	974	AUTOMATED RECORD VERIF	ВСО	
01/09/2006	932	TRF OPER RGTS FILED	MACK C &/HANSON WA; 1	
02/16/2006	933	TRF OPER RGTS APPROVED	EFF 02/01/06;	
02/16/2006	974	AUTOMATED RECORD VERIF	NNA	
12/15/2007	246	LEASE COMMITTED TO CA	CA NM120425	
08/05/2008	932	TRF OPER RGTS FILED	WARREN ET/DORAL ENE;1	
09/30/2008	933	TRF OPER RGTS APPROVED	EFF 09/01/08;	•
09/30/2008	974	AUTOMATED RECORD VERIF	MV	
06/28/2010	932	TRF CPER RGTS FILED	DORAL ENE/ALAMO RES;1	•
08/17/2010	933	TRF OPER RGTS APPROVED	EFF 07/01/10;	•

Run Time: 12:41 PM

Serial Number

NMNM-- - 125007

Page 1 of 1

Run Date:

04/29/2016

(MASS) Serial Register Page

01 02-25-1920;041STAT0437;30USC181ETSEQ Case Type 312011: O&G LSE COMP PUBLIC

160.000

Commodity 459: OIL & GAS Case Disposition: AUTHORIZED

Serial Number: NMNM-- - 125007

**Total Acres** 

Name & Address			Int Rel	% Interest	
COG OPERATING LLC	600 W ILLINOIS AVE	MIDLAND TX 797014882	OPERATING RIGHTS	0.000000000	
COG OPERATING LLC	600 W ILLINOIS AVE	MIDLAND TX 797014882	LESSEE	95.000000000	
CONCHO OIL & GAS LLC	600 W ILLINOIS AVE, ONE CON	NCHO CEI MIDLAND TX 797014882	LESSEE	5.000000000	

Serial Number: NMNM- - 125007

Mer Twp Rng Sec	5Typ	SNr Suff Subdivision	District/Field Office	County	Mgmt Agency
23 01705 0290E 011	ALIQ	NE.	CARLSBAD FIELD OFFICE	EDDY	BUREAU OF LAND MGMT

Serial Number: NMNM- - 125007

			Solial Mullipet. Helpfull—	
Act Date	Code	Action	Action Remark	Pending Office
01/11/1955	387	CASE ESTABLISHED		
02/01/1955	496	FUND CODE	05;145003	
02/01/1955	532	RLTY RATE 12.5-25% SCH B		
02/01/1955	868	EFFECTIVE DATE		
07/15/1986	650	HELD BY PROD - ACTUAL	•	
01/01/2005	1 209	CASE CREATED BY SEGR	OUT OF NMNM016786;	
01/01/2005	232	LEASE COMMITTED TO UNIT	NMNM111789X;DODD	
06/01/2009	246	LEASE COMMITTED TO CA	NMNM123608	
06/28/2010	974	AUTOMATED RECORD VERIF	SSP	
04/18/2011	140	ASGN FILED	MARBOB EN/COG OPERA	.;1
04/18/2011	140	ASGN FILED	MARBOB EN/COG OPERA	.72
04/18/2011	932	TRF OPER RGTS FILED	MARBOB E/COG OPERA	;1
04/18/2011	932	TRF OPER RGTS FILED	MARBOB EN/COG OPERA	4;1
04/18/2011	932	TRF OPER RGTS FILED	MARBOB EN/COG OPERA	.,2
04/18/2011	932	TRF OPER RGTS FILED	MARBOB EN/COG OPERA	43
06/24/2011	933	TRF OPER RGTS APPROVED	EFF: 05/01/2011;1	
06/24/2011	933	TRF OPER RGTS APPROVED	EFF: 05/01/2011;2	
06/24/2011	933	TRF OPER RGTS APPROVED	EFP: 05/01/2011;3	
06/24/2011	933	TRF OPER RGTS APPROVED	EFF: 05/01/2011;4	
06/24/2011	974	AUTOMATED RECORD VERIF	MJD	
07/12/2011	139	ASGN APPROVED	EFF 05/01/11;	
07/12/2011	974	AUTOMATED RECORD VERIF	MV	
03/01/2012	246	LEASE COMMITTED TO CA	CA NM129231	
03/01/2012	246	LEASE COMMITTED TO CA	CA NM129991	
Line Nr	Remai	rke	Serial Num	nber: NMNM 125007

0001

06/24/2011 - OPERATOR BONDED - COG OPERATING

# Submarine 10 Federal Com 4H Battery Notices

December 10, 2012

Carol Sanford Garrett 1712 S. Jackson Amarillo, TX 79102

Certified Mail Article Number: 91 7199 9991 7030 4044 9241

Re: Notice of Surface Commingle

Carol Sanford Garrett,

This letter will serve as notice under Rule 104.F (3) that COG Operating LLC has requested administrative approval from the Oil Conservation Division in Santa Fe, NM for surface commingling of the following wells:

Production from the north half of Section 10 and the north half of Section 11 to be gathered at Submarine 10 Federal Com 4H CTB, separate well test to be conducted for each well.

Submarine 10 Fed Com 1H Eddy County, NM API # pending Surface: 460 FNL & 285 FEL, Sec 10 T17S, R29E, Unit A

Submarine 10 Fed/Com 3H / Eddy County, NM API # 30-015-40543 Surface: 1605 FNL & 85 FEL, Sec 10 T17S, R29E, Unit H

Submarine 11 Fed Com 1H Eddy County, NM API # pending Surface: 330 FNL & 10 FWL, Section 11 T17S, R29E, Unit D

Submarine 11 Fed Com 3H Eddy County, NM API # 30-015-40546 Surface: 1605 FNL & 85 FWL, Section 11 T17S, R29E, Unit E

Submarine 10 Fed Com 2H Eddy County, NM API#30-015-40358 Surface: 945 FNL & 15 FEL, Sec 10 T17S, R29E, Unit A

Submarine 10 Fed Com 4H Eddy County, NM API # 30-015-40545 Surface: 2285 FNL 40 FEL, Sec 10 T17S, R29E, Unit H

Submarine 11 Fed Com 2H Eddy County, NM API # 30-015-40359 Surface: 945 FNL & 155 FWL, Section 11 T17S, R29E, Unit D

Submarine 11 Fed Com 4H Eddy County, NM API # 30-015-40360 Surface: 2285 FNL & 130 FWL, Section 11 T170 D205 11-4 5

Should your company have any obje notice. The Division Director may as has been made within the 20 days a

Please contact me at 432-221-0467

Sincerely,

Brian Malorino Regulatory Analyst COG Operating LLC

Attachments: Surface Map

SENDER COMPLETE THIS SECTION. ■ Complete items 1, 2, and 3. Also complete Item 4 if Restricted Delivery is desired. Print your name and address on the reverse so that we can return the card to you.

Attach this card to the back of the maliplece, or on the front if space permits.

1. Article Addressed to:

Carol Sanford Garrett 1712 S. Jackson Amarillo, TX 79102

Ì	CONTRACT PARTIES	CTIONONDEL	IVERY)
٦	A. Signature		بيلا
1	* kwl D	meth	Address
1	B. Received by ( Prin	ted Name) /	C. Date of Delive
	Can / Ba	rett	12201
┨	D. Is delivery address		
	If YES, enter delive	ery address belo	w: 🖸 No
ÿ			
4			•
Į			
L			
	Service Type     Certified Mail	Express Ma	ali
	Registered		elpt for Merchand
	53 (	7000	

_		- 12F)	
3.	Service Type ED Certified Mail	Express Mail	
	Registered	Return Recei	
	☐ Insured Mail	COD.	
4.	Restricted Deliver	v? (Extra Fee)	☐ Yes

91 7199 9991 7030 4044 9241

December 10, 2012

Paul Slayton PO Box 2035 Roswell, NM 88201

Certified Mail Article Number: 91 7199 9991 7030 4044 9265

Re: Notice of Surface Commingle

Paul Slayton,

This letter will serve as notice under Rule 104.F (3) that COG Operating LLC has requested administrative approval from the Oil Conservation Division in Santa Fe, NM for surface commingling of the following wells:

Production from north half of Section 10 and north half of Section 11 to be gathered at Submarine 10 Federal Com 4H CTB, separate well test to be conducted for each well.

Submarine 10 Fed Com 1H Eddy County, NM API # pending Surface: 460 FNL & 285 FEL, Sec 10 T17S, R29E, Unit A

Submarine 10 Fed Com 3H Eddy County, NM API # 30-015-40543 Surface: 1605 FNL & 85 FEL, Sec 10 T17S, R29E, Unit H

Submanne 11 Fed Com 1H Eddy County, NM API # pending Surface: 330 FNL & 10 FWL, Section 11 T17S, R29E, Unit D

Submarine 11 Fed Com 3H Eddy County, NM API # 30-015-40546 Surface: 1605 FNL & 85 FWL, Section 11 T17S, R29E, Unit E

Submarine 10 Fed Com 2H Eddy County, NM -API # 30-015-40358 Surface: 945 FNL & 15 FEL, Sec 10 T17S, R29E, Unit A

Submarine 10 Fed Com 4H Eddy County, NM API # 30-015-40545 Surface: 2285 FNL 40 FEL, Sec 10 T17S, R29E, Unit H

Submarine 11 Fed Com 2H Eddy County, NM API # 30-015-40359 Surface: 945 FNL & 155 FWL, Section 11 T17S, R29E, Unit D

Submarine 11 Fed Com 4H Eddy County, NM API#30-015-40360 Surface: 2285 FNL & 130 FWL, Section 11

Should your company have any obje notice. The Division Director may ar has been made within the 20 days a

Please contact me at 432-221-0467

Sincerely.

Brian Maiorino Regulatory Analyst COG Operating LLC

Attachments: Surface Map

-	
13	Complete Items 1, 2, and 3. Also complete
	Item 4 if Restricted Delivery is desired.
댸	Print your name and address on the reverse
	so that we can return the card to you.

SENDER! COMPLETE THIS SECTION.

Attach this card to the back of the malipiece. or on the front if space permits.

1. Article Addressed to:

Paul Slayton PO Box 2035 Roswell, NM 88201

		·
CHOMISTALLINIE	RECTION ON OFF	IVERY).
X Streetire	andren	☐ Agent ☐ Addres
B Hopewood by (1	Anteg Name)	C. Date of Deliv
	ess different from ker elivery address belov	

Bux 2035

_	Restricted Deliver	CO.D.	[] Yea
	☐ Registered		olpt for Merchan
	X Certified Mail	☐ Express Me	H
٠.	carros typo		

	Yes

91 7199 9991 7030 4044 9265

December 10, 2012

Barbara Ann Quail Malone 4424 80<sup>th</sup> Street Lubbock, TX 79424

Certified Mail Article Number: 91 7199 9991 7030 4044 9258

Re: Notice of Surface Commingle

Barbara Ann Quail Malone,

This letter will serve as notice under Rule 104.F (3) that COG Operating LLC has requested administrative approval from the Oil Conservation Division in Santa Fe, NM for surface commingling of the following wells:

Production from the north half of Section 10 and the north half of Section 11 to be gathered at Submarine 10 Federal Com 4H CTB, separate well test to be conducted for each well.

Submarine 10 Fed Com 1H Submarine 10 Fed Com 2H Eddy County, NM Eddy County, NM API # pending API # 30-015-40358 Surface: 460 FNL & 285 FEL, Sec 10 Surface: 945 FNL & 15 FEL, Sec 10 T175, R29E, Unit A T17S, R29E, Unit A Submarine 10 Fed Com 3H Submarine 10 Fed Com 4H Eddy County, NM Eddy County, NM API # 30-015-40543 API # 30-015-40545 Surface: 1605 FNL & 85 FEL, Sec 10 Surface: 2285 FNL 40 FEL, Sec 10 T17S, R29E, Unit H T175, R29E, Unit H Submarine 11 Fed Com 2H Submarine 11 Fed Com 1H Eddy County,NM Eddy County, NM API # 30-015-40359 API # pending Surface: 330 FNL & 10 FWL, Section 11 Surface: 945 FNL & 155 FWL, Section 11 T175, R29E, Unit D T17S, R29E, Unit D Submarine 11 Fed Com 3H Submarine 11 Fed Com 4H Eddy County, NM Eddy County, NM API # 30-015-40360 API # 30-015-40546 Surface: 1605 FNL & 85 FWL, Section 11 Surface: 2285 FNL & 130 FWL, Section 11 T178, R29E, Unit E SENDER COMPLETE THIS SECTION GONDATE OF DESCRIPTION OF THE PROPERTY AND THE PROPERTY A Complete Items 1, 2, and 3. Also complete Item 4 if Restricted Delivery is desired. □ Agent D Print your name and address on the reverse Should your company have any ob-□ Addressee so that we can return the card to you. notice. The Division Director may C. Date of Delivery Attach this card to the back of the maliplece, has been made within the 20 days or on the front if space permits. D. Is delivery address different from item 1? ☐ Yes Article Addressed to: If YES, enter delivery address below: Please contact me at 432-221-046 Barbara Ann Quail Malone 4424 80th Street Sincerely. Lubbock, TX 79424 3. Service Type Brian Maiorino Certified Mail ☐ Express Mail Regulatory Analyst ☐ Registered ☐ Return Receipt for Merchandise ☐ Insured Mail C.O.D. COG Operating LLC 4. Restricted Delivery? (Extre Fee) ☐ Yes 91 7199 9991 7030 4044 9258 Attachments: Surface Map PS Form 3811, February 2004 Domestic Return Receipt 72595-02-M-1540

_				,	
DATE IN	Suspense	ENGNEER	LOGGED IN	TYPE	APP NO

ABOVE THIS LINE FOR DIMISION USE ONLY

#### NEW MEXICO OIL CONSERVATION DIVISION

- Engineering Bureau -1220 South St. Francis Drive, Santa Fe, NM 87505



bmaioring@concho.com

e-mail Address

administrative application checklist THIS CHECKLIST IS MANDATORY FOR ALL ADMINISTRATIVE APPLICATIONS FOR EXCEPTIONS TO DIVISION RULES AND REGULATIONS WHICH REQUIRE PROCESSING AT THE DIVISION LEVEL IN SANTA FE Application Acronyms: [NSL-Non-Standard Location] [NSP-Non-Standard Proration Unit] [SD-Simultaneous Dedication] [DHC-Downhole Commingling] [CTB-Lease Commingling] [PLC-Pool/Lease Commingling] [PC-Pool Commingling] [OLS - Off-Lease Storage] [OLM-Off-Lease Measurement] [WFX-Waterflood Expansion] [PMX-Pressure Maintenance Expansion] [SWD-Salt Water Disposal] [IPI-Injection Pressure Increase] [EOR-Qualified Enhanced Oil Recovery Certification] [PPR-Positive Production Response] TYPE OF APPLICATION - Check Those Which Apply for [A] [1] Location - Spacing Unit - Simultaneous Dedication □ NSL □ NSP □ Check One Only for [B] or [C] Commingling - Storage - Measurement □ DHC □ CTB □ PLC □ PC □ OLS □ OLM [C] Injection - Disposal - Pressure Increase - Enhanced Oil Recovery ☐ WFX ☐ PMX ☐ SWD ☐ IPI ☐ EOR ☐ PPR [D] Other: Specify [2] NOTIFICATION REQUIRED TO: - Check Those Which Apply, or Does Not Apply Working, Royalty or Overriding Royalty Interest Owners [A] [B] Offset Operators, Leaseholders or Surface Owner (C1 Application is One Which Requires Published Legal Notice [D] Notification and/or Concurrent Approval by BLM or SLO U.S. Bureau of Land Management - Commissioner of Public Lands, State Land Office For all of the above, Proof of Notification or Publication is Attached, and/or, [E] [F] Waivers are Attached SUBMIT ACCURATE AND COMPLETE INFORMATION REQUIRED TO PROCESS THE TYPE [3] OF APPLICATION INDICATED ABOVE. **CERTIFICATION:** I hereby certify that the information submitted with this application for administrative [4] approval is accurate and complete to the best of my knowledge. I also understand that no action will be taken on this application until the required information and notifications are submitted to the Division. Note: Statement must be completed by an individual with managerial and/or supervisory capacity. Brian Majorino Regulatory Analyst 12/11/12 Print or Type Name Signature Title Date

<u>District I</u> 1625 N. French Drive, Hobbs, NM 88240

District II
BIL S. First St., Artesia, NM 88210
District III 1000 Rio Brazos Road, Aztec, NM 87410

District IV 1220 S. St Francis Dr. Santa Fc, NM 87505

State of New Mexico Energy, Minerals and Natural Resources Department

OIL CONSERVATION DIVISION 1220 S. St Francis Drive Santa Fe, New Mexico 87505

Submit the original application to the Santa Fe office with one copy to the

Form C-107-B Revised August 1, 2011

appropriate District Office. APPLICATION FOR SURFACE COMMINGLING (DIVERSE OWNERSHIP)

OPERATOR NAME:	OPERATOR NAME: COG Operating LLC						
OPERATOR ADDRESS: One Concho Center, 600 W. Illinois Avenue, Midland, TX 79701							
APPLICATION TYPE:				· · · · · · · · · · · · · · · · · · ·			
Pool Commingling ALease	Commingling	g ☐Pool and Lease Cor	mmingling Off-Lease	Storage and Measur	ement (Only if not Surface	Commingled)	
LEASE TYPE:	e 🔲	State	ral				
Is this an Amendment to exist							
Have the Bureau of Land Ma	anagement (	BLM) and State Land	l office (SLO) been not	ified in writing o	of the proposed comm	ingling	
⊠Yes □No	•	<del></del>					
,			L COMMINGLINGS with the following in				
(1) Pool Names and Codes	(1) Pool Names and Codes    Gravities / BTU of Non-Commingled Production   Calculated Gravities / BTU of Commingled Production   Calculated Value of Commingled Production   Volumes   Vol						
					]		
			1		1		
			1				
			4				
(2) Are any wells producing a (3) Has all interest owners be (4) Measurement type:  (5) Will commingling decrease	en notified by Metering	y certified mail of the pro  Other (Specify)	- ·	Yes No.	ing should be approved		
		, ,	SE COMMINGLIN			······································	
() 5 11 16-1 D	11.05-1 5		ts with the following in				
(i) Pool Name and Code. Do (2) Is all production from sam (3) Has all interest owners bee (4) Measurement type:	ne source of s n notified by	upply? Yes IN certified mail of the pro	lo '	(309) ⊠Yes □N	da .		
		1 /	LEASE COMMIN				
(1) Complete Sections A and	E.	rtease attach sneet	ts with the following is	niormation			
	, (D		ORAGE and MEA ets with the following		•		
(1) Is all production from san	ie source of s			INTUFMACION	······	<del></del>	
(2) Include proof of notice to							
	(E) AD		DRMATION (for all its with the following in		ypes)		
(1) A schematic diagram of fo	cility, includ		is with the lunowing h	notilianou			
(2) A plat with lease boundari (3) Lease Names, Lease and	ies showing a	ill well and facility locat	ions Include lease numbe	rs if Federal or St	nte lands are involved.		
I hereby certify that the informa	tion above is	true and complete to the	best of my knowledge ar	ıd belief			
SIGNATURE:	نــ	т	ITLE:_Regulatory Analys	:i [	DATE_12/11/12		
TYPE OR PRINT NAME_Bit	an Maiorino_			TELEPHONE	NO.:_432-221-0467		
E-MAII ADDRESS: hmaioria	no@concho e	'nm					

Bureau of Land Management Carlsbad Field Office 620 East Greene Street Carlsbad, New Mexico 88220 575-234-5972

Submarine 10 Fed Com 1H 3001541300 CA-NM129933, Submarine 10 Fed Com 2H 3001540358 CA- NM129933, Submarine 10 Fed Com 3H 3001540543 CA-NM130988, Submarine 10 Fed Com 4H 3001540545 CA-NM130988, Submarine 11 Fed Com 1H 3001541301 CA-NM129231, Submarine 11 Fed Com 2H 3001540359 CA-NM129231, Submarine 11 Fed Com 3H 3001540360 CA-NM129991

# July 26, 2016 Condition of Approval

# Commingling of CA production and off CA Storage, Measurement, & Sales of Production

- 1. This approval is subject to like approval by the New Mexico Oil Conservation Division.
- 2. This agency shall be notified of any spill or discharge as required by NTL-3A.
- 3. This agency reserves the right to modify or rescind approval whenever it determines continued use of the approved method may adversely affect the surface or subsurface environments.
- 4. This approval does not constitute right-of-way approval for any off-lease activities. Within 30 days, an application for right-of-way approval must be submitted to the Realty Section if not already done.
- 5. Approval for combining production from various sources is a privilege which is granted to lessees for the purpose of aiding conservation and extending the economic life of leases. Applicants should be cognizant that failure to operate in accordance with the provisions outlined in the Authorized Officer's conditions of approval and/or subsequent stipulations or modifications will subject such approval to revocation.
- 6. Gas measurement for allocation must be measured as per Onshore Order #5 and API regulations for sales meters.
- 7. All gas and oil subject to royalty shall be measured as per federal regulations and shall be reported to ONRR as required. All gas which is vented, flared or used on lease shall be reported as per NTL-4A to ONRR. All gas which is vented or flared shall be subject to royalty, unless prior approval was given by the authorized officer.
- 8. This agency shall be notified of any change in sales method or location of sales point.
- 9. Additional wells and/or leases/CA require additional commingling approvals.
- 10. Notify this office 24 Hrs. prior to any meter proving to allow time for an inspector to witness.
- 11. If any wells are added to Lease NM125007 or if a well which is presently on Lease NM125007 is recompleted into another zone. This approval will no-longer be valid until it has been reevaluated and the royalty rate is determined to still fall under the same 12.5% in which this approval is being approved.