District I 1625 N. French Dr., Hobbs, NM 88240 Phone: (575) 393-6161 Fax: (575) 393-0720 District II 811 S. First St., Artesia, NM 88210 Phone: (575) 748-1283 Fax: (575) 748-9720 District III 1000 Rio Brazos Road, Aztec, NM 87410 Phone: (505) 334-6178 Fax: (505) 334-6170 District IV 1220 S. St. Francis Dr., Santa Fe, NM 87505

Phone: (505) 476-3460 Fax: (505) 476-3462

Dedicated Acres

160.00

¹³ Joint or Infill

Consolidation Code

State of New Mexico

Form C-102

Energy, Minerals & Natural Resources Department

Revised August 1, 2011

OIL CONSERVATION DINMOIL CONSERVATION to appropriate **ARTESIA DISTRICT** 1220 South St. Francis Dr.

District Office

Santa Fe, NM 87505

FEB 20 2018

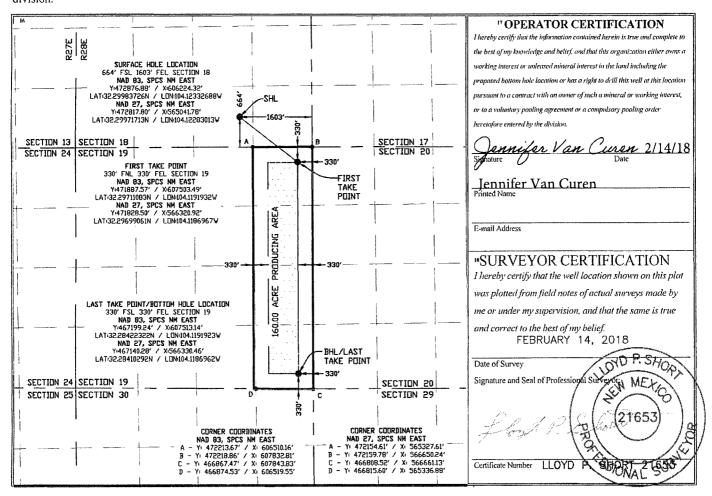
☐ AMENDED REPORT

WELL LOCATION AND ACREAGE DEDICATEOURIEST

		V Y		CELLO	A WIND YOU	THOU DEDIC	MEGELAKI	<i>y</i>			
API Number			_	² Pool Code		³ Pool Name					
30-015-44735				15011		CULEBRA BLUFF, SOUTH (B				ONE SPRING)	
⁴ Property Code			⁵ Property Name						6 Well Number		
320806		MARINER FEE 23-28-19 TB							9H		
⁷ OGRID №.		⁸ Operator Name							⁹ Elevation		
372098		MARATHON OIL PERMIAN LLC						3065'			
" Surface Location											
UL or lot no.	Section	Township	Range	Lot Idn	Feet from the	North/South line	Feet from the	Eas	t/West line	County	
0	18	23S	28E		664	SOUTH	1603	EAS	ST	EDDY	
" Bottom Hole Location If Different From Surface											
UL or lot no.	Section	Township	Range	Lot Idn	Feet from the	North/South line	Feet from the	East	t/West line	County	
P	19	23S	28E		330	SOUTH	330	EAS	ST	EDDY	

No allowable will be assigned to this completion until all interests have been consolidated or a non-standard unit has been approved by the division.

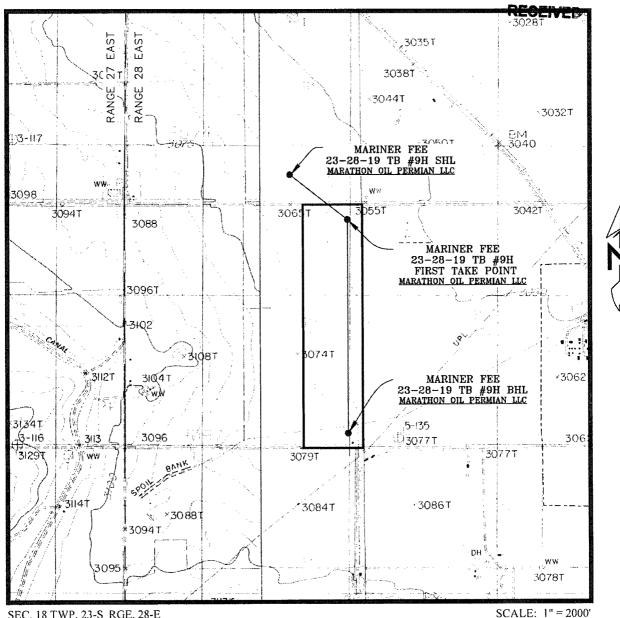
⁵ Order No.



RW7-22-2018

NM OIL CONSERVATION LOCATION VERIFICATION MAPARTESIA DISTRICT

FEB 20 2018



SEC. 18 TWP. 23-S RGE. 28-E

SURVEY: N.M.P.M. COUNTY: EDDY

DESCRIPTION: 664' FSL & 1603' FEL

ELEVATION: 3065'

OPERATOR: MARATHON OIL PERMIAN LLC

LEASE: MARINER FEE 23-28-19

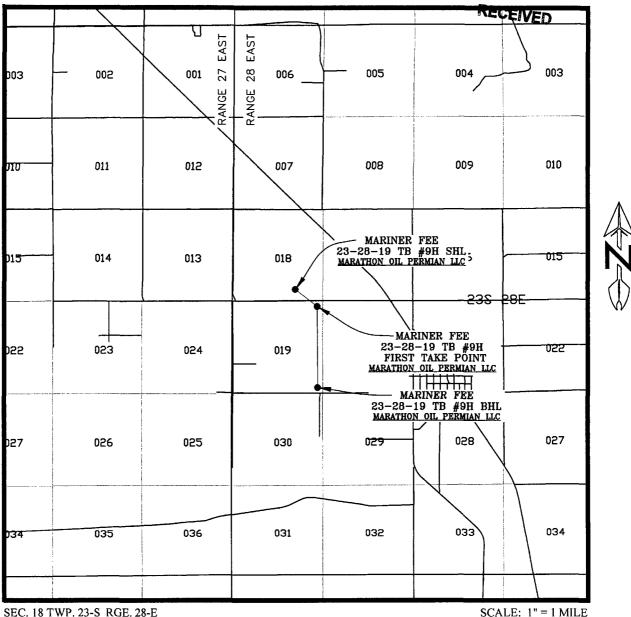
U.S.G.S. TOPOGRAPHIC MAP: LOVING, N.M.

CONTOUR INTERVAL = 10'

VICINITY MAP

NM OIL CONSERVATION ARTESIA DISTRICT

FEB 20 2018



SEC. 18 TWP. 23-S RGE. 28-E

SURVEY: N.M.P.M. COUNTY: EDDY

DESCRIPTION: 664' FSL & 1603' FEL

ELEVATION: 3065'

OPERATOR: MARATHON OIL PERMIAN LLC

LEASE: MARINER FEE 23-28-19

U.S.G.S. TOPOGRAPHIC MAP: LOVING, N.M.