District I
1625 N. French Dr., Hobbs, NM 88240
Phone: (575) 393-6161 Fax: (575) 393-0720
District II
811 S. First St., Artesia, NM 88210
Phone: (575) 748-1283 Fax: (575) 748-9720
District III
1000 Rio Brazos Road, Aztec, NM 87410
Phone: (505) 334-6178 Fax: (505) 334-6170
District III
220 S. St. Francis Dr., Santa Fe, NM 87505

Phone: (505) 476-3460 Fax: (505) 476-3462

320.00

State of New Mexico

NM Oil CONSERVATION Revised August 1, 2011

Energy, Minerals & Natural Resources Department District Jubmit one copy to appropriate

OIL CONSERVATION DIVISION

1220 South St. Francis Dr. MAR 2 8 2018

Form C-102

Form C-102

MAR 2 8 2018

1220 South St. Francis Dr. Santa Fe, NM 87505

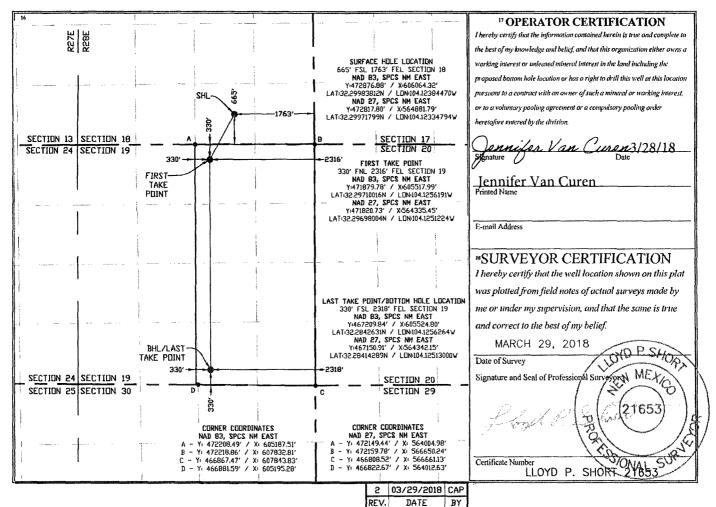
☐ AMENDED REPORT

RECEIVED

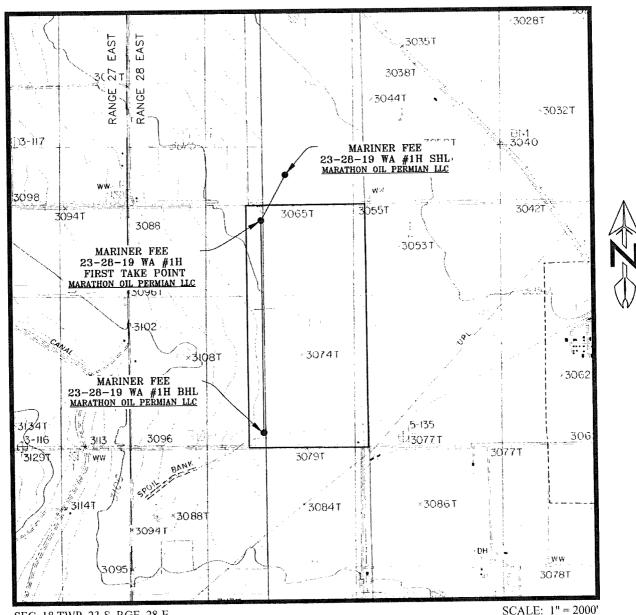
WELL LOCATION AND ACREAGE DEDICATION PLAT

30-015-44849			² Pool Code			³ Pool Name					
				98220	-	PURPLE SAGE (WOLFCAMP)					
⁴ Property Code		⁵ Property Name							⁶ Well Number		
320807		MARINER FEE 23-28-19 WA							1H		
⁷ OGRID №.		⁸ Operator Name							⁹ Elevation		
372098		MARATHON OIL PERMIAN LLC							3066'		
¹⁰ Surface Location											
UL or lot no.	Section	Township	Range	Lot Idn	Feet from the	North/South line	Feet from the	East	West line	County	
0	18	23S	28E		665	SOUTH	1763	EAS	it	EDDY	
" Bottom Hole Location If Different From Surface											
UL or lot no.	Section	Township	Range	Lot Idn	Feet from the	North/South line	Feet from the	East	West line	County	
0	19	23S	28E		330	SOUTH	2318	EAS	ST	EDDY	
12 Dedicated Acres 13 Joint or Infill 14 Consolidation Code 15 Order No.											

No allowable will be assigned to this completion until all interests have been consolidated or a non-standard unit has been approved by the division.



LOCATION VERIFICATION MAP



SEC. 18 TWP. 23-S RGE. 28-E

SURVEY: N.M.P.M. COUNTY: EDDY

DESCRIPTION: 665' FSL & 1763' FEL

ELEVATION: 3066'

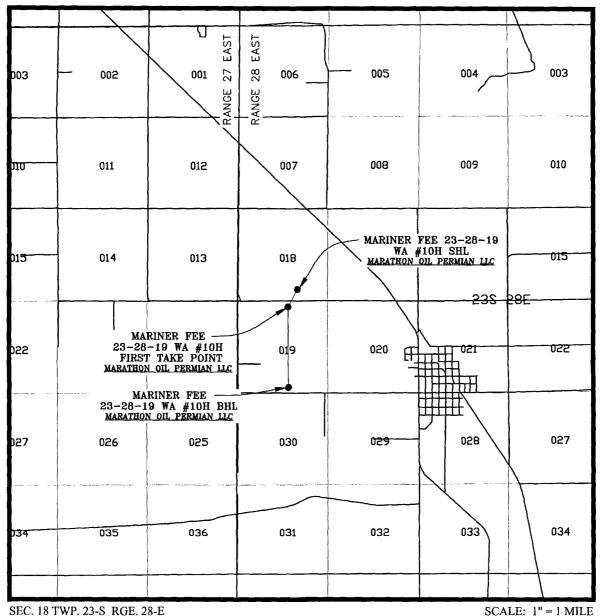
OPERATOR: MARATHON OIL PERMIAN LLC

LEASE: MARINER FEE 23-28-19

U.S.G.S. TOPOGRAPHIC MAP: LOVING, N.M.

CONTOUR INTERVAL = 10'

VICINITY MAP



SEC. 18 TWP. 23-S RGE. 28-E

SURVEY: N.M.P.M. COUNTY: EDDY

DESCRIPTION: 665' FSL & 1763' FEL

ELEVATION: 3066'

OPERATOR: MARATHON OIL PERMIAN LLC

LEASE: MARINER FEE 23-28-19

U.S.G.S. TOPOGRAPHIC MAP: LOVING, N.M.

PREPARED BY:
R-SQUARED GLOBAL, LLC
1309 LOUISVILE AVENUE, MONROE, LA 71201
318-323-6900 OFFICE
JOB No. R3797_008