1301 W. Grand Ave., Artesia, NM 88210

District III 1000 Rio Brazos Rd., Aztec, NM 87410

1220 S. St. Francis Dr., Santa Fe, NM 87505

State of New Mexico Energy Minerals and Natural Resources

> Department Oil Conservation Division 1220 South St. Francis Dr. Santa Fe, NM 87505

July 21, 2008 For temporary pits, closed-loop sytems, and below-grade tanks, submit to the appropriate NMOCD District Office.

Form C-144

For permanent pits and exceptions submit to the Santa Fe Environmental Bureau office and provide a copy to the appropriate NMOCD District Office.

### Pit, Closed-Loop System, Below-Grade Tank, or Proposed Alternative Method Permit or Closure Plan Application

| Type of action:   | X Permit of a pit, closed-loop system, below-grade tank, or proposed alternative method              |
|-------------------|--|
|                   | Closure of a pit, closed-loop system, below-grade tank, or proposed alternative method               |
|                   | Modification to an existing permit   |
|                   | Closure plan only submitted for an existing permitted or non-permitted pit, closed-loop system,      |
|                   | below-grade tank, or proposed alternative method   |
| Please submit one | application (Form C-144) per individual pit, closed-loop system, below-grade tank or alternative reg |

Instructions: I uest

Please be advised that approval of this request does not relieve the operator of liability should operations result in pollution of surface water, ground water or the environment. Nor does approval relieve the operator of its responsibility to comply with any other applicable governmental authority's rules, regulations or ordinances.

| Operator: Burlington Resources Oil & Gas Company, LP OGRID#: 14538   |
|--|
| Address: PO Box 4289, Farmington, NM 87499   |
| Facility or well name: SUNRAY K COM A 2  |
| API Number: 3004521170 OCD Permit Number:  |
| U/L or Qtr/Qtr: G Section: 32 Township: 31N Range: 10W County: San Juan  |
| Center of Proposed Design: Latitude: 36.85762°N Longitude: -107.90175°W NAD: X 1927 1983   |
| Surface Owner: Federal X State Private Tribal Trust or Indian Allotment  |
| Pit: Subsection F or G of 19.15.17.11 NMAC  Temporary: Drilling Workover  Permanent Emergency Cavitation P&A  Lined Unlined Liner type: Thickness mil LLDPE HDPE PVC Other  String-Reinforced  Liner Seams: Welded Factory Other Volume: bbl Dimensions L x W x D  |
| Closed-loop System: Subsection H of 19.15.17.11 NMAC  Type of Operation: P&A Drilling a new well Workover or Drilling (Applies to activities which require prior approval of a permit or notice of intent)  Drying Pad Above Ground Steel Tanks Haul-off Bins Other  Lined Unlined Liner type: Thickness mil LLDPE HDPE PVD Other  Liner Seams: Welded Factory Other   |
| X   Below-grade tank:   Subsection I of 19.15.17.11 NMAC     Volume:   120   bbl   Type of fluid:   Produced Water     Tank Construction material:   Metal     Secondary containment with leak detection   X   Visible sidewalls, liner, 6-inch lift and automatic overflow shut-off     Visible sidewalls and liner   Visible sidewalls only   Other     Liner Type:   Thickness   mil   HDPE   PVC   X   Other   Unspecified |
| 5 Alternative Method: Submittal of an exception request is required. Exceptions must be submitted to the Santa Fe Environmental Bureau office for consideration of approval.   |

| Fencing: Subsection D of 19.15.17.11 NMAC (Applies to permanent pit, temporary pits, and below-grade tanks)  Chain link, six feet in height, two strands of barbed wire at top (Required if located within 1000 feet of a permanent residence, school, hospital, in Four foot height, four strands of barbed wire evenly spaced between one and four feet  X Alternate. Please specify 4' hog wire fencing topped with two strands barbed wire.  | stitution or chi | urch)    |
|--|------------------|----------|
| Netting: Subsection E of 19.15.17.11 NMAC (Applies to permanent pits and permanent open top tanks)  X Screen Netting Other  Monthly inspections (If netting or screening is not physically feasible)   |                  |          |
| Signs: Subsection C of 19.15.17.11 NMAC  12" X 24", 2" lettering, providing Operator's name, site location, and emergency telephone numbers  X Signed in compliance with 19.15.3.103 NMAC  |                  |          |
| Administrative Approvals and Exceptions:  Justifications and/or demonstrations of equivalency are required. Please refer to 19,15.17 NMAC for guidance.  Please check a box if one or more of the following is requested, if not leave blank:  X Administrative approval(s): Requests must be submitted to the appropriate division district of the Santa Fe Environmental Bureau office for con (Fencing/BGT Liner)  Exception(s): Requests must be submitted to the Santa Fe Environmental Bureau office for consideration of approval.  | isideration of a | pproval. |
| Siting Criteria (regarding permitting): 19.15.17.10 NMAC Instructions: The applicant must demonstrate compliance for each siting criteria below in the application. Recommendations of acceptable source material are provided below. Requests regarding changes to certain siting criteria may require administrative approval from the appropriate district office or may be considered an exception which must be submitted to the Santa Fe Environmental Bureau Office for consideration of approval. Applicant must attach justification for request. Please refer to 19.15.17.10 NMAC for guidance. Siting criteria does not apply to drying pads or above grade-tanks associated with a closed-loop system. |                  |          |
| Ground water is less than 50 feet below the bottom of the temporary pit, permanent pit, or below-grade tank.  - NM Office of the State Engineer - iWATERS database search; USGS; Data obtained from nearby wells   | Yes              | XNo      |
| Within 300 feet of a continuously flowing watercourse, or 200 feet of any other watercourse, lakebed, sinkhole, or playa lake (measured from the ordinary high-water mark).  - Topographic map; Visual inspection (certification) of the proposed site   | Yes              | XNo      |
| Within 300 feet from a permanent residence, school, hospital, institution, or church in existence at the time of initial application.  | Yes              | XNo      |
| (Applies to temporary, emergency, or cavitation pits and below-grade tanks)  - Visual inspection (certification) of the proposed site; Aerial photo; Satellite image   | □NA              |          |
| Within 1000 feet from a permanent residence, school, hospital, institution, or church in existence at the time of initial application.  (Applied to permanent pits)  - Visual inspection (certification) of the proposed site; Aerial photo; Satellite image   | Yes X NA         | No       |
| Within 500 horizonal feet of a private, domestic fresh water well or spring that less than five households use for domestic or stock watering purposes, or within 1000 horizontal feet of any other fresh water well or spring, in existence at the time of initial application.   | Yes              | XNo      |
| <ul> <li>NM Office of the State Engineer - iWATERS database search; Visual inspection (certification) of the proposed site.</li> <li>Within incorporated municipal boundaries or within a defined municipal fresh water well field covered under a municipal ordinance adopted pursuant to NMSA 1978, Section 3-27-3, as amended</li> </ul>  | Yes              | XNo      |
| <ul> <li>Written confirmation or verification from the municipality; Written approval obtained from the municipality</li> <li>Within 500 feet of a wetland.</li> <li>US Fish and Wildlife Wetland Identification map; Topographic map; Visual inspection (certification) of the proposed site</li> </ul>   | Yes              | XNo      |
| Within the area overlying a subsurface mine.  - Written confirmation or verification or map from the NM EMNRD - Mining and Mineral Division  | Yes              | XNo      |
| Within an unstable area.  - Engineering measures incorporated into the design; NM Bureau of Geology & Mineral Resources; USGS; NM Geological Society; Topographic map  | Yes              | XNo      |
| Within a 100-year floodplain - FEMA map  | Yes              | XNo      |

|  | below-grade Tanks Permit Application Attachment Checklist: Subsection B of 19.15.17.9 NMAC to be attached to the application. Please indicate, by a check mark in the box, that the documents are attached.  |
|--|--|
|  | the Tanks) - based upon the requirements of Paragraph (4) of Subsection B of 19.15.17.9 NMAC   |
|  | and Emergency Pits) - based upon the requirements of Paragraph (4) of Subsection B of 19.15.17.9 NWAC  |
|  |  |
|  | strations - based upon the appropriate requirements of 19.15.17.10 NMAC  |
|  | opriate requirements of 19.15.17.11 NMAC   |
|  | based upon the appropriate requirements of 19.15.17.12 NMAC  |
| X Closure Plan (Please complete Box<br>19.15.17.9 NMAC and 19.15.17.13               | tes 14 through 18, if applicable) - based upon the appropriate requirements of Subsection C of 3 NMAC  |
| Previously Approved Design (attach co  | ppy of design) API or Permit   |
| Instructions: Each of the following items must                                       | n Attachment Checklist: Subsection B of 19.15.17.9 NMAC t be attached to the application. Please indicate, by a check mark in the box, that the documents are attached. (only for on-site closure) - based upon the requirements of Paragraph (3) of Subsection B of 19.15.17.9  |
| Siting Criteria Compliance Demon   | strations (only for on-site closure) - based upon the appropriate requirements of 19.15.17.10 NMAC   |
| Design Plan - based upon the appro   | opriate requirements of 19.15.17.11 NMAC   |
|  | based upon the appropriate requirements of 19.15.17.12 NMAC  |
| =  |  |
| NMAC and 19.15.17.13 NMAC  | es 14 through 18, if applicable) - based upon the appropriate requirements of Subsection C of 19.15.17.9   |
| Previously Approved Design (attach co  | ppy of design) API   |
| Previously Approved Operating and Ma   | aintenance Plan API  |
| 13 Permanent Pits Permit Application Cha   | acklist. Subsection R of 10.15.17.0 NMAC   |
|  | secklist: Subsection B of 19.15.17.9 NMAC set be attached to the application. Please indicate, by a check mark in the box, that the documents are attached.  |
|  | the requirements of Paragraph (I) of Subsection B of 19.15.17.9 NMAC   |
|  |  |
| Climatological Factors Assessment  | strations - based upon the appropriate requirements of 19.15.17.10 NMAC  |
|  | - based upon the appropriate requirements of 19.15.17.11 NMAC  |
|  | grity Design: based upon the appropriate requirements of 19.15.17.11 NMAC  |
|  | n the appropriate requirements of 19.15.17.11 NMAC   |
|  | lity Assessment - based upon the appropriate requirements of 19.15.17.11 NMAC  |
| Quality Control/Quality Assurance  |  |
|  | based upon the appropriate requirements of 19.15.17.12 NMAC  |
|  | tion Plan - based upon the appropriate requirements of 19.15.17.11 NMAC  |
| Nuisance or Hazardous Odors, inch  |  |
| Emergency Response Plan  |  |
| Oil Field Waste Stream Characteriz   | ation  |
| Monitoring and Inspection Plan   |  |
| Erosion Control Plan   |  |
| Closure Plan - based upon the appro  | opriate requirements of Subsection C of 19.15.17.9 NMAC and 19.15.17.13 NMAC   |
| 14<br>Proposed Classics, 10 to 17 12 NMAG  | The second secon |
| Proposed Closure: 19.15.17.13 NMAC Instructions: Please complete the applicable to   | boxes, Boxes 14 through 18, in regards to the proposed closure plan.   |
| Type: Drilling Workover Eme  |  |
| Alternative Proposed Closure Method: X Waste Exc                                     | avation and Removal (Below-Grade Tank)   |
| ☐Waste Ren   | noval (Closed-loop systems only)   |
| On-site Clo  | osure Method (only for temporary pits and closed-loop systems)   |
|  | In-place Burial On-site Trench   |
| Alternative  | Closure Method (Exceptions must be submitted to the Santa Fe Environmental Bureau for consideration)   |
| Waste Excavation and Removal Closure Please indicate, by a check mark in the box, to | e Plan Checklist: (19.15.17.13 NMAC) Instructions: Each of the following items must be attached to the closure plan. that the documents are attached.  |
|  | on the appropriate requirements of 19.15.17.13 NMAC  |
|  | licable) - based upon the appropriate requirements of Subsection F of 19.15.17.13 NMAC   |
|  | Number (for liquids, drilling fluids and drill cuttings)   |
|  | cifications - based upon the appropriate requirements of Subsection H of 19.15.17.13 NMAC  |
|  | appropriate requirements of Subsection I of 19.15.17.13 NMAC   |
|  | the appropriate requirements of Subsection G of 19.15.17.13 NMAC   |
| X Site Reclamation Plan - based upon   | the appropriate requirements of Subsection C of 19.15.17.13 NMAC   |

| Waste Removal Closure For Closed-loop Systems That Utilize Above Instructions: Please identify the facility or facilities for the disposal of liq   | Ground Steel Tanks or Haul-off Bins Only: (19.15.17.13.D NMAC) guids, drilling fluids and drill cuttings. Use attachment if more than two  | facilities               |
|---|--|--------------------------|
| are required.   | Discoul For the Dominat  |                          |
| Disposal Facility Name:   |  |                          |
| Disposal Facility Name:   |  |                          |
| Will any of the proposed closed-loop system operations and association Yes (If yes, please provide the information No   |  | ervice and operations?   |
| Required for impacted areas which will not be used for future service and Soil Backfill and Cover Design Specification - based upon to Re-vegetation Plan - based upon the appropriate requirement Site Reclamation Plan - based upon the appropriate requirement   | the appropriate requirements of Subsection H of 19.15.17.13 NMA<br>nts of Subsection I of 19.15.17.13 NMAC   | С                        |
| Siting Criteria (Regarding on-site closure methods only: 19.15 Instructions: Each siting criteria requires a demonstration of compliance in the certain siting criteria may require administrative approval from the appropriate for consideration of approval. Justifications and/or demonstrations of equivalent  | closure plan. Recommendations of acceptable source material are provided bel<br>district office or may be considered an exception which must be submitted to the   |                          |
| Ground water is less than 50 feet below the bottom of the buried w  |  | Yes No                   |
| <ul> <li>NM Office of the State Engineer - iWATERS database search; USG</li> </ul>  | GS: Data obtained from nearby wells  | ∐N/A                     |
| Ground water is between 50 and 100 feet below the bottom of the 1 - NM Office of the State Engineer - iWATERS database search; USC  |  | Yes No                   |
|   | esant transmission and transmission of the state of the s |                          |
| Ground water is more than 100 feet below the bottom of the buried   |  | Yes No                   |
| <ul> <li>NM Office of the State Engineer - iWATERS database search; USC</li> </ul>  | 35; Data obtained from nearby wells  | ∐N/A                     |
| Within 300 feet of a continuously flowing watercourse, or 200 feet of any (measured from the ordinary high-water mark).   | •  | Yes No                   |
| - Topographic map; Visual inspection (certification) of the proposed  | site   |                          |
| <ul> <li>Within 300 feet from a permanent residence, school, hospital, institution.</li> <li>Visual inspection (certification) of the proposed site; Aerial photo; si</li> </ul>  | The state of the s | Yes No                   |
| Within 500 horizontal feet of a private, domestic fresh water well or sprin purposes, or within 1000 horizontal fee of any other fresh water well or spring the State Foreign (WATTERS) declared Visual in the State | oring, in existence at the time of the initial application.  | Yes No                   |
| <ul> <li>NM Office of the State Engineer - iWATERS database; Visual inspe</li> <li>Within incorporated municipal boundaries or within a defined municipal pursuant to NMSA 1978, Section 3-27-3, as amended.</li> <li>Written confirmation or verification from the municipality; Written</li> </ul>  | fresh water well field covered under a municipal ordinance adopted   | Yes No                   |
| Within 500 feet of a wetland  | approval obtained from the municipality  | □Yes □No                 |
| - US Fish and Wildlife Wetland Identification map; Topographic map  | e; Visual inspection (certification) of the proposed site  |                          |
| Within the area overlying a subsurface mine.  |  | Yes No                   |
| - Written confiramtion or verification or map from the NM EMNRD-  | Mining and Mineral Division  |                          |
| Within an unstable area.  - Engineering measures incorporated into the design; NM Bureau of C   | Geology & Mineral Resources; USGS; NM Geological Society;  | ∐Yes ∐No                 |
| Topographic map Within a 100-year floodplain FEMA map   |  | Yes No                   |
| 18  |  |                          |
| On-Site Closure Plan Checklist: (19.15.17.13 NMAC) Instruction by a check mark in the box, that the documents are attached.   | ons: Each of the following items must bee attached to the closur   | e pian. Please indicate, |
| Siting Criteria Compliance Demonstrations - based upon the  |  |                          |
| Proof of Surface Owner Notice - based upon the appropriate  |  |                          |
|   | ased upon the appropriate requirements of 19.15.17.11 NMAC   |                          |
|   | rial of a drying pad) - based upon the appropriate requirements of 1   | 9.15.17.11 NMAC          |
| Protocols and Procedures - based upon the appropriate requi   |  |                          |
|   | appropriate requirements of Subsection F of 19.15.17.13 NMAC   |                          |
| Waste Material Sampling Plan - based upon the appropriate   |  |                          |
| ☐ Disposal Facility Name and Permit Number (for liquids, dril ☐ Soil Cover Design - based upon the appropriate requirement  | ling fluids and drill cuttings or in case on-site closure standards car<br>s of Subsection H of 19 15 17 13 NMAC   | nnot be achieved)        |
| Re-vegetation Plan - based upon the appropriate requirement   |  |                          |
| Site Reclamation Plan - based upon the appropriate requirem   |  |                          |

Form C-144 Oil Conservation Division

| 19   |  |  |
|--|--|--|
| Operator Application Certification:  |  |  |
| I hereby certify that the information submitted with this application is true, accu                                  | rate and complete to the   | best of my knowledge and belief.   |
| Name (Print): Crystal Tafoya   | Title:   | Regulatory Technician  |
| Signature: Costal Tobyo  | Date:  | 12/22/2008   |
| e-mail address: crystal.tafoya@conocophillips.com  | Telephone:   | 505-326-9837   |
| Citati dedicas.  |  | 505 520 7001   |
| 20   |  | - 0  |
| OCD Approval: Permit Application (including closure plan)  | Closure Plan (only)  | OCD Conditions (see attachment)  |
| OCD Representative Signature:  |  | Approval Date:   |
|  | and the same   | Approvai Date:   |
| Title:   | OCD Pern   | nit Number:  |
| 21   |  |  |
| Closure Report (required within 60 days of closure completion): Subscience   | ection K of 19 15 17 13 NMAC   |  |
| Instructions: Operators are required to obtain an approved closure plan prior to                                     | implementing any closu   | re activities and submitting the closure report. The closure   |
| report is required to be submitted to the division within 60 days of the completion                                  |  | s. Please do not complete this section of the form until an  |
| approved closure plan has been obtained and the closure activities have been co                                      | - Company - Comp |  |
|  | Closure  | Completion Date:   |
| 22   |  |  |
| Closure Method:  |  |  |
| Waste Excavation and Removal On-site Closure Method  | Alternative Closure  | Method Waste Removal (Closed-loop systems only)  |
| If different from approved plan, please explain.   |  |  |
| 22   |  |  |
| 23<br>Closure Report Regarding Waste Removal Closure For Closed-loop Systems   | That Utilize Above Cr  | ound Steel Tonks or Haul off Rins Only   |
| Instructions: Please identify the facility or facilities for where the liquids, drilli                               |  |  |
| were utilized.   |  | The second secon |
| Disposal Facility Name:  | Disposal Facility  | Permit Number:   |
| Disposal Facility Name:  | Disposal Facility  | Permit Number:   |
| Were the closed-loop system operations and associated activities performed of  | on or in areas that will no  | t be used for future service and opeartions?   |
| Yes (If yes, please demonstrate compliane to the items below)  | No   |  |
| Required for impacted areas which will not be used for future service and open                                       | erations:  |  |
| Site Reclamation (Photo Documentation)   |  |  |
| Soil Backfilling and Cover Installation  |  |  |
| Re-vegetation Application Rates and Seeding Technique  |  |  |
| 24   |  |  |
| Closure Report Attachment Checklist: Instructions: Each of the follo the box, that the documents are attached.       | wing items must be atta  | ched to the closure report. Please indicate, by a check mark in  |
| Proof of Closure Notice (surface owner and division)   |  |  |
| Proof of Deed Notice (required for on-site closure)  |  |  |
| Plot Plan (for on-site closures and temporary pits)  |  |  |
| Confirmation Sampling Analytical Results (if applicable)   |  |  |
| Waste Material Sampling Analytical Results (if applicable)   |  |  |
|  |  |  |
| Disposal Facility Name and Permit Number   |  |  |
| Soil Backfilling and Cover Installation  |  |  |
| Re-vegetation Application Rates and Seeding Technique  |  |  |
| Site Reclamation (Photo Documentation)   | /  | VID 0 1000 0 1000  |
| On-site Closure Location: Latitude:  | Longitude:   | NAD   1927   1983  |
|  |  |  |
| 25<br>Operator Clasure Certification   |  |  |
| Operator Closure Certification:<br>I hereby certify that the information and attachments submitted with this closure | ranget to ture account   | and complete to the heat of my brouded a and heliof. I also a wife it  |
| the closure complies with all applicable closure requirements and conditions spe                                     |  |  |
|  | The state of the s |  |
| Name (Print):  | Title:   |  |
| Signature:   | Date:  |  |
| e-mail address:  | Telephone:   |  |

### New Mexico Office of the State Engineer POD Reports and Downloads

|           |                  | Y:         | Zone:          | Search Radius  | s:               |
|-----------|------------------|------------|----------------|----------------|------------------|
| County:   |                  | Basin:     |                | Number:        | Suffix:          |
| Owner Nam | e: (First)       | (Last)     |                | O Non-Domestic | ODomestic        |
| POD       | / Surface Data F | Report Avg | Depth to Water | Report Water   | er Column Report |

### WATER COLUMN REPORT 08/20/2008

|                    |     |     |     |   |   |   | 3=SW 4=SI<br>smallest | - |   | Depth | Depth | Water  | (in | feet) |  |
|--------------------|-----|-----|-----|---|---|---|-----------------------|---|---|-------|-------|--------|-----|-------|--|
| POD Number         | Tws | Rng | Sec | q | g | P | Zone                  | x | Y | Well  | Water | Column |     |       |  |
| SJ 00498           | 31N | 10W | 04  | 1 | 2 |   |                       |   |   | 26    | 8     | 18     |     |       |  |
| SJ 03062 CLW263578 | 31N | 10W | 04  | 1 | 2 | 2 |                       |   |   | 47    | 40    | 7      |     |       |  |
| SJ 03062           | 31N | 10W | 04  | 1 | 2 | 2 |                       |   |   | 55    | 46    | 9      |     |       |  |
| SJ 02844           | 31N | 10W | 04  | 1 | 2 | 4 |                       |   |   | 37    | 21    | 16     |     |       |  |
| SJ 00573           | 31N | 10W | 04  | 1 | 4 |   |                       |   |   | 37    | 12    | 25     |     |       |  |
| SJ 00595           | 31N | 10W | 04  | 1 | 4 | 2 |                       |   |   | 90    | 12    | 78     |     |       |  |
| SJ 00595 S         | 31N | 10W | 04  | 1 | 4 | 2 |                       |   |   | 70    | 10    | 60     |     |       |  |
| SJ 00175           | 31N | 10W | 04  | 2 |   |   |                       |   |   | 28    | 13    | 15     |     |       |  |
| SJ 01563           | 31N | 10W | 04  | 2 | 1 |   |                       |   |   | 44    | 28    | 16     |     |       |  |
| SJ 02089           | 31N | 10W | 04  | 2 | 1 | 1 |                       |   |   | 55    | 40    | 15     |     |       |  |
| SJ 03033           | 31N | 10W | 04  | 2 | 1 | 1 |                       |   |   | 52    | 30    | 22     |     |       |  |
| SJ 03034           | 31N | 10W | 04  | 2 | 1 | 2 |                       |   |   | 45    | 23    | 22     |     |       |  |
| SJ 01564           | 31N | 10W | 04  | 2 | 2 |   |                       |   |   | 34    | 10    | 24     |     |       |  |
| SJ 00128           | 31N | 10W | 04  | 2 | 2 |   |                       |   |   | 70    | 21    | 49     |     |       |  |
| SJ 02044           | 31N | 10W | 05  | 1 | 3 |   |                       |   |   | 22    | 12    | 10     |     |       |  |
| SJ 01370           | 31N | 10W | 05  | 1 | 3 | 2 |                       |   |   | 48    | 28    | 20     |     |       |  |
| SJ 01967 X         | 31N | 10W | 05  | 1 | 3 | 2 |                       |   |   | 25    | 10    | 15     |     |       |  |
| SJ 02843           | 31N | 10W | 05  | 1 | 3 | 2 |                       |   |   | 25    | 10    | 15     |     |       |  |
| SJ 02044 X         | 31N | 10W | 05  | 1 | 3 | 4 |                       |   |   | 28    | 14    | 14     |     |       |  |
| SJ 02083           | 31N | 10W | 05  | 2 | 2 | 1 |                       |   |   | 23    | 10    | 13     |     |       |  |
| SJ 02069           | 31N | 10W | 05  | 2 | 2 | 1 |                       |   |   | 22    | 9     | 13     |     |       |  |
| SJ 03013           | 31N | 10W | 05  | 2 | 2 | 3 |                       |   |   | 19    | 7     | 12     |     |       |  |
| SJ 03109           | 31N | 10W | 05  | 2 | 2 | 3 |                       |   |   | 21    | 2     | 19     |     |       |  |
| SJ 03004           | 31N | 10W | 05  | 2 | 2 | 4 |                       |   |   | 18    | 6     | 12     |     |       |  |
| SJ 02945           | 31N | 10W | 05  | 2 | 2 | 4 |                       |   |   | 17    | 5     | 12     |     |       |  |
| SJ 03368           | 31N | 10W | 05  | 2 | 2 | 4 |                       |   |   | 19    | 6     | 13     |     |       |  |
| SJ 03549           | 31N | 10W | 05  | 2 | 4 | 4 |                       |   |   | 42    | 35    | 7      |     |       |  |
| SJ 02884           | 31N | 10W | 05  | 2 | 4 | 4 |                       |   |   | 75    |       |        |     |       |  |
| SJ 00304           | 31N | 10W | 05  | 3 | 4 |   |                       |   |   | 18    | 5     | 13     |     |       |  |
| SJ 02399           | 31N | 10W | 05  | 3 | 4 | 1 |                       |   |   | 40    | 14    | 26     |     |       |  |
| SJ 02944           | 31N | 10W | 05  | 3 | 4 | 2 |                       |   |   | 100   |       |        |     |       |  |
| SJ 03112           | 31N | 10W | 05  | 3 | 4 | 2 |                       |   |   | 45    | 33    | 12     |     |       |  |

| SJ 01373 X           | 31N        | 10W        |    | 3   | 4 | 3 |  |        |         | 35       | 10      | 25       |
|----------------------|------------|------------|----|-----|---|---|--|--------|---------|----------|---------|----------|
| SJ 02107             | 31N        | 10W        |    | 4   | 3 |   |  |        |         | 35       | 16      | 19       |
| SJ 01373             | 31N        | 10W        |    | 4   | 3 |   |  |        |         | 6        | 3       | 3        |
| SJ 02037             | 31N        | 10W        |    | 4   | 3 |   |  |        |         | 39       | 11      | 28       |
| SJ 03452             | 31N        | 10W        |    | 4   | 4 | 2 |  |        |         | 61       | 30      | 31       |
| SJ 03336             | 31N        | 10W        |    | 4   | 4 | 3 |  |        |         | 58       | 28      | 30       |
| SJ 03246             | 31N        | 10W        |    | 4   | 4 | 3 |  |        |         | 65       | 15      | 50       |
| SJ 01958             | 31N        | 10W        | 06 | 2   |   |   |  |        |         | 103      | 83      | 20       |
| SJ 01977             | 31N        | 10W        | 06 | 2   | 3 |   |  |        |         | 93       | 33      | 60       |
| SJ 03308             | 31N        | 10W        | 06 | 2   | 4 | 3 |  |        |         | 100      | 60      | 40       |
| SJ 02150             | 31N        | 10W        | 07 | 2   | 2 |   |  |        |         | 41       | 23      | 18       |
| SJ 02389             | 31N        | 10W        | 07 | 2   | 2 | 3 |  |        |         | 48       | 31      | 17       |
| SJ 03079             | 31N        | 10W        |    | 2   | 2 | 3 |  |        |         | 50       |         |          |
| SJ 03330             | 31N        | 10W        |    | 3   | 3 | 1 |  |        |         | 400      |         |          |
| SJ 01521             | 31N        | 10W        |    | 4   |   |   |  |        |         | 45       | 29      | 16       |
| SJ 03802 POD1        | 31N        | 10W        |    | 4   | 3 | 2 |  | 269793 | 2149984 | 41       | 24      | 17       |
| SJ 00585             | 31N        | 10W        |    |     |   |   |  |        |         | 40       | 23      | 17       |
| SJ 02304             | 31N        | 10W        | 80 | 1   |   |   |  |        |         | 35       | 29      | 6        |
| SJ 03057             | 31N        | 10W        |    | 1   | 3 | 4 |  |        |         | 19       | 6       | 13       |
| SJ 03714 POD1        | 31N        | 10W        |    | 3   | 1 | 1 |  |        |         | 21       | 6       | 15       |
| SJ 00054             | 31N        | 10W        |    | 2   |   |   |  |        |         | 455      |         |          |
| SJ 00830 -EXPLOR     | 31N        | 10W        |    | 3   |   |   |  |        |         | 550      |         |          |
| SJ 01198             | 31N        | 10W        |    | 3   | 4 |   |  |        |         | 158      | 97      | 61       |
| SJ 02624             | 31N        | 10W        |    | 1   | 1 |   |  |        |         | 295      | 125     | 170      |
| SJ 01616             | 31N        | 10W        |    | 1   | 3 |   |  |        |         | 18       | 8       | 10       |
| SJ 01534             | 31N        | 10W        |    | 1   | 3 | 1 |  |        |         | 34       | 23      | 11       |
| SJ 03345             | 31N        | 10W        |    | 1   | 3 | 2 |  |        |         | 21       | 11      | 10       |
| SJ 01796             | 31N        | 10W        |    | 1   | 3 | 3 |  |        |         | 32       | 20      | 12       |
| SJ 01598             | 31N        | 10W        |    | 1   | 4 |   |  |        |         | 30       | 5       | 25       |
| SJ 01587             | 31N        | 10W        |    | 1   | 4 | 2 |  |        |         | 35       | 5       | 30       |
| SJ 03163             | 31N        | 10W        |    | 1   | 4 | 3 |  |        |         | 19       | 5       | 14       |
| SJ 01747<br>SJ 01718 | 31N<br>31N | 10W<br>10W |    | 1 2 | 4 | 3 |  |        |         | 20       | 6       | 14       |
| SJ 03813 POD1        | 31N        | 10W        |    | 2   | 1 | 4 |  | 269778 | 2148065 | 30<br>16 | 6       | 26<br>10 |
| SJ 03070             | 31N        | 10W        |    | 2   | 3 | 2 |  | 209110 | 2140005 | 21       | 1       | 20       |
| SJ 03324             | 31N        | 10W        |    | 2   | 3 | 2 |  |        |         | 43       | 20      | 23       |
| SJ 03474             | 31N        | 10W        |    | 2   | 4 | 2 |  |        |         | 35       | 20      | 23       |
| SJ 01625             | 31N        | 10W        |    | 3   | 1 |   |  |        |         | 21       | 6       | 15       |
| SJ 01500             | 31N        | 10W        |    | 3   | 1 |   |  |        |         | 26       | 15      | 11       |
| SJ 01550             | 31N        | 10W        |    | 3   | 1 |   |  |        |         | 22       | 7       | 15       |
| SJ 02821             | 31N        | 10W        |    | 3   | 1 | 1 |  |        |         | 24       | 8       | 16       |
| SJ 03119             | 31N        | 10W        | 18 | 3   | 1 | 2 |  |        |         | 10       | 8       | 2        |
| SJ 01552             | 31N        | 10W        | 18 | 3   | 1 | 4 |  |        |         | 30       | 22      | 8        |
| SJ 03114             | 31N        | 10W        | 18 | 3   | 2 | 1 |  |        |         | 16       | 8       | 8        |
| SJ 02749             | 31N        | 10W        | 18 | 3   | 2 | 2 |  |        |         | 16       | 10      | 6        |
| SJ 03722 POD1        | 31N        | 10W        |    | 3   | 2 | 3 |  |        |         | 20       | 6       | 14       |
| SJ 03721 POD1        | 31N        | 10W        |    | 3   | 2 | 3 |  |        |         | 25       | 10      | 15       |
| SJ 03435             | 31N        | 10W        |    | 3   | 2 | 3 |  |        |         | 10       | 6       | 4        |
| SJ 03622             | 31N        | 10W        |    | 3   |   | 3 |  |        |         | 20       | 6       | 14       |
| SJ 00611 S           | 31N        | 10W        |    | 3   | 3 |   |  |        |         | 65       | 25      | 40       |
| SJ 00611             | 31N        | 10W        |    | 3   | 3 | 3 |  |        |         | 58       | 46      | 12       |
| SJ 00555 CLW225581   | 31N        | 10W        |    | 1   |   |   |  |        |         | 70       | 45      | 25       |
| SJ 02909             | 31N        | 10W        |    | 1   | 1 |   |  |        |         | 60       | 47      | 13       |
| SJ 02929             | 31N        | 10W        |    | 1   | 1 |   |  |        |         | 58       | 40      | 18       |
| SJ 02979             | 31N        | 10W        |    | 1   | 1 |   |  |        |         | 57       | 43      | 14       |
| SJ 03103             | 31N        | 10W        |    | 1   | 1 |   |  |        |         | 53       | 33      | 20       |
| SJ 03359             | 31N        | 10W        |    | 1   |   | 1 |  |        |         | 70       | 14 1515 |          |
| SJ 03705 POD1        | 31N        | 10W        |    | 1   | 1 | 2 |  |        |         | 69       | 56      | 13       |
| SJ 03487             | 31N        | 10W        | 19 | 1   | 1 | 3 |  |        |         | 65       | 45      | 20       |
|                      |            |            |    |     |   |   |  |        |         |          |         |          |

| SJ 03086      | 31N | 10W 19 | 1 | 1 | 3 | 61   | 44  | 17  |
|---------------|-----|--------|---|---|---|------|-----|-----|
| SJ 03486      | 31N | 10W 19 | 1 | 1 | 3 | 65   | 45  | 20  |
| SJ 01428      | 31N | 10W 19 | 1 | 3 |   | 65   | 45  | 20  |
| SJ 01349      | 31N | 10W 19 | 1 | 3 | 3 | 78   | 67  | 11  |
| SJ 03285      | 31N | 10W 19 | 3 | 1 | 1 | 40   |     |     |
| SJ 02084      | 31N | 10W 25 | 4 | 4 | 2 | 315  |     |     |
| SJ 00967      | 31N | 10W 27 | 4 | 3 |   | 130  | 90  | 40  |
| SJ 00990      | 31N | 10W 27 | 4 | 3 |   | 162  | 110 | 52  |
| SJ 01483      | 31N | 10W 27 | 4 | 4 | 1 | 195  | 150 | 45  |
| SJ 02960      | 31N | 10W 27 | 4 | 4 | 2 | 200  | 150 | 50  |
| SJ 03178      | 31N | 10W 27 | 4 | 4 | 2 | 235  | 150 | 85  |
| SJ 03539      | 31N | 10W 27 | 4 | 4 | 3 | 205  | 124 | 81  |
| SJ 00163      | 31N | 10W 28 | 1 | 4 | 1 | 1538 |     |     |
| SJ 00163 EXPL | 31N | 10W 28 | 1 | 4 | 3 | 1538 |     |     |
| SJ 03459      | 31N | 10W 32 | 3 | 3 | 2 | 185  | 175 | 10  |
| SJ 00981      | 31N | 10W 34 | 2 | 1 |   | 164  | 118 | 46  |
| SJ 01480      | 31N | 10W 34 | 2 | 1 |   | 245  | 125 | 120 |
| SJ 03624      | 31N | 10W 34 | 2 | 1 | 2 | 165  | 65  | 100 |
| SJ 03387      | 31N | 10W 34 | 2 | 2 | 1 | 250  | 200 | 50  |
| SJ 03728 POD1 | 31N | 10W 35 | 1 | 3 | 3 | 365  | 230 | 135 |
| SJ 03545      | 31N | 10W 35 | 1 | 4 | 3 | 455  | 317 | 138 |
| SJ 03544      | 31N | 10W 35 | 1 | 4 | 4 | 325  | 220 | 105 |
| SJ 03571      | 31N | 10W 35 | 1 | 4 | 4 | 250  |     |     |
| SJ 03576      | 31N | 10W 35 | 2 | 3 | 3 | 450  | 137 | 313 |
| SJ 03570      | 31N | 10W 35 | 2 | 4 | 4 | 250  |     |     |
| SJ 03554      | 31N | 10W 35 | 4 | 2 | 1 | 454  | 317 | 137 |

Record Count: 117

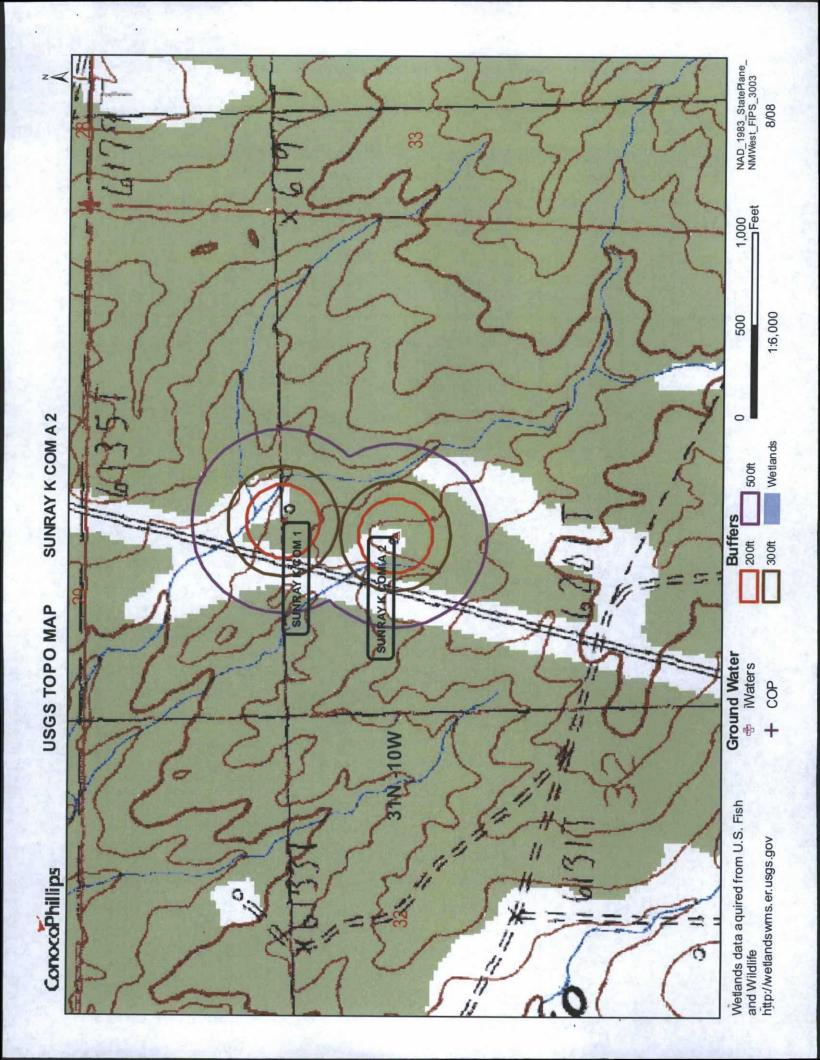
### New Mexico Office of the State Engineer POD Reports and Downloads


| Township: 30N Rang NAD27 X: Y: | Zone: Sear                | ch Radius:                |
|--------------------------------|---------------------------|---------------------------|
| County: Basin:                 | Number:                   | Suffix:                   |
| Owner Name: (First)            | (Last) C Non-             | Domestic © Domestic © All |
| POD / Surface Data Report      | Avg Depth to Water Report | Water Column Report       |

### WATER COLUMN REPORT 08/21/2008

| (quarter | s are  | e 1=  | NW   | 2   | =NE  | 3=SW 4=SE  | )  |  |  |  |  |  |   |  |  |  |
|----------|--|---|--|---|--|--|--|--|--|--|--|--|---|--|--|--|
| (quarter | s are  | e bi  | gg   | es  | t to   | o smallest   | )  |  |  |  | Depth  | Depth  | Water   | (in  | feet)  |  |
| Tws      | Rng  | Sec   | q  | q   | q  | Zone   | x  |  |  | Y  | Well   | Water  | Column  |  |  |  |
| 30N      | 10W  | 02  | 1  | 3   | 2  |  |  |  |  |  | 520  | 306  | 214   |  |  |  |
| 30N      | 10W  | 02  | 1  | 3   | 2  |  |  |  |  |  | 520  | 500  | 20  |  |  |  |
| 30N      | 10W  | 03  | 1  | 2   | 1  |  |  |  |  |  | 120  | 70   | 50  |  |  |  |
| 30N      | 10W  | 05  | 4  | 1   | 4  |  |  |  |  |  | 42   | 30   | 12  |  |  |  |
| 30N      | 10W  | 80  | 1  | 1   | 1  |  |  |  |  |  | 175  | 150  | 25  |  |  |  |
| 30N      | 10W  | 80  | 1  | 2   | 1  |  |  |  |  |  | 195  | 160  | 35  |  |  |  |
| 30N      | 10W  | 80  | 1  | 3   |  |  |  |  |  |  | 210  | 98   | 112   |  |  |  |
| 30N      | 10W  | 08  | 1  | 3   | 4  |  |  |  |  |  | 190  | 90   | 100   |  |  |  |
| 30N      | 10W  | 08  | 2  | 2   |  |  |  |  |  |  | 120  | 60   | 60  |  |  |  |
| 30N      | 10W  | 08  | 2  | 2   |  |  |  |  |  |  | 100  | 70   | 30  |  |  |  |
| 30N      | 10W  | 80  | 2  | 3   | 4  |  |  |  |  |  | 165  | 105  | 60  |  |  |  |
| 30N      | 10W  | 08  | 2  | 4   |  |  |  |  |  |  | 200  | 159  | 41  |  |  |  |
| 30N      | 10W  | 08  | 3  | 3   | 1  |  |  |  |  |  | 260  | 117  | 143   |  |  |  |
| 30N      | 10W  | 08  | 4  | 2   | 2  |  |  |  |  |  | 200  | 160  | 40  |  |  |  |
| 30N      | 10W  | 08  | 4  | 4   |  |  |  |  |  |  | 160  | 120  | 40  |  |  |  |
| 30N      | 10W  | 20  | 1  | 3   | 3  |  |  |  |  |  | 238  | 190  | 48  |  |  |  |
| 30N      | 10W  | 20  | 1  | 4   | 1  |  |  |  |  |  | 200  |  |   |  |  |  |
| 30N      | 10W  | 20  | 1  | 4   | 4  |  |  |  |  |  | 250  |  |   |  |  |  |
| 30N      | 10W  | 20  | 2  | 4   | 1  |  |  |  |  |  | 70   |  |   |  |  |  |
| 30N      | 10W  | 23  | 2  | 4   | 2  |  |  |  |  |  | 305  |  |   |  |  |  |
| 30N      | 10W  | 23  | 2  | 4   | 2  |  |  |  |  |  | 305  |  |   |  |  |  |
| 30N      | 10W  | 23  | 4  | 2   |  |  |  |  |  |  | 975  | 500  | 475   |  |  |  |
| 30N      | 10W  | 24  | 2  |   |  |  |  |  |  |  | 292  |  |   |  |  |  |
| 30N      | 10W  | 33  | 2  | 1   |  |  |  |  |  |  | 105  | 45   | 60  |  |  |  |
| 30N      | 10W  | 34  | 1  | 2   | 4  |  |  |  |  |  | 115  | 75   | 40  |  |  |  |
| 30N      | 10W  | 34  | 1  | 3   | 3  |  |  |  |  |  | 235  | 125  | 110   |  |  |  |
|          | (quarter Tws 30N | Tws Rng 30N 10W | Quarters are bi   Tws   Rng   Sec   30N   10W   02   30N   10W   03   30N   10W   08   30N   10W   20   30N   10W   23   30N   10W   23   30N   10W   24   30N   10W   34   30N   10W   34 | Tws Rng Sec q 30N 10W 02 1 30N 10W 02 1 30N 10W 03 1 30N 10W 05 4 30N 10W 08 1 30N 10W 08 1 30N 10W 08 1 30N 10W 08 1 30N 10W 08 2 30N 10W 08 3 30N 10W 08 4 30N 10W 20 1 30N 10W 20 1 30N 10W 20 2 30N 10W 20 2 30N 10W 20 2 30N 10W 23 2 30N 10W 23 2 30N 10W 23 4 30N 10W 24 2 30N 10W 33 2 | Tws Rng Sec q q 30N 10W 02 1 3 30N 10W 02 1 3 30N 10W 03 1 2 30N 10W 05 4 1 30N 10W 08 1 1 30N 10W 08 1 2 30N 10W 08 1 3 30N 10W 08 1 3 30N 10W 08 2 2 30N 10W 08 2 2 30N 10W 08 2 2 30N 10W 08 2 3 30N 10W 08 2 3 30N 10W 08 2 4 30N 10W 08 2 4 30N 10W 08 3 3 30N 10W 08 4 4 30N 10W 08 4 4 30N 10W 08 4 4 30N 10W 20 1 4 30N 10W 20 1 4 30N 10W 20 2 4 30N 10W 23 2 4 30N 10W 23 2 4 30N 10W 23 2 4 30N 10W 24 2 30N 10W 33 2 1 30N 10W 33 2 1 | Tws Rng Sec q q q q 30N 10W 02 1 3 2 30N 10W 03 1 2 1 30N 10W 05 4 1 4 30N 10W 08 1 3 1 30N 10W 08 1 3 4 30N 10W 08 2 2 30N 10W 08 2 2 30N 10W 08 2 3 4 30N 10W 08 2 3 4 30N 10W 08 2 3 4 30N 10W 08 3 3 1 30N 10W 08 4 2 2 30N 10W 08 4 4 30N 10W 20 1 4 1 30N 10W 20 2 4 1 30N 10W 20 2 4 1 30N 10W 20 2 4 2 30N 10W 23 2 4 2 30N 10W 24 2 30N 10W 34 1 2 4 | Tws Rng Sec q q q Zone  30N 10W 02 1 3 2  30N 10W 02 1 3 2  30N 10W 03 1 2 1  30N 10W 05 4 1 4  30N 10W 08 1 1 1  30N 10W 08 1 2 1  30N 10W 08 1 3 3  30N 10W 08 1 3 4  30N 10W 08 2 2  30N 10W 08 2 3 4  30N 10W 08 2 3 4  30N 10W 08 3 3 1  30N 10W 08 4 4  30N 10W 20 1 4 1  30N 10W 20 1 4 1  30N 10W 20 2 4 2  30N 10W 23 2 4 2  30N 10W 23 2 4 2  30N 10W 23 2 4 2  30N 10W 24 2  30N 10W 24 2  30N 10W 33 2 1  30N 10W 34 1 2 4 | 30N 10W 02 1 3 2 30N 10W 02 1 3 2 30N 10W 03 1 2 1 30N 10W 05 4 1 4 30N 10W 08 1 1 1 30N 10W 08 1 2 1 30N 10W 08 1 3 4 30N 10W 08 1 3 4 30N 10W 08 2 2 30N 10W 08 2 2 30N 10W 08 2 3 4 30N 10W 08 2 3 4 30N 10W 08 3 3 1 30N 10W 08 4 2 2 30N 10W 08 4 4 30N 10W 08 4 4 30N 10W 08 4 4 30N 10W 20 1 4 1 30N 10W 20 1 4 4 30N 10W 20 2 4 1 30N 10W 20 2 4 1 30N 10W 20 2 4 1 30N 10W 20 2 4 2 30N 10W 23 2 4 2 30N 10W 23 2 4 2 30N 10W 24 2 30N 10W 24 2 30N 10W 33 2 1 30N 10W 34 1 2 4 | Tws Rng Sec q q q Zone X  30N 10W 02 1 3 2  30N 10W 03 1 2 1  30N 10W 05 4 1 4  30N 10W 08 1 1 1  30N 10W 08 1 2 1  30N 10W 08 1 3 4  30N 10W 08 1 3 4  30N 10W 08 2 2  30N 10W 08 2 2  30N 10W 08 2 3 4  30N 10W 08 2 4  30N 10W 08 3 3 1  30N 10W 08 4 4  30N 10W 20 1 4 1  30N 10W 20 2 4 2  30N 10W 20 2 4 2 | Tws Rng Sec q q q Zone X  30N 10W 02 1 3 2  30N 10W 03 1 2 1  30N 10W 05 4 1 4  30N 10W 08 1 1 1  30N 10W 08 1 3 4  30N 10W 08 1 3 4  30N 10W 08 2 2  30N 10W 08 2 2  30N 10W 08 2 3 4  30N 10W 08 3 3 1  30N 10W 08 2 4  30N 10W 08 3 3 1  30N 10W 08 4 4  30N 10W 20 1 4 1  30N 10W 20 2 4 1  30N 10W 20 2 4 1  30N 10W 23 2 4 2  30N 10W 23 2 4 2  30N 10W 23 2 4 2  30N 10W 23 4 2  30N 10W 24 2 | Tws Rng Sec q q q Zone X Y  30N 10W 02 1 3 2  30N 10W 03 1 2 1  30N 10W 05 4 1 4  30N 10W 08 1 1 1  30N 10W 08 1 3 3  30N 10W 08 1 3 3  30N 10W 08 1 3 4  30N 10W 08 2 2  30N 10W 08 2 2  30N 10W 08 2 4  30N 10W 08 2 4  30N 10W 08 3 3 1  30N 10W 08 4 4  30N 10W 20 1 4 1  30N 10W 20 2 4 2  30N 10W 20 3 4 2  30N 10W 23 2 4 2  30N 10W 24 2  30N 10W 33 2 1  30N 10W 34 1 2 4 | Tws Rng Sec q q q Zone X Y Well  30N 10W 02 1 3 2 520  30N 10W 03 1 2 1 12 120  30N 10W 08 1 2 1 120  30N 10W 08 1 3 12 1 195  30N 10W 08 1 3 4 190  30N 10W 08 2 2 120  30N 10W 08 2 2 120  30N 10W 08 2 3 4 120  30N 10W 08 2 3 4 2 30N 10W 08 4 4 2 2 30N 10W 20 1 4 4 1 20  30N 10W 20 2 4 1 2 2 30N 10W 20 2 4 4 1 30N 10W 20 2 4 4 2 30N 1 | Tws         Rng         Sec         q         Q         Zone         X         Y         Well         Water           30N         10W         02         1         3         2         520         306           30N         10W         02         1         3         2         520         500           30N         10W         02         1         3         2         120         70           30N         10W         03         1         2         1         42         30           30N         10W         08         1         1         1         175         150           30N         10W         08         1         2         1         195         160           30N         10W         08         1         3         4         199         90           30N         10W         08         2         2         120         60           30N         10W         08         2         2         100         70           30N         10W         08         2         3         4         165         105           30N         10W | Two   Rng   Sec   q   q   Zone   X   Y   Well   Water   Column | Tws         Rng         Sec         q         q         Zone         X         Y         Well         Water         Column           30N         10W         02         1         3         2         520         306         214           30N         10W         02         1         3         2         520         500         20           30N         10W         03         1         2         1         120         70         50           30N         10W         08         1         1         1         120         70         50           30N         10W         08         1         1         1         175         150         25           30N         10W         08         1         2         1         195         160         35           30N         10W         08         1         3         4         199         90         100           30N         10W         08         1         3         4         199         90         100           30N         10W         08         2         2         100         70         30 | Comparison   Com |


Record Count: 26





# Mines, Mills and Quarries Web Map

SUNRAY K COM A 2 Unit Letter: G, Section: 32, Town: 031N, Range: 010W




# opulation

Cities - major

# ansportation

Railways

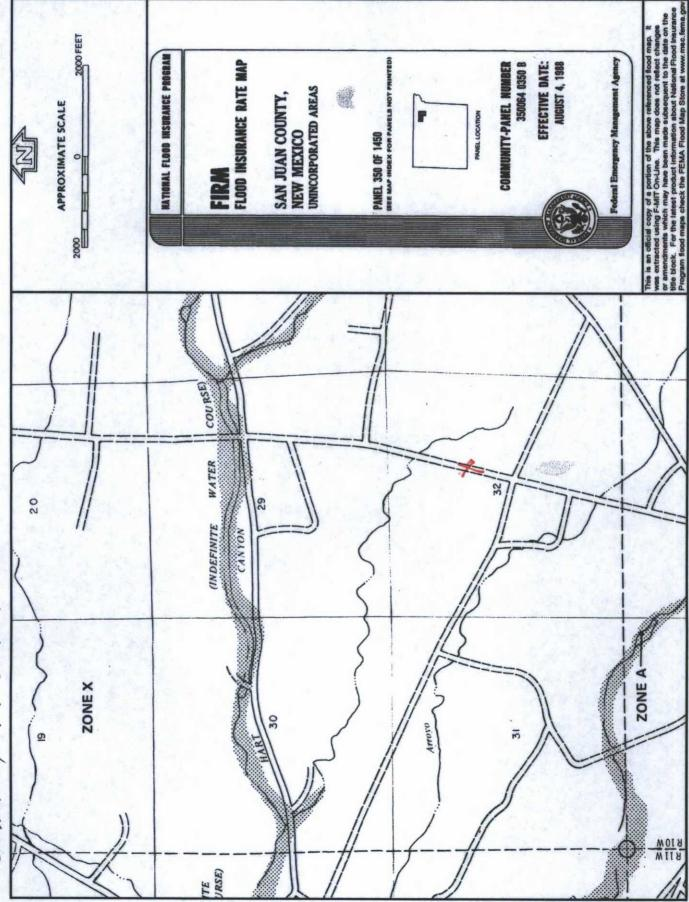
Interstate Highways Major Roads







Sunday H Com AZ



### **SUNRAY K COM A2**

Site Specific Hydrogeology

A visual site inspection confirming the information contained herein was performed on the well 'SUNRAY K COM A 2', which is located at 36.85762 degrees North latitude and 107.90175 degrees West longitude. This location is located on the Aztec 7.5' USGS topographic quadrangle. This location is in section 32 of Township 31 North Range 10 West of the Public Land Survey System (New Mexico Principal Meridian). This location is located in San Juan County, New Mexico. The nearest town is Aztec, located 5.7 miles to the southwest. The nearest large town (population greater than 10,000) is Farmington, located 18.9 miles to the southwest (National Atlas). The nearest highway is US Highway 550, located 2.4 miles to the northwest. The location is on State land and is 1,641 feet from the edge of the parcel as notated in the BLM land status layer updated January 2008. This location is in the Animas. Colorado, New Mexico, Sub-basin. This location is located 1883 meters or 6176 feet above sea level and receives 13.5 inches of rain each year. The vegetation at this location is classified as Inter-Mountain Basins Big Sagebrush Shrubland as per the Southwest Regional Gap Analysis Program.

The estimated depth to ground water at this point is 127 feet. This estimation is based on the data published on the New Mexico Engineer's iWaters Database website and water depth data from ConocoPhillips' Cathodic wells. Groundwater data available from the NM State Engineer's iWaters Database for wells near the proposed site are attached. The nearest stream is 147 feet to the east and is classified by the USGS as an intermittent stream. The nearest perrenial stream is 4,500 feet to the northeast. The nearest water body is 4,008 feet to the southeast. It is classified by the USGS as an intermittent lake and is 0.1 acres in size. The nearest spring is 14,068 feet to the east. All stream, river, water body and spring information was determined as per the USGS Hydrographic Dataset (High Resolution), downloaded 3/2008. The nearest water well is 3,858 feet to the southwest. The nearest wetland is an 8.8 acre Ravine located 13,782 feet to the north. The slope at this location is 2 degrees to the northeast as calculated from USGS 30M National Elevation Dataset. This information is also discerned from the aerial and topographic map included. The surface geology at this location is NACIMIENTO FORMATION-Shale and sandstone with a Shale dominated formations of all ages substrate. The soil at this location is 'Farb-Persayo-Rock outcrop complex, moderately steep' and is excessively drained and not hydric with severe erosion potential as taken from the NRCS SSURGO map unit, downloaded January 2008. The nearest underground mine is 7.3 miles to the north as indicated on the Mines, Mills and Quarries Map of New Mexico provided.

### Regional Geological context:

The Nacimiento Formation is of Paleocene age (Baltz, 1967, p. 35). It crops out in a broad band inside the southern and western margins of the central basin and in a narrow band along the west face of the Nacimiento Uplift. The Nacimiento is a nonresistant unit and typically erodes to low, rounded hills or forms badland topography.

The Nacimiento Formation occurs in approximately only the southern two-thirds of the San Juan Basin where it comnformably overlies and intertongues with the Ojo Alamo Sandstone (Fassett, 1974, p. 229). The Nacimiento Formation grades laterally into the main part of the Animas Formation (Fassett and Hinds, 1971, p. 34); thus, in this area, the two formations occupy the same stratigraphic interval. Strata of the Nacimiento Formation were deposited in lakebeds in the central basin area with lesser deposition in stream channels (Brimhall, 1973, p. 201). In general, the Nacimiento consists of drab, interbedded black and gray shale with discontinuous, white, medium- to very coarse grained arkosic sandstone (Stone e al., 1983, p.30). Stone et al. indicated that the formation may contain more sandstone than commonly reported because some investigators assume the slope-forming strata in the unit area shales, whereas in many places the strata actually are poorly consolidated sandstones.

Total thickness of the Nacimiento Formation ranges from about 500 to 1,300 feet. The unit generally thickens from the basin margins toward the basin center (Steven et al., 1974). The sandstone deposits within the Nacimiento Formation are much thinner than the total thickness of the formation because their environment of deposition was localized stream channels (Brimhall, 1973, p. 201). The thickness of the combined San Jose, Animas, and Nacimiento Formations ranges from 500 to more than 3.500 feet.

### Hydraulic Properties:

Reported well yields for 53 wells completed in either the Animas or Nacimiento Formations range from 2 to 90 gallons per minute and the median yield is 7.5 gallons per minute. The primary use of water from Nacimiento and Animas Formations is domestic and livestock supplies. There are no known aquifer tests for the Animas or Nacimiento Formations, but specific capacities reported for six wells range from 0.24 to 2.30 gallons per minute per foot of drawdown (Levings et al., 1990).

The Animas and Nacimiento Formations are in many ways hydrologically similar to the San Jose Formation because sands in both units produce approximately the same quantities of water. However, the greater percentage of fine materials in the Animas and Nacimiento Formations may restrict downward vertical leakage to the Ojo Alamo Sandstone or Kirtland Shale. The poorly cemented fine material is highly erodible, forms a badland terrain, and supports only spotty vegetation. These conditions are more conductive to runoff than retention of precipitation.

### References:

Baltz, E.H., 1967, Stratigraphy and regional tectonic implications of part of Upper Cretaceous rocks, east-central San Juan Basin, New Mexico: USGS Professional Paper 552, 101 p.

Brimhall, R.M., 1973, Ground-water hydrology of Tertiary rocks of the San Juan Basin, New Mexico, in Fassett, J.E., ed., Cretaceous and Tertiary rocks of the Southern Colorado Plateau: Four Corners Geological Society Memoir, p. 197-207.

Fassett, J.E., 1974, Cretaceous and Tertiary rocks of the eastern San Juan Basin, New Mexico and Colorado, in Guidebook of Ghost Ranch, central-northern New Mexico: New Mexico Geological Society, 25th Field Conference, p. 225-230.

Fassett, J.E., and Hinds, J.S., 1971, Geology and fuel resources of the Fruitland Formation and Kirtland Shale of the San Juan Basin, New Mexico and Colorado: USGS Professional Paper 676, 76 p. Levings, G.W., Craigg, S.d., Dam, W.L., Kernodle, J.M., and Thorn, C.R., 1990, Hydrogeology of the San Jose, Nacimiento, and Animas Formations in the San Juan structural basin, New Mexico, Colorado, Arizona, and Utah: USGS Hydrologic Investigations Atlas HA-720-A, 2 sheets.

Stone, W.J., Lyford, F.P., Frenzel, P.F., Mizell, N.H., and Padgett, E.T., 1983, Hydrogeology and water resources of San Juan Basin, New Mexico: New Mexico Bureau of Mines and Mineral Resources, Hydrologic Report 6.

### Burlington Resources Oil & Gas Company, LP San Juan Basin Below Grade Tank Design and Construction

In accordance with NMAC 19.15.17 the following information describes the design and construction of below grade tanks on Burlington Resources Oil & Gas Company, LP (BR) locations. This is BR's standard procedure for all below grade tanks (BGT). A separate plan will be submitted for any BGT which does not conform to this plan.

### General Plan:

- BR will design and construct a properly sized and approved BGT which will contain liquids and should prevent contamination of fresh water to protect the public health and environment.
- BR signage will comply with 19.15.3.103 NMAC when BR is the operator. If BR is not the operator it will comply with 19.15.17.11NMAC. BR includes Emergency Contact information on all signage.
- 3. BR has approval to use alternative fencing that provides better protection. BR constructs fencing around the BGT using 4 foot hog wire fencing topped with two strands of barbed wire, or with a pipe top rail. A six foot chain link fence topped with three strands of barbed wire will be use if the well location is within 1000 feet of permanent residence, school, hospital, institution or church. BR ensures that all gates associated with the fence are closed and locked when responsible personnel are not onsite.
- 4. BR will construct a screened, expanded metal covering, on the top of the BGT.
- BR shall ensure that a below-grade tank is constructed of materials resistant to the below-grade tank's particular contents and resistant to damage from sunlight as shown on design drawing and specification sheet.
- The BR below-grade tank system shall have a properly constructed foundation consisting of a level base free of rocks, debris, sharp edges or irregularities to prevent punctures, cracks or indentations of the liner or tank bottom as shown on design drawing.
- 7. BR shall operate and install the below-grade tank to prevent the collection of surface water run-on. BR has built in shut off devices that do not allow a belowgrade tank to overflow. BR constructs berms and corrugated retaining walls at least 6" above ground to keep from surface water run-on entering the below grade tank as shown on the design plan.
- 8. BR will construct and use a below-grade tank that does not have double walls. The below-grade tank's side walls will be open for visual inspection for leaks, the below-grade tank's bottom is elevated a minimum of six inches above the underlying ground surface and the below-grade tank is underlain with a geomembrane liner to divert leaked liquid to a location that can be visually inspected.

- 9. BR has equipped the below-grade tanks with the ability to detect high level in the tank and provide alarm notification and shutdown process streams into the tank. Once high level is detected RTU logic closes the inlet separator sales valve and does not permit vent valve to open. This shutdown of the sales valve and gagging of the vent valves prevents any hydrocarbon process streams from entering the pit tank once a high level is detected. Furthermore, an electronic page is sent to the BR MSO for that well site and to the designated contract "Water-Hauling" Company indicating a high level and that action must be taken to address this alarm. The environmental drain line from BR's compressor skid under normal operating conditions is in the open position. The environmental drain line is in place to capture any collected rain water or spilled lubricants from our compressor skids. The swab drain line is a manually operated drain and by normal operating procedures is in the closed position. The tank drain line is also a manually operated drain and during normal operations it is in the closed position.
- 10. The geomembrane liner consists of a 45-mil flexible LLDPE material manufactured by Raven Industries as J45BB. This product is a four layer reinforced laminated containing no adhesives. The outer layers consist of a high strength polyethylene film manufactured using virgin grade resins and stabilizers for UV resistance in exposed applications. The J45BB is reinforced with 1300 denier (minimum) tri-directional scrim reinforcement. It exceeds ASTMD3083 standard by 10%. J45BB has a warranty for 20 years from Raven Industries and is attached. It is typically used in Brine Pond, Oilfield Pit liner and other industrial applications. The manufacture specific sheet is attached and the design attached displays the proper installation of the liner.
- The general specification for design and construction are attached in the BR document.

### MANUAL OPERATION 1) PRODUCTION TANKS DRAINLINE 2) SWABLINE DRAIN LINE 3) ENVIROMENTAL DRAIN LINE FROM COMPRESSOR SKID DRAIN FROM **SEPARATORS** AUTOMATED OPERATION 1) VENT VALVE DRAIN LINE 2) DUMP LINE FROM SEPARATORS SWABLINE 3) AUTOMATIC SHUT OFF LSHH ACTIVATES AT 10° FROM TOP OF TANK VENT LINE ENVIROMENTAL DRAIN LINE 3" TRUCK LOADOUT CONNECTION SLOPE TO DRAIN TRUCK GROUND CONNECTION TO RTU -LAHH TO RTU -EXPANDED METAL COVER DRAIN LINES FROM TANKS LSHH u HINGED MANWAY 3" TRUCK LOAD LINE DRIGINAL GRADE CORROGATED RETAINING WALL EXCAVATION DEPTH HEIGHT 56" 4" SLOTTED SA-36 'SUPER MUFFLER' 3/16" PLATE SA-36 1/4" PLATE DURASKRIM J45 ထ္ **IMPERMEABLE** LINER FOR VISIBLE LEAK DETECTION PROPERLY CONSTRUCTED 4 FOUNDATION VOID OF ANY SHARP DBJECTS

## ConocoPhillips

San Juan Business Unit

PRODUCED WATER PIT TANK
OPEN TOP GRAVITY FLOW TANK
INTERNALLY COATED WITH
12-14 MILS AMERON AMERCOAT 385

# Dura-skrim®

# 130, 136 a 145

| PROPERTIES                                      | TEST METHOD | J30B图   |                          | J36B <b>⊟</b>            |                          | J458B                    |                          |
|---|-------------|---|--------------------------|--------------------------|--------------------------|--------------------------|--------------------------|
|   |             | Min. Roll<br>Averages   | Typical Roll<br>Averages | Min. Roll<br>Averages    | Typical Roll<br>Averages | Min. Roll<br>Averages    | Typical Ro<br>Averages   |
| Appearance                                      |             | Black/Black   |                          | Black/Black              |                          | Black/Black              |                          |
| Thickness                                       | ASTM D 5199 | 27 mil  | 30 mil                   | 32 mil                   | 36 mil                   | 40 mil                   | 45 mil                   |
| Weight Lbs Per MSF<br>(oz/yd²)                  | ASTM D 5261 | 126 lbs<br>(18.14)  | 140 lbs<br>(20.16)       | 151 lbs<br>(21.74)       | 168 lbs<br>(24.19)       | 189 lbs<br>(27.21)       | 210 lbs<br>(30.24)       |
| Construction                                    |             | **Extrusion laminated with encapsulated tri-directional scrim reinforcement |                          |                          |                          |                          |                          |
| Ply Adhesion                                    | ASTM D 413  | 16 lbs  | 20 lbs                   | 19 lbs                   | 24 lbs                   | 25 lbs                   | 31 lbs                   |
| 1" Tensile Strength                             | ASTM D 7003 | 88 lbf MD<br>63 lbf DD  | 110 lbf MD<br>79 lbf DD  | 90 lbf MD<br>70 lbf DD   | 113 lbf MD<br>87 lbf DD  | 110 lbf MD<br>84 lbf DD  | 138 lbf MI<br>105 lbf DD |
| 1" Tensile Elongation @ Break, % (Film Break)   | ASTM D 7003 | 550 MD<br>550 DD  | 750 MD<br>750 DD         | 550 MD<br>550 DD         | 750 MD<br>750 DD         | 550 MD<br>550 DD         | 750 MD<br>750 DD         |
| 1" Tensile Elongation @<br>Peak % (Scrim Break) | ASTM D 7003 | 20 MD<br>20 DD  | 33 MD<br>33 DD           | 20 MD<br>20 DD           | 30 MD<br>31DD            | 20 MD<br>20 DD           | 36 MD<br>36 DD           |
| Tongue Tear Strength                            | ASTM D 5884 | 75 lbf MD<br>75 lbf DD  | 97 lbf MD<br>90 lbf DD   | 75 lbf MD<br>75 lbf DD   | 104 lbf MD<br>92 lbf DD  | 100 lbf MD<br>100 lbf DD | 117 lbf MD<br>118 lbf DD |
| Grab Tensile                                    | ASTM D 7004 | 180 lbf MD<br>180 lbf DD  | 218 lbf MD<br>210 lbf DD | 180 lbf MD<br>180 lbf DD | 222 lbf MD<br>223 lbf DD | 220 lbf MD<br>220 lbf DD | 257 lbf MD<br>258 lbf DD |
| Trapezoid Tear                                  | ASTM D 4533 | 120 lbf MD<br>120 lbf DD  | 146 lbf MD<br>141 lbf DD | 130 lbf MD<br>130 lbf DD | 189 lbf MD<br>172 lbf DD | 160 lbf MD<br>160 lbf DD | 193 lbf MD<br>191 lbf DD |
| * Dimensional Stability                         | ASTM D 1204 | <1  | <0.5                     | <1                       | <0.5                     | <1                       | <0.5                     |
| Puncture Resistance                             | ASTM D 4833 | 50 lbf  | 64 lbf                   | 65 lbf                   | 83 lbf                   | 80 lbf                   | 99 lbf                   |
| Maximum Use Temperature                         |             | 180° F  | 180° F                   | 180° F                   | 180° F                   | 180° F                   | 180° F                   |
| Minimum Use Temperature                         |             | -70° F  | -70° F                   | -70° F                   | -70° F                   | -70° F                   | -70° F                   |

MD = Machine Direction DD = Diagonal Directions



Note: Minimum Roll Averages are set to take into account product variability in addition to testing variability between laboratories.

\*Dimensional Stability Maximum Value

\*\*DURA-SKRIM J30BB, J36BB & J45BB are a four layer reinforced laminate containing no adhesives. The outer layers consist of a high strength polyethylene film manufactured using virgin grade resins and stabilizers for UV resistance in exposed applications. DURA-SKRIM J30BB, J36BB & J45BB are reinforced with a 1300 denier (minimum) tri-directional scrim reinforcement.

Note: RAVEN INDUSTRIES MAKES NO WARRANTIES AS TO THE FITNESS FOR A SPECIFIC USE OR MERCHANTABILITY OF PRODUCTS REFERRED TO, no guarantee of satisfactory results from reliance upon contained information or recommendations and discraims all flability for resulting loss or damage.

### **PLANT LOCATION**

Sioux Falls, South Dakota

### SALES OFFICE

P.O. Box 5107 Sioux Falls, SD 57117-5107 (605) 335-0174 (605) 331-0333 FAX **800-635-3456** 



# RAVEN INDUSTRIES INC. EXPOSED GEOMEMBRANE LIMITED WARRANTY

Raven Industries Inc. warrants Dura-Skrim J30BB, J36BB, and J45BB to be free from manufacturing defects and to be able to withstand normal exposure to sunlight for a period of 20 years from the date of sale for normal use in approved applications in the U.S and Canada, excluding Hawaii. This warranty is effective for products sold and shipped from January 1, 2008 to December 31, 2008. These dates will be updated prior to December 31, 2008.

This Limited Warranty does not include damages or defects in the Raven geomembrane resulting from acts of God, casualty or catastrophe including but not limited to: earthquakes, floods, piercing hail, or tornadoes. The term "normal use" as used herein does not include, among other things improper handling during transportation, unloading, storage or installation, the exposure of Raven geomembranes to harmful chemicals, atypical atmospheric conditions, abuse of Raven geomembranes by machinery, equipment or people; improper site preparation or covering materials, excessive pressures or stresses from any source or improper application or installation. Raven geomembrane material warranty is intended for commercial use only and is not in effect for the consumer as defined in the Magnuson Moss Warranty or any similar federal, state, or local statues. The parties expressly agree that the sale hereunder is for commercial or industrial use only.

Should defects or premature loss of use within the scope of the above Limited Warranty occur, Raven Industries Inc. will, at its option, repair or replace the Raven geomembrane on a pro-rata basis at the then current price in such manner as to charge the Purchaser/User only for that portion of the warranted life which has elapsed since purchase of the material. Raven Industries Inc. will have the right to inspect and determine the cause of any alleged defect in the Raven geomembrane and to take appropriate steps to repair or replace the Raven geomembrane if a defect exists which is covered under this warranty. This Limited Warranty extends only to Raven's geomembrane, and does not extend to the installation service of third parties nor does it extend to materials furnished or installed by others in connection with the intended use of the Raven geomembranes.

Any claim for any alleged breach of this warranty must be made in writing, by certified mail, to the General Manager of Engineered Films Division of Raven Industries Inc. within ten (10) days of becoming aware of the alleged defect. Should the required notice not be given, the defect and all warranties are waived by the Purchaser, and Purchaser shall not have any rights under this warranty. Raven Industries Inc. shall not be obligated to perform repairs or replacements under this warranty unless and until the area to be repaired or replaced is clean, dry, and unencumbered. This includes, but is not limited to, the area made available for repair and/or replacement of Raven geomembrane to be free from all water, dirt, sludge, residuals and liquids of any kind. If after inspection it is determined that there is no claim under this Limited Warranty, Purchaser shall reimburse Raven Industries Inc. for its costs associated with the site inspection.

In the event the exclusive remedy provided herein fails in its essential purpose, and in that event only, the Purchaser shall be entitled to a return of the purchase price for so much of the material as Raven Industries Inc. determines to have violated the warranty provided herein. Raven Industries Inc. shall not be liable for direct, indirect, special, consequential or incidental damages resulting from a breach of this warranty including, but not limited to, damages for loss of production, lost profits, personal injury or property damage. Raven Industries Inc. shall not be obligated to reimburse Purchaser for any repairs, replacement, modifications or alterations made by Purchaser unless Raven Industries Inc. specifically authorized, in writing, said repairs, replacements, modifications or alteration in advance of them having been made. Raven Industry's liability under this warranty shall in no event exceed the replacement cost of the material sold to the Purchaser for the particular installation in which it failed.

Raven Industries Inc. neither assumes nor authorizes any person other than the undersigned of Raven Industries Inc. to assume for it any other or additional liability in connection with the Raven geomembrane made on the basis of the Limited Warranty. The Limited Warranty on the Raven geomembrane herein is given in lieu of all other possible material warranties, either expressed or implied, and by accepting delivery of the material; Purchaser waives all other possible warranties, except those specifically given. This Limited Warranty may only be modified by written document mutually executed by Owner and Raven Industries Inc.

Limited Warranty is extended to the purchaser/owner and is non-transferable and non-assignable; i.e., there are no third-party beneficiaries to this warranty.

Purchaser acknowledges by acceptance that the Limited Warranty given herein is accepted in preference to any and other possible materials warranties.

THIS LIMITED WARRANTY SHALL BE GOVERNED BY SOUTH DAKOTA LAW AND VENUE FOR ALL LEGAL PROCEEDINGS IN CONNECTION WITH THIS LIMITED WARRANTY SHALL BE IN MINNEHAHA COUNTY, SOUTH DAKOTA. RAVEN INDUSTRIES INC. MAKES NO WARRANTY OF ANY KIND OTHER THAN THAT GIVEN ABOVE AND HEREBY DISCLAIMS ALL WARRANTIES, BOTH EXPRESSED OR IMPLIED, OF MERCHANTABILITY AND FITNESS FOR A PARTICULAR PURPOSE. THIS IS THE ONLY WARRANTY THAT APPLIES TO THE MATERIALS REFERRED TO HEREIN AND RAVEN INDUSTRIES INC. DISCLAIMS ANY LIABILITY FOR ANY WARRANTIES GIVEN BY ANY OTHER PERSON OR ENTITY, EITHER WRITTEN OR ORAL.

RAVEN INDUSTRIES' WARRANTY BECOMES AN OBLIGATION OF RAVEN INDUSTRIES INC. TO PERFORM UNDER THE WARRANTY ONLY UPON RECEIPT OF FINAL PAYMENT AND EXECUTION BY A DULY AUTHORIZED OFFICER OF RAVEN INDUSTRIES INC.

# Burlington Resources Oil & Gas Company, LP San Juan Basin Below Grade Tank Maintenance and Operating Plan

In accordance with Rule 19.15.17 the following information describes the operation and maintenance of Below Grade Tank (BGT) on Burlington Resources Oil & Gas Company, LP (BR) locations. This is BR's standard procedure for all BGT. A separate plan will be submitted for any BGT which does not conform to this plan.

### General Plan:

- BR will operate and maintain a BGT to contain liquids and solids and maintain
  the integrity of the liner, liner system and secondary containment system to
  prevent contamination of fresh water and protect public health and environment.
  BR will accomplish this by performing an inspection on a monthly basis, installing
  cathodic protection, and automatic overflow shutoff devices as seen on the
  design plan.
- 2. BR will not discharge into or store any hazardous waste in the BGT.
- 3. BR shall operate and install the below-grade tank to prevent the collection of surface water run-on. BR has built in shut off devices that do not allow a belowgrade tank to overflow. BR constructs berms and corrugated retaining walls at least 6" above ground to keep from surface water run-on entering the below grade tank as shown on the design plan.
- 4. As per 19.17.15.12 Subsection D, Paragraph 3, BR will inspect the below-grade tank at least monthly reviewing several items which include 1) containment berms adequate and no oil present, 2) tanks had no visible leaks or sign of corrosion, 3) tank valves, flanges, and hatches had no visible leaks and 4) no evidence of significant spillage of produced liquids. In addition, BR's multi-skilled operators (MSOs) are required to visit each well location once per week. If detected on either inspection, BR shall remove any visible or measurable layer of oil from the fluid surface of a below-grade tank in an effort to prevent significant accumulation of oil overtime. The written record of the monthly inspections will include the items listed above and will be maintained for five years.
- BR shall require and maintain a 10" adequate freeboard to prevent overtopping of the below-grade tank.
- 6. If the below grade tank develops a leak, or if any penetration of the pit liner or below grade tank, occurs below the liquid's surface, then BR shall remove all liquid above the damage or leak line within 48 hours. BR shall notify the appropriate district office. BR shall repair or replace the pit liner or below grade tank, within 48 hours of discovery. If the below grade tank or pit liner does not demonstrate integrity, BR shall promptly remove and install a below grade tank or pit liner that complies with Subsection I of 19.15.17.11 NMAC. BR shall notify the appropriate district office of a discovery of leaks less than 25 barrels as required pursuant to Subsection B of 19.15.3.116 NMAC shall be reported within twenty-four (24) hours of discovery of leaks greater than 25 barrels. In addition, immediate verbal notification pursuant to Subsection B, Paragraph (1), and Subparagraph (d) of 19.15.3.116 NMAC shall be reported to the division's Environmental Bureau Chief.

### Burlington Resources Oil & Gas Company, LP San Juan Basin Below Grade Tank Closure Plan

In accordance with Rule 19.15.17.13 NMAC the following information describes the closure requirements of Below Grade Tanks (BGTs) on Burlington Resources Oil & Gas Company, LP locations hereinafter known as BR locations. This is BR's standard procedure for all BGTs. A separate plan will be submitted for any BGT which does not conform to this plan.

### General Requirements:

- 1. BR shall close a below-grade tank within the time periods provided in Subsection A of 19.15.17.13 NMAC. This will include a) below-grade tanks that do not meet the requirements of Paragraphs (1) through (4) of Subsection I of 19.15.17.11 NMAC or is not included in Paragraph (5) of Subsection I of 19.15.17.11 NMAC within five years, if not retrofitted to comply with Paragraphs (1) through (4) of Subsection I of 19.15.17.11 NMAC; b) permitted below-grade tanks within 60 days of cessation of the below-grade tank's operation., or c) an earlier date that the division requires because of imminent danger to fresh water, public health or the environment. For any closure, BR will file the C144 Closure Report as required.
- 2. BR shall remove liquids and sludge from a below-grade tank prior to implementing a closure method and shall dispose of the liquids and sludge in a division-approved facility. The facilities to be used will be Basin Disposal (Permit #NM-01-005) and Envirotech Land Farm (Permit #NM-01-011). The liner after being cleaned well (Subsection D, Paragraph 1, Subparagraph (m) of 19.15.9.712 NMAC) will be disposed of at the San Juan County Regional Landfill located on CR 3100.
- 3. BR will receive prior approval to remove the below-grade tank and dispose of it in a division-approved facility or recycle, reuse, or reclaim it in a manner that the appropriate division district office approves. Documentation of how the below-grade tank was disposed of or recycled will be provided in the closure report.
- If there is any on-site equipment associated with a below-grade tank, then BR shall remove the equipment, unless the equipment is required for some other purpose.
- 5. BR shall test the soils beneath the below-grade tank to determine whether a release has occurred. BR shall collect, at a minimum, a five point, composite sample; collect individual grab samples from any area that is wet, discolored or showing other evidence of a release; and analyze for BTEX, TPH and chlorides to demonstrate that the benzene concentration, as determined by EPA SW-846 methods 8021B or 8260B or other EPA method that the division approves, does not exceed 0.2 mg/kg; total BTEX concentration, as determined by EPA SW-846 methods 8021B or 8260B or other EPA method that the division approves, does not exceed 50 mg/kg; the TPH concentration, as determined by EPA method 418.1 or other EPA method that the division approves, does not exceed 100 mg/kg; and the chloride concentration, as determined by EPA method 300.1 or other EPA method that the division approves, does not exceed 250 mg/kg, or the background concentration, whichever is greater. BR shall notify the division of its results on form C-141.
- 6. If BR or the division determines that a release has occurred, then BR shall comply with 19.15.3.116 NMAC and 19.15.1.19 NMAC, as appropriate.

- 7. If the sampling program demonstrates that a release has not occurred or that any release does not exceed the concentrations specified in Paragraph (4) of Subsection E of 19.15.17.13 NMAC, then BR shall backfill the excavation with compacted, non-waste containing, earthen material; construct a division-prescribed soil cover; recontour and re-vegetate the site.
- 8. Notice of Closure will be given prior to closure to the Aztec Division office between 72 hours and one week via email or verbally. The notification of closure will include the following:
  - i. Operator's name
  - Location by Unit Letter, Section, Township, and Range. Well name and API number.
- The surface owner shall be notified of BR's closing of the below-grade tank prior to closure as per the approved closure plan via certified mail, return receipt requested.
- 10. Re-contouring of location will match fit, shape, line, form and texture of the surrounding. Re-shaping will include drainage control, prevent ponding, and prevent erosion. Natural drainages will be unimpeded and water bars and/or silt traps will be place in areas where needed to prevent erosion on a large scale. Final re-contour shall have a uniform appearance with smooth surface, fitting the natural landscape.
- 11. BR shall seed the disturbed areas the first growing season after the operator closes the pit. Seeding will be accomplished via drilling on the contour whenever practical or by other division-approved methods. BLM stipulated seed mixes will used on federally jurisdicted lands and division-approved seed mixtures (administratively approved if required) will be utilized on all State or private lands. Vegetative cover will equal 70% of the native perennial vegetative cover (un-impacted) consisting of at least three native plant species, including at least one grass, but not including noxious weeds, and maintain that cover through two successive growing seasons. If alternate seed mix is required by the state, private owner or tribe, it will be implemented with administrative approval if needed. BR will repeat seeding or planting will be continued until successful vegetative growth occurs.
- 12. A minimum of four feet of cover shall be achieved and the cover shall include one foot of suitable material to establish vegetation at the site, or the background thickness of topsoil, whichever is greater.
- 13. All closure activities will include proper documentation and be available for review upon request and will be submitted to OCD within 60 days of closure of the belowgrade tank. Closure report will be filed on C-144 and incorporate the following:
  - Soil Backfilling and Cover Installation
  - Re-vegetation application rates and seeding techniques
  - Photo documentation of the site reclamation
  - Confirmation Sampling Results
  - Proof of closure notice

# OCD Aztec District III Conoco Phillips/Burlington Checklist Below Grade Tank Registration

| 19.15.17.9 Permit application  |
|--|
| Signed C-144 (Page 5 of C-144)   |
| Site Specific Hydrogeology   |
| 19.15.17.10 Siting requirements  |
| New Mexico Office of State Engineer attachment                               |
| USGS TOPO map  |
| Aerial Map   |
| Mines, Mills and Quarries Web Map  |
| FIRM map (flood insurance rate map from Federal Emergency Management Agency) |
| 19.15.17.11 Design Plan Contents   |
| Below Grade Tank Design and Construction Plan.                               |
| 19.15.17.12 Operating and Maintenance Plan                                   |
| Below Grade Tank Operating and Maintenance Plan                              |
| 19.15.17.13 Closure Plan   |
| Below Grade Tank Closure Plan  |
|  |
| Requirements:  |
| requirements.  |
| Registration Date:   |