

ConocoPhillips 2208 West Main Street Artesia, New Mexico 88210 www.conocophillips.com

June 6, 2022

Attn: Dean McClure NM Oil Conservation Division 1220 South Saint Francis Drive Santa Fe, New Mexico 87505

Re: Application for Administrative Approval Off-lease Measurement – Oil Only

Dear Mr. McClure,

COG Operating LLC respectfully requests approval for off-lease measurement – Oil only for the following wells:

Graham Cracker 2 State 1H API# 30-015-42282 Purple Sage; Wolfcamp (Gas) Ut. P, Sec. 2-T26S-R28E Eddy County, NM

Oil Production:

The oil production from these wells may be transported by truck to either the Red Hills Offload Station, located in Unit O, Section 4-T26S-R32E, or the Jal Offload Station, located in Unit D, Section 4-T26S-R37E, Lea County in the event the CTB on lease is over capacity or in the case of battery or pipeline repairs. Oil will remain segregated and will be measured by lact meter when offloading at the Offload Stations.

Notifications have been sent to all working interest owners

Please see the enclosed Administrative Application Checklist, C-107-B Application for Off Lease Measurement, plats for referenced wells, site facility diagram, maps with lease boundaries showing wells and facility locations.

Thank you for your attention to this matter. If you have questions or need further information, please email me at <u>jeanette.barron@conocophillips.com</u> or call 575.748.6974.

Sincerely, andte Bannon

Jeanette Barron Regulatory Coordinator

Revised March 23, 2017

| RECEIVED: | REVIEWER: | TYPE: | APP NO: | |
|---|---|--|-------------------------|-----------------------|
| | | ABOVE THIS TABLE FOR OCD DIVISIO | N USE ONLY | |
| | | CO OIL CONSERVAT | | SUIL OF HEW MEN |
| | | ical & Engineering B | | (•(<u></u>)•) |
| | 1220 South St. F | rancis Drive, Santa I | e, NM 8/505 | Contenance and |
| 71.00 | ADMINIST CHECKLIST IS MANDATORY FOR A | RATIVE APPLICATION | | |
| THIS | REGULATIONS WHICH R | REQUIRE PROCESSING AT THE DIV | ISION LEVEL IN SANTA FE | INSIGN ROLES AND |
| plicant: <u>COG Op</u> | erating, LLC | | | Number: <u>229137</u> |
| Il Name: Graha | m Cracker 2 State 1H | | API: 30-01 | |
| Purple Sage; Wol | fcamp (Gas) | | Pool Co | ode: 98220 |
| | ICATION: Check those | | | |
| | n – Spacing Unit – Simu NSL 🛛 🗌 NSP | | |) |
| [] Con] | ction – Disposal – Pres | PLC LIPC LIOL | iced Oil Recovery | |
| 2 | | | | FOR OCD ONLY |
| | N REQUIRED TO: Chec et operators or lease h | | | Notice Complete |
| | alty, overriding royalty | | ers | Application |
| | lication requires publis | | | |
| D. 🔲 Notif | ication and/or concu | rrent approval by SLC | | Complete |
| the second se | fication and/or concu | rrent approval by BLN | 1 | |
| G. For c | ace owner all of the above, proof notice required | of notification or pub | lication is attache | ed, and/or, |
| administrativ understand | DN: I hereby certify the re approval is accurat that no action will be t are submitted to the [| e and complete to th taken on this applicat | e best of my know | vledge. I also |
| | Note: Statement must be com | pleted by an individual with r | nanagerial and/or supe | rvisory capacity. |
| | | | <u>0/16/22</u> Date | |
| eanette Barron | | | Date | |

Print or Type Name

f**lantte Banon** signature

575-746-6974 Phone Number

jeanette.barron@conocophillips.com e-mail Address

.

Received by OCD: 6/6/2022 3:27:59 PM

Page 3 of 14

| District I |
|---------------------------------------|
| 1625 N. French Drive, Hobbs, NM 88240 |
| District II |
| 811 S. First St., Artesia, NM 88210 |
| District III |
| 1000 Rio Brazos Road, Aztec, NM 87410 |
| District IV |
| 1220 S. St Francis Dr, Santa Fe, NM |
| 87505 |

State of New Mexico Energy, Minerals and Natural Resources Department

Form C-107-B Revised August 1, 2011

DATE: 6/6/22

OIL CONSERVATION DIVISION 1220 S. St Francis Drive Santa Fe, New Mexico 87505

Submit the original application to the Santa Fe office with one copy to the appropriate District Office.

APPLICATION FOR SURFACE COMMINGLING (DIVERSE OWNERSHIP)

| OPERATOR NAME: | ERATOR NAME: COG Operating LLC | | | | | | | |
|---|---|---|---------------------|---|-------------|--|--|--|
| OPERATOR ADDRESS: | 2208 W Main Street, Artesia, No | ew Mexico 88210 | | | | | | |
| APPLICATION TYPE: | | | | | | | | |
| Pool Commingling Lease | Commingling Pool and Lease Con | nmingling 🛛 Off-Lease S | storage and Measure | ement (Only if not Surface | Commingled) | | | |
| LEASE TYPE: 🗌 Fe | | | | | | | | |
| Is this an Amendment to exist | sting Order? 🗌 Yes 🗌 No If | "Yes", please include the | he appropriate O | rder No. | | | | |
| Have the Bureau of Land Ma | anagement (BLM) and State Land | office (SLO) been not | ified in writing o | of the proposed comm | ingling | | | |
| | (A) POO | L COMMINGLIN | G | | | | | |
| | Please attach sheet | s with the following in | formation | | | | | |
| (1) Pool Names and Codes | Gravities / BTU of Non-Commingled Production | Calculated Gravities / BTU of Commingled Production | | Calculated Value of Commingled Production | Volumes | | | |
| | | | | | | | | |
| | | | | | | | | |
| | | | | | | | | |
| | | | | | | | | |
| ~ | | | | | | | | |
| | at top allowables? Yes No | 1 | □Yes □No. | | | | | |
| | een notified by certified mail of the pr Metering Other (Specify) | oposed comminging? | | | | | | |
| (4) Measurement type: (5) Will commingling decrease | ase the value of production? Yes | □No If "yes", descr | ibe why commingl | ling should be approved | | | | |
| | | | | | | | | |
| | (B) LEA | SE COMMINGLIN | NG | | | | | |
| | | ts with the following i | | | | | | |
| (1) Pool Name and Code. | | | | | | | | |
| | ame source of supply? Yes 1 | | | ×T_ | | | | |
| (3) Has all interest owners he | 3) Has all interest owners been notified by certified mail of the proposed commingling? | | | | | | | |

(4) Measurement type: Metering Other (Specify)

(C) POOL and LEASE COMMINGLING Please attach sheets with the following information

Complete Sections A and E. (1)

(D) OFF-LEASE STORAGE and MEASUREMENT Please attached sheets with the following information

Yes Is all production from same source of supply? (1)Include proof of notice to all interest owners. (2)

(E) ADDITIONAL INFORMATION (for all application types) Please attach sheets with the following information

A schematic diagram of facility, including legal location. (1)

A plat with lease boundaries showing all well and facility locations. Include lease numbers if Federal or State lands are involved. (2)

No

Lease Names, Lease and Well Numbers, and API Numbers. (3)

I hereby certify that the information above is true and complete to the best of my knowledge and belief.

SIGNATURE Lan amon

TITLE: Regulatory Technician II

TYPE OR PRINT NAME Jeanette Barron TELEPHONE NO .: ____575.748.6974

E-MAIL ADDRESS: jeanette.barron@conocophillips.com

Phone: (505) 476-3460 Fax: (505) 476-3462

State of New Mexico Energy, Minerals & Natural Resources Department OIL CONSERVATION DIVISION 1220 South St. Francis Dr. Santa Fe, NM 87505

Form C-102 Revised August 1, 2011 Submit one copy to appropriate District Office

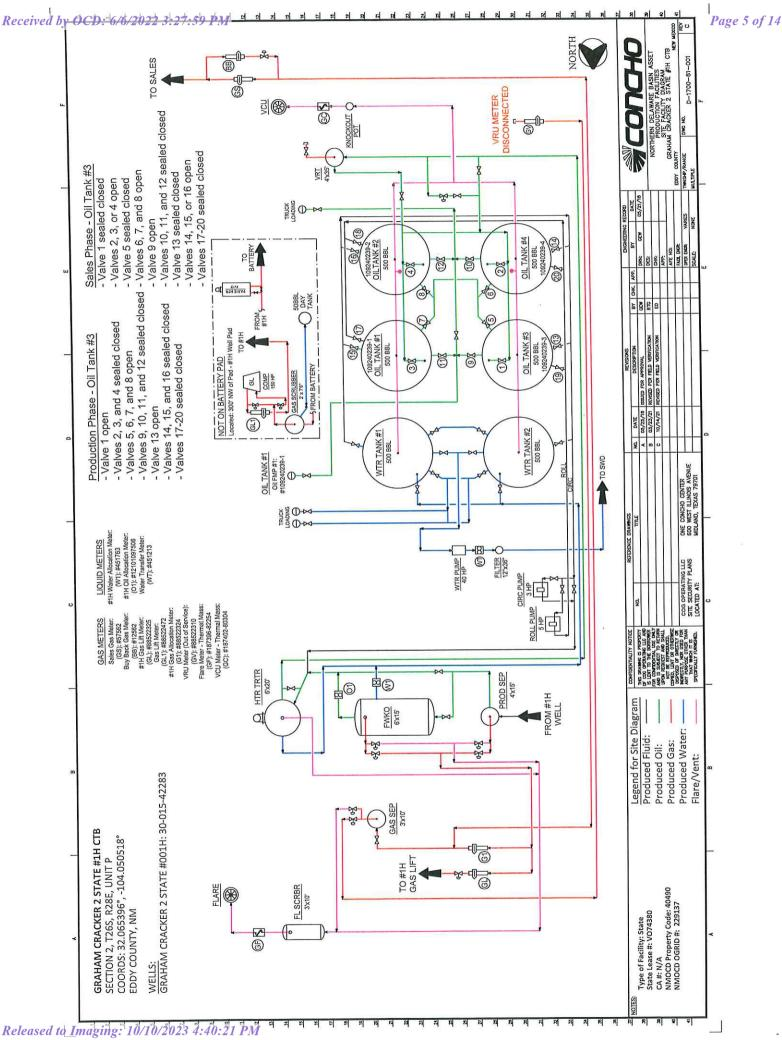
> AMENDED REPORT (AS DRILLED)

WELL LOCATION AND ACREAGE DEDICATION PLAT

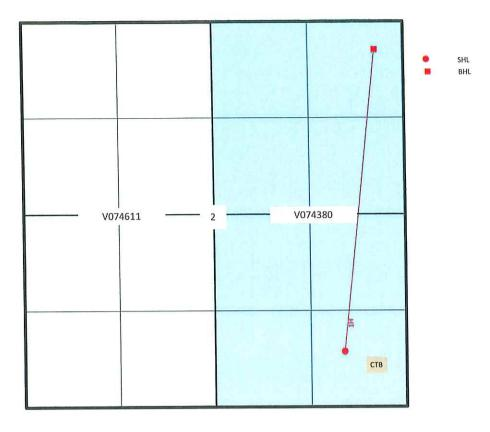
| ¹ A | PI Number | | | ² Pool Code | | ³ Pool Name | | | | | |
|------------------------------|-------------------------|---------------|------------------------|------------------------|-------------------------|------------------------|---------------|----------------|--------------------------|--|--|
| 30- | 015-4228 | 32 | | 98220 | | Р | urple Sage; W | olfcamp (Gas) | | | |
| ⁴ Property C | Code | | | | ⁵ Property N | Name | | | ⁶ Well Number | | |
| 40490 | 6 | | Graham Cracker 2 State | | | | | 1H | | | |
| ⁷ OGRID | No. | | | | ⁸ Operator I | Name | | | ⁹ Elevation | | |
| 22913 | 7 | | | | COG Operating LLC 2949' | | | | | | |
| | | | | | ¹⁰ Surface | Location | | | | | |
| UL or lot no. | Section | Township | Range | Lot Idn | Feet from the | North/South line | Feet from the | East/West line | County | | |
| Р | 2 | 26S | 28E | | 745 | South | 840 | East Eddy | | | |
| | | | ¹¹ Bo | ottom Ho | le Location I | f Different From | m Surface | | | | |
| UL or lot no. | Section | Township | Range | Lot Idn | Feet from the | North/South line | Feet from the | East/West line | County | | |
| A | 2 | 26S | 28E | | 201 | North | 370 | East | Eddy | | |
| ² Dedicated Acres | s ¹³ Joint o | r Infill 14 C | onsolidation | Code 15 Or | der No. | | | | | | |
| 320 | | | | | | | | | | | |

No allowable will be assigned to this completion until all interests have been consolidated or a non-standard unit has been approved by the division.

| 16 | | | BHL | ¹⁷ OPERATOR CERTIFICATION I hereby certify that the information contained herein is true and complete to the best of my knowledge and belief, and that this organization either owns a working interest or unleased mineral interest in the land including the proposed bottom hole location or has a right to drill this well at this location pursuant to a contract with an owner of such a mineral or working interest, or to a voluntary pooling agreement or a compulsory pooling order http://ofore entered by the division. |
|----|---|--------------------------------|---|--|
| | 8 | Producing Area 10563-14945' | × | Jeanette Barron Jeanette Barron Printed Name Jeanette.barron@conocophillips.com E-mail Address |
| | | | | ¹⁸ SURVEYOR CERTIFICATION I hereby certify that the well location shown on this plat was plotted from field notes of actual surveys made by me or under my supervision, and that the same is true and correct to the best of my belief. Date of Survey |
| | | | SHL 107 107 107 107 107 107 107 107 | Signature and Seal of Professional Surveyor: REFER TO ORIGINAL PLAT |



Graham Cracker 2 State 1H

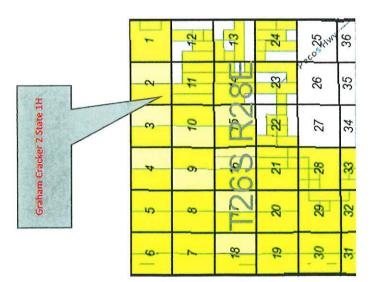


Section 2 T-26S R-28E Eddy NM



GRAHAM CRACKER 2 STATE 1H

| | | | 1 | 12 | 13 | 24 | 25 | 36 |
|---|-----------------------------------|--|--------------------|---------------------|---|----|------|---------|
| | | | 2 | 11 | 76 | 23 | 26 | સ |
| | | | 380 AT 3 | 10 | F | 22 | 27 | 34 |
| | | NM | V TOBOSC | era _{re} . | 63 | 21 | 28 | 33 |
| | | Jal Offload Station Lea County, NM | Ω, | 8 | 12 | 20 | 59 | 32 |
| | | Jal Of Lea | 9 | 7 | 18 | 19 | 30 | 31 |
| | 1ap | | | | | - | ter: | |
| | ion N | | 1 | с. т. 12 | 13 | 24 | 25 | 36 |
| | l Stat | | N | 11 | 2日 | 23 | 26 | 35 |
| | fload | MN | -07 | 10 | R | 22 | 27 | 33 |
| ð | al Of | Red Hills Offload Station Lea County, NM | 4 | 6 | 60 | 21 | 28 | 33 |
| | Hills and Jal Offload Station Map | Red | ى ا | m | 12 | 20 | 8 | 32 |
| | Hills | | 9 | 7 | 18 | 19 | 30 | 1. 34:0 |
| | 0 | | 0.1211-4.13 | | 4 1 1 1 1 1 1 1 1 1 1 1 1 1 1 1 1 1 1 1 | | | |



Graham Cracker 2 State 1H

ø

Red Hi

| Received by | <i>OCD</i> : | 6/6/2022 | 3:27:59 PM |
|-------------|--------------|----------|------------|
|-------------|--------------|----------|------------|

| | GRAHAM CRACKER 2 STATE 1H | | | |
|---------------------------------|----------------------------------|-------------------|---------------------------------|-----------|
| | | State | | |
| Date Sent Initials Name Address | City | ZipCode | Je Certified Return Receipt No. | Delivered |
| JB THE ALLAR COMPANY | GRAHAM | TX 76450 | 7017 3040 0000 1206 1752 | |
| JB OXY Y1 COMPANY | HOUSTON | TX 77046 | 7017 3040 0000 1205 9278 | |
| | SANTA FF | SANTA FE NM 87504 | 7017 3040 0000 1205 2149 | _ |

.

| From: | McClure, Dean, EMNRD on behalf of Engineer, OCD, EMNRD |
|--------------|--|
| To: | Barron, Jeanette |
| Cc: | McClure, Dean, EMNRD; Rikala, Ward, EMNRD; Wrinkle, Justin, EMNRD; Powell, Brandon, EMNRD; Lamkin, Baylen, EMNRD; Dawson, Scott |
| Subject: | Approved Administrative Order OLM-272 |
| Date: | Tuesday, October 10, 2023 3:40:08 PM |
| Attachments: | OLM272 Order.pdf |

NMOCD has issued Administrative Order OLM-272 which authorizes COG Operating, LLC (229137) to surface commingle or off-lease measure, as applicable, the following wells:

| Well API | Well Name | UL or Q/Q | S-T-R | Pool |
|--------------|----------------------------|------------|-----------|-------|
| 30-015-42282 | Graham Cracker 2 State #1H | E/2 | 2-26S-28E | 98220 |

The administrative order is attached to this email and can also be found online at OCD Imaging.

Please review the content of the order to ensure you are familiar with the authorities granted and any conditions of approval. If you have any questions regarding this matter, please contact me.

Dean McClure Petroleum Engineer, Oil Conservation Division New Mexico Energy, Minerals and Natural Resources Department (505) 469-8211

STATE OF NEW MEXICO ENERGY, MINERALS AND NATURAL RESOURCES DEPARTMENT OIL CONSERVATION DIVISION

APPLICATION FOR OFF-LEASE MEASUREMENTSUBMITTED BY COG OPERATING, LLCO

ORDER NO. OLM-272

<u>ORDER</u>

The Director of the New Mexico Oil Conservation Division ("OCD"), having considered the application and the recommendation of the Engineering Bureau, issues the following Order.

FINDINGS OF FACT

- 1. COG Operating, LLC ("Applicant") submitted a complete application to off-lease measure the oil production ("Application") from the wells, pool, and lease identified in Exhibit A.
- 2. Applicant provided notice of the Application to all persons owning a working interest in the oil production to be off-lease measured in accordance with 19.15.23.9(A)(5) NMAC, and those persons either submitted a written waiver or did not file an objection to the Application.
- 3. Applicant provided notice of the Application to the Bureau of Land Management or New Mexico State Land Office, as applicable.

CONCLUSIONS OF LAW

- 4. OCD has jurisdiction to issue this Order pursuant to the Oil and Gas Act, NMSA 1978, §§ 70-2-6, 70-2-11, 70-2-12, and 19.15.23 NMAC.
- 5. Applicant satisfied the notice requirements for the Application in accordance with 19.15.23.9(A)(5) NMAC.
- 6. By granting the Application with the conditions specified below, this Order prevents waste and protects correlative rights, public health, and the environment.

<u>ORDER</u>

- 1. Applicant is authorized to store and measure oil production off-lease from the pools, leases, and wells identified in Exhibit A at a central tank battery described in Exhibit A.
- 2. The oil production from the wells identified in Exhibit A shall be physically separated from the oil production from other wells and no commingling of production from different leases shall occur in accordance with 19.15.23.9(A)(3) NMAC and 19.15.23.9(A)(4) NMAC, except as otherwise provided in order(s) issued by OCD.
- 3. Applicant shall measure and market the commingled oil at a central tank battery described in Exhibit A in accordance with this Order and 19.15.18.15 NMAC or 19.15.23.8 NMAC.

Order No. OLM-272

DIRECTOR

- 4. Applicant shall calibrate the meters used to measure or allocate oil production in accordance with 19.15.12.10(C)(2) NMAC.
- 5. OCD retains jurisdiction of this matter and reserves the right to modify or revoke this Order as it deems necessary.

STATE OF NEW MEXICO OIL CONSERVATION DIVISION

DYLANM. EV GE

DATE: 10/9/23

.

State of New Mexico Energy, Minerals and Natural Resources Department

Exhibit A

| Order: | OLM-272 |
|------------------------------------|---|
| Operator: | COG Operating, LLC (229137) |
| Central Tank Battery: | Graham Cracker 2 State 1H Central Tank Battery |
| Central Tank Battery Location: | UL P, Section 2, Township 26 South, Range 28 East |
| Central Tank Battery:] | Red Hills Offload Station |
| Central Tank Battery Location: 1 | UL O, Section 4, Township 26 South, Range 32 East |
| Central Tank Battery: | Jal Offload Station |
| Central Tank Battery Location: 1 | UL D, Section 4, Township 26 South, Range 37 East |
| Gas Title Transfer Meter Location: | |

| | Pools | | | |
|--------------|----------------------------|---------------|-----------|-------|
| | Р | ool Name | Pool Code | |
| | 98220 | | | |
| | Leases as defined in 19.15 | .12.7(C) NMAC | | |
| | Lease | UL or Q/Q | S-T-R | |
| | VB 0676 0000 | E/2 | 2-26S-28E | |
| | Wells | | | |
| Well API | Well Name | UL or Q/Q | S-T-R | Pool |
| 30-015-42282 | Graham Cracker 2 State #1H | E/2 | 2-26S-28E | 98220 |

District I 1625 N. French Dr., Hobbs, NM 88240 Phone:(575) 393-6161 Fax:(575) 393-0720 District II

811 S. First St., Artesia, NM 88210 Phone:(575) 748-1283 Fax:(575) 748-9720

District III

1000 Rio Brazos Rd., Aztec, NM 87410 Phone:(505) 334-6178 Fax:(505) 334-6170

District IV

1220 S. St Francis Dr., Santa Fe, NM 87505 Phone: (505) 476-3470 Fax: (505) 476-3462

State of New Mexico Energy, Minerals and Natural Resources Oil Conservation Division 1220 S. St Francis Dr. Santa Fe, NM 87505

| CON | DIT | IONS | |
|-----|-----|------|--|

| Operator: | OGRID: |
|--------------------|---|
| COG OPERATING LLC | 229137 |
| 600 W Illinois Ave | Action Number: |
| Midland, TX 79701 | 114132 |
| | Action Type: |
| | [C-107] Surface Commingle or Off-Lease (C-107B) |

| CONDITIONS | | | | |
|------------|------------|--|----------------|--|
| | Created By | Condition | Condition Date | |
| | dmcclure | Please review the content of the order to ensure you are familiar with the authorities granted and any conditions of approval. If you have any questions regarding this matter, please contact me. | 10/10/2023 | |

CONDITIONS

Page 14 of 14

Action 114132